SERVICE AREA MAPS


LANDSCAPE AND GROUNDS MAINTENANCE SERVICES FOR MONTROSE/ALTADENA MEDIANS

Please note: All maps for this location may be accessed at: http://pw.lacounty.gov/brcd/servicecontracts/.

<u>No.</u>	Location	<u>Limits</u>
1.	Ganesha Island	Ganesha Ave @ E Mariposa St
2.	Mt Lowe Drive (A & B)	N Mt Curve Ave to Maiden Lane
3.	Orangedale Ave	Orangedale @ Mira Vista Rd
4.	Santa Rosa Ave Median	Calaveras St to Alameda St
5.	Santa Rosa Ave Corners	Santa Rosa @ E Woodbury Rd (Northeast and
		Northwest Corners)
6.	Woodbury Road Medians	Windsor Ave to Santa Anita Ave
7.	Foothill Blvd Medians	Pennsylvania Ave to Briggs Ave



CONTRACT MEDIANS DISTRICT 5 MONTROSE/ALTADENA
LOCATION GANESHA AVE - ISLAND @ MARIPOSA ST





CONTRACT MEDIANS DISTRICT 5 MONTROSE/ALTADENA
LOCATION MT LOWE DR - MT CURVE LN/MAIDEN LN






CONTRACT MEDIANS DISTRICT 5 MONTROSE/ALTADENA
LOCATION ORANGEDALE AVE @ MIRAVISTA RD






CONTRACT MEDIANS DISTRICT 5 MONTROSE/ALTADENA
LOCATION SANTA ROSA AV - CALAVERAS ST / ALAMEDA ST





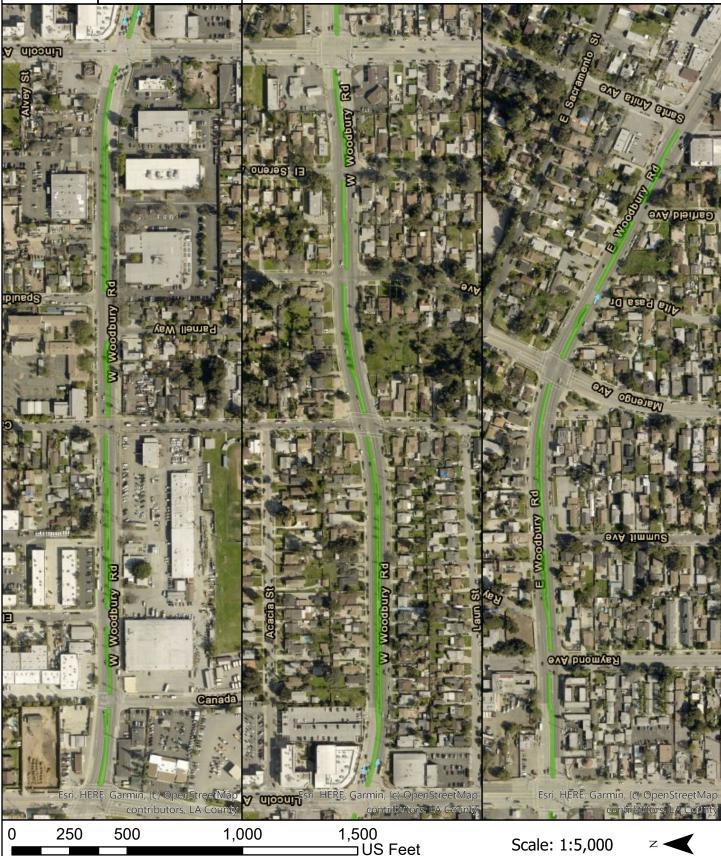
CONTRACT MEDIANS DISTRICT 5 MONTROSE/ALTADENA
LOCATION SANTA ROSA AV - NE & NW CORNERS





CONTRACT | MEDIANS DISTRICT 5 MONTROSE/ALTADENA

LOCATION WOODBURY RD - WINDSOR AV TO SANTA ANITA AV





CONTRACT | MEDIANS DISTRICT 5 MONTROSE/ALTADENA

LOCATION FOOTHILL BLVD - PENNSYLVANIA AVE - BRIGGS AVE

