Recorded in Book 16705 Page 225 Official Records July 1, 1939
Grantor: The Whittier National Trust and Savings Bank, a corp.
Grantee: Whittier City School District of Los Angeles County
Nature of Conveyance: Quitclaim Deed
Date of Conveyance: June 28, 1939
Consideration: #10.00

Consideration: \$10.00

Granted for:

Description:

Lot 14 of Grand View Addition to Whittier, as per map recorded in Book 3, Page 16 of Maps, in the office of the County Recorder of said County.

Accepted by Whittier School District June 28, 1939 Copied by G. Cowan July 14, 1939; compared by Stephens.

PLATTED ON INDEX MAP NO. 370%

BY H.B.R.

PLATTED ON CADASTRAL MAP NO.

BY

PLATTED ON ASSESSOR'S BOOK NO. 138 OKBY Might 3-10

Simball CROSS REFERENCED BY Rockhold 7-26-39

Recorded in Book 16696 Page 271 Official Records July 1, 1939
Grantor: City of Whittier, who obtained title by decree of distribution entered June 8, 1938, in the Estate of Annie Humpler, deceased, Case No. 169832 N.P. in the Superior Court of the State of California, in and for the County of Los Angeles, for the purpose of creating the "Annie Humpler Memorial Fund,"

Grantee: Whittier City School District of Los Angeles County

Grantee: Whittier City School District of Los Angeles County
Nature of Conveyance: Grant Deed
Date of Conveyance: May 26, 1939

\$10.00 Consideration:

Granted for:

Lot 14, of Grand View Addition to Whittier, as per Description: map recorded in Book 3, Page 16 of Maps, in the office of the County Recorder of said County.

SUBJECT to tax lien for the fiscal year of 1939-40, and

conditions, restrictions, easements and rights of way, if any,

of record. Accepted by Whittier City School District June 14, 1939 Copied by G. Cowan July 14, 1939; compared by Stephens.

PLATTED ON INDEX MAP NO. 374

BY H.B.R.

PLATTED ON CADASTRAL MAP NO.

PLATTED ON ASSESSOR'S BOOK NO. 138 BY Juight 3-1-2

CHECKED BY Kuiball CROSS REFERENCED BY Rockhold 7-26-39

Recorded in Book 16704 Page 226 Official Records July 6, 1939 Grantor: Los Angeles City School District of Los Angeles County Grantee: Walnut Park Mutual Water Company

Nature of Conveyance: Easement
Date of Conveyance: June 29, 1939

\$1.00 Consideration:

Consideration: \$1.00
Granted for: Pipe Line Purposes

Description: PARCEL NO. 1 - A strip of land 4 feet in width, lying between the northerly and southerly lines of Cudahy Street (proposed to be vacated), the westerly line of which is described as follows:

Beginning at the southwesterly corner of Lot 822, Tract 2262, recorded in Book 23, pages 126 and 127, Miscellaneous Records of Los Angeles County; thence southerly in a direct line to the northwesterly corner of Lot 913 of aforesaid tract.

PARCEL NO. 2 - A strip of land 4 feet in width, the southerly line of which is 8 feet northerly from the southerly line of the Cudahy Street (proposed to be vacated), lying between a direct line from the southwesterly corner of Lot 822, Tract 2262, recorded in Book 23, Pages 126 and 127, Miscellaneous Records of Los Angeles County, to the northwesterly corner of Lot 913 of said Tract 2262, and a direct line from a point in the northerly line of Cudahy Street distant 9 feet easterly from the southwesterly corner of Lot 824 of said tract, to a point in the southerly line of Cudahy Street distant 9 feet easterly from the northwesterly corner of Lot 911, of aforesaid tract.
Copied by G. Cowan July 18, 1939; compared by Stephens.

PLATTED ON INDEX MAP NO. 70%

BY H.B.R.

PLATTED ON CADASTRAL MAP NO. 99 B 22/ BY Drown 1-22-40

PLATTED ON ASSESSOR'S BOOK NO. 356 OK BY J. Wilson 4-10-4.

CHECKED BY Limball

CROSS REFERENCED BY Rockhold 8-1-39

Recorded in Book 16702 Page 270 Official Records July 7, 1939 Grantor: E. S. Field Investment Company, a corporation

Grantee: County of Los Angeles
Nature of Conveyance: Road Deed
Date of Conveyance: May 20, 1939

20, 1939 *C.S.8788·2*

Consideration:

Granted for: MARKRIDGE ROAD

Road District: 502

Search No. 1 - 2

C. S. Map No.

Description: Those portions of Lots 11 and 12, Block 0, Crescenta Canada, as shown on map recorded in Book 5, pages 574 and 575, Miscellaneous Records of the County of Los Angeles, within a strip of land 60 feet wide, lying 30 feet on each side of the following described center line:

Beginning at the intersection of the center line of Boston Avenue (66 feet wide) as shown on County Surveyor's Map No. 3788, Sheet 2, on file in the office of the Surveyor of said county, with the line designated as "northerly line of Rancho La Canada" on said last mentioned map; thence northwesterly along said last mentioned line 1067.72 feet to the beginning of a curve concave to the southeast, having a radius of 250 feet, said curve being tangent to said last mentioned line and tangent to the westerly line of Lowell Avenue (33 feet wide) as shown on said last mentioned map; thence southwesterly along said curve 496.99 feet to said westerly line.

To be known as MARKRIDGE ROAD.

Description approved 6-21-39 by F. W. Haskell, Deputy

Form approved by W. B. McKesson, Deputy

Accepted by Bd. of Sup. 6-30-39; Min.Vol.251, Page
Copied by G. Cowan July 18, 1939; compared by Stephens.

PLATTED ON INDEX MAP NO.

5/ BY

PLATTED ON CADASTRAL MAP NO. 20/8205 BY Drown 1-4-40

PLATTED ON ASSESSOR'S BOOK NO. 753 BY Moore 7-21-40

CHECKED BY LONGUEROSS REFERENCED BY Rockhold 8-14-39

Recorded in Book 16765 Page 69 Official Records July 7, 1939
Grantor: John Graf Zobelein and Alvina Graf Sobelein; William F.
Peschke, Oscar J. Peschke and Marie Peschke, also known as
Marie C. Peschke

Grantee: County of Los Angeles
Nature of Conveyance: Road Deed

COMPLETE AS TO SIGNATURES

Date of Conveyance: June 14, 1939

C.S.B-1496 -C.S.B-158-2

Consideration:

Granted for: FLORENCE PLACE Road District: 114
Search No. 1 - 6

C. S. Map No. B 1476

Description: That portion of the San Antonio Rancho, as shown on map recorded in Book 1, page 389 of Patents, records

described boundaries:

Beginning at the intersection of the northerly line of the I. Heyman Tract with the southeasterly line of Perry Road, both as shown on map recorded in Book 2608, page 8 of Deeds, records of said county; thence northesterly along said southeasterly line to a line which is parallel with and 40 feet northerly, measured at right angles, from said northerly line; thence easterly parallel with said northerly line to the northwesterly line of that certain parcel of land described in deed to Harold Keay, recorded in Book 11608, page 167, Official Records of said county; thence south-westerly along said northwesterly line to said northerly line of the I. Heyman Tract; thence westerly in a direct line to the point of beginning.

To be known as FLORENCE PLACE Reference is hereby made to County Surveyor Map No. B-158 on file in the office of the Surveyor of the County of Los Angeles. Description approved 6-21-39 by F. W. Haskell, Deputy Form approved by W. B. McKesson, Deputy
Accepted by Bd. of Sup. 6-30-39; Min. Vol. 251, Page -Copied by G. Cowan July 18, 1939; compared by Stephens.

PLATTED ON INDEX MAP NO.

36 BY Woodley 10-24-39

PLATTED ON CADASTRAL MAP NO. 993241 BY

835 BY Hubbard 2-2-40 PLATTED ON ASSESSOR'S BOOK NO.

CHECKED BY Jumball CROSS REFERENCED BY Rockhold 11-21-39

Recorded in Book 16703 Page 280 Official Records July 7, 1939 Max Gecht and Georgia Gecht; G. A. Wunderlich, also known as George Wunderlich

County of Los Angeles Nature of Conveyance: Road Deed Date of Conveyance: June 8, 1939

C.5.8788-2

Consideration:

Granted for: MARKRIDGE ROAD

Road District: 502 Search No. 1 - 1

C. S. Map No.

That portion of Lot 3, fractional Section 20, Description: Township 2 North, Range 13 West, S.B.M., within a strip of land 60 feet wide, lying 30 feet on each side of the following described center line:

Beginning at the intersection of the easterly line of Boston

Avenue (66 feet wide) as shown on County Surveyor's Map No. 8788, Sheet 2, on file in the office of the Surveyor of the County of Los Angeles, with the line designated as "northerly line of Rancho La Canada" on said map; thence northwesterly along said last mentioned line 1103.82 feet to the beginning of a curve concave

to the southeast, having a radius of 250 feet, said curve being tangent to said last mentioned line and tangent to the westerly line of Lowell Avenue (33 feet wide) as shown on said map; thence southwesterly along said curve 496.99 feet to said westerly line.

Excepting therefrom that portion thereof lying easterly of the northerly prolongation of said easterly line of Boston Avenue.

To be known as MARKRIDGE ROAD.

Description approved 6-21-39 by F. W. Haskell, Deputy Form approved by W. B. McKesson, Deputy
Accepted by Bd. of Sup. 6-30-39; Min.Vol. 251, Page Copied by G. Cowan July 19, 1939; compared by Stephens.

PLATTED ON INDEX MAP NO.

PLATTED ON CADASTRAL MAP NO. 2018 205 BY Drown 1-4-40

PLATTED ON ASSESSOR'S BOOK NO. 175 BY Hubbard 4-16-40

CHECKED BY

CROSS REFERENCED BY Rockhold 8-14-39

Recorded in Book 16774 Page 38 Official Records July 7, 1939 Grantor: Southern California Water Company, a corporation

Grantee: County of Los Angeles
Nature of Conveyance: Road Deed Road Deed Date of Conveyance: May 22, 1939

Consideration:

Granted for: 94th STREET Road District: 403

Search No. 1 - 1 C. S. Map No.

Description:

The southerly 30 feet of that portion of Lot 1 of the Centimela Tract, as shown on map recorded in Book 78, pages 31 and 32, of Miscellaneous Records of the County of Los Angeles, which lies westerly of Tract No. 3486, as shown on map recorded in Book 111, pages 57 and 58, of Maps, records of said county. To be known as 94th STREET.

Description approved 6-21-39 by F. W. Haskell, Deputy Form approved by W. B. McKesson, Deputy
Accepted by Bd. of Sup. 6-30-39; Min.Vol. 251, Page Copied by G. Cowan July 19, 1939; compared by Stephens.

PLATTED ON INDEX MAP NO.

BY Woodley 10-9-39

PLATTED ON CADASTRAL MAP NO.

PLATTED ON ASSESSOR'S BOOK NO. 98

BY Knight 2-6-40

Kunballcross referenced by Rockhold 8-21-39

Recorded in Book 16774 Page 37 Official Records July 7, 1939

Grantor: Jane Reynolds

Grantee: County of Los Angeles
Nature of Conveyance: Road Deed
Date of Conveyance: May 9, 1939

Consideration:

Road District: 508 Search No 4

Search No. 4 - 3 C. S. Map No.

The northerly 30 feet of Lot 3, Block 23, of The Town of Lancaster, as shown on map recorded in Book 5, pages 470 and 471, Miscellaneous Records of the County of Description: Los Angeles.

Excepting therefrom that portion thereof within the easterly 60 feet of the westerly 381 feet of said lot, and that portion thereof within the easterly 150 feet of that part of said lot which lies southerly of the westerly prolongation of the southerly line of 9th Street, as shown on said map.

E-32 To be known as NINTH STREET.

Description approved 6-21-39 by F. W. Haskell, Deputy Form approved by W. B. McKesson, Deputy Accepted by Bd. of Sup. 6-30-39; Min. Vcl. 251, Page -Copied by G. Cowan July 19, 1939; compared by Stephens.

70 BY Woodley 1-17-40 PLATTED ON INDEX MAP NO.

PLATTED ON CADASTRAL MAP NO. __ BY

PLATTED ON ASSESSOR'S BOOK NO. 73 BY Hubbard 2-23-40

CHECKED BY Kimbal CROSS REFERENCED BY Rockhold 8-21-39

Recorded in Book 16713 Page 246 Official Records July 7, 1939

Grantor: Flizabeth J. Brigham and Ernest A. Brigham Grantee: <u>County of Los Angeles</u> Nature of Conveyance: Road Deed Date of Conveyance: May 17, 1939

Consideration:

Granted for: ORANGE KNOLL AVENUE
Road District: 502
Search No. 2 - 1

C. S. Map No. Description:

Those portions of Lots 12 and 13, R. S. Lanterman's Subdivision of Lot 9, Rancho La Canada, as shown on map recorded in Book 7, page 75, of Maps, records of the County of Los Angeles, which lie between the southerly prolongations of the easterly and westerly lines of Orange Knoll Avenue as shown on map of Tract No. 11312, recorded in Book 201, page 47, of Maps, records of said county.

To be known as ORANGE KNOLL AVENUE.

Pription approved 6-21-39 by F. W. Haskell. Deputy

Description approved 6-21-39 by F. W. Haskell, Deputy Form approved by W. B. McKesson, Deputy
Accepted by Bd. of Sup. 6-30-39; Min. Vol. 251, Page Copied by G. Cowan July 19, 1939; compared by Stephens.

PLATTED ON INDEX MAP NO.

5/ BY

PLATTED ON CADASTRAL MAP NO. 1868225BY Drown 11-30-39

PLATTED ON ASSESSOR'S BOOK NO. 78 BY Hubbard 1-12-40 Kindle CROSS REFERENCED BY Rockhold 8-21-39 CHECKED BY

Recorded in Book 16758 Page 110 Official Records July 7, 1939 Grantor: Alfred C. Patton and Lillie M. Patton; Bertha Hogue Grantee: County of Los Angeles
Nature of Conveyance: Road Deed
Date of Conveyance: June 3, 1939

Road District: 503
Search No. 1 - 2
C. S. Map No.
Description: That portion of the southwest quarter of Section 15,

That portion of the southwest quarter of Section 15, Township 1 South, Range 17 West, S.B.M., within a strip of land 60 feet wide, lying 30 feet on each side of the following described center line:

Beginning at a point which is South 16 44 15 East 114.24 feet from a point in the southerly line of said section that is South 89 46 25 West thereon 688.66 feet from the quarter section corner in said southerly line. said point of beginning being the beginning in said southerly line; said point of beginning being the beginning of a curve concave to the southeast, tangent to said course of South 16°44'15" East, and having a radius of 175 feet; thence northeasterly along said curve 436.61 feet; thence South 53°47'20" East 36.65 feet to the beginning of a curve concave to the northeast,

C.5.B-1521

tangent to said last mentioned course, and having a radius of 400 feet; thence southeasterly along said last mentioned curve 130.68 feet to a point in said southerly line which is westerly thereon 239.14 feet from said quarter section corner; thence continuing southeasterly along said curve 35.49 feet; thence South 77035:30" East 207.34 feet.

BY

C.S.B-1521

To be known as SCHUEREN ROAD.

Description approved 6-22-39 by F. W. Haskell, Deputy Form approved by W. B. McKesson, Deputy
Accepted by Bd. of Sup. 6-30-39; Min.Vol. 251, Page Copied by G. Cowan July 19, 1939; compared by Stephens.

PLATTED ON INDEX MAP NO. 59 BY Woodley 12-22-39

PLATTED ON CADASTRAL MAP NO.

PLATTED ON ASSESSOR'S BOOK NO. 131 BY Hubbard 2-29-40

Mulall CROSS REFERENCED CHECKED BY BY Rockhold 9-1-39

Recorded in Book 16759 Page 114 Official Records July 7, 1939

Grantor: Lusetta Schueren

Grantee: County of Los Angeles
Nature of Conveyance: Road Deed

Date of Conveyance: June 2, 1939 COMPANY AS TO HIGHARDOO

Consideration:

Granted for: <u>SCHUEREN ROAD</u>
Road District: 401

Search No. 1 - 4

C. S. Map No.

PARCEL 1: - That portion of the southeast quarter of the northwest quarter of Section 22, Township 1 South, Range 17 West, S.B.M., within a strip of land 60 feet wide, lying 30 feet on each side of the following described contentions. Description: following described center line:

Beginning at a point in the center line of Piuma Road as described in deed to the County of Los Angeles, recorded in Book 14166, page 331, Official Records of said county, said point being northwesterly along said center line 80.01 feet from the southeasterly terminus of the curve therein having a radius of 350 feet and a length of 336.23 feet; thence North 64°37'10" East along the northeasterly prolongation of the radial line of said curve which passes through said point of beginning, a distance of 143.33 feet to the beginning of a curve concave to the northwest, tangent to said prolonged radial line, and having a radius of 200 feet; thence northeasterly along said curve 128.56 feet; thence North 27°47'20" East 145.32 feet to the beginning of a curve concave to the west, tangent to said last mentioned course, and having a rad-Beginning at a point in the center line of Piuma Road as dethe west, tangent to said last mentioned course, and having a radius of 300 feet; thence northerly along said last mentioned curve 141.83 feet to the northerly line of said southeast quarter of the northwest quarter; thence continuing northerly along said curve 20 feet.

Excepting therefrom that portion thereof within above mentioned Piuma Road.

PARCEL 2: - That portion of said southeast quarter of the northwest quarter within the following described boundaries:

Beginning at a point in the center line of above described Parcel 1 which is North 64°37'10" East thereon 90.78 feet from Parcel 1 which is North 64°37'10" East thereon 90.78 feet from said center line of Piuma Road; thence South 25°22'50" East 30 feet to the beginning of a curve concave to the southeast, tangent to the southeasterly line of said Parcel 1, and having a radius of 72.55 feet; thence southwesterly along said last mentioned curve 97.28 feet to its point of tangency with the northeasterly line of said Piuma Road; thence northwesterly along said northeasterly line 173.72 feet to the beginning of a curve concave to the north, tangent to said northeasterly line, and having a radius of 72.55 tangent to said northeasterly line, and having a radius of 72.55 feet; thence easterly along said last mentioned curve 97.38 feet to its point of tangency with the northwesterly line of said Parcel 1; thence South 25°22 '50" East 30 feet to the point of beginning.

EXCEPT from above described Farcel 2 that portion thereof

within said Parcel 1.

Above described Parcels 1 and 2 are to be known as SCHUEREN ROAD.

Description approved 6-22-39 by F. W. Haskell, Deputy Form approved by W. B. McKesson, Deputy
Accepted by Bd. of Sup. 6-30-39; Min. ol. 251, Page Copied by G. Cowan July 19, 1939; compared by Stephens.

PLATTED ON INDEX MAP NO.

59 BY Woodley 12-22-39

PLATTED ON CADASTRAL MAP NO.

PLATTED ON ASSESSOR'S BOOK NO.

364 BY Hubbard 3-15-40

CHECKED BY JWAM CROSS REFERENCED BY Rockhold 9-1-39

Recorded in Book 16743 Page 38 Official Records July 7, 1939 Security-First National Bank of Los Angeles and Farl Cowan, the duly authorized and acting Executors of the Estate of Adele B. Cowan, Deceased, of the County of Los Angeles

The Metropolitan Water District of Southern California

Nature of Conveyance: Permanent Easement (1413-31)

Date of Conveyance: May 18, 1939

C.5.B-1288

\$10.00 Consideration:

Pipe Line Purposes Granted for:

The West 15 feet of the East 40 feet of the $SE_{\frac{1}{4}}^{\frac{1}{2}}$ of the $NW_{\frac{1}{4}}^{\frac{1}{2}}$ of Section 17, T. 3 S., R. 13 W., S.B.&M., in the County of Los Angeles, State of Description: California.

Containing 0.449 acres, more or less. Subject to easements and

rights of way of record.

EXCEPTING AND RESERVING unto the Grantor only such grazing, agricultural or horticultural or other rights as will not interfere with or prohibit the free and complete use and enjoyment by Grantee, its successors and assigns, of the rights or easements hereby granted; provided, however, that no buildings or other structures of whatever nature or kind shall be placed, maintained or erected upon any portion of the above described real property by Grantor, its successors or assigns.

This deed is made pursuant to the order of the Superior Court

This deed is made pursuant to the order of the Superior Court of the State of California, in and for the County of Los Angeles, in the Matter of the Estate of Adele B. Cowan, deceased, being case No. 183052, which order was duly made on the 5th day of May 1939, in Department 24 of said Court.

Accepted by Metropolitan Water District June 9, 1939
Comiced by C. Cowan July 19, 1939: compared by Stephens.

Copied by G. Cowan July 19, 1939; compared by Stephens.

PLATTED ON INDEX MAP NO. 26 %

BY H.B.R

PLATTED ON CADASTRAL MAP NO.

BY

PLATTED ON ASSESSOR'S BOOK NO. 470 OK BY J. Wilson 4-4-40

CROSS REFERENCED BY Rockhold 8-1-39 CHECKED BY J W//Son

Recorded in Book 16718 Page 147 Official Records July 7, 1939 Lillie Durrell, also known as Lillie D. Durrell and Grantor: also known as Mrs. M. T. Durrell

C.5.B-1246

Grantee: County of Los Angeles
Nature of Conveyance: Grant Deed
Date of Conveyance: June 28, 1939 COMPLETE AS TO SIGNATURES

Consideration: \$18,000 Search 41-3

Granted for: Description:

That portion of Section 28, T. 2 S., R. 13 W., S.B.M., within the following described boundaries:

Beginning at the intersection of the southerly line of the Florence Avenue Tract, as shown on map recorded in Book 6, page 89, of Maps, records of the County of Los Angeles, with the easterly line of Graham Avenue (formerly Ash Street) as described in deed to said county, recorded in Book 2525, page 169, Official Records of said county; thence easterly along said southerly line to the westerly line of Walnut Lawn, as shown on map recorded in Book 9, page 39, of Maps, records of said county; thence southerly along said westerly line 459.18 feet to the northeasterly corner of the parcel of land described in deed to said county. parcel of land described in deed to said county, recorded in Book 14746, page 11, Official Records of said county; thence westerly along the northerly line of said parcel 544.13 feet to said easterly line of Graham Avenue; thence northerly along said easterly line 458.70 feet to the point of beginning. Subject to:

General and special County taxes for the fiscal year 1939-40, a lien not yet payable, including levies, if any, for the

following: County Sanitation District No. 1. (a) Los Angeles County Free Library. (b)

Miramonte-Florence Lighting District Miramonte, Florence-Graham County Fire Protection District Florence-Graham Sewer Maintenace District

(e)

2. Easements and rights of way of record, if any.
Accepted by Board of Supervisors June 30, 1939; Min/Vol.251, Page -Copied by G. Cowan July 19, 1939; compared by Stephens.

PLATTED ON INDEX MAP NO.

7 BY 1. H. Brown 8-1-39

1028213 BY Drown 2-9-40 PLATTED ON CADASTRAL MAP NO.

BY Lo Rouch 2-7-40 PLATTED ON ASSESSOR'S BOOK NO. 141

Kumball CROSS REFERENCED BY Rockhold 12-26-39 CHECKED BY

Recorded in Book 16775 Page 40 Official Records July 7, 1939 Grantor: Thos. B. Getz and Caroline H. Getz, and Fred B. Grant

and Mamie C. Grant
Los Angeles City High School District of Los Angeles Grantee: County

Nature of Conveyance: Grant Deed Date of Conveyance: April 10, 1939

Consideration: \$10.00

Granted for:

Lots 21 and 52 in Tract 3722 of Southgate, in the County of Los Angeles, State of California, Description:

according to map in Book 40, Page 54 of Maps,
Records of Los Angeles County, California.
Accepted by L.A.City High chool District June 1, 1939
Copied by G. Cowan July 19, 1939; compared by Stephens.

PLATTED ON INDEX MAP NO. 724

BY H.B.R.

PLATTED ON CADASTRAL MAP NO.

BY

PLATTED ON ASSESSOR'S BOOK NO. 437 BY

Kundul CROSS REFERENCED BY Rockhold 7-27-39 CHECKED BY

Recorded in Book 16699 Page 294 Official Records July 7, 1939

Hudson School District of Los Angeles County Grantor:

Grantee: <u>County of Los Angeles</u>
Nature of Conveyance: Dedication of Easement

Date of Conveyance: July 18, 1938

Consideration:

Granted for: <u>Drainage Purposes</u>

Road District:

Search No. 317 - 1 & 2

C. S. Map No.

Description: That portion of the Rancho La Puente, as shown on map recorded in Book 1, pages 43 and 44, of Patents, records of the County of Los Angeles, within a strip of land 12 feet wide, lying 6 feet on each side of the center line of 2nd Street as shown on map of Tract No. 630, recorded in Book 15, page 112, of Maps, records of said county.

This dedication and grant is made subject to the condition that the use of the said premises shall be confined exclusively to the purpose herein stated or necessary to the exercise of said purpose, and if at any time in the future after the commencement of said use, the property is no longer used for such purposes, it shall

resort to the grantor and its assigns.
Description approved 6-21-39 by F. W. Haskell, Deputy

Form approved by W. B. McKesson, Deputy
Accepted by Bd. of Sup. 6-30-39; Min.Bk. No. 251, Page Copied by G. Cowan July 19, 1939; compared by Stephens.

PLATTED ON INDEX MAP NO. 384

BY H.B.R.

PLATTED ON CADASTRAL MAP NO.

RY

PLATTED ON ASSESSOR'S BOOK NO.114 AOK $\mathbf{B}\mathbf{Y}$ J. Wilson 1-3-40

Minball CROSS REFFRENCED BY CHECKED BY Rockhold 12-26-39

Recorded in Book 16690 Page 273 Official Records July 8, 1939 Grantor: Pacific Mutual Life Insurance Company, a corporation

Grantee: Los Angeles City High School District of Los Angeles County
Nature of Conveyance: Grant Deed
Date of Conveyance: June 14, 1939

Consideration: \$10.00

Granted for:

Lots 5, 6, 7, 8 and 9, in Block 22 of Ivanhoe, in the City of Los Angeles, County of Los Angeles, State of Description: California, as per map recorded in Book 17, Pages 65

to 68 of Miscellaneous Records of said County.

1) General and special taxes for the fiscal year SUBJECT TO: (1)1939-1940.

An easement over a strip 10 feet in width across (2)Lots 5 and 6 for storm drain, sewer and incidental purposes, as granted in the deed to the City of Los Angeles, recorded in Book 3487, Page 99 of Official Records.

Accepted by Board of Education June 29, 1939 Copied by G. Cowan July 20, 1939; compared by Stephens.

PLATTED ON INDEX MAP NO. 40 %

BY H.B.R.

PLATTED ON CADASTRAL MAP NO.

BY

PLATTED ON ASSESSOR'S BOOK NO. 592 BY Hubbard 4-9-40

Jumbal cross referenced by Rockhold 8-1-39 CHECKED BY

Recorded in Book 16767 Page 82 Official Records July 8, 1939

Wm. Roy Williamson

G.antee: Los Angeles City High School District of Los Angeles County Nature of Conveyance: Grant Deed Date of Conveyance: June 20, 1939

Date of Conveyance: J. Consideration: \$10.00

Granted for:

The southerly 38 feet of the Northerly 80 feet of Lot 50 of Tract No. 3722, as per map recorded in Book 40, Page 54, of Maps, in the office of the County Recorder of said County. Description:

all underground streams and all subsurface water. The grantor reserves, and the grantee agrees that the grantor shall have the right to recover and receive as his own benefits which may be available, because of damages to the within-described property, in the action pending in the Superior Court of the State of California in and for the County of Los Angeles numbered 418509, and all reasonable steps to recover such damages and/or benefits; and also the grantor reserves, and the grantee agrees that the grantor shall have the right to any and all recovery for damage or awards or payments compensating for damage to said property occurring prior to the date of any such option, contract of sale, or deed of transfer by reason of the erection and/or maintenance of the power lines mentioned in the hereinabove mentioned Superior Court action, and the grantor is authorized to take any and all reasonable steps to recover such damages and/or awards and/or payments.

SUBJECT to all general and special County and City taxes

for the fiscal year 1939-1940; SUBJECT ALSO to an easement over said land for pipe lines and conduits for public utility purposes, as reserved in the deed from Security Trust & Savings Bank, recorded in Book 4843, Page 39, Official Records of said County;

SUBJECT ALSO to covenants, conditions and restrictions im-

posed by the above mentioned deed.
Accepted by Board of Education June 29, 1939
Copied by G. Cowan July 20, 1939; compared by Stephens.

PLATTED ON INDEX MAP NO. 705

BY H.B.R.

PLATTED ON CADASTRAL MAP NO.

RY

PLATTED ON ASSESSOR'S BOOK NO.

437 BY

CHECKED BY KIMBA

CROSS REFERENCED BY Rockhold 7-27-39

Recorded in Book 16678 Page 378 Official Records July 8, 1939
Grantor: George Eman Rory
Grantee: Los Angeles City School District of Los Angeles County
Nature of Conveyance: Grant Deed
Date of Conveyance: June 16, 1939

Date of Conveyance: Jo.Consideration: \$10.00

Granted for:

tion: Lot 26 of Tract No. 3115, as per map recorded in Book 35, Page 32 of Maps, in the office of the County Recorder of said County.

SUBJECT TO general and special county and city taxes for Description:

1939-1940, a lien not yet payable.

SUBJECT ALSO to covenants, conditions, restrictions, and

easements of record.

Accepted by Board of Education June 29, 1939 Copied by G. Cowan July 20, 1939; compared by Stephens.

PLATTED ON INDEX MAP NO. 7 4

BY H.B.R.

PLATTED ON CADASTRAL MAP NO.

BY

PLATTED ON ASSESSOR'S BOOK NO.

13 BY Hubbard 2-21-40

CHECKED BY Kimbal

CROSS REFERENCED BY Rockhold 8-10-39

Recorded in Book 16653 Page 370 Official Records July 10, 1939

M. A. Newton Grantor:

Los Angeles City High School District of Los Angeles County

Nature of Conveyance: Grant Deed Date of Conveyance: June 13, 1939

\$10.00 Consideration:

Granted for:

tion: Lot 51 of Tract No. 3722, as per map recorded in Book 40 Page 54 of Maps, in the office of the County Recorder of said County.

SUBJECT TO: Taxes for the fiscal year 1939-40. Description:

Covenants, conditions, restrictions, reservations, rights, rights of way and easements of record, if any.

Accepted by Board of Education June 26, 1939

Copied by G. Cowan July 20, 1939; compared by Stephens.

PLATTED ON INDEX MAP NO. 7 4

BY H.B.K

PLATTED ON CADASTRAL MAP NO.

BY

PLATTED ON ASSESSOR'S BOOK NO.

437 BY

CHECKED BY Kumball

CROSS REFERENCED BY Rockhold 7-27-39

Recorded in Book 16769 Page 105 Official Records July 11, 1939

Angelo Beretta and Veva Beretta

Grantee: State of California
Nature of Conveyance: Grant Deed
Date of Conveyance: June 14, 1939

C.F.2084 C.S.B-1514-1

Consideration: \$10.00

Granted for: State Highway

That portion of Lot 3 in Block 20 of Mountain View Description: Tract, as per map recorded in Book 22, pages 35 and 36 of Miscellaneous Records of said County, de-

scribed as follows:

Beginning at the most Southerly corner of said Lot; thence Northeasterly along the Southeasterly line of said Lot, a distance of 46.11 feet; thence Southwesterly along a curve concave North-westerly, tangent to last described course and having a radius of 1200 feet, an arc distance of 46.13 feet to a point on the Southwesterly line of said Lot, distant thereon, 0.89 feet North-westerly from said most Southerly corner; thence Southeasterly, along said Southwesterly line, 0.89 feet to the point of beginning. It is understood that the intention of the grantee herein is to

construct and maintain on the lands hereby conveyed in fee, a

State highway and appurtenances thereto.

It is further understood that the remaining property of the grantors will abut upon and have access to a service road which will be separated from the main highway with openings between said service road and said main highway only at such points as may be established by public authority.
Accepted by State of California June 29, 1939 Copied by G. Cowan July 21, 1939; compared by Stephens.

PLATTED ON INDEX MAP NO.

8 BY Fregh Carran 11-28-39.

PLATTED ON CADASTRAL MAP NO.

PLATTED ON ASSESSOR'S BOOK NO. 226 BY MOOFE 2-7-40

CHECKED BY

CROSS REFERENCED BY Rockhold 7-26-39

Recorded in Book 16702 Page 310 Official Records July 11, 1939

S. Beck and Jessie Beck

Grantee: State of California
Nature of Conveyance: Grant Deed
Date of Conveyance: June 19, 1939

C.F. 2084 C.S.B-1514-3

Consideration: \$10.00

Granted for:

Description:

PARCEL 1: - All of Lots 11, 12, 14, and 15, Block 11 of the Highland Park Addition, as per map recorded in Book 2, pages 69 and 70, of Maps, records of said

Los Angeles County.

PARCEL 2: - That portion of the Paseadero Monterey vacated adjoining the Southerly line of Lots 11, 12, and 13, Block 11, of said Highland Park Addition. Subject to all taxes, bonds, assessments, liens, charges

and encumbrances of record.
Accepted by State of California June 29, 1939 Copied by G. Cowan July 21, 1939; compared by tephens.

PLATTED ON INDEX MAP NO.

8 BY Augh Curran 11-28-39.

PLATTED ON CADASTRAL MAP NO.

PLATTED ON ASSESSOR'S BOOK NO.

514 BY Hubbard 1-5-40

CHECKED BY

Shintell CROSS REFERENCED BY Rockhold 7-26-39

Recorded in Book 16685 Page 366 Official Records July 11, 1939 Grantor: Carroll B. Matthews

State of California Grantee:

CS B-1690

Nature of Conveyance: Grant Deed Date of Conveyance: June 21, 1939

Sht 2

Consideration: \$10.00

Granted for:

Description: That portion ofLot 41 of Tract No. 6112 as per map recorded in Book 95, page 90 of Maps, in the office of the County Recorder of said County, described as follows:

Beginning at the Northwesterly corner of said let; thence Easterly along the Northerly line of said let to the Northeasterly corner thereof; thence Southerly along the Easterly line of said Let to a line parallel with and distant 32 feet Southerly, measured at right angles, from said Northerly line of said let; thence Westerly along said parallel line, a distance of 36.25 feet; thence Southwesterly along a curve concave Southeasterly, tangent to last Southwesterly along a curve concave Southeasterly, tangent to last described course and having a radius of 15 feet, an arc distance of 23.46 feet to the point of tangency thereof with the Westerly line of said lot; said point of tangency being distant along said Westerly line, 46.90 feet Southerly from said Northwesterly corner; thence Northerly, along said Westerly line, a distance of 46.90 feet to the point of beginning.

It is understood that the intention of the grantee herein is to construct and maintain on the lands hereby conveyed in fee, a State

highway and appurtenances thereto.

It is further understood that the remaining property of the grantor will abut upon and have access to a service road which will be separated from the min highway with openings between said service road and said main highway only at such points as may be established by public authority. Accepted by State of California June 29, 1939 Copied by G. Cowan July 21, 1939; compared by Stephens.

PLATTED ON INDEX MAP NO.

8 BY Hugh Quera 11-28-39.

PLATTED ON CADASTRAL MAP NO.

BY

PLATTED ON ASSESSOR'S BOOK NO. 447

BY J. Wilson 3-18-40

CHECKED BY LOCALLY CROSS REFERENCED BY Rockhold 8-1-39

Recorded in Book 16780 Page 60 Official Records July 11, 1939

Charles D. Bird and Nelda H. Bird

Grantee: <u>State of California</u>
Nature of Conveyance: Grant Deed
Date of Conveyance: June 19, 1939 Date of Conveyance:

C.F. 2084 C.S.B-1514-4

Consideration: \$10.00

Granted for:

Description: That portion of Lot 19 of the Sycamore Glen Tract as per map recorded in Book 10, page 85 of Maps, in the office of the County Recorder of said County, described as follows:

Beginning at the Southeasterly corner of said Lot 19; thence S. 83°01'55" W., along the southerly line of said Lot, a distance of 47 feet; thence N. 0°20'55" W., parallel with the Easterly line of said Lot, a distance of 79.03 feet; thence S. 80°58'58" E., a distance of 25.01 feet; thence Easterly, along a curve concave Southerly, tangent to last described course and having a radius of Southerly, tangent to last described course and having a radius of Southerly, tangent to last described course and having a radius of 665.73 feet, an arc distance of 22.40 feet to a point on the Easterly line of said Lot, distant thereon, N. 0°20°55° W., 65.53 feet from the Southeasterly corner thereof; thence S. 0°20°55° E., along said Easterly line, 65.53 feet to the point of beginning; EXCEPTING THEREFROM, the Southerly 10 feet thereof.

The undersigned grantors hereby grant to the State of California all rights of ingress to or egress from their remaining property over or across the Northerly boundary of the lands hereby conveyed.

For the considerations named above, the undersigned hereby

For the considerations named above, the undersigned hereby grant to the State of California the right to extend and maintain embankment slopes on the remaining land of the undersigned, not to exceed 2 feet Northerly, beyond the limits of the above described parcel of land.

Accepted by State of California June 29, 1939 Copied by G. Cowan July 21, 1939; compared by Stephens.

PLATTED ON INDEX MAP NO.

8 BY Fugh Course 11-28-39.

PLATTED ON CADASTRAL MAP NO.

PLATTED ON ASSESSOR'S BOOK NO. 43 BY Hubbard 4-4-40

CHECKED BY J. Wilson

CROSS REFERENCED BY Kockhold 7-26-39

Recorded in Book 16717 Page 246 Official Records July 11, 1939

Tony Suardini and Frances Suardini

C.5.8-1291

Grantee: State of California
Nature of Conveyance: Grant Deed
Date of Conveyance: June 10, 1939

Consideration: \$10.00 ~ Not for Road~

Granted for:

A strip of land 10 feet wide, being the Southerly 10 feet of Lot 65 in Block 4 of Tract No. 6332, as per map recorded in Book 67, pages 89 to 97 inclusive, of Maps, in the office of the County Recorder of Description:

said County. It is understood that the State of California may, at its option, grant and convey the hereinabove described property, as acquired herein, to the Pacific Electric Railway Company, a corporation

Accepted by State of California June 29, 1939 Copied by G. Cowan July 21, 1939; compared by Stephens.

PLATTED ON INDEX MAP NO. 7

BY PLATTED ON CADASTRAL MAP NO. 132 8 229

BY La Pauche 1-4-40 433 PLATTED ON ASSESSOR'S BOOK NO.

CROSS REFERENCED BY Rockhold 7-27-39 CHECKED BY

Recorded in Book 16716 Page 292 Official Records July 11, 1939

Mary L. Calder Grantor:

State of California Grantee: C.S.B-/29/

Nature of Conveyance: Grant Deed Date of Conveyance: June 9, 1939 Date of Conveyance:

\$10.00 Consideration:

- Not for Road~

Granted for:

cription: A strip of land 10 feet wide, being the Southerly
10 feet of Lot 61 in Block 4 of Tract No. 6332, as
per map recorded in Book 67, pages 89 to 97
inclusive, of Maps, in the office of the County
Recorder of said County.

It is understood that the State of California may, at its Description:

option, grant and convey the hereinabove described property, as acquired herein, to the Pacific Electric Railway Company, a corporation.

Accepted by State of California June 29, 1939 Copied by G. Cowan July 21, 1939; compared by Stephens.

PLATTED ON INDEX MAP NO. 7

PLATTED ON CADASTRAL MAP NO. _1838224

BY La Rosselle 1-4-40 PLATTED ON ASSESSOR'S BOOK NO. 433

CHECKED BY

CROSS REFERENCED BY Rockhold 7-27-39

Recorded in Book 16716 Page 293 Official Records July 11, 1939

Ramona Bowen Grantor:

C.5.8-1291

Grantee: State of California
Nature of Conveyance: Grant Deed
Date of Conveyance: June 16, 1939

Consideration: **\$10.00**

- Not for Road-

Granted for:

A strip of land 10 feet wide, being the Southerly 10 feet of Lot 45 in Block 4 of Tract No. 6232 as Description: per map recorded in Book 67, pages 89 to 97 inclusive, of Maps, in the office of the County Recorder of said County.

For the considerations named above, the undersigned hereby grants to the State of California, or its assigns, the privilege and right to extend excavation slopes on the remaining land of the undersigned, not to exceed I foot beyond the Northerly line of the parcel of land herein conveyed, also the privilege and right to plant and maintain grass, plants and/or trees on said slopes for the protection and beautification of same.

It is understood that the State of California may, at its option, grant and convey the hereinabove described property, together with such slope rights as acquired herein, to the Pacific Electric Railway Company, a corporation. Accepted by State of California June 29, 1939 Copied by G. Cowan July 21, 1939; compared by Stephens.

PLATTED ON INDEX MAP NO. 7

PLATTED ON CADASTRAL MAP NO. 1325 229

BY LaRoughe 1 - 25-12 PLATTED ON ASSESSOR'S BOOK NO. 433

CROSS REFERENCED BY Rockhold 7-27-39 CHECKED BY

C.5.B-1291

Recorded in Book 16744 Page 183 Official Records July 11, 1939

Reuben Reubenstein and Esther Reubenstein

State of California Grantee:

Nature of Conveyance: Grant Deed Date of Conveyance: June 10, 1939

Consideration: \$10.00

- Not for Road-

Granted for:

A strip of land 10 feet wide, being the Southerly 10 feet of Lot 47 in Block 4 of Tract No. 6332, as per map recorded in Book 67, pages 89 to 97 inclusive, of Maps, in the office of the County Recorder of said Description: County.

For the considerations named above, the undersigned hereby grant to the State of California, or its assigns, the privilege and right to extend excavation slopes on the remaining land of the undersigned, not to exceed 4 feet beyond the Northerly line of the parcel of land herein conveyed, also the privilege and right to plant and maintain

grass, plants and/or trees on said slopes for the protection and beautification of same.

It is understood that the State of California may, at its option, grant and covey the hereinabove described property, together with such slope rights, as acquired herein, to the Pacific Electric Railway Company, a corporation.

Accepted by State of California June 29, 1939 Copied by G. Cowan July 21, 1939; compared by Stephens

PLATTED ON INDEX MAP NO. 7

OK BY

BY

PLATTED ON CADASTRAL MAP NO. 1322229

BY La Rouche 1-A-40 PLATTED ON ASSESSOR'S BOOK NO. 433

CHECKED BY

CROSS REFERENCED BY Rockhold 7-21-39

Recorded in Book 16781 Page 66 Official Records July 11, 1939
Grantor: Walter Beeson and Mary C. Beeson
Grantee: State of California

Nature of Conveyance: Grant Deed
Date of Conveyance: February 21, 1939.
Consideration: \$10.00 Re For Rel. Mfg See E:22-G6.0.R./7206-123
Granted for:

Granted for: Description:

A strip of land 10 feet wide, being the Southerly 10 feet of Lot 60 in Block 4 of Tract No. 6332 as per map recorded in Book 67, pages 89 to 97 inclusive, of Maps, in the office of the County Recorder of said County.

It is understood that the State of California may, at its option, grant and convey the hereinabove described property, as acquired herein, to the Pacific Electric Railway ompany, a corporation Accepted by State of California June 29, 1939 Copied by G. Cowan July 21, 1939; compared by Stephens.

PLATTED ON INDEX MAP NO. 7

OK BY

PLATTED ON CADASTRAL MAP NO. 1328229

By Parche 1-4-4.0 **433** PLATTED ON ASSESSOR'S BOOK NO.

CHECKED BY

CROSS REFERENCED BY Rockhold 7-27-39

Recorded in Book 16688 Page 196 Official Records July 11, 1939

John Virag and Mary Virag State of California Conveyance: Grant Deed Grantor:

C. 5. B-1291

Nature of Conveyance: Grant Deed Date of Conveyance: June 20, 1939

Consideration: Granted for: \$10.00

~ Not for Road ~

A strip of land 10 feet wide, being the Southerly 10 Description: feet of Lot 39 in Block 4 of Tract No. 6332, as per map recorded in Book 67, pages 89 to 97 inclusive, of Maps, in the office of the County Recorder of said. County.

For the considerations named above, the undersigned hereby grant to the State of California, or its assigns, the privilege and right to extend excavation slopes on the remaining land of the undersigned, not to exceed 11 feet beyond the Northerly line of the parcel of land herein conveyed, also the privilege and right to plant and maintain grass, plants and/or trees on said slopes for the protection and beautification of same. It is understood that the State of California may, at its

option grant and convey the hereinabove described property, together with such slope rights, as acquired herein, to the Pacific Electric Railway Company, a corporation. Accepted by State of California June 29, 1939 Topied by G. Cowan July 21, 1939; compared by Stephens.

PLATTED ON INDEX MAP NO. 7

OK BY

PLATTED ON CADASTRAL MAP NO.

1328 229 BY

BY La Rouche 1-4-40 PLATTED ON ASSESSOR'S BOOK NO. 433

CHECKED BY

CROSS REFERENCED BY Rockhold 7-27-39

Recorded in Book 16755 Page 124 Official Records July 11, 1939 Grantor: Alfred J. Guindon and Josephine M. Guindon Grantee: State of California Nature of Conveyance: Grant Deed
Date of Conveyance: June 9, 1939

C.S.B-1291

Consideration: \$10:00

Granted for:

Description:

These portions of Lots 26 and 27 in Block 11 of Tract No. 6332, as per map recorded in Book 67, pages 89 to 97 inclusive, of Maps, in the office of the County Recorder of said County, and that portion of the vacated alley adjoining Lots 25, 26 and 27 in said Block 11, included within the following described boundaries:

Beginning at the most Easterly corner of said Lot 27; thence N. 28°58'03" W., along the Northeasterly line of said Lot 27, a distance of 10.95 feet to the Southeasterly line of that portion of said Lot 27, described in deed to the State of California, recorded in Book 12572, page 200 of Official Records of said County; corded in Book 12572, page 200 of Official Records of said County; thence Southwesterly along said Southeasterly line to the intersection thereof with the Southeasterly line of said Lot 27; thence S. 61°05'37" W., along said Southeasterly line of Lot 27 and the Southwesterly prolongation thereof, to the center line of said vacated alley; thence S. 28°58'03" E., along said center line of said vacated alley, a distance of 26.55 feet to the intersection thereof with the Southwesterly prolongation of the Southeasterly line of that portion of said Lot 26 described in deed to the State of California recorded in Book 12557, page 311 of said Official Records; thence N. 44°11'22" E., along said last mentioned Southeasterly line and said Southwesterly prolongation thereof, a distance of 23.97 feet to a point on a curve concave Southeasterly and having a radius of 710 feet; thence along said curve, Northeasterly from a tangent that bears N. 49°27'30" E., through an angle of 8°42'17", an arc distance of 107.87 feet; thence Easterly in a direct line to a point on the Northeasterly line of said Lot 26, distant thereon, S. 28°48'03" E., 15.49 feet from the most Northerly corner thereof; thence N. 28°58'03" W., along said Northeasterly line of Lot 26, a distance of 15.49 feet to the point of beginning. point of beginning.

Subject to an easement for highway purposes granted to the State of California by said deed recorded in Book 12557, page 311

of said Official Records.

It is understood that the intention of the grantee herein is to construct and maintain on the lands hereby conveyed in fee, a

State highway and appurtenances thereto.

It is further understood that the remaining property of the grantors herein will abut upon and have access to a service road which will be separated from the main highway with openings between said service road and said main highway only at such points as may be established by public authority.

Accepted by State of California June 29, 1939 Copied by G.Cowan July 21, 1939; compared by Stephens.

PLATTED ON INDEX MAP NO.

7 BY V.H. Brown 7-31-39

C.S.B-1291

PLATTED ON CABASTRAL MAP NO. /328229 BY Drown 9-27-39

By LaRenche 1-5-40 PLATTED ON ASSESSOR'S BOOK NO. 433

Muliall cross referenced by Rockhold 7-27-39

Recorded in Book 16771 Page 83 Official Records July 11, 1939

Grantor:

Justina Prasel State of California Grantee: Nature of Conveyance: Grant Deed

Date of Conveyance: June 20, 1939

Consideration: \$10.00

Granted for:

Description: Lot 124, of Tract No. 7812, as per map recorded in

Book 82, pages 1 to 7, inclusive, of Maps, in the

office of the County Recorder of said County.

Subject to an easement for highway purposes over the Northwesterly 11 feet of said lot, as granted to the State of California
by deed recorded in Book 12517, page 224 of Official Records of said County.

Accepted by State of California June 29, 1939 Copied by G. Cowan July 21, 1939; compared by Stephens.

PLATTED ON INDEX MAP NO. _

7 BY 1.4. Brown 7-31-39

PLATTED ON CADASTRAL MAP NO. 1328 233

PLATTED ON ASSESSOR BOOK NO.

BY

CHECKED BY

CROSS REFERENCED BY Rockhold 7-27-39

Recorded in Book 16758 Page 143 Official Records July 11, 1939

Grantor: Frederick Albert Dowle and Mary Ellen Dowle

Grantee: State of California
Nature of Conveyance: Grant Deed
Date of Conveyance: June 8, 1939

C.F. 2084 C.S.B-1514-1

Consideration: \$10.00

Granted for:

State Highway

That portion of Lot 7, in Block 20, of Mountain View Tract, as per map recorded in Book 22, pages 35 and 36 of Miscellaneous Records of Los Angeles County, Description: described as follows:

Beginning at the most Southerly corner of said Lot 7; thence Northeasterly along the southeasterly line of said Lot, to the most Easterly corner thereof; thence Northwesterly, along the Northeasterly line of said lot, a distance of 3.85 feet; thence Southwesterly along a curve concave Northwesterly and having a radius of 1200 feet, an arc distance of 50.25 feet to a point on the southwesterly line of said Lot, distant thereon, 8.95 feet Northwesterly, from the said most Southerly corner of Lot 7; thence Southeasterly, along said southwesterly line, 8.93 feet to

the point of beginning.

It is understood that the intention of the grantee herein is to construct and maintain on the lands hereby conveyed in fee, a

State highway and appurtenances thereto.

It is further understood that the remaining property of the grantor will abut upon and have access to a service road which will be separated from the main highway with openings between said service road and said main highway only at such points as may be established by public authority.
Accepted by State of California June 29, 1939
Copied by G. Cowan July 21, 1939; compared by Stephens.

PLATTED ON INDEX MAP NO.

PLATTED ON CADASTRAL MAP NO.

PLATTED ON ASSESSOR'S BOOK NO.

CHECKED BY CROSS REFERENCED BY Rockhold 7-26-39 8 BY Thigh Couran 11-28-39.

Recorded in Book 16771 Page 78 Official Records July 11, 1939
Grantor: A. B. Chapman Estate, a corporation, and William Chapman, as Trustee of the trust created by the last Will and Testament

of Alfred Beck Chapman, deceased

Grantee: State of California:
Nature of Conveyance: Grant Deed
Date of Conveyance: June 9, 1939

C.S.B-1283

Consideration: \$10.00

Granted for:

Description:

That portion of the Rancho Santa Anita described in deed to A. B. Chapman Estate, recorded in Book 5108, page 172 of Official Records of Los Angeles County, lying westerly of a line parallel with and distant 25 feet Easterly, measured at right angles from the easterly line of Rosemead Boulevard, 55 feet wide, shown as East Pasadena Avenue on map of Tract No. 3707, recorded in Book 40, page 51 of Maps, records of said County.

Accepted by State of California July 29, 1939 Popled by G. Cowan July 21, 1939; compared by Stephens.

PLATTED ON INDEX MAP NO.

44 BY Woodley 11-14-39

PLATTED ON CADASTRAL MAP NO.

BY

PLATTED ON ASSESSOR'S BOOK NO.

65 BY Hubbard 12-29-39

CHECKED BY _ Knilpoll CROSS REFERENCED BY Rochhold 7-27-39

Recorded in Book 16697 Page 293 Official Records July 11, 1939

Grantor: Millie Zimmerman

State of California

Mature of Conveyance: Grant Deed Date of Conveyance: June 18, 1939

C.S.B-1283

\$10.00 Consideration:

Granted for:

A strip of land 25 feet wide, being the westerly 25 feet of Lot 1 ofTract No. 3707 as per map recorded in Book 40, page 51, of Maps, records of Los Angeles Description:

County.

Accepted by State of California June 29, 1939
Copied by G.Cowan July 21, 1939; compared by Stephens.

PLATTED ON INDEX MAP NO.

44BY Woodley 11-14-39

PLATTED ON CADASTRAL MAP NO.

PLATTED ON ASSESSOR'S BOOK NO.

65 BY Hubbard 12-29-39

CROSS REFERENCED BY Rochhold 7-27-39 CHECKED BY

Recorded in Book 16766 Page 115 Official Records July 11, 1939

Grantor: Bernard H. Meissen and Nellie A. Meissen Grantee: <u>Btate of California</u> Nature of Conveyance: Highway Deed Date of Conveyance: April 20, 1939

C.S.B-1254-2

\$1.00 Consideration:

Public Highway Purposes
That portion of Lots 23, 24 and 25 in Block 19 of
California Cooperative Colony Tract, as per map recorded in Book 21 at pages 15 and 16 of Miscellaneous Granted for: Description: Records in the office of the Recorder of said Los

Angeles County, described as follows:
A strip of land 20 feet wide, the west line of which is parallel with and distant 50 feet Westerly, measured at right angles from the center line of Lakewood Boulevard, shown on said map as an unnamed street, 60 feet wide, dividing Blocks 18 and 19 of said Tract. Accepted by State of California June 29, 1939 Copied by G. Cowan July 21, 1939; compared by Stephens.

PLATTED ON INDEX MAP NO.

33 BY Duryh Ourran 11-14-39.

PLATTED ON CADASTRAL MAP NO.

PLATTED ON ASSESSOR'S BOOK NO.

BY Kumball 5-9-40

CHECKED BY Kimball 387 CROSS REFERENCED BY Rockhold 7-27-39

Recorded in Book 16716 Page 288 Official Records July 11, 1939

Grantor: Clarylin G. Short and Halford D. Short

Grantee: State of California
Nature of Conveyance: Highway Deed
Date of Conveyance: May 11, 1939

C.S. B 1676

Consideration: \$1.00

Granted for:

Public Highway Purposes
A strip of land 10 feet wide, being the Easterly 10 feet of Lot 1 of W. F. Thorne's Hill Side Tract No. 2, as per map recorded in Book 10, page 113, of Description:

Maps, records of Los Angeles County.

Accepted by State of California June 29, 1939
Copied by G. Cowan July 21, 1939; compared by Stephens.

PLATTED ON INDEX MAP NO.

25 BY Fugh Ouran 10-19-39

PLATTED ON ASSESSOR'S BOOK NO. 188 BY Simball 1-2-40

PLATTED ON CADASTRAL MAP NO.

BY

CHECKED BY Kindle CROSS REFERENCED BY Rockhold 7-27-39

Recorded in Book 16760 Page 121 Official Records July 11, 1939

Grantor: Rose E. Clemens
Grantee: State of California
Nature of Conveyance: Highway Deed
Date of Conveyance: June 12, 1939 CF. 2085

Consideration: \$1.00

Granted for: Public Highway Purposes

Description: PARCEL 1: The Southwesterly 20 feet of Lot 23 of
Tract No. 6676 shown on map recorded in Book 98 at
pages 12 and 13 of Maps in the office of the Recorder of said Los Angeles County.

PARCEL 2: - Those portions of Lots 25 and 26 of Tract No. 6676 (shown on map recorded in Book 98 at pages 12 and 13 of Maps in the office of the Recorder of said Los Angeles County) described as a whole as follows:

Beginning at the most southerly corner of said Lot 26; thence Northwesterly along the southwesterly line of said Lot 26, 40 feet Northwesterly along the southwesterly line of said Lot 26, 40 feet to the most westerly corner thereof; thence Northeasterly along the northwesterly line of said Lot 26 to a line parallel with and distant 20 feet Northeasterly, measured at right angles from the southwesterly line of said Lot 26; thence southeasterly along said parallel line and the Southeasterly prolongation thereof, 70.00 feet; thence Easterly in a direct line to the intersection of the southeasterly line of said Lot 25, with a line parallel with and distant 30.00 feet Northeasterly, measured at right angles, from said southwesterly line of Lot 26 (and the Southeasterly prolongation thereof): thence Southwesterly, Westerly and Northwesterly longation thereof); thence Southwesterly, Westerly and Northwesterly along the boundary line of said Lot 25, to the point of beginning. Accepted by State of California June 29, 1939 Copied by G. Cowan July 21, 1939; compared by Stephens.

PLATTED ON INDEX MAP NO.

2/BY V.H. Brown 9-22.39

PLATTED ON CADASTRAL MAP NO.

BY

PLATTED ON ASSESSOR'S BOOK NO. 6/4 BY Hubbard 1-10-40

CHECKED BY Kindal CROSS REFERENCED BY Rockhold 7-26-39

Recorded in Book 16653 Page 381 Official Records July 11, 1939 Grantor: Hannibal G. York, Administrator of the Estate of Nellie G. Sturtevant, Deceased, pursuant to order of Superior Court made June 8, 1939, in matter of said Estate, a certified copy of which is attached hereto and made a part hereof (No. 140052)

Grantee: State of California

Grantee: State of California
Nature of Conveyance: Highway Deed
Date of Conveyance: June 8, 1939

Consideration: \$1.00

Granted for:

Public Highway Purposes
The southwesterly 20 feet of Lot 28 of Tract No.
5109 shown on map recorded in Book 91 at pages 61 Description:

to 63 inclusive, of Maps, in the office of the Recorder of said Los Angeles County.

Accepted by State of California July 10, 1939 Copied by G. Cowan July 21, 1939; compared by Stephens.

PLATTED ON INDEX MAP NO.

2/ B**Y** V.H. Bioux 9-22-39

C.F. 2085

PLATTED ON CADASTRAL MAP NO.

RY

PLATTED ON ASSESSOR'S BOOK NO.

573BY Hubbard 1-8-40

CHECKED BY

Kimbell CROSS REFERENCED BY Rockhold 7-26-39

Recorded in Book 16791 Page 8 Official Records July 11, 1939

Grantor: Lee R. Jordan and Thelma A. Jordan

Grantee: Los Angeles City High School District of Los Angeles
Nature of Conveyance: Grant Deed

County
Date of Conveyance: June 19, 1939

Consideration: \$10.00

Granted for:

Description:

The North 38 feet of the South 113.56 feet of Lot 53 of Tract No. 3722, as per map recorded in Book 40 Page 54 of Maps, in the office of the County Recorder of said County.

To: General and special city and county taxes

SUBJECT TO:

for the fiscal year 1939-1940;

Conditions, restrictions, reservations, rights of way and easements now of record, if any, Accepted by Board of Education June 29, 1939 Copied by G. Cowan July 24, 1939; compared by Stephens.

PLATTED ON INDEX MAP NO. 70%

BY H.B.R.

PLATTED ON CADASTRAL MAP NO.

PLATTED ON ASSESSOR'S BOOK NO.

--- BY

CROSS REFERENCED BY Rochhold 7-27-39 CHECKED BY

Recorded in Book 16653 Page 386 Official Records July 11, 1939 THE PEOPLE OF THE STATE OF CALIFORNIA, Acting by and through the Department of Public Works C.F. 2084

Plaintiff

No. 440106

vs. J. G. VOGET, as Executor of the Estate of Christine Barthman, deceased, et al Defendants

FINAL ORDER OF CONDEMNATION

NOW, THEREFORE, IT IS HEREBY ORDERED, ADJUDGED AND DECREED that the following-described parcels of land be and they are hereby condemned in fee simple absolute and become the property of the plaintiff for the uses and purposes set forth in said complaint, to wit: for a State highway, said land being situated in the County of Los Angeles, State of California, described as follows, to wit:

PARCEL NO. 1 - That portion of Lot 4 of Tract No. 1741, as per map recorded in Book 20, page 113, of Maps, in the office of the County Recorder of Los Angeles County, which lies Southeasterly of a line described as follows:

Beginning at a point in the Northeasterly line of said Lot 4, that is distant thereon 43.79 feet Northwesterly from the most easterly corner thereof; thence Southwesterly to a point in the Southwesterly line of said Lot 4, that is distant thereon 45.86 feet Northwesterly from the most southerly corner thereof.

Containing 1793 square feet. PARCEL NO. 3 - That portion of Lot 4 of Tract No. 1741, as per map recorded in Book 20, page 113, of Maps, in the office of the County Recorder of Los Angeles County, which lies Northwesterly of a line described as follows:

Beginning at a point in the Northeasterly line of said Lot 4, that is distant thereon 43.79 feet Northwesterly from the most easterly corner thereof; thence Southwesterly to a point in the Southwesterly line of said Lot 4, that is distant thereon 45.36 feet Northwesterly from the most southerly corner thereof.

Containing 3396 square feet. AND IT IS FURTHER ORDERED that a copy of this order and judgment be filed in the office of the County Recorder of the County of Los Angeles, State of California, and thereupon the property hereinabove described and the title thereto shall vest in the plaintiff in fee simple absolute.

The purpose of this condemnation is for the use of the People of the State of California and the public, as a right of way for

a State highway. This 8th day of June, 1939

ROBERT H. SCOTT, Presiding Judge of the Superior Court.

Copied by G. Cowan July 24, 1939; compared by Stephens.

PLATTED ON INDEX MAP NO.

PLATTED ON CADASTRAL MAP NO.

PLATTED ON ASSESSOR'S BOOK NO.

5/4 BY Hubbard 1-5-40

CROSS REFERENCED BY Rockhold 8-1-39 Kimball CHECKED BY

Recorded in Book 16719 Page 280 Official Records, July 12, 1939 COUNTY OF LOS ANGELES, a body cor-) No. 438-111 perate and politic,

Plaintiff,

CLAREMONT COLLEGES, a California corporation, et al.,

FINAL ORDER OF

CONDEMNATION

Defendants.)

NOW, THEREFORE, IT IS HEREBY ORDERED, ADJUDGED, AND DECREED that the real property described in the complaint on file herein and described in said interlocutory judgments heretofore entered be and the same is hereby condemned for public purposes, to-wit, public park purposes, to be known as Will Rogers Memorial Park, and that the plaintiff, COUNTY OF LOS ANGELES, a body corporate and politic, shall, and by this Final Order does, take, acquire, and have for said public purposes, the fee title in and to said real property, said real property being situated in the County of Los Angeles, State of California, and more particularly described as follows: as follows:

PARCEL 1:
Lot 22, Tract No. 1463, as shown on map recorded in Book
23, pages 10 and 11, of Maps, records of the County of Los Angeles.

PARCEL 2:

Lot 21, Tract No. 1463, as shown on map recorded in Book 23, pages 10 and 11, of Maps, records of the County of Los Angeles.

PARCEL 3:

Lot 20, Tract No. 1463, as shown on map recorded in Book 23, pages 10 and 11, of Maps, records of the County of Los Angeles.

PARCEL 4:

Lot 19, Tract No. 1463, as shown on map recorded in Book 23, pages 10 and 11, of Maps, records of the County of Los Angeles.

PARCEL

Lots 31 and 32, Block K, Tract No. 2536, as shown on map recorded in Book 26, pages 13 and 14, of Maps, records of the County of Los Angeles.

PARCEL 6:

Lots 29 and 30, Block K, Tract No. 2536, as shown on map recorded in Book 26, pages 13 and 14, of Maps, records of the County of Los Angeles.

DATED, Los Angeles, California, this 8th day of July, 1939.

WILLIAM J. PALMER Acting Presiding Judge of the Superior Court.

Copied by Houston July 24, 1939; Compared by Stephens.

PLATTED JN INDEX MAP NO. 26

BY Hugh Queran 10-5-39

PLATTED ON CADASTRAL MAP NO. ____ 908209 BY Drown 1-9-40

BY MOORE 3-14-40 PLATTED ON ASSESSORS BOOK NO. 93

CHECKED BY CROSS REFERENCED BY Rockhold 12-26-39 Recorded in Book 16772 Page 95 Official Records July 13, 1939

Grantor: James G. Cortelyou and Ella B. Cortelyou

Grantee: Hermosa Beach City School District of Los Angeles County

Nature of Conveyance: Quitclaim Deed

Date of Conveyance: June 23, 1939

Consideration: \$10.00

Granted for:

Lots 5 and 7 in Block 130 of Shakespeare, as per map recorded in Book 9 at Page 190 of Maps, in the Description:

office of the County Recorder of said County. Accepted by Board of Trustees June 29, 1939 Copied by G. Cowan July 25, 1939; compared by Stephens.

PLATTED ON INDEX MAP NO. 25 04

BY H.B.R.

PLATTED ON CADASTRAL MAP NO. 66.26 BY

PLATTED ON ASSESSOR'S BOOK NO. ___/59

BY J. Wildon 11-15-40

CHECKED BY Kimball

CROSS REFERENCED BY Rockhold 8-1-39

Recorded in Book 16789 Page 29 Official Records July 13, 1939 Grantor: James G. Cortelyou and Ella B. Cortelyou Grantee: Hermosa Beach City School District of Los Angeles County Nature of Conveyance: Grant Deed Date of Conveyance: June 21, 1939

\$10.00 Consideration:

Granted for:

Description:

Lots 9, 11, 13, 15, 17, 25, 27 and 29 in Block 129; Lots 1, 3, 9, 11, 13, 15, 17, 19, 21, 23, 25, 27, 29, 4, 6, 8, 10, 16, 18, 22, 24, 26, 28, and 30 in

Block 130; Lots 1, 2, 3, 4, 5, 6, 7, 8, 9, 10, 11 in Block 131; Lot 13 in Block 111;

of Shakespeare as per map recorded in Book 9, Page 190 of Maps, in the office of the County Recorder of said County.

This conveyance is made subject to all unpaid taxes or

assessments of record.

EXCEPTING from Lot 13 in Block 111 that portion within the lines of Lot 1 in Block 1 of Hermosa Terrace Annex as per map recorded in Book 11 Page 21 of Maps, and also EXCEPTING from Lot 13 in Block 111 that portion lying South of the South line of Lot "C" of the Carnation Villa Tract as per map recorded in Book 7 Page 42 of Maps.

Accepted by Board of Trustees June 29, 1939 Copied by G. Cowan July 25, 1939; compared by Stephens.

PLATTED ON INDEX MAP NO. 25%

BY H.B.R.

PLATTED ON CADASTRAL MAP NO. 600.65 $\mathbf{B}\mathbf{Y}$

PLATTED ON ASSESSOR'S BOOK NO. /59 BY J. W/Son 4-15- 40

CHECKED BY Jumball CROSS REFERENCED BY Rockhold 8-1-39 Recorded in Book 16778 Page 99 Official Records July 14, 1939 Grantor: West Coast Bond and Mortgage Company, a corporation

Grantee: San Marino City School District Nature of Conveyance: Grant Deed Date of Conveyance: May 18, 1939

Consideration: \$10.00

Granted for:

That portion of the Northwest quarter of the Northwest quarter of Section 1, Township 1 South, Range 12 West, Description: S.B.&M., described as follows:

Beginning at the northeast corner of the land described in the deed to San Marino City School District of the County of Los Angeles, recorded in Book 10363 at Page 179, Official Records of said County; thence Westerly 318.61 feet, more or less, to the Northwest corner of the land described in said deed; thence Southerly along the Westerly line of the land described in said deed and along the Westerly line of the land described in the deed to said School Dis-Westerly line of the land described in the deed to said School District recorded in Book 9573, Page 204 of said Official Records, 310.40 feet, more or less, to the Southwesterly corner of the land described in the last mentioned deed; thence Westerly along the prolongation of the Southerly line of the land described in the last mentioned deed, 15 feet to the Easterly line of Del Mar Avenue as shown on the map of Tract No. 11267, recorded in Book 200, Pages 1, 2 and 3 of Maps, in the office of the County Recorder of said County; thence Northerly along said Easterly line 340.40 feet, more or less, to the North line of said Section 1; thence Easterly along said Section line 333.61 feet, more or less, to a point distant Northerly 30 feet at right angles to said Section line from the point of beginning; thence Southerly 30 feet to the point of beginning.

SUBJECT TO: -SUBJECT TO:

1st: General and Special County and City taxes for the fiscal

year 1939-40, a lien but not yet payable. 2nd: Flood Control easement of record. Accepted by Board of Trustees June 7, 1939 Copied by G. Cowan July 26, 1939; compared by Stephens.

PLATTED ON INDEX MAP NO. 44 %

BY H.B.R.

PLATTED ON CADASTRAL MAP NO.

PLATTED ON ASSESSOR'S BOOK NO. 707

BY Kuntall 4-11-40

CHECKED BY Kimball

CROSS REFERENCED BY Rochhold 8-1-39

Recorded in Book 16734 Page 251 Official Records July 15, 1939 Grantor: Betty Heartwell and Berrows Heartwell

Grantee: Long Beach City School District of Los Angeles County Nature of Conveyance: Grant Deed Date of Conveyance: July 1, 1939

Consideration: \$10.00

Granted for:

Lots No. 456 and 457, Tract No. 5134, as per Map recorded in Book 58, Pages 19-20 of Maps, in the Office of the County Recorder of said County. Description:

SUBJECT TO: Conditions, restrictions and reservations of record. Accepted by Long Beach City School District July 10, 1939 Copied by G. Cowan July 27, 1939; compared by Stephens.

PLATTED ON INDEX MAP NO. 30 %

BY H.B.R.

PLATTED ON CADASTRAL MAP NO.

BY

PLATTED ON ASSESSOR'S BOOK NO. 4-17 BY La Rouche 4-23-40

CHECKED BY June 1 CROSS REFERENCED BY Rockhold 8-1-39 Recorded in Book 16699 Page 373 Official Records July 15, 1939 Grantor: F. M. Guess and Adeline Anna Guess Grantee: El Monte Union High School District

Nature of Conveyance: Grant Deed Date of Conveyance: June 21, 1939

Consideration: \$10.00

Granted for:

Description: Lot 3 of Tract 1812 as per map recorded in Book 20
Page 193 of Maps, Records of said County.
Accepted by El Monte Union High School District July 1, 1939
Copied by G. Cowan July 27, 1939; compared by Stephens.

PLATTED ON INDEX MAP NO.44%

PLATTED ON CADASTRAL MAP NO. 14/B265 BY BJ. Reynolds 10-3-39

PLATTED ON ASSESSOR'SBOOK NO. __727 BY Moore 2-7-40

CHECKED BY

CROSS REFERENCED BY Rockhold 8-1-39

Recorded in Book 16793 Page 36 Official Records July 15, 1939

Grantor: Jennie W. Orr

Grantee: Los Angeles City High School District of Los Angeles County Nature of Conveyance: Grant Deed Date of Conveyance: May 29, 1939

\$10.00 Consideration:

Granted for:

Lot 49, Tract 3722, as per map recorded in Book 40, Page 54 of Maps, in the Office of the County Recorder of said County. Description:

Accepted by Board of Education June 26, 1939

Copied by G. Cowan July 27, 1939; compared by Stephens.

PLATTED ON INDEX MAP NO. 704

BY H.B.R.

PLATTED ON CADASTRAL MAP NO.

 $\mathbf{B}\mathbf{Y}$

PLATTED ON ASSESSOR'S BOOK NO.

Miniball CROSS REFERENCED BY Rockhold 8-8-39 CHECKED BY

Recorded in Book 16791 Page 84 Official Records July 19, 1939 Grantor: Home Owners' Loan Corporation

Pomona City School District of Los Angeles County

Nature of Conveyance: Grant Deed Date of Conveyance: June 29, 1939 Consideration: \$10.00

Granted for:

Description: The South 50 feet of the South 175 feet of the

property described as follows:

The West one-half of the Northwest one-quarter of Block 193 of the Pomona Tract, as per map recorded in Book 3, Pages 96 and 97 of Miscellaneous Records of said County.

EXCEPT the South 2 acres thereof.

SUBJECT TO: General and special taxes, including levies for improvement districts, conditions, covenants, restrictions, reservations, rights-of-way, easements, excumbrances and liens of record, if any.
Accepted by Pomona City School District June 14, 1939

Copied by G. Cowan July 28, 1939; compared by Stephens.

PLATTED ON INDEX MAP NO. 49 4

BY 4.8.R.

PLATTED ON CADASTRAL MAP NO.

RY

PLATTED ON ASSESSOR'S BOOK NO. 797

BY Kunball 4-29-40

Thirball CROSS REFERENCED BY Rockhold 8-8-39 CHECKED BY

Recorded in Book 15740 Page 282 Official Records May 10, 1934 471/399

On December 16, 1937, in Department 25 of the Superior Court of the State of California, in and for the County of Los Angeles, Hon. Elliot Craig, Judge presiding, the following proceedings were had, to-wit:

NO. 164921

IN THE MATTER OF THE ESTATE OF ORDER SETTLING FINAL ACCOUNT AND ANNIE KING, DECEASED FOR DISTRIBUTION

The final account and petition for distribution herein of Ben H. Brown, administrator of the estate of said deceased, by Everett W. Mattoon, County Counsel, coming on regularly this 16th day of December, 1937, for hearing and settlement by the Court, notice thereof having been duly given as required by law, and no person appearing to except to or contest said account or petition, the Court, after hearing the evidence, settles said account and orders distribution of said estate as follows: It is Ordered, Adjudged and December by the Court that due and legal notice to conditions have and Decreed by the Court that due and legal notice to creditors has been given; the said administrator has in his possession, belonging to said estate, after deducting the credits to which he is entitled, including therein the statutory commissions and fees to said administrator and said Attorney in the sum of \$125.13 each, a balance of \$1773.14, of which \$973.14 is in cash, and the remainder consists of the property hereimafter described at the value of the appraisement, and that said account be allowed and settled accordingly; that the heirs of said deceased are unknown, and that the aforesaid cash, and the property hereinafter described, and all other property belonging to said estate, whether described herein or not, be distributed to the State of California.

The property of said estate, hereby distributed, so far as the same

is known, is described as follows: Cash as aforesaid:
Lot 83, Tract 2372, in the County of Los Angeles, State of
California, as per map recorded in Book 26, Page 22 of Maps,
Records of said County.

The foregoing Instrument is a correct copy of the original as the same appears of record. Attest Feb. 1, 1938 L. E. Lampton, County Clerk and Clerk of the Superior Court in and for the County of Los (Superior Court Seal) Angeles, State of California.

By L. Barthels, Deputy Copied by G. Cowan July 31, 1939; compared by Stephens.

PLATTED ON INDEX MAP NO. 29 %

BY H.B.R.

PLATTED ON CADASTRAL MAP NO.

PLATTED ON ASSESSOR'S BOOK NO. 6/7

BY Moore 4-2-40

CHECKED BY V. WISon CROSS REFERENCED BY Richfold 8-8-39

Recorded in Book 4473 Page 220 Official Records Nov. 17, 1925 Grantor: The American Home Buyers and Investment Company, a corp. Willowbrook Grammar School District Grantee: Nature of Conveyance: Grant Deed

Date of Conveyance: October 5, 1925 Consideration: \$10.00

Granted for:

Lot 24 of Tract 4360 in the County of Los Angeles, State of California, as per map recorded in Book 65 Page 24 of Maps, in the office of the County Recorder of said Description:

County. Subject, however, to the condition that no building shall be erected or maintained within 75 feet of the front property line of said let bordering on a street that shall cost or be reasonably worth less than the sum of \$1500.00, and to the condition that the said real property shall not be occupied or used by any person of

any race other than the Caucasian race. These conditions shall continue and including the year 1950. Upon the violation of either of these conditions, the title to said real property shall ipso factorevert to and become vested in the grantor herein, its successors or assigns. In Witness Whereof, The said party of the first part has caused its corporate name and seal to be affixed by its President and Secretary thereunto, duly authorized this 5th day of October, 1925.

Copied by G. Cowan July 31, 1939; compared by Stephens.

PLATTED ON INDEX MAP NO. 26 4

BY H.B.R.

PLATTED ON CADASTRAL MAP NO.

BY

PLATTED ON ASSESSOR'S BOOK NO. 146

BY V. Wilson #-16-40

CHECKED BY Minbell CROSS REFERENCED BY Robbold 8-1-39

Recorded in Book 16806 Page 1 Official Records July 20, 1939

Grantors: A. M. Dunn and Myrtle M. Dunn

C.S. 8-1410 - Not Alled -

Grantee: County of Los Angeles
Nature of Conveyance: Grant Deed.

Date of Conveyance: July 7, 1939 Consideration: \$147,150.00

Jail Form - Dunn Ranch-Scorch #1-1

Granted for:

Description: That portion of the Rancho San Francisco, as shown on map recorded in Book 1, Pages 521 and 522, of Patents, records of the County of Los Angeles; that portion of Lot 1, fractional Section 1, Township 4 North, Range 17 West, S.B.M; and that portion of fractional Section 36, Township 5 North, Range 17 West, S.B.M., all within the following described boundaries:

Beginning at the northeast corner of the northwest quarter of the southwest quarter of the North-east quarter of said Section 36; thence easterly along the northerly line of the southwest quarter of the northeast quarter of said last mentioned section, and easterly along the northerly line of Lot 1, said last mentioned section, to the westerly line of the parcel of land 150 feet in width of the Southern California Edison Company as described in Parcel 2 of the deed to Myrtle M. Dunn, recorded in Book 6635, page 178, Official Records of said county; thence southerly along said westerly line to the northerly line of above mentioned Rancho San Francisco; thence along said northerly ranche line South 80°29'30" East to the most easterly corner of Parcel 1 as described in above deed to Myrtle M. Dunn, being a point in said rancho line which is easterly thereon 11,916.07 feet from Station 10 in the exterior boundary of said rancho; thence South 71°03' West 497.72 feet; thence South 10°15'40" E. 425.44 feet; thence S. 0°15'40" E. 1389.69 feet; thence S. 41°56'20" M. 644.50 feet; thence S. 14°20'25" E. 536.37 feet; thence S. 33°39'35"W. 531.29 ft; thence S. 30°31'50"W. 387:31 ft; thence N. 89°30'15"W. 131.29 ft; thence S. 41°40'05"W. 2551:70 feet; thence S. 50°05'25"E. 932.06 ft; thence South 17°11' E. 1413.87 feet; thence S. 25°31'30" E. 1140.76 ft; thence N. 65°16'40" W. 621.80 ft; thence N. 89°54'05" W. 1174.37 ft; thence N. 65°16'40" W. 621.80 ft; thence S. 51°10'30" W. 233.77 ft; thence N. 89°54'15" W. 2052-91 ft; thence N. 32°37'35"W. 240.96 ft; thence N. 54°46'50"W. 233.77 ft; thence N. 89°54'105" W. 225.90 ft; thence S. 51°10'30" W. 233.77 ft; thence N. 89°54'105" W. 225.90 ft; thence S. 51°10'30" W. 233.77 ft; thence N. 89°54'105" W. 225.90 ft; thence S. 51°10'30" W. 233.77 ft; thence N. 80°54'55" W. 26°56'35" W. 298.68 ft; thence N. 54°37'05"W. 288.96 feet; thence N. 51°55" W. 298.68 ft; thence N. 54°37'05"W. 288.96 feet; thence N. 51°55" W. 298.68 ft; thence N. 54°37'05"W. 288.96 feet; thence N. 51°55" W. 298

45"W. 152.13 ft; thence S. 62°52'50" W.257.20 ft; thence S. 80°11'10"W. 182.69 ft; thence N.87°30'50" West 405.45 ft; thence N.21°19'50"W. 216.53 ft; thence N.53°04'35" W. 192.94 ft; thence N. 60°09'50"W.410.14 ft; thence South 66°19'30" W. 339.42 ft; thence S. 64°W. 202.66 ft; thence S.73°12'50"W. 170.38 ft; thence S.77°37'W. 159.94 ft; thence N.85°35'W.72.52 + feet to the northeasterly line of the California Highway Commission, recorded in Book 11820, page 86, Official Records of said county; thence North 27°41' West along said Northeasterly line 101.17 feet to the beginning of a curve concave to the southwest, tangent to said last mentioned course, and having a radius of 330 feet; thence northwesterly along said curve 162.13 feet; thence N.55°50'W. along said northeasterly line to the northeasterly line of the 100 foot strip of land described in deed to the State of Cahifornia for State Highway, recorded in Book 10314, page 90, Official Records of said county; thence northwesterly along said last mentioned northeasterly line and northerly along the easterly line of said last mentioned strip of land to the first intersection thereof with the easterly line of above mentioned certain 60 foot road vacated; thence northerly along said last mentioned easterly line to said easterly line of the 100 foot strip of land; thence northerly along said last mentioned easterly line to the southerly line of the north half of the NW quarter of the SW quarter of the NE quarter of above mentioned Section 36; thence easterly along said southerly line to the easterly line of said north half; thence northerly along said last mentioned easterly line to the point of beginning.

Excepting therefrom that portion thereof within that certain 150 foot strip of land described in Parcel 2 of a deed to the Southern California Edison Company, recorded in Book 6683, page 16, Official Records of said county.

Subject to the following:

1. General and special taxes for the fiscal year 1939-40.

2. Rights and reservations affecting Lot 1, Section 1, set forth in Patent from United States of America to Hattie W.Madden, recorded June 20, 1922 in Book 1207, Page 94 of Patents, as follows:

Subject to any vested and accrued water rights for mining, agricultural, manufacturing, or other purposes, and rights to ditches and reservoirs used in connection with such water rights as may be recognized and acknowledged by the local customs, laws, and decisions of courts;

And there is reserved from the lands hereby granted a right of way thereon for ditches or canals constructed by the

authority of the United States of America.

3. An easement for pole lines, towers and incidental purposes over a portion of said real property as granted to the Edison Electric Company, a corporation, by deed recorded in Book 2665, Page 147 and in Book 3328, Page 75 of Deeds, records of Los Angeles County.

4. An easement for pipe lines, pole lines and incidental purposes over a portion of said real property as granted to the Midway Gas Company, a corporation, by deed recorded in Book 4920, Page 120, Book 4957, Page 91 and Book 5090, Page 173, of Deeds,

records of Los Angeles County.

5. Right of way to lay, construct, maintain, operate and remove one line of pipe over and across a portion of said real property, together with the right of ingress and egress to and from the same as granted to Los Angeles Midway Pipe Line Company, a corporation, by deed recorded in Book 3812, Page 186,Official Records of Los Angeles County. Said deed also grants a right of way to construct, maintain and operate a telephone and telegraph line under, upon, over and/or across a portion of said real property.

6. The right to lay down and construct pipes and other conduits for the transportation and distribution of gas or oil and

incidental purposes over, under and along a portion of said real property as granted to the Midway Gas Company, a corporation, by deed recorded in Book 5169, Page 243 of Deeds, records of Los Angeles County. By deed recorded in Book 3828, Page 56, Official Records of Los Angeles County, said Midway Gas Company transferred and assigned to Los Angeles Midway Pipe Line Company, a corporation, the right to lay one oil pipe line for the transportation of oil through and along said right of way.

7. Easement for road and highway purposes over those portions of the boroin described property included within the boun

tions of the herein described property, included within the boundary lines of the 100 foot strip of land described in the deed from A. M. Dunn and wife to the State of California, recorded in Book 10254, Page 132, Official Records and re-recorded in Book 10314, Page 90, Official Records.

8. An easement for pole lines and incidental purposes over and across that portion of the east half of Section 36, Township 5 North, Range 17 West, S.B.M., lying within the boundary lines of the 100 foot strip of land described in the deed to the State. of California, recorded in Book 10254, Page 132, Official Records and re-recorded in Book 10314, Page 90, Official Records, as reserved by the Southern California Telephone Company, a corporation, in the deed recorded December 16, 1930, in Book 10532, Page 114, Official Records.

9. The effect of a map recorded in Book 21, Pages 9 to 14, Records of Surveys, made by R. E. Needham, Licensed Surveyor, purporting to show the true location of the northerly and north-

westerly boundary line of the Rancho San Francisco.

10. Right from time to time to lay, construct and maintain lines for pipe for transportation and distribution of petroleum and other mineral oils, gas and water, or any thereof, and for males and incidental numbers with the right of increase and poles and incidental purposes, with the right of ingress and egress over a portion of said real property as granted to General Pipe Line Company of California by deed recorded February 28, 1931, in Book 10741, Page 24, Official Records of Los Angeles County.

An agreement dated November 9, 1931, executed by and 11. between A. M. Dunn, Myrtle M. Dunn, his wife, and Southern California Edison Company, Ltd., formerly Southern California Edison Company, a corporation, Southern Fuel Company, a Delaware corporation, Southern California Construction Company and Belyea Transportation/Company recorded December 3, 1932, in Book 11871, Page 327 Official Records, wherein A.M. Dunn and Myrtle M. Dunn, his wife, consented to and approved of the laying, maintaining, using, repairing, replacing and/or removing of a pipe line over a portion of said real property and giving said Southern Fuel Company, its successors and assigns, reasonable means of ingress and egress to and from said pipe line across said portion of said property of said A. M. Dunn and Myrtle M. Bunn as necessary for said purposes.

12. Right from time to time to lay, construct, replace, main tain, operate and remove a single line of pipe with right of ingress and egress over a portion of said property as granted to General Pipe Line Company of California, a corporation, by deed recorded August 21, 1935, in Book 13566, Page 245, Official Records of Los Angeles County. The rights and privileges of the General pipe Line Company of California, a corporation, under said deed agreement have since been conveyed to the General Petroleum Corporation of California, a corporation, by assignment re-corded July 31, 1937, in Book 15176, Page 107, Official Records of Los Angeles County.

13. Right of Way to lay, construct and maintain pipe line for transportation of gas over and along a portion of said real property as granted to Southern California Gas Company, a corporation, by deed recorded August 7, 1937, in Book 15115, Page 262 of Official Records of Los Angeles County.

Right of way to construct and maintain pipe line for transmission of gas over a portion of said real property as granted by A. M. Dunn and Myrtle M. Dunn to Southern California Gas Company, a corporation, by deed recorded January 24, 1939, in Book 16310, Page 228 of Official Records of Los Angeles County.

15. Easements for telephone and telegraph wires, poles and appurtenances as conveyed by deeds recorded in Book 4133, Page 127 of Deeds, Book 4133, Page 131 of Deeds, Book 4108, Page 233 of Deeds and Book 10011, Page 321 of Official Records, all in the office of the County Recorder of Los Angeles County.

From and after the execution, delivery and acceptance of this deed that certain contract of lease between the parties bereto

deed, that certain contract of lease between the parties hereto dated the 3rd day of May, 1938, as modified by modification of lease dated January 24, 1939, covering the property described herein shall cease and terminate.

Accepted by Board of Supervisors July 11, 1939, Minute Book No. 252,

Copied by Hilliker July 31, 1939; compared by Stephens.

1. H. Brown 11-9-39 17 05.

PLATTED ON INDEX MAP NO.

BY

PLATTED ON CADASTRAL MAP NO.

H. Woodley 6-3-40

PLATTED ON ASSESSOR'S BOOK NO.377

377 Julium

CHECKED BY 382 Philips CROSS REFERENCED BY Rockhold 10-24-39

Recorded in Book 16770 Page 190 Official Records July 21, 1939 Grantor: Freeze Albertson and Appa M. Albertson and Frances B. Dicks Grantee: Los Angeles City School District of Los Angeles County Nature of Conveyance: Grant Deed

Date of Conveyance: June 26, 1939

Consideration: \$10.00

Granted for: Description:

PARCEL 1: - The Westerly part of the Tract of land allotted to Pio Pico, in partition Case No. 5021,

lotted to Pio Pico, in partition Case No. 5021,
17th Judicial District, bounded as follows:
Beginning at the intersection of the South line of said allotment with the Easterly line of San Julian Street; running thence Easterly along the Southerly line of said Lot, it being also the Northerly line of Lot 10 of the Eberle Tract, as per map recorded in Book 4,
Page 36 of Maps, Records of said County, 131.7 feet to the Northeasterly corner of said Lot 10; thence North 30°43' East along the prolongation of the line dividing said Lot 10 from Lot 1 of said Eberle Tract. 60 feet, more or less, to the Northerly line of said allot-Tract, 60 feet, more or less, to the Northerly line of said allotment of Pio Pico; thence Westerly along the Northerly line of said allotment to the Easterly line of San Julian St.; thence Southerly along the Eastery line of said Street, 60 feet, more or less, to the

point of beginning; and

PARCEL 2: - Part of the 445/1000 acre tract of land
allotted to Maria 41 de Altamarino by the final decree of partition had in Case No. 5021 of the District Court, described as follows:

Beginning at the intersection of the Northerly line of said Tract with the Westerly line of San Pedro St., 90 feet wide, as shown on map of Eberle Tract, as per map recorded in Book 4, Page 36 of Maps, said intersection being 310.83 feet, more or less, Southerly from the intersection of said line of San Pedro Street with the Southerly line of Pico St., 60 feet wide; thence along said line of San Pedro Street, 60.39 feet to the Southerly line of said Tract; thence along said last mentioned line N. 55 45' W. 260.87 feet, more or less, to the Easterly line of San Julian St.; thence Northerly along said line of San Julian St.; thence S. 35 45' E. 258.31 feet, more or less, to the point of beginning; except therefrom that portion of said property lying Easterly of the Northerly prolongation of the Easterly line of Lot 10 of Eberle Tract, as per map recorded in Book 4, Page 36 of Maps, Eberle Tract, as per map recorded in Book 4, Page 36 of Maps, E-32 Records of said County.

SUBJECT TO general and special county and city taxes for 1939-1940, a lien not yet payable. Accepted by Board of Education July 17, 1939 Copied by G. Cowan August 1, 1939; compared by Stephens.

PLATTED ON INDEX MAP NO. 304

BY H.B.R.

PLATTED ON CADASTRAL MAP NO.

BY

PLATTED ON ASSESSOR'S BOOK NO. 26 BY Hubbard 3-29-40

CHECKED BY J. W./Son

CROSS REFERENCED BY Rockhold 8-8-39

Grantor: Emery Albertson and Anna M. Albertson, and Frances B. Dicks Grantee: Los Angeles City High School District of T. Anna B. Dicks Recorded in Book 16762 Page 204 Official Records July 21, 1939

Grantee: Los Angeles City High School District of Los Angeles County Nature of Conveyance: Grant Deed Date of Conveyance: June 26, 1939

Consideration: \$10.00

Granted for:

Part of the 445/1000 acre tract of land allotted to Description:

Maria O. de Altamarino, by the final decree of partition had in Case We. 5021 of the District Court,

described as follows:

Beginning at the intersection of the Northerly line of said Tract with the Westerly line of San Pedro Street, 90 feet wide, as shown on map of Eberle Tract, as per map recorded in Book 4, Page 36 of said Map Records, said intersection being 310.83 feet, more or less, Southerly from the intersection of said line of San Pedro Street with the Southerly line of Pico Street, 60 feet wide; thence along said line of San Pedro Street, 60.39 feet to the Southerly line of said Tract; thence along said last mentioned line North 55°45' West 260.87 feet, more or less, to the Easterly line of San Julian-Street; thence Northerly along said line of San Julian Street, 60.39 feet; thence South 55°45' East 258.31 feet, more or less, to the point of

beginning.

EXCEPT therefrom that portion of said property lying Westerly of the Northerly prolongation of the Easterly line of Lot 10 of Eberle Tract, as per map recorded in Book 4, Page 36 of Maps, Records of said County.

SUBJECT TO general and special county and city taxes for 1939-

1940, a liem mot yet payable. Accepted by Board of Education July 17, 1939 Copied by G. Cowan August 1, 1939; compared by Stephens.

PLATTED ON INDEX MAP NO. 304

BY H.B.R

PLATTED ON CADASTRAL MAP NO.

BY

LATTED OF ASSESSOR'S BOOK NO.

26BY Hubbard 3-29-40

CHECKED BY J. Wilson CROSS REFERENCED BY Rockhold 8-8-39

Recorded in Book 16768 Page 207 Official Records July 21, 1939

Grantor: John B. Ledoux and Georgina Ledoux
Grantee: Metropolitan Water District of Southern California
Nature of Conveyance: Grant Deed (1404-188-1 and 1404-188-1a)
Date of Conveyance: June 30, 1939

\$10.00 Consideration:

Granted for:

That portion of the Original De Soto Tract, in the Description:

Rancho San Jose, in the County of Los Angeles, State of California, more particularly described as follows: Beginning at the Northeasterly corner of Tract No. 6654, as per map recorded in Book 113, pages 43 and 44 of Maps; thence along the Westerly line of Firey evenue N. 17030' E., 776.40 feet, more or less, to the most Southerly corner of the land described in the deed

to Winfield S. Romick and wife, recorded in Book 542, page 359, Official Records; thence along the Southerly line of said land of Romick, N. 72°33' W., 1325.08 feet to the Westerly line of said DeSoto Tract; thence along said Westerly line S. 32°7'15" W. to the Northwesterly corner of said Tract No. 6654; thence along the Northerly line of said Tract, S. 72°26' E, 1508.37 feet to the point of beginning.

Containing 25.07 acres, more or less.

Subject to easements and rights of way of record

Subject to easements and rights of way of record. Accepted by Metropolitan Water District July 14, 1939 Copied by G. Cowan August 1, 1939; compared by Stephens.

PLATTED ON INDEX MAP NO. 49 th

BY H.B.R.

PLATTED ON CADASTRAL MAP NO.

PLATTED ON ASSESSOR'S BOOK NO. 785

CHECKED BY J. WILSON

CROSS REFERENCED BY Rockhold 8-8-39

Recorded in Book 16812 Page 3 Official Records July 21, 1939 Grantor: Joseph Smith and Orina E. Smith
Grantee: Metropolitan Water District of Southern California
Nature of Conveyance: Grant Deed (1404-18B-5 and 1404-18C-1) Date of Conveyance: May 11, 1939

Consideration: \$10.00 C.S. B-1101

Granted for:

Lots 29 and 88 of Tract No. 6654, in the County of Los Angeles, State of California, as per map recorded in Book 113, pages 43 and 44 of Maps. Containing 2 700 and 1 and 1 and 1 and 2 700 and 1 and Description: taining 0.302 acres, more or less.

Subject to rights of way and easements of record. Accepted by Metropolitan Water District July 14, 1939 Copied by G. Cowan August 1, 1939; compared by Stephens.

PLATTED ON INDEX MAP NO. 49°

BY H.B.R.

PLATTED ON CADASTRAL MAP NO.

PLATTED ON ASSESSOR'S BOOK NO. 785

BY This face

CHECKED BY J. WISon CROSS REFERENCED BY Rockhold 8-8-39

Recorded in Book 16748 Page 248 Official Records July 21, 1939 George Weigele, Sr., also known as Ernest George Weigele Sr., and Alma Weigele

Grantee: Metropolitan Water District of Southern California
Nature of Conveyance: Grant Deed (1404-18B-7)
Date of Conveyance: July 8, 1939
Consideration: #10.00

\$10.00 Consideration:

C.S.B-1101

Granted for:

Lot 87 of Tract No. 6654, in the County of Los Description:

Angeles, State of California, as per map recorded in Book 113, pages 43 and 44 of Maps.

Containing 0.145 acres, more or less.

Subject to rights of way and easements of record.

Accepted by Metropolitan Water District July 14, 1939

Copied by G. Cowan August 1, 1939; compared by Stephens

PLATTED ON INDEX MAP NO. 49 %

BY H.B.R.

PLATTED ON CADASTRAL MAP NO.

PLATTED ON ASSESSOR'S BOOK NO. _785

CHECKED BY Wilson CROSS REFERENCED BY Rockhold 8-8-39

Recorded in Book 16711 Page 377 Official Records July 20, 1939

Grantor: La Canada Irrigation District

Mr. W. M. Moselle - Grantee: Nature of Conveyance: Quitclaim Deed Date of Conveyance: July 5, 1939

Consideration: \$20.34

Granted for:

Lot No. 20 of Tract No. 6263, in the County of Los Angeles, State of California, as per Map Description:

recorded in Book No. 65 on Page 94, of Maps,

Records of said County.

Copied by G. Cowan July 31, 1939; compared by Stephens.

PLATTED ON INDEX MAP NO.512k

PLATTED ON CADASTRAL MAP NO. _ 1898217 ok BY Drown 12-4-39

PLATTED ON ASSESSOR'S BOOK NO. 306 OK BY

CHECKED BY Kimbal

CROSS REFERENCED BY Rochhold 8-8-39

Recorded in Book 16759 Page 223 Official Records July 20, 1939 Anne Lee Carrico and William Joseph Carrico, children and only heirs at law of Elizabeth Carrico, Deceased Grantee: Metropolitan Water District of So. Calif.

Nature of Conveyance: Permanent Easement (1413-20-1)

Date of Conveyance: June 24, 1939

(CONSENT SIGNED BY \$10.00 C.5.B-1288 Consideration:

Granted for:

Pipe Line Purposes GEORGE W. TUBB)
That portion of Lot 227 of Tract No. 848, in the Description: County of Los Angeles, State of California, as per map recorded in Book 16, pages 90 and 91 of Maps, Records of said County, more particularly described

as

Beginning at a point in the Southeast line of said Lot 227, said point being disant 51.92 feet Easterly South 44°56'15" West, along said Southeast line from the most Easterly corner of said Lot, said point of beginning being the intersection of said Southeast line with a circular curve, concave Westerly, the radius of said curve at said point of beginning bearing South 72°53'59" East, and the length of said radius being 207.5 feet; thence Northerly along said curve, a distance of 37.61 feet, more or less, to a point in the North line of said Lot 227, said last-named point being distant 28.93 feet, Westerly along said North line from the most Easterly corner of said Lot; thence Westerly along said North line a distance of 15.12 feet, to the intersection thereof with a circular curve, concave Westerly, said curve having a radius of 192.5 feet, said concave Westerly, said curve having a radius of 192.5 feet, said curve being concentric with the curve previously described herein; thence Southerly along said curve of 192.5 feet radius, a distance of 67.52 feet, more or less, to a point in the Southeast line of said Lot 227; thence North 44°56'15" East, 38.68 feet, more or less, to the point of beginning.

Containing 0.015 acres, more or less.
Subject to easements and rights of way of record.
Grantee agrees to restore existing fence now located on said premises to its present condition, upon completion of its construction work.

Accepted by Metropolitan Water District July 14, 1939 Copied by G. Cowan July 31, 1939; compared by Stephens.

PLATTED ON INDEX MAP NO. 28 %

BY H.B.R.

PLATTED ON CADASTRAL MAP NO.

PLATTED ON ASSESSOR'S BOOK NO. 3/5 OK BY Kaller 2-13-40

CHECKED BY Kimball CROSS REFERENCED BY Rockhold 8-8-39.

Recorded in Book 16756 Page 254 Official Records July 24, 1939 Grantor: John F. Bartlett and Edith A. Bartlett

Grantee: State of California
Nature of Conveyance: Highway Deed
Date of Conveyance: July 11, 1939 Highway Deed

C.S.B-1515-3

Consideration: \$1.00

Public Highway Purposes
A strip of land 25 feet wide, being the Westerly 25 feet of the South 50 feet of the North 1040 feet of Lot 339 of Tract No. 1000, as shown on map thereof recorded in Book 19, pages 1 to 34 inclusive, of Maps, in the office of the County Recorder of said Los Angeles County Description:

Los Angeles County.

It is understood that the State of California may, at its option, divide said public highway by the construction of a central strip and the undersigned hereby consent to same. Accepted by State of California July 19, 1939 dividing. Copied by G. Cowan August 3, 1939; compared by Stephens.

PLATTED ON INDEX MAP NO.

55 BY V.H. Brunk 11-29-39

PLATTED ON CADASTRAL MAP NO.

BY

PLATTED ON ASSESSOR'S BOOK NO. 67/

BY Moore 2-1/40

Minball CROSS REFERENCED BY Rockhold 12-1-39 CHECKED BY

Recorded in Book 16745 Page 299 Official Records July 24, 1939

Emma Rae Jones Grantor:

C.S.B-1515-1

Grantee: State of California
Nature of Conveyance: Highway Deed
Date of Conveyance: June 30, 1939

\$1.00 Consideration:

Granted for:

Description:

anted for: Public Highway Purposes
scription: A strip of land 10 feet wide, being the Easterly
10 feet of the Westerly 50 feet of Lot 1 in Section
28 of Subdivision No. 1 of the property of the
Porter Land & water Company, as shown on map thereof
recorded in Book 31 at pages 3 to 6, inclusive, of
Miscellaneous Records in the office of the County
Recorder of said Los Angeles County.

Said right of way above described consists of 0.149 acre more or

less.

Accepted by State of California July 18, 1939 Copied by G. Cowan August 3, 1939; compared by Stephens.

PLATTED ON INDEX MAP NO.

53 BY Hyde 2-8-40

PLATTED ON CADASTRAL MAP NO.

BY

PLATTED ON ASSESSOR'S BOOK NO. 689

BY 1-4-40 Limball

Middle CROSS REFERENCED BY Rockhold 12-1-39 CHECKED BY

Recorded in Book 16800 Page 80 Official Records July 24, 1939

of said Los Angeles County.

John H. Bouey and Stella Bouey Grantor:

State of California

C.S.B-1515-1

Nature of Conveyance: Highway Deed Date of Conveyance: June 28, 1939

\$1.00 Consideration:

Granted for:

Public Highway Purposes
A strip of land 10 feet wide, being the Easterly 10 feet of the Westerly 50 feet of the Southerly 218 feet of the northery 436 feet of Lot 48 in Section Description: 21 of Subdivision No. 1 of the property of the Porter Land and Water Company, as shown on map thereof, recorded in Book 31, pages 3 to 6 inclusive, of Miscellaneous Records in the office of the Recorder

Accepted by State of California July 18, 1939 Copied by G. Cowan Augus 3, 1939; compared by Stephens.

53 BY Hyde 2-8-40 PLATTED ON INDEX MAP NO.

PLATTED ON CADASTRAL MAP NO.

PLATTED ON ASSESSOR'S BOOK NO. 689

BY Kinboll

CHECKED BY Kumball CROSS REFERENCED BY Rockhold 12-1-39

Recorded in Book 16759 Page 262 Official Records July 24, 1939 Grantor: San Fernando Heights Orange Association, a corporation

State of California Nature of Conveyance: Easement Date of Conveyance: June 1, 1939

C.S.B-1515-1

Consideration: \$1.00

Granted for: Public Highway

Description:

That portion of Pico Reserve (as shown on map of Subdivision No. 1 of the property of the Porter Land & Water Company, recorded in Book 31 at pages 3 to 6 inclusive, of Miscellaneous Records, in the office of the County Recorder of said Los Angeles County) conveyed to San Fernando Heights Orange Association, a corporation, by deed recorded in Book 14084 at page 194 of Official Records in the office of said Recorder, and that portion of Section 9, T. 2 N., R. 15 W., S.B.B.&M., described as a whole as follows:

Beginning at the point of intersection of the easterly line of the easterly roadway of Sepulveda Boulevard, 45 feet wide, with the southerly line of said Pico Reserve; thence along said easterly line, S. 0°22'42" W., 233.30 feet to the southerly line of that portion of said Section 9 conveyed to said Association by deed portion of said Section 9 conveyed to said Association by deed recorded in Book 2448 at page 191 of said Official Records; thence along said southerly line, S. 89°37'18" E., 5.00 feet; thence N. 0°22'42" E., 243.81 feet to the northerly line of that portion of Pico Reserve described in said first mentioned deed; thence along said northerly line S. 84°33'46" W., 5.03 feet to the easterly line of said easterly roadway; thence along said easterly line, S. 0°22'42" W., 10 feet to the point of beginning. Accepted by State of California July 14, 1939 Copied by G. Cowan August 3, 1939; compared by Stephens.

PLATTED ON INDEX MAP NO.

56 BY V.H. Brown 12-4-39

PLATTED ON CADASTRAL MAP NO.

BY

PLATTED ON ASSESSOR'S BOOK NO.

594BY Hubbard 4-18-40

CHECKED BY Multiple CROSS REFERENCED BY Rockhold 12-1-39

Recorded in Book 16764 Page 238 Official Records July 24, 1939

Grantor: Christina Otto, Inc., a corporation Grantee: State of California
Nature of Conveyance: Easement
Date of Conveyance: June 26, 1939

C.S.B-1515-1

Consideration: \$1.00

Consideration: \$1.00
Granted for: Public Highway
Description: A strip of land 20 feet wide, being the Easterly 20
feet of the Westerly 50 feet of Lot 49 in Section 16
of Subdivision No. 1 of the property of the Porter
Land & Water Company, as shown on map thereof recorded
in Book 31 at pages 3 to 6, inclusive, of Miscellaneous
Records in the office of the Recorder of said Los
Angeles County.
Accepted by State of California July 17, 1939
Copied by Cowan August 3, 1939; compared by Stephens.

PLATTED ON INDEX MAP NO. __

53 BY Hyde 2-8-40

PLATTED ON CADASTRAL MAP NO.

PLATTED ON ASSESSOR'S BOOK NO. _237

By Mu

CHECKED BY Kundell

CROSS REFERENCED BY Kockhold 12-1-39

C.S.B-860

Recorded in Book 16759 Page 265 Official Records July 24, 1939

Security-First National Bank of Los Angeles State of California

Nature of Conveyance: Grant Deed

Date of Conveyance: June 24, 1939 Consideration: \$10.00

Granted for:

Description: Lot 423 of Tract No. 7812, as per map recorded in

Book 82, pages 1 to 7 inclusive, of Maps in the

office of the County Recorder of said County.

Subject to an easement granted to State of California by
deed recorded in Book 12409, page 300 of Official Records of said County.

Subject to reservations and restrictions of record. Accepted by State of California July 14, 1939 Copied by G. Cowan August 3, 1939; compared by Stephens.

PLATTED ON INDEX MAP NO.

36 °K BY Woodley 10-24-39

PLATTED ON CADASTRAL MAP NO. 132823 BY

PLATTED ON ASSESSOR'S BOOK NO.

CHECKED BY

CROSS REFERENCED BY Rockhold 8-9-39

Recorded in Book 16762 Page 231 Official Records July 24, 1939

Grantor: Virginia W. Hanna
Grantee: State of California
Nature of Conveyance: Highway Deed
Date of Conveyance: June 26, 1939

C.SB 1676

\$1.00 Consideration:

Granted for:

Description:

Public Highway

A strip of land 10 feet wide, being the Easterly 10 feet of Lot 1 and the Easterly 10 feet of the Southerly 23 feet of Lot 2, of Tract No. 8525, as per map re-

of Los Angeles County. Accepted by State of California July 15, 1939

Copied by G. Cowan August 3, 1939; compared by Stephens.

PLATTED ON INDEX MAP NO.

25 BY Weigh

PLATTED ON CADASTRAL MAP NO.

PLATTED ON ASSESSOR'S BOOK NO. 188

By dunball

CHECKED BY CROSS REFERENCED BY Rockhold 8-9-39

Recorded in Book 16759 Page 265 Official Records July 24, 1939

Grantor: Irma Leota Krusp, formerly Irma Leota Schindler

Grantee: State of California
Nature of Conveyance: Grant Deed
Date of Conveyance: June 21, 1939

C.S.B-129/

Consideration: \$10.00

Granted for:

That portion of Lot 25 ot Tract No. 6144, as per map recorded in Book 66, page 29 et seq., of Maps, in the office of the County Recorder of said County, described Description:

as follows:

Beginning at the Northwesterly corner of said Lot; thence Easterly, along the northerly line of said Lot to the northeasterly corner of said Lot; thence Southerly along the easterly line of said Lot, 62.91 feet; thence Westerly in a direct line to a point on the westerly line of said Lot, distant thereon, Southerly, 63.27 feet from the said point of beginning; thence Northerly along the said westerly line of said Lot, 63.27 feet to the point of beginning.

The undersigned grantor hereby grants to the State of California all rights of ingress to or egress from her remaining property over

all rights of ingress to or egress from her remaining property over or across the Southerly boundary of the land hereby conveyed. Accepted by State of California July 15, 1939 Copied by G. Cowan August 3, 1939; compared by Stephens.

PLATTED ON INDEX MAP NO.

7 BY Hugh Courran 8-14-39

C. 5.B-129/

PLATTED ON CADASTRAL MAP NO. 1328229 BY Drown 9-27-39

433 BY La Rouche 1-5-39 PLATTED ON ASSESSOR'S BOOK NO.

CHECKED BY Kimball CROSS REFERENCED BY Rockhold 8-7-39

Recorded in Book 16712 Page 263 Official Records July 24, 1939 Grantor: Irma Leota Krusp, Guardian of the Estate of Margaret Louise Schindler, a minor (Court Order 6136 attached)

State of California

Nature of Conveyance: Grant Deed Date of Conveyance: June 21, 1939

\$10.00 Consideration:

Granted for:

Description:

That portion of Lot 25 of Tract No. 6144, as per map recorded in Book 66, page 29 et seq., of Maps, in the office of the County Recorder of said County, described as follows:

Beginning at the Northwesterly corner of said Lot; thence Eastery, along the northerly line of said Lot to the northeasterly corner of said Lot; thence Southerly along the easterly line of said Lot, 62.91 feet; thence Westerly in a direct line to a point on the westerly line of said Lot, distant thereon, Southerly, 63.27 feet from the said point of beginning; thence Northerly along the said Westerly line of said Lot, 63.27 feet to the point of beginning. The undersigned grantor hereby grants to the State of California all rights of ingress to or egress from her remaining property over or across the Southerly boundary of the lands hereby conveyed. This deed, which is referred to in the attached Order

Authorizing Guardian to execute grant deed in the matter of the Guardian ship of the Estate of Margaret Louise Schindler and which is in said Order referred to as Grant Deed No. 885, is executed under the authority of and pursuant to said order, a certified copy of which is hereto attached

and made a part hereof.
Accepted by State of California July 14, 1939
Copied by G. Cowan August 3, 1939; compared by Stephens.

PLATTED ON INDEX MAP NO.

7 BY Fugh Couran 8-14-39

BY Orown 9-27-39 PLATTED ON CADASTRAL MAP NO. /328229

By Landon 1-5-40 PLATTED ON ASSESSOR'S BOOK NO. 433

CHECKED BY Jumbal CROSS REFERENCED BY Rockhold 8-7-39

Recorded in Book 16761 Page 245 Official Records July 24, 1939 Sam Blanda and Angelena Blanda

Grantee: State of California
Nature of Conveyance: Grant Deed
Date of Conveyance: June 6, 1939

C.5.B-1291

~ NOT FOR ROAD~ Consideration: \$10.00 Granted for:

A strip of land 10 feet wide, being the Southerly 10 feet of Lot 56 in Block 4 of Tract No. 6332, as Description: per map recorded in Book 67, pages 89 to 97, inclusive, of Maps, in the office of the County Recorder of said County.

For the considerations named above, the undersigned hereby grant to the State of California, or its assigns, the privilege and right to extend excavation slopes on the remaining land of the undersigned, not to exceed seven feet beyond the Northerly line of the parcel of land herein conveyed, also the privilege and right to plant and maintain grass, plants and/or trees on said slopes for the protection and heavitification of same

the protection and beautification of same.

It is understood that the State of California may, at its option, grant and convey the hereinabove described property, together with such slope rights, as acquired herein, to the Pacific Electric

Railway Company, a corporation.

Accepted by State of California July 17, 1939 Copied by G. Cowan August 3, 1939; compared by Stephens.

PLATTED ON INDEX MAP NO.

7 BY Fugh Queran 8-14-39

...

PLATTED ON CADASTRAL MAP NO. 1328222

BY La Carolle 1-4-40 PLATTED ON ASSESSOR'S BOOK NO. 433

Kun fell CROSS REFERENCED BY Rockhold 8-7-39 CHECKED BY

Recorded in Book 16761 Page 244 Official Records July 24, 1939 Grantor: Filippo Ferraro and Andenate Ferraro; Phillip Ferraro is also known as Filippo Ferraro

State of California Grantee: Nature of Conveyance: Grant Deed Date of Conveyance: June 22, 1939

C.S.B-1291

Consideration: \$10.00

~ NOT FOR ROAD ~

Granted for:

A strip of land 10 feet wide, being the Southerly 10 feet of Lot 58 in Block 4 of Tract No. 6332, as Description: per map recorded in Book 67, pages 89 to 97, inclusive, of Maps, in the office of the County Recorder of said County.

It is understood that the State of California may, at its option, grant and convey the hereinabove described property, as acquired herein, to the Pacific Electric Railway Company, a corporation.

Accepted by State of California July 15, 1939 Copied by G. Cowan August 3, 1939; compared by Stephens.

PLATTED ON INDEX MAP NO.

PLATTED ON CADASTRAL MAP NO.

132 8227 BY

433 BY Lo Rouch 1-4 PLATTED ON ASSESSOR'S BOOK NO.

Simboll CROSS REFERENCED BY Rockhold 8-7-39 CHECKED BY

Recorded in Book 16761 Page 237 Official Records July 24, 1939

Alfred Murry and Ella Murry

\$10.00

Grantee: State of California
Nature of Conveyance: Grant Deed
Date of Conveyance: June 10, 1939

C.S.B-1291

~ NOT FOR ROAD~

Consideration:

Granted for: Description:

A strip of land 10 feet wide, being the Southerly 10 feet of Lot 63, in Block 4 of Tract No. 6332, as per map recorded in Book 67, pages 89 to 97 inclusive, of Maps, in the office of the County Recorder of said County.

It is understood that the State of California may, at its option, grant and convey the hereinabove described property, as acquired herein, to the Pacific Electric Railway Company, a corporation.

E-32

Accepted by State of California July 17, 1939 Copied by G. Cowan August 3, 1939; compared by Stephens. PLATTED ON INDEX MAP NO. 7 BV Jugh Curran 8-14-39. PLATTED ON CADASTRAL MAP NO. 1928 229 BY BY Rouche son PLATTED ON ASSESSOR'S BOOK NO. 433 Similall CROSS REFERENCED BY Rockhold 8-7-39 CHECKED BY Recorded in Book 16772 Page 194 Official Records July 24, 1939 Grantor: Jess Wm. Pettit and Nora B. Pettit Grantee: State of California
Nature of Conveyance: Highway Deed
Date of Conveyance: June 25, 1939 C.F. 2085 Consideration: \$1.00 Granted for: Public Highway A strip of land 10.00 feet wide, being that portion of Lot 25 of Tract No. 1694 (shown on map recorded in Book 21 at page 123 of Maps in the office of the Recorder of said Los Angeles County) lying Northeasterly of a line parallel with and distant 10.00 Description: feet Southwesterly, measured at right angles from the northeasterly line of said lot.

Accepted by State of California July 17, 1939
Copied by G. Cowan August 3, 1939; compared by Stephens. 23 BY Jugh Ourran 9-29-39. PLATTED ON INDEX MAP NO. _ PLATTED ON CADASTRAL MAP NO. BY PLATTED ON ASSESSOR'S BOOK NO. 573BY Hubbard 1-9-40 CHECKED BY Kimball CROSS REFERENCED BY Rockhold 8-7-39 Recorded in Book 16746 Page 295 Official Records July 24, 1939 Grantor: Constantin Ange and Felicie Ange Grantee: State of California
Nature of Conveyance: Highway Deed
Date of Conveyance: June 26, 1939
Consideration: \$1.00 C.F. 2085 Public Highway
That portion of Lot 28 in Block A of Tract No. 4372
(shown on map recorded in Book 47 at page 98 of Maps in the office of the Recorder of said Los Angeles Granted for: Description: County) described as follows:

Beginning at the most easterly corner of said lot; thence North-westerly along the northeasterly line of said lot to the most northerly corner of said lot; thence Southwesterly along the northwesterly line of said lot to a line parallel with and distant northwesterly line of said lot to a line parallel with and distant 10.00 feet Southwesterly, measured at right angles from the said northeasterly line of said lot; thence Southeasterly along said parallel line, 153.35 feet; thence Southerly in a direct line to a point on the southeasterly line of said lot, distant Southwesterly thereon, 21.27 feet from the said point of beginning; thence Northeasterly along the said southeasterly line of said lot, 21.27 feet to the point of beginning.

Accepted by State of California July 17, 1939

Conied by G. Cowen August 3, 1939; compared by Stephens Copied by G. Cowan August 3, 1939; compared by Stephens.

PLATTED ON INDEX MAP NO.

23 BY Thugh Couran 9-29-39.

PLATTED ON CADASTRAL MAP NO.

PLATTED ON ASSESSOR'S BOOK NO. 573 BY Hubbard 1-9-40

CHECKED BY Kimball CROSS REFERENCED BY Rockhold 8-7-39
E-32

Recorded in Book 16759 Page 264 Official Records July 24, 1939 Fred J. Schafer Grantor: Grantee: State of California
Nature of Conveyance: Highway Deed
Date of Conveyance: June 27, 1939 CF. 2085 Consideration: \$1.00 Public Highway Granted for: The Southwesterly 30 feet of Lot 44 of Tract No. 2592 Description: shown on map recorded in Book 26 at page 66 of Maps in the office of the Recorder of said Los Angeles County. Accepted by State of California July 17, 1939 Copied by G. Cowan August 3, 1939; compared by Stephens. 21 BY 1.4, Brown 4-22-39 PLATTED ON INDEX MAP NO. PLATTED ON CADASTRAL MAP NO. BY PLATTED ON ASSESSOR'S BOOK NO. 6/4 BY Hubbard 1-10-40 CHECKED BY Kimball CROSS REFERENCED BY Rockhold 8-7-39 Recorded in Book 16704 Page 335 Official Records July 24, 1939 Grantor: Charles T. Mathews and Jetty C. Mathews (the said Charles T. Mathews having acquired title to Lots 10 and 11 herein described as Chas. T. Mathews) Grantee: State of California
Nature of Conveyance: Highway Deed
Date of Conveyance: July 7, 1939 C.F. 2085 Consideration: \$1.00 Public Highway Granted for: tion: The Southwesterly 20 feet of Lots 10, 11, 34 and 35 of Tract No. 5109 shown on map recorded in Book 91 at pages 61 to 63 inclusive, of Maps in the office of the Recorder of said Los Angeles County.

It is understood that the undersigned grantors grant only Description: that portion of the above described strip of land which is included within land owned by said grantors or in which said grantors are interested. Accepted by State of California July 18, 1939 Copied by G. Cowan August 3, 1939; compared by Stephens. 21 BY N. M. Brown 9-22-39 PLATTED ON INDEX MAP NO. PLATTED ON CADASTRAL MAP NO. BY 573 BY Hubbard 1-9-40 PLATTED ON ASSESSOR'S BOOK NO. Smill CROSS REFERENCED BY Rockhold 8-7-39 CHECKED BY Recorded in Book 16727 Page 365 Official Records July 24, 1939 Grantor: Jack Campbell and Hattie L. Campbell Grantee: State of California
Nature of Conveyance: Grant Deed C.S.B-1514-6 Date of Conveyance: June 24, 1939 \$10.00 Consideration: Granted for: iption: Lot 9 of Tract No. 568, as per map recorded in Book 20, page 8 of Maps, in the office of the County Recorder of said County.

Subject to reservations, restrictions and encumbrances of Description: Accepted by State of California July 17, 1939 Copied by G. Cowan August 3, 1939; compared by Stephens. 8 BY Juph Curran 11-27-39.

PLATTED ON CADASTRAL MAP NO.

PLATTED ON ASSESSOR'S BOOK NO.

CHECKED BY

CROSS REFERENCED BY

CROSS REFERENCED BY

CROSS REFERENCED BY

Cockhold 8-8-39

2 BY Hubbard 12-29-39

PLATTED ON INDEX MAP NO.

Kinbell

CHECKED BY

C.F. 2089

Recorded in Book 16760 Page 235 Official Records July 24, 1939

Grantor: Henry I. Lea and Grace Joel Lea Grantee: State of California

Nature of Conveyance: Grant Deed Date of Conveyance: June 27, 1939

Consideration: \$10.00

Granted for:

Description:

An undivided one-half interest in and to all that real property in the City of Santa Monica, County of Los Angeles, State of California, described as:

Lots 2 and 3 of the Moss Tract as per map recorded in Book 36, pages 64 and 65 of Maps, records of Los Angeles

County. Subject to: the rights of way conveyed by the undersigned grantors to the City of Santa Monica by deed recorded in Book 16627, page 22 of Official Records of Los Angeles County.

Accepted by State of California July 15, 1939 Copied by G. Cowan August 3, 1939; compared by Stephens.

PLATTED ON INDEX MAP NO. _

21 BY P.H Brown 9-22-39

PLATTED ON CADASTRAL MAP NO.

PLATTED ON ASSESSOR'S BOOK NO. _327 BY

Raporle 2-15-10

Muiball CROSS REFERENCED BY Rockhold 8-8-39 CHECKED BY

Recorded in Book 16761 Page 236 Official Records July 24, 1939 Grantor: General Petroleum Corporation of California, a corporation

State of California Grantee:

Nature of Conveyance: Quitclaim Deed Date of Conveyance: May 26, 1939

C.S.B-1283

Consideration: \$10.00

Granted for:

Description:

A strip of land 15 feet wide, being the Easterly 15 feet of the portion of the Rancho Santa Anita described in deed to Roland A. Graser et ux recorded in Book 13902, page 358, of Official Records of said County, said 15-foot strip of land being more particularly described as follows:

described as follows:

Beginning at the point of intersection of the westerly line of Rosemead Boulevard, shown as East Pasadena Avenue on map of Tract No. 3707, recorded in Book 40, page 51, of Maps, records of Los Angeles County, with the southerly line of Huntington Drive, 40 feet wide, adjoining the southerly line of the right of way of the Pacific Electric Railway Company; thence, along the southerly line of said Huntington Drive, S. 86°04'35" W., to a line parallel with and distant 15 feet Westerly, measured at right angles, from said westerly line of Rosemead Boulevard; thence, along said parallel line S. 0°16'45 W., 125 feet to the intersection thereof with the southerly line of the parcel of land so described in said deed; thence, along said last mentioned southerly line, N. 86°04'35" E., to said westerly line of Rosemead Boulevard; thence, along said westerly line, N. 0°16'45" E., 125 feet to the point of beginning. This quitclaim is limited by and shall not exceed the right, title and interest of the undersigned in and to the said real property by reason of that certain lease dated August 20, 1936, and recorded in Book 14417, page 131, of said Official Records.

and recorded in Book 14417, page 131, of said Official Records.

For the considerations named above the undersigned grantor hereby covenants and agrees that no buildings, equipment or other improvements except amphaltum yard paving and cement driveway adjacent to pump island which may hereafter be installed on service station premises, shall be constructed or maintained closer than 5 feet from the westerly line of the parcel of land herein quitclaimed.

Said covenant shall be binding unto the grantor's successors or

assigns. Accepted by State of California July 17, 1939 Copied by G. Cowan August 3, 1939; compared by Stephens. PLATTED ON INDEX MAP NO.

44 BY Woodley 11-14-39

PLATTED ON CADASTRAL MAP NO.

BY

PLATTED ON ASSESSOR'S BOOK NO.

о.к. 65 ВУ Hubbard 12-28-39

CHECKED BY Kuilfall

CROSS REFERENCED BY Rockhold 8-7-39

Recorded in Book 16727 Page 355 Official Records July 24, 1939

Ronald A. Graser and Alva Graser State of California Grantor:

Grantee:

Nature of Conveyance: Grant Deed Date of Conveyance: July 11, 1939

C.S.B-1283

Consideration: \$10.00

Granted for:

Description:

Street, Highway and Roadway Purposes
A strip of land 15 feet wide, being the easterly 15
feet of that portion of the Rancho Santa Anita described
in deed to Roland A. Graser et ux recorded in Book 13902, page 358, of Official Records of said County, said 15-foot strip of land being more particularly described as follows:

Beginning at the point of intersection of the westerly line of Rosemead Boulevard, shown as East Pasadena Avenue on map of Tract No. 3707, recorded in Book 40, page 51, of Maps, records of Los Angeles County, with the southerly line of Huntington Drive, 40 feet wide, adjoining the southerly line of the right of way of the Pacific Electric Railway Company; thence, along the southerly line of said Huntington Drive, S. 86°04'35" W., to a line parallel with and distant 15 feet Westerly, measured at right angles, from said westerly line of Rosemead Boulevard; thence, along said parallel line S. 0°16'45" W., 125 feet to the intersection thereof with the southerly line of the parcel of land so described in said deed: Beginning at the point of intersection of the westerly line of southerly line of the parcel of land so described in said deed; thence along said last mentioned southerly line, N. 86°04'35" E., to said westerly line of Rosemead Boulevard; thence, along said westerly line, N. 0°16'45" E., 125 feet to the point of beginning. For the considerations named above, the undersigned grantors

hereby covenant and agree that no buildings, equipment or other improvements except Asphaltum yard paving and cement driveway adjacent to pump island which may hereafter be installed on service station premises shall be constructed or maintained closer than 5 feet from the westerly line of the parcel of land herein conveyed.

Said covenant shall be binding unto the grantors' successors or

Accepted by State of California July 17, 1939 Copied by G. Cowan August 3, 1939; compared by Stephens.

PLATTED ON INDEX MAP NO.

44 BY Woodley 11- 14-39

PLATTED ON CADASTRAL MAP NO.

PLATTED ON ASSESSOR'S BOOK NO.

65 BY Hubbard 12-28-39

CHECKED BY Jumball CROSS REFERENCED BY Rockhold 8-7-39

Recorded in Book 16764 Page 239 Official Records July 24, 1939 Grantor: Los Angeles & Salt Lake Railroad Company, a corporation; the Union Pacific Railroad Company, a corporation, and

Guaranty Trust Company of New York, a corporation Grantee: State of California
Nature of Conveyance: Quitclaim Deed
Date of Conveyance: June 6, 1939

C.S.B-12

C.S.B-1263

\$10.00 Consideration:

Granted for:

FIRST: A strip of land 30 feet in width being those portions of Lots 8 and 9 of Calvin Fletcher's Sub-Description:

division of Part of the San Gabriel Orange Grove Association ands, as per map recorded in Book 4, page 546 of Miscellaneous Records of said County, extending from Arroyo Vista Place 50 feet in width to Grand Avenue 80 feet in width, designated "Parcel 2" on map filed in Book 1, Page 22 of Official Maps of said County and being those lands conveyed to Los Angeles, Pasadena & Glendale Railway Company, a corporation, by deeds recorded in Books 599, page 303; 624, page 178; and 599, page 301 of Deeds excepting therefrom that portion of said Lot 8, described in deed recorded in Book 761, page 224 of Deeds and also excepting that portion of said Lot 9 lying southerly of a line which is parallel with and distant southerly 30 feet measured radially from the northerly line of the land described in said deed recorded in Book 599, page 301 of land described in said deed recorded in Book 599, page 301 of

Deeds, records of said County.

SECOND: The South 20 feet of Lots 1, 2, 3, 4, 5, 6, 7, 10 and 11; the South 15 feet of Lot 12 and the South 10 feet of Lots 8, 9, 13 and 14 in Block A of A. A. Burroughs Subdivision as per map recorded in Book 18, page 41 of Miscellaneous Records of said County, together with the North 10 feet of Lot 3 of Calvin Fletcher's Subdivision of part of the San Gabriel Orange Grove Association Lands as per map recorded in Book 4, page 546 of Miscellaneous Records of said County

Miscellaneous Records of said County.

THIRD: That portion of the tract of land marked "Eaton 15 acres" in Division G of the San Gabriel Orange Grove Association Lands as per map recorded in Book 2, page 556 et seq., of Miscellaneous Records of said County, conveyed to Los Angeles, Pasadena & Glendale Railway Company by deed recorded in Book 633, page 161 of Deeds, records of said County, and designated "Los Angeles Terminal Railway Right of Way" on map Replat of the Bradley Tract recorded in Book 83, page 17 of said Miscellaneous Records and "Parcel 5" on Map filed in Book 1, page 22 of Official Mans of said County Official Maps of said County

(CONDITIONS NOT COPIED)

Third party joins in this conveyance for the purpose of releasing the above described property, subject to the foregoing reservation, from the lien and operation of that certain first mortgage executed by first party under its former corporate name, San Pedro, Los Angeles & Salt Lake Railroad Company, to third party as trustee, dated July 1, 1911. Accepted by State of California July 17, 1939 Copied by G. Cowan August 3, 1939; compared by Stephens.

PLATTED ON INDEX MAP NO.

8 BY Fregh Ourran 11-24-39.

PLATTED ON CADASTRAL MAP NO.

PLATTED ON ASSESSOR'S BOOK NO.

60 BYMOOREZ-23-40

CHECKED BY Jimba J. Wilson 825

Rockhold 8-9-39 'CROSS REFERENCED BY

Recorded in Book 16681 Page 328 Official Records July 25, 1939

John V. McAllister

The Compton Union High School District

Nature of Conveyance: Grant Deed Date of Conveyance: June 27, 1939 Date of Conveyance:

Consideration: \$10.00

Granted for: School Purposes Only

Description: A portion of Lot 4 of Tract No. 1724, as per map recorded in Book 21 Page 174 of Maps, in the office of the County Recorder of said County, and being more particularly described as follows:

Beginning at a point in the East line of said Lot 4, said point being 150 feet Southerly, at right angles, from the South line of Olive Street (70 feet wide); thence Southerly 626.89 feet more or less along said East line of Lot 4, and the West line of Tract No. 9910, as per map recorded in Book 138 Pages 3 and 4 of Maps, to the intersection of said West line with the center line of Marcelle .

Street, as shown on map of said Tract No. 9910; thence Westerly along the Westerly prolongation of said center line of Marcelle Street, 330.89 feet, more or less, to the intersection of said center line, with a line produced Southerly from the Southwest center line, with a line produced Southerly from the Southwest corner of Lot 75, of Tract No. 6187, as per map recorded in Book 65 Page 85 of Maps, Records of Los Angeles County, and parallely 626.73 feet, more or less, along the last mentioned line to a point which is 150 feet Southerly, at right angles, from the above mentioned South line of Olive Street; thence Easterly parallel to and 150 feet Southerly, at right angles, from said South line of Olive Street, 330.89 feet, more or less, to the point of beginning; TO BE USED FOR SCHOOL PURPOSES ONLY.

SUBJECT to all general and special taxes for the fiscal year

1939-1940.

SUBJECT ALSO to covenants, conditions, restrictions, and easements of record.

Resolution to Purchase Land dated June 3,032 Board of Trustees Copied by G. Cowan August 3, 1939; compared by Stephens.

PLATTED ON INEX MAP NO. 3204

PLATTED ON CADASTRAL MAP NO.

PLATTED ON ASSESSOR'S BOOK NO. 462 BYJ. Wilson 4-18-40

. Minuted CROSS REFERENCED BY Rockhold 8-10-39 CHECKED BY

Recorded in Book 16718 Page 248 Official Records July 25, 1939
Grantor: Metropolitan Trust Company of California, a corporation
Grantee: Metropolitan Water District of Southern California
Nature of Conveyance: Grant Deed (1411-11-14)

Date of Conveyance: July 10, 1939

C.S.B-1271-1

Consideration: \$10.00

Granted for:

That portion of Lot 4 of Partition of the Smith Estate, in the City and County of Los Angeles, State of California, as per map recorded in Book 6, page 156, Miscellaneous Records of said County, described Description: as follows:

Beginning at the Southwest corner of Lot 1 in Block 5, of Tract No. 7565, as per map recorded in Book 93, pages 55 to 57, inclusive of Maps, Records of said County; thence N. 89°08'10" E. along the Southerly line of said Tract No. 7565, a distance of 162.47 feet; thence S. 29°08'10" W. a distance of 57.74 feet; thence S. 99°08'10" W. a distance of 75.19 feet; thence N. 64°03'50" W, a distance of 59.37 feet; thence N. 13°59'15" W., a distance of 23.85 feet, more or less, to the point of beginning.

Containing 0.149 acres, more or less.

SUBJECT TO:

SUBJECT TO:

Taxes, encumbrances, essessments, conditions, restrictions, reservations, easements, rights and rights of way of record. RESERVING therefrom a right of way for road purposes, as may be required by Grantor, its successors or assigns, over that portion of said parcel which will not interfere with the works of Grantee. Accepted by Metropolitan Water District July 14, 1939 Copied by G. Cowan August 3, 1939; compared by Stephens.

1 ex PLATTED ON INDEX MAP NO.

BY H.B.R.

PLATTED ON CADASTRAL MAP NO.

BY Tright 4-17-40 PLATTED ON ASSESSOR'S BOOK NO.

CHECKED BY Kindle CROSS REFERENCED BY Rockhold 8-10-39

Recorded in Book 16718 Page 254 Official Records, July 26, 1939

Grantor: The Namyl Co., a corp.

Grantee: The Metropolitan Water District of Southern Calif.

Nature of Conveyance: Grant Deed

1407-14-1C

Date of Conveyance: July 5, 1939

Consideration: \$10.00

C.S.B-//0/

Granted for:

Description:

That portion of the Catalina Verdugo 36.10 Acre Allotment in the Rancho San Rafael, City of Glendale County of Los Angeles, State of California, as per Superior Court Case No. 1621, Records of said County,

described as follows:

Beginning at a point in the east line of Lot 37 of Childs Tract, as per map recorded in Book 5 Page 157, Miscellaneous Records of said County, distant along said East line S.0.16' 15"E, 320.08 feet from the southeasterly line of that certain 36 foot strip of land conveyed to the City of Glendale by deed recorded in Book 5965 Page 144 of Deeds, Records of said County; thence S 0.06'15"E, a distance of 250.54 feet to the Northwest corner of that land as conveyed to the Clendale Unified School District of Los land as conveyed to the Glendale Unified School District of Los Angeles County, and recorded in Book 16334 Page 180 Official Records of said County; thence S.79°33'53"E along the north line of said school property a distance of 714.78 feet to a point in the wester-ly line of verdugo Road, 80 feet wide; thence N.8°26'14"E, along said westerly line, a distance of 15.01 feet; thence N.79°33'53"W, a distance of 701.83 feet; thence N0°16'15"W, a distance of 261.12 feet to a point in the northwesterly boundary-line of that land as conveyed to the Namyl Co., and recorded in Book 16604 Page 328, Official Records of said County; thence S.32°49'31"W, a distance of 27.47 feet to the point of beginning.

27.47 feet to the point of beginning.
Containing 0.332 Acres, more or less.
Subject to rights of way and easements of record. RESERVING unto the Grantor, its successors or assigns, a right of way for ingress and egress over said property and a right of way across said property for a northerly extension of Adams Street

as it now exists, including the right to dedicate same to public use.

Other conditions not copied.

Accepted by Metropolitan Water Dist. of So. Calif. July 14, 1939. Copied by Poggione August 4, 1939; compared by Stephens.

PLATTED ON INDEX MAP NO. 4/24

BY H.B.R.

PLATTED ON CADASTRAL MAP NO.

PLATTED ON ASSESSOR'S BOOK NO. 308

BY Smith H-4

CHECKED BY J. W./Son

CROSS REFERENCED BY

Recorded im Book 16728 page 397 Official Records July 28, 1939

Eddy D. Field Grantor:

Long Beach City School District of Los Angeles County

Nature of Conveyance: Grant Deed Date of Conveyance: May 18, 1939

\$10.00

Consideration:

Granted for:

Lot 104, Inner Port Tract, as per map recorded in Book 24, Page 11 of Maps, in the office of the County Recorder of said county. Description:

SUBJECT TO: Taxes for fiscal year 1939-40
Covenants, conditions, restrictions, and easements
now of record, if any.
Accepted by Board of Education of Long Beach July 24, 1939
Copied by G. Cowan August 8, 1939; compared by Stephens.

PLATTED ON INDEX MAP NO. 30 00

BY H.B.R.

PLATTED ON CADASTRAL MAP NO.

BY

PLATTED ON ASSESSOR'S BOOK NO. _732

CHECKED BY Junging

CROSS REFERENCED BY Rockhold 8-11-39

Recorded in Book 16749 Page 238 Official Records July 28, 1939 Grantor: Security Realty Corporation Ltd., a corporation Grantee: Long Reach City School District of Los Angeles County Nature of Conveyance: Grant Deed Date of Conveyance: April 14, 1939 Consideration: \$10.00 Granted for: Description: Lot 114 of Inner Port Tract, in the City of Long Beach, County of Los Angeles, State of California, as per map recorded in Book 24 Page 11 of Maps, Records of said County. SUBJECT to easements, covenants, conditions and restrictions Accepted by Board of Education of Long Beach July 24, 1939 Copied by G. Cowan August 8, 1939; compared by Stephens. PLATTED ON INDEX MAP NO. 30 04 BY H.B.R PLATTED ON CADASTRAL MAP NO. PLATTED ON ASSESSOR'S BOOK NO. 732 BY Aught 3-27-40 CHECKED BY Juight CROSS REFERENCED BY Rockhold 8-11-39 Recorded in Book 16745 Page 351 Official Records July 29, 1939 Granter: Glande S. Garcia Grantee: Metropolitan Water District of Southern California
Nature of Conveyance: Grant Deed (1404-180-5)
Date of Conveyance: June 29, 1939

C.S.B-//O/ Consideration: \$10.00 Granted for: The Westerly 24.5 feet of Lot 1 and the Easterly 25.5 feet of Lot 2, and the Westerly 50 feet of the Easterly 80 feet of the Lot Marked "Merced Soto", Description: of Garcia's and Sete's Subdivision of Part of Soto Tract, in the County of Los Angeles, State of California, as per map recorded in Book 25, page 29. Miscellaneous Records of said County. Containing 0.274 acres, more or less. Subject to rights of way and easements of record. Accepted by Metropolitan Water District July 14, 1939 Copied by G. Cowan August 9, 1939; compared by Stephens. PLATTED ON INDEX MAP NO., 492 BY H.B.R. PLATTED ON CADASTRAL MAP NO. BY & Tright 4-3-40 PLATTED ON ASSESSOR'S BOOK NO. _785 CHECKED BY CROSS REFERENCED BY Rockhold 8-22-39 Recorded in Book 16730 Page 268 Official Records July 29, 1939 Grantor: Pacific Land and Title Company, a corporation Grantee: The Metropolitan Water District of Southern California Wature of Conveyance: Quitelaim Deed
Date of Conveyance: June 22, 1939 CSB-1101 Consideration: Granted for: \$1.00 Description: Lot 2 of Garcia's & Soto's Subdivision of part of Soto Tract, in the City of La Verne, County of Los Angeles, State of California.

Accepted by Metropolitan Water District July 14, 1939
Copied by G. Cowam August 9, 1939; compared by Stephens. PLATTED ON INDEX MAP NO. 4924 BY H.B.C PLATTED ON CADASTRAL MAPNO. BY ON ASSESSOR'S BOOK NO. 785 UFC BY Anight 4-3-40
SY JWISSON CROSS REFERENCED BY Robbhold 8-29-39 CHECKED BY

Recorded in Book 16779 Page 232 Official Records July 29, 1939 Grantor: Mary E. O'Donnell and Joseph O'Donnell

Grantee: Azusa School District of Los Angeles County Nature of Conveyance: Grant Deed Date of Conveyance: June 26, 1939

\$10.00 Consideration:

Granted for:

All that portion of the West 1/4 of the North 1/2 of the Southeast 1/4 of Section 2, Township 1 South, Description: Range 10 West, San Bernardino Base & Meridian being located in Los Angeles County and described as follows,

to wit:

Beginning at a point in the northerly line of the Southeast 1/4 of the aforesaid Section 2, which point is 240 feet East of the Northwest corner of the aforesaid Southeast 1/4 of Section 2; thence southerly along a line, which line is 240 feet easterly of and parallel with the westerly line of the aforesaid Southeast 1/4 of Section 2 a distance of 240 feet to a resint themse rectangle of 240 feet to a re Section 2, a distance of 240 feet to a point; thence westerly along a line, which line is 240 feet southerly of and parallel with the northerly line of the aforesaid Southeast quarter of Section 2, a northerly line of the aforesaid Southeast quarter of Section 2, a distance of 240feet to a point in the westerly line of the said Southeast quarter of Section 2; thence southerly along the said westerly line of the Southeast 1/4 of Section 2, a distance of 100 feet to a point; thence easterly along a line, which line is 340 feet southerly of and parallel with the northerly line of the aforesaid Southeast quarter of Section 2, a distance of 241 feet to a point; thence northerly along a line, which line is 241 feet easterly of and parallel with the aforesaid westerly line of the Southeast quarter of Section 2, a distance of 340 feet to a point in the aforesaid northerly line of the Southeast quarter of Section 2; thence westerly along said northerly line of the Southeast quarter of Section 2; thence westerly along said northerly line of the Southeast quarter of Section 2, a distance of 1 foot to the place of beginning. Accepted by Azusa School District July 25, 1939 Copied by G. Cowan August 9, 1939; compared by Stephens.

PLATTED ON INDEX MAP NO. 47%

BY H.B.R.

PLATTED ON CADASTRAL MAP NO.

BY

PLATTED ON ASSESSOR'S BOOK NO. 335

BY J. WINSON 4-8-40

Kuilall CROSS REFERENCED BY Rockhold 8-29-39 CHECKED BY

Recorded in Book 16681 Page 368 Official Records July 31, 1939

Grantor: Ralph W. Harris

Grantee: County of Los Angeles
Nature of Conveyance: Road Deed
Date of Conveyance: April 19, 1939

Consideration:

Granted for: AVENUE Q-8
Road District: 508

Search No. 6 - 2

C. S. Map No.

The southerly 30 feet of the northeast quarter and the northerly 30 feet of the southeast quarter of Section 26, Township 6 North, Range 9 West, S.B.M. Description:

To be known as AVENUE Q-8. Description approved 7-11-39 by F. W. Haskell, Deputy Form approved by W. B. McKesson, Deputy Accepted by Bd. of Sup. 7-25-39; Min. Vol. 252, Page 198

Copied by G. Cowan August 9, 1939; compared by Stephens.

PLATTED ON INDEX MAP NO.

67 BY Woodley 1-11-40

PLATTED ON CADASTRAL MAP NO.

BY J. Wildon 4-15-40 PLATTED ON ASSESSOR'S BOOK NO. CHECKED BY Kimball CROSS RE 121 CROSS REFERENCED BY Rockhold 10-6-39

E-32

Recorded in Book 16756 Page 321 Official Records July 31, 1939

Marblehead Land Company, a corporation

Grantee: County of Los Angeles
Nature of Conveyance: Road Deed Date of Conveyance: April 11, 1939

Consideration:

Road District: 401
Search Mo

Search No. 3 - 1 C. S. Map No.

Description:

That portion of Lot B, Tract No. 10570, as shown on map recorded in Book 161, pages 36 et seq., of Maps, records of the County of Los Angeles, within a strip of land 60 feet wide, lying 30 feet on each side of the following described center line:

Beginning at the southeasterly terminus of the course having a bearing and length of North 45°42'00" West 169.72 feet in the center line of Rambla Pacifico as described in deed to the County of Los Angeles, recorded in Book 15036, page 375, Official Records of said county; thence North 45°42'00" West along said course 75.88 feet to the beginning of a curve concave to the east, tangent to said course, and having a radius of 350 feet; thence northerly along said curve 413.47 feet; thence North 21°59'10" East 89.01 feet to the beginning of a curve concave to the west. East 89.01 feet to the beginning of a curve concave to the west, tangent to said last mentioned course, and having a radius of 250 feet; thence northerly along said last mentioned curve 192.22 feet to its point of tangency with the above mentioned center line of Rambla Pacifico.

To be known as RAMBLA PACIFICO.

Description approved 7-12-39 by F. W. Haskell, Deputy Form approved by W. B. McKesson, Deputy Accepted by Bd. of Sup. 7-25-39; Min.Vol.252, Page 193 Copied by G. Cowan August 9, 1939; compared by Stephens.

PLATTED ON INDEX MAP NO.

59 BY Woodley 12-22-39

PLATTED ON CADASTRAL MAP NO.

BY

PLATTED ON ASSESSOR'S BOOK NO.

364 BY Hubbard 3-18-40

CHECKED BY CROSS REFERENCED BY Rockhold 10-6-39 J. Wilson

Recorded in Book 16828 Page 14 Official Records July 31, 1939

Grantor: Helen I. Wood
Grantee: County of Los Angeles
Nature of Conveyance: Road Deed

COMPLETE AS TO SIGNATURES

Date of Conveyance: June 7, 1939

Consideration:

Granted for: HOOPER AVENUE

C.S.B-867

Road District: 201

Search No. 6 - 6

C. S. Map No.

A strip of land 30 feet wide, being the westerly 30 feet of Lot 72 of the Conrad Tract, as shown on Description: map recorded in Book 12, page 28 of Maps, records of the County of Los Angeles.

To be known as HOOPER AVENUE.

Description approved 7-12-39 by F. W. Haskell, Deputy Form approved by W. B. McKesson, Deputy
Accepted by Bd. of Sup. 7-25-39; Min. Vol. 252, Page 198
Copied by G. Cowan August 9, 1939; compared by Stephens.

PLATTED ON INDEX MAP NO.

7 BY Hugh Couran J. 4-39

998209 BY Drown-1-22-60 PLATTED ON CADASTRAL MAP NO,

427 BY Hubbard 2-20-40 PLATTED ON ASSESSOR'S BOOK NO. CHECKED BY Kimball CROSS REFERENCED BY Rockhold 11-9-39

E-32

Recorded in Book 16806 Page 103 Official Records July 31, 1939

Grantor: Byrd K. Walsh

Grantee: County of Los Angeles
Nature of Conveyance: Drainage Easement C.S.B-1524

Date of Conveyance: May 2, 1939

Consideration:

Granted for: Storm Drain 332

Road District: 502 Search No. 332 - 3

C. S. Map No. 9949-2,5

Description: That portion of the northeast quarter of the southwest quarter of Section 17, Township 3 North, Range 14 West, S.B.M., within the

following described boundaries:

Beginning at the northerly terminus of the course having a bearing and length of South 9°17°15" East 148.44 feet in the westerly line of Little Tujunga Road as described in deed recorded in Book 7284, page 123, Official Records of the County of Los Angeles; said point of beginning heing also the beginning of a curve concave to the east, tangent to said westerly line, and having a radius of 280 feet; thence northerly along said curve 129.24 feet; thence North 1709'35" East 297.99 feet to the beginning of a curve concave to the southwest, tangent to said last mentioned course, and having a radius of 170 feet; thence northwesterly along said last mentioned curve 304.15 feet; thence North 85°21'00" West 51.04 feet to the beginning of a curve concave to the southeast, tangent to said last mentioned course, and having a radius of 470 feet; thence southwesterly along said last mentioned curve 504.35 feet; thence South 33010'00" West 137.48 feet to the beginning of a curve concave to the northwest, tangent to said last mentioned course, and having a radius of 380 feet; thence southwesterly along said last mentioned curve 204.74 feet; thence South 85°06'10" East 236.03 feet; thence North 41°21'40" East 313.99 feet; thence South 73°19'20" East 248.27 feet; thence South 10°44'00" West 350.39 feet; thence North 80°42'45" East 148.00 feet to the point of beginning.

Excepting therefrom that portion thereof within that certain parcel of land described in deed to Alma Agnes Walsh recorded in Book 13565, page 302, Official Records of said county. Description approved 7-11-39 by F. W. Haskell, Deputy Form approved by W. B. McKesson, Deputy Accepted by Bd. of Sup. 7-25-39; Min.Vol.252, Page 198 Copied by G. Cowan August 9, 1939; compared by Stephens.

PLATTED-ON INDEX MAP NO. 160

BY H.B.R.

PLATTED ON CADASTRAL MAP NO.

BY

ATTED ON ASSESSOR'S BOOK NO. /15

BY Moore 3-4-40

CHECKED BY Kunball

CROSS REFERENCED BY Rockhold 12-18-39

Recorded in Book 16795 Page 185 Official Records August 1, 1939

Jennie J. Hill

Los Angeles CityHigh School District of Los Angeles County

Nature of Conveyance: Grant Deed Date of Conveyance: May 12, 1939

Consideration: \$10.00

Granted for:

The North 34.86 feet of Lot 19 of Tract No. 3722, as per map recorded in Book 40 page 54 of Mps, in the office of the County Recorder of said County. Description:

All general and special taxes for the fiscal year

SUBJECT TO: 1939-1940.

Covenants, conditions, restrictions and easements of

record. Accepted by Bd. of Education June 12, 1939 Copied by G. Cowan August 10, 1939; compared by Stephens.

PLATTED ON INDEX MAP NO. 20%

BY H.B.R.

PLATTED ON CADASTRAL MAP NO.

PLATTED ON ASSESSOR'S BOOK NO. ______

Kumball CROSS REFERENCED BY CHECKED BY Rochhold 8-28-39

Recorded in Book 16836 Page 5 Official Records August 2, 1939 Grantor: Edward B. Rudman and Harriet Rudman

Grantee: Los Angeles City High School District of Los Angeles County
Nature of Conveyance: Grant Deed
Date of Conveyance: June 8, 1939

Consideration: \$10.00

Granted for:

Lot 53, excepting the South 113.56 feet, Tract 3722 Description:

as per map recorded in Book 40, Page 54 of Maps, in the office of the County Recorder of Los Angeles

County.

General and special taxes for the fiscal year SUBJECT TO:

1939-1940.

SUBJECT TO: Southgate Acquisition and Improvement District No. 9

SUBJECT TO: Conditions, restrictions, reservations, rights,

rights-of-way and easements of record.

Accepted by Board of Education July 17, 1939
Copied by G. Cowan August 11, 1939; compared by Stephens.

PLATTED ON INDEX MAP NO. 74

BY H.B.R.

PLATTED ON CADASTRAL MAP NO.

PLATTED ON ASSESSOR'S BOOK NO. 487 BY

CHECKED BY Kumbal

CROSS REFERENCED BY Rockhold 8-28-39

Recorded in Book 16833 Page 23 Official Records August 3, 1939 Mary J. Shannon and Thomas B. Shannon, also Grantors:

known as Thos. B. Shannon

State of California Grantee:

C.S.B-1515-3

Nature of Conveyance: Date of Conveyance: Highway Deed June 28, 1939

Consideration: \$1.00

Granted for:

Description:

Public Highway Purposes

A strip of land 25 feet wide, being the Westerly
25 feet of Lot 339 of Tract No. 1000, as shown
on map thereof recorded in Book 19, pages 1 to 34 inclusive, of Maps, in the office of the County

Recorder of said Los Angeles County.

ALSO that portion of said Lot 339 described as follows:
Beginning at the southeasterly corner of the above described
25-foot strip of land; thence Easterly along the northerly line of Burbank Boulevard, 50 feet wide, a distance of 15 feet; thence Northwesterly in a direct line to a point on the easterly line of said 25-foot strip of land, distant Northerly thereon 15 feet from the said point of beginning; thence Southerly along said easterly line 15 feet to the point of beginning.

EXCEPTING from said 25-foot strip of land, the North 1040 feet thereof.

feet thereof.

It is understood that the State of California may, at its option, divide said public highway by the construction of a central dividing strip and the undersigned hereby consent to same.

Accepted by State of California August 1, 1939 Copied by Hilliker August 14, 1939; compared by Stephens

PLATTED ON INDEX MAP NO.

55 BY V.H. Brown 11-29-39

PLATTED ON CADASTRAL MAP NO.

PLATTED ON ASSESSOR'S BOOK NO. 67/

BY Moore 2-1-40

CHECKED BY Kimbal CROSS REFERENCED BY Rockhold 12-1-39

Recorded in Book 16773 Page 307 Official Records August 3, 1939

Grantors: Julius Koch and Lena Carolina Koch

Grantee: State of California

C.F. 2085

Nature of Conteyance: Highway Deed Date of Conveyance: June 5, 1939

Consideration: \$1.00

Granted for:

Description:

Public Highway Purposes
The Southwesterly 30 feet of Lot 16 of Tract No. 7038 shown on map recorded in Book 73 at pages 31 and 32 of Maps, in the office of the

Recorder of said Los Angeles County.

Accepted by State of California July 31, 1939 Copied by Hilliker August 14, 1939; compared by Stephens

PLATTED ON INDEX MAP NO.

2/ BY V.H. Brown 9-22-39

PLATTED ON CADASTRAL MAP NO. _

BY

PLATTED ON ASSESSOR'S BOOK NO.

573 BY Hubbard 1-9-40

CHECKED BY Kimball CROSS REFERENCED BY Rockhold 8-24-39

Recorded in Book 16765 Page 319 Official Records August 3, 1939

Grantors: Julius Koch and Lena Carolina Koch

Grantee: State of California
Nature of Conveyance: Highway Deed

C.F. 2085

Date of Conveyance: June 5, 1939 Consideration: \$1.00

Granted for:

Description:

<u>Public Highway Purposes</u> The Southwesterly 30 feet of Lots 17 and 18 of Tract No. 7038 shown on map recorded in Book 73 at pages 31 and 32 of Maps, in the office of the

Recorder of said Los Angeles County.

Accepted by State of California August 1st, 1939 Copied by Hilliker August 14, 1939; compared by Stephens

2/ BY F.H. Brown 9-22-39

PLATTED ON INDEX MAP NO.

BY

PLATTED ON ASSESSOR'S BOOK NO.

PLATTED ON CADASTRAL MAP NO.

573 BY Hubbard 1-9-40

Minball CHECKED BY CROSS REFERENCED BY Rockhold 8-24-39

Recorded in Book 16799 Page 153 Official Records August 3, 1939 Grantors: Alvin Ludlow and Rachel C. Ludlow

State of California

Nature of Conveyance: Highway Deed Date of Conveyance: June 5, 1939

C.F. 2085

Consideration: \$1.00

Granted for: Public Highway Purposes

Description: The Southwesterly 30 feet of Lot 19 of Tract No. 7038 shown on map recorded in Book 73 at pages

31 and 32 of Maps, in the office of the Recorder of

said Los Angeles County.

Accepted by State of California: August 1, 1939 Copied by Hilliker August 14, 1939; compared by Stephens

PLATTED ON INDEX MAP NO.

21 BY VH Brown 9-22-39

PLATTED ON CADASTRAL MAP NO.

BY

PLATTED ON ASSESSOR'S BOOK NO. 573 BY Hubbard 1-9-40

Knishall CROSS REFERENCED BY Rockhold 8-24-39 CHECKED BY

Recorded in Book 16791 Page 226 Official Records August 3, 1939 General Petroleum Corporation of California, a corpora-Grantor: tion

Grantee: State of California
Nature of Conveyance: Quitc

Quitclaim Deed July 11, 1939

C.F.2085

Date of Conveyance: Consideration: \$1.00

Granted for:

Description:

- - QUITCLAIM unto the State of California an easement for public highway purposes upon, over and across all that real property in the City of Los Angeles, County of Los Angeles, State of California, described as:

That portion of Lot 1 in Block 1 of Tract No. 1626 (shown on map recorded in Book 20 at page 81 of Maps in the office

Of the Recorder of said Los Angeles County) described as follows:

Beginning at the most westerly corner of said lot; thence Northeasterly along the northwesterly line of said lot to a line which is parallel with and distant 30.00 feet Northeasterly, measured at right angles from that certain course having a length of 148.55 feet in the southwesterly line of said lot; thence Southeasterly along said parallel line, 163.52 feet; thence Easterly in a direct line to the intersection of the southeasterly line of said lot with a line which is parallel with and distant 40.00 feet, Northeasterly, measured at right angles from the said course in the Southwesterly line of said lot; thence Southwesterly, Westerly and Northwesterly along the boundary line of said lot to the point of beginning. In executing the Quitclaim Deed it is to be understood

that General Petroleum Corporation of California's interest in the subject premises is by virtue of that certain lease dated December 2, 1938, by and between Emma Zachritz, a widow, Lessor, and General Petroleum Corporation of California, Lessee, and this Quitclaim Deed is signed by General Petroleum

Corporation of California without any warranty whatever. Accepted by State of California August 1, 1939.

Copied by Hilliker August 14, 1939; compared by Stephens.

PLATTED ON INDEX MAP NO. _

21 BY V.H. Brown 9-22-39

PLATTED ON CADASTRAL MAP NO.

PLATTED ON ASSESSOR'S BOOK NO. 614 BY

Hubbard 1-10-40

Sumball cross referenced by Rockhold 8-24-39 CHECKED BY

Recorded in Book 16709 Page 369 Official Records August 3, 1939

Grantors: Carl W. Minton and Martha C. Minton

State of California Grantee:

Nature of Conveyance: Quitclaim Deed Date of Conveyance: July 31, 1939

Consideration: \$1.00

Granted for:

Description:

Part of Lot 29, of Tract 2982, as per map recorded in Book 35, page 31 of Maps, in the office of the County Recorder of said County, described as Lot commencing N. 12°38' W. 153.55 feet from the Southwest corner of said Lot 29; thence North 12°38' West 40.96 feet; thence N. 89°43' E. 152.83 feet; thence South 40 feet; thence S. 89°43' W. 144.17 feet to the point of beginning. the point of beginning.

This deed is being given for the express purpose of reconveying to the Grantee herein any interest acquired by that certain deed executed by the Grantee herein in favor of the Grantors herein, dated June 21, 1939, and recorded June 30, 1939, in Book 16672, page 334 of Official Records and is not intended

to convey any other interest in said property. Copied by Hilliker August 14, 1939; compared by Stephens.

PLATTED ON INDEX MAP NO.

28 BY Hyde 10-16-39

PLATTED ON CADASTRAL MAP NO.

BY

PLATTED ON ASSESSOR'S BOOK NO.

0.K. 775 BY Hubbard 4-29-40

CHECKED BY

CROSS REFERENCED BY. Rockhold 10-24-39

Recorded in Book 16822 Page 53 Official Records, Aug. 4, 1939 Grantor: La Canada Irrigation District

Grantee: William C. Brown Estate Company Nature of Conveyance: Quitclaim Deed

Date of Conveyance: July 26, 1939 Consideration: \$22.68

Granted for:

Description:

In the County of Los Angeles, State of California, Lot No. 56 of Tract #5216, as per map recorded in Book No. 56 on Page 33, of Maps, Records of

said County.

Copied by Houston Aug. 15, 1939; Compared by Rockhold.

PLATTED ON INDEX MAP NO. 5/04

BY H.B.R.

PLATTED ON CADASTRAL MAP NO. 1868227

BY OK CED

PLATTED ON ASSESSORS BOOK NO. 70

BY MOORE 3-6-40

CHECKED BY Kimba

CROSS REFERENCED BY Rockhold 8-28-39

Recorded in Book 16844 Page 3 Official Records, Aug. 9, 1939 Grantors: Bynner A. Martin and Elizabeth C. Martin

Grantee: El Monte School District Nature of Conveyance: Grant Deed Date of Conveyance: July 17, 1939 Consideration: \$10.00

Granted for:

That portions of Lots 3 and 4 of W. H. Freer Tract, in the County of Los Angeles, State of Description: California, as per map recorded in Book 3 Page 23 of Maps, in the office of the County Recorder

of said County, within the following described boundaries: Beginning at the intersection of the Westerly line of said Lot 3 with the said center line of Freer Street formerly Olive Street, as said center line is shown on Map of Tract No. 10727, recorded in Book 167 Pages 34 and 35 of Maps; thence Easterly along said center line and Easterly prolongation thereof 310.00 feet; thence Southerly parallel with said Westerly line 722.58 feet; thence Westerly parallel with center line of Olive Street 310.00 feet to said Westerly line; thence Northerly along said Westerly line 722.58 feet to the point of beginning.

EXCEPT the Northerly portion thereof within the lines of Freer Street as described in Deed recorded in Book 449 Page 201

Official Records.

ALSO EXCEPT that portion reserved for road purposes, by deed recorded in Book 6177 Page 209 of Deeds, Records of said

Accepted by El Monte School District Aug. 1, 1939; Harvey C. Patterson, President, Board of Trustees. Copied by Houston Aug. 18, 1939; Compared by Rockhold.

PLATTED ON INDEX MAP NO. 46 ok

BY H.B.R

PLATTED ON CADASTRAL MAP NO.

BY

PLATTED ON ASSESSORS BOOK NO. 817 BY La Rouche 2-1-40 CROSS REFERENCED BY Rockhold 8-29-39

Recorded in Book 16780 Page 315 Official Records, Aug. 9, 1939 Grantors: Felix Anthony, Irene J. Anthony and Clara Anthony Grantee: Los Angeles City High School District of Los Angeles

Nature of Conveyance: Grant Deed Date of Conveyance: June 19, 1939

Consideration: \$10.00

Granted for:

Lot 27 in Tract 3722, as per map recorded in Book 40 Page 54 of Maps, in the office of the County Recorder of said County. Description:

SUBJECT TO: 1. All taxes for the fiscal year 1939-40.

2. Covenants, conditions, restrictions, reservations, rights, rights of way and easements of record, if any. Accepted by Board of Education July 17, 1939; A. S. Nibecker, Jr., Business Manager and Architect. Copied by Houston Aug. 18, 1939; Compared by Rockhold.

PLATTED ON INDEX MAP NO. 704 BY H.B.R

PLATTED ON CADASTRAL MAP NO.

PLATTED ON ASSESSORS BOOK NO.

CHECKED BY KIMball CROSS REFERENCED BY Rockhold 8-28-39

Recorded in Book 16846 Page 10 Official Records, Aug. 9, 1939
Grantors: City of Los Angeles and Department of Water and Power of the City of Los Angeles by Board of Water and Power Commissioners of the City of Los Angeles

Grantee: Los Angeles City High School District of Los Angeles County

Nature of Conveyance: Quitclaim Deed Date of Conveyance: Mar. 14, 1939

Consideration: \$1,000.00

Granted for:

All of the right, title and interest of the City of Los Angeles and the Department of Water and Description: Power of the City of Los Angeles, granted in that certain deed recorded July 26, 1920 in Book 7314,

Page 14 of Deeds, Records of Los Angeles County, California, in and to that certain real property situate in the County of Los Angeles, State of California, bounded and described as follows, to wit:

A strip of land 10 feet in width being all that certain portion of Lot 3 of Lot M of the Rancho Los Palos Verdes as per L. S. 1-47, Records of Los Angeles County, lying within 5 feet on each side of the following described center line, to wit:

Beginning at a point on the South line of Fifteenth Street as shown on map of Vista del Oro Tract recorded in Book 37, Page 59 of Maps, Records of Los Angeles County, said point being 24.50 feet east of the west line of Alma Street produced; thence South parallel to and distant 24.50 feet from the Southerly production of Alma Street to an intersection with the North line of Peck's Grand View Tract, as per M.B. 8, Page 79, Records of Los Angeles County; provided that said pipe lines will be constructed at such depth and grade as will not in any way inter-fere with the proposed opening and grading of Alma Street thru said property.

Accepted by Board of Education July 10, 1939; A. S. Nibecker, Jr., Business Manager and Architect.

Copied by Houston Aug. 18, 1939; Compared by Rockhold.

PLATTED ON INDEX MAP NO. 29 %

BY H.B.R.

PLATTED ON CADASTRAL MAP NO. _

BY

PLATTED ON ASSESSORS BOOK NO. 289 Con By Amin

CHECKED BY Kimball

CROSS REFERENCED BY Rodkhold 8-29-39

C.S.B-936-1

Recorded in Book 16770 Page 379 Official Records, Aug. 9, 1939 STANDARD OIL COMPANE OF CALIFORNIA, a corporation, hereby consents to the construction of a public highway in accordance with that certain grant to the County of Los Angeles, State of California, dated March 25, 1937 and recorded in Book 14988, Bage 83 Official Records, records of said county, subject to and expressly saving, excepting and reserving unto itself, its successors and assigns, all its right and interest in and to the land therein described under that certain lease dated Mar. 28, 1923, notice of said lease, also dated Mar. 28, 1923, being recorded in Book 2091, Page 310, of Official Records of Los Angeles County, and any extensions, renewals or modifications thereof or substitutes therefor, but, nevertheless, upon the express conditions that with the exception of the rights express conditions that, with the exception of the rights hereinafter specifically reserved, said Standard Oil Company of California, its successors and assigns, shall not conduct

upon said strip of land, so long as said strip of land shall be used for highway purposes, any surface operations incidental to the development of oil, gas or other hydrocarbons therefrom.

(RESERVATIONS NOT COPIED)

Dated: June 16, 1939.

(Signed) STANDARD OIL COMPANY OF CALIFORNIA.

Accepted by County Aug. 1, 1939; Min. Bk. 252 Page Copied by Houston Aug. 18, 1939; Compared by Rockhold.

PLATTED ON INDEX MAP NO.

24 BY Woodley 10-6-39

PLATTED ON CADASTRAL MAP NO. ____ MB/77

BY

PLATTED ON ASSESSORS BOOK NO.

313 BY Hubbard 2-13-40

Kunball CROSS REFERENCED BY Rockhold 11-20-27 CHECKED BY

Recorded in Book 16799 Page 199 Official Records, Aug. 9, 1939 Grantors: Ernest Edward Pyles, Veterans' Welfare Board State of California, La Habra Heights Co. and La Habra Heights Mutial Water Co.

Grantee: County of Los Angeles
Nature of Conveyance: Easement
Date of Conveyance: Mar. 6, 1939 1939

Consideration:

Granted for: <u>Dorothea Road</u>
Road District 165

Search No. 2-3

C. S. Map No.

Description:

Parcel 1. That portion of Lot 16, La Habra Heights Tract, as shown on map recorded in Book 1, Page 8 et seq., of Official Maps, records of the County of Los Angeles, which lies northerly of the following described line:

Beginning at a point in that certain course in the southwesterly line of Dorothea Road, as shown on said map, which has a bearing and length of S. 57°55' E. 33.22 feet, said point being southeasterly along said course 25.12 feet from the northwesterly terminus of said course; thence westerly along a curve concave to the south, tangent to said certain course, and having a radius of 30 feet, a distance of 55.41 feet to its point of tangency in the easterly line of said road.

Excepting therefrom that portion thereof within said Dorothea Road.

To be known as DOROTHEA ROAD.

That portion of above mentioned Lot 16 which lies northerly of the following described line:

Beginning at a point in that certain curve in the south-orly line of above mentioned Dorothea Road, which is easterly line of above mentioned Dorothea Road, concentric with the curve having a radius of 289.15 feet and a length of 121.50 feet in the northwesterly line of said lot; said point being southwesterly along said certain curve 25.08 feet from the northeasterly terminus thereof; thence easterly along a surve concave to the south, tangent to said certain curve, and having a radius of 25 feet, a distance of 53.26 feet to its point of tangency in the southwesterly line of said road.

Excepting therefrom that portion thereof within said Dorothea Road.

To be known as DOROTHEA ROAD.

Accepted by County Aug. 1, 1939; Min. Bk. 253 Page Copied by Houston Aug. 18, 1939; Compared by Rockhold.

PLATTED ON INDEX MAP NO.

38 BY Woodley 3-21-40

PLATTED ON CADASTRAL MAP NO.

BY

PLATTED ON ASSESSORS BOOK NO. 343

BY Moore 3-22-40

- - N.G. -

(No content)

CHECKED BY J. Wilson CROSS REFERENCED BY Rockhold 10-31-39

Recorded in Book 16787 Page 308 Official Records August 9, 1939 Edwin R. Sorver and Raymond G. Thompson, Executors of the Estate of Louisa S. Janvier, Deceased

Grantee: County of Los Angeles
Nature of Conveyance: Road Deed
Date of Conveyance: June 22, 1939

Consideration:

Granted for: SUNSET AVENUE

Road District: Search No. 3 - 1

C. S. Map No. H. D. M. Book No.

That portion of Lot 2 of the Earl Tract, as shown on map recorded in Book 39, page 63, of Miscellaneous Records of the County of Los Angeles, within the Description: following described boundaries:

following described boundaries:

Beginning at the southwesterly corner of Tract No. 6358, as shown on map recorded in Book 103, pages 21 and 22, of Maps, records of said county; thence northerly in a direct line through the northwesterly corner of said last mentioned tract to the northerly line of said Lot 2; thence westerly along said northerly line to a line parallel with and 25 feet westerly, measured at right angles, from the westerly line of said Tract No. 6358; thence southerly along said parallel line to the northerly line of Fairmount Avenue as shown on said last mentioned map; thence easterly in a direct line to the point of beginning.

in a direct line to the point of beginning.

Excepting therefrom that portion thereof within Los Olivos
Lane (formerly Los Olivas Avenue) as shown on said last mentioned

map.

To be known as SUNSET AVENUE.

Description approved 7-25-39 by F. S. Dodds, Deputy

Form approved by W. B. McKesson, Deputy

Accepted by Bd. of Sup. Aug. 1, 1939; Min.Vol.252, Page
Copied by G. Cowan August 21, 1939; compared by Stephens.

PLATTED ON INDEX MAP NO.

57/ BY

PLATTED ON CADASTRAL MAP NO. 1928217 BY Drown 12-13-39

PLATTED ON ASSESSOR'S BOOK NO. 454

BY MOORE 3-14-40

CHECKED BY Kimba

CROSS REFERENCED BY Rockhold 10-17-39

Recorded in Book 16811 Page 21 Official Records August 9, 1939 Grantor: Chester Smith; American Securities Company, a corporation, Grantee: County of Los Angeles
Nature of Conveyance: Road Deed
Date of Conveyance: May 31, 1939 Consideration: Granted for: SAN FRANCISQUITO CANYON ROAD Road District: 507

Search No. 5 - 5

Description: That portion of the east half of the northeast quarter, and that portion of the northeast quarter of the southeast quarter, all in Section 22, Township 5 North, Range 16 West, S.B.M., within a strip of land 60 feet wide, lying 30 feet on each side of

the following described center line:

Beginning at a point in the southerly line of said section
which is North 89°46'10" West thereon 1038.25 feet from the southeast corner of said section, said point of beginning being a point on a curve concave to the southeast and having a radius of 1500 on a curve concave to the southeast and having a radius of 1500 feet, a radial line of said curve from said point of beginning bearing South 58°18'10" East; thence northeasterly along said curve 115.05 feet; thence North 36°05'30" East 150.05 feet to the beginning of a curve concave to the west, tangent to said last mentioned course, and having a radius of 3000 feet; thence northerly along said last mentioned curve 1593.05 feet; thence North 5°40'00" East 227.73 feet to the beginning of a curve concave to the east, tangent to said last mentioned course, and having a radius of 1500 feet; thence northerly along said last mentioned curve 525.71 feet; thence North 25°44'50" East 700 ft.

To be known as SAN FRANCISCHITO CANYON ROAD.

To be known as SAN FRANCISQUITO CANYON ROAD. Description approved 7-19-39 by F. W. Haskell, Deputy Form approved by W. B. McKesson, Deputy Accepted by Bd. of Sup. 8-1-39; Min. Vol. 252, Page - Copied by G. Cowan August 21, 1939; compared by Stephens.

PLATTED ON INDEX MAP NO.

17 BY V.H. Brown 11-9-39

PLATTED ON CADASTRAL MAP NO.

PLATTED ON ASSESSOR'S BOOK NO. 38202 BY Thinghe V=10-10 CHECKED BY CROSS REFERENCED BY Rockhold 11-3-39

Recorded in Book 16782 page 319 Official Records Aug. 9, 1939 Grantor:

Chester Smith; American Securities Company, a corporation, County of Los Angeles Trustee

Grantee: County of Los Angeles
Nature of Conveyance: Road Deed Date of Conveyance: May 31, 1939

Consideration:

Granted for: SAN FRANCISQUITO CANYON ROAD Road District: 507

Search No. 5 - 6

C. S. Map No.

That portion of the north half of the south half of the southeast quarter of Section 22, Township 5 North, Range 16 West, S.B.M., within a strip of land 60 feet wide, lying 30 feet on each side of the following described contact lines. Description: lowing described center line:

Beginning at a point in the southerly line of said section which is North 89°46'10" West thereon 1038.25 feet from the southeast corner of said section, said point of beginning being a point on a curve concave to the southeast having a radius of 1500 feet, a radial line of said curve from said point of beginning bearing South 58°18'10" East; thence northeasterly along said curve 115.05 feet; thence North 36°05'30" East 150.05 feet to the beginning of a curve concave to the west, tangent to said last mentioned course, and having a radius of 3000 feet; thence northerly along said last mentioned curve 1593.05 feet.

To be known as SAN FRANCISQUITO CANYON ROAD.

To be known as SAN FRANCISQUITO CANYON ROAD. Description approved 7-19-39 by F. W. Haskell, Deputy Form approved by W. B. McKesson, Deputy
Accepted by Bd. of Sup. 8-1-39; Min. ol. 252, Page Copied by G. Cowan August 21, 1939; compared by Stephens.

PLATTED ON INDEX MAP NO.

17 BY V.H. Brown 11-9-39

PLATTED ON CADASTRAL MAP NO.

BY

Inight 5-10-40 PLATTED ON ASSESSOR'S BOOK NO. 3823 BY CROSS REFERENCED BY Rockbold 11-2-39

Recorded in Book 16834 Page 61 Official Records August 9, 1939 Veterans Welfare Board of the State of California and Grantor: Ernest Edward Pyles, and La Habra Heights Co., a corporation, and La Habra Heights Mutual Water Co., a corporation County of Los Angeles Nature of Conveyance: Easement Date of Conveyance: March 6, 1939 Consideration: Granted for: Storm Drain
Road District: 105 Search_No. 329 - 1 C. S. Map No. That portion of Lot 16, La Habra Heights Tract, as shown on map recorded in Book 1, pages 8 et seq., of Official Maps, records of the County of Los Angeles, within a strip of land 3 feet wide, lying 1.5 feet on Description: within a strip of land 3 feet wide, lying 1.5 feet on each side of the following described center line:

Beginning at a point in that certain curve described as having a radius of 25 feet and a length of 53.26 feet in the deed for Dorothea Road recorded in Book 15724, page 164, Official Records of said county; said point being northwesterly along said curve 26.10 feet from the easterly terminus thereof, a radial line of said curve to said point of beginning bearing North 1°17' East; thence from said point of beginning South 3°17' East 80 feet.

The side lines of said strip of land shall be prolonged The side lines of said strip of land shall be prolonged northerly so as to terminate in the southerly line of Dorothea Road as shown on above mentioned map. Description approved 7-24-39 by F. S. Dodds, Deputy Form approved by W. B. McKesson, Deputy Accepted by Bd. of Sup. 8-1-39; Min. Vol. 252, Page - Copied by G. Cowan August 21, 1939; compared by Stephens. PLATTED ON INDEX MAP NO. 38 % BY H.B.C. PLATTED ON CADASTRAL MAP NO. BY PLATTED ON ASSESSOR'S BOOK NO. 343 BY Moore 3-22-40 CHECKED BY J. WISON CROSS REFERENCED BY Rockhold 10-16-39 Recorded in Book 16783 Page 328 Official Records August 9, 1939 Grantor: Riley Company Ltd., a corporation Grantee: <u>County of Los Angeles</u> Nature of Conveyance: <u>Fasement</u> COMPLETE AS TO SIGNATURES Date of Conveyance: June 9, 1939 Consideration: Granted for: Storm Drain
Road District: 506
Search No. 337 - 1
C. S. Map No. B-468-1
Description: The southerly B-468-1
The southerly 20 feet of that portion of Lot 4,
The southerly 20 feet of that portion of Lot 4,
Southerly 20 feet of that portion of Lot 4, Section 35, Township 4 North, Range 15 West, S.B.M., which lies between the Westerly line of Sand Canyon Road as described in deed to the County of Los Angeles, recorded in Book 12537, page 179, Official Records of said county, and a line parallel with and 360 feet westerly, measured along the southerly line of said lot, from said westerly line.
Description approved 7-20-39 by F. W. Haskell, Deputy

Description approved 7-20-39 by F. W. Haskell, Deputy Form approved by W. B. McKesson, Deputy Accepted by Bd. of Sup. 8-1-39; Min. Vol. 252, Page - Copied by G. Cowan August 21, 1939; compared by Stephens.

PLATTED ON INDEX MAP NO. 62.4

PLATTED ON CADASTRAL MAP NO. AOK 169 BY J. W./son 1-3-.40

CHECKED BY Kimball CROSS REFERENCED BY Rockhold 10-17-39

Recorded in Book 16787 Page 309 Official Records August 9, 1939 Security-First National Bank of Los Angeles, as Trustee under its Declaration of Trust D-6962 Grantor: Grantee: <u>Tounty of Los Angeles</u>
Nature of Conveyance: Easement Date of Conveyance: June 24, 1939 COMPLETE AS TO SIGNATURES Consideration: Road District: 502 335 - 1Search No. C. S. Map No. Description: The westerly 5 feet of Lot 3, Tract No. 9464, as shown on map recorded in Book 186, pages 39 and 40, of Maps, records of the County of Los Angeles.

Description approved 7-24-39 by F. S. Dodds, Deputy Form approved by W. B. McKesson, Deputy Accepted by Bd. of Sup. 8-1-39; Min. Vol. 252, Page -Copied by G. Cowan August 21, 1939; compared by Stephens. PLATTED ON INDEX MAP NO. 4/04 BY H.B.R. 1808225 BY Drown 11-20-39 PLATTED ON CADASTRAL MAP NO. BY Keinball 1-12-40 PLATTED ON ASSESSOR'S BOOK NO. 789 OK inball CROSS REFERENCED BY Rockhold 10-17-39 Recorded in Book 16808 Page 197 Official Records August 9, 1939 Grantor: Mary C. De Mund Grantee: County of Los Angeles
Nature of Conveyance: Road Deed
Date of Conveyance: June 9, 1939 COMPLETE AS TO SIGNATURES Consideration: Granted for: 104TH STREET Road District: 203
Search No. 2 - 10
C. S. War W. C. S. Map No. The northerly 30 feet of Lot 18, Sunnyside Heights, as shown on map recorded in Book 8, page 88, of Maps, Description: records of the County of Los Angeles. To be known as 104th Street.

Description approved 7-18-39 by F. W. Haskell, Deputy Form approved by W. B. McKesson, Deputy
Accepted by Bd. of Sup. 8-1-39; Min. Vol. 252, Page Copied by G. Cowan August 21, 1939; compared by Stephens. 26 BY Weigh Ourian 10-5-39. PLATTED ON INDEX MAP NO. PLATTED ON CADASTRAL MAP NO. PLATTED ON ASSESSOR'S BOOK NO. 3/8 CHECKED BY Kimball CROSS REFERENCED BY Rockhold Recorded in Book 16775 Page 352 Official Records August 9, 1939 Grantor: George H. Smyth and Jessie F. Smyth Grantee: County of Los Angeles Nature of Conveyance: Road Deed June 30, 1939 Date of Conveyance:

Consideration:

C. S. Map No.

Search No. 5 - 2

Road District: 2
Search No. 5

Description:

That portion of Lot 30, Tract No. 3480, as shown on map recorded in Book 40, page 50, of Maps, records of the County of Los Angeles, within a strip of land 25 feet wide, the southeasterly and easterly lines of which are the northwesterly and westerly lines of that certain parcel of land described in Parcel 1 of a deed to Fred W. Kirchner et ux, recorded in Book 11484, page 19, Official Records of said county. Excepting therefrom that portion thereof within Garvey Avenue of

record.

To be known as LA MADERA AVENUE.

Description approved 7-18-39 by F. S. Dodds, Deputy Form approved by W. B. McKesson, Deputy Accepted by Bd. of Sup. 8-1-39; Min, Vol. 252, Page -Copied by G. Cowan August 21, 1939; compared by Stephens.

PLATTED ON INDEX MAP NO.

46 BY Thugh Duran 9-18-39.

PLATTED ON CADASTRAL MAP NO.

PLATTED ON ASSESSOR'S BOOK NO. 344 BY La Rouche 2-16-40 Smilel Cross Referenced By Rockhold 11-16-32 CHECKED BY

Recorded in Book 16808 Page 198 Official Records August 9, 1939

Wilshire Oil Company, Inc., a corporation Grantor:

Grantee: County of Los Angeles Nature of Conveyance: Road Deed Conveyance: June 15, 1939 COMPLETE AS TO SIGNATURES

Consideration:

Granted for: FOSTER ROAD Road District: 116

Search No. 2 - 1

C. S. Map No.

The southerly 30 feet of the northwest quarter and the northerly 30 feet of the southwest quarter, of Description: Section 16, Township 3 South, Range 11 West, in the Rancho Los Coyotes, as shown on map recorded in Book 7425, pages 20 and 21, Official Records of the County of Los Angeles.

To be known as FOSTER ROAD.

Description approved 7-24-39 by F. S. Dodds, Deputy Form approved by W. B. McKesson, Deputy Accepted by Bd. of Sup. August 1, 1939; Min. Vol. 252, Page -Copied by G. Cowan August 21, 1939; compared by Stephens.

PLATTED ON INDEX MAP NO.

34 BY Woodley 3-19-40

PLATTED ON CADASTRAL MAP NO.

BY

PLATTED ON ASSESSOR'S BOOK NO. 152

BY ~100re 4-5-40

CHECKED BY J. W/Son

CROSS REFERENCED BY Rockhold 11-16-39

Recorded in Book 16765 Page 373 Official Records August 9, 1939

Mary C. De Mund Grantor:

County of Los Angeles

COMPLETE AS TO SIGNATURES

Nature of Conveyance: Road Deed Date of Conveyance: June '9,1939

Consideration:

Granted for: WESTERN AVENUE C.S. 7995-1

Road District: Search No. 7-6,7,8

C. S. Map No.

The easterly 10 feet of the westerly 20 feet of Lots 21, 22, 49, 50, 51 and 52, Sunnyside Heights, as shown Description:

on map recorded in Book 8, page 88, of Maps, records of the County of Los Angeles.

Excepting therefrom those portions thereof within 106th Street and 108th Street of record.

That portion of above mentioned Lot 21, within the following described boundaries:

Beginning at the intersection of the northerly line of said last mentioned lot with the easterly line of the westerly 20 feet of said lot; thence easterly along said northerly line to the beginning of a cure concave to the southeast, tangent to said northerly and easterly lines, and having a radius of 15 feet; thence southwesterly along said curve to said easterly line; thence northerly in a direct line to the point of beginning.

in a direct line to the point of beginning.

That portion of above mentioned Lot 22 within the following

described boundaries:

Beginning at the intersection of the easterly line of the westerly 20 feet of said last mentioned lot with the northerly line of the southerly 30 feet of said lot; thence northerly along said easterly line to the beginning of a curve concave to the northeast, tangent to said easterly and northerly lines, and having a radius of 15 feet; thence southeasterly along said curve to said northerly line; thence westerly in a direct line to the point of beginning.

That portion of above mentioned Lot 49 within the following

described boundaries:

Beginning at the intersection of the easterly line of the westerly 20 feet of said last mentioned lot with the southerly line of the northerly 30 feet of said lot; thence easterly along said southerly line to the beginning of a curve concave to the southeast, tangent to said easterly and southerly lines, and having a radius of 15 feet; thence southwesterly along said curve to said easterly line; thence northerly in a direct line to the point of beginning.

That portion of above mentioned Lot 50 within the following

described boundaries:

Beginning at the intersection of the southerly line of said last mentioned lot with the easterly line of the westerly 20 feet of said lot; thence northerly along said easterly line to the beginning of a curve concave to the northeast, tangent to said easterly and southerly lines, and having a radius of 15 feet; thence southeasterly along said curve to said southerly line; thence westerly in a direct line to the point of beginning.

That portion of above mentioned Lot 51 within the following

described boundaries:

Beginning at the intersection of the northerly line of said last mentioned lot with the easterly line of the westerly 20 feet of said lot; thence easterly along said northerly line to the beginning of a curve concave to the southeast, tangent to said northerly and easterly lines, and having a radius of 15 feet; thence southwesterly along said curve to said easterly line; thence northerly in a direct line to the point of beginning.

That portion of above mentioned Lot 52 within the following

described boundaries:

Beginning at the intersection of the easterly line of the westerly 20 feet of said last mentioned lot with the northerly line of the southerly 40 feet of said lot; thence northerly along said easterly line to the beginning of a curve concave to the northeast, tangent to said easterly and northerly lines, and having a radius of 30 feet; thence southeasterly along said curve to said northerly line; thence westerly in a direct line to the point of beginning.

To be known as WESTERN AVENUE.

Description approved 7-20-39 by F. W. Haskell, Deputy

Form approved by W. B. McKesson, Deputy

Accepted by Bd. of Sup. 8-1-39; Min. Vol. 252, Page
Copied by G. Cowan August 21, 1939; compared by Stephens.

PLATTED ON INDEX MAP NO.

PLATTED ON CADASTRAL MAP NO.

E PLATTED ON ASSESSOR'S BOOK NO. 3/8

BY Things 2-9-40

32 CHECKED BY Kinital CROSS REFERENCED BY Rockhold 11-24-39

Recorded in Book 16780 Page 322 Official Records August 9, 1939 Flintridge Country Club Holding Company, a corporation First Trust and Savings Bank of Pasadena, a corporation Grantor: Flintridge Country Club, a corporation

Home Telephone and Telegraph Company of Pasadena,

County of Los Angeles
Conveyance: Road Deed Nature of Conveyance: Road Deed Nature of Conveyance: May 16, 1938 Date of Conveyance:

Consideration:

BERKSHIRE AVENUE Granted for: Road District:

Search No. 2 - 2

C. S. Map No.

Description:

7

Those portions of Lot 10, Tract No. 4761, as shown on map recorded in Book 51, page 41 of Maps, records of the County of Los Angeles, and of Lot 1, Block 23, Flintridge, Sheet 14, as shown on map recorded in Book 35, page 49 of Maps, records of said county, all within a strip of land 60 feet wide, lying 30 feet on each

H:30-1-2

a strip of land 60 feet wide, lying 30 feet on each side of the following described center line:

Beginning at the intersection of a line that is parallel with and 25 feet westerly, measured at right angles, from the westerly line of Lot 9, said Tract No. 4761, with the center line of Berkshire Avenue, as shown on said last mentioned map; said center line having a bearing of South 67°26'55" East; thence South 68°52'51" East 170.73 feet to the beginning of a curve concave to the north and having a radius of 500 feet; thence easterly along said curve 160.30 feet; thence South 87°15' East 369.96 feet to the beginning of a curve concave to the north and having a radius of 500 feet; thence easterly along said last mentioned curve 182.35 feet; thence North easterly along said last mentioned curve 182.35 feet; thence North 71°51'15" East 112.92 feet to the beginning of a curve concave to the south and having a radius of 206.66 feet; thence easterly along said last mentioned curve 246.26 feet; thence South 39°52'14" East 411.93 feet; thence South 40°11'04" East 502.16 feet to the beginning of a curve concave to the northeast and having a radius of 443.38 feet; thence southeasterly along said last mentioned curve 78.79 feet; thence South 50°21'56" East 114.04 feet to the beginning of a curve concave to the northeast and having a radius of 350 feet:

curve concave to the northeast and having a radius of 350 feet; thence southeasterly along said last mentioned curve 177.88 feet.

All curves are tangent to the straight lines which they join.

The side lines of said strip of land are to be prolonged or shortened at the angle points so as to terminate in their points of intersection.

Excepting from above described strip of land any portions thereof within those certain parcels of land described in Parcels 9 and 108 of a deed to the Security-First National Bank of Los Angeles, recorded in Book 11,833, page 317, Official Records of said county.
To be known as BERKSHIRE AVENUE.

Description approved 7-17-39 by F. S. Dodds, Deputy Form approved by W. B. McKesson, Deputy
Accepted by Bd. of Sup. 8-1-39; Min. Vol. 252, Page Copied by G. Cowan August 21, 1939; compared by Stephens.

50 Hyde 11-6-39 51 BY " 11-24-39 PLATTED ON INDEX MAP NO. _

PLATTED ON CADASTRAL MAP NO. 180 B 229 BY Reynolds 3-22-40

BY Moore 3-19-40 PLATTED ON ASSESSOR'S BOOK NO. 789

CHECKED BY J. Wilson CROSS REFERENCED BY Rockhold 11-27-39

Recorded in Book 16835 Page 81 Official Records Aug. 10, 1939 Grantor: Southern Pacific Railroad Company, a corporation;

Southern Pacific Company, a corporation County of Los Angeles C.S.B-/45-5 Soledad Cñ Rd. 4/6

Nature of Conveyance: Agreement and Easement

Date of Conveyance: June 27, 1939

to-wit:

Consideration: Note - Tie dist to 1/4 Sec. Cor. appar.wg.

Granted for: Highway Purposes Description: -- that certain piece or parcel of land situate, lying and being in the Southeast Quarter of the Southwest Quarter of Section 10, Township 4 North, Range 14 West, S.B.B.&M., County of Los Angeles, State of California, more particularly described as follows,

Beginning at a point on the southerly line of the relocated right of way of the Southern Pacific Railroad Company, which point bears North 19°40'10" West, a distance of 693.50 feet from the South Quarter Corner of said Section 10; thence South 77°42'39" West along said Southerly right of way line, parallel with and West along said Southerly right of way line, parallel with and 100.00 feet measured at right angles southerly from the relocated center line of main track of said Southern Pacific Railroad Company, a distance of 113.84 feet to a point; thence North 57°38'21" West, 284.58 feet to a point on the Northerly line of said right of way; thence North 77°42'39" East, along said Northerly right of way line, parallel with and 100.00 feet measured at right angles northerly from the said relocated center line of main track, a distance of 113.84 feet to a point; thence South 57°38'21" East, 284.58 feet to the point of beginning containing an area of 0.523 284.58 feet to the point of beginning, containing an area of 0.523 an acre, more or less.

The location of said piece or parcel of land is shown in tinted red coloring on C. E. Drawing 15342, Sheet 1, hereto attached

and made a part of this agreement.

SECTIONS 2, 3, 4, and 5 not copied.
6. County shall, at its expense, in accordance with said Decision No. 31050, legally close and cause to be abandoned for highway purposes and for any public use whatsoever, except for railroad purposes, all of those certain pieces or parcels of land situate, lying and being in the County of Los Angeles, State of California, more particularly described as follows, to-wit:

A piece or parcel of land situate, lying and being in the Southeast Quarter of the Southwest Quarter of Section 10,

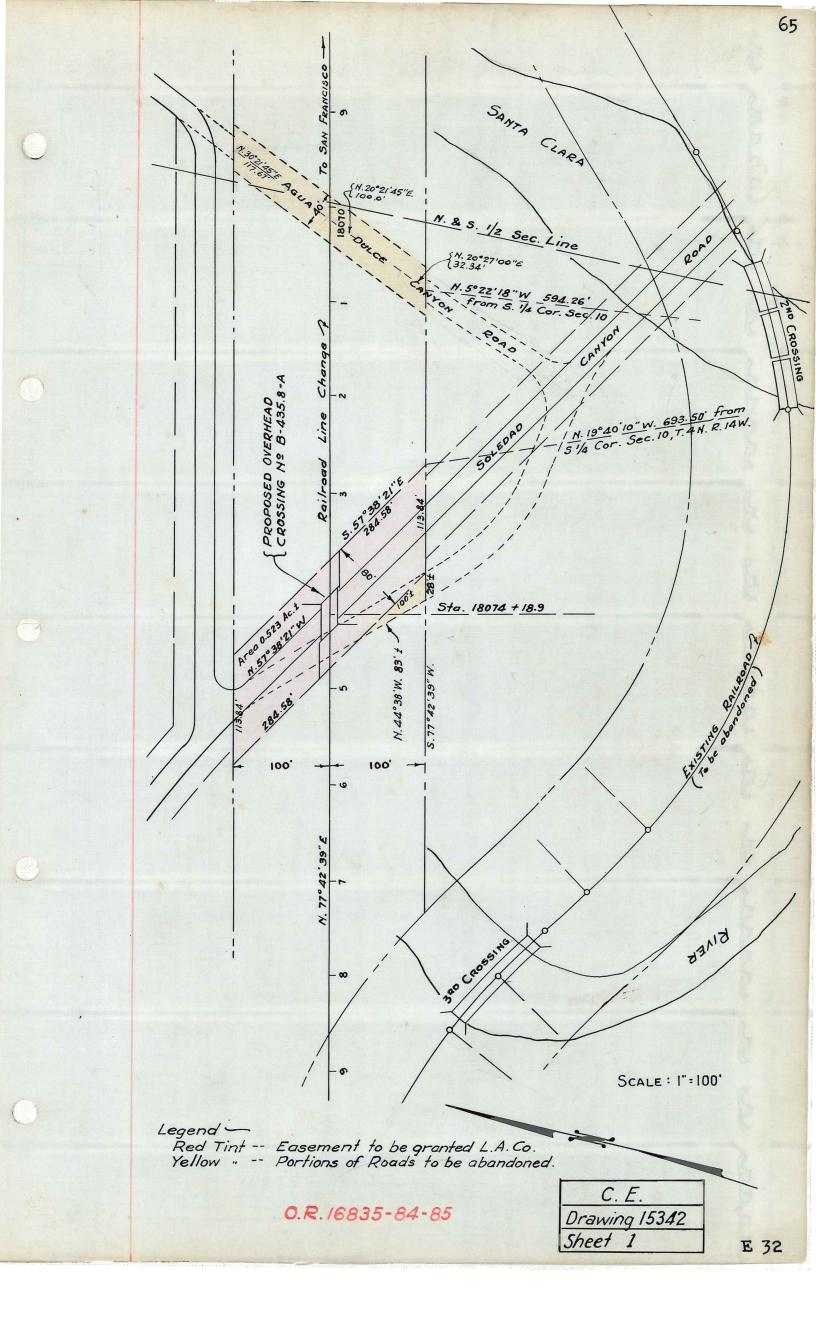
Township 4 North, Range 14 West, S.B.B.&M., said County and

State, more particularly described as follows:

Commencing at a point on the southerly line of the relocated right of way of the Southern Pacific Railroad Company, which point bears Northl9°40'10" West, a distance of 693.50 feet from the South Quarter Corner of said Section 10; thence South 77°42'39" West, along the said southerly right of way line, parallel with and 100.00 feet measured at right angles southerly from the relocated center line of main track of said Southern Pacific Railroad Company center line of main track of said Southern Pacific Railroad Company, a distance of 113.34 feet to point of beginning of parcel of land hereinafter described; thence, continuing South 77°42'39" West along said southerly right of way line a distance of 28 feet, more or less; thence North 44°38' West, a distance of 83 feet, more or less, to a point which is 40 feet southwesterly at right angles from the center line of the County Road known as Soledad Canyon Road the center line of the County Road known as Soledad Canyon Road, between Russ and Lang; thence South 57°38'21" East, along a line parallel with and 40 feet southwesterly at right angles from the center line of said County Road, a distance of 100 feet, more or less to point of hebitaning to point of beginning.

All that portion of a 40 foot road, known as Aqua Dulce Canyon Foad, situatein the South Half of Section 10, Township 4 North, Range 14 West, S.B.B.&M., said County and State, the center line of which is described as follows:

Beginning at a point which bears North 5°22'18" west from the South Quarter Corner of said Section 10, a distance of 594.26 feet,



This Page Is Intentionally Blank

which point is also distant 100 feet southerly, at right angles, from the surveyed center line for the relocation of the Southern Pacific Railroad Company's main track; thence North 20°27'00" East 32.34 feet; thence North 20°21'45" East 100 feet; thence North 30°21'45" East 117.67 feet to a point distant 100 feet northerly at right angles from said surveyed center line.

The side lines of the above described portion of 40 foot road to be abandoned are to be lengthened or shortened so as to and

to be abandoned are to be lengthened or shortened so as to end in lines parallel with and distant 100 feethortherly and southerly

at right angles from said surveyed center line.

The locations of said pieces or parcels of land are shown in tinted yellow coloring on said C. E. Drawing 15342.

FURTHE CONDITIONS NOT COPIED)

Signed by Southern Pacific Railroad Company; Southern Pacific Company and County of Los Angeles.

Description approved 6-17-39 by F. W. Haskell, Deputy Form approved by W. B. McKesson, Deputy Accepted by Bd. of Sup. 6-27-39; Min. Book No. 251, Page 333 Copied by G. Cowan August 21, 1939; compared by Stephens.

PLATTED ON INDEX MAP NO. _

16 BY VH. Brown 10-31-39

PLATTED ON CADASTRAL MAP NO.

BY

PLATTED ON ASSESSOR'S BOOK NO. 169 BY Habiard 3-1-

Kuilvell CHECKED BY

CROSS REFERENCED BY Rockhold 11-29-39

Recorded in Book 16763 Page 181 Official Records Aug. 10, 1939 Grantor: Marblehead Land Company, a corporation

County of Los Angeles Nature of Conveyance: Grant Deed Date of Conveyance: July 14, 1939

C.S.B-1464 C.S.B-1260-2

Date of Conveyance: Ju Consideration: \$10.00

Granted for:

Site for Point Dume Patrol Station
That portion of the Rancho Topanga Malibu Sequit,
as shown on map recorded in Book 1, pages 414 et
seq., of Patents, records of the County of Los Angeles, Description:

within the following described boundaries: Beginning at a point on the curve having a radius of 2500 feet and a length of 2000.04 feet in the center line of the 80 foot strip of land described in deed to the State of California for highway purposes, recorded in Book 15,228, page 342, Official Records of said county, said point being easterly along said curve 742.49 feet from the westerly terminus thereof, said terminus being Engineer's Station 575+00.49, as described in said deed; thence from said point of beginning, easterly along said center line 172.24 feet; thence South 2°33'26" East along a prolonged radial line of said curve 150.24 feet to the northerly line of the 80 foot strip of land described in final order of condemnation for public highway purposes, recorded in Book 9434, page 338, Official Records of said county; thence westerly along said northerly line 189.17 feet to the southerly prolongation of the radial line of above mentioned curve, which passes through the point of beginning; thence North 1°23'25" East along said last mentioned prolongation 192.78 feet to

curve, which passes through the point of beginning; thence North 1°23'25" East along said last mentioned prolongation 192.78 feet to said point of beginning.

Excepting therefrom that portion thereof within first above mentioned 80 foot strip of land.

It is understood and agreed, by and between the Grantor and the Grantee, that the real property hereinbefore mentioned is to be used as a site for the Point Dume Patrol Station of the Department of Forester and Fire Warden of the Grantee.

It is further understood and agreed that if the Grantee shall not, within a period of 6 months from and after the date of the acceptance of this deed by order of the Board of Supervisors of Grantee, commence the construction and erection of a suitable building or buildings upon said real property for said patrol station, then and in such event said real property shall ipso facto revert to and revest in the Grantor, its successors and assigns, as of its first and former estate.

Description approved 7-24-39 by F. w. Haskell, Deputy Form approved by Earl O. Lippold, Deputy County Counsel Accepted by Bd. of Sup. 8-8-39; Min.Bk. No. 252, Page - Copied by G. Cowan Aug. 21, 1939; compared by Stephens.

PLATTED ON INDEX MAP NO.

19 BY V.H. Brown 11-16-39

PLATTED ON CADASTRAL MAP NO.

BY

PLATTED ON ASSESSOR'S BOOK NO. 282

Bromight 4-2-1

CHECKED BY Kimball

CROSS REFERENCED BY Rockhold 11-24-39

Recorded in Book 16775 Page 363 Official Records Aug. 10, 1939

County of Los Angeles

Grantee: Southern California Telephone Company
Nature of Conveyance: Grant of Easement
Date of Conveyance: July 25, 1939

Consideration:

Granted for:

Pole Line Purposes
That certain 15 foot strip of land dedicated for public Description:

Description: That certain 15 foot strip of land dedicated for public utilities purposes in Block B, Tract No. 10996, as shown on map recorded in Book 193, page 4 et seq., of Maps, records of the County of Los Angeles.

Reserving to the grantor the right to grant other and additional rights of way, ETC.

Description approved 6-19-39 by F. S. Dodds, Deputy

Form approved by Earl O. Lippold, Deputy County Counsel
Copied by G. Cowan Aug. 21, 1939; compared by Stephens.

PLATTED ON INDEX MAP NO. 324

BY H.B.R.

PLATTED ON CADASTRAL MAP NO.

BY

PLATTED ON ASSESSOR'S BOOK NO. 3210K

BY MOOREZ-14-40

CHECKED BY Kninball CROSS REFERENCED BY Rockhold 8-28-39

Recorded in Book 16810 Page 185 Official Records Aug. 10, 1939

Grantor: County of Los Angeles
Grantee: Southern California Telephone Company, a corporation
Nature of Conveyance: Grant of Easement
Date of Conveyance: July 25, 1939

Consideration: Granted for:

Pole Line Purposes
All those certain 7.5 foot strips of land dedicated Description: as public utility easements on map of Tract No. 10884, recorded in Book 189, pages 21 and 22, of Maps, records of the County of Los Angeles.

Reserving to the grantor the right to grant other and additional

rights of way, ETC.

Description approved 6-19-39 by F. S. Dodds, Deputy Form approved by Earl C. Lippold, Deputy County Counsel Copied by G. Cowan Aug. 21, 1939; compared by Stephens.

PLATTED ON INDEX MAP NO. 44 ok

BY H.B.R.

PLATTED ON CADASTRAL MAP NO.

BY

PLATTED ON ASSESSOR'S BOOK NO. 707 ack BY Hubbard 3-1-40

CHECKED BY Jun 12 CROSS REFERENCED BY Rockhold 8-28-39 Recorded in Book 16799 Page 209 Official Records Aug. 10, 1939

Robert A. Hightower and Ida M. Hightower Grantor: San Marino Elementary School District Grantee:

Nature of Conveyance: Grant Deed Date of Conveyance: July 5, 1939

Consideration: \$1.00

Granted for:

A portion of Tract No. 425, as shown on map recorded in Book 14, page 170 of Maps, in the office of the County Recorder of Los Angeles County, State of Description: California, described as follows:

Beginning at a point in the Northwesterly boundary line of said Tract No. 425 distant S. 66°39' W, 246.75 feet from the most Northerly corner of said tract; thence S. 23°21' E, 200 feet to a point of intersection with a line parallel with and distant Southeasterly, 200 feet, measured at right angles, from the Northwesterly boundary line of said Tract No. 425; said parallel line being the boundary line of that certain parcel of land conveyed by Robert A. Hightower and Ida M. Hightower to the San Marino City School District by deed recorded in Book 6720, page 249, of Official Records, in the office of said County Recorder; thence S. 66°39' W. along the boundary line of said parcel of land, 200 feet, more or less, to an angle point therein; thence N. 23°21' W. along the boundary line of said parcel of land, 200 feet to the most Northerly corner of said parcel of land, said corner being a point in the corner of said parcel of land, said corner being a point in the Northwesterly boundary line of said Tract No. 425; thence N. 66°39' E. along the Northwesterly boundary line of said Tract No. 425, 200 feet, more or less, to the point of beginning.

SUBJECT TO: (1) General and special taxes for the fiscal

year 1939-1940.

(2) An easement for a pipe line, as granted to Henry D. McDonald and wife, by deed recorded in Book 638, Page 64 of Deeds.

An easement for driveway purposes over that portion of said land described as follows: Beginning at the Northwest corner of said land; thence along the Northwest line thereof, North 66°39! East 15 feet to the beginning of a curve concave to the Southeast tangent to the last described course and having a radius of 14.60 feet; thence Southwest along said curve 10.72 feet to the beginning of a compounding curve concave to the Southeast, having a radius of 34 feet; thence Southerly along said curve 7.92 feet to a point in the Westerly line of said land; thence North 23°21' West along said Westerly line 9.69 feet to the point of beginning, as granted to the San Marino City School District of Los Angeles County, by deed recorded in Book 6720 Page 249. Los Angeles County, by deed recorded in Book 6720 Page 249,

Official Records.
Accepted by Bd. of Trustees July 25, 1939 Copied by G. Cowan Aug. 21, 1939; compared by Stephens.

PLATTED ON INDEX MAP NO. 44 %

BY H.B.R.

PLATTED ON CADASTRAL MAP NO.

PLATTED ON ASSESSOR'S BOOK NO. 822

BY MOORE 4-3-40

CROSS REFERENCED BY Rockhold 8-28-39

Recorded in Book 16798 Page 116 Official Records Aug. 10, 1939

Littlerock Creek Irrigation District Charles G. Van Deren and Harriet A. V of survivorship (Joint Tenants) Van Deren, with right Grantee:

of survivorship (Joseph Grant Deed Nature of Conveyance: Date of Conveyance: July 4, 1939

\$375.00 Consideration:

Granted for:

2.91 Acres, commencing 165 feet West of center line of Avenue U8 and 80th Street East; thence West 165 Description: feet; thence South 540 feet; thence East 330 feet;

thence North 270 feet; thence West 165 feet; thence North 270 feet to said center line and to point of beginning; being part of the East 1/2 of the Northwest 1/4 of the Southwest 1/4 of Section 13, Township 5 North, Range 11 West, S.B.B.&M.

EXCEPT a strip of land 30 feet wide on the North side for street

or road purposes.

Copied by G. Cowan Aug. 21, 1939; compared by Stephens.

PLATTED ON INDEX MAP NO. 66 %

BY H.B.R.

PLATTED ON CADASTRAL MAP NO.

PLATTED ON ASSESSOR'S BOOK NO. 126 BY Hubbard 1-3-40

Mulall CROSS REFERENCED BY Rockhold 8-28-39 CHECKED BY

Recorded in Book 16781 Page 334 Official Records Aug. 10, 1939

Grantor: Joseph Francis Walsh Grantee: State of California Nature of Conveyance: Highway Deed

C.S.B-1150

Date of Conveyance: June 14, 1939

Consideration: \$1.00

Granted for: Public Highway and consent to the location, establish-Description: ment and construction of such highway thereon and the construction and maintenance of a fence and incidents

thereto That portion of Lot 53, of "Resubdivision of the Raymond Improvement Company's Tract " shown on map recorded in Book 55 of Miscellaneous Records, pages 15 and 16, records of said Los Angeles County laneous Records, pages 15 and 16, records of said Los Angeles County, being a portion of the 40-foot strip of land lying between Lots 1 and 2 as shown on map of Tract No. 540, recorded in Book 17 of Maps, page 52, records of said County; that portion of Lot 54 of said "Resubdivision of the Raymond Improvement Company's Tract"; that portion of Block "W" shown on map of The Raymond Addition to Pasadena, recorded in Book 18 of Miscellaneous Records, pages 19 to 21 inclusive, records of said County; that portion of Lot 2 in Block "C", and those portions of Lots 19 and 20 in Block "B" as shown on said map of The Raymond Addition to Pasadena, and those portions of the two parcels of land formerly portions of Allendale-Road and Wallis Street as said streets are shown on said map of The Raymond Addition to Pasadena, included within the one-foot strip of land conveyed by to Pasadena, included within the one-foot strip of land conveyed by deed dated April 24, 1939, from The Southern Pacific Railroad Company, a corporation, and its Lessee the Southern Pacific Company, a corporation ation, to Joseph Francis Walsh.

AND FURTHER, the Grantor herein grants all his rights of ingress or egress to or from the hereinabove described one-foot strip of land to or from the State Highway, known as "Arroyo Seco Parkway", adjoining the hereinabove described one-foot strip of land on the west, other than by means of public roads connecting therewith; and grants all his rights of any use of said one-foot strip of land whatsoever. Accepted by State of California June 14, 1939 Copied by G. Cowan August 21, 1939; compared by Stephens.

PLATTED ON INDEX MAP NO.

8 BY Jugh Qurian 11-24-39.

PLATTED ON CADASTRAL MAP NO.

51 - - La Rouche 1 - 3 - 00

PLATTED ON ASSESSOR'S BOOK NO.

191 --- Hubbard 1-3-40

CHECKED BY Kimball CROSS REFERENCED BY Rockhold 8-31-39

Recorded in Book 16804 Page 216 Official Records Aug. 10, 1939 Grantor: Southern Pacific Railroad Company, a corporation and its Lessee, Southern Pacific Company, a corporation Grantee: State of California
Nature of Conveyance: Grant Deed
Date of Conveyance: April 24, 1939

C.5.8-1150

Consideration: \$10.00

Granted for:

E-32

That portion of Lot 53, of "Resub-Description: PARCEL NO. division of the Raymond Improvement Company's Tract" division of the Raymond Improvement Company's Tract" shown on map recorded in Book 55 of Miscellaneous Records, pages 15 and 16, records of said Los Angeles County, being a portion of the 40 foot strip of land lying between Lots 1 and 2 as shown on map of Tract No. 540, recorded in Book 17 of Maps, page 52, records of said County; that portion of Lot 54 of said "Resubdivision of the Raymond Improvement Company's Tract"; that portion of Block "W" shown on map of The Raymond Addition to Pasadena, recorded in Book 18 of Miscellaneous Records, pages 19 to 21 inclusive, records of said County; those portions of Lots 1 and 2 in Block "C"; and those portions of Lots 7, 8, 9, 10, 11, 12, 19 and 20 in Block B" as shown on said map of The Raymond Addition to Pasadena, lying within a strip of land 93 feet wide, being 47 feet wide on the westerly a strip of land 93 feet wide, being 47 feet wide on the westerly side, and 46 feet wide on the easterly side of the following de-

scribed base line:

BEGINNING at the intersection of the center line of Broadway, loo feet wide, with the center line of Glenarm Street, 80 feet wide, as said streets are shown on said Map of The Raymond Addition to Pasadena; thence South 0°04'35" West, along the southerly prolongation of said center line of Broadway, a distance of 13.70 feet: thence Southerly along a tangent curve concave easterly feet; thence Southerly along a tangent curve concave easterly having a radius of 1600 feet, through an angle of 19049'35", an arc distance of 553.66 feet; thence tangent South 19045' East, arc distance of 553.66 feet; thence tangent South 19°45' East, 317.81 feet; thence southerly along a tangent curve concave westerly having a radius of 3000 feet, through an angle of 4°44'04", an arc distance of 247.90 feet to a point in the northwesterly line of said Tract No. 540, distant along said northwesterly line South 36°40' West, 154.74 feet from a 2 inch iron pipe marking the most northerly corner of Lot 1 of said Tract No. 540; the said last mentioned curve being the northerly extension of the curve last described in the base line in Parcel 1 in deed to the State of California recorded in Book 14909, of Official Ecords, page 207, records of said County: thence continuing southerly along said curve. records of said County; thence continuing southerly along said curve, 825.48 feet to the end of same.

PARCEL NO. 2 - That portion of said Lot 7 in Block

"B" of The Raymond Addition to Pasadena, described as

follows:

BEGINNING at the intersection of the easterly line of the hereininabove described 93 foot stripof land with the southerly line of
said Glenarm Street; thence South 89°57'25" East, along said
southerly line 15.94 feet; thence Southwesterly, from a tangent
which bears South 72°42'06" West, along a curve concave southeasterly
having a radius of 22 feet, through an angle of 74°23'35", an arc
distance of 28.56 feet to the point of tangency of said curve with
the easterly line of said 93 foot strip of land; thence northerly
along said easterly line 21.67 feet to the point of beginning.
EXCEPTING from said 93 foot strip of land that portion of said
Lot 54 of "Resubdivision of The Raymond Improvement Company's

Lot 54 of "Resubdivision of The Raymond Improvement Company's Tract described in the Final Order of Condemnation in the case entitled "City of Pasadena vs. Southern Pacific Railroad Company, corporation, et al, a certified copy of which Order is recorded in Book 11968 of Official Records, page 343, records of Los Angeles

County. RESERVING, however, unto said first parties, their successors and assigns, the right to construct, maintain, use and operate on the present or other grade, railroad tracks and appurtenances thereto, upon, along or across that portion of the above described land lying within said Lots 7, 8, 9, 10, 11 and 12 in Block "B" as shown on said map of The Raymond Addition to Pasadena, the center lines of said railroad tracks being more particularly described as follows:

Beginning at a point on the northerly line of said Lot 7 distant thereon easterly 28 feet more or less from the northwest corner of said Lot 7; thence southeasterly, 134 feet more or (1)less to a point distant 46 feet easterly measured radially from the base line described in Parcel No. 1 herein.

(2) Beginning at a point on the northerly line of said Lot 7 distant thereon easterly 44 feet more or less from the northwest corner of said Lot 7; thence southeasterly, 128 feet more or less to a point distant 46 feet easterly measured radially from the base line described in Parcel No. 1 herein.

(FURTHER CONDITIONS NOT COPIED)

Accepted by State of California June 13, 1939 Copied by G. Cowan Aug. 21, 1939; compared by Stephens.

PLATTED ON INDEX MAP NO. _

8 Bi Augh Ourran 11-24-39.

PLATTED ON CADASTRAL MAP NO.

51 - - La Rouche ! - 3 - 40 191 - BY Hubbard 1-3-40

C.S.B-1150

PLATTED ON ASSESSOR'S BOOK NO.

CHECKED BY X CROSS REFERENCED BY Rockhold 8-31-39

Recorded in Book 16736 Page 369 Official Records Aug. 10, 1939 Grantor: Southern_Pacific_Railroad_Company, a corporation, and its Lessee, Southern Pacific Company, a corporation

Grantee: <u>State of California</u>
Nature of Conveyance: Quitclaim Deed
Date of Conveyance: April 24, 1939

Consideration: \$10.00

Granted for:

All that certain real property in the City of Pasadena, County of Los Angeles, State of California, described as follows: Description:

Those portions of Allendale Road, formerly Ipswich Street, 60 feet wide, Wallis Street, 60 feet wide, and Broadway, formerly Depot Street, 80 feet wide, all as shown on map of "The Raymond Addition to Pasadena" recorded in Book 18, pages 19 to 21 inclusive, of Miscellaneous Records of Los Angeles County, included within a strip of land 93 feet wide, being 47 feet wide on the westerly side and 46 feet wide on the Easterly side of the following described line:

BEGINNING at the intersection of the center line of Broadway,

100 feet wide, with the center line of Glenarm Street, 80 feet wide, as said streets are shown on said map of The Raymond Addition to Pasadena; thence South 0°04'35" West, along the southerly prolongation of said center line of Broadway, a distance of 13.70 feet; thence Southerly along a tangent curve concave Easterly having a radius of 1600 feet, an arc distance of 553.66 feet.

EXCEPTING therefrom that portion of Broadway lying North of the southerly line of said Glenarm Street. Accepted by State of California June 13, 1939 Copied by G. Cowan Aug. 21, 1939; compared by Stephens.

PLATTED ON INDEX MAP NO.

8 By Hugh Curran 11-3439.

PLATTED ON CADASTRAL MAP NO.

PLATTED ON ASSESSOR'S BOOK NO. 51 OK BY La Rouch 1-3-40

CHECKED BY Jumball CROSS REFERENCED BY Rockhold 8-31-39

Recorded in Book 16802 Page 222 Official Records Aug. 10, 1939 Southern Pacific Railroad Company, a corporation, and Grantor: its Lessee, Southern Pacific Company, a corporation Grantee: State of California
Nature of Conveyance: Easement

C. S.B-1150

Date of Conveyance: April 24, 1939

\$10.CO Consideration:

Granted for: Description:

Fence Upon and along a strip of land 1.00 foot in width, situate, lying and being in the City of Pasadena, County of Los Angeles, State of California, more particularly described as follows:

E-32

BEGINNING at a point in the southerly line of Glenarm Street (80 feet wide), distant South 89°57'25" East thereon, 62.16 feet from its intersection with the southerly prolongation of the center line of Broadway (100 feet wide), said point being the most easterly point of that certain parcel of land secondly described in Deed from Southern Pacific Railroad Company to the State of California, for Arroya Secon Parkway: thoreas southwesterly along the southwesterly for Arroyo Seco Parkway; thence southwesterly along the southeasterly line of said parcel of land conveyed to State of California, from a tangent which bears South 72°42'06" West, on a curve concave southeasterly having a radius of 22 feet, through an angle of 74°23'35", an arc distance of 28.56 feet to the point of tangency of said curve with the easterly line of that certain 93 foot strip of land described first in said deed to the State of California; thence southerly, along the easterly line of said 93 foot strip of land, on a curve concave to the East having a radius of 1554 feet (a radial line common to said curve and last described curve from last mentioned point bears North 88°18'31" East) through an angle of 1°09'42", an arc distance of 31.51 feet, to a point in a line that is parallel withand 10.0 feet northeasterly, at right angles, from the center line of the relocated main track of the Southern Pacific Railroad Company's Pasadena Branch; thence, along said parallel line, South 12°51'40" East, 100.0 feet, more or less, to point in the northerly line of the right of way of the Atchison, Topeka and Santa Fe Railway Company; thence easterly along said right of way line to a point in a line that is parallel with and 11.0 feet northeasterly, at right angles, from the said center line of the relocated main track; thence, along said parallel line, North 12°51'40" West, 99.90 feet, more or less, to a point in a line concentric with the said east line of said 93 foot strip of land; thence, along said concentric line, on the arc of a curve concave to the an arc distance of 28.56 feet to the point of tangency of said curve with the said east line of said 93 foot strip of land; thence, along said concentric line, on the arc of a curve concave to the east having a radius of 1553 feet an arc distance of 31.37 feet to a point of compound curve; thence northeasterly on a curve concave southeasterly having a radius of 21 feet (a radial line common to said curve and last described curve from last mentioned point bears North 88°18'31" East) through an angle of 91°44'04", an arc distance of 33.62 feet to a point on the said southerly line of Glenarm Street; thence along said southerly line of Glenarm street, North 89°57'25" West, 6.56 feet to the point of beginning.

The above mentioned fence shall be of such type and constructed

The above mentioned fence shall be of such type and constructed in such manner as not to obstruct the view of locomotives, trains, or cars of first parties, from vehicles upon public streets approaching the intersection of Broadway and Glenarm Streets in

the said City of Pasadena.

This grant of easement is issued subject to the condition that in the event the said second party, or its assigns, should at any time abandon the use of the said land for fence purposes, the easement right hereby granted shall cease, and first parties, their successors or assigns shall have right to resume exclusive possession of the said land.

Accepted by State of California June 13, 1939 Copied by G. Cowan August 21, 1939; compared by Stephens.

PLATTED ON INDEX MAP NO.

8 BY Har Course 1-24-39.

BY
51 BY

PLATTED ON CADASTRAL MAP NO.

PLATTED ON ASSESSOR'S BOOK NO.

CHECKED BY him ball " CROSS REFERENCED BY Rockhold 8-31-39 Recorded in Book 16771 Page 317 Official Records Aug. 10, 1939

Grantor: The City of Pasadena
Grantee: State of California
Nature of Conveyance: Grant Deed
Date of Conveyance: May 24, 1938

C.S.B-1150

\$10:00 Consideration:

Granted for:

Description:

That portion of Lot 54 of Resubdivision of the Raymond Improvement Company's Tract as per map recorded in Book 55, pages 15 and 16 of Miscellaneous Records of said County, described in the Final Order of Condemnation in the case entitled "City of Pasadena vs. Southern Pacific Railroad Company, a corporation, et al", a certified copy of which Order is recorded in Book 11968, page 343 of Official Records of said County, included within a strip of land 94 feet wide, being 47 feet wide on each side of the following described center line:

Beginning at the intersection of the center line of Broadway, 100 feet wide, with the center line of Glenarm Street, 80 feet wide, as said streets are shown on Map of the Raymond Addition to Pasadena, recorded in Book 18, pages 19 to 21, inclusive, of Miscellaneous Records of said County; thence S. 0.04'35" W., along the southerly prolongation of the said center line of Broadway, a distance of 13.70 feet; thence Southerly along a tangent curve concave easterly having a radius of 1600 feet, through an angle of 19°49'35", an arc distance of 553.66 feet; thence tangent S. 19°45' E., 317.81 feet; thence Southerly along a tangent curve concave westerly having a radius of 3000 feet, through an angle of 4°44'04", an arc distance of 247.90 feet to a point in the northwesterly line of Tract No. of 247.90 feet to a point in the northwesterly line of Tract No. 540, as shown on map recorded in Book 17, page 52 of Maps, records of said County, distant along said northwesterly line S. 36°40' W., 154.74 feet from a 2-inch iron pipe marking the most northerly corner of Lot 1 of said Tract No. 540; the said last mentioned curve being the northerly extension of the curve last described in the base line in Parcel 1 in deed to the State of California recorded in Book 14909, page 207 of Official Records of said County; thence continuing southerly along said curve, 825.43 feet to the end of same.

And further, the undersigned Grantor hereby grants all its right of ingress or egress to or from its remaining property to or from

of ingress or egress to or from its remaining property to or from the hereinabove described parcel of land other than by means of

public roads connecting therewith.

The above described parcel of land is delineated on County Surveyor's Map No. B-1150 on file in the office of the Surveyor of

Los Angeles County.
Accepted by State of California September 24, 1938
Copied by G. Cowan Mug. 21, 1939; compared by Stephens.

PLATTED ON INDEX MAP NO.

ugh (Ourran) 11-24-39.

PLATTED ON CADASTRAL MAP NO.

PLATTED ON ASSESSOR'S BOOK NO. 191 BY Hubbard 1-3-40

CHECKED BY Kuiball CROSS REFERENCED BY Rockhold 8-31-39 Recorded in Book 16837 Page 93 Official Records Aug. 11, 1939 Grantors: Allie M. Bathey Johnson; Winifred M. Bathey; Herbert

T. Bathey; Edith L. Bathey Gibbs Grantee: County of Los Angeles Nature of Conveyance: Road Deed COMPI

COMPLETE AS TO SIGNATURES

Date of Conveyance: June 26, 1939

Consideration:

SHIELDS STREET Granted for:

Road District: Search No. 1 - 1 C. S. Map No.

Description:

That portion of Lot 1 of Tract No. 2616, as shown on map recorded in Book 33, page 3, of Maps, records of the County of Los Angeles, which lies both southerly of a line parallel with and 5 feet southerly, measured at right angles, from the westerly prolongation of the westerly 356.25 feet of the southerly line of Lot 4, Block J, Tract No. 5784, as shown on map recorded in Book 100, page 18 et seq., of Maps, records of said county, and easterly of the northerly prolongation of the westerly line of Briggs Avenue as shown on said last mentioned map.

To be known as SHIELDS STREET.
Description approved 7-25-39 by F. S. Dodds, Deputy Form approved by W.BMcKesson, Deputy Accepted by Bd. of Sup. 3-8-39; Min.Vol. 252, Page -Copied by G. Cowan Aug. 22, 1939; compared by Stephens.

PLATTED ON INDEX MAP NO. -/ BY

PLATTED ON CADASTRAL MAP NO. _____ 1988217 BY Drown 1-3-40

PLATTED ON ASSESSOR'S BOOK NO. 454 BY MOORE 3-14-40

CHECKED BY Kimbal CROSS REFERENCED BY Rockhold 10-31-39

Recorded in Book 16803 Page 256 Official Records Aug. 11, 1939 Grantor: Louis Corona and Mary Corona

Grantee: County of Los Angeles
Nature of Conveyance: Road Deed Date of Conveyance: May 17, 1939

Consideration:

Granted for: ALAMEDA STREET Road District: 114

Search No. 18 - 2

C. S. Map No. Description:

That portion of that certain parcel of land in the Rancho Santa Gertrudes as shown on map recorded in Book 1, page 156 et seq., of Patents, records of the County of Los Angeles, described in deed to Louis Corona et ux, recorded in Book 14149, page 356, Official Records of said county, within a strip of land 60 feet wide, lying 30 feet on each side of the center line of Alameda Street (formerly Gallatin & College Road) as shown on map of Tract No. 2723, recorded in Book 27, page 84, of Maps, records of said county.

To be known as ALAMEDA STREET.

Description approved 7-25-39 by F. S. Dodds, Deputy Form approved by W. B. McKesson, Deputy
Accepted by Bd. of Sup. 8-8-39; Min. Vol. 252, Page Copied by G. Cowan Aug. 22, 1939; compared by Stephens.

PLATTED ON INDEX MAP NO. ___

33 BY Hugh Coura 11-14-39.

PLATTED ON CADASTRAL MAP NO.

BY

PLATTED ON ASSESSOR'S BOOK NO.

494BY Hubbard 2-14-40

CHECKED BY KIMBA

CROSS REFERENCED BY Rockhold 12-15-39

Recorded in Book 16814 Page 206 Official Records Aug. 11, 1939

Dan Sanzone and Rosie Sanzone

County of Los Angeles Grantee: Nature of Conveyance: Road Deed Date of Conveyance: May 17, 1939

Consideration:

Cranted for: ALAMEDA STREET Road District: 114

Search_No. 18 - 7

C. S. Map No.

Description:

That portion of that certain parcel of land in the Rancho Santa Gertrudes as shown on map recorded in Book 1, page 156 et seq., of Patents, records of the County of Landau described in deed to Antonio County of Los Angeles, described in deed to Antonio Sanzone et ux, recorded in Book 2984, page 87, Official Records of said county, within a strip of land 60 feet wide, lying 30 feet on each side of the center line of Alameda Street (formerly Gallatin & College Road) as shown on map of Tract No. 2723, recorded in Book 27, page 84, of Maps, records of said county

To be known as ALAMEDA STREET. Description approved 7-25-39 by F. S. Dodds, Deputy Form approved by W. B. McKesson, Deputy Accepted by Bd. of Sup. 8-8-39; Min. Vol. 252, Page - Copied by G. Cowan Aug. 22, 1939; compared by Stephens.

PLATTED ON INDEX MAP NO.

33 BY Augh Ourran 11-14-39.

- N.G. -

PLATTED ON CADASTRAL MAP NO.

BY

PLATTED ON ASSESSOR'S BOOK NO. 494 BY Hubbard 2-14-40

CHECKED BY _ CROSS REFERENCED BY Rockhold 12-15-39

Recorded in Book 16814 Page 204 Official Records Aug. 11, 1939

Grantor: Thomas L. Peckenpaugh and Frances M. Peckenpaugh Grantee: County of Los Angeles
Nature of Conveyance: Road Deed
Date of Conveyance: June 26, 1939

Consideration:

Road District: 114
Search No 30 Search Nc. 18 - 8

C. S. Map No. Description:

That portion of that certain parcel of land in the Rancho Santa Gertrudes as shown on map recorded in Book 1, page 156 et seq., of Patents, records of the County of Los Angeles, described in deed to Thomas L. Peckenpaugh et ux, recorded in Book 14339, page 331, Official Records of said county, within a strip of land 60 feet wide, lying 30 feet on each side of the center line of Alameda Street (formerly Gallatin & College Road) as shown on map of Tract No. 2723, recorded in Book 27, page 84, of Maps, records of said county.

To be known as ALAMEDA STREET

Description approved 7-25-39 by F. S. Dodds, Deputy Form approved by W. B. Mc esson, Deputy
Accepted by Bd. of Sup. 8-8-39; Min. Vol. 252, Page Copied by G. Cowan Aug. 22, 1939; compared by Stephens.

PLATTED ON INDEX MAP NO.

33 By Nugh

PLATTED ON CADASTRAL MAP NO.

BY

PLATTED ON ASSESSOR'S BOOK NO. 494 BY Hubbard 2-15-40

CHECKED BY Jun (1911) CROSS REFERENCED BY Rockhold 12-15-39 E-32

Recorded in Book 16807 Page 210 Official Records Aug. 11, 1939

William Wheeler Grantor:

Grantee: County of Los Angeles Nature of Conveyance: Road Deed

COMPLETE AS TO SIGNATURES

Date of Conveyance: May 17, 1939

Consideration: Cranted for: <u>ALAMEDA STREFT</u> Road District: 114

Search No. 18 - 2

C. S. Map No. Description:

 $^{\mathrm{T}}$ hat portion of that certain parcel of land in the Rancho Santa Gertrudes as shown on map recorded in Book 1, page 156 et seq., of Patents, records of the County of Los Angeles, described in deed to William Wheeler et ux, recorded in Book 597, page 365, Official Records of said county, within a strip of land 60 feet wide, lying 30 feet on each side of the center line of Alameda Street (formerly Gallatin & College Road) as shown on map of Tract No. 2723, recorded in Book 27, page 84, of Maps, records of said county

said county Excepting therefrom that portion thereof within that certain parcel of land described in deed to Thomas L. Peckenpaugh et ux, recorded in Book 14339, page 331, Official Fecords of said county.

To be known as ALAMEDA STREET.

Description approved 7-25-39 by F. S. Dodds, Deputy

Form approved by W. P. Mc esson, Deputy
Accepted by Ba. of Sup. 8-8-39; Min. Vol. 252, Page Copied by G. Cowan Aug. 22, 1939; compared by Stephens.

PLATTED ON INDEX MAP NO.

33 By Hugh Coura 11-14-39.

PLATTED ON CADASTRAL MAP NO. __

PLATTED ON ASSESSOR'S POOK NO. ___ 49- BY .

CHECKED BY Kuibill CROSS REFERENCED BY Rockhold 12-15-39

Recorded in Book 16307 Page 210 Official Records Aug. 11, 1939

Grantor: Pete Ciabarri and Julia Ciabarri

Grantee: State of California
Nature of Conveyance: Grant Deed
Date of Conveyance: July 26, 1939

Consideration: \$10.00 (γ)

C.5.B-638-2 C.S.B-1539-1

Granted for:

Description:

That portion of Lot 2 of the San Pedro Rancho (as shown on map recorded in Book 59 at pages 15 and 16 of Miscellaneous Records in the office of the Recorder of said Los Angeles County) described in deed to Pete

of said Los Angeles County) described in deed to rete Ciabarri and Julia Ciabarri, his wife, as joint tenants, recorded in Book 8425 at page 136 of Official Records, in the office of said Recorder, lying South of the following described line:

Beginning at the point of intersection of the center line of Vermont Avenue, 80 feet wide (described in deed to the City of Los Angeles, recorded in Book 2924 at page 234 of said Official Records) with the center line of Gould Avenue, as said center lines are shown on County Surveyor's Map No. B-638, on file in the office of the Surveyor of said Los Angeles County, which point of intersection is on County Purveyor's Map No. B-638, on file in the office of the Surveyor of said Los Angeles County, which point of intersection is distant along said center line of Vermont Avenue, N. 2°50'15" W., 628.42 feet from the intersection thereof with the Westerly prolongation of the northerly line of Lot 3 of the Property of Southern California Edison Company, Ltd., Map No. 6, recorded in Book 1 at pages 72 to 75 inclusive, of Official Maps, in the office of said Recorder; thence from said point of beginning, along said center line of Gould Avenue, S. 89°26'35" E., 2808.49 feet to a point in the center line of Figueroa Street (formerly Olive Avenue, 50 feet wide, as shown on map of South Gardena Tract, recorded in Book 43, at page 39 of Miscellaneous Records) distant thereon S 0°26'50" F at page 39 of Miscellaneous Records) distant thereon, S. Co26'50" E.,

130.17 feet from a nail marking the intersection of said center line of Figueroa Street with the center line of Walnut Street, as shown on map of said South Gardena Tract. Subject to an easement for a public highway granted to the State of California by the grantors hereinabove named, by deed dated July 26, 1939.

AND RESERVING to grantors, their successors or assigns, an easement for drainage purposes over the above described property following along and over the present natural channel or course.

Copied by G. Cowan Aug. 22, 1939; compared by Stephens.

PLATTED ON INDEX MAP NO. _ 26 BY

PLATTED ON CADASTRAL MAP NO. BY

PLATTED ON ASSESSOR'S BOOK NO. 264 BY Moore 2-8-40

Minball CROSS REFERENCED BY Rockhold 8-28-39

Recorded in Book 16833 Page 103 Official Records Aug. 11, 1939

Sam Maxon Grantor:

State of California Grantee:

Nature of Conveyance: Grant Deed Date of Conveyance: July 28, 1939

Consideration: \$10.00

Granted for:

That portion of Lot E of Alde Tract (shown on map thereof recorded in Book 14 at page 163 of Maps, in the office of the County Recorder of said Los Angeles Description:

County) described as follows:

Beginning at the Southwest corner of said Lot E; thence Northerly along the westerly line of said lot a distance of 60 feet; thence Easterly in a line parallel with the south line of said lot to the easterly line thereof; thence Southerly along said easterly line to the Southeast corner of said lot; thence Westerly along said south line to the point of beginning.

Accepted by State of California Aug. 7, 1939

Conied by G. Cowan Aug. 22, 1939: compared by Stephens. Copied by G. Cowan Aug. 22, 1939; compared by Stephens.

PLATTED ON INDEX MAP NO.

7 BY Hugh Couran 8-28-39.

C.5.B-1281-1

PLATTED ON CAPASTRAL MAP NO. /238233 BY Drown 9-18-39

PLATTED ON ASSESSOR'S BOOK NO. 436 BY Moore 3-25-40

CHECKED BY WISON CROSS REFERENCED BY Rockhold 8-28-39

Recorded in Book 16820 Page 158 Official Records Aug. 11, 1939

Grantor: Los Angeles City School District of Los Angeles County, which acquired title to the hereinafter described real property as Board of Education of the City of Los Angeles Grantee: State of California

Nature of Conveyance: Highway Deed

C.S.B-1281-1

Date of Conveyence: July 20, 1939

Consideration: \$1.00

Granted for: Public Highway

That portion of Lot 36 in Block 2 of Belvedere Tract (as shown on map thereof recorded in Book 18 at page Description: 48 of Miscellaneous Records, in the office of the County Recorder of said Los Angeles County) described

as follows:

Beginning at a point on the west line of said lot distant thereon N. 0°00'15" W., 20.92 feet from the southwest corner of said lot; thence N. 88°24'28" E., 22 feet; thence N. 45°47'54" W., 30.68 feet to the west line of said lot; thence along said west line S. 0°00'15" E., 22 feet to the point of beginning.

In the event grantee ceases to use said real property for public street purposes, then all rights of grantee herein shall cease, and the above described property shall automatically revert thereby to grantor, free and clear of the easement or estate hereby granted, and grantor may re-enter and retake full possession

of said premises, it being an essential part of the consideration hereof that use by grantee of said premises for public street purposes is a condition for the continuing of grantee's easement or estate hereunder. Accepted by State of California Aug. 7, 1939 Copied by G. Cowan Aug. 22, 1939; compared by Stephens.

7 BY Jugh Ourran 8-28-39. PLATTED ON INDEX MAP NO. _____

PLATTED ON CADASTRAL MAP NO. 1238229

BY Moore 3-25-40 PLATTED ON ASSESSOR'S BOOK NO. 436

CHECKED BY__ J.Wilson CROSS REFERENCED BY Rockhold 8-25-39

Recorded in Book 16820 Page 152 Official Records Aug. 11, 1939 Grantor: Angelo Icardo and Angelina Icardo

State of California

Grantee: State of Nature of Conveyance: Highway Deed August 2, 1939

C.S.B-1515-1&2

Consideration: \$1.00

Granted for:

Public Highway

A strip of land 20 feet wide, being the Westerly 20 feet of Lot 217 of Tract No. 2800, Sheet No. 1, as shown on map thereof recorded in Book 28 at page 53 of Description: Maps, in the office of the County Recorder of said Los Angeles County.

It is understood that the State of California may, at its option, divide said public highway by the construction of a central dividing strip and th undersigned hereby consent to same. Accepted by State of California Aug. 9, 1939 Copied by G. Cowan Aug. 22, 1939; compared by Stephens.

53 BY Hyde 2-8-40 PLATTED ON INDEX MAP NO.

PLATTED ON CADASTRAL MAP NO. BY

PLATTED ON ASSESSOR'S BOOK NO. BY .

CROSS REFERENCED BY Rockhold 12-1-39 CHECKED BY

Recorded in Book 16726 Page 390 Official Records Aug. 11, 1939

Oda Sherrod and Bethel Irene Sherrod Grantor:

State of California
Conveyance: Highway Deed Grantee: <u>Dtate C.</u>
Nature of Conveyance: Highway Deed
Conveyance: July 27, 1939

C.S.B-1515-1

Consideration: \$1.00

Granted for: Public Highway

Description: A strip of land 5 feet wide, being the Easterly 5 feet of the Westerly 50 feet of the Southerly 161 feet of Lot 33 in Section 16 of Subdivision No. 1 of the property of the Porter Land & Water Company, as shown on map thereof, recorded in Book 31 at pages 3 to 6, inclusive, of Miscellaneous Records in the

office of the Recorder of said Los Angeles County. Accepted by State of California Aug. 9, 1939 Copied by G. Cowan Aug. 22, 1939; compared by Stephens.

53 BY Hyde 2-8-40 PLATTED ON INDEX MAP NO.

PLATTED ON CADASTRAL MAP NO.

BY

PLATTED ON ASSESSOR'S BOOK NO. 237

By might 2-8-40

CHECKED BY Kimbal CROSS REFERENCED BY Rockhold 12-1-39

Recorded in Book 16788 Page 30Z Official Records Aug. 11, 1939

Phillip J. Swearingen and Lillian C. Swearingen

State of California Grantee:

Nature of Conveyance: Highway Deed Date of Conveyance: July 19, 1939

Consideration: \$1.00

Granted for:

Public Highway

A strip of land 25 feet wide, being the Westerly 25 feet of Lot 272 of Tract No. 1000, as shown on map thereof recorded in Book 19 at pages 1 to 34 inclusive, Description: of Maps, in the office of the County Recorder of said Los Angeles County. ALSO that portion of said Lot 272

described as follows: Beginning at the northeast corner of the above described 25-foot strip of land; thence Easterly along the southerly line of Victory Boulevard, 50 feet wide, a distance of 15 feet; thence Southwesterly in a direct line to a point on the easterly line of said 25-foot strip of land, distant southerly thereon 15 feet from the said point of beginning; thence Northerly along said easterly line 15 feet to the point of beginning.

It is understood that the State of California may, at its option, divide said public highway by the construction of a central dividing strip and the undersigned hereby consent to same. Accepted by State of California August 7, 1939

Copied by G. Cowan Aug. 22, 1939; compared by Stephens.

PLATTED ON INDEX MAP NO. _

35 BY 1.H. Brown 11-29-39

C.S.B-1515-3

PLATTED ON CADASTRAL MAP NO.

BY

PLATTED ON ASSESSOR'S BOOK NO. _905

BY Kimball 1-9-40

CHECKED BY Kunball

CROSS REFERENCED BY Rockhold 12-1-39

Recorded in Book 16839 Page 71 Official Records Aug. 11, 1939

Grantor: McCool E. Cooper and Gayle M. Cooper Grantee: State of California

Nature of Conveyance: Highway Deed

C.S.B-1515-3

Date of Conveyance: July 25, 1939 Consideration: \$1.00

Granted for:

Public Highway

Description:

A strip of land 25 feet wide, being the Westerly 25 feet of the North 100 feet of the South 200 feet of Lot 275 of Tract No. 1000, as shown on map thereof recorded in Book 19 at pages 1 to 34 inclusive, of Maps, in the office of the County Recorder of said Los

Angeles County. It is understood that the State of California may, at its option, divide said public highway by the construction of a central dividing strip and the undersigned hereby consent to same.

Accepted by State of California Aug. 7, 1939 Copied by G. Cowan Aug. 22, 1939; compared by Stephens.

PLATTED ON INDEX MAP NO.

55 BY V.H. Brown - 11-29-39

PLATTED ON CADASTPAL MAP NO.

BY

PLATTED ON ASSESSOR'S BOOK NO. _

BY

CHECKED BY _ CROSS REFERENCED BY Rockhold 12-1-39

Recorded in Book 16814 Page 205 Official Records Aug. 11, 1939

Amy M. Murphy

State of California

Nature of Conveyance: Highway Deed Date of Conveyance: July 20, 1939 Consideration: \$1.00

Granted for: Public Highway

C.S.B-1515-3

Description: A strip of land 25 feet wide, being the Westerly 25 feet of Lot 281 of Tract No. 1000, as shown on map thereof recorded in Book 19 at pages 1 to 34 inclusive, of Maps, in the office of the County Recorder of said Los Angeles County. ALSO that portion of said Lot 281 described as follows:

Beginning at the southeast corner of the above described 25-foot strip of land; thence Easterly along the northerly line of Oxnard Street, 50 feet wide, a distance of 15 feet; thence Northwesterly in a direct line to a point on the easterly line of said 25-foot strip of land, distant Northerly thereon 15 feet from the said point of beginning; thence Southerly along said easterly line 15 feet to the point of beginning.

It is understood that the State of California may, at its option, divide said public highway by the construction of a central dividing strip and the undersigned hereby consents to same. Accepted by State of California Aug. 7, 1939 Copied by G. Cowan Aug. 22, 1939; compared by Stephens.

PLATTED	ON	INDEX MAP	NO	<i>55</i> BY	V.H. Brown 11-29-39
PLATTED	ON	CADASTRAL	MAP NO.	В у	
PLATTED	ON	ASSESSOR'S	BOOK NO. 905	ВУ	Munhall 1-9-40
CHECKED	BY.	Kimball	CROSS REFERE	NCED BY	Rockhold 12-1-39

Recorded in Book 16852 page 11 Official Records Aug. 11, 1939 Grantor: Angeles Mesa Land Company, a corporation Grantee: State of California
Nature of Conveyance: Easement
Date of Conveyance: July 27, 1939

Consideration: \$1.00

Granted for:

Public Highway

A strip of land 20 feet wide, being the Westerly 20 feet of Lot 219 of Tract No. 2800, Sheet No. 1, as Description: shown on map thereof recorded in Book 28 at page 53 of Maps, in the office of the County Recorder of said Los Angeles County.

It is understood that the State of California may, at its option, divide said public highway by the construction of a central dividing strip and the undersigned hereby consents to same. Accepted by State of California Aug. 9, 1939 Copied by G. Cowan Aug. 22, 1939; compared by Stephens.

PLATTED ON DADASTRAL MAP NO. ____ BYPLATTED ON ASSESSOR'S BOOK NO. BY

53 BY Hyde 2-8-40

CROSS REFERENCED BY Rockhold 12-1-39

Recorded in Book 16833 Page 101 Official Records Aug. 11, 1939

PLATTED ON INDEX MAP NO.

CHECKED BY ____

Grantor: Carmello Allegro
Grantee: State of California
Nature of Conveyance: Highway Deed
Date of Conveyance: July 28, 1939

C. S. B-1515-1

Consideration: \$1.00

Granted for:

Public Highway

A strip of land 20 feet wide, being the Westerly 20 feet of Lot 218 of Tract No. 2800, Sheet No. 1, as shown on map thereof recorded in Book 28 at page 53 shown on map thereof recorded in Book 28 at page 53. Description: of Maps, in the office of the County Recorder of said

Los Angeles Countyl

E

It is understood that the State of California may, at its option, divide said public highway by the construction of a central dividing strip and the undersigned hereby consents to same. Accepted by State of California Aug. 9, 1939 Copied by G. Cowan Aug. 22, 1939; compared by Stephens.
PLATTED ON INDEX MAP NO
PLATTED ON CADASTRAL MAP NOBY
PLATTED ON ASSESSOR'S BOOK NC. BY
CHECKED BY CROSS REFERENCED BY Rockhold 12-1-32
Recorded in Book 16779 Page 360 Official Records Aug. 11, 1939 Grantor: Foothill Orchards Company, a corporation Grantee: State of California Nature of Conveyance: Easement Date of Conveyance: July 22, 1939 C.S.B-/S/S-/ Consideration: \$1.00 Granted for: Public Highway Description: A strip of land 20 feet wide, being the Easterly
20 feet of the Westerly 50 feet of Lots 17 and 32 in Section 16 of Subdivision No. 1 of the property of the Porter Land & Water Company, as shown on map thereof recorded in Book 31 at pages 3 to 6 inclusive of Miscellaneous Records in the office of the Recorder of said Los Angeles County. Accepted by State of California Aug. 9, 1939 Copied by G. Cowan Aug. 22, 1939; compared by Stephens.
PLATTED ON INDEX MAP NO. 53 BY Hyde 2-8-40
PLATTED ON CADASTRAL MAP NO. BY
CHECKED BY
CHECKED BY Kim MIL CROSS REFERENCED BY Achold 12-4-39
Recorded in Book 16784 Page 318 Official Records Aug. 11, 1939 Grantor: Frederick D. Parker and Katharine Keith Parker Grantee: State of California Nature of Conveyance: Highway Deed Date of Conveyance: July 26, 1939
Consideration: \$1.00 Granted for: Public Highway Purposes Description: A strip of land 5 feet wide, being the Easterly 5 feet of the Westerly 50 feet of Lot 1 in Section 16 of Subdivision No. 1 of the property of the Porter
Land & Water Company, as shown on map thereof re- corded in Book 31 at pages 3 to 6 inclusive, of Mis- cellaneous Records, in the office of the County Recorder of said Los Angeles County. Accepted by State of California Aug. 9, 1939 Copied by G. Cowan Aug. 22, 1939; compared by Stephens.
PLATTED ON INDEX MAP NO53BY Hyde 2-8-40
PLATTED ON CADASTRAL MAP NO. BY
CHECKED BY Kimball CROSS REFERENCED BY Rockhold 12-4-39
CHECKED BY Kimball CROSS REFERENCED BY Rockhold 12-4-39
Recorded in Book 16726 Page 389 Official Records Aug. 11, 1939 Grantor: Clyde G. Smith and Blanche S. Smith Grantee: State of California Nature of Conveyance: Grant Deed Date of Conveyance: August 2, 1939 Consideration: \$10.00 Granted for:

	Description: Lots 12, 13, 14 and 15 of the Moss Tract as per map recorded in Book 36, pages 64 and 65 of Maps, records of Los Angeles County.
	Accepted by State of California August 9, 1939 Copied by G. Cowan Aug. 22, 1939; compared by Stephens.
	PLATTED ON INDEX MAP NO. 2/ BY /.H. Brown 9-22-39
	PLATTED ON CADASTRAL MAP NO. BY
	PLATTED ON ASSESSOR'S BOOK NO. 327 BY LaRouchez-15-40
•	CHECKED BY CROSS REFERENCED BY Rockhold 8-28-39
	Recorded in Book 16726 Page 388 Official Records Aug. 11, 1939 Granter: Winifred Sylvia Sloan Grantee: State of California Nature of Conveyance: Highway Deed Date of Conveyance: July 18, 1939 Consideration: \$1.00 Granted for: Public Highway Description: The Southwesterly 20 feet of Lots 44, 45, 46, 47, 48,
	49, 50 and 51 of Tract No. 5109 shown on map recorded in Book 91 at pages 61 to 63 inclusive, of Maps in the office of the Recorder of said Los Angeles County. Accepted by State of California August 7, 1939 Copied by G. Cowan August 22, 1939; compared by Stephens.
	PLATTED ON INDEX MAP NO. 2/ BY K.H. Brown 9-22-39
	PLATTED ON CADASTRAL MAP NO. BY
	PLATTED ON ASSESSOR'S BOOK NO. 573 BY Hubbard 1-8-40
	CHECKED BY Juntall CROSS REFERENCED BY Rockhold 8-24-39
	Recorded in Book 16844 Page 31 Official Records Aug. 11, 1939 Grantor: E. Lee Kamerick and Marge Kamerick Grantee: State of California Nature of Conveyance: Quitclaim Massement Date of Conveyance: June 28, 1939 Consideration: \$1.00 Granted for: Public Highway Description: That portion of Lot 1 in Block 1 of Tract No. 1626 (shown on map recorded in Book 20 at page 81 of Maps in the office of the Recorder of said Los Angeles County) described as follows: Beginning at the most westerly corner of said lot; thence Northeasterly along the northwesterly line of said lot to a line which is parallel with and distant 30.00 feet Northeasterly, measured at right angles from that certain course having a length of 148.55 feet in the southwesterly line of said lot; thence Southeasterly along said parallel line, 163.52 feet; thence Easterly in a directline
~	to the intersection of the southeasterly line of said lot with a line which is parallel with and distant 40.00 feet, Northeasterly, measured at right angles from the said course in the southwesterly line of said lot; thence Southwesterly, Westerly and Northwesterly along the boundary line of said lot to the point of beginning. Accepted by State of California July 17, 1939 Copied by G. Cowan Aug. 22, 1939; compared by Stephens.
-	to the intersection of the southeasterly line of said lot with a line which is parallel with and distant 40.00 feet, Northeasterly, measured at right angles from the said course in the southwesterly line of said lot; thence Southwesterly, Westerly and Northwesterly along the boundary line of said lot to the point of beginning. Accepted by State of California July 17, 1939 Copied by G. Cowan Aug. 22, 1939; compared by Stephens. PLATTED ON INDEX MAP NO
-	to the intersection of the southeasterly line of said lot with a line which is parallel with and distant 40.00 feet, Northeasterly, measured at right angles from the said course in the southwesterly line of said lot; thence Southwesterly, Westerly and Northwesterly along the boundary line of said lot to the point of beginning. Accepted by State of California July 17, 1939 Copied by G. Cowan Aug. 22, 1939; compared by Stephens.

Recorded in Book 16726 Page 384 Official Records Aug. 11, 1939 Veterans' Welfare Board of the State of California and Beatrice Randon Grantee: State of California Nature of Conveyance: Grant Deed Date of Conveyance: July 19, 1939 Beatrice G. Kiner CS B-1690 Sht 1 \$10.00 Consideration: Granted for: Lot 123 of Granada Place, as per map recorded in Book Description:

11, page 157 of Maps in the office of the County Recorder of said County.

Subject to reservations, restrictions and easements of record. Accepted by State of California Aug. 7, 1939 Copied by G. Cowan Aug. 22, 1939; compared by Stephens.

8 BY Juga Oursa 11-28-39 PLATTED ON INDEX MAP NO. PLATTED ON CADASTRAL MAP NO.

BY Shinball 1-2-40 PLATTED ON ASSESSOR'S BOOK NO. 199

CHECKED BY Kuindle CROSS REFERENCED BY Rockhold 8-29-39

Recorded in Book 16803 Page 253 Official Records Aug. 11 1 Grantor: East Side Building and Finance Co., a corporation

Grantee: State of California
Nature of Conveyance: Quitclaim Deed

Date of Conveyance: July 24, 1939

\$1.00 Consideration:

Granted for:

State Highway

PARCEL 1: - Lots 147, 148 and 151 of Tract No. 7812, as per map recorded in Book 82, pages 1 to 7 inclusive, of Maps in the office of the County Recorder of Description: said County.

C.S.B-1291

PARCEL 2: - That portion of Lot 146 of Tract No. 7812 as per map recorded in Book 82, pages 1 to 7 inclusive, of Maps, in the office of the County Recorder of said County, described as follows:

Beginning at the Northwesterly corner of said Lot 146; thence
Easterly along the Northerly line of said lot, a distance of 16.09
feet; thence Southwesterly, parallel with the Northwesterly line
of Lot 149 of said Tract No. 7812, to a point on the Westerly line
said Lot 146, distant thereon, 5.39 feet Southerly, from said Northwesterly corner; thence Northerly along said Westerly line, 5.39
feet to the point of beginning.

PARCEL 3 - That portion of Lot 152 of Tract No. 7812, as per map
recorded in Book 82, pages I to 7 inclusive, of Maps,
in the office of the County Recorder of said County,
described as follows:

described as follows:

Beginning at the Northwesterly corner of said Lot; thence
Easterly along the Northerly line of said lot, a distance of 31.17
feet; thence Southwesterly parallel with the Northwesterly line of
Lot 150 of said Tract No. 7812, a distance of 22.87 feet; thence
Southwesterly in a direct line to a point on the Westerly line of
said lot, distant thereon 21.17 feet Southerly, from the said
Northwesterly corner of Lot 152; thence Northerly, long said Westerly line, a distance of 21.17 feet to the point of beginning.
It is understood that the intention of the grantee herein is to

It is understood that the intention of the grantee herein is to construct and maintainon the lands hereby quitelaimed, a State High

way and appurtenances thereto.

It is further understood that the remaining properties in which said grantor has some right, title or interest will abut upon and have access to a service road which will be separated from the main way, only at such points as may be established by State of California Aug. 7. 1939
Copied by G. Cowan Aug. 22, 1939; compared by Stephens.

36 BY H. Woodley 12-24-39 highway with openings between said service road and said main high-way, only at such points as may be established by public authority.

PLATTED ON INDEX MAP NO. _

E-32

85

PLATTED ON ASSESSOR'S BOOK NO.

BY

CHECKED BY CROSS REFERENCED BY Rockhold 8-29-39

Recorded in Book 16833 Page 97 Official Records Aug. 11, 1939

Grantor: Pete Ciabarri and Julia Ciabarri

Grantee: State of California Nature of Conveyance: Highway Deed Date of Conveyance: July 26, 1939

C.5.8-638-2 C.S.B-1539-1

Consideration: \$1.00 Granted for: Public F

Description:

Public Highway Purposes
That portion of Lot 2 of the San Pedro Rancho (as shown on map recorded in Book 59 at pages 15 and 16 of Miscellaneous Records in the office of the Recorder of said Los Angeles County) described in deed to Pete Ciabarri and Julia Ciabarri, his wife, as joint tenants, recorded in Book 8425 at page 136 of official Records in the office of said Recorder, and included within a strip of land 100 feet wide, being 50 feet wide on each side of the following described center line:

Beginning at the point of intersection of the center line of Vermont Avenue, 80 feet wide (described in deed to the City of Los Angeles, recorded in Book 2924 at page 234 of Official Records in the office of said Recorder) with the center line of Gould Avenue, the office of said Recorder) with the center line of Gould Avenue, as said center lines are shown on County Surveyor's Map No. B-638 on file in the office of the Surveyor of said Los Angeles County, which point of intersection is distant along said center line of Vermont Avenue, N. 2°50'15" W., 628.42 feet from the intersection thereof with the Westerly prolongation of the northerly line of Lot 3 of the Property of Southern California Edison Company, Ltd., Map No. 6, recorded in Book 1 at pages 72 to 75 inclusive, of Official Maps, in the office of said Recorder; thence from said point of beginning, along said center line of Gould Avenue, S. 89°26'35" E., 2808.49 feet to a point in the center line of Figueroa Street 2808149 feet to a point in the center line of Figueroa Street (formerly Olive Avenue, 50 feet wide, as shown on map of South Gardena Tract, recorded in Book 43 at page 39 of said Miscellaneous Records) distant thereon, S. 0°26'50" E., 130.17 feet from a nail marking the intersection of said center line of Figueroa Street with the center line of Walnut Street as shown on map of said South Gardena Tract.

For the considerations named above, the undersigned hereby grant to the State of California the privilege and right to extend and maintain drainage structures, 1 to 1 excavation slopes and 1-1/2 to 1 embankment slopes on the land of the undersigned, beyond the limits of the above described 100-foot strip of land, where required for the construction and maintenance of a 100-foot width of roadbed, also the privilege and right to plant and maintain grass, plants, and/or trees on said slopes for the protection and beautifi-

cation of same.

It is understood that the State of California may at its option divide said public highway by the construction of a central dividing strip and the undersigned hereby consent to same.

Accepted by State of California August 9, 1939 Copied by G. Cowan Aug. 22, 1939; compared by Stephens.

PLATTED ON INDEX MAP NO. _ 26 BY

PLATTED ON CADASTRAL MAP NO.

PLATTED ON ASSESSOR'S BOOK NO. 264 BY Moore 2-8.40

CHECKED BY Kimbal CROSS REFERENCED BY Rockhold 8-28-39

Recorded in Book 16819 Page 170 Official Records Aug. 11, 1939 BURBANK UNIFIED SCHOOL DISTRICT OF LOS ANGELES COUNTY, a public corporation,

Plaintiff,

PARK BOYDEN BIRD AND IDA BLANCHE BIRD, his wife, JOHN DOE ONE, JOHN DOE TWO, JANE DOE ONE, JANE DOE TWO, RICHARD ROE COMPANY ONE, a corporation, and RICHARD ROE COMPANY TWO, a corporation,

Defendants.

No. 435,671

FINAL DECREE IN CONDEMNATION

NOW, THEREFORE, on motion of J. H. O'Connor, County Counsel,

and W. B. McKesson, Deputy County Counsel,
IT IS HEREBY ORDERED, ADJUDGED AND DECREED that the premises hereinafter described be and the same are hereby condemned for public school purposes, said premises being more particularly described as follows:

Lot 20 of Tract No. 5245, City of Burbank, County of Los Angeles, State of California, recorded in Book 94, Pages 22 and 23 of Maps, Records of the County of Los Angeles.

DATED this 2nd day of Aug. 1939.

ROBERT H. SCOTT, Presiding Judge Copied by G. Cowan Aug. 22, 1939; compared by Stephens.

PLATTED ON INDEX MAP NO. 40%

BY H.B.R.

PLATTED ON CADASTRAL MAP NO. __108187

BY D. Thomas 10-28-

PLATTED ON ASSESSOR'S BOOK NO.

BY

CHECKED BY

CROSS REFERENCED BY Rockhold 8-30-39

Recorded in Book 16776 Page 364 Official Records Aug. 15, 1939

Isadore J. Walters Grantor:

Grantee: Palmdale Irrigation District Nature of Conveyance: Quitclaim Deed

M.R.60-79

Date of Conveyance: July 29, 1939

Consideration: \$10.00

Granted for:

Description: All of Lot 3, in the Subdivision of the North ½ of Sec. 35, Twp. 6 N., Range 12 W., S.B.B.&M., except, That portion within the right of way of the Southern Pacific Railroad Company, and commencing at the N.W. cor. of Lot 3, thence N. 89°53' E. 1246.5 ft.; thence S. 0°15'33" E. 1312.7 ft., thence S. 89°53' W. 1271.61 ft., thence N. 0°3' E. 1312.7 ft. to the point of beginning, and commencing at the intersection of the N. line of Sec. 35 and the W. line of the Southern Pacific Railread Right of way, thence S. along said R/W 435.6 feet, thence Westerly parallel with the North line of Sec. 35, 500 ft., thence Northerly parallel with the Southern Pacific Railroad R/W. 435.6 feet, to the North line of Sec. 35, thence Easterly along said North line 500 ft. to the point of beginning.

to the point of beginning. Accepted by Palmdale Irrigation District Aug. 2, 1939 Copied by G. Cowan Aug. 24, 1939; compared by Stephens.

PLATTED ON INDEX MAP NO. 65 %

BY H.B.R.

PLATTED ON CADASTRAL MAP NO.

PLATTED ON ASSESSOR'S BOOK NO. 487

BY MOOTE

CHECKED BY Jun 1900 CROSS REFERENCED BY Rockhold 8-30-89

Recorded in Book 16789 Page 317 Official Records Aug. 15, 1939 Grantor: Gwyneth Lundy Neil, who acquired title as Gwyneth Lundy Grantee: Culver City School District of Los Angeles County Nature of Conveyance: Grant Deed Date of Conveyance: July 12, 1939 \$10.00 Granted for: The Southwest 100 feet of Lot 111 of Nolan Park Tract, as per map recorded in Book 32 Page 45 of Maps, in the Office of the County Recorder of said Description: County. SUBJECT TO: General and Special City and County Taxes for 1939-40 and levies included in and payable with the taxes;
Conditions, restrictions, reservations, rights of way and easements of record.

Accepted by Board of Education 8-11-39

Copied by G. Cowan Aug. 24, 1939; compared by Stephens. Platted on index map no. 23°4 by H.S.C. PLATTED ON CADASTRAL MAP NO. _ $\mathbf{B}\mathbf{Y}$ PLATTED ON ASSESSOR'S BOOK NO. 369 BY Hubbard 3-5-40 CHECKED BY Kimball CROSS REFERENCED BY Rockhold 8.30.39 Entered on Certificate Nos. LO-101561 and LN-101280 May 18, 1939 Document No. 8049-H Grantor: Nell-F. Hight State of California C.F.2084 Nature of Conveyance: Grant Deed Date of Conveyance: April 8, 1939 C.S.B-1514-4 Consideration: \$10.00 Granted for: Description: Those portions of Lots 1, 2 and 4 of Tract No. 1436, as per map recorded in Book 18, page 128 of Maps, in the office of the County Recorder of said County, described as a whole as follows:

Beginning at the Southeasterly corner of said Lot 2; thence Westerly in a direct line to the Northeasterly corner of Lot 21 of the Sycamore Glen Tract, as now man recorded in Book 10, page Westerly in a direct line to the Northeasterly corner of Lot 21 of the Sycamore Glen Tract, as per map recorded in Book 10, page 85 of Maps, in the office of the County Recorder of said County; thence N. 0°20'55" W., along the Easterly line of Lot 20 of said Sycamore Glen Tract, a distance of 28.18 feet; thence S. 74°42' E., a distance of 66.20 feet; thence Easterly, along a curve, concave Northerly, tangent to last described course and having a radius of 192.09 feet, through an angle of 11°33'35" an arc distance of 38.76 feet; thence tangent S. 86°15'35" E., a distance of 146.88 feet to a point on the Easterly line of said Lot 2, distant thereon N. 0°20'55" W., 22.76 feet from the said Southeasterly corner thereof; thence S. 0°20'55" E., along said Easterly line, 22.76 feet to the point of beginning.

The undersigned grantor hereby grants to the State of California all rights of ingress to or egress from her remaining property all rights of ingress to or egress from her remaining property over or across the northerly boundary of the lands hereby conveyed. Accepted by State of California April 12, 1939 Copied by G. Cowan Aug. 25, 1939; compared by Stephens. 8 BY Hugh Course 11-28-39. PLATTED ON INDEX MAP NO. PLATTED ON CADASTRAL MAP NO. _ PLATTED ON ASSESSOR'S BOOK NO. #5 BY CHECKED BY J. Wilson CROSS REFERENCED BY Rockhold 8-30-39

```
Recorded in Book 16826 Page 189 Official Records Aug. 16, 1939
 Grantor: George H. Glazier and Ida L.Glazier
Grantee: State of California
Nature of Conveyance: Grant Deed
                                                                                       C.F. 2100
 Date of Conveyance: August 7, 1939
                            $10.00
 Consideration:
 Granted for:
 Description: Lot 12 in Block 31 of Tract No. 5609, per map recorded in Book 60, pages 34 to 36 inclusive, of Maps, records of Los Angeles County.

Accepted by State of California Aug. 14, 1939
 Copied by G. Cowan Aug. 25, 1939; compared by Stephens.
 PLATTED ON INDEX MAP NO. 2/BY X4. Brown 9-25-39
 PLATTED ON CADASTRAL MAP NO. ____BY
 PLATTED ON ASSESSOR'S BOOK NO. 655 BY Hubbard 4-8-40
 CHECKED BY Skinball
                                     CROSS REFERENCED BY Rockhold 10-24-39
 Recorded in Book 16817 Page 252 Official Records Aug. 16, 1939
                Arthur B. Doran and Lillian T. Doran
 Grantee: State of California
Nature of Conveyance: Highway Deed
Date of Conveyance: July 26, 1939
                                                                                 C.S.B-1515-3
 Consideration: $1.00
                         Public Highway
A strip of land 25 feet wide, being the Westerly 25
 Granted for:
 Description:
                         feet of the Southerly 100 feet of the Northerly 890 feet of Lot 339 of Tract No. 1000, as shown on map three frecorded in Book 19, pages 1 to 34, inclusive of Maps, in the office of the County Recorder of said
                         Los Angeles County.
 It is understood that the State of California may, at its option divide said public highway by the construction of a central divi-
 ding strip and the undersigned hereby consent to same. Accepted by State of California Aug. 14, 1939
 Copied by G. Cowan Aug. 25, 1939; compared by Stephens.
                                                          55 BY V. H. Brown 11-29-39
 PLATTED ON INDEX MAP NO.
 PLATTED ON CADASTRAL MAP NO.
 PLATTED ON ASSESSOR'S BOOK NO. 67/
                                                                     BY MOORE 2-1-40
 CHECKED BY Kimbal CROSS REFERENCED BY Rockhold 12-1-39
Recorded in Book 16803 Page 297 Official Records Aug. 16, 1939 Grantor: Orland Lamar, also known as Orlando Lamar and Sarah Ann
                  Lamar, and TramanaW. Lamar
 Grantee: State of California
Nature of Conveyance: Highway Deed
Date of Conveyance: August 4, 1939
Consideration: $1.00
                                                                                  C.S. 8-1515-1
                         Public Highway
A strip of land 10 feet wide, being the Easterly 10 feet of the Westerly 50 feet of the Northerly 109 feet of Lot 48 in Section 21 of Subdivision No. 1 of the property of the Porter Land and Witer Company, as shown on map thereof, recorded in Book 31, pages 3 to 6 inclusive, of Miscellaneous Records in the office of the Recorder of said Los Angeles County.
 Granted for:
 Description:
 office of the Recorder of said Los Angeles County. Accepted by State of California 8-14-39 Copied by G. Cowan Aug. 25, 1939; compared by Stephens.
 PLATTED ON INDEX MAP NO.

PLATTED ON CADASTRAL MAP NO.

PLATTED ON ASSESSOR'S BOOK NO. 689

CHECKED BY

CROSS REFERENCED BY

Eachhold 12-4
```

Rockhold 12-4-39

Recorded in Book 16695 Page 379 Official Records Aug. 16, 1939 Bertrand-H. Sitten and Louise M. Sitten Grantor: Grantee: State of California
Nature of Conveyance: Highway Deed
Date of Conveyance: August 4, 1939 C.S.B-1515-/ Consideration: \$1.00
Granted for: Public Highway Granted for: Public Highway

Description: A strip of land 10 feet wide, being the East 10 feet

of the West 50 feet of Lot 33 in Section 21 of

Said R/W above Subdivision No. 1 of the property of the Porter Land

described con and Water Company, as shown on map thereof recorded

sists of 0.149in Book 31 at pages 3 to 6 inclusive, of Miscellaneous

acre, more or Records, in the office of the County Recorder of said

less.

Los Angeles County. Description: less. Los Angeles County.
It is understood that the State of California may, at its option, divide said public highway by the construction of a central dividing strip and the undersigned hereby consent to same.
Accepted by State of California Aug.14,1939
Copied by G. Cowan Aug. 25, 1939; compared by Stephens. PLATTED ON INDEX MAP NO. 53 BY Hyde 2-8-40 PLATTED ON CADASTRAL MAP NO.__ BY PLATTED ON ASSESSOR'S BOOK NO. G&I BY Millall CROSS REFERENCED BY Rockhold 12-4-39 CHECKED BY _ Recorded in Book 16812 Page 246 Official Records Aug. 16, 1939 Grantor: Helene Hertel Grantee: State of California
Nature of Conveyance: Highway Deed
Date of Conveyance: August 8, 1939 C.F. 2085 Date of Conveyance: 4 Consideration: \$1.00 Public Highway Granted for: Description: The Southwesterly 30 feet of Lot 42 of Tract No. 2592 shown on map recorded in Book 26 at page 66 of Maps in the office of the Recorder of said Los Angeles County. Reserving unto the grantor herein the right to the use and occupation of the northeasterly 1 inch of the property herein described, upon which is now situated a portion of the existing dwelling located upon said Lot 42. Said right so hereby reserved shall be of no further force and effect upon the demolition, removal or alteration of said existing dwelling.

Adcepted by State of California Aug. 14, 1939
Copied by G. Cowan Aug. 25, 1939; compared by Stephens. 21 BY V.H. Brown 9-22-39 PLETTED ON INDEX MAP NO. _ PLATTED ON CADASTRAL MAP NO. BY PLATTED ON ASSESSOR'S BOOK NO. 614 BY Hubbard 1-10-40 CHECKED BY Min ball CROSS REFERENCED BY Rockhold 8-30-39 Recorded in Book 16857 Page 38 Official Records Aug. 16, 1939 Grantor: John A. Marie Grantor: State of California Nature of Conveyance: Highway Deed Date of Conveyance: August 2, 1939 Grantor: John A. Albrecht and Kathryn Albrecht C.F. 2085 Consideration: \$1.00
Granted for: Rublic Highway Those portions of Lots 1 and 2 of Tract No. 6609 (shown on map recorded in Book 80 at page 95 of Description: Maps in the office of the Recorder of said Los Angeles County) described as a whole as follows:

Beginning at the most Westerly corner of said Lot 1; thence southeasterly along the Southwesterly line of said Lots 1 and 200

a distance of 53 feet to the most Southerly corner of Lot 2; thence Northeasterly along the Southeasterly line of said Lot 2 to a line parallel with and distant 30 feet, Northeasterly, measured at right angles, from the said Southwesterly line of said lots; thence Northwesterly along said parallel line, 43 feet; thence Northerly in a direct line to a point on the Northwesterly line of said Lot 1, distant thereon, Northeasterly 40 feet from the said point of teginning; thence Southwesterly along said Northwesterly line of Lot 1, 40 feet to the point of beginning.

Accepted by State of California Aug. 14, 1939
Copied by G. Cowan Aug. 25, 1939; compared by Stephens. opied by G. Cowan Aug. 25, 1939; compared by Stephens. PLATTED ON INDEX MAP NO. 21 BY V.H. Brown 9-22-39 PLATTED ON CADASTRAL MAP NO. _ PLATTED ON ASSESSOR'S BOOK NO. 64 BY Hubbard 1-10-40 CHECKED BY Juntall CROSS REFERENCED BY Rockhold 8-30-39 Recorded in Book 16851 Page 51 Official Records Aug. 16, 1939 Grantor: Fortuna Nahama
Grantee: State of California State of California Nature of Conveyance: Highway Deed Date of Conveyance: August 9, 1939 C.F. 2085 Consideration: \$1.00 Public Highway
Those portions of Lots 11, 12 and 13 of Tract No. 7038 shown on map recorded in Book 73 at pages 31 Granted for: Description: and 32 of Maps, in the office of the Recorder of said Los Angeles County, described as a whole as follows:

Beginning at the most westerly corner of said Lot 11; thence
Southeasterly along the southwesterly line of said Lot 13; thence
Northeasterly along the southeasterly line of said Lot 13; thence
Northeasterly along the southeasterly line of said Lot 13 to a
point in a line which is parallel with and distant 30.00 feet Northeasterly, measured at right angles from the southwesterly line of
said Lots 11, 12 and 13; thence Northwesterly along said parallel
line, 67.70 feet; thence Northerly in a direct line to a point on
the northwesterly line of said Lot 11, distant Northeasterly thereon,
40.00 feet from the said point of beginning; thence Southwesterly
along said northwesterly line, 40.00 feet to the point of beginning.
Accepted by State of California Aug. 14, 1939
Copied by G. Cowan Aug. 25, 1939; compared by Stephens. and 32 of Maps, in the office of the Recorder of said PLATTED ON INDEX MAP NO. 21 BY Y.H. Arma 1-22-37 PLATTED ON CADASTRAL MAP NO. _____ PLATTED ON ASSESSOR'S BOOK NO. 573 BY Hubbard 1-9-40 Muldel Cross referenced by Rockhold 8-30-39

Recorded in Book 16832 Page 148 Official Records Aug. 16, 1939 Grantor: George W. H. Hughes and Mary A. Hughes Grantee: State of California
Nature of Conveyance: Grant Deed ~ Not for Road ~
Date of Conveyance: August 1, 1939
Consideration: \$10.00

Granted for:

A strip of land 10 feet wide, being the Southerly 10 feet of Lot 29 in Block 4 of Tract No. 6332, as per map recorded in Book 67, pages 89 to 97 inclusive, of Maps, in the office of the County Recorder of said County. Description:

It is understood that the State of California may, at its option, grant and convey the hereinabove described property, as acquired herein, to the Pacific Electric Railway Company, a

corporation.

A. ...

Accepted by State of California Aug. 14, 1939 Copied by G. Cowan Aug. 25, 1939; compared by Stephens.

PLATTED ON INDEX MAP NO. ___ 7 BY V.H. Brown 12-14-39

PLATTED ON CADASTRAL MAP NO. BY

433 BY La Rouche 1-18-10 PLATTED ON ASSESSOR'S BOOK NO.

Kuulall cross referenced by CHECKED BY Rockhold 10-2-39

Recorded in Book 16827 Page 179 Official Records Aug. 16, 1939

Palmdale Irrigation District

Robert G. Kent Grantee:

Nature of Conveyance: Quitclaim Deed Date of Conveyance: July 8, 1939

Consideration: \$250.00

Granted for:

Granted for:

Description: All its right, title and interest in and to that certain parcel of land in the County of Los Angeles, State of California, described as follows, to wit:

That portion of Section 25, Township 6 North, Range 12 West, S.B.B.&M., which is included within the following boundaries:

Commencing at a point which is Northerly along the West line of the South West 1/4 of said Section 25, a distance of 973.91 ft. from the Southwest corner of said Section 25, thence Northerly along said West line a distance of 141.07 ft., thence Easterly parallel with the South line of said Section 25 a distance of parallel with the South line of said Section 25 a distance of 338.77 ft., thence Southerly parallel with the said West line a distance of 141.07 ft., thence Westerly parallel with said South line a distance of 338.77 ft. to the point of beginning, excepting the Westerly 30 ft. thereof for road purposes.

RESERVING, however, to the Grantor, and excepting from this

conveyance certain easements as follows:
(1) Rights of way for any and all pipe lines and structures, if any there be, belonging to the District and now upon any part of said land.

(2) Rights of way for the installation, maintenance, use, operation and repair of such pipe lines for irrigation and domestic water service as may hereafter be found to be necessary by the District for the distribution of water.

Copied by G. Cowan Aug. 25, 1939; compared by Stephens.

PLATTED ON INDEX MAP NO. 6524

BY H.B.R.

PLATTED ON CADASTRAL MAP NO.

BY

PLATTED ON ASSESSOR'S BOOK NO. 124 BY 5.C.K. 12-29-39

CHECKED BY Mindel CROSS REFERENCED BY Rockhold 10-2-39

Recorded in Book 16757 Page 378 Official Records Aug. 18, 1939

Granter: Robert Helm Kennicott
Grantee: Culver City School District of Les Angeles County
Mature of Conveyance: Grant Beed
Date of Conveyance: July 12, 1939
Consideration: \$19.00

Granted for:

Lot 110, except the Northeast 54 feet thereof, in Welan Park Tract, as per map recorded in Book 32 Page 45 of Maps, in the office of the County Recorder of said County. Description:

SUBJECT TO:

General and Special City and County Taxes for 1939-48 and levies included in and payable with the taxes;
Conditions, restrictions, reservations, rights of way and easements of record.

Accepted by Bd. of Education Aug. 11, 1939

Copied by G. Cowan Ang. 29, 1939; compared by Stephens.

E-32

PLATTED ON INDEX MAP NO. 23 %

BY H.B.R.

PLATTED ON CADASTRAL MAP NO.

BY

PLATTED ON ASSESSOR'S BOOK NO.

369 BY Hubbard 3-5-40

Kinball CHECKED BY _

CROSS REFERENCED BY Rockhold 10-3-39

Recorded in Book 16853 Page 92 Official Records Aug. 21, 1939
Grantor: Lucienne Martel, formerly Lucienne Demeulder, and H A.
Grantee: State of California Martel
Nature of Conveyance: Grant Deed
Date of Conveyance: August 19, 1939
Consideration: \$10.00

Granted for: Description:

PARCEL 1: - The South 40 feet of the East 40 feet of Lot 13 of Hazard's Annex, as shown on map recorded in Book 7 at page 89 of Maps, in the office of the County Recorder of said Los Angeles County.

PARCEL 2: - The South40 feet of Lot 24 of said Hazard's Annex. For the consideration named above, the undersigned hereby grant to the State of California, the privilege and right to extend and maintain drainage structures, 1 to 1 excavation slopes and 1-1/2 to 1 embankment slopes on the land of the undersigned, beyond the limits of the above described portions of said lots, where required for the construction and maintenance of a 100-foot width of roadbed, also the privilege and right to plant and maintain grass, plants, and/or trees on said slopes for the protection and beautification of same.

Accepted by State of California Aug. 21, 1939 Copied by G. Cowan Aug. 31, 1939; compared by Stephens.

PLATTED ON INDEX MAP NO.

7 BY V.H. Brown 12-13-39

PLATTED ON CADASTRAL MAP NO. /238229 BY Drown 3-27-40

PLATTED ON ASSESSOR'S BOOK NO. 436 BY MOORE 3-25-40

J. WI/Son CHECKED BY CROSS REFERENCED BY Rockhold 10-3-39

Recorded in Book 16864 Page 65 Official Records Aug. 21, 1939

COMPLETE AS TO SIGNATURES

Grantor: Lizzie H. Beck Grantee: County of Los Angeles Nature of Conveyance: Road Deed Date of Conveyance: June 28, 1939

Road District: Search No. 7 - 3 C. S. Map No. B-867 H. D. M. Book No. 48

Consideration:

Granted for: Description:

HOOPER AVENUE A strip of land 30 feet wide, being the easterly 30 feet of Lot 28, Block B of the Scherer and Gilbreath's Whitmore

Park, as shown on map recorded in Book 15, page 61 of Maps, records of the County of Los Angeles.

To be known as HOOPER AVENUE.

Description approved 7-11-39 by F. W. Haskell, Deputy

Form approved by W. B. McKesson, Deputy

Accepted by Bd. of Sup. 8-15-39; Min.Vol. 253, Page
Conied by G. Cowon Aug. 31, 1930; companed by Stephens Copied by G. Cowan Aug. 31, 1939; compared by Stephens.

PLATTED ON INDEX MAP NO.

7 BY Hyde 12-19-39

PLATTED ON CADASTRAL MAP NO. __ 108 8 209 BY Drown 3-5-40

PLATTED ON ASSESSOR'S BOOK NO. 317 BY HULK 2001 6-13-40

CHECKED BY Kimball CROSS REFERENCED BY Rockhold 11-9-39

E-32

Recorded in Book 16869 Page 40 Official Records Aug. 22, 1939 Grantor: Walter L. Stiles and Myrtle Stiles Grantee: State of California

Nature of Conveyance: Frant Deed

C.F. 2100

Date of Conveyance: August 10, 1939 Consideration: \$10.00 Consideration:

Granted for:

Description: Lot 5 in Block 136 of Tract No. 5609 per map recorded in Book 76, pages 68 to 71 inclusive, of Maps, records of Los Angeles County.

Accepted by State of California Aug. 17, 1939
Copied by G. Cowan Aug. 31, 1939; compared by Stephens.

PLATTED ON INEX MAP NO.

21 BY 1.4. Brown 9-26-39

PLATTED ON CADASTRAL MAP NO.

PLATTED ON ASSESSOR'S BOOK NO. 544 BY La Rouche 1-10-40

CHECKED BY Juntall __CROSS REFERENCED BY Rockhold 10-4-39

Recorded in Book 16807 Page 286 Official Records Aug. 22, 1939 Grantor: Helen Sharff and Louis Sharff Grantee: State of California
Nature of Conveyance: Grant Deed C.F. 2100
Date of Conveyance: August 9, 1939
Consideration: \$10.00

Granted for:

Description: Lot 13 in Block 123 of Tract No. 5609, per map recorded in Book 76, pages 68 to 71 inclusive, of Maps, records of Los Angeles County.

Accepted by State of California Aug. 17, 1939
Copied by G. Cowan Aug. 31, 1939; compared by Stephens.

PLATTED ON INDEX MAP NO.

2/BY 1.4. Brown 9-26-89

PLATTED ON CADASTRAL MAP NO.

BY

544 BY LARON Che 1-10 10 PLATTED ON ASSESSOR'S BOOK NO.

CHECKED BY Kindall CROSS REFERENCED BY Rockhold 10-4-39

Recorded in Book 16874 Page 41 Official Records Aug. 22, 1939
Grantor: Charlotte A. Burghard
Grantee: State of California
Nature of Conveyance: Grant Deed
Date of Conveyance: August 9, 1939
Consideration: #10.00

Consideration: \$10.00

Granted for:

Description: Lot 11 in Block 19 of Tract No. 5609, per map recorded in Book 60, pages 34 to 36 inclusive, of Maps, records of Los Angeles County.

Accepted by **Example State of California Aug. 17, 1939
Copied by G. Cowan Aug. 31, 1939; compared by Stephens.

PLATTED ON INDEX MAP NO.

21 BY V.H. Brown 9-26-39

PLATTED ON CADASTRAL MAP NO.

BY

PLATTED ON ASSESSOR'S BOOK NO. 655 BY

Multall CROSS REFERENCED BY Rockhold 10-4-39 CHECKED BY

Recorded in Book 16870 Page 38 Official Records Aug. 22, 1939 Grantor: John Henri Sattig and Elaine Sattig Grantee: State of California
Nature of Conveyance: Grant Deed
Date of Conveyance: Aug. 14, 1939 C.F. 2100 Consideration: \$10.00 Granted for: Description: Lot 11 in Block 14 of Tract No. 5609, per Map recorded in Book 60, pages 34 to 36 inclusive, of Maps, records of Los Angeles County.

Accepted by State of California Aug. 17, 1939 opied by G. Cowan Aug. 31, 1939; compared by Stephens. 21 BY V.H. Brown 9-26-39 PLATTED ON INDEX MAP NO. PLATTED ON CADASTRAL MAP NO. PLATTED ON ASSESSOR'S BOOK NO. 655 BY CHECKED BY MILL CROSS REFERENCED BY Rockhold 10-4-39 Recorded in Book 16847 Page 107 Official Records Aug. 22, 1939 Grantor: Calvin C. Merchant and M. Katherine Merchant Grantee: State of California
Nature of Conveyance: Grant Deed C.F.2/00 Date of Conveyance: August 7, 1939 \$10.00 Consideration: Granted for: Lot 11 in Block 8 of Tract No. 5609, per map recorded in Book 60, pages 34 to 36 inclusive, of Maps, records of Los Angeles County. Description: Accepted by State of California Aug. 17, 1939 Copied by G. Cowan Aug. 31, 1939; compared by Stephens. 21 BY V.H. Brown 9-26-39 PLATTED ON INDEX MAP NO. PLATTED ON CADASTRAL MAP NO. 655 BY PLATTED ON ASSESSOR'S BOOK NO. Kingall CROSS REFERENCED BY Rockhold 10-4-39 CHECKED BY Recorded in Book 16811 Page 136 Official Records Aug. 22, 1939 Grantor: Louis L. Bickel and Gertrude F. Bickel Grantee: Culver City School District of Los Angeles County
Nature of Conveyance: Grant Deed
Date of Conveyance: July 12, 1939 Consideration: \$10.00 Granted for: cion: The Southwest 100 feet of Lot 112 of Nolan Park Tract, as per map recorded in Book 32 Page 45 of Maps, in the office of the County Recorder of said County.

Subject to: General and Special City and County Taxes for 1939-40 and levies included in and payable with the taxes; Description: Conditions, restrictions, reservations, rights, rights of way and easements of record. Accepted by School District Aug. 11, 1939 Copied by G. Cowan Aug. 31, 1939; compared by Stephens.

BY H.B.R.

369 BY Hubbard 3-5-40

BY

CHECKED BY Kimball CROSS REFERENCED BY Rockhold 10-3-39

E-32

PLATTED ON INDEX MAP NO. 2304

PLATTED ON ASSESSOR'S BOOK NO.

PLATTED ON CADASTRAL MAP NO.

Recorded in Book 4050 Page 123 Official Records Aug. 11, 1924 Grantor: Laura E. Brodrick Grantee: State of California
Nature of Conveyance: Highway Deed

C.S.B-272

Date of Conveyance: June 7, 1924

Consideration:

Granted for:

Highway Purposes
In the Ro Paso de Bartolo, being that part of Lot 33, as shown on partition map in Case No. 20613, Superior Court, recorded in Book 999, Page 81 et seq., of Deeds, records of Los Angeles County, California, included Description:

within the following description:

An irregular shaped parcel of land lying adjacent to and on the northeasterly side of a 50 foot county road known as and called Whittier Boulevard, commencing at the intersection of the westerly line of property conveyed to Laura Brodrick, as per deed recorded in Deed Book 4802, Page 97 et seq., records of Los Angeles County, California, with the northeasterly line of said Whittier Boulevard, said point bears S. 51°10′53″ E. 251.33 feet from the intersection of said northeasterly line of Whittier Boulevard with the easterly of saidnortheasterly line of Whittier Boulevard with the easterly line of Guirado Street; thence from said point of beginning N. 38°49' line of Guirado Street; thence from said point of beginning N. 38°49'
07" E. along said westerly property line of Laura E. Brodrick, 18.36
feet to a point; thence S. 51°54°15" E. 380.85 feet to a point in
the easterly property line of Laura E. Brodrick, as described in
said deed recorded in Deed Book 4802, Page 97, et seq., Los Angeles
County records, said point bears N. 38°49'07" E. 23.16 feet from the
intersection of said easterly property line of Laura E. Brodrick
with the northeasterly line of said Whittier Blvd., thence S. 38°49'07'
W. along said easterly property line of Laura E. Brodrick 23.16
feet to a point in said northeasterly line of Whittier Blvd; thence
N. 51°10'53 W. along said northeasterly line of Whittier Blvd.
380.82 feet to a point of beginning, and I hereby waive all claim
for damage or compensation for and on account of the establishment
of said State Highway.
Copied by G. Cowan Aug. 31, 1939; compared by Stephens.

Copied by G. Cowan Aug. 31, 1939; compared by Stephens.

PLATTED ON INDEX MAP NO. 😝

37 HBY V.H. Brown 10-10-59

PLATTED ON CADASTRAL MAP NO.

PLATTED ON ASSESSOR'S BOOK NO. 349

CHECKED BY July CROSS REFERENCED BY Rockhold 10-24-39

Recorded in Book 3441 Page 267 Official Records July 30, 1924 Grantor: Daniel J. Phelan and Anne Phelan Grantee: State of California Nature of Conveyance: Highway Deed

C.S.B-272

Date of Conveyance: May 28, 1924

Consideration:

Consideration:
Granted for: Highway Purposes
Description: In the Rancho aso de Bartolo, being that part of
Lot 33 as shown on partition map in Case No. 20613,
Superior Court, recorded in Book 999, Page 81 et seq.,
of Deeds, records of Los Angeles County, California,
included within the following description:

An irregular shaped parcel of land lying adjacent to and on the Northeasterly side of a 50 foot County Road known as and called Whittier
Boulevard, commencing at the intersection of the Easterly line of
property conveyed to Laura Brodrick as per deed recorded in
Deed Book 4802, Page 97 et seq., records of Los Angeles County,
California, with the Northeasterly line of said Whittier Boulevard,
said point bears S. 51 10 53 E. 632.15 feet from the intersection
of said Northeasterly line of Whittier Boulevard with the Easterly
line of Guirado Street; thence from said point of beginning N. 38
49 07 E. along said Easterly property line of Laura Brodrick
23.16 feet to a point; thence S. 51 54 15 E., 366.96 feet to a

point in the Easterly line of property conveyed to Daniel J Phelan as per deed recorded in Deed Book 1351, page 82, records of Los Angeles County, California, said point bears N. 38°49'07" E. 27.80 feet from the intersection of said Easterly property line of Daniel J. Phelan with said Northeasterly line of Whittier Boulevard; thence S. 38°49'07" W. along said Easterly property line of Daniel J. Phelan 27.89 foot to a point in said North line of Daniel J. Phelan 27.80 feet to a point in said North-easterly line of Whittier Boulevard; thence N. 51°10'53" W. along said Northeasterly line of Whittier Boulevard, 366.93 feet to the point of beginning, and we hereby waive all claim for damage or compensation for and on account of the establishment of said State Highway. Copied by G. Cowan Aug. 31, 1939; compared by Stephens.

PLATTED ON INDEX MAP NO.

37 BY V. H. Brown 10-10-39

PLATTED ON CADASTRAL MAP NO.

PLATTED ON ASSESSOR'S BOOK NO. 309

BY higher ang. in

CHECKED BY

Mula CROSS REFERENCED BY Rockhold 10-24-39

Recorded in Book 16797 Page 368 Official Records Aug. 25, 1939 Bertha M. Beler and Edgar L. Beler

Grantee: State of California
Nature of Conveyance: Grant Deed
Date of Conveyance: August 10, 1939

C.S.B-1514-6

Consideration: \$10.00

Granted for:

Lots 1 and 2 of Nathan Cole Jr's. Replat of Lots 9, 10 and 11, of Block 7 of the Sycamore Grove Tract, Description: per map recorded in Book 4 at page 35 of Maps, in the office of the County Recorder of said Los

Angeles County. Accepted by State of California Aug. 21, 1939 Copied by G. Cowan Sept. 6, 1939; compared by Stephens.

PLATTED ON INDEX MAP NO.

PLATTED ON CADASTRAL MAP NO.

PLATTED ON ASSESSOR'S BOOK NO.

2 BY Hubbard 12-29-39

Kninball CROSS REFERENCED BY Rockhold 10-25-39

Recorded in Book 16864 Page 100 Official Records Aug. 25, 1939 John Faltejsek and Mary Faltejsek, aka Marie Faltejsek Grantor:

C.S.B-1291

Grantee: State of California
Nature of Conveyance: Grant Deed
Date of Conveyance: August 9, 1939 ~ Not for Road ~

\$10.00 Consideration:

Granted for:

Description:

A strip of land 10 feet wide, being the Southerly 10 feet of Lot 54 in Block 4 of Tract No. 6332, as per map recorded in Book 67, pages 89 to 97 inclusive, of Maps, in the office of the County Recorder of said County.

For the considerations named above, the undersigned hereby grant to the State of California, or its assigns, the privilege and right to extend excavation slopes on the remaining land of the undersigned, not to exceed 14 feet beyond the Northerly line of the parcel of land herein conveyed, also the privilege and right to plant and maintain grass, plants and/or trees on said slopes for the protection and beautification of same.

It is understood that the State of California may, at its option, grant and convey the hereinabove described property; together with

grant and convey the hereinabove described property; together such slope rights, as acquired herein, to the Pacific Electric

E-32 Railway Company, a corporation.

Accepted by State of California Aug. 17, 1939 Copied by G. Cowan Sept. 6, 1939; compared by Sephens.

PLATTED ON INDEX MAP NO.

7 BY V.H. Brown 12-14-39

PLATTED ON CADASTRAL MAP NO. 1328229 BY

By La Posche 1-4-40 PLATTED ON ASSESSOR'S BOOK NO. A-33

Jumball CROSS REFERENCED BY Rockhold 10-2-39 CHECKED BY

Recorded in Book 16823 Page 276 Official Records Aug. 25, 1939

Grantor: Frank Bergandi and Lupe Bergandi

C.S.B-1291

Grantee: State of California
Nature of Conveyance: Grant Deed
Date of Conveyance: August 7, 1939

Consideration: \$10.00

Granted for:

Description: Lots 135 and 136 of Tract No. 7812, as per map recorded in Book 82, pages 1 to 7, inclusive, of Maps, in the office of the County Recorder of said County.

Subject to an easement for highway purposes over the Northwesterly 11 feet of said lots, granted to the State of California by deeds recorded in Book 12521, page 9, and in Book 12563, page 1, of Official Records of said County. Accepted by State of California Aug. 17, 1939 Copied by G. Cowan Sept. 6, 1939; compared by Stephens.

PLATTED ON INDEX MAP NO. _

7 BY V.H. Brown 12-14-39

PLATTED ON CADASTRAL MAP NO. 1328233 BY

PLATTED ON ASSESSOR'S BOOK NO.

BY

CHECKED BY

Rockhold 10-2-39 CROSS REFERENCED BY

Recorded in Book 16863 Page 129 Official Records Aug. 25, 1939 Grantor: Saml. L. Morris, Charlotte R. Morris, Charlotte Ruth Morris

Grantee: State of California
Nature of Conveyance: Highway Deed
Date of Conveyance: August 1, 1939
Consideration: \$1.00

C.S.B-1515-3

Granted for:

Public Highway

A strip of land 25 feet wide, being the Westerly 25
feet of the South 100 feet of the North 529.98 feet of
Lot 339 of Tract No. 1000, as shown on map thereof recorded in Book 19, pages 1 to 34 inclusive, of Maps,
in the office of the County Recorder of said Los
Angeles County Description:

Angeles County.

It is understood that the State of California may, at its option, divide said public highway by the construction of a central dividing strip and the undersigned hereby consent to same.

Accepted by State of California Aug. 21, 1939 Copied by G. Cowan Sept. 6, 1939; compared by Stephens.

PLATTED ON INDEX MAP NO.

55 BY V. H. Brown 11-29-39

PLATTED ON CADASTRAL MAP NO.

BY

PLATTED ON ASSESSOR'S BOOK NO.

BY

CHECKED BY Kimball

CROSS REFERENCED BY Rockhold 12-1-39

Recorded in Book 16868 Page 86 Official Records Aug. 25, 1939 Van Nuys Brick & Supply Company, a co-partnership, composed of Horace C. Mathers, Helen V. Mathers, Robert H. Kempley, Nellie M. Kempley, Ernest E. Lusher, Dorothy M. Lusher, being all of the co-partners, together with their respective spouses, composing the co-partnership known as Van Nuys Brick & Supply Company. Grantors:

State of California

Nature of Conveyance: Quitclaim Deed (Easement)
Date of Conveyance: July 27, 1939 C.S. B-1515-3

Consideration: \$1.00

Granted for:

Public Highway Purposes
An easement for public highway purposes upon, over and across all that certain red property, lying and being in the City of Los Angeles, County of Los Angeles, State of California, and particularly described as follows, to wit: Description:

A strip of land 25 feet wide, being the Westerly 25 feet of the North 30 feet of the South 330 feet of Lot 275 of Tract No. 1000, as shown on map thereof recorded in Book 19 at pages 1 to 34 inclusive, of Maps, in the office of the County Recorder of said Los Angeles County.
Accepted by State of California Aug. 7, 1939

Copied by G. Cowan Sept. 6, 1939; compared by Stephens.

PLATTED ON INDEX MAP NO.

55 BY V. H. Brown 11-29-39

C.S.B-1515-3

PLATTED ON CADASTRAL MAP NO.

BY

PLATTED ON ASSESSOR'S BOOK NO. 205 OK BY Kimball 1-9-40

CHECKED BY Kinfall

CROSS REFERENCED BY Rockhold 12-1-39

Recorded in Book 16778 Page 345 Official Records Aug. 25, 1939

Grantor: Robert E. Bartlett and Iva E. Bartlett

Grantee: State of California
Nature of Conveyance: Highway Deed
Date of Conveyance: August 3, 1939

Consideration:

Granted for:

\$1.00

Public Highway

A strip of land 25 feet wide, being the Westerly 25 feet of the South 100 feet of Lot 275 of Tract No. Description:

leet of the South 100 feet of Lot 275 of Tract No.
1000, as shown on map thereof recorded in Book 19 at
pages 1 to 34 inclusive, of Maps, in the office of
the County Recorder of said Los Angeles County.

It is understood that the State of California may, at its
option, divide said public highway by the construction of a central
dividing strip and the undersigned hereby consent to same.
Accepted by State of California Aug. 17, 1939
Copied by G. Cowan Sept. 6. 1939: compared by Stephens Copied by G. Cowan Sept. 6, 1939; compared by Stephens.

PLATTED ON INDEX MAP NO.

55 BY V.H. Brown 11-29-39

PLATTED ON CADASTRAL MAP NO.

BY

PLATTED ON ASSESSOR'S BOOK NO.

BY

CHECKED BY

CROSS REFERENCED BY Rockhold 12-1-39

Recorded in Book 16774 Page 235 Official Records Aug. 25, 1939

Granter: County of Los Angeles

State of California Grantee:

Nature of Conveyance: Quitclaim Deed Date of Conveyance: August 1, 1939

C.5.B-1281-2

Consideration: \$1.00

Granted for:

Description: That portion of Lot 1 in Block 4 of the Sales Tract, per map thereof recorded in Book 28 at page 74 of Miscellaneous Records of said Los Angeles County,

E-32

as described in deed to said County recorded in Book 5570 at page 83 of Deeds of said County, and that portion of Eastern Avenue (shown as Mountain View Avenue on said map) within the north 269 feet of the south 299 feet of the West 1/2 of the Southeast 1/4 of Section 31, Township 1 South, Range 12 West, S.B.B.&M., abutting said Lot 1 on the East.

Accepted by State of California Aug. 21, 1939 Copied by G. Cowan Sept. 6, 1939; compared by Stephens.

PLATTED ON INDEX MAP NO. _

36 BY Woodley 10-24-39

PLATTED ON CADASTRAL MAP NO. 1238233

PLATTED ON ASSESSOR'S BOOK NO. 360 OK BY Thight 3-19-40

CHECKED BY

CROSS REFERENCED BY Rockhold 10-3-39

Recorded in Book 16838 Page 200 Official Records Aug. 25, 1939 Grantor: A. H. Smith, Lessee of the hereinafter described real property, and Freda Smith

Grantee: State of California C.5.8-638

Nature of Conveyance: Quitclaim Easement
Date of Conveyance: July 26, 1939

C.5.B-638-2 C.S.B-1539-/

\$1.00 Consideration:

Granted for:

Description: An easement upon, over and across all that certain real property lying and being in the City of Los Angeles, County of Los Angeles, State of California, and particularly described as follows, to wit:

That portion of Lot 2 of part of San Pedro Rancho (as shown on map recorded in Book 59 at pages 15 and 16 of Miscellaneous Records in the office of the Recorder of said Los Angeles County) described in that certain Lease recorded in Book 13495 at page 319 of Official Records in the office of said Recorder, and included within a strip of land 100 feet wide, being 50 feet wide on each side of the following described center line:

Beginning at the point of intersection of the center line of Vermont Avenue, 80 feet wide (described in deed to the City of Los Vermont Avenue, 80 feet wide (described in deed to the City of Los Angeles, recorded in Book 2924 at page 234 of Official Records in the office of said Recorder) with the center line of Gould Avenue, as said center lines are shown on County Surveyor's Map No. B-638 on file in the office of the Surveyor of said Los Angeles County, which point of intersection is distant along said center line of Vermont Avenue, N. 2 50 15 W., 628.42 feet from the intersection thereof with the Westerly prolongation of the northerly line of Lot 3 of the Property of Couthern California Edison Company, Ltd., Map No. 6, recorded in Book 1 at pages 72 to 75 inclusive, of Official Maps, in the office of said Recorder; thence from said point of beginning, along said center line of Gould Avenue, S. 89 26 35 E., 2808.49 feet to a point in the center line of Figueroa Street (formerly Olive Avenue, 50 feet wide, as shown on map of Street (formerly Olive Avenue, 50 feet wide, as shown on map of South Gardena Tract, recorded in Book 43 at page 39 of said Miscellaneous Records) distant thereon, S. 0°26'50" E., 130.17 feet from a nail marking the intersection of said center line of Figueroa Street with the center line of Walnut Street as shown on map of said South Gardena Tract.

For the considerations named above, the undersigned hereby consents to the construction and maintenance by the State of California of 1 to 1 excavation slopex, 1-1/2 to 1 embankment slopes and the extension and maintenance of drainage structures upon the land herein described in which the undersigned is interested, beyond the limits of the above described 100-foot strip of land, where required for the construction and maintenance of a 100-foot width of roadbed; also consents to the planting and maintenance of grass, plants and/or trees on said slopes for the protection and beautification of same. It is understood that the State of California may at its option

divide said 100-foot strip of land by the construction of a central dividing strip and the undersigned hereby consents to same.

E-32

Accepted by State of California August 9, 1939 Copied by G. Cowan Sept. 6, 1939; compared by Stephens.

PLATTED ON INDEX MAP NO.

26 BY

PLATTED ON CADASTRAL MAP NO.

BY

PLATTED ON ASSESSOR'S BOOK NO. 264 BY Moore 2-8-40

CHECKED BY Tumball Rockhold 10-24-39 CROSS REFERENCED BY

Recorded in Book 16864 Page 99 Official Records Aug. 25, 1939
Grantor: Agostino Palmentiere and Clara Palmentiere, aka Clara
Grantee: State of California Palmintiere
Nature of Conveyance: Grant Deed

Date of Conveyance: August 10, 1939

C.5.B-1291

Consideration: \$10.00

- Not for Road ~

Granted for:

A strip of land 10 feet wide, being the Southerly 10 feet of Lot 55 in Block 4 of Tract No. 6332, as per map recorded in Book 67, pages 89 to 97 inclusive, of Maps, in the office of the County Recorder of said Description: County.

For the considerations named above, the undersigned hereby grant to the State of California, or its assigns, the privilege and right to extend excavation slopes on the remaining land of the undersigned, not to exceed 10 feet beyond the Northerly line of the parcel of land herein conveyed, also the privilege and right to plant and maintain grass, plants and/or trees on said slopes for the protection and beautification of same.

It is understood that the State of California may, at its option, grant and convey the hereinabove described property, together with such slope rights, as acquired herein, to the Pacific Electric Railway Company, a corporation.

Accepted by State of California Aug. 21, 1939

Copied by G. Cowan Sept. 6, 1939; compared by Stephens.

PLATTED ON INDEX MAP NO.

7 BY V.H. Brown 12-14-39

PLATTED ON CADASTRAL MAP NO. _ /328229 BY

By La Rouch 1-4-40 PLATTED ON ASSESSOR'S BOOK NO. 433

Middle cross referenced by Rockhold 10-2-39 CHECKED BY

Recorded in Book 16801 Page 333 Official Records Aug. 25, 1939

Chung Cheong

Grantee: Los Angeles City School District of Los Angeles County Nature of Conveyance: Grant Deed

Date of Conveyance: July 26, 1939 Consideration: \$10.00

Granted for:

Description: The West 40 feet of Lot 9 in Block "E" of Nadeau Orange Tract, as per map recorded in Book 25, Page 34
Miscellaneous Records of said County.

SUBJECT TO general and special county and city taxes for 1939-40, a lien hot yet payable.

SUBJECT ALSO TO covenants, conditions, restrictions, and easements of record.

Accepted by Board of Education Aug. 21, 1939 Copied by G. Cowan Sept. 6, 1939; compared by Stephens.

PLATIES ON INDEX MAP NO. 7 -

BY *H.B.R.*

PLATTED ON CADASTRAL MAP NO.

BY

PLATTED ON ASSESSOR'S BOOK NO. 293

32 CHECKED BY CROSS REFERENCED BY Rockhold 10-5-39 Recorded in Book 16837 Page 210 Official Records Aug. 25, 1939

A. H. Smith and Freda Smith

Grantee: <u>State of California</u>
Nature of Conveyance: Quitclaim Deed
Date of Conveyance: July 26, 1939

C.S.B-638-2 C.S.B-1539-/

\$1.00 Consideration:

Granted for:

That portion of Lot 2 of the San Pedro Rancho (as shown on map recorded in Book 59 at pages 15 and 16 of Miscellaneous Records in the office of the Recorder Description: of said Los Angeles County) described in deed to Pete

Ciabarri and Julia Ciabarri, his wife, as joint tenants, recorded in Book 8425 at page 136 of Official Records in the office of said Recorder, lying South

of the following described line:

Beginning at the point of intersection of the center line of Vermont Avenue, 80 feet wide, (described in deed to the City of Los Angeles, recorded in Book 2924 at page 234 of said Official Records) with the center line of Gould Avenue, as said center lines are shown on County Surveyor's Map No. B-638, on file in the office of the Surveyor of said Los Angeles County, which point of intersection is distant along said center line of Vermont Avenue, N. 2050'15" W., 628.42 feet from the intersection thereof with the Westerly prolongation of the northerly line of Lot 3 of the Property Westerly prolongation of the northerly line of Lot 3 of the Property of the Southern California Edison Company, Ltd., Map No. 6, recorded in Book 1 at pages 72 to 75 inclusive, of Official Maps, in the office of said Recorder; thence from said point of beginning, along said center line of Gould Avenue, S. 89°26'35" E., 2808.49 feet to a point in the center line of Figueroa Street (formerly Olive Avenue, 50 feet wide, as shown on map of South Gardena Tract, recorded in Book 43 at page 39 of Miscellaneous Records) distant thereon, S. 0°26'50" E., 130.17 feet from a nail marking the intersection of said center line of Figueroa Street with the center line of Walmut Street. as shown on map of said South Gardena Tract. of Walnut Street, as shown on map of said South Gardena Tract.

Subject to an easement for a public highway granted to the State of California by Pete Ciabarri and Julia Ciabarri, husband and

wife, by deed dated July 26, 1939. Copied by G. Cowan Sept. 6, 1939; compared by Stephens.

PLATTED ON INDEX MAP NO. _

26 BY

PLATTED ON CADASTRAL MAP NO.

BY

PLATTED ON ASSESSOR'S BOOK NO. _ 269 OK BY Moore 2-8-40

CHECKED BY Kunball CROSS REFERENCED BY Rockhold 10-24-39

Entered on Certificate Nos. CL-30381; JK-84613; JP-86230; LF-98928; LJ-100053; LN-101392 June 5, 1939

Document No. 9235-H

Earl Martin and J. M. Goold, dba Martin and Goold Water Grantor:

Company, a co-partnership
Grantee: County of Los Angeles
Nature of Conveyance: Road Deed
Date of Conveyance: April 21 1020 Date of Conveyance: April 21, 1939

Road District 103
Search No

C. S. Map No.

That portion of the southerly 3 feet of the northerly 138 feet of Lot 5, Tract No. 830, as shown on map recorded in Book 16, page 117, of Maps, records of the County of Los Angeles, and that portion of the easterly 3 feet of the westerly 424 feet of the part of said Lot 5 lying southerly of said northerly 138 feet, all within a strip of land 60 feet wide, the center line of which is parallel with and 401 feet Description: center line of which is parallel with and 401 feet

easterly, measured at right angles, from the westerly line of said lot. To be known as STINGIR AVENUE To be known as STINGLE AVENUE.

Description approved 5-16-39 by F. S. Dodds, Deputy Form approved by W. B. McKesson, Deputy Accepted by Bd. of Sup. 5-31-39; Min. Vol. 251, Page - Copied by G. Cowan Sept. 6, 1939; compared by Stephens.

PLATTED ON INDEX MAP NO.

37 BY V. H Brown 10-10-39

PLATTED ON CADASTRAL MAP NO. 1358265 BY

PLATTED ON ASSESSOR'S BOOK NO. or 826 BY Moore 2-7-40

Kninball CROSS REFERENCED BY Rockhold 11-16-39 CHECKED BY

Entered on Certificates JM-85361; KU-95673; LB-97749; LE-98525; KY-96731; CL-30381; JK-84613; JP-86230; LJ-100053; LN-101392 Document No. 9236-H June 5, 1939 Grantor: George Alexander Stingle and Nettie Haight Stingle

Grantee: County of Los Angeles
Mature of Conveyance: Road Deed Date of Conveyance: March 2, 1939

Consideration:

Granted for: STINGLE AVENUE Road District: 103

Search No. 1 - 2 to 6 C. S. Map No.

Description: The easterly 60 feet of the westerly 431 feet of Lot 5, Tract No. 830, as shown on map recorded in Book 16, page 117, of Maps, records of the County of Los Angeles.

Excepting therefrom those portions thereof within the northerly 20 feet of said lot, and within the westerly 30 feet of the southerly 57.5 feet of the northerly 270 feet of the easterly 259 feet of the westerly 660 feet of said lot.

To be known as STINGLE AVENUE.

Description approved 3-13-39 by F. S. Dodds, Deputy

Form approved by W. B. McKesson, Deputy

Accepted by Bd. of Sup. 3-21-39; Min.Vol. 249, Page -Copied by G. Cowan Sept. 6, 1939; compared by Stephens.

PLATTED ON INDEX MAP NO.

37 BY 1.4. Brown 10-10-39

PLATTED ON CADASTRAL MAP NO.

PLATTED ON ASSESSOR'S BOOK NO. 826 BY Moore 2-7-40

CHECKED BY Jum Ball

CROSS REFERENCED BY Rockhold 11-16-39

Entered on Certificate JY-88926 June 5, 1939

Document No. 9224-H

City of Los Angeles - Board of Water and Power

Grantee: County -- Easement and Nature of Conveyance: April 24, 1939 Easement and R/W

\$5.00 Consideration

Search 7-15

C.S.B-1293

Consideration. \$\phi_0.00\$
Granted for: GAGE AVENUE

Description: That portion of the San Antonio Rancho, as shown on map recorded in Book 1, Page 389, of Patents, records of the County of Los Angeles, which lies within the northerly 40 feet of Parcel No. 14, as shown on map in Book 24, Page 34, of Record of Surveys, on file in the office of the Recorder of Said County. said County.

To be known as GAGE AVENUE. Description approved May 17, 1939 by F. S. Dodds, Deputy Form approved by W. B. McKesson, Deputy Accepted by Bd. of Sup. May 31, 1939; Min.Vol. 251, Page - Copied by G. Cowan Sept. 6, 1939; compared by Stephens.

PLATTED ON INDEX MAP NO.

36 BY Woodley 10-24-39

PLATTED ON CADASTRAL MAP NO. 1028237 BY Drown 11-30-39

PLATTED ON ASSESSOR'S BOOK NO. 314 OK BY MOORE 2-2-40

CHECKED BY Run 600 CROSS REFERENCED BY Rockhold 11-8-39

Entered on Certificate LE-98424 June 12, 1939

Document No. 9726-H

Grantor: East Bell Land Company

Grantee: County of Los Angeles
Nature of Conveyance: Quitclaim Deed
Date of Conveyance: may 16, 1939

Road District: 114
Search No. 7 - 19.1 and 19.2
C. S. Map No.

C.S.B-1293

Consideration: \$1.00 Granted for: GAGE AVENUE

That portion of Lot A, Tract No. 3562, as shown on map recorded in Book 38, page 38, of Maps, records of the County of Los Angeles, within the following de-Description: scribed boundaries:

Beginning at the intersection of the northerly line of said lot with the northerly prolongation of the easterly line of Parcel 1 as shown on map in Book 40, pages 11 et seq., of Record of Surveys, on file in the office of the Recorder of said county; thence North 82° 24'20" West along said northerly line 75.41 feet to the northwesterly corner of said Lot A; thence southerly along the westerly line of said lot a distance of 58.21 feet; thence South 83°44'12" East 9.74 feet to the beginning of a curve concave to the northwest, tangent to said last mentioned course, and having a radius of 45 feet; thence northwasterly along said curve 34.30 feet; thence North 52°35'40" East 32.67 feet to the beginning of a curve concave to the southeast, tangent to said last mentioned course, and having a radius of east, tangent to said last mentioned course, and having a radius of 40 feet; thence northeasterly along said last mentioned curve 14.57 feet to above mentioned easterly line; thence northerly in a direct line 13.50 feet to the point of beginning.

To be known as GAGE AVENUE.

Purpose of this Deed is to convey to Grantee Easement Rights reserved over that portion of Parcel 1 of Lot A Tract No. 3562 in Deed from Grantor to John E. Jeske and La Verne L. Jeske, husband and wife as 16int tenants, recorded dated September 30, 1938 and recorded October 19, 1938 Volume L E page 98424 registrar of Titles. Description approved 5-25-39 by F. W. Haskell, Deputy Form approved by W. B. McKesson, Deputy Accepted by Bd. of Sup. 6-6-39; Min. Vol. 251, Page -Copied by G. Cowan Sept. 7, 1939; compared by Stephens.

PLATTED ON INDEX MAP NO.

36 BY Woodley 10-24-39

PLATTED ON CADASTRAL MAP NO. 1028237 BY Drown - 11-30-39

PLATTED ON ASSESSOR'S BOOK NO. 3/4 OK BY MOORE 2-2-40

CHECKED BY Kin ball CROSS REFERENCED BY Rockhold 11-8-32

Entered on Certificate DJ-37706 June 21, 1939

Document No. 193672H

Frederick Elmus Songer and Bertha Belle Songer, aka Grantor:

Bertha Bell Songer, and Lilla May Pierce Grantee: County of Los Angeles
Nature of Conveyance: Road Deed COMPLETE AS Consideration: COMPLETE AS TO SIGNATURES

WALNUT STREET Granted for:

Road District: Search No. 11 -

C. S. Map No. B-321

C. S. Map No. B-321

Description: That portion of the southerly 143 feet of the west half of the east half of the northwest quarter of the morthwest quarter of Section 18, Township 1

South, Range 10 West, S.B.M., within a strip of land 60 feet wide, lying 30 feet on each side of the following described center line:

Beginning at the intersection of the center line of Walnut Street with the center line of El Monte and Covina choad (formerly Los Angeles Street) as shown on map of Tract No. 4624 recorded in Book 58, page 33 of Maps, records of the County of Los Angeles, said center line of El Monte and Covina Road having a bearing of North 89°57'10" East; thence from said point of beginning South 0°18'40" West 1350 feet.

Excepting therefrom any portion thereof within the westerly 25

Excepting therefrom any portion thereof within the westerly 25 feet of said southerly 143 feet.

To be known as WALNUT STREET.

Description approved 11-23-37 by F. W. Haskell, Deputy
Form approved by W. B. McKesson, Deputy
Accepted by Bd. of Sup. 12-7-37; Min. Vol. 236, Page -Copied by G. Cowan Sept. 7, 1939; compared by Stephens.

PLATTED ON INDEX MAP NO.

46 BY Hugh Queran 9-18-39.

PLATTED ON CADASTRAL MAP NO.

PLATTED ON ASSESSOR'S BOOK NO. 828

CHECKED BY Miles

CROSS REFERENCED BY Rockhold 11-22-39

Entered on Certificate LQ-102212 June 19, 1939

Document No. 10113-H

Grantor: Harrison L. Raymer and Jennie Raymer
Grantee: Whittier Union High School District of L. A. County
Nature of Conveyance: Grant Deed
Date of Conveyance: May 5, 1939
Consideration: \$10.00

Granted for:

Lot 8 Tract No. 3825 as per map recorded in Book 58 page 23 of Maps, in the office of the Recorder of said County. Description:

Subject to tax lien of 1939-40.

Accepted by School District June 7, 1939 Copied by G. Cowan Sept. 7k 1939; compared by Stephens.

PLATTED ON INDEX MAP NO. 37 %

BY H.B.R.

PLATTED ON CADASTRAL MAP NO.

CHECKED BY Kumball BOOK NO. CROSS RE 345 CROSS REFERENCED BY Entered on Certificate JN-85671 June 22, 1939

Document No. 10433-H

Mountain View School District

Grantee: County of Los Angeles
Nature of Conveyance: Grant of Easement
Date of Conveyance: February 23, 1939

C.S.827/

Consideration:

Granted for:

Description:

Search #3-2

MOUNTAIN VIEW ROAD
That portion of that certain parcel of land
in Lot 1, Block A, Subdivisions of the Rancho
Potrero de Felipe Lugo, as shown on map recorded

Miscellaneous Record in Book 43, page 43 et seq., Miscellaneous Records of the County of Los Angeles, described in Certificate of Title No. JN-85671, on file in the office of the Registrar of Titles of said county, within a strip of Tand 15 feet wide, the northwesterly line of which is the southwasterly line of Mountain View Road (50 feet wide) as shown on County Surveyor's Man 8271. feet wide) as shown on County Surveyor's Map 8271, on file in the office of the Surveyor of said county.

To be known as MOUNTAIN VIEW ROAD. Description approved April 26, 1939by F. S. Dodds, Deputy Form approved by W. B. McKesson, Deputy Accepted by Bd. of Sup. May 9, 1939; Min. Vol. 250, Page 220 Copied by G. Cowan Sept. 7, 1939; compared by Stephens.

PLATTED ON INDEX MAP NO.

37 BY V.H. Brown 10-10-39

PLATTED ON CADASTRAL MAP NO.

BY

PLATTED ON ASSESSOR'S BOOK NO. 344 BY La Rouche 2-16-40

CHECKED BY Kumball CROSS REFERENCED BY Rockhold 11-14-39

Recorded in Book 16896 Page 6 Official Records Aug. 28, 1939

Peter J. Brennan and Edith L. Brennan Grantor:

Grantee: State of California Nature of Conveyance: Highway Deed Date of Conveyance: August 11, 1939

C.S.B-1515-/

Consideration: \$1.00

Granted for: Description:

Public Highway

A strip of land 10 feet wide, being the Easterly
10 feet of the Westerly 50 feet of the Southerly
105 feet of the Northerly 460 feet of Lot 64 in
Section 21 of Subdivision No. 1 of the property of
the Porter Land & Water Company, as shown on map
thereof, recorded in Book 31, pages 3 to 6, inclusive,
of Miscellaneous Records in the office of the Recorder
of said County.

of said County.
Accepted by State of California Aug. 21, 1939 Copied by G. Cowan Sept. 8, 1939; compared by Stephens.

PLATTED ON INDEX MAP NO.

53BY Hyde 2-8-40

PLATTED ON CADASTRAL MAP NO.

RY

PLATTED ON ASSESSOR'S BOOK NO. 689 BY Kimbal 1 - 4 - '40

Kimball CHECKED BY___ CROSS REFERENCED BY Rockhold 12-4-39 Recorded in Book 16878 Page 80 Official Records Aug. 28, 1939

Marie Jahnke Grantor:

Grantee: State of California
Nature of Conveyance: Highway Deed August 14, 1939 Date of Conveyance:

C.S.B-1515-1

Consideration: \$1.00

Granted for:

Public Highway

A strip of land 5 feet wide, being the Easterly 5 feet of Lot 295 of Tract No. 2899, as per map recorded in Book 30 at page 34 of Maps, in the office of the County Description:

Recorder of said County.

Accepted by State of California Aug. 21, 1939 Copied by G. Cowan Sept. 8, 1939; compared by Stephens.

PLATTED ON INDEX MAP NO.

56 BY V.H. Brown 12-4-39

PLATTED ON CADASTRAL MAP NO.

PLATTED ON ASSESSOR'S BOOK NO. 689 BY

CHECKED BY Minball CROSS REFERENCED BY Rockhold 12-4-39

Recorded in Book 16813 Page 223 Official Records Aug. 28, 1939

Grantor: Florence E. Brosnan Grantee: State of California Nature of Conveyance: Higway Deed

C.F. 2085

Date of Conveyance: July 25, 1939

Consideration: \$1.00

Public Highways Granted for:

The southwesterly 30 feet of Lot 14 of Tract No. 7038 shown on map recorded in Book 73 at pages 31 and 32 of Maps, in the office of the Recorder of said Los Angeles County. Description:

Accepted by State of California Aug. 21, 1939 Copied by G. Cowan Sept. 8, 1939; compared by Stephens.

PLATTED ON INDEX MAP NO.

2/BY V.H. Brown 9-26-39

PLATTED ON CADASTRAL MAP NO.

BY

PLATTED ON ASSESSOR'S BOOK NO. 573 BY Hubbard 1-9-40

CHECKED BY Kunball CROSS REFERENCED BY Rockhold 10-5-39

Recorded in Book 16893 Page 29 Official Records Aug. 28, 1939 Grantor: Southern California Telephone Company

Grantee: State of California
Nature of Conveyance: Quitclaim Easement

Date of Conveyance: March 23, 1939

-**\$1.00** Consideration:

Granted for: Highway Purposes

Description: PARCEL 1: Those portions of Sections 21, 28, 29 and 30 in T. 4 N., R. 15 W., S.B.B.&M., included within a strip of land 100 feet wide, lying 50 feet on each side of the following described center line:

Beginning at a point in the southerly line of said Section 30, distant thereon S. 88°29'27" W., 343.66 feet from the southeast corner of said Section 30; thace Northeasterly from a tangent which bears

N. 38°31'12" E., along a curve concave southeasterly having a redius N. 38°31'12" E., along a curve concave southeasterly, having a radius of 3500 feet, through an angle of 37°56'03", an arc distance of 2317.27 feet; thence tangent N. 76°27'15" E., 702.04 feet; thence Northeasterly along a tangent curve concave northwesterly having a radius of 3500 feet, through an angle of 25°36', an arc distance of 1563.82 feet; thence tangent N. 50°51'15" E., 2115.80 feet to a point in the westerly line of said Section 28 distant thereon S. 0°26:50" E.,

1866.02 feet from the northwest corner of said Section 28; thence continuing N. 50°51'15" E., 2313.40 feet; thence Northeasterly along a tangent curve concave northwesterly having a radius of 3500 feet, through an angle of 30°25'20", an arc distance of 1858.39 feet; thence tangent N. 20°25'55" E., 1448.12 feet; thence Northeasterly along a tangent curve concave southeasterly having a radius of 10,000 feet through an angle of 1027'55", an arc distance of 255.74 feet to a point in the south line of the northeast quarter of said Section 21, distant thereon S. 89°19'10" W., 1798.58 feet from the east quarter corner of said Section 21; thence continuing Northeasterly along said curve, 558.75 feet. PARCEL 2: - That portion of said Section 21, lying northwesterly of the northwesterly line of the 100-foot strip of land hereinabove described in Parcel 1, and lying northerly of the northerly line of Soledad Canyon Road as Fourthly described in Final Decree of Condemnation, a certified copy of which Decree is recorded in Book 6689, page 34 of Deeds, records of said County, and lying southeasterly of the southeasterly line of the State Highway right of way as described in Parcel 2 in deed to the State of California, recorded in Book 13004, page 268 of Official Records of said County.

PARCEL 3: - That portion of said Section 21, described as follows:

Beginning at the intersection of the westerly line of the 100-foot strip of land hereinabove described in Parcel 1, with the southerly line of said Soledad Canyon Road as Fourthly described in said Decree of Condemnation; thence Southerly along said westerly line a distance of 344 feet; thence Northerly in a direct line to a point in said southerly line of Soledad Canyon Road distant westerly thereon 17 feet from said point of beginning; thence Easterly along said southerly line 17 feet to the point of beginning. PARCEL 4: That portion of said Section 21, described as follows: Beginning at the intersection of the westerly line of the parcel of land hereinabove described in Parcel 3, with the southerly line of said Soledad Canyon Road; thence Westerly along said southerly line 14 feet; thence Southerly in a direct line to a point in the westerly line of said Parcel 3 hereinabove described, distant Southerly thereon 15 feet from said point of beginning; thence Northerly along said westerly line, 15 feet to the point of beginning. PARCEL 5: That portion of said Section 21, described as follows: line of said Soledad Canyon Road as Fourthly described in said PARCEL 5: - That portion of said Section 21, described as follows: Beginning at the intersection of the easterly line of the 100-foot strip of land hereinabove described in Parcel 1 with the southerly line of said Soledad Canyon Road, secondly described in said above mentioned Decree; thence Southerly along said easterly line 304 feet; thence Northerly in a direct line to a point in said feet; thence Northerly in a direct line to a point in said southerly line of Soledad Canyon Road distant easterly thereon 15 feet from said point of beginning; thence Westerly along said southerly line 15 feet to the point of beginning.

PARCEL 6: - That portion of said Section 21, described as follows: Beginning at the intersection of the easterly line of the parcel of land hereinabove described in Parcel 5, with the southerly line of said Soledad anyon Road; thence Southerly along said easterly line 20 feet; thence Northeasterly in a direct line to a point in the southerly line of said Soledad Canyon Road distant easterly thereon 20 feet from said point of beginning; thence Westerly along said southerly line 20 feet to the point of beginning.

For the considerations named above, the undersigned hereby For the considerations named above, the undersigned hereby consents to the construction and maintenance by the State of California of 1 to 1 excavation slopes, 1-1/2 to 1 embankment slopes and the extension and maintenance of drainage structures upon the land herein described in which the undersigned is interested, beyond the limits of the above described parcels of land, where required for the construction and maintenance of roadbeds within the exterior boundaries of the property hereby quitclaimed, also to blant and maintain grass, plants and/or trees on said slopes for the protection and beautification of same. It being agreed that no trees will be planted in such locations as will interfere with the Telephone Company's wires now in place or which may hereafter be placed on the property hereinabove described.

It is understood that the undersigned quitclaims an easement in and only to those portions of the above described property in which the undersigned has some right, title or interest.

The above described 100-foot strip of land is delineated on County Surveyor's Map No. B-1261 on file in the office of the Surveyor of Los Angeles County.

It is further understood that in case the maintenance of said highway makes necessary any future changes in the grantor's plant, the State will pay the cost of the necessary reconstruction.

Accepted by State of California Aug. 21, 1939
Conted by G. Cowen Sont 2 1939 Copied by G. Cowan Sept. 8, 1939; compared by Stephens.

PLATTED ON INDEX MAP NO. 62%

62 BY H.B.R.

PLATTED ON CADASTRAL MAPNO.

BY

38262 BY J PLATTED ON ASSESSOR'S BOOK NO.

CHECKED BY Kimball 382

CROSS REFERENCED BY Rockhold 10-5-39

Recorded in Book 16875 Page 81 Official Records Aug. 28, 1939 Bank of America National Trust and Savings Assim., as Executor of the last Will and Testament of Michael Grantor: Sherlock, deceased (Court order recorded in Book 16888 Page 55, O. R. Ang. 23, 1939)

Grantee: Los Angeles City School District of Los Angeles County

Nature of Conveyance: Executor's Deed

Date of Conveyance: July 31, 1939

\$150.00 cash, and in further consideration of the Consideration: party of the second part assuming to pay the taxes for the fiscal year 1939-40 and all delimquent taxes and penalties hereinbefore referred to

Granted for: Description:

All right, title, interest and estate of said Michael Sherlock, deceased, at the time of his death, and also all right, title and interest that the said estate, by operation of law or otherwise, may have acquired other than, or in addition to, that of said decedent, at the time of his death, in and to the real property in the County of Los Angeles, State of Californa, described as follows:

Lot 10 in Block 4 of Mills Subdivision of the Sabichi Tract, as

per map recorded in Book 5, page 434, Miscellaneous Records of said County. EXCEPT that portion now within the lines of North Main (formerly Chavez) Street as widened.

SUBJECT TO: General and special taxes for the fiscal year 1. 1939-40, all delinquent taxes and penalties and all special levies, if any, included in and payable with the taxes.

Covenants, conditions, restrictions, reservations rights, rights of way and easements of record. Accepted by Board of Education August 21, 1939

Copied by G. Cowan Sept. 8, 1939; compared by Stephens.

PLATTED ON INDEX MAP NO. 2 45

BY H.B.R.

PLATTED ON CADASTRALMAP NO.

PLATTED ON ASSESSOR'S BOOK NO. 22

CHECKED BY J. Wilson CROSS REFERENCED BY Rockhold 10-5-39

Recorded in Book 16785 Page 288 Official Records Aug. 29, 1939 Grantor: Eugenia A. Palliser (also known as Mrs. F. W. Palliser)

Grantee: State of California

Nature of Conveyance: Highway Deed August 22, 1939 Date of Conveyance:

C.S.B-1515-1

\$10.00 Consideration:

Granted for:

Public Highway

A strip of land 10 feet wide, being the Easterly
10 feet of the Westerly 50 feet of the Northerly 89 1/3 Description: feet of Lot 16 in Section 28 of Subdivision No. 1 of the property of the Porter Land & Water Company, as shown on map thereof recorded in Book 31 at pages 3 to 6 inclusive, of Miscellaneous Records, in the

office of the County Recorder of said Los Angeles County It is understood that the undersigned Grantor grants only that portion of the above described 10-foot strip of land which is included within the land owned by said Grantor or in which said

Grantor is interested.

Said right of way above described contains 893.30 square feet. Accepted by State of California August 29, 1939 Copied by G. Cowan Sept. 8, 1939; compared by Stephens.

PLATTED ON INDEX MAP NO.

53 BY Hyde 2-8-40

PLATTED ON CADASTRAL MAP NO.

BY

PLATTED ON ASSESSOR'S BOOK NO. 689

drimball 1-4-40 BY

Wimball CROSS REFERENCED BY Rockhold 12-4-39 CHECKED BY

Recorded in Book 16836 Page 241 Official Records Aug. 29, 1939
Grantors: N. R. Vail, Mary Vail Wilkinson (formerly Mary E. Vail),
Mahlon Vail, Edward N. Vail and Margaret Vail Bell, as
Trustees under that certain Agreement of Trust dated December 31, 1912, recorded in Book 5436, Page 82 of Deeds, Los Angeles County Records, as from time to time thereafter amended.

Grantee: County of Los Angeles
Nature of Conveyance: Road Deed

COMPLETE AS TO SIGNATURES

Date of Conveyance: August 24, 1939

C.S.B-529

Consideration:

Granted for: WASHINGTON BOULEVARD Road District: 101

Search No. 17 - 1

Search No. 17 - 1
C. S. Map No.

Description: PARCEL 1 - That portion of the San Antonio Rancho, as shown on map recorded in Book 1, page 389, of Patents, records of the County of Los Angeles, within a strip of land 80 feet wide, lying 40 feet on each side of the following described center line:

Beginning at the intersection of the northwesterly line of El Carmel Tract, as shown on map recorded in Book 7, pages 134 and 135, of Mans. records of said county, with the northwesterly prolongation

of Maps, records of said county, with the northwesterly prolongation of the center line of Washington Boulevard (formerly Center Street) as shown on said last mentioned map; thence North 63°38'25" West along said prolongation 1509.83 feet to the beginning of a curve concave to the south, tangent to said prolongation, and having a radius of 1500 feet; thence westerly along said curve 1698.31 feet; thence South 51°29'20" West 2188.21 feet to the beginning of a curve concave to the northwest, tangent to said lastmentioned course, and having a radius of 1000 feet; thence southwesterly along said last mentioned curve 338.47 feet; thence South 70°52'55" West 130.29 feet to the center line of Anaheim-Telegraph Road as shown on map filed in as Exhibit "A" in Case No. 229954 of the Superior Court of the State of California, in and for the County of Los Angeles.

Excepting therefrom that portion thereof within said Anaheim-Telegraph Road, and that portion thereof within that certain parcel of land conveyed to the Simons Brick Company, by deed recorded in Book 2453, page 298, Official Records of said county.

PARCEL 2 - That portion of said rancho within the following described boundaries:

Beginning at the intersection of the northerly line of above described Parcel 1 with the northeasterly line of above mentioned Anaheim-Telegraph Road; thence northwesterly along said northeasterly line 17 feet; thence easterly in a direct line to a point in said northerly line which is easterly thereon 17 feet from said northeasterly line; thence westerly in a direct line to the point of beginning.

<u>PARCEL 3</u> - That portion of said rancho within the following described boundaries:

Beginning at the intersection of the southerly line of above described Parcel 1 with the northeasterly line of above mentioned Anaheim-Telegraph Road; thence southeasterly along said northeasterly line 17 feet; thence northerly in a direct line to a point in said southerly line which is easterly thereon 17 feet from said northeasterly line; thence westerly in a direct line to the point of beginning.

Above described Parcels 1, 2 and 3 are to be known as

WASHINGTON BOULEVARD.
Reserving unto the Grantors, their successors and assigns, the right to construct, maintain, operate, change the location of and/or remove, railway tracks, pipe lines for water, gas, and/or oil, pole lines for telephone, telegraph or electric power wires, and/or sewer pipe lines upon, across or over the land herein described, as shall be required by them or their successors in title for industrial and/or othe development or use of land adjacent to or in the immediate vicinity of the above described land, and in such locations upon the above described land as shall be required for such purposes.

TO HAVE AND TO HOLD unto the Grantee for so long as said land shall be used or maintained as a public road or highway, and upon the express condition subsequent that when the same shall cease to be used or maintained as a public road or highway such title to said land as is hereby conveyed shall revert to and revest in the Grantors, their successors or assigns, the same as if this instrument had not been executed.

Description approved 8-28-39 by F. S. Dodds, Deputy

Form approved by W. B. McKesson, Deputy
Accepted by Bd. of Sup. 8-29-39; Min. Vol. 253, Page Copied by G. Cowan Sept. 8, 1939; compared by Stephens.

PLATTED ON INDEX MAP NO. 36 BY Woodley 10-24-39

PLATTED ON CADASTRAL MAP NO. 11/8245 BY Drown 3-6-40

PLATTED ON ASSESSOR'S BOOK NO. 442 BY Hubbard 2-9-40

CHECKED BY Kuiball CROSS REFERENCED BY Rockhold 10-30-39

Recorded in Book 16893 Page 44 Official Records Aug. 30, 1939

Palmdale Irrigation District Irene E. Costello

Grantee:

Nature of Conveyance: Grant Deed Date of Conveyance: August 23, 1939

\$10.00 Consideration:

ranted for:

Description: All its right, title and interest in and to that certain parcel of land in the County of Los Angeles, State of California, described as follows, to wit: Commencing at the Northwest corner of Lot 30, Tract No. 7682, as per map recorded in map book 120, pages 74 and 75 of Los Angeles County, thence Easterly along the North line of said lot 146 feet, thence Southerly parallel with the West line of said lot 298 feet, thence Westerly parallel with the said North line 146 feet to the West line of said lot, thence Northerly along said West line 298 feet to the point of beginning.

Copied by G. Cowan Sept. 11, 1939; compared by Stephens.

PLATTED ON INDEX MAP NO. 650k

PLATTED ON CADASTRAL MAP NO.

BY

PLATTED ON ASSESSOR'S BOOK NO. 124

BY SCK. 12.28.39

CHECKED BY Minball

CROSS REFERENCED BY Rockhold 10-5-39

Entered on Certificate KG-91415 June 27, 1939

Document No. 10694-H

Grantor: Hazel F. Kinder
Grantee: County of Los Angeles
Nature of Conveyance: Road Deed

C.S.8947

Date of Conveyance: May 19, 1939 Consideration:

EARLE STREET Granted for:

Road District: 103 Search No. 1 - 10

COMPLETE AS TO SIGNATURES

C. S. Map No.

The easterly 25 feet of that portion of Lot 25, Tract No. 3599, as shown on map recorded in Book 41, Description:

page 45, of Maps, records of the County of Los Angeles, which lies southerly of the northerly 25 feet of said lot.

To be known as EARLE STREET.

Description approved 6-9-39 by F. W. Haskell, Deputy Form approved by W. B. McKesson, Deputy
Accepted by Bd. of Sup. 6-20-39; Min. Vol. 251, Page Copied by G. Cowan Sept. 11, 1939; compared by Stephens.

PLATTED ON INDEX MAP NO.

44 BY Woodley 11-14-39

PLATTED ON CADASTRAL MAP NO. 14/826/ BY Drown 10-25-39

BY La Rouche 4-17-40 99 PLATTED ON ASSESSOR'S BOOK NO.

CHECKED BY Kimball

CROSS REFERENCED BY Rockhold 11-1-39

Recorded in Book 16903 Page 1 Official Records Aug. 31, 1939

Emma W. Reynolds Grantor:

Grantee: State of California
Nature of Conveyance: Grant Deed
Date of Conveyance: August 31, 1939

\$10.00 Consideration:

Granted for:

That portion of Lot 11 in Block 6 of G. W. Morgans Sycamore Grove Tract, per map recorded in Book 11 at pages 57 and 58 of Miscellaneous Records of said Bescription:

Los Angeles County, described as follows:
Beginning at the northeasterly corner of said Lot 11; thence
Westerly along the Northerly line of said Lot, 110.19 feet to the
Northwesterly corner of said Lot; thence Southerly along the
Westerly line of said Lot, 40 feet to the Northwesterly corner of
the land conveyed to Josephine A. Nordhoff by deed recorded in
Book 1688, page 365, of Official Records of said County; thence
Easterly along the Northerly line of said land so conveyed, along
the prolongation of said Northerly line, parallel with the Southerly
line of said Lot, to the Easterly line of said Lot, being also the
Westerly line of Carlota Boulevard; thence along the Easterly line
of said Lot to the point of beginning. of said Lot to the point of beginning. Accepted by State of California August 31, 1939 Copied by G. Cowan Sept. 12, 1939; compared by Stephens.

PLATTED ON INDEX MAP NO.

8 BY Hugh (Qurraw 11-27-39.

C.S.B-1514-5

PLATTED ON CADASTRAL MAP NO.

BY

PLATTED ON ASSESSOR'S BOOK NO.

2 BY Hubbard 1-2-40

CHECKED BY

Muhalleross referenced by Rockhold 10-6-39

Entered on Certificate LS-102761 July 26, 1939

Document No. 12155-H

Grantor: Cedric M. Durst and Leona Campbell Durst

Grantee: Los Angeles City School District of Los Angeles County Nature of Conveyance: Grant Deed Date of Conveyance: June 16, 1939

\$10.00 Consideration:

Granted for:

That portion of Block 10 of Barrett Villa Tract, as Description: per map recorded in Book 70, Page 32 et seq., Miscellaneous Records of said County, described as

follows:

Beginning at the most Northerly corner of said Block 10; thence along the Northeasterly line of said Block 10, South 35°30' East 82 feet; thence parallel with the Northwesterly line of said Block 10 South 54°30' West 140 feet to a point in the Northeasterly line of that certain parcel of land described in Certificate of Title No. EL-46177 on file in the office of the Registrar of Title of said County; thence along the said last mentioned line North 35°30' West 82 feet to the Northwesterly line of said Block 10; thence along the Northwesterly line of said Block 10; thence along the Northwesterly line of said Block 10 North 54°30' East 140 feet to the point of beginning. to the point of beginning.

SUBJECT TO general and special county and city taxes for 1939-40,

a lien not yet payable, SUBJECT ALSO TO covenants, conditions, restrictions, and easements of record.

THIS INSTRUMENT IS EXECUTED IN DUPLICATE AND AFFECTS THE TITLE TO REGISTERED LAND.

THE REGISTERED OWNER THEREOF IS CEDRIC M. DURST AND LEONA CAMPBELL DURST.

THE CERTIFICATE OF LAST REGISTRATION IS FQ-55230.

Accepted by Bd. of Education July 17, 1939

Copied by G. Cowan Sept. 12, 1939; compared by Stephens.

PLATTED ON INDEX MAP NO. 2104 BY H.B.R. PLATTED ON CADASTRAL MAP NO. BY BY La Plan PLATTED ON ASSESSOR'S BOOK NO. _629 CROSS REFERENCED BY Rockhold 10-5-39 CHECKED BY Entered on Certificate JW-88361 July 11, 1939 Document No. 11210-H William D. Walker and Maude V. Walker, and Frank A. Thomas Grantor: and Nelle L. Thomas Grantee: State of California
Nature of Conveyance: Highway Deed
Date of Conveyance: June 6, 1939
Consideration: \$1.00 C.S.B. 1676 Public Highway
A strip of land 10 feet wide, being the Easterly 10 feet of Lots 1, 2 and 3 of Tract No. 223, as per map recorded in Book 13, page 193, of Maps, records of Granted for: Description: Los Angeles County.
Accepted by State of California June 29, 1939 Copied by G. Cowan Sept. 12, 1939; compared by Stephens.

Quean 10-19-39. PLATTED ON INDEX MAP NO. 25 BY PLATTED ON CADASTRAL MAP NO. BY

PLATTED ON ASSESSOR'S BOOK NO. 188 BY Ch CHECKED BY Yumball CROSS REFERENCED BY Rockhold 10-6-39

Entered on Certificate IN-77757 August 11, 1939 Document No. 13337-H Grantor:

Security-First National Bank of Los Angeles, Suburban Land Company, a corporation, Ernest Milardovic

Grantee: County of Les Angeles
Nature of Conveyance: Road Deed Date of Conveyance: June 8, 1939 Consideration:

Granted for: GAGE AVENUE

Road District: 114 Search No. 7 - 17.1

C. S. Map No.

That portion of Lot 1, Block 2, Tract 10765, as shown on map recorded in Book 184, pages 49 and 50, of Maps, records of the County of Los Angeles, which Description: lies northerly of the following described ine:

Beginning at a point in the westerly line of said lot which is southerly thereon 38.35 feet from the northwesterly line of said lot; thence easterly in a direct line to a point in the easterly line of said lot which is southerly thereon 53.88 feet from the northeasterly corner of said lot.

To be known as GAGE AVENUE.

Description approved 7-20-39 by F. W. Haskell, Deputy
Form approved by W. B. McKesson, Deputy
Accepted by Bd. of Sup. 8-1-39; Min.Vol. 252, Page Copied by G. Cowan Sept. 13, 1939; compared by Stephens.

36 BY Woodley 10-24-39 PLATTED ON INDEX MAP NO.

PLATTED ON CADASTRAL MAP NO. 1028237 BY Drown 11-30-39

PLATTED ON ASSESSOR'S BOOK NO. 3/4 BY Moore 2-5.40

Thinksel. CHECKED BY CROSS REFERENCED BY Rockhold 11-8-39

C.S.B-1293

Entered on Certificate HY-73237 August 11, 1939

Document No. 13336-H

Southern California Telephone Company, a corporation County of Los Angeles
Conveyance: Road Deed Grantor:

Grantee:

Nature of Conveyance:

Date of Conveyance: May 9, 1939

Consideration:

Granted for: BUTLER AVENUE Road District: 410

Search No. 1 - 1A

C. S. Map No. Description:

That portion of the 10 foot right of way for underground cable and pole line in the west half of Lot 4, Range 7, Temple & Gibson Tract, as shown on map recorded in Book 2, pages 540 and 541, Miscellaneous Records of the County of Los Angeles, described in Document 4042-D entered as a memorial on Certificate of Title HY-73237 on file in the office of the Registrar of Titles of said county, within a strip of land 50 feet wide, lying 25 feet on each side of a line parallel with and 555.04 feet westerly, measured along the northerly line of said Lot 4, from the westerly line of Tract No. 6743, as shown on map recorded in Book 74, page 1, of Maps, records of said county.

To be known as BUTLER AVENUE.

Description approved 7-18-39 by F. W. Haskell, Deputy
form approved by W. B. McKesson, Deputy
Accepted by Bd. of Sup. 8-1-39; Min. Vol. 252, Page -

Copied by G. Cowan Sept. 13, 1939; compared by Stephens.

PLATTED ON INDEX MAP NO.

32 BY Hugh Queran 10-31-39

R.S. 37-47

PLATTED ON CADASTRAL MAP NO.

7340KBÝ La Rouche 2-2-40 PLATTED ON ASSESSOR'S BOOK NO.

CHECKED BY Vinivall CROSS REFERENCED BY Rockhold 12-21-39

Entered on Certificate KT-95214 July 27, 1939 Document No. 12248-H

Frederick A. Cogswell and Vera R. Cogswell Grantor:

Grantee: County of Los Angeles Nature of Conveyance: Road Deed

Date of Conveyance: February 1, 1939

Consideration:

Granted for: MAGNOLIA STREET

RoadDistrict: 106

Search No. 2 - 11

C. S. Map No.

That portion of Lot 6, Tract No. 3262, as shown on map Description: recorded in Book 35, page 90, of Maps, records of the County of Los Angeles, within the following described

boundaries:

Beginning at a point which is North 89°54' West 160 feet from a point in the easterly line of said lot distant South thereon 605.48 feet from the northeasterly corner of said lot; thence from said point of beginning North 89°54' West 74.04 feet; thence southerly parallel with said easterly line 30 feet; thence South 89°54' East to a line parallel with said easterly line and passing through the point of beginning; thence northerly in a direct line to said point of beginning.

To be known as MAGNOLIA STREET.

Description approved 3-13-39 by F. S. Dodds, Deputy Form approved by W. B. McKesson, Deputy Accepted by Bd. of Sup. 3-21-39; Min.Vol.249, Page -Copied by G. Cowan Sept. 13, 1939; compared by Stephens.

PLATTED ON INDEX MAP NO.

46 BY Trugh Ourran 9-18-39.

PLATTED ON CADASTRAL MAP NO.

BY

BY La Pauche 2-16-40 PLATTED ON ASSESSOR'S BOOK NO. 344 CHECKED BY Kunfall CROSS REFERENCED BY Rockhold 11-21-39

Entered on Certifiate HC-66685 and JX-88690 July 31, 1939 Document No. 12441-H

Otha Lucinda Wragg and Elsie Harriet Lake Hesse (formerly Elsie Harriet Lake)

COMPLETE AS TO SIGNATURES

Grantee: County of Los Angeles
Nature of Conveyance: Road Deed
Date of Conveyance: May 5, 1939

Consideration:

Granted for: LITTLE TUJUNGA ROAD

C.S.B-1524

Road District: 502 Search No. 6 - 1

C. S. Map No. 8948-2,3

Description: That portion of the northwest quarter of the northwest quarter of the northwest quarter of Section 17, Township 3 North, Range 14 West, S.B.M., within a strip of land 60 feet wide, lying 30 feet on each side of the following described center line:

Beginning at the northwesterly terminus of the course of South 37°47'50" East 124.39 feet in the center line of Little Tujunga Road as described in deed filed as Document No. 211083, and entered as a memorial on Certificate of Title BC-20023 on file in the office of the Registrar of Titles of the County of Los Angeles; thence South 37°47'50" East along said course 124.39 feet to the beginning of a curve concave to the north, tangent to said course, and having of a curve concave to the north, tangent to said course, and having a radius of 200 feet; thence easterly along said curve 217.54 feet; thence North 79°53'00" East 210.33 feet to the beginning of a curve concave to the south, tangent to said last mentioned course, and having a radius of 425 feet; thence easterly along said last mentioned curve 374.10 feet; thence South 49°41'c00" East 38.70 feet to the beginning of a curve concave to the northeast, tangent to said last mentioned course and having a radius of 1000 feet; thence southeasterly along said last mentioned curve 265.68 feet; thence South 64°54'20" East 127.38 feet.

To be known as LITTLE TUJUNGA ROAD.

Description approved 6-7-39 by F. W. Haskell, Deputy

Form approved by W. B. McKesson, Deputy

Accepted by Bd. of Sup. 6-13-39; Min. Vol. 251, Page
Copied by G. Cowan Sept. 13, 1939; compared by Stephens.

PLATTED ON INDEX MAP NO.

16 BY 1.H. Brown 10-27-39

PLATTED ON CADASTRAL MAP NO. _

PLATTED ON ASSESSOR'S BOOK NO. /75

BY Moore 3-9-40

Simball CROSS REFERENCED BY Rockhold 11-29-39 CHECKED BY

Entered on Certificate KX-96357 July 27, 1939 Document No. 12247-H

Grantor: Floyd Wilson Morrow and Vida Cenona Morrow

Grantee: County of Los Angeles
Nature of Conveyance: Road Deed
Date of Conveyance: February 1, 1939

Consideration:

MAGNOLIA STREET Granted for:

Road District:

Search No. 2 - 12 C. S. Map No.

Description: That portion of Lot 6, Tract No. 3262, as shown on map recorded in Book 35, page 90, of Maps, records of the County of Los Angeles, within the following described boundaries: Beginning at a point which is North 89°54' West 80 feet from a point in the easterly line of said lot distant South thereon 605.48 feet from the northeasterly corner of said lot; thence from said point of beginning North 89°54' West 80 feet; thence southerly parallel with said easterly line 30 feet; thence South 89°54' East to a line parallel with said easterly line and passing through the point of beginning; thence northerly in a direct line to said point of beginning.

To be known as MAGNOLIA STREET.

Description approved 3-13-39 by F. S. Dodds. Deputy

Description approved 3-13-39 by F. S. Dodds, Deputy Form approved by W. B. McKesson, Deputy Accepted by Bd. of Sup. 3-21-39; Min.Vol. 249, Page - Copied by G. Cowan Sept. 13, 1939; compared by Stephens.

PLATTED ON INDEX MAP NO.

46 BY Rugh Queran 9-18-39

PLATTED ON CADASTRAL MAP NO.

344 BY La Rouche 2-16-40 PLATTED ON ASSESSOR'S BOOK NO. Krin ball CROSS REFERENCED BY Rockhold 11-21-39 CHECKED BY

Entered on Certificate KU-95643 July 27, 1939

Document No. 12246-H

Grantor: Thomas Harrison McPhaul and Elsie Dolores McPhaul Grantee: County of Los Angeles

Grantee: County of Los Angeles
Nature of Conveyance: Road Deed COMPLETE AS TO SIGNATURES

Date of Conveyance: February 1, 1939

Consideration: Granted for: Granted for: MAGNOLIA STREET
Road District: 106
Search No. 2

Search No. 2 - 10

C. S. Map No. That portion of Lot 6, Tract No. 3262, as shown on map recorded in Book 35, page 90, of Maps, records of the County of Los Angeles, within the following Description: described boundaries:

Beginning at a point which is North 89°54' West 234.04 feet from a point in the easterly line of said lot distant South thereon 605.43 feet from the northeasterly corner of said lot; thence from said point of beginning North 89°54' West 90 feet; thence southerly parallel with said easterly line 30 feet; thence South 89°54' East to a line parallel with said easterly line and passing through the point of beginning; thence northerly in a direct line to said point of beginning.

To be known as MAGNOLIA STREET. Description approved 3-13-39 by F. S. Dodds, Deputy Form approved by W. B. McKesson, Deputy Accepted by Bd. of Sup. 3-21-39; Min. Vol. 249, Page -Copied by G. Cowan Sept. 13, 1939; compared by Stephens.

PLATTED ONINDEX MAP NO.

46 BY Hugh Coursan 9-18-39.

PLATTED ON CADASTRAL MAP NO.

PLATTED ON ASSESSOR'S BOOK NO. 344 BY Rolling 2-16-40 CHECKED BY Kingboll CROSS REFERENCED BY Rockhold 11-21-39

E-32

Entered on Certificate JR-86986 August 24, 1939 Document No. 14052-H Grantor: Lester Clarence Lewis, Harley W. Lewis, <u>lessee</u>
Grantee: <u>County of Los Angeles</u>
Nature of Conveyance: Road Deed
Date of Conveyance: October 29, 1936 Consideration: Granted for: MEEKER AVENUE Road District: 106 Search No. 1 - 5 C. S. Map No. H. D. M. Book No. 41 The westerly 30 feet of that certain parcel of land in Lot 3 of Tract No. 3262, as shown on map recorded Description: in Book 35, page 90, of Maps, records of the County of Los Angeles, described in Certificate of Title JR-86986 on file in the office of the Registrar of Titles of said county. To be known as MEEKER AVENUE.

Description aproved 11-25-36 by F. W. Haskell, Deputy Form approved by W. B. McKesson, Deputy
Accepted by Bd. of Sup. 12-8-36; Min. Vol. 227, Page Copied by G. Cowan Sept. 13, 1939; compared by Stephens. 46 BY Rugh Louran 9-18-39. PLATTED ON INDEX MAP NO. PLATTED ON CADASTRAL MAP NO. PLATTED ON ASSESSOR'S BOOK NO. 344 OK BY Concle 2-16-40 miball CROSS REFERENCED BY Rockhold 11-21-39 CHECKED BY Recorded in Book 16809 Page 392 Official Records, Sept. 2, 1939 Grantors: Howard S. Lemon and Helen G. Lemon Grantee: State of California. Nature of Conveyance: Highway Deed C.S.B-1515-3 Date of Conveyance: August 9, 1939 Consideration: \$1.00 Granted for: Highway Purposes

Description: A strip of land 25 feet wide being the westerly 25 feet of the north 30 feet of the south 330 feet of Lot 275 of Tract No. 1000, as shown on map thereof recorded in Book 19 at Pages 1 to 34 inclusive, of Maps, in the office of the County Recorder of said Los Angeles County. It is understood that the State of California may, at its option, divide the said public highway by the construction of a central dividing strip and the undersigned hereby consent to same. Accepted by State of Calif August 28, 1939 Copied by Poggione Sept. 14, 1939; compared by Stephens. 55 BY V.H. Brown 11-29-39 PLATTED ON INDEX MAP NO.

PLATTED ON CADASTRAL MAP NO.

BY

PLATTED ON ASSESSOR'S BOOK NO.

BY

CHECKED BY

CROSS REFERENCED BY Rockhold 12-1-39

Recorded in Book 16837 Page 280 Official Records Sept. 2, 1939

Grantor: Helena Johnson

Grantee: State of California
Nature of Conveyance: Highway Deed Date of Conveyance: August 9, 1939

C.S.B-1515-3

Consideration: \$1.00
Granted for: Highway Purposes
Description: A strip of land 25 feet wide, being the westerly 25
feet of the north 100 feet of the south 300 feet of Lot 275 of Tract No. 1000, as shown on map recorded in Book 19 at Pages 1 to 34 inclusivey of Maps, in the Office of the County Recorder of said Los Angeles County. It is understood that the State of California may, at its option, divide said publicaby the construction of a central dividing strip and the undersigned consents hereby to same.

Accepted by State of California August 27, 1939. Copied by Poggione Sept. 14, 1939; compared by Stephens.

PLATTED ON INDEX MAP NO.

55 BY V.H. Brown 11-29-39

PLATTED ON CADASTRAL MAP NO.

PLATTED ON ASSESSOR'S BOOK NO. 905

BY Kimball 1-9- 40

Kruball, CHECKED BY CROSS REFERENCED BY Rockhold 12-1-39

Recorded in Book 16880 Page 127 Official Records, Sept. 2, 1939. GRantors: J. Irwin Yates and Violet C. Yates.

Grantee: State of California.
Nature of Conveyance: Highway Deed

C.S.B-1515-3

Date of Conveyance: August 11, 1939.

Consideration: \$1.00

Granted for: Highway Purposes

Description: A strip of land 25 feet wide, being the westerly 25 feet of the south 100 feet of the north 429.98 feet of Lot 339 of Tract No. 1000, as shown on map thereof recorded in Book 19 Pages 1 to 34 inclusive of Maps, in the office of the County Recorder of said County.

It is understood that the State of California may, at its option divide said public highway by the construction of a

its option, divide said public highway by the construction of a central dividing strip and the undersigned hereby consents to same. Accepted by State of California August 27, 1939. Copied by Poggione Sept. 14, 1939; compared by Stephens.

PLATTED ON INDEX MAP NO.

55 BY V. H. Brown 11-29-39

PLATTED ON CADASTRAL MAP NO.

PLATTED ON ASSESSOR'S BOOK NO. 67/

BY MOORE 2-1-40

Kuiball CROSS REFERENCED BY Rockhold 12-1-39 CHECKED BY

Recorded in Book 16847 Page 224 Official Records, Sept.2, 1939.

Grantors: Selwin Miller and Ada Miller Grantee: State of California. Nature of Conveyance: Highway Deed

C.S.B-1515-2

Date of Conveyance: August 10, 1939

Consideration: \$1.00

Granted for: Highway Purposes
Description: A strip of land 20 feet wide being the westerly 20
feet of the south 2 of Lot 214 of Tract No. 2800, Sheet No. 1, as shown on map thereof recorded in Book 28 at Page 53 of Maps, in the office of the County Recorder of said Los Angeles County.

It is understood that the State of California may, at its option, divide said public highway by the construction of a central dividing strip and the undersigned hereby consents to same. Accepted by State of California August 27, 1939. Copied by Poggione Sept.14, 1939; compared by Stephens.

53 BY Hyde 2-8-40 PLATTED ON INDEX MAP NO. _

PLATTED ON CADASTRAL MAP NO.

Kunball 1-4-40 PLATTED ON ASSESSOR'S BOOK NO. 689 BY

Muiball CROSS REERENCED BY Rockhold 12-4-39 CHECKED BY

Re-recorded in Book 16921 Page 167 Official Records Sept. 27, 1939 Recorded in Book 16909 Page 7 Official Records Sept 2, 1939.

Grantors: E.J.Gibling and Sophie S. Gibling.

Grantee: State of California

Nature of Conveyance: Grant Deed (in fee simple)

C.F. 2100

Date of Conveyance: August 22, 1939.

Consideration: \$10000

Granted for:

Description: Lot 12 in Block 120 in Tract No. 5609, per map recorded in Book 76 Pages 68 to 71, inclusive, of Maps, records of Los Angeles County.

Accepted by State of California August 28, 1939.

Copied by Poggione Sept.14, 1939; compared by Stephens.

PLATTED ON INDEX MAP NO.

2/BY V.H. Brown 9-26-39

PLATTED ON CADASTRAL MAP NO.

BY

PLATTED ON ASSESSOR'S BOOK NO. 544 BY Kollende 1-10-40

Minifold CROSS REFERENCED BY Rockhold 10-4-39 CHECKED BY

Recorded in Book 16874 Page 157 Official Records Sept. 2, 1939. Grantors: F. Meredith and Elsie May Meredith

Græntee: State of California
Nature of Conveyance: Grant Deed (in fee simple)
Date of Conveyance: August 24, 1939

C.F. 2100

Consideration: \$10.00

Granted for:

Description: Lot 12 in Block 123 of Tract No. 5609, per map recorded in Book 76 Pages 68 to 71 inclusive, of Maps, records of Los Angeles County.

Accepted by State of California August 28, 1939

Copied by Poggione Sept. 14, 1939; compared by Stephens.

PLATTED ON INDEX MAP NO.

2/BY V.H. Brown 9-76-39

PLATTED ON CADASTRAL MAP NO.

BY

544 BY Rollow 1-10-20 PLATTED ON ASSESSOR'S BOOK NO.

CHECKED BY CROSS REERENCED BY Rockhold 10-4-39

Recorded in Book 16913 Page 18 Official Records Sept. 2, 1939. Grantors: L.C.Griley and Helen M.Griley

Grantee: State of California

Nature of Conveyance: Grant Deed (in fee simple) Date of Conveyance: August 17, 1939. C.F. 2100

Consideration: \$10.00

Granted for:

Description: Lot 14 in Block 133 of Tract No. 5609, as per map recorded in Book 76 Pages 68 to 71 inclusive of Maps,

records of Los Angeles County.
Accepted by State of California August 27, 1939.
Copied by Poggione Sept. 14, 1939; compared by Stephens.

PLATTED ON INDEX MAP NO.

21 BY 1. H. Brown 9-26-39

PLATTED ON CADASTRAL MAP NO.

RY

PLATTED ON ASSESSOR'S BOOK NO. 544 BY Karaly 1-10-40

Junifoll CROSS REFERENCED BY Rockhold 10-4-39 CHECKED BY

Recorded in Book 16820 Page 337 Official Records, Sept. 2, 1939. Grantors: August Bluske and Kathryn C. Bluske

C.F. 2100

Grantee: State of California
Nature of Conveyance: Grant Deed (in fee simple)
Date of Conveyance: August 23, 1939

Consideration: \$10.00

Granted for:

Description: Lot 8 in Block 135 of Tract No. 5609 per map recorded in Book 76, Pages 68 to 71 inclusive, of Maps, records of Los Angeles County.

Accepted by State of California August 28, 1939. Copied by Poggione Sept 14, 1939; compared by Stephens.

PLATTED ON INDEX MAP NO.

21 BY V. H. Brown 9-26-31

PLATTED ON CADASTRAL MAP NO.

PLATTED ON ASSESSOR'S BOOK NO. 544 BY K.

CHECKED BY Windle CROSS REFERENCED BY Rockhold 10-4-39

Recorded in Book 16857 Page 209 Official Records, Sept. 2, 1939. Grantor: Security-First National Bank of L.A.

Grantee: State of California

Nature of Conveyance: Corporation Grant Deed (in fee simple)

Date of Conveyance: August 7, 1939.

Consideration: \$10.00

C.5.B-860

Granted for:

Description: Lots 107, 108, 109, 110, 111, 112, of Tract No. 7813 per maps recorded in Book 99 Pages 95 to 98 inclusive, of Maps, in the office of the County Recorder of Los Angeles County.

SUBJECT TO an easement to the State of California, recorded in Book 12409 Page 300, Official Records of said L.A. Co. Accepted by State of California August 28, 1939. Copied by Poggione Sept. 14, 1939; compared by Stephens.

PLATTED ON INDEX MAP NO.

36 BY Woodley 10-24-39

PLATTED ON CADASTRAL MAP NO. 1822 230 BY

PLATTED ON ASSESSOR'S BOOK NO. . 46/

CHECKED BY Kimbal Rockhold 10-25-39 CROSS REFERENCED BY

Recorded in Book 16821 Page 364 Official Records, Sept.2, 1939.

Grantors: C.Cereghino and Marie Louise Cereghino

Grantee: <u>United States of America</u>
Nature of Conveyance: Quitclaim Deed
Date of Conveyance: June 16, 1939

Consideration: \$10.00

Granted for:

Description: Lots 3,4,5 and 18 in Block 17 of Tract No. 1775, as per map recorded in Book 21 Pages 190 and 191, of Maps, in the office of the County Recorder of Said County.

ALSO that portion of Lot 6 in Block 17 of said Tract
No. 1775, bounded and described as follows:
Beginning at the most easterly corner of Lot 3, Block
17 of said Tract No. 1775; thence southeasterly along the prolonged northeasterly line of said Lot 3 to its intersection with the
northeasterly prolongation of the southeasterly line of Lot 18 in
said Block 17; thence southwesterly along said last mentioned
prolongation to the southwesterly line of said Lot 6; thence northwesterly and northeasterly along the boundary lines of said Lot 6
to the point of beginning.

to the point of beginning.

This deed is given for the purpose of eliminating from record any interest said grantor may have in said premises by

reason of reversions, reservations heretofore created and affecting said property.

Copied by Poggione Sept. 14, 1939; Compared by Stephens.

PLATTED ON INDEX MAP NO. 23 4

BY H.B.R.

PLATTED ON CADASTRAL MAP NO.

BY

PLATTED ON ASSESSORS BOOK NO.

369 BY Hubbard 3-5-40

CHECKED BY Kimball CROSS REFERENCED BY Rockhold 10-5-39

Recorded in Book 16807 Page 394 Official Records, Sep. 2, 1939
Grantor: Gustave Carl Lammers, Executor of the Estate of Lillian
P. Lammers, also known as Lillian Lammers, Deceased.
Grantee: United States of America

Grantee: United States of America
Nature of Conveyance: Executor's Deed (Grant) (Court Order No.
Date of Conveyance: Mar. 10, 1939
Consideration: \$3,750.00

181-096 recorded
in 0.R. 16838-271)

Granted for: Description:

Lot 3, also that portion of Lot 6 in Block 17 of Tract No. 1775 as per map recorded in Book 21 Pages 190, 191 of Maps in the office of the County Recorder of Los Angeles County, bounded and described as follows:

Beginning at the most easterly corner of Lot 3, Block 17, of Tract 1775, thence southeasterly along the prolonged mortheasterly line of said Lot 3 to its intersection with the northeasterly prolongation of the southeasterly line of Lot 18 in said Block 17 of said Tract 1775; thence southwesterly along said last prolongation to the southwesterly line of said Lot 6; thence northwesterly and northeasterly along the boundary lines of said Lot 6 to the point of beginning. Copied by Poggione Sept. 14, 1939; compared by Stephens

PLATTED ON INDEX MAP NO. 23 %

BY H.B.R.

PLATTED ON CADASTRAL MAP NO.

BY

PLATTED ON ASSESSOR'S BOOK NO. 369 BY Hubbard 3-5-40

CHECKED BY John CROSS REFERENCED BY Rockhold 10-5-39

Recorded in Book 16809 Page 393 Official Records Sept. 2, 1939. Grantors: R.W. Moyer and Bonnie Moyer

Grantee: <u>United States of America</u>
Nature of Conveyance: Warranty Deed (Grant Deed)

Date of Conveyance: February 3, 1939 Consideration: \$3,250.00

Granted for:

Description: Lot 4 in Block 17 of Tract 1775, as per map recorded in Book 21 Pages 190, 191 of Maps, in the office of the County Recorder of said County.

Copied by Poggione Sept. 14, 1939; compared by Stephens.

PLATTED ON INDEX MAP NO. 23 %

BY H.B.R.

PLATTED ON CADASTRAL MAP NO.

BY

PLATTED ON ASSESSOR'S BOOK NO. ____369 BY Hubbard 3-5-40

Kimball CHECKED BY CROSS REFERENCED BY Pochhold 10-5-39

Recorded in Book 16809 Page 394 Official Records Sept. 2, 1939. Grantors: Fred V. Kuehn and Elsie M. Kuehn

Grantee: United States of America.
Nature of Conveyance: Warranty Deed (Grant Deed)

Consideration: \$4000.00

Date of Conveyance: February 3, 1939

Granted for:

Description: Lot 5 Block 17 of Tract No. 1775, as per map recorded in Book 21 Pages 190, 191 of Maps, in the office of the County Recorder of said County.

Copied by Poggione Sept. 14, 1939; compared by Houston & Stephens, Inc.

PLATTED ON INDEX MAP NO. 23%

BY H.B.R.

PLATTED ON CADASTRAL MAP NO.

BY

PLATED ON ASSESSOR'S BOOK NO. 369 BY Hubbard 3-5-40

Kun bell, CHECKED BY CROSS REFERENCED BY Rockhold 10.5-39

Recorded in Book 16870 Page 139 Official Records, Sept. 2, 1939.

Grantor: Vincenzo Lombardi

Grantee: <u>United States of America</u>
Nature of Conveyance: Warranty Deed (Grant Deed)
Date of Conveyance: February 3, 1939

Consideration: \$2,500.00

Granted for:

Description: Lot 18 in Block 17 of Tract 1775 as per map recorded in Book 21, Pages 190, 191 of Maps, in the Office of

the Recorder of said County. Copied by Poggione Sept. 14, 1939; compared by Stephens

PLATTED ON INDEX MAP NO. 2304

BY H.B.R.

PLATTED ON CADASTRAL MAP NO.

BY

- 369 BY Hubbard 3-5-40 PLATTED ON ASSESSOR'S BOOK NO.

CHECKED BY CROSS REFERENCED BY Rockhold 10-5-39 Recorded in Book 16890 Page 22, Official Records, Sep. 2, 1939 Grantor: Southern Counties Gas Company of California

Grantee: <u>United States of America</u>
Nature of Conveyance: Quitclaim Deed Date of Conveyance: Aug. 30, 1939 Consideration: \$10.00

Granted for:

Lots 3, 4, 5 and 18 in Block 17 of Tract No. 1775 in the City of Culver City, County of Los Angeles, State of California, as per map recorded in Book 21 Pages 190, 191 of Maps, in the Office of the Description:

County Recorder of said County.

ALSO, that portion of Lot 6 in Block 17 of said Tract No.

1775, bounded and described as follows:

Beginning at the most easterly corner of Lot 3, Block 17 of said Tract No. 1775; thence southeasterly along the prolonged northeasterly line of said Lot 3 to its intersection with the northeasterly prolongation of the southeasterly line of Lot 18 in said Block 17; thence southwesterly along said last mentioned prolongation to the southwesterly line of said Lot 6; thence northwesterly and northeasterly along the boundary lines of said Lot 6 to the point of beginning. Copied by Houston Sept. 14, 1939; Compared by Stephens.

PLATTED ON INDEX MAP NO. 23 0k

PLATTED ON CADASTRAL MAP NO. _

BY

PLATTED ON ASSESSORS BOOK NO.

369 BY Hubbard 3-5-40

CHECKED BY Kun boll

CROSS REFERENCED BY Rockhold 10-4-39

Recorded in Book 16823 Page 371 Official Records, Sep. 5, 1939 Grantor: Thomas J. Dolan

COMPLETE AS TO SIGNATURES

Grantee: County of Los Angeles
Nature of Conveyance: Road Deed Date of Conveyance: Mar. 21, 1939

Consideration:

Granted for: 100th Street East Road District No. 508

Search No. 5 - 2

The easterly 30 feet of the southeast quarter of Section 32, Township 7 North, Range 10 West, S.B.M. To be known as 100TH STREET EAST. Description:

Description approved Aug. 8, 1939; F. S. Dodds, Dep. Co. Sur. Form approved by W. B. McKesson, Dep. Co. Counsel.

Accepted by Board of Supervisors, Aug. 22, 1939; Min. Vol. 253-_
Copied by Houston Sept. 14, 1939; Compared by Stephens.

PLATTED ON INDEX MAP NO.

69 BY Woodley 1-15-40 66 Woodley 1-10-40

PLATTED ON CADASTRAL MAP NO.

BY

BY J. Wilson 4-15-40 PLATTED ON ASSESSORS BOOK NO. 121

CROSS REFERENCED BY Rockhold 11-16-39 CHECKED BY Nun

Recorded in Book 16852 Page 214 Official Records, Sep. 5, 1939 Grantor: The Atchison, Topeka and Santa Fe Railway Company
Grantee: County of Los Angeles
Nature of Conveyance: Easement
COMPLETE AS TO SIGNATE

COMPLETE AS TO SIGNATURES Date of Conveyance: May 31, 1939

Consideration: \$1.00

C.S.B-604

Granted for: Storm Drain (No. 333)

Description: A parcel of land situate in the County of Los
Angeles, State of California, being a portion
of the right of way of said Railway Company as

described in deed dated Nov. 14, 1888, recorded in Book 521, Page 256 of Deeds, records of said county, des-

cribed as follows:

Beginning at the intersection of the northerly line of Slauson Avenue as shown on map of S. McCray's Orange Place, recorded in Book 5, Page 178 of Maps, records of the County of Los Angeles, with the southerly prolongation of the easterly line of Hooper Avenue as shown on map filed in Case No. 47100 of the Superior Court of the State of California, in and for the County of Los Angeles; thence northerly along said prolongation, 5 feet; thence easterly parallel with said northerly line, 43 feet; thence southerly parallel with said prolongation, 5 feet to said northerly line; thence westerly in a direct line 43 feet to the point of beginning.

SUBJECT to an easement for storm drain No. 316 as desarried in Parall 2 of the total parallel said prolongation.

cribed in Parcel 2 of that certain easement dated Sept. 10, 1938, recorded in Book 16255, page 132 of Official Records of said County within any portion of said described parcel.

Description approved Aug. 7, 1939; F. S. Dodds, Dep. Co. Sur. Form approved by W. B. McKesson, Dep. Co. Counsel.

Accepted by Supervisors Aug. 22, 1939; Min. Vol. 253 Page ______.

Copied by Houston Sept. 14, 1939; Compared by Stephens.

PLATTED ON INDEX MAP NO. 7 %

BY H.B.R.

PLATTED ON CADASTRAL MAP NO. 108 B209 BY Drown 3-5-40

317 BY Hubbard 2-19-40 PLATTED ON ASSESSOR'S BOOK NO.

CHECKED BY Kimball

CROSS REFERENCED BY Rockhold 11-17-39

Recorded in Book 16827 Page 342 Official Records, Sep. 5, 1939 Grantor: Julia W. Flowers

Grantee: County of Los Angeles
Nature of Conveyance: Road Deed Date of Conveyance: Jan. 6, 1939

C.S.B · 388 CSB-1736

Consideration:

Granted for: Slauson Avenue
Road District 114

Search 19 - 9

C. S. Map No.

That portion of Lot 27 of East Laguna, as shown on map filed as Exhibit "A" in Case No. B-81961 Description: of the Superior Court of the State of California, in and for the County of Los Angeles, within a strip of land 100 feet wide, lying 50 feet on

each side of the following described center line:

Beginning at the most westerly corner of said lot; thence southeasterly along the southwesterly line of said lot to a point which is northwesterly thereon 96.60 feet from the most southerly corner of said lot; thence southeasterly along a curve concave to the northeast, tangent to said southwesterly line, and having a radius of 1600 feet, a distance of 100 feet.

C.S.B-388 C.S.B-1736

```
To be known as SLAUSON AVENUE.
Description approved Aug. 8, 1939; F. S. Dodds, Dep. Co. Sur.
Form approved by W. B. McKesson, Dep. Co. Counsel.
Accepted by Supervisors Aug. 22, 1939; Min. Vol. 253 Page
Copied by Houston Sept. 14, 1939; Compared by Stephens.
                                           36 BY Woodley 10-24-39
PLATTED ON INDEX MAP NO.
PLATTED ON CADASTRAL MAP NO. 1028245 BY Drown - 2-20-40
PLATTED ON ASSESSOR'S BOOK NO. 835 BY Hubbard 2-1-40
                Kunbal CROSS REFERENCED BY Rockhold 11-17-39
Recorded in Book 16828 Page 322 Official Records Sept. 5, 1939
Grantor: Carolina Winston
            County of Los Angeles
Nature of Conveyance: Road Deed
                                                                C.5.B-388
Date of Conveyance: January 6, 1939 Consideration:
                                                                CSB-1736
Granted for: SLAUSON AVENUE Road District: 114
```

C. S. Map No. The southwesterly 50 feet of Lot 28 of East Laguna, as shown on map filed as Exhibit "A" in Case No. Description: B-81961 of the Superior Court of the State of California, in and for the County of Los Angeles.

To be known as SLAUSON AVENUE.

Description approved 8-8-39 by F. S. Dodds, Deputy Form approved by W. B. McKesson, Deputy Accepted by Bd. of Sup. Aug. 22, 1939; Min.Vol. 253, Page - Copied by G. Cowan Sept. 15, 1939; compared by Stephens.

36 BY Woodley 10-24-39 PLATTED ON INDEX MAP NO.

PLATTED ON CADASTRAL MAP NO. 102 8 245 BY Drown 2-20-40

PLATTED ON ASSESSOR'S BOOK NO. SS BY

Suited CROSS REFERENCED BY Rockhold 11-17-39 CHECKED BY

Recorded in Book 16894 Page 74 Official Records Sept. 5, 1939 Grantor: Virginia W. Castle

Grantee: County of Los Angeles
Nature of Conveyance: Road Deed
Date of Conveyance: January 11, 1939

Consideration:

Search No. 19 - 8

Granted for: SLAUSON AVENUE Road District: 114

Search No. 19 - 7

C. S. Map No.

ption: The southwesterly 50 feet of Lot 29 of East Laguna, as shown on map filed as Exhibit "A" in Case No.

B-81961 of the Superior Court of the State of Californa, in and for the County of Los Angeles.

To be known as SLAUSON AVENUE. Description:

Description approved_8-8-39 by F. S. Dodds, Deputy Form approved by W. B. McKesson, Deputy
Accepted by Bd. of Sup. 8-22-39; Min. Vol. 253, Page Copied by G. Cowan Sept. 15, 1939; compared by Stephens.

36 BY Woodley 10-24-39 PLATTED ON INDEX MAP NO.

PLATTED ON CADASTRAL MAP NO. 1028 245 BY Drown 2-20-40 PLATTED ON ASSESSOR'S BOOK NO. 537 BY CHECKED BY Linkal CROSS REFERENCED BY Rockhold 11-17-39

Recorded in Book 16809 Page 400 Official Records Sept. 5, 1939

Grantor: Cave J. Couts

Grantee: County of Los Angeles
Nature of Conveyance: Road Deed June 21, 1939 Date of Conveyance:

Consideration: Granted for:

SLAUSON AVENUE

Road District: 114

Search No. 19 - 6 C. S. Map No. B-388

as shown on map filed as Exhibit "A" in Case No.

B-81961 of the Superior Court of the State of

California, in and for the County of Los Angeles.

To be known as SLAUSON AVENUE. Description:

Description approved 8-8-39 by F. S. Dodds, Deputy Form approved by W. B. McKesson, Deputy
Accepted by Bd. of Sup. 8-22-39; Min. Vol. 253, Page Copied by G. Cowan Sept. 15, 1939; compared by Stephens.

PLATTED ON INDEX MAP NO.

36 BY Woodley 10-24-39

C.S.B-867

C 5 R-1736

PLATTED ON CADASTRAL MAP NO. 1028 245 BY Drown 2-20-40

PLATTED ON ASSESSOR'S BOOK NO.

835BY

CHECKED BY Juntal CROSS REFERENCED BY Eckhold 11-17-39

Recorded in Book 16891 Page 89 Official Records Sept. 5, 1939 Grantor: John C. White and Mattie F. White Grantee: County of Los Angeles

Nature of Conveyance: Road Deed

Date of Conveyance:

August 31, 1937

Consideration:

Road District: 2 Search No. 2

Search No. 6 - 7

C. S. Map No.

A strip of land 30 feet wide, being the westerly 30 feet of Lot 73 of the Conrad Tract, as shown on map recorded in Book 12, page 28 of Maps, records of the Description: County of Los Angeles.

To be known as HOOPER AVENUE. Description approved 9-20-37 by F. W. Haskell, Deputy Form approved by W. B. McKesson, Deputy Accepted by Bd. of Sup. 8-22-39; Min. Vol. 253, Page -Copied by G. Cowan Sept. 15, 1939; compared by Stephens.

PLATTED ON INDEX MAP NO.

7 BY Hyde 12-19-39

998209 BY Drown 1-22-40 PLATTED ON CADASTRAL MAP NO.

PLATTED ON ASSESSOR'S BOOK NO. 427 BY Hubbard 2-20-40

Kinball CHECKED BY CROSS REFERENCED BY Rockhold 11-9-39 Recorded in Book 16870 Page 147-Official Records Sept. 5, 1939

Grantor: Elizabeth J. Brigham and Ernest A. Brigham

Grantee: County of Los Angeles
Nature of Conveyance: Road Deed Date of Conveyance: July 20, 1939

Consideration:

Granted for: LA PORTE DRIVE Road District: 502

Search No. 1 - 1

C. S. Map No. Description:

The southerly 30 feet of that portion of Lot 13 of R. S. Lanterman's Subdivision of Lot 9, Rancho La Canada, as shown on map recorded in Book 7, page 75, of Maps, records of the County of Los Angeles, which lies westerly of the southerly prolongation of the westerly line of Orange Knoll Avenue as shown on map of Tract No. 11312, recorded in Book 201, page 47, of Maps, records of said county.

To be known as LA PORTE DRIVE. Description approved 8-15-39 by F. S. Dodds, Deputy Form approved by W. B. McKesson, Deputy Accepted by Bd. of Sup. 8-22-39; Min. Vol. 253, Page - Copied by G. Cowan Sept. 15, 1939; compared by Stephens.

PLATTED ON INDEX MAP NO.

5/ BY

PLATTED ON CADASTRAL MAP NO.

1868225 BY Drown 11-30-39

PLATTED ON ASSESSOR'S BOOK NO.

78 BY Hubbard 1-11-40

Krin ball CHECKED BY CROSS REFERENCED BY Rockhold 11-8-39

Recorded in Book 16852 Page 213 Official Records Sept. 5, 1939

Title Insurance and Trust Company, a corporation Grantor:

Grantee: County of Los Angeles
Nature of Conveyance: Road Deed Date of Conveyance: March 13, 1939

Consideration:

Granted for: SLAUSON AVENUE Road District: 114

Search No. 19 - 10

C. S. Map No. B-388 and C. S. Map No. B-389 and C. S. Map No. B-38961, of the Superior Court of the State of California, in and for the County of Los Angeles, within a strip of land 100 feet wide, lying 50 feet on each side of the

following described center line:

Beginning at a point in the southwesterly line of Lot 27, said

East Laguna, which point is northwesterly along said southwesterly line 96.60 feet from the most southerly corner of said last mentioned lot; thence easterly along a curve concave to the north, tangent to said southwesterly line, and having a radius of 1600 feet, a distance of 500 feet.

To be known as SLAUSON AVENUE.

Description approved 8-8-39 by F. S. Dodds, Deputy Form approved by W. B. McKesson, Deputy Accepted by Bd. of Sup. 8-22-39; Min. Vol. 253, Page -Copied by G. Cowan Sept. 15, 1939; compared by Stephens.

PLATTED ON INDEX MAP NO.

36 BY Woodley 10-24-39

PLATTED ON CADASTRAL MAP NO. 1028245 BY Drown 2-20-40

PLATTED ON ASSESSOR'S BOOK NO. 835 BY Hubbard 2-1-40

CHECKED BY Mindle CROSS REFERENCED BY Rockhold 11-17-39 Recorded in Book 16794 Page 353 Official Records Sept. 5, 1939 Southern California Edison Company Ltd. (formerly Grantor: Southern California Edison Company) a corporation

Grantee: County of Los Angeles
Nature of Conveyance: Road Easement

COMPLETE AS TO SIGNATURES

Date of Conveyance: July 3, 1939

Consideration:

Granted for: ROCKHOLD AVENUE R.S. 30-20

Road District: Search No.

C. S. Map No.

PARCEL 1 - That portion of fractional Section 24, Township 1 South, Range 12 West, S.B.M., within a strip of land 60 feet wide, lying 30 feet on each side of the following described center line: Description:

Beginning at the intersection of the Southerly prolongation of the center line of Rockhold Avenue as shown on map of Tract No. 11391, recorded in Book 205, Pages 12 and 13, of Maps, records of the County of Los Angeles, with the center line of Dorothy Street as shown on said map; thence South 0°02'45" West along said prolongation 258.77 feet to the beginning of a curve concave to the West, tangent to said prolongation, and having a radius of 190 feet; thence Southerly along said curve 127.43 feet; thence South 38°28'20" West 53.36 feet to the beginning of a curve concave to the East, tangent to said last mentioned course, and having a radius of 160 feet; thence Southerly along said last mentioned curve 110 feet to its point of tangency with the center line of Willard Avenue (formerly Olive Avenue) as shown on map of Tract No. 3706, recorded in Book 40, Page 39, of Maps, records of said County.

EXCEPTING therefrom any portion thereof lying Easterly of the Southerly prolongation of the Westerly line of above mentioned Rockhold Avenue; and within above mentioned Dorothy Street.

PARCEL 2: - That portion of said fractional Section 24 within the following described boundaries:

Beginning at the intersection of the Southerly line of said Dorothy Street with the Westerly line of above described Parcel 1; thence Southerly along said Westerly line 17 feet; thence North-westerly in a direct line to a point in said Southerly line which is Westerly thereon 17 feet from said Westerly line; thence Easterly in a direct line to the point of beginning.

The above described Parcels I and Z are to be known as

ROCKHOLD AVENUE.

Description approved 8-8-39 by F. S. Dodds, Deputy Form approved by W. B. McKesson, Deputy
Accepted by Bd. of Sup. 8-22-39; Min.Bk. 253, Page Copied by G. Cowan Sept. 15, 1939; compared by Stephens.

PLATTED ON INDEX MAP NO.

44 BY Woodley 11-14-39.

PLATTED ON CADASTRAL MAP NO. /3J826/ BY Drown 10-20-39

PLATTED ON ASSESSOR'S BOOK NO. 827 BY Moore 2-15-40

Kinhall CHECKED BY CROSS REFERENCED BY Rockhold 12-15-39

Recorded in Book 16718 Page 357 Official Records Sept. 5, 1939

Grantor: Edison Securities Company, a corporation

Grantee: County of Los Angeles
Nature of Conveyance: Road Easement
Date of Conveyance: July 3, 1939

Consideration:

Granted for: ROCKHOLD AVENUE

Road District:

Search No. 1 C. S. Map No. 1 - 2,&3

Description: PARCEL 1 - Those portions of fractional Section 24, Township 1 South, Range 12 West, S.B.M., and of Lot 35, Tract No. 3706, as shown on map recorded in

Book 40, Page 39, of Maps, records of the County of Los Angeles, within a strip of land 60 feet wide, lying 30 feet on each side of the following described center line:

Beginning at the intersection of the Southerly prolongation of the center line of Rockhold Avenue as shown on map of Tract No. 11391, recorded in Book 205, Pages 12 and 13, of Maps, records of said County, with the center line of Dorothy Street as shown on said last mentioned map; thence South 0°02'45" West along said prolongation 258.77 feet to the beginning of a curve concave to the West, tangent to said prolongation, and having a radius of 190 feet: thence to said prolongation, and having a radius of 190 feet; thence Southerly along said curve 127.43 feet; thence South 38°28'20" West 53.36 feet.

EXCEPTING from said strip of land any portion of said fractional Section 24 which lies Westerly of the Southerly prolongation of the Westerly line of said Rockhold Avenue; and that portion thereof within said Dorothy Street.

PARCEL 2: - That portion of said fractional Section 24 within the following described boundaries:

Beginning at the intersection of the Southerly line of above mentioned Dorothy Street with the Easterly line of above described Parcel 1; thence Easterly along said Southerly line 17 feet; thence Southwesterly in a direct line to a point in said Easterly line that is Southerly thereon 17 feet from said Southerly line; thence

Northerly in a direct line to the point of beginning.

The above described Parcels 1 and 2 are to be known as ROCKHOLD AVENUE.

Description approved 8-8-39 by F. S. Dodds, Deputy Form approved by W. B. McKesson, Deputy
Accepted by Bd. of Sup. 8-22-39; Min. Vol. 253, Page -Copied by G. Cowan Sept. 15, 1939; compared by Stephens.

PLATTED ON INDEX MAP NO.

44 BY Woodley 11-14-39

PLATTED ON CADASTRAL MAP NO. /35826/ BY Drown 10-20-34

PLATTED ON ASSESSOR'S BOOK NO. 827 BY Moore 2-15-40

Kuiball CROSS REFERENCED BY Rockhold 12-15-39 CHECKED BY

Recorded in Book 16879 Page 154 Official Records Sept. 6, 1939 Grantor: Thomas Wilkins and Carrie E. Wilkins

State of California Grantee: C S B-1690 ·

Nature of Conveyance: Grant Deed

August 17, 1939 Sht 1 Date of Conveyance:

\$10.00 Consideration:

Granted for: Description:

State Highway
That portion of Lot 133 of Granada Place, as per map
recorded in Book 11, page 157 of Maps in the office
of the County Recorder of said County, described as follows:

Beginning at the Southeasterly corner of said Lot; thence Westerly along the Southerly line of said Lot to the Southwesterly Westerly along the Southerly line of said Lot to the Southwesterly corner thereof; thence Northerly along the Westerly line of said lot to a line parallel with and distant 43 feet Northerly, measured at right angles, from said Southerly line of said lot; thence Easterly along said parallel line, a distance of 42.08 feet; thence Easterly along a curve concave Northerly, tangent to last described course and having a radius of 975 feet, an arc distance of 11.92 feet to a point on the Easterly line of said lot, distant thereon, 43.07 feet Northerly from said Southeasterly corner; thence Southerly, along said Easterly line, a distance of 43.07 feet to the point of beginning. beginning.

For the considerations named above, the undersigned hereby grant to the State of California the privilege and right to extend 4 to 1 embankment slopes upon the remaining land of the undersigned, not to exceed 10 feet beyond the Northerly line of the parcel of land herein conveyed; also the privilege and right to plant and maintain grass, plants and/or trees on said slopes for the protection and

beautification of same.

It is understood that the intention of the grantee herein is to construct and maintain on the lands hereby conveyed in fee, a

State highway and appurtenances thereto.

It is further understood that the remaining property of the grantor will abut upon and have access to a service road which will be separated from the main highway with openings between said service road and said main highway only at such points as may be established by public authority. Accepted by State of California Aug. 28, 1939 Copied by G. Cowan Sept. 15, 1939; compared by Stephens.

PLATTED ON INDEX MAP NO.

8 By Lugh Curran 11-28-39.

PLATTED ON CADASTRAL MAP NO. __

PLATTED ON ASSESSOR'S BOOK NO. /99

BY Kumball 1-2- 40

CHECKED BY Kumball CROSS REFERENCED BY Rochhold 10-25-39

Recorded in Book 16823 Page 378 Official Records Sept. 6, 1939

Fred Todtman and Pauline Todtman

Grantee: State of California
Nature of Conveyance: Grant Deed
Date of Conveyance: August 18, 1939

C.5.B-1291 ~ Not for Road~

Consideration: \$10.00

Granted for:

Description:

A strip of land 10 feet wide, being the Southerly 10 feet of Lot 52 in Block 4 of Tract No. 6332, as per map recorded in Book 67, pages 89 to 97, inclusive, of Maps, in the office of the County Recorder of said County.

For the considerations named aboved, the undersigned hereby grant to the State of California, or its assigns, the privilege and right to extend excavation slopes on the remaining land of the undersigned, not to exceed 17 feet beyond the Northerly line of the parcel of land herein conveyed, also the privilege and right to plant and maintain grass, plants and/or trees on said slopes for the protection and beautification of same.

It is understood that the State of California may, at its option, grant and convey the hereinabove described property, together with such slope rights, as acquired herein, to the Pacific Electric Railway ompany, a corporation.

Accepted by State of California Aug. 28, 1939 Copied by G. Cowan Sept. 15, 1939; compared by Stephens.

PLATTED ON INDEX MAP NO. _

7 BY V.H. Brown

PLATTED ON CADASTRAL MAP NO. 2222

BY Racely 1-4-40 PLATTED ON ASSESSOR'S BOOK NO. 433

CROSS REFERENCED BY Rockhold 10-2-39 CHECKED BY

Recorded in Book 16913 Page 48 Official Records Sept. 7, 1939

Grantor:

Jennie L. Dixon County of Los Angeles Grantee: Nature of Conveyance: Grant Deed Date of Conveyance: August 17, 1939

\$1100.00 Consideration:

Granted for:

Lot 18, Block I, Town of Hawthorne, as shown on map Description: recorded in Book 8, pages 158 and 159 of Maps, records of the County of Los Angeles.

This deed is an absolute conveyance, the grantor having sold said land to the grantee for a fair and adequate consideration, such consideration, in addition to that above recited, being full satisfaction of all obligations secured by the mortgage executed by Jennie L. Dixon to County of Los Angeles, as mortgagee, recorded in Book 11913 Page 127, Official Records of Los Angeles County.

Grantor declares that this conveyance is freely and fairly made and that there are no agreements, oral or written, other than this deed between grantor and grantee with respect to said

land.

Description approved 8-22-39 by C. H. Harbes, Deputy Co.Eng. Accepted by Bd. of Sup. 9-5-39; Min.Vol.253, Page -Copied by G. Cowan Sept. 18, 1939; compared by Stephens.

PLATTED ON INDEX MAP NO. 25 %

BY H.B.R.

PLATTED ON CADASTRAL MAP NO. __

PLATTED ON ASSESSOR'S BOOK NO. 16/

BY Kallouch 3-18-20

CHECKED BY J. Wilson

CROSS REFERENCED BY Rockhold 10-5-39

Recorded in Book 16920 Page 20 Official Records Sept. 7, 1939

James G. Cortelyou and Ella B. Cortelyou

Hermosa Beach City School District of Los Angeles County

Nature of Conveyance: Quitclaim Deed Date of Conveyance: July 28, 1939

Consideration: \$10.00

Granted for:

That portion of Lot 13 in Block 111 of Shakespeare, Description: in the City of Hermosa Beach as per map recorded in Book 9, Page 190 of Maps, lying South of the South line of Lot "C" of Carnation Villa Tract in the City of Hermosa Beach as per map recorded in Book 7,
Page 42 of Maps, in the office of the County
Recorder of said County.

Accepted by Hermosa Beach City School District Sept. 1, 1939
Copied by G. Cowan Sept. 18, 1939; compared by Stephens.

PLATTED ON INDEX MAP NO. 25 %

BY H.B.R.

PLATTED ON CADASTRAL MAP NO. 668 25

PLATTED ON ASSESSOR'S BOOK NO. OK 159 BY J. Wilson

CHECKED BY Kumball CROSS REFERENCED BY Cochhold 10-5-39

Recorded in Book 16864 Page 227 Official Records, Sept. 8, 1939 Grantor: Bank of America National Trust and Savings Association, a corporation

Hermosa Beach City School District of Los Angeles County

Nature of Conveyance: Grant Deed

Date of Conveyance: July 10, 1939

Consideration:

Granted for:

Blocks "O" and "P" and Lot Eleven (11) in Block"L" Description: of Tract No. 2002 in the City of Hermosa Beach, County of Los Angeles, State of California, as per map recorded in Book 22 Page 154 of Maps, Records of said County.

EXCEPT from said Block "C" the following described piece, strip or parcel of land:

BEGINNING at the southwest corner of said Block "3"; thence N. 77°50' E. along the South line of said Block "0", 97.04 feet; thence north 21°00' E. 175.84 feet to a point in the East line of said Block "0"; thence north along the east line of said Block "0", 20 feet; thence North 21°00' E. 54.60 feet to point of beginning of a curve concave West and having a radius of 476.09 feet; thence North along said curve 104.15 feet; thence north 8°28' E. 50 feet to the point of beginning of a curve concave East and having a radius of 441.09 feet; thence north along said curve 53.89 feet to the most north corner of said Block "O"; thence south along the West line of said Block "O" 107.28 feet; thence south 8°28' W. 4.69 feet to the point of beginning of a curve concave West and having a radius of 441.09 feet; thence south along said curve 96.49 feet; thence south 21°00' West 103.82 feet to the beginning of a curve of a curve south 21°00' West 103.82 feet to the beginning of a curve south 21°00' West 103.82 feet to the beginning of a curve of 200. ginning of a curve concave West and having a radius of 225.75 ginning of a curve concave west and having a radius of 225.79 feet; thence southwest along said curve 94.56 feet; thence south 45° 00' West 19.87 feet to a point in the west line of said Block "0"; thence south along said line of Block "0" S. 21°00' W. 17.18 feet to an angle point in said line of Block "0"; thence N. 69° 00' W. along said line of Block "0" 7.65 feet; thence S. 45°00' W. 18.07 feet to a point in the West line of said Block "0"; thence S. 21° 00' W. 55.74 feet to the point of beginning.

ALSO that portion of Lot "A" of Tract No. 2002 described as follows:

follows:

BEGINNING at the northeast corner of Block "P" of said Tract; thence S.W. along the W. line of said Lot "A" on a curve concave to the NW. having a radius of 182.50 feet, a distance of 76.69 feet to the end of said curve; thence S. 45° 28' W. 29.07 feet to the beginning of a curve in the NW. line of said Lot "A", concave to the SE. having a radius of 217.50 feet; thence SW. along said curve 92.88 feet; thence along the W. line of said Lot "A" S. 21° W. 318.29 feet to the SE. corner of said Block "P" of said Tract; thence North 45° E. 86.05 feet to the point in the E. line of said Lot "A"; thence No. 21° East 16.51 feet to an angle point in said E. line; thence along the exterior boundary of said Lot "A" S. 69° E. 7.35 feet; thence N. 45° E. 18.81 feet to a point in the E. line of said Lot "A"; thence along said east line North 21°E. 205.98 feet to the beginning of a curve in said East line concave East, having a radius of 167.50 feet; thence N. along said curve 29.99 feet to an angle point in the Eastline of said Lot "A"; thence along the exterior boundary of said Lot "A", North 59° 5' 6" West 15 feet to an angle point in said boundary line; thence northeast along the East line of said Lot "A" on a curve concave SE. having a radius of 182.50 feet, a distance of 46.35 feet; thence continuing along said E. line N. 45° 28' E. 29.07 feet to the beginning of a curve in said line concave northwest, having a radius of 217.50 ft. thence NE. along said curve 6.60 feet; thence N. 8° 28' E.

45.31 feet to the beginning of a tangent curve concave East having a radius of 476.09 feet; thence N. along said curve 40.02 feet to the point in the E. prolongation of the N.line of said Block "P" of said Tract, distant E. 1.49 feet from the NE. corner of said Block "P"; thence along said prolonged line S. 77° 50' W. 1.49 feet to the point of beginning. SUBJECT TO:

Conditions, restrictions, reservations, rights, rights of way, easements of record, all unpaid assessments and/or bonds of record, special and general taxes.

Accepted by Hermosa Beach City School District Sept. 1, 1939. Copied by Hilliker Sept. 18, 1939; compared by Stephens.

PLATTED ON INDEX MAP NO. 25 %

BY H.B.R.

PLATTED ON CADASTRAL MAP NO.

PLATTED ON ASSESSOR'S BOOK NO. 188

 $\mathsf{B}\mathbf{Y}$

Kuiball cross referenced by Rockhold 10-6-39 CHECKED BY

Recorded in Book 16881 Page 173 Official Records Sept. 8, 1939 Grantor: A. L. Bartholomew and Charlotte Bartholomew

State of California

Nature of Conveyance: Grant Deed Date of Conveyance: August 4, 1939

C.S.B-860

\$10.00 Consideration:

State Highway Granted for:

Description: A strip of land 58 feet wide, being the Northwesterly

Description: A strip of land 58 feet wide, being the Northwesterly 58 feet of Lot 159 of Tract No. 7812 as per map recorded in Book 82, pages 1 to 7 inclusive, of Maps, in the office of the County Recorder of said County. Subject to an easement for highway purposes granted to State of California by deed recorded in Book 12531, page 21 of

Official Records of said County.

It is understood that the intention of the grantee herein is to construct and maintain on the lands hereby conveyed in fee,

a State Highway and appurtenances thereto.

It is further understood that the remaining property of the grantors herein will abut upon and have access to a service road whichwill be weparated from the main highway with openings between said service road and said main highway only at such points as may be established by public authority.
Accepted by State of California Aug. 30, 1939
Copied by G. Cowan Sept. 18, 1939; compared by Stephens.

PLATTED ON INDEX MAP NO.

36 BY Jugh Queran 3-13-40.

BYH.W. Kohn 9-3-40 PLATTED ON CADASTRAL MAP NO. 132 B 233

Kimball 1-11- 40 PLATTED ON ASSESSOR'S BOOK NO. 728 BY

Kumpall cross referenced by Rockhold 10-25-39 CHECKED BY

Recorded in Book 16926 Page 13 Official Records Sept. 8, 1939 Grantor: Darrell Wood Wagner, Sidney Chapman Wagner and Cornelia
May Wagner, also known as Mrs. Ted Tetzlaff
Grantee: State of California
Nature of Conveyance: Highway Deed
C.F. 2085

June 29, 1939 Date of Conveyance:

\$1.00 Consideration:

Granted for:

Public Highway
The Southwesterly 20 feet of Lots 36 and 37 of Tract Description: No. 5109 shown on map recorded in Book 91 at pages 61 to 63 inclusive, of Maps in the office of the

Recorder of said Los Angeles County. Accepted by State of California August 30, 1939

Copied by G. Cowan Sept. 19, 1939; compared by Stephens.

PLATTED ON INDEX MAP NO.

21 BY V. H. Brown 9-27-39

C.F. 2085

PLATTED ON CADASTRAL MAP NO.

BY

PLATTED ON ASSESSOR'S BOOK NO. 573 BY Hubbard 1-9-40

Mull cross referenced by Rockhold 10-5-39 CHECKED BY

Recorded in Book 16921 Page 16 Official Records Sept. 8, 1939

Edna V. Hoogner Grantor:

State of California Grantee:

Nature of Conveyance: Highway Deed Date of Conveyance: August 19, 1939

C.F.2085

\$1.00 Consideration:

Granted for:

Public Highway

Description:

The Southwesterly 30 feet of the Southeasterly 10 feet of Lot 2, and the Southwesterly 30 feet of Lots 3, 4 and 5, all of Tract No. 6039 shown on map recorded in Book 63 at page 69 of Maps in the office of the Recorder of said Los Angeles County.

SUBJECT TO an easement for public road purposes over the southwesterly 10 feet of said lots as described in deed from Title Insurance and Trus Company, recorded in Book 8167 at page 133 of Official Records of said Los Angeles County, and in deed from J. S. Lockwood, recorded in Book 9187 at page 278 of said Official Records.

Accepted by State of California August 30, 1939 Copied by G. Cowan Sept. 19, 1939; compared by Stephens.

PLATTED ON INDEX MAP NO.

21 BY V.H. Brown 9-26-39

PLATTED ON CADASTRAL MAP NO.

BY

PLATTED ON ASSESSOR'S BOOK NO.

614 BY Hubbard 1-10-40

CHECKED BY Simball CROSS REFERENCED BY Rockhold 10-6-39

Re-recorded in Book 16957 Page 29 Official Records Sept. 27,1939 Recorded in Book 16852 Page 252 Official Records Sept. 8, 1939

Belle Stallings Grantor:

Grantee: State of California
Nature of Conveyance: Highway Deed

C.S.B-1515-1

August 21, 1939 Date of Conveyance:

\$1.00 Consideration:

Public Highway Granted for:

Description: Those portions of Lots 296 and 297 of Tract No. 2899 (as shown on map thereof recorded in Book 30 at page 34 of Maps, in the office of the County Recorder of said Los Angeles County) lying easterly of a line (and the Southerly prolongation thereof) parallel with and distant 5 feet Westerly, measured at right angles, from the easterly line of said Lot 296.

ALSO that portion of said Lot 297 described as follows:

E-32

Beginning at the intersection of the west line of the above described parcel of land with the south line of said lot; thence Westerly along said south line, a distance of 15 feet; thence Northeasterly in a direct line to a point on said west line, distant Northerly thereon, 15 feet from said intersection; thence Southerly along said west line, 15 feet to said intersection. Accepted by State of California August 30, 1939 Copied by G. Cowan Sept. 19, 1939; compared by Stephens.

PLATTED ON INDEX MAP NO.

56 BY V.H. Brown 12-4-39

PLATTED ON CADASTRAL MAP NO.

BX

PLATTED ON ASSESSOR'S BOOK NO. 689

BY Kuball 1-4-40

Sumball CROSS REFERENCED BY Rockhold 12-4-39 CHECKED BY

Recorded in Bookl6927 Page 9 Official Records Sept. 8, 1939
Grantor: Frank McAllister and Edna McAllister
Grantee: State of California
Nature of Conveyance: Highway Deed
Date of Conveyance: August 21, 1939
Consideration: 41,00

C.S.B-1515-1

Consideration: \$1.00

Granted for: Public Highway

Description: A strip of land 5 feet wide, being the Easterly 5 feet of the Westerly 70 feet of the Northerly 358.58 feet of the Southerly 388.58 feet of Section 9,

T. 2 N., R. 15 W., S.B.B.&M.

Accepted by State of California Aug. 30, 1939

Conied by G. Cowan Sept. 19, 1939: compared by Stephens.

Copied by G. Cowan Sept. 19, 1939; compared by Stephens.

PLATTED ON INDEX MAP NO.

53 BY Hyde 2-8-40

PLATTED ON CADASTRAL MAP NO.

BY

PLATTED ON ASSESSOR'S BOOK NO.

594 BY Hubbard 4-18-40

CHECKED BY Mill CROSS REFERENCED BY Rockhold 12-4-39

Recorded in Book 16850 Page 241 Official Records Sept. 8, 1939 Grantor: Charles F. Zinsmaster who acquired title as Charles T.

Zinsmaster and Birdie Zinsmaster Grantee: State of California
Nature of Conveyance: Highway Deed
Date of Conveyance: August 25, 1939

C.S.B-1515-1

Consideration: \$1.00

Granted for:

Public Highway
A strip of land 20 feet wide, being the Westerly 20 feet of the Easterly 50 feet of Lot 56 in Section 17 of Subdivision No. 1 of the property of the Porter Description: Land & Water Company, as shown on map thereof recorded in Book 31 at pages 3 to 6 inclusive, of Miscellaneous Records, in the office of the County Recorder of said Los Angeles County.

Accepted by State of California Aug. 30, 1939
Copied by G. Cowan Sept. 19, 1939; compared by Stephens.

PLATTED ON INDEX MAP NO.

56 BY V. H. Brown 12-4-39

PLATTED ON CADASTRAL MAP NO.

BY

PLATTED ON ASSESSOR'S BOOK NO. 237

Bistright 2-8-40

CHECKED BY Kimbal CROSS REFERENCED BY Cockhold 12-4-39

Recorded in Book 16834 Page 325 Official Records Sept. 8, 1939 Grantor: Leslie E. Lynn and Emma Lynn Grantee: State of California
Nature of Conveyance: Highway Deed

C.S.B-1515-1

Date of Conveyance: August 12, 1939

Consideration: \$1.00

Granted for:

Public Highway
A strip of land 10 feet wide, being the Easterly 10 feet of the Westerly 50 feet of the Northerly 240.5 feet of Lot 49 in Section 21 of Subdivision No. 1 of the property of the Porter Land & Water Company, as shown on map thereof recorded in Book 31, pages 3 to 6 inclusive, of Miscellaneous Records in the office of the Recorder of said County. Description:

office of the Recorder of said County. Accepted by State of California Aug. 30, 1939 Copied by G. Cowan Sept. 19, 1939; compared by Stephens.

PLATTED ON INDEX MAP NO.

53 BY Hyde 2-8-40

PLATTED ON CADASTRAL MAP NO.

PLATTED ON ASSESSOR'S BOOK NO. 689

BY K

Kinball CROSS REFERENCED BY Rockhold 12-4-39

Recorded in Book 16869 Page 197 Official Records Sept. 8, 1939

Grantor: Paul C. B. Houghton and Eleanor L. Houghton Grantee: State of California
Nature of Conveyance: Grant Deed

C.F. 2100

Date of Conveyance: August 30, 1939

C.F. 2100

Consideration: \$10.00

Granted for:

Description: Lot 4 in Block 134 of Tract No. 5609, per map recorded in Book 76, pages 68 to 71 inclusive, of Maps, records of Los Angeles County.

Accepted by State of California Sept. 6, 1939

Copied by G. Cowan Set. 19, 1939; compared by Stephens.

PLATTED ON INDEX MAP NO.

2/ BY 1.4. Brown 9-26-39

PLATTED ON CADASTRAL MAP NO.

BY

544 BY College 1-10-40 PLATTED ON ASSESSOR'S BOOK NO. CROSS REFERENCED BY Rockhold 10-5-39

Recorded in Book 16899 Page 90 Official Records Sept. 8, 1939 Grantor: Raymond W. Hayes and Edith E Hayes

State of California

C.F. 2100

Nature of Conveyance: Grant Deed
Date of Conveyance: August 21, 1939

\$10.00 Consideration:

Granted for:

Description: Lot 15 in Block 120 of Tract No. 5609, per map recorded in Book 76, pages 68 to 71 inclusive, of Maps, records of Los Angeles County.

Accepted by State of California Aug. 28, 1939

Copied by G. Cowan Sept. 19, 1939; compared by Stephens.

PLATTED ON INDEX MAP NO.

2/ BY V.H. Brown 9-26-39

PLATTED ON CADASTRAL MAP NO.

CROSS REFERENCED BY Rockhold 10-5-39

PLATTED ON ASSESSOR'S BOOK NO. 544 BY KRouche 1-10-40 CHECKED BY Kurball

E-32

Recorded in Book 16851 Page 241 Official Records Sept. 8, 1939 A. L. Bartholomew and Lottie Bartholomew Crantee: State of California
Nature of Conveyance: Grant Deed
Date of Conveyance: August 4, 1939 C.S.B-860 Consideration: \$10.00 Granted for: State Highway A strip of land 58 feet wide, being the Northwesterly 58 feet of Lot 158 of Tract No. 7812, as per map recorded in Book 82, pages 1 to 7 inclusive, of Maps in the office of the County Recorder of said County. Description: Subject to an easement for highway purposes granted to State of California by deed recorded in Book 12512, page 376 of Official Records of said County. It is understood that the intention of the grantee herein is to construct and maintain on the lands hereby conveyed in fee, a State highway and appurtenances thereto. It is further understood that the remaining property of the grantors herein will abut upon and have access to a service road which will be separated from the main highway with openings between said service road and said main highway only at such points as may be established by public authority.

Accepted by State of California Aug. 30, 1939
Copied by G. Cowan Sept. 19, 1939; compared by Stephens. PLATTED ON INDEX MAP NO. 36 BY Woodley 10-24-39 PLATTED ON CADASTRAL MAP NO. 1826 233 BY H.W.Kohn 9-3-40 BY Jun ball 1-11-40 PLATTED ON ASSESSOR'S BOOK NO.728 CHECKED BY Minital CROSS REFERENCED BY Rockhold 10-25-39 Recorded in Book 16904 Page 62 Official Records Sept. 8, 1939 Grantor: Francis Marion Price Grantee: State of California Nature of Conveyance: Grant Deed C S B-1690 Date of Conveyance: August 22, 1939 Sht 1 Consideration: \$1.00 dranted for: State Highway Description:

State Highway

That portion of Lot 25 of Tract No. 6199 as per map recorded in Book 72, page 21 of Maps, records of said County, described as follows:

Beginning at the Southeast corner of said Lot; thence along the east line of said Lot, N. 0°09' E., a distance of 2.88 feet to a line parallel withand distant northwesterly 32 feet, measured at right angles, from the Southeasterly line of Lot 26 of said Tract; thence along said parallel line, S. 58°03'30" W., a distance of 6.77 feet to the southerly line of said Lot 25; thence along said Southerly line, N. 83°02' E., a distance of 5.78 feet to the point of beginning. of beginning. It is understood that the intention of the grantee herein is to construct and maintain on lands hereby conveyed in fee, a State highway and appurtenances thereto. It is further understood that the remaining property of the grantor will abut upon and have access to a service road which will be separated from the main thoroughfare, with openings between said service road and said main thoroughfare only at such points as may be established by the State Highway Engineer. Accepted by State of California Sept. 2, 1939 Copied by G. Cowan Sept. 19, 1939; compared by Stephens. 8 BY Hugh Qurran 11-28-39. PLATTED ON INDEX MAP NO. PLATTED ON CADASTRAL MAP NO. BY PLATTED ON ASSESSOR'S BOOK NO. 199 \mathtt{BY} Similar CROSS REFERENCED BY Rockhold 10-26-39 CHECKED BY ___

Recorded in Book 16840 Page 197 Official Records Sept. 11, 1939

Boaz Jorgenson and Pearl Jorgenson

Grantee: Los Angeles City High School District of Los Angeles
Nature of Conveyance: Grant Deed
Date of Conveyance: August 17, 1939

Consideration: \$1850.00

Granted for:

The North 38 feet of the South 75.56 feet of Lot Description: 53 of Tract No. 3722, as per map recorded in Book 40, page 54 of Maps, in the office of the County Recorder of said County.

Conditions, restrictions, reservations, easements, rights and rights of way of record, if any. Subject to:

Accepted by Board of Education Sept. 5, 1939 Copied by G. Cowan Sept. 20, 1939; compared by Stephens.

PLATTED ON INDEX MAP NO. 7 ...

BY H.B.R.

PLATTED ON CADASTRAL MAP NO.

BY

PLATTED ON ASSESSOR'S BOOK NO.

437 BY

Knibbll CROSS REFERENCED BY Rockhold 10-6-39 CHECKED BY

Recorded in Book 16854 Page 258 Official Records Sept. 12, 1939 Grantor: Janss Investment Corporation,

State of California

Nature of Conveyance: Grant Deed

C.F. 2100

Date of Conveyance: August 24, 1939

\$10.00 Consideration:

Granted for:

Lot 15 in Block 133 of Tract No. 5609, per map Description: recorded in Book 76, pages 68 to 71, inclusive, of Maps, records of Los Angeles County.

All taxes and assessments which are now or SUBJECT TO: which may hereafter become a lien against this property;

Conditions, restrictions, reservations, easements and rights of way contained in deed from Janss Investment Corporation to Jack W.

Saunders, dated November 15, 1929 and recorded in Book 9672, Page 74, of Official Records;

3. Other conditions, restrictions, reservations, easements and rights of way of record, if any. Accepted by State of California August 27, 1939

Copied by G. Cowan Sept. 21, 1939; compared by Stephens.

PLATTED ON INDEX MAP NO. _

21 BY K.H. Brown 9-76-39

C.F. 2100

PLATTED ON CADASTRAL MAP NO.

BY

PLATTED ON ASSESSOR'S BOOK NO. 544 BY Resche 1-10-40

Himball CROSS REFERENCED BY Rockhold 10-5-39 CHECKED BY

Recorded in Book 16848 Page 238 Official Records Sept. 12, 1939

Florence Gentry and N. L. Gentry State of California

Nature of Conveyance: Grant Deed

Date of Conveyance: August 19, 1939

\$10.00 Consideration:

Granted for: State Highway

That portion of Lot 16 in Block 120 of Tract No. Description:

5609, per map recorded in Book 76, pages 68 to 71 inclusive, of Maps, records of Los Angeles County, described as follows:

E-32

Beginning at the most southerly corner of said Lot 16; thence Northeasterly along the southeasterly line of said lot to the most easterly corner of said lot; thence Northwesterly along the northeasterly line of said lot a distance of 1.66 feet; thence in a direct line to a point in the southwesterly line of said lot distant northwesterly thereon 7.11 feet from the said point of

beginning; thence Southeasterly along said southwesterly line
7.11 feet to the point of beginning.

The grantors do hereby waive any and all claim to compensation
for any and all damage to adjoining lands of the grantors by reason
of the location, establishment and construction of a State highway upon, over and across the lands hereby conveyed; and by reason of the lowering of the grade of Prosser Avenue to an elevation not to exceed 2 feet below the present center line grade fronting grantors' property; said grade change being necessary in order to provide a continuous and uninterrupted grade connection of said Avenue with said State higway.

Accepted by State of California Sept. 6, 1939 Copied by G. Cowan Sept. 21, 1939; compared by Stephens.

PLATTED ON INDEX MAP NO.

2/ BY 1. N. Brown 9-26-39

PLATTED ON CADASTRAL MAP NO.

PLATTED ON ASSESSOR'S BOOK NO. 544 BY Ko Rouch 1-10-40

CHECKED BY

CROSS REFERENCED BY Rockhold 10-5-39

Recorded in Book 16895 Page 141 Official Records Sept. 12, 1939

Grantor: Alfredo Gonzales and Ruth Gonzales

Grantee: State of California
Nature of Conveyance: Grant Deed
Date of Conveyance: August 19, 1939 C.S.B-1291 ~ Not for Road ~

\$10.00 Consideration:

Granted for: Description:

A strip of land 10 feet wide, being the Southerly 10 feet of Lot 38 in Block 4 of Tract No. 6332, as per map recorded in Book 67, pages 89 to 97 inclusive, of Maps, in the office of the County Recorder of said County.

For the considerations named above, the undersigned hereby grant to the State of California, or its assigns, the privilege and right to extend excavation slopes on the remaining land of the undersigned, not to exceed 8 feet beyond the Northerly line of the parcel of land herein conveyed, also the privilege and right to plant and maintain grass, plants and/or trees on said slopes for the protection and beautification of same.

It is understood that the State of California may, at its option, grant and convey the hereinabove described property, together with such slope rights, as acquired herein, to the Pacific Electric Railway Company, a corporation.
Accepted by State of California August 28, 1939 Copied by G. Cowan Sept. 21, 1939; compared by Stephens.

PLATTED ON INDEX MAP NO.

7 BY V.H. Brown 12-14-39

PLATTED ON CADASTRAL MAP NO.

BY

BY La Reache 1-4-20 PLATTED ON ASSESSOR'S BOOK NO. 433

CHECKED BY Kimball CROSS REFERENCED BY Rockhold 10-3-39 Recorded in Book 16902 Page 128 Official Records Sept. 13, 1939

Recorded in Book Los Grantor: Flo M. Karg Grantee: County of Los Angeles Nature of Conveyance: Road Deed Conveyance: July 6, 1939

Road District: 408
Search No

Search No. 1 - 1

C. S. Map No.

Description:

That portion of Via Canada as shown on map of Tract No. 5518 recorded in Book 116, pages 36 and 37, of Maps, records of the County of Los Angeles, which was vacated by order of the Board of Supervisors of said county, recorded in Book 14528, page 390, Official Records of said county, being that portion of said Via Canada which lies northerly, northwesterly, and westerly of the following described line:

Beginning at the westerly terminus of the curve in the northerly line of said Via Canada having a radius of 156.16 feet and a length of 101 feet; thence southwesterly along the continuation of said curve to the northerly prolongation of the easterly line of Lot 1, Block 5888, said tract; thence southerly along said prolonga-

tion to the northeasterly corner of said lot. To be known as VIA DE ANZAR.

Description approved 8-24-39 by F. S. Dodds, Deputy Form approved by W. B. McKesson, Deputy Accepted by Bd. of Sup. 9-5-39; Min.Vol.253, Page - Copied by G. Cowan Sept. 21, 1939; compared by Stephens.

PLATTED ON INDEX MAP NO.

28 BY Hyde 10-16-38

PLATTED ON CADASTRAL MAP NO.

PLATTED ON ASSESSOR'S BOOK NO. 466

BY Moore 2-2-40

CHECKED BY

CROSS REFERENCED BY Rockhold 11-13-39

Recorded in Book 16842 Page 333 Official Records Sept. 13, 1939 N. J. Larko and Mrs. N. J. Larko

County of Los Angeles Nature of Conveyance: Road Deed

GOMPLETE AS TO SIGNATURE Date of Conveyance: July 11, 1939

Consideration:

Granted for: THOMPSON AVENUE

Road District: 503

Search No. 1 - 5

C. S. Map No. R.S. 23 - 37

Description: That portion of Lot 5, Fractional Section 23, Townsh 2 North, Range 17 West, S.B.M., within the following Township Description: described boundaries:

Beginning at a point which is South 395 feet from a point in the northerly line of said lot that is West thereon 997.6 feet from the northeasterly corner of said lot; thence East 15 feet; thence South 160 feet; thence West 15 feet; thence North 160 feet to the point of beginning.

TO BE KNOWN AS THOMPSON AVENUE.
For the location of the boundaries of said Lot 5 reference is hereby made to map in Book 23, page 37, of Record of Surveys, on file in the office of the Recorder of the County of Los Angeles.

Said easement is subject to all rights, rights of way, easements,

liens and encumbrances now of record.

The Grantor reserves unto himself, his heirs and assigns a perpetual easement and right to lay, maintain and remove pipe lines upon, along and across any part of the above described parcel of real property.

Description approved 8-24-39 by F. S. Dodds, Deputy Form approved by W. B. McKesson, Deputy Accepted by Bd. of Sup. 9-5-39; Min. Vol. 253, Page -Copied by G. Cowan Sept. 21, 1939; compared by Stephens.

PLATTED ON INDEX MAP NO.

6/ BX Hugh Ourraw 12-15-39.

PLATTED ON CADASTRAL MAP NO.

PLATTED ON ASSESSOR'S BOOK NO. 323 BY La Rouche 4-8-40

CHECKED BY Kun Gell

CROSS REFERENCED BY Rockhold 11-10-39

Recorded in Book 16923, Page 46 Official Records Sept. 13, 1939 Grantor: First Trust and Savings Bank of Pasadena, a corporation

Grantee: County of Los Angeles
Nature of Conveyance: Road deed Date of Conveyance: July 6, 1939

C.S. 8894

Road District: 509

Search No. 1 - 2B

C.S. Map No.:

Description:

That portion of the Santa Anita Rancho as shown on map recorded in Book 1, pages 97 and 98, of Patents, records of the County of Los Angeles, within the southerly 15 feet of Parcels 2 and 4, as shown on map in Book 16, page 50, of Record of Surveys, on file in the office of the Recorder of said County.

To be known as San Pasqual Street
Description approved 5-24-39 by F.S. Dodds, Deputy Co. Surveyor

Form approved by W.B.McKesson, Deputy
Accepted by Bd. of Supv. 9-5-39; Min.Vol. 253, Page Copied by Hilliker Sept. 21, 1939; compared by Stephens

PLATTED ON INDEX MAP NO.

44BY Woodley 11-14-39

PLATTED ON CADASTRAL MAP NO.

BY

302 BY La Rouche 1-3-40 PLATTED ON ASSESSOR'S BOOK NO.

CHECKED BY- Minball

CROSS REFERENCED BY Rockhold 11-13-39

Recorded in Book 16923 Page 50 Official Records Sept. 13, 1935 Grantor: First Trust and Savings Bank of Pasadona, a corporation Grantee: County of Los Angeles

County of Los Angeles Grantee: Nature of Conveyance: Road deed

Date of Conveyance: July 10, 1939

C. S. 8894

Consideration:

Granted for: San Pasqual Street

Road District: 509 Search No. 1 - 2A

G.S. Map No. 5

Description:

That portion of the Santa Anita Rancho as shown on map recorded in Book 1, pages 97 and 98, of Patents records of the County of Los Angeles, within the southerly 15 feet of Parcels 1 and 3, as shown on map in Book 16, page 50, of Record of Surveys, on file in the office of the Recorder of said County. To be known as San Pasqual Street.

Description approved 8-24-39 by F.S. Dodds, Deputy

Form approved by W.B.McKesson, Deputy Accepted by Bd. of Supervisors Sept. 5, 1939; Min.Vol.253, Page -Copied by Hilliker Sept. 21, 1939; compared by Stephens

PLATTED ON INDEX MAP NO.

44-BY Woodley 11-14-39

PLATTED ON CADASTRAL MAP NO.

. BY

302 BY La Rouche 1 PLATTED ON ASSESSOR'S BOOK NO.

Kniholl CROSS REFERENCED BY Rockhold 11-13-39 CHECKED BY

Recorded in Book 16902 Page 130 Official Records Sept. 13, 1939 antors: Mary E. Van Trump, a widow; and Clo King, a married Grantors:

woman, as her separate property

Grantee: County of Los Angeles Nature of Conveyance: Road Deed

Date of Conveyance: August 2, 1939

Consideration:

Granted for: <u>Piedmont Avenue</u>
Road District: 502
Search No. 4 - 8

C.S. Map No.

Description:

That portion of Lot 11, Block E, of Crescenta Canada, as shown on map recorded in Book 5, pages 574 and 575, Miscellaneous Records of the County of Los Angeles, within a strip of land 20 feet wide lying northeasterly of and adjacent to the northeasterly line of Porcel 2 and above on more in Book 14 pages line of Parcel 2, as shown on map in Book 14, page 34, of Record of Surveys, on file in the office of the Recorder of said county, said strip of land being bounded northwesterly and southeasterly by the northeasterly prolongations of the northwester-

ly and southeasterly lines of said parcel.

To be known as Piedmont Avenue.

Description approved 8-24-39 by F.S.Dodds, Deputy

Form approved by W.B.McKesson, Deputy.

Accepted by Bd. of Supv., 9-5-39; Min.Vol. 253, Page Copied by Hilliker Sept. 21, 1939; compared by Stephens

PLATTED ON INDEX MAP NO.

J/ BY

PLATTED ON CADASTRAL MAP NO. 1898213 BY Drown - 12-1-39

PLATTED ON ASSESSOR'S BOOK NO. 453 BY Moore 3-15-40

CROSS REFERENCED BY Rockhold 10-31-39 CHECKED BY J. WIKON

Recorded in Book 16926, Page 39, Official Records, Sept.13,1939 Grantor: Southern California Gas Company, a corporation

Grantee: County of Los Angeles Nature of Conveyance: Quitclaim Date of Conveyance: June 20, 1939

Consideration:

Granted for: ORANGE KNOLL AVENUE Food Dist.: 502

Road Dist.: Search No. G.S. Map No. 51 D5

Description: Those portions of Lots 12 and 13, R. S. Lanterman's Subdivision of Lot 9, Rancho Le Canada, as shown on map recorded in Book 7, page 75, of Maps, records of the County of Los Angeles, which lie between the southerly prolongations of the easterly and westerly lines of Orange Knoll Avenue as shown on map of Tract No. 11312, recorded in Book 201, page 47, of

Maps, records of said county.
To be known as ORANGE KNOLL AVENUE.

Southern California Gas Company hereby expressly reserves unto itself, its successors and assigns, all rights and provileges in the land crossed by the above described proposed roadway, granted in those certain rights of way from E. J. Brigham & E.J.Brigham & E.A.Brigham Dated April 8, 1925 & 6-10-25 and recorded in Books 4860 & 4415, Pages 163 & 251, of Official Records Los Apreles Gounty. of Official Records, Los Angeles County.

The rights and privileges herein reserved shall be exercised in accordance with and subject to such Los Angeles County Ordinances as are in force and effect and applicable, and in such a manner as not to obstruct or interfere with the free use of said roadway for highway pu#poses. Said Southern California Gas Company shall repair all damage to said highway which may be caused by the laying, construction, use, operation, repair, maintenance, renewal or removal of such structures, or any thereof.

This road deed is executed upon condition that the County of Los Angeles, its successors and assigns, shall reimburse the Southern California Gas Company, its successors and assigns, for any and all damages caused to it by reason of the exercise of any of the rights acquired by said County of Los Angeles hereunder.

Description approved 3-24-39 by F.S. Dodds, Deputy Form approved by W. B. McKesson, Deputy
Accepted by Bd. of Supv. 9-5-39; Min. Vol. 253, Page Copied by Hilliker Sept. 21, 1939; compared by Stephens

PLATTED ON INDEX MAP NO.

S/ BY

PLATTED ON CADASTRAL MAP NO. 1868 225 BY Drown 11-30-39 78 BY Hubbard 1-12-40 PLATTED ON ASSESSOR'S BOOK NO. Jumball CROSS REFERENCED BY Rockhold - 11-13-39 CHECKED BY

Recorded in Book 16899 Page 127 Official Records Sept.13, 1939 Grantor: Agness M. Rowell: Agnes M. Rowell; (widow)
(E.M.Richbourg, Subscribing witness)

Grantee: County of Los Angeles
Nature of Conveyance: Road Deed
Date of Conveyance: July 7, 1939

Consideration: -

Granted for: NINTH STREET
Road District: 508
Search No. 4 - 2

C.S. Map No.

The southerly 30 feet of Lot 4, Block 23, of Description: The Town of Lancaster, as shown on map recorded in Book 5, pages 470 and 471, Hiscellaneous Records of the County of Los Angeles.

To be known as NINTH STREET.

Description approved 8-24-39 by F. S. Dodds, Deputy Form approved by W. B. McKesson, Deputy Accepted by Bd. of Supv. Sept. 5, 1939; Min. Vol. 253 Page - Copied by Hilliker Sept. 21, 1939; compared by Stephens 70 BY Woodley 1-17-40 PLATTED ON INDEX MAP NO. BY

PLATTED ON CADASTRAL MAP NO. PLATTED ON ASSESSOR'S BOOK NO.

73 BY Hubbard 2-23-40

Kniebold cross referenced by Rockhold 11-13-39 CHECKED BY

E-32

Recorded in Book 16837 Page 371 Official Records Sept. 13, 1939

Grantors: Phyllis Kohlmeier and Ralph Kohlmeier

Grantee: County of Los Angeles Nature of Conveyance: Road Deed Date of Conveyance: March 29, 1939

Consideration:

LOBO CANYON ROAD Granted for:

503 Road District: Search No.: 1

C.S.B-1296

C.S. Map No.

That portion of Lot 4, Section 6, Township 1 South, R. 18 W., S.B.M.; Description:

and those portions of the parcels of land in the south half of the southwest quarter of fractional Section 31 T. 1 N., R. 18 W., S.E.M., described in deeds to Ralph Kohlmeier (also known as Ralph M. Kohlmeier) et ux, recorded in Book 14082, page 180, and in Book 15126, page 259, both Official Records of said county, all within a strip of land 40 feet wide, lying 20 feet on each side of the following described center line:

Beginning at a point in the westerly line of said last mentioned section which is North 0°07'10" West thereon 186.58 feet from the southwesterly corner of said last mentioned section; thence North 85°33'40" East 144.64 feet to the beginning of a curve concave to the south, tangent to said last mentioned according to the south, tangent to said last mentioned according to the south, tangent to said last mentioned according to the south, tangent to said last mentioned according to the south, tangent to said last mentioned according to the south, tangent to said last mentioned according to the south, tangent to said last mentioned according to the south section the south said last mentioned according to the south section the south section the south section the south section to the south section the section that the section that the section the section the section the section the section that the section the section the section that the section the section the section that the section the section that the section the sect ed course, and having a radius of 300 feet; thence easterly along said curve 154.29 feet; thence South 64°58'20" East 147.24 feet to the beginning of a curve concave to the north, tangent to said last mentioned course, and having a radius of 1000 feet; thence easterly along said last mentioned curve 26359 feet; thence South 80°04'30" East 157.40 feet to the beginning of a curve concave to the north, tangent to said last mentioned course, and having a radius of 300 feet; thence easterly along said last mentioned curve 221.59 feet; thence North 57° 32'50" East 349.32 feet to the beginning of a curve concave to the south, tangent to said last mentioned course, and having a radius of 700 feet; thence easterly along said last mening a radius of 700 feet; thence easterly along said last mentioned curve 473.69 feet; thence South 83°40'50" East 221.92 feet to the beginning of a curve concave to the north, tangent to said last mentioned course, and having a radius of 1000 feet; thence easterly along said last mentioned curve 414.76 feet; thence N. 72°33'20" E. 455.69 feet.

The southerly line of said strip of land, at the beginning thereof, shall be prolonged westerly to above mentioned west-

thereof, shall be prolonged westerly to above mentioned west-

erly line.

To be known as LOBO CAMYON ROAD. Description approved 8-24-39 by F. S. Dodds, Deputy Form approved by W. B. McKesson, Deputy
Accepted by Bd. of Supv. Sept. 5, 1939; Min. Vol. 253, Page Copied by Hilliker Sept. 22, 1939; compared by Stephens

PLATTED ON INDEX MAP NO.

19 BY K.H. Brown 11-16-39

PLATTED ON CADASTRAL HAP NO.

BY

PLATTED ON ASSESSOR'S BOOK NO. 800

BY MOORE 3-29,40

J. Wilson CHECKED BY

CROSS REFERENCED BY Fockhold 11-1-39

Recorded in Book 16921 Page 51 Official Records Sept. 13, 1939 Edmund P. Gutsch, also known as Edmund Gutsch, and Caroline E. Gutsch, also known as Carolina Gutsch, Tade Friese and Luci-Mae Friese (Mrs.) Grantor:

County of Los Angeles Grantee: Nature of Conveyance: Road Deed June 21, 1939 Date of Conveyance:

C.5.B-1296

Consideration:

Granted for: LOBO CANYON ROAD Road District: 503

COMPLETE AS TO SIGNATURES

Search No. 1 - 9 to 14

C. S. Map No.

That portion of Lot 2, fractional Section 32, Description: Township 1 North, Range 18 West, S.B.M., within a strip of land 40 feet wide, lying 20 feet on each side of the following described center line:

Beginning at a point which is South 61°31'00" West 52.47 feet

from a point in the westerly line of said section that is North 0°01'10" East thereon 1600.57 feet from the southwesterly corner O'01'10" East thereon 1600.57 feet from the southwesterly corner of said section; thence easterly along a curve concave to the south, tangent to said course of South 61°31'00" West, and having a radius of 500 feet, a distance of 170.02 feet; thence North 81°00'00" East 480.60 feet to the beginning of a curve concave to the northwest, tangent to said last mentioned course, and having a radius of 200 feet; thence northeasterly along said last mentioned curve 161.55 feet; thence North 34°43'05" East 0.12 feet to a point in the westerly line of Lot 6, Tract No. 2804, as shown on map reported in Book 33, page 95, of Maps, records of said county, which point is North 21°04'00" West along said westerly line 68.73 feet from corner Marked "L.V.-3" as shown on said last mentioned map; thence continuing North 34°43'05" East 50 feet.

To be known as LOBO CANYON ROAD.

Description approved 8-24-39 by F. S. Dodds, Deputy

Description approved 8-24-39 by F. S. Dodds, Deputy Form approved by W. B. McKesson, Deputy Accepted by Bd. of Sup. 9-5-39; Min.Vol.253, Page -Copied by G. Cowan Sept. 22, 1939; compared by Stephens.

PLATTED ON INDEX MAP NO.

19 BY V.H. Brown 11-16-39

PLATTED ON CADASTRAL MAP NO.

BY

PLATTED ON ASSESSOR'S BOOK NO. 800

BY Moore 3-29-40

CHECKED BY JWISON

CROSS REFERENCED BY Rockhold 11-1-39

Recorded in Book 16936 Page 10 Official Records Sept. 13, 1939

Pauline Towers Grantor:

County of Los Angeles Nature of Conveyance: Road Deed Date of Conveyance: August 3, 1939

Consideration:

C.5.8947

Road District: 103
Search No.

Search No. 1 - 6

C. S. Map No.

That portion of Lot 6, Tract No. 3315, as shown on map recorded in Book 36, page 22, of Maps, records Description: of the County of Los Angeles, whithin the following described boundaries:

Beginning at a point in the westerly line of said lot which is southerly thereon 51.50 feet from the northwesterly corner of said lot; thence southerly along said westerly line 100 feet; thence easterly parallel with the northerly line of said lot, 25 feet; thence northerly parallel with said westerly line to a line parallel with said northerly line and passing through the point of beginning; thence westerly in a direct line to said point of beginning.

To be known as EARLE STREET. Description approved 8-24-39 by F. S. Dodds, Deputy Form approved by W. B. McKesson, Deputy Accepted by Bd. of Sup. 9-5-39; Min. Vol. 253, Page -

Copied by G. Cowan Sept. 22, 1939; compared by Stephens.

PLATTED ON INDEX MAP NO. 44 BY Woodley

BY Drown 10-10-39 PLATTED ON CADASTRAL MAP NO. ___ 138 B261

BY Ka Rouch 4-17-40 PLATTED ON ASSESSOR'S BOOK NO. 99

CHECKED BY Kunball CROSS REFERENCED BY Rockhold 11-1-39

Recorded in Book 16936 Page 10 Official Records Sept. 13, 1939 First Trust and Savings Bank of Pasadena, a corporation

Grantee: County of Los Angeles
Nature of Conveyance: Road Deed
Date of Conveyance: July 10, 1939

Consideration:

Granted for: CARMELO AVENUE
Road District: 509
Search No. 1 - 2B C. S. Map No. 8894

Those portions of the Santa Anita Ramcho as shown Description: on map recorded in Book 1, pages 97 and 98, of Patents, records of the County of Los Angeles, which lie within the easterly 25 feet of Parcels 10, 12, and 18, as shown on map in Book 16, page 50, of Record of Surveys, on file in the office of the Recorder of said County, and within the westerly 25 feet of Parcel 25 as shown on said last montioned feet of Parcel 25 as shown on said last mentioned

To be known as Carmelo Avenue. Description approved 8-24-39 by F. S. Dodds, Deputy Form approved by W. B. McKesson, Deputy Accepted by Bd. of Sup. 9-5-39; Min. Vol. 253, Page -Copied by G. Cowan Sept. 22, 1939; compared by Stephens.

PLATTED ON INDEX MAP NO.

44 BY Woodley 11-14-39

PLATTED ON CADASTRAL MAP NO.

302 BY Ka Ranche 1-3-40 PLATTED ON ASSESSOR'S BOOK NO.

Knistall CHECKED BY CROSS REFERENCED BY Rockhold 11-21-39

Recorded in Book 16872 Page 130 Official Records Sept. 13, 1939 Grantor: Ethel F. T. Smith.

Grantee: County of Los Angeles
Nature of Conveyance: Road Deed Date of Conveyance: July 19, 1939

Consideration:

ALAMEDA STREET Granted for:

Road District: Search No. 18 - 10 C. S. Map No.

The northeasterly 10 feet of Lots 1, 2, and 3, Description: Tract No. 2723, as shown on map recorded in Book 27, page 84, of Maps, records of the County of Los Angeles.

To be known as ALAMEDA STREET. Description approved 8-24-39 by F. S. Dodds, Deputy Form approved by W. B. McKesson, Deputy Accepted by Bd. of Sup. 9-5-39; Min.Vol.253, Page - Copied by G. Cowan Sept. 22, 1939; compared by Stephens.

PLATTED ON INDEX MAP NO.

33 BY

PLATTED ON CADASTRAL MAP NO.

PLATTED ON ASSESSOR'S BOOK NO. . 494 BY

Knie (soll) CHECKED BY CROSS REFERENCED BY Rockhold

Recorded in Book 16932 Page 20 Official Records Sept. 13, 1939 First Trust and Savings Bank of Pasadena, a corporation

Grantee: County of Los Angeles Nature of Conveyance: Road Deed Date of Conveyance: July 6, 1939

Consideration:

CARMELO AVENUE Granted for:

Road District: 509 Search No.: 1 - 2A

C. S. Map No.: Description:

Those portions of the Santa Anita Rancho as shown on map recorded in Book 1, pages 97 and 93, of Patents, records of the County of Los Angeles which lie within the easterly 25 feet of Parcels 7, 11, 13, 16 and 19, as shown on map in Book 16, page 50, of Records of Surveys, on file in the office of the Recorder of said County, and within the westerly 25 feet of Parcels 4, 20, 22 and 32 as shown on said last mentioned map.

To be known as Carmelo Avenue. Description approved 8-24-39 by F. S. Dodds, Deputy Form approved by W. B. McKesson, Deputy
Accepted by Bd. of Supv. Sept.5, 1939; Min.Vol. 253 Page -Accepted by Bd. of Supv. Sept. 5, 1939; Min. Vol. 253 Pag Copied by Hilliker Sept. 22, 1939; compared by Stephens

PLATTED ON INDEX MAP NO.

44 BY Woodley 11-14-39

PLATTED ON CADASTRAL MAP NO.

PLATTED ON ASSESSOR'S BOOK NO. 302 BY Ra Rouche 1-3-40 Minhall CHECKED BY CROSS REFERENCED BY Rockhold 11-21-39

Recorded in Book 16877 Page 232 Official RecordsSept. 14, 1939,

Grantor: City of Los Angeles
Grantee: Los Angeles City School District of Los Angeles County
Nature of Conveyance: Grant Deed

Date of Conveyance: August 30, 1939

Consideration: \$10.00

Granted for: That portion of Lots 7 and 8 of Farmdale Tract, as per map recorded in Book 4, Page 37 of Maps, in the office of the County Recorder of said County, described as follows:

Beginning at the Northwesterly corner of said Lot 7; thence North 89°43'35" East along the Northerly line of said Lot 7 a distance of 244.02 feet to a point in the Northwesterly line of Eastern Avenue as said Northwesterly line is described in Case No. 328,257 of the Superior Court of the State of California in and for the County of Los Angeles (the final judgment had in said case is recorded in Book 12847, page 319, Official Records of said County); thence Southwesterly along said Northwesterly line of Eastern Avenue, the same being a curve having a radius of 1399.20 feet a distance of 157.47 feet; thence Northwesterly along a curve concave to the Southwest, tangent at its point of beginning to said Northwesterly line of Eastern Avenue, and having a radius of 20 feet an arc distance of 30.85 feet; thence North 58 09 13 West and tangent to said last mentioned curve a distance of 130.28 feet; thence Northwesterly along a curve concave to the Northeast tangent to said last mentioned course and having a radius of 170 feet an arc distance of 52.82 feet to the point of beginning.
SUBJECT TO: 1. General and Special taxes for the fiscal

year 1939-40, a lien not yet payable.

2. Conditions, restrictions, reservations, easements, rights and rights of way of record.

Accepted by Board of Education Sept. 11, 1939

Copied by G. Cowan Sept. 22, 1939; compared by Stephens.

PLATTED ON INDEX MAP NO. 804

BY H.B.R.

PLATTED ON CADASTRAL MAP NO.

BY

PLATTED ON ASSESSOR'S BOOK NO. 538 . KBY Smight 40

CHECKED BY Kumball CROSS REFERENCED BY Rockhold 10-6-39

Recorded in Book 16901, Page 143 Official Records Sept. 15, 1939 Grantor: H. L. Byram, as Tax Collector of the County of Los Angeles

Palmdale Irrigation District Nature of Conveyance: Grant Deed Date of Conveyance: - August 31, 1939

Consideration: -

Granted for:

Description: Lot 19, Block 16; 4.70 Acs being (Ex of Rd) Lot 21; 4.70

Acs being (Ex of Rd) Lot 22; 4.67 Acs being (Ex of Rd) Lot 23;

4.64 Acs being (Ex of Rd) Lot 24; 4.60 Acs being (Ex of Rd) Lot 25; 4.79 Acs being (Ex of Rd) Lot 49; 4.78 Acs being (Ex of Rd)

Lot 50; 4.84 ± Acs being that part extending N from a line parallel to and dist N 300 ft from S line of Olive St prolonged W to a line drawn E at R/A from a point in W line of Lot 57 S 147.67 ft from NW cor sd lot of Lot 57, in Town and Suburbs of Palmdale. As per Bk. 52 P. 55-56 of Misc. Records of Los

Paimdale. As per Bk. 52 P. 55-56 of Misc. Records of Los Angeles County.

-- S. 25 ft of Lot 13, Block A. Except part redeemed under Sec. 3518 P.C. as follows: W. 50 ft of Sly 25 ft of Lot 13, Block A; Lots 14 and 15, Block A; Lot 11, Block C; Lots 14, 15 and 16, Block D, in Tract No. 2258. As per Bk. 23 P. 74 of Maps, Records of Los Angeles County.

-- Lots 13, 17 and 18, in Tract No. 7670. As per Bk. 114 P. 28 to 30 of Maps, Records of Los Angeles County.

-- Lots 1,2 and 3; 14.81 Acs com 326.57 ft S from NE cor of Lot 4 th S 326.57 ft th S 39°38' W 1308.98 ft th N 653.14 ft th N 89° 38' E. 666.88 ft th S 326.57 ft th E to beg. Part of Lot 4; Lots 24,25, 26, 27, 28, 29, 30 and 31, in Tract No. 7672. As per Bk. 120 P. 72-73 of Maps Records of Los Angeles County.

Angeles County.

Angeles County.

-- Lots 2 and 3; Lot 4. Ex. that part redeemed under Sec. 3818 P.C. as follows: N 4.52 Acs of Lot 4; Lots 5, 6, 7, 8; 10, 11 and 12; Lot 13. Except part redeemed under Sec. 3818 P.C. as follows: N. 2 of Lot 13; Lots 14; 15; 16, 17, 18 and 20; Lot 24. Except part redeemed under Section 3818 P.C. as follows: Lot com at SE cor of Lot 24 th N 330 ft th W and parallel to S line of sd lot 330 ft to S line of sd lot th E 264 ft to beg. Part of Lot 24; Lots 25, 20, 27, 28, 32, 36, 37, 39, 40, 42, 44, 45, 46, 47, 48 and 49; W 4.84 acs of Lot 51, in Tract No. 7682. As per Bk. 120 P. 74-75 of Maps Records of Los Angeles County. Angeles County.

Angeles County.

-- (Ex of Rd) Lot 5; (Ex of Rd) Lot 11, in Palmdale Colony
Lands in Sec 19 Ton R11W. As per Bk. 11 P. 11-12 of Misc.

Records of Los Angeles County.

-- Lots 3 and 4, in Palmdale Colony Lands in Sec 29 Ton R11W.

As per Bk. 11 P. 11-12 of Misc. Records of Los Angeles County.

-- 9.52 Acs being (Ex of Rd) Lot 5; 9.54 Acs being (Ex of Rd)
Lot 6, in Sub of N = of Sec 35 Ton R12W. As per Bk. 60 P. 79
of Misc. Records of Los Angeles County.

-- 4.85 Acs com 415.81 ft E from SE cor of Pine St and Meder
Rd th E 222.90 ft with a uniform depth of 947.08 ft S.

Part of N = of NW+ of Sec 36 Ton R12W.

-- 4.85 Acs com 638.71 ft E from SE cor of Pine St and Meder

4.85 Acs com 638.71 ft E from SE cor of Pine St and Meder

149 Rd th E 222.91 ft with a uniform depth of 947.08 ft S. Part of N 1 of NW4 of Sec 36 T6N R 12W.

-- 4.85 Acs com 861.62 ft E from SE cor of Pine St and Meder Rd th E 222.90 ft with a uniform depth of 947.08 ft S. Part of N 1 of NW4 of Sec 36 T6N R12W.

-- 53.69 Acs com 1084.52 ft E from SE cor of Pine St & Meder Rd th E 1525.48 ft th S 1290 ft th W 2610 ft th N 342.92 ft th E 1084.52 ft th N 947.08 ft to beg.

Part of N 1 of NW4 of Sec 36 T6N R12W.

Accepted by Plamdale Irrigation District September 6, 1939 Copied by Hilliker Sept. 25. 1939; compared by Stephens. Copied by Hilliker Sept. 25, 1939; compared by Stephens. PLATTED OF INDEX MAP NO. 65 % BY H.B.R. PLATTED ON CADASTRAL MAP NO. 173 oK -- Kimball 4-23-40 487 OK BY Moore 3-13-40 PLATTED ON ASSESSOR'S BOOK NO. CHECKED BY Linkal 467 CROSS REFERENCED BY Rockhold 10-6-39 Recorded in Book 16910 Page 138 Official Records Sept. 16, 1939 Charles Tabachnick and Lina Tabachnick, also known as Lena Tabachnick Grantee: <u>State of California</u> Nature of Conveyance: Grant Deed C.S.B-1291 Date of Conveyance: September 8, 1939 Consideration: \$10.00 Granted for State Highway

Description: That portion of Lot 14 of Tract No. 6144, as per
map recorded in Book 66, page 29 et seq., of Maps in the office of the County Recorder of said County, described as follows: along the northerly line of said Lot to the northeasterly corner of said Lot; thence Southerly along the easterly line of said Lot, 68.00 feet; thence Westerly in a direct line to a point on the westerly line of said Lot, distant thereon, Southerly, 68.22 feet from the said point of beginning; thence Northerly along the said westerly line of said Lot, 68.22 feet to the point of beginning.

It is understood that the intention of the grantee of the land bereby conveyed in fee is to construct and maintain thereon a

Beginning at the Northwesterly corner of said Lot; thence Easterly,

hereby conveyed in fee is to construct and maintain thereon a State Highway and appurtenances thereto, and said highway is to be divided by a central dividing strip and the grantors waive any and all claims for compensation therefor.

The undersigned grantors hereby grant all rights of ingress to or egress from their remaining property over or across the southerly boundary of the lands hereby conveyed.

Accepted by State of California Sept. 11, 1939 Copied by G. Cowam Sept. 26, 1939; compared by Stephens.

PLATTED ON INDEX MAP NO.

7 BY V.H. Brown 12-14-39

erris encoractrumentation (Alexandrica Colores Colores Colores Colores Colores Colores Colores Colores Colores

PLATTED ON CADASTRAL MAP NO. 17:25:229

PLATTED ON ASSESSOR'S BOOK NO. 433 OK BY Long land 1-5-40 CHECKED BY Kinball CROSS REFERENCED BY Rockhold 10-3-39

Recorded in Book 16850 Page 317 Official Records Sept. 16, 1939 Grantor: Clyde Sheppard and Ola B. Sheppard Grantee: State of Colifornia

State of California

Nature of Conveyance: Highway Deed Date of Conveyance: August 25, 1939

C.S.B-1515-1

Consideration: \$1.00
Granted for: Public Highway
Description: ** strip of land 25 feet wide, being the East 25 feet
of the North 100 feet of Lot 5, of Tract No. 1201, as

shown on map thereof recorded in Book 17 at page 181 of Maps, in the office of the County Recorder of said Los Angeles County.

It is understood that the State of California may, at its option, divide said public highway by the construction of a central dividing strip and the undersigned hereby consent to same.

Said right of way above described consists of 0.057 acre more or less.

Accepted by State of California Sept. 11, 1939 Copied by G. Cowan Sept. 26, 1939; compared by Stephens.

PLATTED ON INDEX MAP NO.

55 BY V.H. Brown 11-29-39

PLATTED ON CADASTRAL MAP NO.

BY

PLATTED ON ASSESSOR'S BOOK NO. 566

J. Wilson CROSS REFERENCED BY Rockhold 12-4-39 CHECKED BY

Recorded in Book 16829 Page 302 Official Records Sept.16,1939

Grantor: Joseph F. Hughes and Olga E. Hughes Grantee: State of California
Nature of Conveyance: Highway Deed
Date of Conveyance: August 27, 1939

C.S.B-1515-1

\$1.00 Consideration:

Public Highway Granted for:

A strip of land 25 feet wide, being the East 25 feet of the North 100 feet of the South 407.09 feet of Lot 5 of Tract No. 1201, Description: as shown on map thereof recorded in Book 17 at page 181 of Maps, in the office of the County Recorder of said Los Angeles County.

It is understood that the State of California may, at its option, divide said public highway by the construction of a central dividing strip and the undersigned hereby consent to same.

Said right of way above described consists of 0.057 acre more or less.

Accepted by State of California Sept. 15, 1939 Copied by G. Cowan Sept. 26, 1939; compared by Stephens.

PLATTED ON INDEX MAP NO.

55 BY V.H. Brown 11-29-39

PLATTED ON CADASTRAL MAP NO.

BY

PLATTED ON ASSESSOR'S BOOK NO. 566

BY

CHECKED BY & WISON

CROSS REFERENCED BY Rockhold 12-4-39

Recorded in Book 16909 Page 116 Official Records Sept.16,1939

Waureth A. Requa and Ida G. Requa Grantor:

State of California

Nature of Conveyance: Grant Deed

C.F. 2100

Date of Conveyance: September 5, 1939

\$10.00 Consideration:

Granted for:

Lot 5 in Block 135 of Tract No. 5609, per map Description: in Book 76, pages 68 to 71 inclusive, of Maps, records of Los Angeles County.

Accepted by State of California Sept. 11, 1939

Copied by G. Cowan Sept. 26, 1939; compared by Stephens.

PLATTED ON INDEX MAP NO.

V.H. Brown 9-28-39 2/ BY

PLATTED ON CADASTRAL MAP NO.

544 BY La Rouche 1-8-40 PLATTED ON ASSESSOR'S BOOK NO.

Simball CHECKED BY CROSS REFERENCED BY Rockhold 10-5-39 Recorded in Book 16948 Page 5 Official Records Sept. 15, 1939

L. A. Decomposed Granite Co., a corporation

Grantee: County of Los Angeles
Nature of Conveyance: Road Deed
Date of Conveyance: August 21, 1939 COMPLETE AS TO SIGNATURES

Consideration:

Granted for: FLORENCE AVENUE C.S.B-158-2

C.S.B-1524

Road District: Search No. 16 - 5

C. S. Map No.

That portion of Lot 12, I. Heyman Tract, as shown on map recorded in Book 7, page 249, of Deeds, Description: records of the County of Los Angeles, which lies within the northerly 25 feet of Parcel 8, as shown on map in Book 42, page 3, of Record of Surveys, on file in the office of the Recorder of said county.

To be known as FLORENCE AVENUE. Description approved 9-1-39 by F. S. Dodds, Deputy Form approved by W. B. McKesson, Deputy Accepted by Bd. of Sup. 9-12-39; Min. Vol. 253, Page -Copied by G. Cowan Sept. 25, 1939; compared by Stephens.

PLATTED ON INDEX MAP NO. 36 BY Woodley 10-24-39

PLATTED ON CADASTRAL MAP NO. 998237 BY Drown 11-30-39

PLATTED ON ASSESSOR'S BOOK NO. 3/4 BY MOOre 2-5-40

CHECKED BY Juntal CROSS REFERENCED BY Rockhold 11-14-39

Recorded in Book 16811 Page 358 Official Records Sept. 15, 1939 William D. Lunsford and Lelia W. Lunsford Grantor:

County of Los Angeles Nature of Conveyance: Road Deed Date of Conveyance: July 18, 1939

Consideration:

LITTLE TUJUNGA ROAD Granted for:

Road District: 502

Search No. 6 - 2

C. S. Map No. Description:

That portion of the east half of the northwest quarter, and that portion of the northwest quarter of the southwest quarter of the northeast quarter, all in Section 17, Township 3 North, Range 14 West, S.B.M., within a strip of land 60 feet wide, lying 30 feet on each side of the following described center line:

Beginning at the easterly terminus of the course of South 83°25°

Fast 260 10 feet in the center line of Little Tuiunga Road as

50" East 260.10 feet in the center line of Little Tujunga Road as described in deed recorded in Book 7284, page 123, Official Records of said county; thence North 83°25'50" West 260.10 feet along said center line to the beginning of a curve concave to the northeast and having a radius of 100 feet; thence northwesterly along said curve 129.40 feet; thence North 9°17'15" West 148.44 feet to the beginning of a curve concave to the east and having a radius of 250 feet thence northerly along said last mentioned curve 115.40 feet; thence North 1709'35" East 297.99 feet to the beginning of a curve concave to the southwest and having a radius of 200 feet; thence northwesterly along said last mentioned curve 357.83 feet; thence North 85°21'00" West 51.04 feet to the beginning of a curve concave to the southeast and having a radius of 500 feet; thence southwesterly along said last mentioned curve 536.54 feet; thence South 33° 10'00" West 177 40 feet to the baring of the south 33° 10'00" West 177 40 feet to the baring of the south 33° 10'00" West 177 40 feet to the baring of the south 33° 10'00" West 177 40 feet to the baring of the south 33° 10'00" West 177 40 feet to the baring of the south 33° 10'00" West 177 40 feet to the baring of the south 33° 10'00" West 177 40 feet to the baring of the south 33° 10'00" West 177 40 feet to the baring of the south 33° 10'00" West 177 40 feet to the beginning of the south 33° 10'00" West 177 40 feet to the beginning of the south 33° 10'00" West 177 40 feet to the beginning of the south 33° 10'00" West 177 40 feet to the beginning of the south 33° 10'00" West 177 40 feet to the beginning of the south 33° 10'00" West 177 40 feet to the beginning of the south 33° 10'00" West 177 40 feet to the beginning of the south 33° 10'00" West 177 40 feet to the beginning of the south 33° 10'00" West 177 40 feet to the beginning of the south 33° 10'00" West 177 40 feet to the beginning of the south 30° 10'00" West 177 40 feet to the beginning of the south 30° 10'00" West 177 40 feet to the south 30° 10'00" West 177 40 feet to the south 30° 10'00" West 177 40 feet to the south 30° 10'00" West 177 40 feet to the south 30° 10'00" West 177 40 feet to the south 30° 10'00" West 177 40 feet to the south 30° 10'00" West 177 40 feet to the south 30° 10'00" West 177 40 feet to the south 30° 10'00" West 177 40 feet to the south 30° 10'00" West 177 40 feet to the south 30° 10'00" West 177 40 feet to the south 30° 10'00" West 177 40 feet to the south 30° 10'00" West 177 40° 10'00" West 177 40 feet to the south 30° 10'00" West 177 40 feet to the south 30° 10'00" West 177 40 feet to the south 30° 10'00" West 177 40 feet to the south 30° 10'00" West 177 40 feet t 10:00" West 137.48 feet to the beginning of a curve concave to the northwest and having a radius of 350 feet; thence southwesterly along said last mentioned curve 247.26 feet; thence South 73°38'40" West 2.60 feet to the beginning of a curve concave to the north and having a radius of 200 feet; thence westerly along said last mentioned curve 101.27 feet; thence N. 77°20'40" W. 328.11 feet to the beginning of a curve concave to the northwest and having a radius of 100 feet; thence northwesterly along said last a radius of 100 feet; thence northwesterly along said last mentioned curve 166.82 feet; thence North 18014'15" East 101.01 feet to the beginning of a curve concave to the southwest and having a radius of 250 feet; thence northwesterly along said last mentioned curve 482.77 feet; thence South 87°35'40" West 110.96 feetto the beginning of a curve concave to the southeast and having a radius of 200 feet; thence southwesterly along said last mentioned curve 222.39 feet; thence South 23°53'00" West 143.06 feet to the beginning of a curve concave to the north and having a radius of 140 feet; thence westerly along said last mentioned curve 346.13 feet; thence North 1427'40" West 197.71 feet to the beginning of a curve concave to the southwest and having a radius of 225 feet; thence northwesterly along said last mentioned curve 198.09 feet; thence North 64°54'20" West 100 feet.

All curves are tangent to the straight lines which they join.

Excepting from said strip of land that portion thereof

within above mentioned Little Tujunga Road, not heretofore vacated.

To be known as Little Tujunga Road.

Description approved 9-8-39 by F. W. Haskell, Deputy

Form approved by W. B. McKesson, Deputy

Accepted by Bd. of Sup. 9-12-39; Min.Vol.253, Page
Copied by G. Cowan Sept. 25, 1939; compared by Stephens.

PLATTED ON INDEX MAP NO.

16 BY V.H. Brown 10-27-39

PLATTED ON CADASTRAL MAP NO.

PLATTED ON ASSESSOR'S BOOK NO. 175

BY Moore 3-4-40

Kniball CROSS REFERENCED BY Rockhold 11-30-37 CHECKED BY

Recorded in Book 16894 Page 151 Official Records Sept. 15, 1939 Stella-Harold Development Company, acorporation

Grantee: County of Los Angeles Nature of Conveyance: Road Deed Date of Conveyance: July 14, 1939

C.S.B-1524

Consideration:

LITTLE TUJUNGA ROAD Granted for:

502 Road District:

Search No. 6 - 2 - C C. S. Map No. 8948-2

That portion of that certain parcel of land in the east half of the northwest quarter of Section 17, Township 3 North, Range 14 West, S.B.M., conveyed to Stella-Harold Development Company, by deed Description: recorded in Book 16065, page 30, Official Records of the County of Los Angeles, within a strip of land 60 feet wide lying 30 feet on each side of

the following described center line: Beginning at the northerly terminus of the course of South 18°14'15" West 114.98 feet in the center line of Little Tujunga Road as described in deed recorded in Book 7284, page 123, Official Records of said county; said point of beginning being the beginning of a curve concave to the southwest, tangent to said course, and having a radius of 250 feet; thence northwesterly along said curve 482.77 feet; thence South 87°35'40" West 110.96 feet to the beginning of a curve concave to the southeast and beginning of a curve concave to the southeast and having a radius of 200 feet; thence southwesterly along said last mentioned curve 222.39 feet; thence South 23°53'00" West 143.06 feet to the beginning of a curve concave to the north and having a radius of 140 feet; thence westerly along said last mentioned curve 346.13 feet; thence North 14°27'40" West 197.71 feet to the beginning of a curve concave to the southwest and having a radius of 225 feet; thence northwesterly along said having a radius of 225 feet; thence northwesterly along said last mentioned curve 198.09 feet; thence North 64°54'20" West 100 feet.

All curves are tangent to the straight lines which they join. To be known as LITTLE TUJUNGA ROAD.

Description approved 9-8-39 by F. W. Haskell, Deputy
Form approved by W. B. McKesson, Deputy
Accepted by Bd. of Sup. 9-12-39; Min.Vol.253, Page Copied by G. Cowan Sept. 25, 1939; compared by Stephens.
E-32

PLATTED ON CADASTRAL MAP NO.

BY

PLATTED ON ASSESSOR'S BOOK NO. 175 OK BY MOORE 3-4-40

Kunfell CROSS REFERENCED BY Rockhold 11-30-39 CHECKED BY

Recorded in Book 16837 Page 392 Official Records Sept. 15, 1939

Grantor: Floyd Covell

Grantee: County of Los Angeles
Nature of Conveyance: Road Deed
Date of Conveyance: July 28, 1939

C.S.B-1524

Consideration:

Granted for: LITTLE TUJUNGA ROAD Road District: 502

Search No. 6 - 2B

C. S. Mp No.

Description:

That portion of that certain parcel of land in the east half of the northwest quarter of Section 17, Township 3 North, Range 14 West, S.B.M., conveyed to Floyd Covell, by deed recorded in Book 12352, page 304, Official Records of the County of Los Angeles, within a strip of land 60 feet wide lying 30 feet on

each side of the following described center line:
Beginning at the northerly terminus of the course of South
18°14'15" West 114.98 feet in the center line of Little Tujunga Road as described in deed recorded in Book 7284, page 123, Official Records of said county; said point of beginning being the beginning of a curve concave to the southwest, tangent to said course, and having a radius of 250 feet; thence northwesterly along said curve 482.77 feet; thence South 87°35'40" west 110.96 feet to the beginning of a curve concave to the southeast and having a radius of 200 feet; thence southwesterly along said last mentioned curve 222.39 feet; thence South 23°53'00" West 143.06 feet to the beginning of a curve concave to the north and having a radius of 140 feet; thence westerly along said last mentioned curve 346.13 feet; thence North 14°27'40" West 197.71 feet to the beginning of a curve concave to the southwest and having a radius of 225 feet; thence northwesterly along said last mentioned curve 198.09 feet; thence North 64°54'20" West 100 feet. ning of a curve concave to the southeast and having a radius of 200

All curves are tangent to the straight lines which they join. To be known as LITTLE TUJUNGA ROAD.

Description approved 9-8-39 by F. W. Haskell, Deputy Form approved by W. B. Mc Kesson, Deputy Accepted by Bd. of Sup. 9-12-39; Min. Vol. 253, Page - Copied by G. Cowan Sept. 25, 1939; compared by Stephens.

PLATTED ON INDEX MAP NO.

16 BY V.H. Brown 10-27-39

PLATTED ON CADASTRAL MAP NO.

BY

PLATTED ON ASSESSOR'S BOOK NO. 175 OK BY MOORE 3-9-40

CHECKED BY Juin ball Rochhold 11-30-39 CROSS REFERENCED BY

Recorded in Book 16811 Page 367 Official Records Sept. 15, 1939 Grantor: L. A. Decomposed Granite Co., a corporation Grantee. County of Log Angelog

Grantee: County of Los Angeles Nature of Conveyance: Road Deed

COMPLETE AS TO SIGNATURES Date of Conveyance: August 21, 1939

Consideration:

Granted for: <u>LIVE OAK STREET</u> Road District: 114

2

Search No. 1 -

C. S. Map No. Description: That portion of Lot 12 of the I. Heyman Tract, as shown on map recorded in Book 7, page 249, of Deeds, 32 E-31

records of the County of Los Angeles, which lies within the southerly 30 feet of Parcel 4, as shown on map in Book 42, page 3, of Record of Surveys, on file in the office of the Recorder of said County.

To be known as LIVE OAK STREET.

Description approved 9-1-39 by F. S. Dodds, Deputy Form approved by W. B. McKesson, Deputy
Accepted by Bd. of Sup. 9-12-39; Min. Vol. 253, Page Copied by G. Cowan Sept. 25, 1939; compared by Stephens.

36 BY Woodley 10-24-39 PLATTED ON INDEX MAP NO.

PLATTED ON CADASTRAL MAP NO. 99 B237 BY Drown 11-30-39

BY MOORE 2-2-40 PLATTED ON ASSESSOR'S BOOK NO. 3/4

CHECKED BY Kuiball CROSS REFERENCED BY Rockhold 11-13-39

Recorded in Book 16912 Page 111 Official Records Sept. 15, 1939

Hugo M. Kersten and Cecile Weiland Kersten Grantor:

Grantee: Arcadia City School District
Nature of Conveyance: Grant Deed

Date of Conveyance: August 2, 1939

\$10.00 Consideration:

Gran ed for:

Description: Lot 9 in Block 66 portion of Arcadia, Santa Anita
Tract, as per map recorded in Book 15 Page 89 of
Miscellaneous Records of said County.

Accepted by Board of Trustees of Arcadia City School District 7-13-39

Copied by G. Cowan Sept. 25, 1939; compared by Stephens.

PLATTED ON INDEX MAP NO. 45 4

BY H.B.R.

PLATTED ON CADASTRAL MAP NO.

BY

PLATTED ON ASSESSOR'S BOOK NO.

RY

CHECKED BY

CROSS REFERENCED BY Rockhold 10-4-39

Recorded in Book 16936 Page 31 Official Records Sept. 15, 1939 Grantor: Eddy D. Field and Helen Field

Long Beach City School District of Los Angeles County

Nature of Conveyance: Grant Deed
Date of Conveyance: September 1, 1939

Consideration: \$10.00

Granted for:

Lot 104 of Inner Port Tract, City of Long Beach, as per map recorded in Book 24 Page 11 of Maps.

Seneral and special County and City Taxes Description:

SUBJECT TO: 1939-1940

Conditions, restrictions, reservations, easements, rights

and rights ofway of record.
Accepted by Board of Education September 11, 1939 Copied by G. Cowan Sept. 25, 1939; compared by Stephens.

PLATTED ON INDEX MAP NO. 30 0k

BY H.B.R.

PLATTED ON CADASTRAL MAPNO.

PLATTED ON ASSESSOR'S BOOK NO. 732 are BY Mught 3-47-40

CHECKED BY Might

CROSS REFERENCED BY Rockhold 10-4-39

Recorded in Book 16841 Page 350 Official Records Sept. 15, 1939 Montebello Unified School District of L. A. County

County of Los Angeles Grantee:

Nature of Conveyance: Grant of Easement COMPLETE AS TO SIGNATURES
Date of Conveyance: August 24, 1939

Consideration:

FLORENCE AVENUE Granted for:

C.S.B-158-2

Road District: Search No. 16 - 2

C. S. Map No.

Description:

That portion of Lot 12, I. Heyman Tract, as shown on map recorded in Book 7, page 249, of Deeds, records of the County of Los Angeles, which lies within the northerly 25 feet of Parcel 5, as shown on map in Book 42, page 3, of Record of Surveys, on file in the office of the Recorder of said county.

To be known as FLORENCE AVENUE. This dedication and grant is made subject to the condition that the use of the said premises shall be confined exclusively to the purpose herein stated or necessary to the exercise of said purpose, and if at any time in the future after the commencement of said use, the property is no longer used for such purposes, it shall

revert to the grantor and its assigns.

Description approved 9-1-39 by F. S. Dodds, Deputy
Form approved by W. B. McKesson, Deputy
Accepted by Bd. of Sup. 9-12-39; Min.Bk. 253, Page -

Copied by G. Cowan Sept. 25, 1939; compared by Stephens.

PLATTED ON INDEX MAP NO.

36 BY Woodley 10-24-39

PLATTED ON CADASTRAL MAP NO. 998237 BY Drown 11-30-39

PLATTED ON ASSESSOR'S BOOK NO. 3/4 BY Moore 2-5-40

CHECKED BY Juill CROSS REFERENCED BY Rockhold 11-14-39

Recorded in Book 16874 Page 274 Official Records Sept. 16, 1939

Merrill H. Richards and Edith Mae Richards State of California

Grantee:

C.F. 2100

C.F. 2100

Nature of Conveyance: Grant Deed Date of Conveyance: September 1, 1939

\$10.00 Consideration:

Granted for:

Description: Lot 11 in Block 31 of Tract No. 5609, per map recorded in Book 60, pages 34 to 36, inclusive, of Maps, records of Los Angeles County.

Accepted by State of California Sept. 11, 1939
Copied by G. Cowan Sept. 26, 1939; compared by Stephens.

PLATTED ON INDEX MAP NO.

2/BY V.H. Brown 1-31-40

PLATTED ON CADASTRAL MAP NO.

BY

PLATTED ON ASSESSOR'S BOOK NO. _

Kinfall CROSS REFERENCED BY CHECKED BY Rockhold 10-4.39

Recorded in Book 16909 Page 112 Official Records Sept. 16, 1939

Grantor: John F. Keating

Grantee: State of California
Nature of Conveyance: Grant Deed
Date of Conveyance: August 30, 1939

Consideration: \$10.00

Granted for:

Lot 16 in Block 123 of Tract No. 5609 per map recorded in Book 76, pages 68 to 71 inclusive, of Maps, records of Los Angeles County. Description: E-32

Accepted by State of Calif. 9-11-39. Copied by Cowan 9-26-39; compared by Stephens.

PLATTED ON INDEX MAP NO.

21 BY V.H. Brown 1-31-40

PLATTED ON CADASTRAL MAP NO.

BY

PLATTED ON ASSESSOR'S BOOK NO. 544 BY Comple 1-10-40

CHECKED BY Kimball CROSS REFERENCED BY Rockhold 10-4-39

Recorded in Book 16874 Page 273 Official Records Sept. 16, 1939 Grantor: Samuel S. Fife and Norma S. Fife Grantee: State of California
Nature of Conveyance: Grant Deed
Date of Conveyance: September 6, 1939
Consideration: \$\frac{4}{10} \cdot 00

Consideration: \$10.00

Granted for:

Description: Lot 17 in Block 123 of Tract No. 5609, per map recorded in Book 76, pages 68 to 71 inclusive, of Maps, records of Los Angeles County.

Accepted by State of California Sept. 11, 1939
Copied by G. Cowan Sept. 26, 1939; compared by Stephens.

PLATTED ON INDEX MAP NO.

21 BY V. H. Brown 1-31-40

PLATTED ON CADASTRAL MAP NO.

BY

PLATTED ON ASSESSOR'S BOOK NO. 544 BY La Renche 1-10-40

CHECKED BY Kindal CROSS REFERENCED BY Rockhold 10-4-39

Recorded in Book 16913 Page 141 Official Records Sept. 18, 1939

Grantor: Sadie Livermore

Grantee: State of California
Nature of Conveyance: Grant Deed

C.S.B-1514-6

Date of Conveyance: September 8, 1939 Consideration: \$10.00

Granted for:

Description: Lot 4 of Tract No. 568 as shown on map recorded in Book 20 at page 8, of Maps, in the office of the County Recorder of said County.

Accepted by State of California Sept. 11, 1939
Copied by G. Cowan Sept. 26, 1939; compared by Stephens.

PLATTED ON INDEX MAP NO.

8 BY Jugh Quesa 11-27-39.

PLATTED ON CADASTRAL MAP NO.

PLATTED ON ASSESSOR'S BOOK NO.

2 BY Hubbard 12-29-39

Jumbell CROSS REFERENCED BY Rockhold 10-6-39 CHECKED BY

Recorded in Book 16913 Page 142 Official Records Sept. 18, 1939

Grantor: Anna E. Kaniuth

C.S.B-1514-6

Grantee: State of California
Nature of Conveyance: Grant Deed
Date of Conveyance: August 31, 1939

Consideration: \$10.00

Granted for:

Description: Lot 2 of Tract No. 568, as shown on map recorded in Book 20 at page 8 of Maps, in the office of the County Recorder of said County.

Accepted by State of California Sept. 11, 1939
Copied by G.Cowan Sept. 26, 1939; compared by Stephens.

PLATTED ON INDEX MAP NO.

8 By Jucy

PLATTED ON CADASTRAL MAP NO.

PLATTED ON ASSESSOR'S BOOK NO.

2 BY Hubbard 12-29-39

C.S.B-1514-6

Kunball CROSS REFERENCED BY Rockhold 10-6-39 CHECKED BY

Recorded in Book 16924 Page 98 Official Records Sept. 18, 1939

Grantor: Kate Webb

Grantee: <u>State of California</u> Nature of Conveyance: Grant Deed

Date of Conveyance: September 1, 1939

\$10.00 Consideration:

State Highway Granted for:

Description:

Those portions of Lots 13, 14 and 15 in Block 13 of G. W. Morgan's Sycamore Grove Tract, per map thereof recorded in Book 11 at pages 57 and 58 of Miscellaneous

Records of said County, described as a whole as

follows:

Beginning at the most easterly corner of said Lot 13; thence Southwesterly along the southeasterly line of said lots, 152.82 feet to the most southerly corner of said Lot 15; thence Northwesterly along the southwesterly line of said Lot 15, 81.50 feet to a line parallel with and distant 80 feet Northwesterly, measured at right angles from said southeasterly line of said lots; thence Northeasterly along said parallel line, 145.01 feet; thence Northeasterly along a curve, tangent to the last described course, concave Northwesterly, having a radius of 2406.39 feet, an arc distance of 7.81 feet to a point in the northeasterly line of said Lot 13, distant Northwesterly thereon, 81.52 feet from the said point of beginning; thence Southeasterly along said northeasterly line, 81.52 feet to the point of beginning.

It is understood that the intention of the grantee herein is to construct and maintain on the lands hereby conveyed in fee, a State highway and appurtenances thereto.

It is further understood that the remaining property of the grantor herein will abut upon and have access to a service road which will be separated from the main highway with openings between said service road and said main highway only at such points as may be established by public authority.

Accepted by State of California Sept. 11, 1939

Copied by G. Cowan Sept. 26, 1939; compared by Stephens.

PLATTED ON INDEX MAP NO.

8 BY Thugh Coursan 11-27-39.

PLATTED ON CADASTRAL MAP NO.

BY

2 BY Hubbard 1-2-40 PLATTED ON ASSESSOR'S BOOK NO.

Kunball CROSS REFERENCED BY Rockhold 10-6-39

Recorded in Book 16876 Page 263 Official Records Sept. 18, 1939

Grantore: Iona A. Wilson

State of California

Nature of Conveyance: Grant Deed Date of Conveyance: September 2, 1939

C.F. 2084 C.S.B-1514-4

\$10.00 Consideration:

Granted for:

PARCEL 1: - The South 10 feet of Lots 18 and 19 of Description: Sycamore Glen Tract, as per map recorded in Book 10, page 85 of Maps, in the office of the County Recorder

of said County.

The South 100 feet of the West 50 feet of Lot 20 of PARCEL 2: -Sycamore Glen Tract as per map recorded in Book 10, page 85 of Maps, in the office of the County Recorder of said County.

Accepted by State of California Sept. 18, 1939 Copied by G. Cowan Sept. 26, 1939; compared by Stephens.

PLATTED ON INDEX MAP NO.

8 BY High Couran 11-28-39.

PLATTED ON CADASTRAL MAP NO.

43 BY Rockhold 10-6-39 E-32

PLATTED ON ASSESSOR'S BOOK NO.

CHECKED BY J. Wilson CROSS REFERENCED BY

Recorded in Book 16860 Page 292 Official Records Sept. 18, 1939

William G. Towns and Ida V. Towns

State of California

Nature of Conveyance: Grant Deed

September 13, 1939 Date of Conveyance:

C.F.2084 C.S.B-1514-4

Consideration: \$10.00

Granted for:

State Highway
That portion of Lot 25, of Tract No. 4377, as per map recorded in Book 49, page 30, of Maps, in the office of the County Recorder of said County, described as Description:

follows:

Beginning at the Southeasterly corner of said Lot; thence Westerly, along the Southerly line of said Lot, to the Southwesterly corner thereof; thence Northerly, along the Westerly line of said Lot, a distance of 21.85 feet; thence Easterly, along a curve concave Northerly and having a radius of 925.50 feet, an arc distance of 125.58 feet to a point on the Easterly line of said Lot, distant thereon, 13.04 feet, Northerly, from said Southeasterly corner; thence Southerly along said Easterly line, 13.04 feet to the point of hoginains. of beginning.

It is understood that the intention of the grantee herein is to construct and maintain on the lands hereby conveyed in fee, a State

highway and appurtenances thereto.

It is further understood that the remaining property of the grantors will abut upon and have access to a service road which will be separated from the main highway with openings between said service road and said main highway only at such points as may be established by public authority.
Accepted by State of California Sept. 18, 1939
Copied by G. Cowan Sept. 26, 1939; compared by Stephens.

PLATTED ON INDEX MAP NO.

8 BY Hughel Ourran 11-28-39.

PLATTED ON CADASTRAL MAP NO.

PLATTED ON ASSESSOR'S BOOK NO.

43 BY Hubbard 4-4-40

CHECKED BY J. Wilson

CROSS REFERENCED BY Rockhold 10-6-39

Recorded in Book 16926 Page 87 Official Records Sept. 18, 1939

Grantor: Joseph Curtin

C.5.B-1281-2

Grantee: State of California
Nature of Conveyance: Grant Deed Date of Conveyance: August 25, 1939

Consideration: \$10.00

Granted for:

Description:

The Northerly 40.00 feet of Lot 23 in Block 33 of Tract No. 4190, shown on map recorded in Book 48 at pages 7 and 8 of Maps, in the office of the Recorder of said Los Angeles County.

For the considerations named above, the undersigned hereby grants to the State of Californa the privilege and right to extend and maintain drainage structures, 1 to 1 excavation slopes and 1-1/2 to 1 embankment slopes on the land of the undersigned, beyond the limits of the above described portion thereof, where required for the construction and maintenance of a 100-foot width of roadbed; also the privilege and right to plant and maintain grass, plants, and/or trees on said slopes for the protection and beautification of same.

Accepted by State of California Aug. 30, 1939 Copied by G. Cowan Sept. 26, 1939; compared by Stephens.

PLATTER ON LABESTRAL MAP NO. 36 BY Woodley 10-24-39 PLATTED ON ASSESSOR'S BOOK NO. CHECKED BY Kimball CROSS RE 729 BY MOORE 2-8-40 CROSS REFERENCED BY Rookhold 10-3-39

Recorded in Book 16928 Page 70 Official Records Sept. 18, 1939 Grantor: P. H. Johnson and Mabel A. Johnson and J. W. Seright and Daisy M. Seright

Grantee: State of California
Nature of Conveyance: Highway Deed Date of Conveyance: August 26, 1939

C.S.B-297

Consideration: \$1.00

Public Highway Granted for:

Lot 13 of Rancho La Canada, as recorded in Book 4, Page 351, of Miscellaneous Records, records of said County. Said State Highway right of way hereby granted, conveyed and dedicated is more particularly Description:

described as follows:

That portion of the above described land, conveyed to Percy H. Johnson and J. Wilbur Seright, by deed recorded in Book 6649, Page 227 of Deeds, records of said County, lying easterly of a line which is parallel with and distant 50 feet westerly, measured at right angles, to the center line of Haskell Street, as shown in Los Angeles County Road Department Field Book No. F.R. 174, Pages 4 and 5, records of said County, excepting therefrom those portions deeded to County of Los Angeles for street purposes. Accepted by State of California August 30, 1939 Copied by G. Cowan Sept. 26, 1939; compared by Stephens.

PLATTED ON INDEX MAP NO. _ 51 BY Hyde 11-30-39

PLATTED ON CADASTRAL MAP NO. 1898223 BY Drown 12-8-39

PLATTED ON ASSESSOR'S BOOK NO. 78 BY Hubbard 1-12-40

CHECKED BY www vall CROSS REFERENCED BY Rockhold 10-17-39

Recorded in Book 16853 Page 210 Official Records Sept. 18, 1939 Grantor: Percy H. Johnson and Mabel A. Johnson Grantee: State of California

Nature of Conveyance: Highway Deed Date of Conveyance: August 26, 1939

C.S.B-297

\$1.00 Consideration:

Public Highway Granted for: Description:

Lots M, N, O and P, in the La Canada Land & Water Company's Replat of Subdivision of Lot 12, as recorded in Book 39, Page 75 of Miscellaneous Records, excepting therefrom that portion of Lot P, conveyed to Ned M. Dawson by deed recorded in Book 5577, Page 149, Official Records, all records of said County.

Said highway right of way hereby granted, conveyed and dedicated is more particularly described as follows: to wit:

That portion of the above described land, lying westerly of a line which is parallel with and distant 50 feet easterly, measured at right angles to the center line of Haskell Street, as shown on County Surveyor's Map No. 3938, and in Los Angeles County Road Department Field Book No. F. R. 174, Pages 6 and 7, all records of said County ..

Accepted by State of California Aug. 30, 1939 Copied by G. Cowan Sept. 26, 1939; compared by Stephens.

PLATTED ON INDEX MAP NO.

51 BY Hyde 11-30-39

PLATTED ON CADASTRAL MAP NO. 1868215 BY Drown 11-28-39

PLATTED ON ASSESSOR'S BOOK NO.

78 BY Hubbard 1-12-40

CHECKED BY Jumpall CROSS REFERENCED BY Rockhold 10-17-39 Recorded in Book 16862 Page 317 Official Records Sept. 18, 1939

William Berk and Rose H. Berk

Grantee: State of California
Nature of Conveyance: Highway Deed

August 30, 1939 Date of Conveyance:

\$1.00 Consideration:

Public Highway Granted for:

The Southwesterly 30 feet of Lot 48 of Tract No. 2592 Description: shown on map recorded in Book 26 at page 66 of Maps,

in the office of the Recorder of said Los Angeles

County.

All taxes of record. SUBJECT TO:

Accepted by State of California Sept. 11, 1939

Copied by G. Cowan Sept. 26, 1939; compared by Stephens.

PLATTED ON INDEX MAP NO.

21 BY V.H. Brown 1-31-40

C.F.2085

PLATTED ON CADASTRAL MAP NO.

BY

PLATTED ON ASSESSOR'S BOOK NO.

614 BY Hubbard 1-10-40

CHECKED BY Kimball CROSS REFERENCED BY Rockhold 10-5-39

Recorded in Book 16873 Fage 133 Official Records Sept. 18, 1939

Frederick J. Junginger and Rose Junginger Grantor:

Grantee: State of California
Nature of Conveyance: Grant Deed

August 26, 1939 C S B-1690 Date of Conveyance:

\$10.00 Consideration:

Sht 3 State Highway

Granted for: Description:

That portion of Lot 43 of Tract No. 4704, as per map recorded in Book 50, page 45 of Maps, in the office of the County Recorder of said County, described as follows:

Beginning at the Northwesterly corner of said Lot 43; thence Easterly along the Northerly line of said lot to the Northeasterly corner thereof; thence Southerly along the Easterly line of said lot, a distance of 51.38 feet; thence Westerly along a curve concave Southerly and having a radius of 975 feet, an arc distance of 50.72 feet to a point on the Westerly line of said lot, distant thereon, 60.01 feet Southerly, from said Northwesterly corner; thence Northerly along said Westerly line, a distance of 60.01 feet to the point of beginning.

It is understood that the intention of the grantee herein is to construct and maintain on the lands hereby conveyed in fee, a

State highway and appurtenances thereto.

It is further understood that the remaining property of the grantors will abut upon and have access to a service road which will be separated from the main highway with openings between said service road and said main highway only at such points as may be

established by public authority.
Accepted by State of California Sept. 11, 1939
Copied by G. Cowan Sept. 26, 1939; compared by Stephens.

PLATTED ON INDEX MAP NO.

craw 11-30-39.

PLATTED ON CADASTRAL MAP NO.

PLATTED ON ASSESSOR'S BOOK NO. 450

BY MOORE 3-26-40

CHECKED BY J. WISon

CROSS REFERENCED BY Rockhold 10-18-39

Recorded in Book 16857 Page 346 Official Records Sept. 18, 1939

Grantor: John Ray

State of California

CS B-1690

Nature of Conveyance: Grant Deed Date of Conveyance: September 12, 1939 Consideration: \$10.00

Sht 1

E-32 Granted for: State Highway

PARCEL 1: - That portion of Lot 5 of Tract No. 2501 as per map recorded in Book 24, page 30, of Maps, in the office of the County Recorder of said Description: County, described as follows:

Beginning at the most southerly corner of said Lot 5; thence Northwesterly along the southwesterly line of said Lot, 20 feet; thence Southeasterly in a direct line to a point in the southeasterly line of said lot distant Northeasterly thereon 5 feet 3,2

easterly line of said lot distant Northeasterly thereon 5 feet from the said most southerly corner; thence Southwesterly along said southeasterly line, 5 feet to the point of beginning.

PARCEL 2: - That portion of said Lot 5 described as follows:

Beginning at the most northerly corner of said Lot 5; thence Southwesterly along the northwesterly line of said lot to the most westerly corner of said lot; thence along the southwesterly line of said Lot, S. 34°23'45" E., a distance of 35.21 feet; thence N. 57°35'40" E., a distance of 2.75 feet; thence Easterly along a curve concave southerly, tangent to the last described course and having a radius of 975 feet to a point in the northeasterly line of said lot distant southeasterly thereon 37.31 feet from said most northerly corner; thence Northwesterly along said from said most northerly corner; thence Northwesterly along said northeasterly line to the point of beginning.

For the considerations named above, the undersigned hereby grants to the State of California the privilege and right to extend and maintain drainage structures and excavation and embankment slopes on the land of the undersigned, not to exceed 6 feet beyond the southeasterly line of said parcel 2 hereinabove described; also the privilege and right to plant and maintain grass, plants, and/or trees on said slopes for the protection and beauti-

fication of same.

It is understood that the intention of the grantee herein is to construct and maintain on lands hereby conveyed in fee, a State

highway and appurtenances thereto.

It is further understood that the remaining property of the grantor will abut upon and have access to a 30-foot service road which will be separated from the main thoroughfare, with openings between said service road and said main thoroughfare only at such points as may be established by the State Highway Engineer. Accepted by State of California Sept. 18, 1939 Copied by G. Cowan Sept. 26, 1939; compared by Stephens.

PLATTED ON INDEX MAP NO.

8 BY Augh Queran 11-30-39.

PLATTED ON CADASTRAL MAP NO.

PLATTED ON ASSESSOR'S BOOK NO. 49

BY Krimball 1-2-40

Multill CROSS REFERENCED BY Rockhold 10-18-39 CHECKED BY

Recorded in Book 16873 Page 134 Official Records Sept. 18, 1939 A. Leonardo Gasparro and Costanza Casparro, also known as Castanza Gasparro

Grantee: State of California
Nature of Conveyance: Grant Deed
Date of Conveyance: August 25, 1939

C.S.B-1291

₩10.00 Consideration:

Granted for: State Highway

Those portions of Lots 84 and 85 of Tract No. 6144, Description: as per map recorded in Book 66, page 29 et seq., of Maps, in the office of the County Recorder of said County, described as a whole as follows:

Beginning at the northwesterly corner of said Lot 84; thence Easterly along the northerly line of said Lots to the northeasterly corner of said Lot 85; thence Southerly along the easterly line of said Lot 85, a distance of 62.01 feet; thence Westerly in a direct line to a point on the Westerly line of said Lot 84, distant thereon, Southerly 62.62 feet from the said point of beginning; thence Northerly along the said westerly line of said Lot 84, a distance of 62.62 feet to the point of beginning distance of 62.62 feet to the point of beginning.

It is understood that the intention of the grantee of the lands hereby conveyed in fee is to construct and maintain thereon a State Highway and appurtenances thereto, and said highway is to be divided by a central dividing strip and the grantors waive any and all claims for compensation therefor.

The undersigned grantors hereby grant all rightsof ingress and egress from their remaining property to or from said State

Highway, other than by means of public roads connecting therewith. Accepted by State of California Sept. 18, 1939

Copied by G. Cowan Sept. 26, 1939; compared by Stephens.

PLATTED ON INDEX MAP NO.

7 BY V. H. Brown 12-14-39.

PLATTED ON CADASTRAL MAP NO. 132 B 229 BY H.W. Kohn 8-21-40

BY La Rouche 1-5-40 PLATTED ON ASSESSOR'S BOOK NO. 433

Kindall CROSS REFERENCED BY Rockhold 10-3-39 CHECKED BY

Recorded in Book 16878 Page 248 Official Records Sept. 18, 1939 Grantor: Theodore Edward Schmalholz, also known as T. E. Dickson Grantee: State of California
Nature of Conveyance: Grant Deed

C.S.B-1514-5

Date of Conveyance: September 12, 1939

\$10.00 Consideration:

Granted for:

Description: Lot 9 of Idah M. Strobridge Tract, as per map recorded in Book 8 at page 7 of Maps, in the office of the County Recorder of said Los Angeles County. Accepted by State of California Sept. 15, 1939
Copied by G. Cowan Sept. 26, 1939; compared by Stephens.

PLATTED ON INDEX MAP NO.

8 BY Augh (Ouren 11-27-39

C.S.B-1514-5

PLATTED ON CADASTRAL MAP NO.

PLATTED ON ASSESSOR'S BOOK NO.

2 BY Hubbard 1-2-40

CHECKED BY

CROSS REFERENCED BY Rockhold 10-18-39

Recorded in Book 16950 Page 7 Official Records Sept. 19, 1939 Grantor: County of Los Angeles Grantee: Ray R. Reeves and Nellie A. Reeves Nature of Conveyance: Grant Deed

Date of Conveyance: January 31, 1939 Consideration: \$10.00

Granted for:

That portion of Lot 9, Pico Street Villa Tract, as shown on map recorded in Book 1634, page 295, of Deeds, records of the County of Los Angeles, within the following described boundaries: Description:

Beginning at the northeasterly corner of Lot 2 as shown on map in Book 45, page 21, of Record of Surveys, on file in the office of the Recorder of said county; thence easterly along the easterly prolongation of the northerly line of said Lot 2 to the northerly prolongation of the easterly line of Lot 3 as shown on said last mentioned map; thence southerly along said last mentioned prolongation to the easterly line of said Lot 2; thence northerly in a direct line to the point of beginning.

Copied by G. Cowan Sept. 27, 1939; compared by Stephens.

PLATTED ON INDEX MAP NO. 5 2

BY H.B.R.

PLATTED ON CADASTRAL MAP NO.

BY

PLATTED ON ASSESSOR'S BOOK NO. 2/8 CHECKED BY Kuiball CROSS REFERENCED BY Rockhold 10-17-39

F- 32

Recorded in Book 16860 Page 299 Official Records Sept. 19, 1939

Granter: County of Los Angeles
Grantee: Effie L. Reeves

Nature of Conveyance: Grant Deed Date of Conveyance: January 31, 1939

Consideration: \$10.00

Granted for:

That portion of Lot 9, Pico Street Villa Tract, as shown on map recorded in Book 1634, page 295, of Deeds, records of the County of Los Angeles, within the following described boundaries: Description:

Beginning at the northeasterly corner of Lot 1 as shown on map in Book 45, page 21, of Record of Surveys, on file in the office of the Recorder of said county; thence easterly along the easterly prolongation of the northerly line of said Lot 1 to the northerly prolongation of the easterly line of Lot 3 as shown on said last mentioned map; thence southerly along said last mentioned prolongation to the easterly prolongation of the southerly line of said Lot 1; thence westerly in a direct line to the southeasterly corner of said last mentioned lot; thence northerly in a direct line to the point of beginning. Copied by G. Cowan Sept. 27, 1939; compared by Stephens.

PLATTED ON INDEX MAP NO. 5 %

BY H.B.R.

PLATTED ON CADASTRAL MAP NO. __

PLATTED ON ASSESSOR'S BOOK NO. 2/8

By high in the

CHECKED BY Kin ball CROSS REFERENCED BY Rockhold 10-17-39

Recorded in Book 16844 Page 200 Official Records Sept. 20, 1939 IN THE DISTRICT COURT OF THE UNITED STATES IN AND FOR THE UNITED STATES OF AMERICA,
Plaintiff SOUTHERN DISTRICT OF CALIFORNIA CENTRAL DIVISION.

No. 414-H-Civil DECREE

JACKSON G. SHADLE, et al.,

Defendants.) NOW, THEREFORE, IT IS ORDERED, ADJUDGED AND DECREED THAT the United States of America is the owner and entitled to the exclusive possession of that certain real property situate, lying and being in the County of Los Angeles, State of California and particularly described as follows:

"That portion of Block 13 of the subdivision of Rancho San Jose de Buenos Ayres, in the County of Los Angeles, State of California, as per map recorded in Book 26, page 19 et seq., Miscellaneous Records of said County, described as follows: Beginning at the most northerly corner of Lot 13 in Block 13 of Tract No. 8235, as per map recorded in Bookl14, Page 91 et seq. of Maps, in the office of the County Recorder of said County; thence along the northerly line of Lots 13 and 1 of said Block 13, and the prolongation of said northerly line to and along the northerly line of the land described in the deed to the City of Los Angeles, recorded in Book 3554, page 83, Official Records of said County, S. 71°33'20" W. 1260.17 feet to the easterly line of Sepulveda Boulevard, formerly Pacific Avenue, 66 feet wide; thence along said boulevard N. 35°38'20" W. 65.50 feet to a line of old fence as shown on the Record of Survey filed in Book 45. of old fence as shown on the Record of Survey filed in Book 45, page 35, Record of Surveys of said County; thence along said line of old fence N. 73°16'40" E. 1272.58 feet to the westerly line of Veteran Avenue, formerly-Lookout Avenue, 60 feet wide; thence along said Avenue S.35°37'20" E. 24.47 feet to the point of beginning.

Also the westerly half of that portion of said Veteran Avenue in the City of Los Angeles. County of Los Angeles. State of

in the City of Los Angeles, County of Los Angeles, State of

California, lying easterly of and adjoining the above described land.

Also that portion of the Easterly half of Sepulveda Boulevard in the County of Los Angeles, State of California, lying westerly of and adjoining the above described land."

That the claims of defendants in and to said lands are and That the claims of defendants in and to said lands are and each of them is, without any right whatsoever, and said defendants Jackson G. Shadle, M. L. Cannon, Amelia Cannon, wife of M. L. Cannon, Ingebright J. Blakkan, also known as I. Blakkan, Clara W. Blakkan, wife of Ingebright J. Blakkan, and Rosa B. Withers, are and each of them is, hereby enjoined and debarred forever from asserting any claim in or to said lands or any part thereof.

DONE IN OPEN COURT THIS 7th DAY OF AUGUST, 1939

H. A. HOLLZER, UNITED STATES DISTRICT JUDGE
Copied by G. Cowan Sept. 27, 1939: compared by Stephens.

Copied by G. Cowan Sept. 27, 1939; compared by Stephens.

PLATTED ON INDEX MAP NO. 2/04

BY *H.B.R.*

PLATTED ON CADASTRAL MAP NO.

J. W//Son PLATTED ON ASSESSOR'S BOOK NO. 94 or BY

CHECKED BY Kindel CROSS REFERENCED BY Rockhold 10-17-39

Recorded in Book 16924 Page 112 Official Records Sept. 20, 1939

Grantors: Holmby Corporation
Grantee: <u>United States of America</u>
Nature of Conveyance: Corporation Quitclaim Deed
Date of Conveyance: June 27, 1939
Consideration: \$1.00

Granted for: Description:

Same description as recorded in Book 16844, Page 200 Official Records September 20, 1939 Copied by G. Cowan Sept. 27, 1939; compared by Stephens.

PLATTED ON INDEX MAP NO. 2/04

BY *H. B.R.*

PLATTED ON CADASTRAL MAP NO.

PLATTED ON ASSESSOR'S BOOK NO. 94 OK BY

CHECKED BY Knillall

CROSS REFERENCED BY Rockhold 10-17-39

Recorded in Book 16908 Page 162 Official Records Sept. 21, 1939 Pacific Western Oil Corporation, a corporation Metropolitan Water District of Southern California Grantor: Grantee: Nature of Conveyance: Grant Deed
Date of Conveyance: September 8, 1939

C.5.B-1288

\$10.00 Consideration:

Granted for: Description:

That portion of Lot "A" of Tract No. 954 in the County of Los Angeles, State of California, as per map recorded in Book 17, page 16 of Maps, Records of said County, described as follows:

County, described as follows:

Beginning at a point in the Southeasterly line of said Lot "A", distant thereon South 44°57'30" West, 74.39 feet from the most Easterly corner of said Lot "A"; thence North 65°50'30" West along the Southwesterly line of that certain parcel of land as conveyed to the Standard Oil Company by deed recorded in Book 6312, page 255 of Deeds, Records of said County, a distance of 26.74 feet; thence South 44°57'30" West, parallel to the Southeasterly line of said Lot "A", a distance of 451.66 feet; thence North 45°02'30" West, a distance of 70.00 feet; thence South 44°57'30" West, a distance of 70.00 feet; thence South 45°02'30" East, a distance of 50.00 feet to a point in the Southeasterly line of said Lot "A"; thence North 44°57'30" East, a distance of 531.16 feet to the point of beginning. beginning.

Containing 0.342 acres, more or less.

Subject to covenants, conditions, restrictions, reservations,

rights and rights of way of record.

RESERVING AND EXCEPTING therefrom unto Grantor, all oil, gas, casinghead gasoline and other hydro-carbon substances in or underlying, or that may be produced from said lands, but this reservation and exception shall not be construed so as to permit any actual drilling or production or handling of oil, or any of the means

for obtaining same, from the surface of the land.
ALSO, RESERVING therefrom an Easement for Road purposes over, along and across the said lands hereby conveyed, but such easement shall be used so as not to interfere with the workings of the Grantee or with any structure or structures erected thereon. Accepted by Metropolitan water District September 15, 1939 Copied by G. Cowan Sept. 28, 1939; compared by Stephens.

PLATTED ON INDEX MAP NO. 28 .K

PLATTED ON CADASTRAL MAP NO.

BY Ko Rosche 2-13-40 PLATTED ON ASSESSOR'S BOOK NO. 315

CHECKED BY Vimball CROSS REFERENCED BY Rockhold 10-18-39

IN RE ORANGE STREET AND CALADRE AVENUE, ROAD RESOLUTION DISTRICT NO. 1: DECLARING PUBLIC HIGHWAYS

Minute Book 251, Page 329 June 27, 1939

It is hereby declared that that certain traveled road heretofore unnamed, known as, or called Orange Street, hereinafter described, located in the First Road District of the County of Los Angeles, has become a public highway by reason of dedication and abandonment to the public use, said road being described as follows:

That portion of Lot D ofthe Rancho Santa Gertrudes Subdivided for the Santa Gertrudes Land Association, as shown on map recorded in Book 1, page 502, of Miscellaneous Records of said county, within a strip of land 40 feet wide, lying 20 feet on each side of the

following described center line:

Beginning at the intersection of the northwesterly line of said lot with a line parallel with and 20 feet northeasterly, measured at right angles, from the northeasterly line of Lot 5 Tract No. 5016, as shown on map recorded in Book 61, page 15, of Maps, records of said county; thence southeasterly along said parallel line to a point which is northwesterly thereon 352.5 feet from the southeasterly line of said Lot D.

Excepting therefrom that portion thereof within Paramount Boulevard of record.

To be known as ORANGE STREET It is also hereby declared that that certain traveled road heretofore unnamed, known as, or called Caladre Avenue, hereinafter described, located in said First Road District, has become a public highway by reason of dedication and abandonment to the public use, said road being described as follows:

That portion of above mentioned Lot D within a strip of land 33 feet wide, lying 16.5 feet on each side of the following described center line:

Beginning at a point in the northeasterly line of said Lot D which is northwesterly thereon 369 feet from the most easterly corner of said Lot; thence southwesterly parallel with the southeasterly line of said Lot D to the southwesterly line of above described 40 foot strip of land.

Excepting therefrom that portion thereof within Alameda Street

of record.

To be known as CALADRE AVENUE. Copied by G. Cowan Sept. 28, 1939; compared by Stephens.

PLATTED ON INDEX MAP NO.

PLATTED ON CADASTRAL MAP NO.

PLATTED ON ASSESSOR'S BOOK NO.

494 BY Hubbard 2-15-40

CHECKED BY Sunball CROSS REFERENCED BY Rockhold - 12-26-39

Recorded in Book 16885 Page 274 Official Records Sept. 22, 1939

Grantor: Matilda Dennison and Alice L. Dennison
Grantee: Metropolitan Water District of Southern California
Nature of Conveyance: Grant Deed (1404-18C-7)
Date of Conveyance: September 8, 1939

\$10.00 Consideration:

Granted for: Description:

A portion of a tract of land, said tract being a part of the Rancho San Jose, in the County of Los Angeles, State of California, described as beginning at a point on the South line of the Concepcion P de Soto 600 acre tract in said Rancho, distant S. 722 East 23.14 chains from the Southwest corner thereof, measured along the North line of the County Road leading from Pomona to Azusa; thence South 722 East along said North line of said Road, 7.26 chains; thence North $17\frac{1}{2}^{\circ}$ East, 10.33 chains; thence North $72\frac{1}{2}^{\circ}$ West, 9.68 chains; thence South $17\frac{1}{2}^{\circ}$ West, 5.16 $\frac{1}{2}$ chains; thence South $72\frac{1}{2}^{\circ}$ East, 2.42 chains; and thence South $17\frac{1}{2}^{\circ}$

West, $5.16\frac{1}{2}$ chains to the point of beginning.

More particularly described as that portion of the above described tract of landbounded as follows:

Beginning at a point in the Southerly line of Garcia's and Soto's Subdivision of part of Soto Tract, in the County of Los Angeles, State of California, as per map recorded in Book 25, page 29, Miscellaneous Records of said County, distant 30.00 feet Westerly from the Southeast corner thereof; thence South 17°30'00" West along the Westerly line of Firey Avenue, 60 feet wide, a distance of 338.06 feet; thence North 72°30'00" West, 40 feet to the beginning of a curve concave Northwesterly and having a radius of 538.14 feet, a radial line thru said point of beginning bears North 57°30'55" West; thence Southwesterly along said curve 435.97 feet to a point of intersection with the Northerly line of Palomares Avenue, 60 feet wide, a radial line thru said point of intersection bears North 15°02'38" West; thence North 72°30'00" West along the Northerly line of Palomares Avenue, 60.04 feet to the beginning of a curve, concave Northwesterly, forming a cusp with last mentioned course, having a radius of 558.14 feet, a radial line thru the beginning of said curve bears North 9°50'27" West; thence Northeasterly along said curve, 610.39 feet; thence North 17°30'00" East, tangent to last mentioned curve, 185.99 feet to a point in the Southerly line of Garcia's and Soto's Subdivision of part of Soto Tract, distant Westerly 80.00 feet from the Southeasterly corner thereof; thence Easterly along said Southerly line 50.00 feet to the point of beginning.

EXCEPTING THEREFROM that portion along the South side thereof, conveyed to the San Bernarding and Los Angeles Reilway Cornery Beginning at a point in the Southerly line of Garcia's and

EXCEPTING THEREFROM that portion along the South side thereof, conveyed to the San Bernardino and Los Angeles Railway Company,

a corporation, by deed recorded in Book 249, page 142 of Deeds. Containing 0.778 acres, more or less. Subject to rights of way and easements of record. Accepted by Metropolitan Water District Sept. 15, 1939 Copied by G. Cowan Sept. 28, 1939; compared by Stephens.

PLATTED ON INDEX MAP NO. 49%

BY

PLATTED ON CADASTRAL MAP NO.

PLATTED ON ASSESSOR'S BOOK NO. 785 CHECKED BY J. WIRON CROSS REFERENCED BY Rockhold 10-18-39

Recorded in Book 16864 Page 348 Official Records Sept. 23, 1939 Huntington Land and Improvement Company, a corporation Grantor: Grantee: The Metropolitan Water District of Southern California
Nature of Conveyance: Easement (1407-6-21)

(PRIVATE)

August 22, 1939 Date of Conveyance:

C.S.B-1101

Consideration: \$1.00

Granted for: Road Purposes

Description:

That portion of Lot 3, of Tract No. 8952, in the City of Pasadena, County of Los Angeles, State of California, as per map recorded in Book 129, pages 59 to 62, inclusive, of Maps, Records of said County; described as lying South of a line parallel to and distant 775.00 feet Northerly, measured at right angles from the Westerly prolongation of the Southerly line of Lot 6 of said Tract No. 8952, and lying North of a line which is the Easterly prolongation of the Southerly line of Lot 2 of Tract No. 9731, as per map recorded in Book 161, pages 3 to 5, inclusive, of Maps, Records of said County.

Containing 0.10 acres, more or less.

Subject to rights of way and easements of record.

Reserving unto the Grantors the right to use and/or dedicate for street or road purposes, all or any portion of the land hereinabove described.

Accepted by Metropolitan Water District September 15, 1939 Copied by G. Cowan Sept. 29, 1939; compared by Stephens.

PLATTED ON INDEX MAP NO. 4/24

BY H.B.R.

PLATTED ON CADASTRAL MAP NO. 1628229 BY 11-20-39 CED

BY Moore 3-28-40 PLATTED ON ASSESSOR'S BOOK NO. 794 A

CHECKED BY Wilson CROSS REFERENCED BY Rockhold 10-18-39

Recorded in Book 16952 Page 31 Official Records Sept. 23, 1939 Grantor: Huntington Land and Improvement Company, a corporation Grantee: Metropolitan Water District of Southern California Nature of Conveyance: Grant Deed (1407-6-23) Date of Conveyance: August 22, 1939
Consideration: \$10.00

C.S.B-1101

Granted for:

Description:

That portion of Lot 6, of Tract Number 8952, in the City of Pasadena, County of Los Angeles, State of California, as per map recorded in Book 129, pages 59 to 62 inclusive of Maps, Records of said County, described as follows:

Beginning at a point which is the intersection of the Easterly line of Lot 3 of said Tract No. 8952, with the Northerly line of that parcel of land as conveyed to The Metropolitan Water District of Southern California and recorded in Book 13795, page 111, Official Records of said County; thence South 82°35'00" East along said Northerly line, a distance of 100.00 feet; thence N. 13°10'00" West to a point in the Easterly line of said Lot 3; thence Southerly along the Easterly line of said Lot 3 to the point of beginning. beginning.

Containing 0.22 acres, more or less.

Subject to rights of way and easements of record. Reserving unto the Grantor, its successors or assigns, the right to use the existing road across said property or any road that might be constructed and maintained by Grantee, in place of

said existing road. Accepted by Metropolitan Water District Sept. 15, 1939 Copied by G. Cowan Sept. 29, 1939; compared by Stephens.

PLATTED ON INDEX MAP NO. 4/04

BY H.B.R.

PLATTED ON CADASTRAL MAP NO. __ 378229

BY Moore 3-28-40 PLATTED ON ASSESSOR'S BOOK NO. 294 DROSS REFERENCED BY Rockhold 10-18-39 E-32 J. Wilson CHECKED BY

Recorded in Book 16942 Page 62 Official Records Sept. 23, 1939 Grantor: Joseph B. Halleck and Evangeline L. Halleck
Grantee: County of Les Angeles (on behalf of L.A.Co.Waterworks
Nature of Conveyance: Grant Deed District No. 13)

Date of Conveyance: September 6, 1939

\$1035.00 Consideration:

Granted for:

The North half of Lot 85 of Tract No. 848, in the County of Los Angeles, Stateof California, as per map recorded in Book 16, Pages 90 and 91 of Maps, Records of the County of Los Angeles. Description:

Subject to:

General and special county taxes for the fiscal year 1939-

1940, a lien not yet payable.

An easement over said land in favor of the Narbonne Rancho Water Company No. 5, for conduits and water pipes for domestic and irrigation purposes, as provided in the deed from Los Angeles Trut & Savings Bank, recorded in Book 6071, Page 219

Accepted by Bd. of Sup. Sept. 19, 1939; Min.Bk. No. 253, Page - Copied by G. Cowan Sept. 29, 1939; compared by Stephens.

PLATTED ON INDEX MAP NO. 274

BY H.B.R.

PLATTED ON CADASTRAL MAP NO.

PLATTED ON ASSESSOR'S BOOK NO. 315 BY Longle 2-13-40 CHECKED BY Kunbald CROSS REFERENCED BY Rockhold 12-26-39

IN RE BISSELL ROAD, ROAD) Minute Bk. 251, Page 330 DISTRICT NO. 5: RESOLUTION) June 27, 1939 On motion of Supervisor Smith, unanimously carried, it is

ordered that the following resolution be adopted:

WHEREAS, it has come to the attention of the Board of Supervisors that a certain piece or parcel of land hereinafter described, has been used as a route of travel by the public for highway
purposes for many years last past; and,

WHEREAS, it has come to the attention of said Board that said
piece or parcel of land is now being used by the public for high

piece or parcel of land is now being used by the public for high-

way purposes:

NOW, THEREFORE, IT IS HEREBY ORDERED and declared by the Board of Supervisors of the County of Los Angeles that said piece or parcel of land be, and the same is a public highway and that the same is hereby dedicated to the use of the public for highway purposes, to be known as BISSELL ROAD.

Said piece or parcel of land hereinabove referred to being described as follows:

The southwesterly 50 feet of that portion of Lot 2, Tract No. 4121, as shown on map recorded in Book 43, page 67, of Maps, Records of the County of Los Angeles, which lies westerly of the northerly prolongation of the westerly line of Lot 15, Block D Crescenta Canada, as shown on map recorded in Book 5, pages 574 and 575, Miscellaneous Records of said county. Copied by Hilliker Sept. 29, 1939; compared by Cowan.

51 BY Hyde 11-30-39 PLATTED ON INDEX MAP NO.

1988209 BY Drown - 12-26-39 PLATTED ON CADASTRAL MAP NO. __

PLATTED ON ASSESSOR'S BOOK NO. 454 BY Moore 3-14-40

CROSS REFERENCED BY Rockhold 12-26-39 CHECKED BY

Recorded in Book 16877 Page 318 Official Records Sept. 26, 1939

County of Los Angeles Grantor:

Grantee: J. H. Dunbar
Nature of Conveyance: Grant Deed

Date of Conveyance: September 19, 1939

\$1.00 Consideration:

Granted for:

That portion of the southerly 10 feet of Lot D, Description:

Tract No. 180, as shown on map recorded in Book 13, page 198, of Maps, records of the County of Los Angeles, which lies between the northerly prolongations of the easterly and westerly lines of Lot 311,

said tract.

Copied by G. Cowan Oct. 2, 1939; compared by Stephens.

PLATTED ON INDEX MAP NO. 7 %

BY H.B.R.

PLATTED ON CADASTRAL MAP NO. ____ 998233 BY Drown //- 30-39

PLATTED ON ASSESSOR'S BOOK NO.

333 BY Hubbard 2-5-40

CHECKED BY Simboll

CROSS REFERENCED BY Rockhold 10-18-39

Recorded in Book 16927 Page 171 Official Records Sept. 27, 1939

Grantor: Marie Gianotti

Grantee: County of Los Angeles
Nature of Conveyance: Grant Deed Date of Conveyance: August 29, 1939

Consideration: \$2165.94

Granted for:

Description: Lots 290 and 291, Grider-Hamilton-Oswald Company's Manchester Heights, as shown on map recorded in Book 12, page 89, of Maps, records of the County of Los Angeles.

This deed is an absolute conveyance, the grantor having sold said land to the grantee for a fair and adequate consideration, such consideration, in addition to that above recited, being full satisfaction of all obligations secured by the Mortgage executed by Andrew Gianotti and Marie Gianotti to County of Los Angeles as mortgagee, recorded in Book 14433, Page 320 Official Records of Los Angeles County.

Grantor declares that this conveyance is freely and fairly made, and that there are no agreements, oral or written, other than this deed between grantor and grantee with respect to said land. Description approved 8-30-39 by C. H. Harbes, Deputy Co.Sur. Accepted by Bd. of Sup. 9-19-39; Min. Vol. 254, Page - Form approved by J. H. O'Connor, County Counsel Copied by G. Cowan Oct. 3, 1939; compared by Stephens.

PLATTED ON INDEX MAP NO. 24%

BY H.B.R.

PLATTED ON CADASTRAL MAP NO.

BY

372 PLATTED ON ASSESSOR'S BOOK NO.

BYMin

CHECKED BY Kimball

CROSS REFERENCED BY Eschhold 10-18-39

Recorded in Book 16880 Page 256 Official Records Sept. 27, 1939

Grantor: H. Burton Blake and Leonora C. Blake

Grantee: <u>State of California</u>
Nature of Conveyance: Highway

Highway Deed

Date of Conveyance: September 8, 1939

Consideration: \$1.00

Granted for: Public Highway

Description: A strip of land 5 feet wide, being the Westerly 5

feet of the Easterly 50 feet of Lot 57 in Section 8

E - 32

of Subdivision No. 1 of the property of the Porter Land & Water Company, as shown on map thereof recorded in Book 31 at pages 3 to 6 inclusive, of Miscellaneous Records, in the office of the County Recorder of said Los Angeles County.

Accepted by State of California Sept. 19, 1939
Copied by G. Cowan Oct. 3, 1939; compared by Stephens.

PLATTED ON INDEX MAP NO.

56 BY 1.H. Brown 12-4-39

PLATTED ON CADASTRAL MAP NO.

PLATTED ON ASSESSOR'S BOOK NO. _237

BY Inight 2-8-40

CHECKED BY

miball CROSS REFERENCED BY Kockhold 12-5-39

Recorded in Book 16957 Page 30 Official Records Sept. 27, 1939 Grantor: Carlo Falcinella and Apolonia Falcinella

Grantor: Carlo Falcinetta Carlo Grantee: State of California
Nature of Conveyance: Highway Deed
Date of Conveyance: August 8, 1939

C.F. 2085

Consideration: \$1.00
Granted for: Public Highway
Description: That portion of Lot 24 of Tract No. 6676 (shown on map recorded in Book 98 at pages 12 and 13 of Maps in the office of the Recorder of said bs Angeles County) described as follows:

Beginning at the most southerly corner of said lot; thence Northeasterly along the southesterly line of said lot to a line parallel withand distant 20.00 feet Northeasterly, measured at right angles from that certain course having a length of 25 feet in the southwesterly line of said lot; thence Northwesterly along said parallel line and the Northwesterly prolongation thereof, 30 feet; thence Northerly in a direct line to the intersection of the northwesterly line of said lot with a line parallel with and distant 30.00 feet Northeasterly, measured at right angles from the Northwesterly prolongation of said course in the southwesterly line of said lot; thence Southwesterly, Southerly and Southeasterly about the boundary line of said lot to the point of beginning. beginning.

Accepted by State of California August 14, 1939 Copied by G. Cowan Oct. 3, 1939; compared by Stephens.

PLATTED ON INDEX MAP NO.

21 BY V. H. Brown 1-31-40

PLATTED ON CADASTRAL MAP NO.

BY

PLATTED ON ASSESSOR'S BOOK NO.

614 BY Hubbard 1-10-40

CHECKED BY July CROSS REFERENCED BY Rockhold 10-18-39

Recorded in Book 16902 Page 244 Official Records Sept. 27, 1939

Grantor: Carita Cope Kerr
Grantee: State of California
Nature of Conveyance: Higway Deed
Date of Conveyance: August 29, 1939

Consideration: \$1.00

C.S.B-1515-1

Granted for: Description:

Public Highway

A strip of land 20 feet wide, being the Westerly 20 feet of the easterly 50 feet of Lot 41 in Section 20 of Subdivision No. 1 of the property of the Porter Lond 2 Water Company. as shown on map thereof re-Land & Water Company, as shown on map thereof recorded in Book 31 at pages 3 to 6 inclusive, of Miscellaneous Records, in the office of the County

Recorder of said Los Angeles County.

Accepted by State of California Sept. 19, 1939 Copied by G. Cowan Oct. 3, 1939; compared by Stephens.

PLATTED ON INDEX MAP NO. _

56 BY V. H. Brown 12-4-39

PLATTED ON ASSESSOR'S BOOK NO. ___6800

 $\mathbf{BY} \in \mathbb{R}^{n}$

CHECKED BY _______ CHECKED BY ______

CROSS REFERENCED

BY Rockhold 12-5-39

Recorded in Book 16855 Page 355 Official Records Sept. 27, 1939

Lois Irma Cope, Administratrix of the Estate of Charles Hal Cope, Deceased (Court Order No. 40337 attached)

Grantee: State of California Nature of Conveyance: Highway Deed Date of Conveyance: August 20, 1939

C.S.B-1515-1

Consideration: \$1.00

Granted for:

Description:

Public Highway

A strip of land 20 feet wide, being the Westerly 20 fect of the Easterly 50 feet of Lot 41 in Section 20 of Subdivision No. 1 of the Property of the Porter Land & Water Company, as shown on map thereof recorded in Book 31 at pages 3 to 6 inclusive, of Miscellaneous Records, in the office of the County Recorder of said Los Angeles County, including all right, title, interest and estate of said deceased in said property at the time of his death and any and all right, title and interest which said estate may have acquired in said property by operation of law or otherwise, since the death of said deceased.

This deed is given pursuant to order of the Superior Court in the County of Los Angeles, State of California, in the Matter of the Estate of Charles Hal Cope, deceased, Number 40337 Probate, made on the 11th day of August, 1939, a certified copy of which is hereto attached and made a part hereof. Accepted by State of California Sept. 19, 1939 Copied by G. Cowan Oct. 3, 1939; compared by Stephens.

PLATTED ON INDEX MAP NO.

56 BY V.H. Brown 12-4-39

PLATTED ON CADASTRAL MAP NO. _

PY

PLATTED ON ASSESSOR'S BOOK NO. 689 OF BY Kuichall 1-5-40

CHECKED BY Kin ball CROSS REFERENCED BY Rockhold 12.5-39

Recorded in Book 16923 Page 152 Official Records Sept. 27, 1939 Grantor: Amos Calvin Cope, Jesse Calvin Cope and Amos Chester Cope

Grantee: State of California
Nature of Conveyance: Highway Deed
Date of Conveyance: September 8, 1939

C.S.B-1515-/

Consideration: \$1.00

Granted for:

Public Highway
A strip of land 5 feet wide, being the Easterly 5
feet of Lot 294 of Tract No. 2899, as per map recorded
in Book 30 at page 34 of Maps, in the office of the Description:

County Recorder of said County.

Accepted by State of California Sept. 19, 1939
Copied by G. Cowan Oct. 3, 1939; compared by Stephens.

PLATTED ON INDEX MAP NO.

56 BY V. H. Brown 12-4-39

PLATTED ON CADASTRAL MAP NO.____

BY

PLATTED ON ASSESSOR'S BOOK NO. _

BY

CHECKED BY

CROSS REFERENCED BY Rockhold 12-5-39

Recorded in Book 16862 Page 395 Official Records Sept. 27, 1939

Grantor: Ed Weldy and Emma Weldy
Grantee: State of California
Nature of Conveyance: Highway Deed

September 15, 1939 Date of Conveyance:

Consideration: \$1.00

Granted for:

Public Highway

A strip of land 20 feet wide, being the easterly
20 feet of Lot 306 of Tract No. 2399 as per map Description:

recorded in Book 30 at page 34 of Maps, in the

office of the County Recorder of said County. It is understood that the State of California may at its option divide said public highway by the construction of a central dividing strip and the undersigned hereby consent to same. Accepted by State of California Sept. 19, 1939 Copied by G. Cowan Oct. 3, 1939; compared by Stephens.

PLATTED ON INDEX MAP NO.

66 BY V. H. Brown 12-4-39

C.S.B-1515-1

PLATTED ON CADASTRAL MAP NO. _

BY

PLATTED ON ASSESSOR'S BOOK NO.

BY

CHECKED BY

CROSS REFERENCED BY Rockhold 12-5-39

Recorded in Book 16957 Page 31 Official Records Sept. 27, 1939

C.S.B-1515-1

Grantor: James T. Sherrod and Alice Sherrod Grantee: State of California Nature of Conveyance: Highway Deed Date of Conveyance: September 1, 1939

Consideration: \$1.00

Public Highway Granted for:

A strip of land 10 feet wide, being the Easterly 10 feet of the Westerly 50 feet of the Southerly 214 feet of Lot 48 in Section 21 of Subdivision No. 1 of the property of the Porter Land and Water Description: Company, as shown on map thereof, recorded in Book 31, pages 3 to 6 inclusive, of Miscellaneous Records in the office of the Recorder of said Los

Angeles County.
Accepted by State of California Sept. 19, 1939

Copied by G. Cowan Oct. 3, 1939; compared by Stephens.

PLATTED ON INDEX MAP NO. _

53 BY Hyde 2-8-40

PLATTED ON CADASTRAL MAP NO.

BY

PLATTED ON ASSESSOR'S BOOK NO. _

CHECKED BY

CROSS REFERENCED BY Rockhold 12-5-39

Recorded in Book 16853 Page 237 Official Records Sept. 27, 1939

Rosa McDonald Grantor:

Grantee: State of California
Nature of Conveyance: Highway Deed

Date of Conveyance: September 8, 1939 C.5.8-1515-2

Consideration: \$1.00

Granted for: Public Highway

A strip of land 20 feet wide, being the Easterly 20 feet of Lot 313 of Tract No. 2399, as shown on map thereof recorded in Book 30, at page 34, of Maps, in the office of the County Recorder of said Los Description: Angeles County. ALSO that portion of said Lot 318 described as follows:

Beginaing at the northwest corner of the above described 20foot strip of land; thence Westerly along the northerly line of said lot a distance of 15 feet; thence Southeasterly in a direct line to a point on the Westerly line of said 20-foot strip of E-32land, distant Southerly/thereon 10 feet from the said point of

beginning; thence Northerly along said westerly line 10 feet to the point of beginning.

EXCEPTING THEREFROM the South 100 feet and the North 50 feet

of the South 150 feet of the East 130 feet, thereof.

It is understood that the State of California may, at its option, divide said public highway by the construction of a central dividing strip and the undersigned hereby consents to same.

Accepted by State of California Sept. 12, 1939 Copied by G. Cowan Oct. 3, 1939; compared by Stephens.

PLATTED ON INDEX MAP NO._

56 BY V.H. Brown 12-6-39

PLATTED ON CADASTRAL MAP NO.

PLATTED ON ASSESSOR'S BOOK NO.689

CHECKED BY Kimball CROSS REFERENCED BY Rockhold 12-5-39

Recorded in Book 16928 Page 138 Official Records Sept. 27, 1939 Grantor: Mat Gillelen and Allan J. Wilson and Rudolphena A. Wilson

Grantee: State of California
Nature of Conveyance: Highway Deed
Date of Conveyance: September 11, 1939

C.S.B-1515-2

\$1.00 Consideration:

Granted for: Description:

Public Highway

A strip of land 20 feet wide, being the easterly 20 feet of the northerly 50 feet of the southerly 150 feet of Lot 318 of Tract No. 2899, shown on map thereof recorded in Book 30 at page 34 of Maps, in the office of the County Broader of said Los Angel the office of the County Recorder of said Los Angeles County.

It is understood that the State of California may, at its option, divide said public highway by the construction of a central dividing strip and the undersigned hereby consent to same. Accepted by State of California Sept. 19, 1939 Copied by G. Cowan Oct. 3, 1939; compared by Stephens.

PLATTED ON INDEX MAP NO.

56 BY V.H. Brown 12-6-39

PLATTED ON CADASTRAL MAP NO.

BY

PLATTED ON ASSESSOR'S BOOK NO. 689

BY Kimball 1-5- 40

CHECKED BY Kin ball CROSS REFERENCED BY Rockhold 12-5-39

Recorded in Book 16953 Page 44 Official Records Sept. 27, 1939 Grantor: Frederick I. Pyfer, also known as Fred I. Pfyer

Grantee: State of California
Nature of Conveyance: Highway Deed
Date of Conveyance: September 12, 1939 Date of Conveyance:

C.S.B-1515-3

Consideration: \$1.00

Granted for:

Public Highway
A strip of land 25 feet wide, being the East 25
feet of the South 461.95 feet of the North 501.95
feet of Lot 410 of Tract No. 1000, as shown on map
thereof recorded in Book 19 at pages 1 to 34 of Maps, Description: Angeles County.

ALSO that portion of said Lot 410 described as follows: Beginning at the northwest corner of the above described 25-foot strip of land; thence Westerly along the south line of Magnolia Boulevard, 80 feet wide, a distance of 15 feet; thence Southeasterly in a direct line to a point on the west line of said 25-foot strip of land, distant Southerly thereon 10 feet from said northwest corner; thence Northerly along said west line 10 feet to said northwest corner.

It is understood that the State of California may, at its option, divide said public highway by the construction of a central dividing strip and the undersigned hereby consent to same.

Said right of way above described consists of 0.267 acre more Accepted by State of California Sept. 19, 1939 G. Cowan Oct. 3, 1939; compared by Stephens. Copied by

PLATTED ON INDEX MAP NO.

55 BY V. H. Brown 11-29-39

PLATTED ON CADASTRAL MAP NO.

BY

PLATTED ON ASSESSOR'S BOOK NO. 566

CHECKED BY J. Wilson

CROSS REFERENCED BY Rockhold

Recorded in Book 16936 Page 124 Official Records Sept. 27, 1939 Union Bank & Trust Co. of Los Angeles, a corporation

State of California
Conveyance: Highway Easement Nature of Conveyance: Highway Pasemer 7, 1939

C.S.B-1515-1

Consideration: - \$1.00

Public Highway Granted for:

Description: Fublic Highway

Description: That portion of Lot 444 of Tract No. 7827, as shown on map thereof recorded in Book 39 at pages 48 and 49, of Maps, in the office of the County Recorder of said Los Angeles County, described as follows:

Beginning at the northeast corner of said lot; thence Southerly along the easterly line of said lot a distance of 10 feet; thence Northwesterly in a direct line to a point in the Northerly line of said lot, distant thereon 15 feet westerly from said point of beginning: thence Easterly along said northerly line 15 feet to beginning; thence Easterly along said northerly line 15 feet to the point of beginning.

Said right of way above described consists of 75 square feet more or less.

Accepted by State of California Sept. 19, 1939 Copied by G. Cowan Oct. 3, 1939; compared by Stephens.

PLATTED ON INDEX MAP NO.

56 BY V.H. Brown 12-6-39

PLATTED ON CADASTRAL MAP NO.

PLATTED ON ASSESSOR'S BOOK NO. 237

BYahi

CHECKED BY Kunfall

CROSS REFERENCED BY

Recorded in Book 16832 Page 356 Official Records Sept. 27, 1939 Servian United Benevolent Society, also known as Serbian United Benevolent Society

Grantee: State of California
Nature of Conveyance: Grant Deed Date of Conveyance: March 16, 1939

C.S.B-1281-2

\$1.00 Consideration:

Granted for:

State Highway

Description:

That portion of Block 1 of Humphrey's First Addition to Boyle Heights shown on map recorded in Book 14 at page 90 of Miscellaneous Records, in the office of the Recorder of said Los Angeles County, de-

scribed as follows:

Beginning at the southwest corner of said Block 1; thence Easterly along the southerly line of said block, 216.76 feet; thence Westerly in a direct line to a point on the westerly line

thence Westerly in a direct line to a point on the westerly line said block, distant Northerly thereon, 15.59 feet from the said point of beginning; thence Southerly along said westerly line, 15.59 feet to the point of beginning.

The grantor understands that the present intention of the grantee of the lands hereby conveyed in fee is to construct and maintain thereon a State highway. The grantor hereby waives any claim for any and all damages to any other real property owned by the grantor and contiguous to the lands hereby conveyed by reason of the location, construction or maintenance of said highway. Accepted by State of California Sept. 20, 1939 Copied by G. Cowan Oct. 3, 1939; compared by Stephens.

PLATTED ON INDEX MAP NO.

36 BY Woodley 10-24-39

PLATTED ON CADASTRAL MAP NO. 1238232

BY Might 3-19 4 PLATTED ON ASSESSOR'S BOOK NO. 360

of each cross referenced by Rockhold 10-16-39 CHECKED BY &

Recorded in Book 16905 Page 223 Official Records Sept. 27, 1939

Palmdale Irrigation District
Walberg Dozier Land Company, a corporation

Nature of Conveyance: Grant Deed Date of Conveyance: August 29, 1939 Consideration: \$10.00

Granted for:

totion: All its right, title and interest in and to that certain parcel of land in the County of Los Angeles, State of California, described as follows, to wit: The South half of the West half of Lot 3, the East half of Lot 4, the West half of Lot 6, the East half of Lot 5, all in Section 29, Township 6 North, Range 11 West, S.B.B.&M., as per map showing a portion of Palmdale Colony Lands, recorded in Book 11, pages 11 and 12, Miscellaneous Records of Los Angeles County. Description:

of Los Angeles County.

RESERVING, however, to the Grantor, and excepting from this conveyance certain easements as follows:

(1) Rights of way for any and all pipe lines and structures, if any there be, belonging to the District and now upon any part of said land.

Rights of way for the installation, maintenance, use, operation and repair of such pipe lines for irrigation and domestic water service as may hereafter be found to be necessary by the District for the distribution of water.

(3)An easement on a parcel of land 100 feet square in the Northeast corner of Lot 4 and on a parcel of land 100 feet square in the Southwest corner of Lot 3 for the installation, use, maintenance and operation of a well or wells, together with pumping plant or pumping plants to supply water for the use of the District, together with the right of way along lot lines or any lot line for the installation, use, maintenance and operation of a pipe line or pipe lines to convey water from such well or wells or any other wells or distribution system of the district, to or across any portion of said land, but any such pipe line shall be so buried as not to interfere with the farming of said land. This conveyance is made upon the condition that the District shall

not be under any obligation to install or extend any pipe lines for the distribution of water to the above said lands or any part of it, which by the acceptance of this deed, is accepted and agreed to by the Grantee herein and are agreed to be the conditions subsequent and binding upon all the successors in interest of the Grantee as to said land. Copied by G. Cowan Oct. 3, 1939; compared by Stephens.

PLATTED ON INDEX MAP NO. 65 CK

BY H.B.R.

PLATTED ON CADASTRAL MAP NO.

BY

PLATTED ON ASSESSOR'S BOOK NO. /73

BY Aniball 4- 13 - 40

Mulling CROSS REFERENCED BY Rockhold 10-16-39 CHECKED BY

Recorded in Book 16890 Page 295 Official Records Sept. 27, 1939

Palmdale Irrigation District Grantor:

Donald Barker Grantee:

Nature of Conveyance: Grant Deed Date of Conveyance: August 23, 1939

Consideration: \$10.00

Granted for:

All its right, title and interest in and to those Description: certain parcels of land in the County of Los Angeles, State of California, described as follows, to wit:

(1) Lot 49 of the Town and Subs. of Palmdale as per map recorded in Book 52, pages 55 and 56 of Misc'l. Records of Los Angeles County.
(2) That part of Lot 57 of the Town and Subs. of Palmdale as per map recorded in Book 52, pages 55 and 56 of Miscil. Records of Los Angeles County, lying Northerly of a line 300 feet northerly of and parallel with the South line of Olive Street (Ave. Q-7) prolonged westerly to the right of way of the Southern Pacific Railroad Company, except, Beginning at the Northwest corner of said Lot 57, thence Southerly along the West line of said lot 147.67 feet, thence at right angles Easterly to the East line of said lot 57, thence Northerly along the East line of said lot to the Northeast corner, thence Westerly along the North line of said lot to the point of beginning beginning.

(3) That portion of the Southeast quarter of Section 35, Township 6 North, Range 12 West, S.B.B.&M. lying west of the right of way of the Southern Pacific Railroad Company, except the following described

portions, to wit:

Beginning at the Southwest corner of the Southeast quarter of

said Sec. 35, thence Northerly along the half section line 858.74 feet, thence N. 39°36'20" E. 1410 feet more or less to the West line of the R/wy of the Southern Padfic Railroad Company, thence Southerly following the line of said R/wy to the South line of said Sec. 35, thence Westerly along the Southline to the point of beginning, and, The North 450 feet of the West 222 feet of the Southeast quarter said Sec. 35, and,

The East 96 feet of the West 414 feet of the North 450 feet of

the Southeast quarter of said Sec. 35, and,

The East 96 feet of the West 414 feet of the South 450 feet of the North 900 feet of the Southeast quarter of said Sec. 35, and, The East 192 feet of the West 702 feet of the South 450 feet of

the North 1350 feet of the Southeast quarter of the said Sec. 35, and, The West 318 feet of the South 450 feet of the North 900 feet of the Southeast quarter of said Sec. 35

RESERVING, however, to the Grantor, and excepting from this

conveyance certain easements as follows;
(a) Rights of way for any and all pipe lines and structures, if any there be, belonging to the District and now upon any part of said land. (b) Right

(b) Rights of way for the installation, maintenance, use, operation and repair of such pipe lines for irrigation and domestic water service as may heeafter be found to be necessary by the District for the distribution of water. Copied by G. Cowan Oct. 3, 1939; compared by Stephens.

PLATTED ON INDEX MAP NO. 65%

BY H.B.R.

PLATTED ON CADASTRAL MAP NO. _

BY

PLATTED ON ASSESSOR'S BOOK NO. 467

CHECKED BY Kunball CROSS REFERENCED BY Rockhold 10-16-39

Recorded in Book 16834 Page 338 Official Records Sept. 29, 1939 Grantor: Mary Hora Heylek, formerly Mary Hora Grantee: Los Angeles City High School District of Los Angeles County Nature of Conveyance: Quitclaim Deed Date of Conveyance: September 7, 1939 Consideration: \$1.00 Franted for: Lot 1 of Tract No. 5117, as per map recorded in Book 56, Page 58 of Maps, Records of Los Angeles Description: County. Accepted by Board of Education September 25, 1939 Copied by G. Cowan Oct. 4, 1939; compared by Stephens. PLATTED ON INDEX MAP NO. 24% BY H.B.R. PLATTED ON CADASTRAL MAP NO. BY PLATTED ON ASSESSOR'S BOOK NO. 201 OK BY J. Willer. CHECKED BY Koloncly CROSS REFERENCED BY Rockhold 10-18-39 Recorded in Book 16873 Page 233 Official Records Sept. 29, 1939 Long Beach City School District of Los Angeles County O. O. McPheeters Nature of Conveyance: Quitclaim Deed Date of Conveyance: January 3, 1939 Consideration: Granted for: Lots 341 and 342 of Tract 5134, Description: County of Los Angeles, as per map recorded in Book 58, Pages 19 and 20 of maps in the office of the County Recorder of said Los Ageles County.
Copied by G. Cowan Oct. 4, 1939; compared by Stephens. PLATTED ON INDEX MAP NO. 30% BY H.B.R. PLATTED ON CADASTRAL MAP NO. PLATTED ON ASSESSOR'S BOOK NO. 417 OK BY Romanda 4-23-40 CHECKED BY Juntal CROSS REFERENCED BY Rockhold 10-19-39

Recorded in Book 16943 Page 100 Official Records Sept.27,1939 Pacific Electric Railway Company, a corporation

Grantee: State of California
Nature of Conveyance: Grant Deed
Date of Conveyance: August 9, 1939 C.S.B-1283 See Next Page ~ Consideration:

Granted for:

Highway Purposes All that portion of the strip of land 60 feet in width conveyed by A. B. Chapman Estate, et. Description: al., to Pacific Electric Railway Company by deed recorded in Book 6758, Page 192 of Deeds,
Los Angeles County Records, lying 50 feet on
either side of the southerly prolongation of a
line which is parallel to and 50 feet easterly,
measured at right angles, from the easterly
line of Lot 10 of Tract No. 7987, recorded in
Man Book 139 Page 61 and 62 Page of Log Map Book 139, Page 61 and 62, Records of Los

Angeles County. The parcel of land above described being shown colored red on Plat C.E.K. 2178 hereto attached and made a part

hereof.

Signed by Pacific Electric Railway Company and State of California, Department of Public Works Copied by G. Cowan Oct. 3, 1939; compared by Stephens.

PLATTED ON INDEX MAP NO.

44 BY Woodley 11-14-39

PLATTED ON CADASTRAL MAP NO.

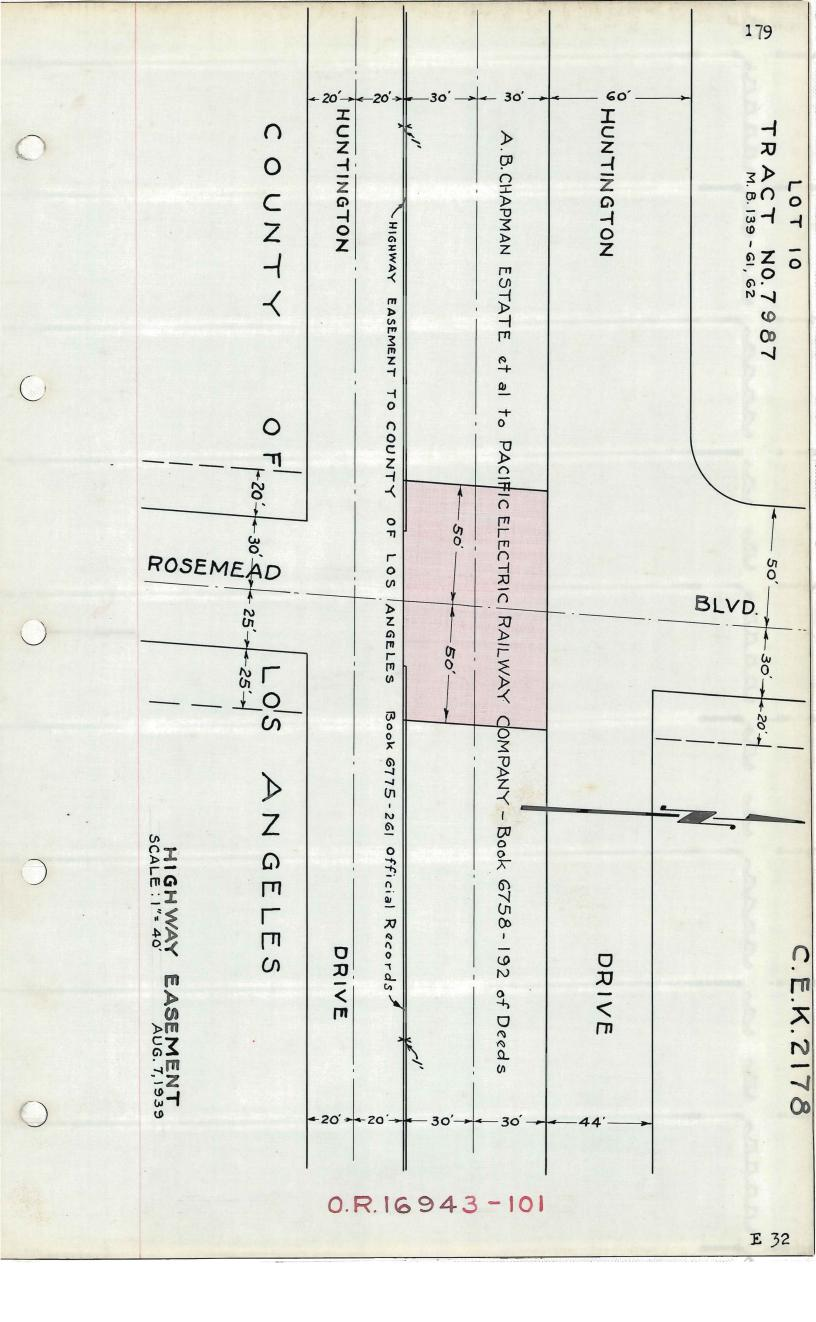
BY

PLATTED ON ASSESSOR'S BOOK NO.

65 BY Hubbard 12-29-39

CHECKED BY Mills

CROSS REFERENCED BY Rockhold 10-19-39



This Page Is Intentionally Blank

Recorded in Book 16949 Page 94 Official Records Sept. 29, 1939 Grantor: Margarita H. Jacobsen, who acquired title as Margarita Hamilton, and Clarence E. Jacobsen

Grantee: State of California

Nature of Conveyance: Grant Deed

Date of Conveyance: September 9, 1939 Consideration: \$10.00 Granted for: The Southerly 45 feet of Lot 9 in Block 59 of Description: Tract No. 5609, per map recorded in Book 65, pages 72 and 73, of Maps, records of Los Angeles County.
Accepted by State of California 9-19-39 Copied by G. Cowan Oct. 4, 1939; compared by Stephens. 21 BY V.H. Brown 1-31-40 PLATTED ON INDEX MAP NO. PLATTED ON CADASTRAL MAP NO. BY PLATTED ON ASSESSOR'S BOOK NO. ASS BY CHECKED BY Kimball CROSS REFERENCED BY Rockhold 10-19-39 Recorded in Book 16954 Page 69 Official Records Sept. 29, 1939 Evelyn E. Jennings and Everett V. Jennings State of California Nature of Conveyance: Grant Deed Date of Conveyance: September 13, 1939 C.F. 2100 Consideration: \$10.00 Granted for: Description: Lot 11 in Block 123 of Tract No. 5609 per map recorded in Book 76, pages 68 to 71 inclusive, of Maps, records of Los Angeles County.

Accepted by State of California Sept. 19, 1939
Copied by G. Cowan Oct. 4, 1939; compared by Stephens. 21 BY V.H. Brown 1-31-40 PLATTED ON INDEX MAP NO. PLATTED ON CADASTRAL MAP NO. BY PLATTED ON ASSESSOR'S BOOK NO. 544 BY Remele 1-10-20 CHECKED BY Shimball CROSS REFERENCED BY Rockhold 10-19-39 Recorded in Book 16967 page 4 Official Records Sept. 29, 1939 Grantor: Dorothy K. Walker who acquired title as Dorothy M. Kimbley, and Harold B. Walker
Grantee: State of California
Nature of Conveyance: Highway Deed
Date of Conveyance: September 7, 1939
Consideration: \$1.00
Granted for: Public Highway C.F. 2085 The Southwesterly 20 feet of Lot 32 of Tract No. Description:

5109 shown on map recorded in Book 91 at pages 61 to 63 inclusive, of Maps in the office of the Recorder of said Los Angeles County.

Accepted by State of California Sept. 26, 1939 Copied by G. Cowan Oct. 4, 1939; compared by Stephens.

PLATTED ON INDEX MAP NO. _

2/ BY V.H. Brown 1-31-40

PLATTED ON CADASTRAL MAP NO.

BY

PLATTED ON ASSESSOR'S BOOK NO. 573 BY Hubbard 1-10-40 CHECKED BY Knuball CROSS REFERENCED BY Rockhold 10-18-39

Recorded in Book 16953 Page 53 Official Records Sept. 27, 1939 Grantor: Pacific Electric Railway Company, a corporation Grantee: State of California
Nature of Conveyance: Grant Deed C.F.2085

Date of Conveyance:

Consideration:

July 12, 1939

See Next Page

Granted for:

Granted for: <u>Highway Purposes</u>
Description: All that portion of the Pacific Electric Railway Company's 50 foot right of way (shown as Los Angeles and Pacific R. R. Right of Way on map of Venice Gateway, recorded in Book 7
Page 161 of Maps, Records of Los Angeles County),
and all that portion of said Pacific Electric
Railway Company's 60 foot right of way (shown
as L.A.P.R.R.A. of W on Map of Tract No. 1626,
recorded in Book 20, Page 81 of Maps, Records of
said County) included within a strip of land 100
feet in width lying 50 feet on each side of the feet in width, lying 50 feet on each side of the following described centerline:

Beginning at the intersection of a line parallel with and distant northeasterly 10 feet, measured at right angles from the centerline of Lincoln Boulevard, 60 feet wide, (shown as Compton and Santa Monica Road on said Map of Tract No. 1626), with a line parallel with and distant northwesterly 17.5 feet, measured at right angles from the northwesterly line of said 60 foot right of way; thence from said point of beginning southeasterly in a direct line to the point of intersection of the centerline of Lincoln Boulevard, 60 feet wide, shown as Compton and Santa Monica Road on map of Coeur d'Alene Place, recorded in Book 7, Page 139 of Maps, Records of said County, with the northeasterly prolongation of the northwesterly line of Lot 13 of said Coeur d'Alene Place.

The above described property being shown colored red on drawing CEK 2176 hereto attached and made a part hereof. Signed by Pacific Electric Railway Company and State of Californa, Department of Public Works
Copied by G. Cowan Oct. 3, 1939; compared by Stephens.

PLATTED ON INDEX MAP NO.

21 BY V.H. Brown 1-31-40

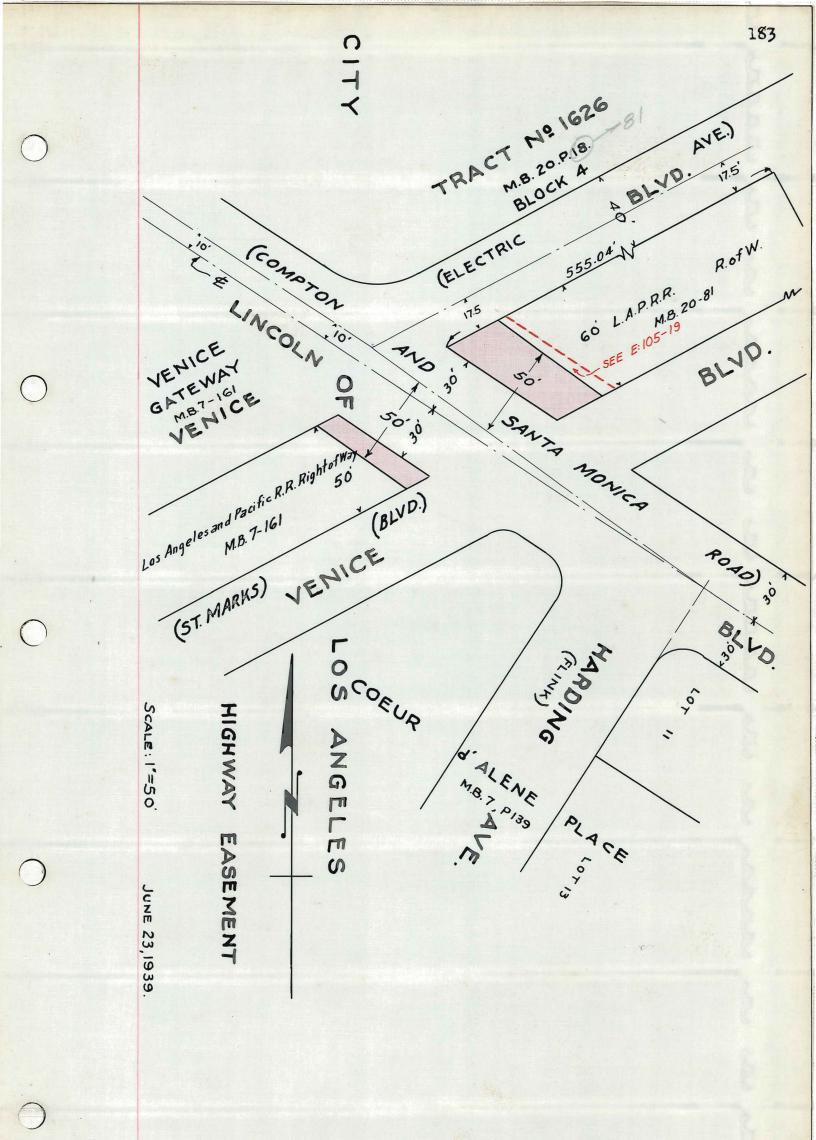
PLATTED ON CADASTRAL MAP NO.

BY

PLATTED ON ASSESSOR'S BOOK NO.

6/4 BY Hubbard 1-10-40

CHECKED BY Kingel 274 CROSS REFERENCED BY Rockhold 10-18-39



C.E.K. 2176 O.R. 16953 - 55 This Page Is Intentionally Blank

Recorded in Book 16954 Page 67 Official Records Sept. 29, 1939

Hal M. Selby and Gertrude E. Selby

State of California

Nature of Conveyance: Highway Deed Date of Conveyance: August 3, 1939

C.S.7873

Consideration: \$1.00

Granted for:

Description:

Public Highway That portion of Lot H of Rancho Las Virgenes described in deed to Hal M. Selby and wife, recorded in Book 5684 at page 368 of Official Records of said County (being the westerly portion of Parcel 28 shown on Licensed Surveyor's Map filed in Book 15 at pages 8 and 9 of Record of Surveys, in the office of the County Recorder of said County) included within a strip of land 100 feet wide, being 50 feet wide on

each side of the following described center line:
Beginning at the westerly terminus of that certain course in the Beginning at the westerly terminus of that certain course in the center line of the State Highway known as Ventura Boulevard described as having a bearing of N. 38°44' W., and a length of 607.29 feet in deed to the State of California, recorded in Book 5826 at page 320 of Deeds, in the office of said Recorder; thence along said center line and the Easterly prolongation thereof S. 38°40' E., 1080.16 feet; thence Easterly and tangent to the last described course, along a curve, concave Southerly, having a radius of 5000 feet, through an angle of 19°37'15", an arc distance of 1712.24 feet; thence tangent to said curve S. 69°02'45" E., 349.97 feet; thence Easterly and tangent to the last described course, along thence Easterly and tangent to the last described course, along a curve concave Northerly, having a radius of 3000 feet, through an angle of 10°23'15", an arc distance of 543.89 feet to the point of tangency thereof with the Westerly prolongation of that certain course in thecenter line of said Ventura Boulevard described in said deed as having a bearing of N. 79°17' W., and a length of 1598.43 feet; thence along said course prolonged and along said Course S. 79°26' E., 1132.77 feet to a point therein which is distant thereon N. 79°26' W., 475.90 feet from the easterly terminus thereof.

For the considerations named above, the undersigned hereby grant to the State of California the privilege and right to extend and maintain drainage structures, 1 to 1 excavation slopes and 1-1/2 to 1 embankment slopes on the land of the undersigned, beyond the limits of the above described portion of Parcel 28, where required for the construction and maintenance of a 100-foot width of roadbed; also the privilege and right to plant and maintain grass, plants, and/or trees on said slopes for the protection and beautification

Accepted by State of California Sept. 19, 1939 Copied by G. Cowan Oct. 4, 1939; compared by Stephens

PLATTED ON INDEX MAP NO.

19 BY V.H. Brown 11-16-39

PLATTED ON CADASTRAL MAP NO.

BY

PLATTED ON ASSESSOR'S BOOK NO.

176 BY Hubbard 4-23-40

CHECKED BY Jun (1800)

CROSS REFERENCED BY Pockhold 10-19-39

Recorded in Book 16872 Page 262 Official Records Sept. 29, 1939

Cora B. Withington

Grantee: State of California
Nature of Conveyance: Highway Deed
Date of Conveyance: September 7,1939

C.F. 2085

\$1.00 Consideration:

Public Highway Granted for:

Description:

The Southwesterly 30 feet of Lots 5 and 6 of Tract No. 6609 shown on map recorded in Book 80 at page 95 of Maps in the office of the Recorder of said

Los Angeles County. Accepted by State of California Sept. 19% 1939

Copied by G. Cowan Oct. 4, 1939; compared by Stephens.

PLATTED ON INDEX MAP NO.

21 BY V.H. Brown 1-31-40

PLATTED ON CADASTRAL MAP NO.

BY

PLATTED ON ASSESSOR'S BOOK NO.

614 BY Hubbard 1-11-40

CHECKED BY Kin ball CROSS REFERENCED BY Rockhold 10-18-39

Recorded in Book 16911 Page 75 Official Records Sept. 29, 1939 Grantor: Thelma M. King- and Howard C. King Grantee: State of California
Nature of Conveyance: Grant Deed C.F. 2100

Date of Conveyance: September 14, 1939 \$10.00

Consideration: Granted for:

Lot 26 in Block 134 of Tract No. 5609 per map recorded in Book 76, pages 68 to 71 inclusive, of Description: Maps, records of Los Angeles County.

SUBJECT TO:

General and special City and County taxes for the fiscal year 1939-1940, including levies for Los Angeles Municipal Improvement District No. 11.

2. Covenants, conditions, restrictions, reservations, easements and rights of way of record.
Accepted by State of California Sept. 13, 1939

Copied by G. Cowan Oct. 4, 1939; compared by Stephens

PLATTED ON INDEX MAP NO.

21 BY V.H. Brown 1-31-40

PLATTED ON CADASTRAL MAPNO.

BY

BY LaRouch 1-10-44 PLATTED ON ASSESSOR'S BOOK NO. 54-4

Limball CROSS REFERENCED BY Rockhold 10-19-39 CHECKED BY ___

Recorded in Book 16958 Page 43 Official Records Sept. 29, 1939 Grantor: Los Angeles City School District of Los Angeles County Grantee: State of California
Nature of Conveyance: Highway Deed
Date of Conveyance: September 11, 1939

C.S.B-1515-1

Consideration: \$1.00

Granted for: Description:

Public Highway

A strip of land 10 feet wide, being the Easterly 10 feet of the Westerly 50 feet of the North 234 feet of the South 382 feet of Lot 16 in Section 28 of Subdivision No. 1 of the property of the Porter Land & Water Company, as shown on map thereof recorded in Book 31, pages 3 to 6, inclusive, of Miscellaneous Records in the office of the Recorder of Los Angeles County.

In the event grantee ceases to use said real property for public street purposes, then all rights of grantee herein shall cease, and the above-described property shall automatically revert thereby to grantor, free and clear of the easement or estate hereby granted, and grantor may reenter and retake full possession of said premises, it have an easement of the cardidoration horses that use it being an essential part of the consideration hereof that use by grantee of said premises for public street purposes is a condition for the continuing of grantee's easement or estate here-

Accepted by State of California Sept. 19, 1939 Copied by G. Cowan Oct. 4, 1939; compared by Stephens.

PLATTED ON INDEX MAP NO.

53 BY Hyde 2-8-40

PLATTED ON CADASTRAL MAP NO.

BY

PLATTED ON ASSESSOR'S BOOK NO. .

BY

CHECKED BY

CROSS REFERENCED BY Rockhold 12-6-39

```
Recorded in Book 16909 Page 208 Official Pecords Sept. 29, 1939 Grantor: Arnold Flury and Martha Flury
                   State of California
Grantee:
Nature of Conveyance: Highway Deed Date of Conveyance: September 9, 1939
Consideration: $1.00
Granted for: Public Highway
Description: The East 20 feet of the West 60 feet of the North
118 feet of the South 148 feet of Lot 16 in Section
28 of Subdivision No. 1 of the property of the Porter
Land & Water Company, as shown on map thereof re-
Recorder of said Los Angeles County.

EXCEPTING from the above described portion of Lot 16 the East 10
feet of the North 68 feet.
Accepted by State of California Sept. 26, 1939
Copied by G. Cowan Oct. 4, 1939; compared by Stephens.
                                                           53 BY Hyde 2-8-40
PLATTED ON INDEX MAP NO.
PLATTED ON CADASTRAL MAP NO.
                                                                        BY Kunball 1-5-40
PLATTED ON ASSESSOR'S BOOK NO. 689
                            Timbell CROSS REFERENCED BY Rockhold 12-6-39
CHECKED BY
Recorded in Book 16938 Page 102 Official Records Sept. 29, 1939
                 Dora Lane
Grantee: State of California
Nature of Conveyance: Highway Deed
Date of Conveyance: September 14, 1939
                                                                                          C.S.B-1515-2
Consideration: #1.00
                          Public Highway

A strip of land 20 feet wide, being the easterly 20 feet of the southerly 100 feet of Lot 318 of Tract
No. 2899, shown on map thereof recorded in Book 30 at page 34 of Maps, in the office of the County
Recorder of said Los Angeles County.
Granted for:
Description:
It is understood that the State of California may, at its option, divide said public highway by the construction of a central dividing strip and the undersigned hereby consent to same.

Accepted by State of California Sept. 26, 1939
Copied by G. Cowan Oct. 4, 1939; compared by Stephens.
                                                             56 BY 1.H. Brown 12-4-39
PLATTED ON INDEX MAP NO.
PLATTED ON CADASTRAL MAP NO.
PLATTED ON ASSESSOR'S BOOK NO.
 CHECKED BY
                                          CROSS REFERENCED BY Rockhold 12-5-39
Recorded in Book 16958 Page 42 Official Records Sept. 29, 1939
                 William D. Bennett and Caroline W. Bennett
Grantee: State of California
Nature of Conveyance: Highway Deed
Date of Conveyance: September 14, 1939
                                                                                              C.S.B-1515-2
                            $1.00
 Consideration:
                          Public Highway

A strip of land 20 feet wide, being the easterly 20 feet of the northerly 93 feet of Lot 320 of Tract No. 2899, shown on map thereof recorded in Book 30 at page 34 of Maps, in the office of the County Recorder of said Los Angeles County.
Granted for:
Description:
It is understood that the State of California may, at its option, divide said public highway by the construction of a central dividing strip and the undersigned hereby consent to same.

Accepted by State of California Sept. 26, 1939
Copied by G. Cowan Oct. 4, 1939; compared by Stephens/ E-32
```

56 BY V.H. Brown 12-4-39 188 PLATTED ON INDEX MAP NO. PLATTED ON CADASTRAL MAP NO. 6 7 689 BY PLATTED ON ASSESSOR'S BOOK NO. CROSS REFERENCED BY Rockhold 12-5-39 CHECKED BY Recorded in Book 16938 Page 103 Official Records Sept. 29, 1939 C. B. Cook Grantor: State of California Grantee: Nature of Conveyance: Grant Deed C.S.B-1281-1 Date of Conveyance: August 30, 1939 Consideration: **\$10.00** Granted for: PARCEL 1: - The Southerly 40.00 feet of Lot F of Alde Description: Tract, as shown on map thereof recorded in Book 14 at page 163 of Maps, in the office of the Recorder of said Los Angeles County.
The Southerly 40.00 feet of Lot 204 of PARCEL 2: -Home Acre Tract, shown on map thereof recorded in Book 10 at pages 154 and 155 of Maps in the office of the Recorder of said Los Angeles County. Ornia Sept. 19, 1939 Accepted by State of California Sept. 19, Copied by G. Cowan Oct. 4, 1939; compared by Stephens. PLATTED ON INDEX MAP NO. 7 BY V.H. Brown 12-13-39 PLATTED ON CADASTRAL MAP NO. __/288288 BY MOORE 3 - 25-40 PLATTED ON ASSESSOR'S BOOK NO. 436 CROSS REFERENCED BY Rockhold 10-17-39 CHECKED BY J. Wilson Recorded in Book 16909 Page 202 Official Records Sept. 29, 1939 Charles B. Cook State of California Nature of Conveyance: Grant Deed C.S.B-1281-1 Date of Conveyance: August 30, 1939 \$10.00 Consideration: Granted for: Description: The Southerly 40.00 feet of Lot 203 of Home Acre Tract as shown on map thereof recorded in Book 10 at pages 154 and 155 of Maps in the office of the Recorder of said Los Angeles County.

Accepted by State of California Sept. 19, 1939 Copied by G. Cowan Oct. 4, 1939; compared by Stephens.

PLATTED ON CADASTRAL MAP NO. 1008288 BY

PLATTED ON ASSESSOR'S BOOK NO. 436 BY MOORE 3-25-40

CHECKED BY

CROSS REFERENCED BY Rockhold 10-17-39

7 BY V.H. Brown 12-13-39

C.S.B-1281-2

Recorded in Book 16948 Page 95 Official Records Sept. 29, 1939

Grantor: Adela Holzman Schepps Grantee: State of California

Nature of Conveyance: Grant Deed

Date of Conveyance: August 14, 1939

Consideration: \$10.00

PLATTED ON INDEX MAP NO.

Granted for:

Description: The North 40 feet of Lot 22 in Block 33 of Tract No. 4190, shown on map recorded in Book 48 at pages 7 and 8 of Maps in the office of the Recorder of said Los Angeles County.

ALSO that portion of said lot described as follows:
Beginning at the southeast corer of said lot; thence Northerly along the east line of said lot to the intersection thereof with the south line of the above described North 40 feet of said lot; thence Westerly along said south line 15 feet; thence Southeasterly in a direct line to the point of beginning.

Accepted by State of California Sept. 26, 1939
Copied by G. Cowan Oct. 4, 1939; compared by Stephens.

E-32

36 BY Woodley 10-24-39 PLATTED ON INDEX MAP NO. _

PLATTED ON CADASTRAL MAP NO. /238233 BY

PLATTED ON ASSESSOR'S BOOK NO. 729 BY MOORE 2-8-40

CHECKED BY Knin Ball CROSS REFERENCED BY Rockhold 10-17-39

Recorded in Book 16872 Page 259 Official Records Sept. 29, 1939 Grantor: P. G. Mocerino and Agnes Mocerino and Denman O. Trout

Grantee: State of California
Nature of Conveyance: Quitclaim Deed
Date of Conveyance: August 31, 1939
Consideration: \$1.00

C.9.B-1281-2

Granted for:

All right, title or interest in and to all that Description: certain real property, lying and being in the County of Los Angeles, State of California, and particularly described as follows, to wit:

Lot 22 in Block 33 of Tract No. 4190, shown on map thereof recorded in Book 48 at pages 7 and 8 of Maps, in the office of the County Recorder of said Los Angeles County. Accepted by State of California Sept. 26, 1939 Copied by G. Cowan Oct. 4, 1939; compared by Stephens.

PLATTED ON INDEX MAP NO.

36 BY Woodley 10-24-39

PLATTED ON CADASTRAL MAP NO. 1288232 BY

PLATTED ON ASSESSOR'S BOOK NO. 729 OK BY Moore 2-8-40

CHECKED BY Kimball CROSS REFERENCED BY Rockhold 10-17-39

Recorded in Book 16866 Page 219 Official Records Sept. 29, 1939 Grantor: Los Angeles City School District of Los Angeles County Grantee: Los Angeles City High School District of Los Angeles Co. Nature of Conveyance: Grant Deed

Nature of Conveyance: Grant Deed
Date of Conveyance: Sept. 25, 1939

Consideration: \$11,000.00

Granted for:

PARCEL 1: - Lots 1 and 57 to 61, inclusive, of Tract No. 1467, as per map recorded in Book 18 Page 176 of Maps, Records of Los Angeles County; and PARCEL II: -Part of Lot 2 of Partition Map of Lots 3 and 4 and the East half of the Southwest Description:

quarter of Section 18 and the Mortheast quarter of the Northwest quarter of Section 19, Township 1 South, Range 12 West, S.B.M., constituting the Smith Estate, as per map recorded in Book 6 Page 156 of Miscellaneous Records of said County, acquired by Farmdale School District of Los Angeles County by deed dated April 6, 1892, and recorded April 7, 1892, in Book 780 Page 307 of Deeds, Records of Los Angeles County:

Los Angeles County; said parcels I and II now comprising a portion of Tract No. 11431, recorded on June 24, 1939, in Map Book 218, Pages 36 and 37, Records of Los Angeles County.

Accepted by Board of Education Sept. 25, 1939 Copied by G. Cowan Oct. 4, 1939; compared by Stephens.

-PLATTED ON INDEX MAP NO. 8 º

BY H.B.R.

PLATTED ON CADASTRAL MAP NO.

BY

By hight 4-17-46 PLATTED ON ASSESSOR'S BOOK NO. 23/

CHECKED BY WWW CROSS REFERENCED BY Rockhold 10-24-39 E-32

Recorded in Book 16867 Page 171 Official Records Sept. 29, 1939

Grantor: Frank B. Moore
Grantee: County of Los Angeles
Nature of Conveyance: Road Deed
Date of Conveyance: March 17, 1939

C.S.B-1319-4

Consideration:

Granted for: CLARA STREET
Road District: 114
Search No. 5 - 58

C. S. Map No.

The northerly 5 feet of Lot 28, Block U, Tract No. 349, as shown on map recorded in Book 14, pages 194 and 195, of Maps, records of the County of Description: Los Angeles.

To be known as CLARA STREET.

Description approved 9-20-39 by F. S. Dodds, Deputy

Form approved by W. B. McKesson, Deputy

Accepted by Bd. of Sup. 9-26-39; Min.Vol. 254, Page
Copied by G. Cowan Oct. 5, 1939; compared by Stephens.

PLATTED ON INDEX MAP NO.

7 BY Hyde 12-19-39

998229 BY Drown -1-26-40 PLATTED ON CADASTRAL MAP NO.

PLATTED ON ASSESSOR'S BOOK NO.

Suntal CROSS REFERENCED BY Rockhold 12-11-39 CHECKED BY

Recorded in Book 16883 Page 325 Official Records Sept. 29, 1939 Grantor: David Jones and Mathilda Jones, also known as

Matilda Jones

Grantee: County of Los Angeles
Nature of Conveyance: Road Deed
Date of Conveyance: March 17, 1939

Road District: Search No. 5 - 61 C. S. Map No. B-/3/9-4

Consideration:

Granted for: Description:

The northerly 5 feet of Lot 22, Block U, Tract No. 349, as shown on map recorded in Book 14, pages 194 and 195, of Maps, records of the County of Los Angeles.

333 B**Y**

To be known as CLARA STREET.

Description approved 9-20-39 by F. S. Dodds, Deputy
Form approved by W. B. McKesson, Deputy
Accepted by Bd. of Sup. 9-26-39; Min.Vol.254, Page Copied by G. Cowan Oct. 5, 1939; compared by Stephens.

PLATTED ON INDEX MAP NO.

7 BY Hyde 12-19-39

N. G.

BY Drown 1-26-40 PLATTED ON CADASTRAL MAP NO. 998229

PLATTED ON ASSESSOR'S BOOK NO. 333 BY

Kimball CROSS REFERENCED BY Rockhold 12-11-39 CHECKED BY

Recorded in Book 16903 Page 145 Official Records Sept. 29, 1939 Sarah F. Arnott, Administratrix of the Estate of Grantor:

Andrew Arnott, Deceased

Grantee: County of Los Angeles Nature of Conveyance: Road Deed

Date of Conveyance: April 5, 1939 Consideration:

Granted for: CLAFA STREET Road District: 114

Search No. 5 - 24

C. S. Map No.

The southerly 5 feet of Lot 24, Block W, Tract No. 349, as shown on map recorded in Book 14, pages 194 and 195, of Maps, records of the County of Los Description:

To be known as CLARA STREET.

E-32

Description approved 9-15-39 by F. g. Dodds, Deputy Form approved by W. B. McKesson, Deputy Accepted by Bd. of Sup. 9-26-39; Min. Vol. 254, Page - Copied by G. Cowan Oct. 5, 1939; compared by Stephens.

PLATTED ON INDEX MAP NO.

フ BY

PLATTED ON CADASTRAL MAP NO. 998229 BY Drown 1-26-40

333 BY Hubbard 2-6-40 PLATTED ON ASSESSOR'S BOOK NO.

CHECKED BY CROSS REFERENCED BY Rockhold 12-11-39

Recorded in Book 16911 Page 77 Official Records Sept. 29, 1939

Ruth M. Townsend

Grantee: County of Los Angeles Nature of Conveyance: Road Deed Road Deed Date of Conveyance: April 18, 1939

Consideration:

CLARA STREET Granted for:

Road District: Search No. 5 - 62

C. S. Map No.

The northerly 5 feet of Lot 20, Block U, Tract No. 349, as shown on map recorded in Book 14, pages 194 and 195, of Maps, records of the County of Los Angeles. Description:

To be known as CLARA STREET. Description approved 9-20-39 by F. S. Dodds, Deputy Form approved by W. B. McKesson, Deputy Accepted by Bd. of Sup. 9-26-39; Min. Vol. 254, Page - Copied by G. Cowan Oct. 5, 1939; compared by Stephens.

PLATTED ON INDEX MAP NO.

7 BY Hyde 12-19-39

PLATTED ON CADASTRAL MAP NO. 198229 BY Drown

PLATTED ON ASSESSOR'S BOOK NO. ____ 333 BY Hubbard 2-5-40

Kniball CROSS REFERENCED BY CHECKED BY Rockhold 12-11-37

Recorded in Book 16954 page 70 Official Records Sept. 29, 1939

Grantor: C. H. Wulfestieg

Grantee: County of Los Angeles
Nature of Conveyance: Road Deed Date of Conveyance: March 16, 1939

Consideration:

C.S.B-1319-4

C.S.B-1319-4

Granted for: CLARA STREET Road District: 114

Search No. 5 - 63

C. S. Map No.

The northerly 5 feet of Lot 18, Block U, Tract No. 349, as shown on map recorded in Book 14, pages 194 and 195, of Maps, records of the County of Los Description: Angeles.

To be known as CLARA STREET. Description approved 9-20-39 by F. S. Dodds, Deputy Form approved by W. B. McKesson, Deputy Accepted by Bd. of Sup. 9-26-39; Min. Vol. 254, Page -Copied by G. Cowan Oct. 5, 1939; compared by Stephens.

PLATTED ON INDEX MAP NO.

7 BY Hyde 12-19-39

998229 BY Drown 1-26-40 PLATTED ON CADASTRAL MAP NO.

PLATTED ON ASSESSOR'S BOOK NO. 333 BY Hubbard 2-5-40

CHECKED BY _ May wirk CROSS REFERENCED BY Rockhold 12-11-39

Recorded in Book 16938 Page 105 Official Grantor: Herman Smilde and Rose Smilde Grantee: County of Los Angeles
Nature of Conveyance: Road Deed
Date of Conveyance: March 16, 1939
Consideration:
Granted for: CLARA CORREGIO Official Records Sept. 29, 1939 C.S.B-1319-4 Granted for: CLARA STREET Road District: 114 Search No. 5 - 65 C. S. Map No. Description: The northerly 5 feet of Lot 14, Block U, Tract No. 349, as shown on map recorded in Book 14, pages 194 and 195, of Maps, records of the County of Los Angeles. To be known as CLARA STREET.

Description approved 9-20-39 by F. S. Dodds, Deputy Form approved by W. B. McKesson, Deputy
Accepted by Bd. of Sup. 9-26-39; Min. Vol. 254, Page -Copied by G. Cowan Oct. 5, 1939; compared by Stephens. PLATTED ON INDEX MAP NO. 7 BY Hyde 12-19-39 PLATTED ON CADASTRAL MAP NO. 998229 BY Drown - 1-26-40 PLATTFD ON ASSESSOR'S BOOK NO. 333 BY Hubbard 2-5-40 CROSS REFERENCED BY Rockhold 12-11-39 CHECKED BY Recorded in Book 16951 Page 30 Official Records Sept. 29, 1939 Grantor: Conrad Martinez and Candelaria Martinez, also known as Condelaria Martinez Grantee: County of Los Angeles
Nature of Conveyance: Road Deed
Date of Conveyance: March 29, 1939 C.S.B-1319-4 Consideration: Granted for: CLARA STREET Road District: 114 Search No. 5 - 40 C. S. Map No. The northerly 5 feet of the westerly 30 feet of the easterly 30 feet of Lot 7, Block E, Tract No. 1662, as shown on map recorded in Book 21, pages 10 and 11, of Maps, records of the County of Los Angeles. Description: To be known as CLAPA STREET. Description approved 9-20-39 by F. S. Dodds, Deputy Form approved by W. B. McKesson, Deputy
Accepted by Bd. of Sup. 9-26-39; Min. Vol. 254, Page Copied by G. Cowan Oct. 5, 1939; compared by Stephens. PLATTED ON INDEX MAP NO. 7 BY Hyde 12-19-39 PLATTED ON CADASTRAL MAP NO. 998229 BY Oronn 1-26-40 PLATTED ON ASSESSOR'S BOOK NO. 33% BY Winball cross referenced by Rockhold 12-8-39 CHECKED BY Recorded in Book 16951 Page 77 Official Records Sept. 29, 1939 Wilda J. Hammer Grantor: Grantee: County of Los Angeles
Nature of Conveyance: Road Deed C.S.B-1319-4 Date of Conveyance: March 16, 1939 Consideration: Granted for: CLARA STREET Road District: 114 Search No. 5 - 66 C. S. Map No. The northerly 5 feet of Lot 12, Block U, Tract No. 349, as shown on map recorded in Book 14, pages 194 and 195, Description: $E\text{-}32_{\text{To}}$ be known as CLARA STREET.

Description approved 9-20-39 by F. S. Dodds, Deputy Form approved by W. B. McKesson, Deputy Accepted by Bd. of Sup. 9-26-39; Min.Vol.254, Page - Copied by G. Cowan Oct. 5, 1939; compared by Stephens.

PLATTED ON INDEX MAP NO.

7 BY Hyde 12-19-39

PLATTED ON CADASTRAL MAP NO. _998229 BY Orown 1-26-40

333 BY Hubbard 2-5-40 PLATTED ON ASSESSOR'S BOOK NG.

Kumball CROSS REFERENCED BY CHECKED BY Rockhold 12-11-39

Recorded in Book 16900 Fage 266 Official Records Sept. 29, 1939

Grantor: Arthur F. Wright and Lyle H. Wright Grantee: County of Los Angeles
Nature of Conveyance: Road Deed
Date of Conveyance: March 18, 1939

Consideration:

C.S. B-1319-4

Granted for: CLARA STREET
Road District: 114

Road District:
Search No. 5 - 67
C. S. Map No.
Description: The northerly 5 feet of Lots 8 and 10, Block U,

240 as shown on map recorded in Book Tract No. 349, as shown on map recorded in Book 14, pages 194 and 195, of Maps, records of the County of Los Angeles.

To be known as CLARA STREET. Description approved 9-20-39 by F. S. Dodds, Deputy Form approved by W. B. McKesson, Deputy
Accepted by Bd. of Sup. 9-26-39; Min.Vol.254, Page -Copied by G. Cowan Oct. 5, 1939; compared by Stephens.

PLATTED ON INDEX MAP NO. _

7 BY Hyde 12-19-39

998229 BY Drown -1-26-40 PLATTED ON CADASTRAL MAP NO.

PLATTED ON ASSESSOR'S BOOK NO. 333 BY Support 2-5-40

Kumball CROSS REFERENCED BY Rockhold 12-11-39

Recorded in Book 16864 Page 394 Official Pecords Sept. 29, 1939 Grantor: Carl L. Chase and Elmer T. Chase Grantee: County of Los Angeles
Nature of Conveyance: Road Deed Date of Conveyance: March 17, 1939

Consideration:

C.S.B-1319-4

Road District: 114
Search Mo

C. S. Map No.

Description: The northerly 5 feet of that portion of Lot 1,

Block U, Tract No. 349, as shown on map recorded in

Book 14, pages 194 and 195, of Maps, records of the

County of Los Angeles, described in deed to Clyde F. and Agnes L. Thomas, recorded in Book 14284, page 228, Official Records of said County.

To be known as CLARA STREET.

Description approved 9-20-39 by F. S. Dodds, Deputy Form approved by W. B. McKesson, Deputy.
Accepted by Bd. of Sup. 9-26-39; Min.Vol.254, Page Copied by G. Cowan Oct. 5, 1939; compared by Stephens.

PLATTED ON INDEX MAP NO.

7 BY Hyde 12-19-39

PLATTED ON CADASTRAL MAP NO. 998229 BY Drown - 1-26-40

PLATTED ON ASSESSOR'S BOOK NO.

333 BY HURSBER A

CHECKED BY Kimboll

CROSS REFERENCED BY Rockhold 12-11-39 E-32

Recorded in Book 16868 page 380 Official Records. Sept. 29, 1939

Cecelia C. Lysey, also known as Cecilia C. Lysey County of Los Angeles

Nature of Conveyance: Road Deed Date of Conveyance: March 16, 1939

Consideration:

Granted for: CLAPA STREET Road District: 114

C.S.B-1319-4

Search No. 5 - 70

C. S. Map No.

Description: The northerly 5 feet of that portion of Lot 1, Block U, Tract No. 349, as shown on map recorded in Book 14, pages 194 and 195, of Maps, records of the County of Los Angeles, described in decree of distribution to Cecilia C. Lysey, recorded in Book 13652, page 338, Official Records of said

County. Excepting therefrom that portion thereof within Atlantic

Avenue of Record.

To be known as CLARA STREET. Description approved 9-20-39 by F. S. Dodds, Deputy Form approved by W. B. McKesson, Deputy Accepted by Bd. of Sup. 9-26-39; Min. Vol. 254, Page -Copied by G. Cowan Oct. 5, 1939; compared by Stephens.

PLATTED ON INDEX MAP NO.

7 BY Hyde 12-19-39

998229 BY Drown -1-26-40 PLATTED ON CADASTRAL MAP NO.

PLATTED ON ASSESSOR'S BOOK NO. 333 BY

Kinhall CHECKED BY CROSS REFERENCED BY Rockhold 12-11-39

Recorded in Book 16917 Page 207 Official Records Sept. 29, 1939 Grantor: Susie Arnold Good and Cyrus P. Good, and Albert John Good

Grantee: County of Los Angeles
Nature of Conveyance: Road Deed

Date of Conveyance: March 16, 1939 C.S.B-1319-4

C.S.B-1319-4

Consideration:

Granted for: CLARA STREET
Road District: 114

Search No. 5 - 59 & 78

C. S. Map No.

The northerly 5 feet of Lot 26, Block U, Tract No. 349, as shown on map recorded in Book 14, pages 194 and 195, of Maps, records of the County of Description:

Los Angeles.
To be known as CLARA STREET.
Description approved 9-20-39 by F. S. Dodds, Deputy Form approved by W. B. McKesson, Deputy
Accepted by Bd. of Sup. 9-26-39; Min. Vol. 254, Page Copied by G. Cowan Oct. 5, 1939; compared by Stephens.

PLATTED ON INDEX MAP NO.

7 BY Hyde 12-19-39

PLATTED ON CADASTRAL MAP NO. 998229 BY Drown -1-26-40

PLATTED ON ASSESSOR'S BOOK NO.

Show CROSS REFERENCED BY Rockhold 12-11-39 CHECKED BY _

Recorded in Book 16825 Page 384 Official Records Sept. 29, 1939 Grantor: William A. Wright and Minnie Wright

Grantee: County of Los Angeles
Nature of Conveyance: Road Deed
Date of Conveyance: March 18, 1939
Consideration:
Granted for: CLARA STREET

CLARA STREET

Road District: 114 Search No. 5 - 56 E-32 C. S. Map No.

The northerly 5 feet of Lot 32, Block U, Tract Description: No. 349, as shown on map recorded in Book 14, pages 194 and 195 of Maps, records of the County of Los Angeles.

To be known as CLARA STREET. Description approved 9-20-39 by F. S. Dodds, Deputy
Form approved by W. B. McKesson, Deputy
Accepted by Bd. of Sup. 9-26-39; Min.Vol.254, Page Copied by G. Cowan Oct. 5, 1939; compared by Stephens.

7 BY Hyde 12-19-39 PLATTED ON INDEX MAP NO.

PLATTED ON CADASTRAL MAP NO. _ 998 229 BY Drown -1-26-40

PLATTED ON ASSESSOR'S BOOK NO. 333 BY 100 A AND RESOLUTION

CHECKED BY Kindall CROSS REFERENCED BY Rockhold 12-11-39

Recorded in Book 16917 Page 206 Official Records Sept. 23, 1939

Grantor: Burnie Lee Lett and Helene J. Lett Grantee: County of Los Angeles Nature of Conveyance: Road Deed Date of Conveyance: March 16, 1939

Consideration:

Granted for: CLARA STREET Road District: 114

Search No. 5 - 53

C. S. Map No.

The northerly 5 feet of the easterly 60 feet of the westerly 215 feet of Lot 36, 110ck U, Tract No. 349, as shown on map recorded in Book 14, pages Description: 194 and 195, of Maps, records of the County of Los Angeles.

To be known as CLARA STREET. Description approved 9-20-39 by F. S. Dodds, Deputy Form approved by W. B. McKesson, Deputy Accepted by Bd. of Sup. 9-26-39; Min. Vol. 254, Page - Copied by G. Cowan Oct. 5, 1939; compared by Stephens.

PLATTED ON INDEX MAP NO.

7 BY Hyde 12-19-39

C.5.B-1319-4

PLATTED ON CADASTRAL MAP NO. 998229 BY Orown -1-26-40

PLATTED ON ASSESSOR'S BOOK NO. _ 333 BY Hubbana Brando

CHECKED BY_ CROSS REFERENCED BY Rockhold 12-11-39

Recorded in Book 16917 Page 204 Official Records Sept. 29, 1939 Henrietta Bassett, Nellie B. Sewell, Harry C. Hulbert and Gladys S. Hulbert

Grantee: <u>County of Los Angeles</u> Nature of Conveyance: Road Deed Date of Conveyance: March 16, 1939

Consideration:

Granted for: CLARA STREET Road District: 114

Road District: Search No. 5 - 52 C. S. Map No.

The northerly 5 feet of the easterly 45 feet of the westerly 155 feet of Lot 36, Block U, Tract No. 349, as shown on map recorded in Book 14, pages 194 and 195, of Maps, records of the County of Los Description: Angeles.

To be known as CLARA STREET.
Description approved 9-20-39 by F. S. Dodds, Deputy Form approved by W. B. McKesson, Deputy Accepted by Bd. of Sup. 9-26-39; Min. Vol. 254, Page -Copied by G. Cowan Oct. 5, 1939; compared by Stephens.

C.S.B-1319-4

7 BY Hyde 12-19-39 PLATTED ON INDEX MAP NO. _

PLATTED ON CADASTRAL MAP NO. _298229 BY

PLATTED ON ASSESSOR'S BOOK NO. 333 BY

CHECKED BY Kimball CROSS REFERENCED BY Rockhold 12-11-39

Recorded in Book 16880 Page 287 Official Records Sept. 29, 1939

Grantor: Louis J. Bennett
Grantee: County of Los Angeles
Nature of Conveyance: Road Deed
Date of Conveyance: March 22, 1939
Consideration:

Consideration:

STREET Granted for: CLARA Road District: 114

C.S.B-1319-4 114

Search No. 5 - 50 C. S. Map No.

The northerly 5 feet of the easterly 45 feet of Lot 1, Tract No. 6645, as shown on map recorded in Description: Book 71, page 4, of Maps, records of the County of Los Angeles.

To be known as CLARA STREET. Pescription approved 9-20-39 by F. S. Dodds, Deputy Form approved by W. B. McKesson, Deputy Accepted by Bd. of Sup. 9-26-39; Win. Vol. 254, Page -Copied by G. Cowan Oct. 5, 1939; compared by Stephens.

PLATTED ON INDEX MAP NO.

7 BY Hyde 12-19-39

C.S.B-1319-4

PLATTED ON CADASTRAL MAP NO. 998229 BY Drown -1-26-40

PLATTED ON ASSESSOR'S BOOK NO. *333* BY

Knuball CROSS REFERENCED BY Rockhold 12-8-39 CHECKED BY .

Recorded in Book 16930 Page 131 Official Records Sept. 29, 1939

Louis J. Bennett

Grantee: County of Los Angeles
Nature of Conveyance: Road Deed
Date of Conveyance: March 22, 1939

Consideration:

Granted for: CLARA STREET Road District: 114

Search No. 5 - 49

C. S. Map No.

The northerly 5 feet of the westerly 105 feet of Description: Lot 1, Tract No. 6645, as shown on map recorded in Book 71, page 4, of Maps, records of the County of Los Angeles.

To be known as CLARA STREET. Description approved 9-20-39 by F. S. Dodds, Deputy Form approved by W. B. McKesson, Deputy Accepted by Bd. of Sup. 9-26-39; Min. Vol. 254, Page - Copied by G. Cowan Oct. 5, 1939; compared by Stephens.

PLATTED ON INDEX MAP NO.

7 BY Hyde 12-19-39

PLATTED ON CADASTRAL MAP NO. 99B229 BY Drown

PLATTED ON ASSESSOR'S BOOK NO.

Prince Call CHECKED BY CROSS REFERENCED BY Rochhold 12-8-39

333 BY

Recorded in Book 16922 Page 195 Official Records Sept. 29, 1939 Antoniella Bennett Grantor: Grantee: County of Los Angeles Nature of Conveyance: Poad Deed Date of Conveyance: March 19, 1939 Consideration: C.S.B-1319-4 Granted for: CLARA STREET Road District: 114 Search No. 5 - 48 C. S. Map No. Description: The northerly 5 feet of Lot 9, Tract No. 6645, as shown on map recorded in Book 71, page 4, of Maps, records of the County of Los Angeles.

To be known as CLARA STREET.

Description approved 9-20-39 by F. S. Dodds, Deputy Form approved by W. B. McKesson, Deputy
Accepted by Bd. of Sup.9-26-39; Min. Vol. 254, Page Copied by G. Cowan Oct. 5, 1939; compared by Stephens. PLATTED ON INDEX MAP NO. 7 BY Hyde 12-19-39 PLATTED ON CADASTRAL MAP NO. BY333 BY 🕖 PLATTED ON ASSESSOR'S BOOK NO. Kimball CHECKED BY CROSS REFERENCED BY Rockhold 12-8-39 Recorded in Book 16882 Page 361 Official Records Sept. 29, 1939 Grantor: Casper Hert and Stella Hert County of Los Angeles Nature of Conveyance: Road Deed Date of Conveyance: April 15, 1939 Consideration: Road District: 114 C.S.B-1319-4 Search No. 5 - 47 C. S. Map No. _ The northerly 5 feet of Lot 3, Block E, Tract No. 1662, as shown on map recorded in Book 21, pages Description: 10 and 11, of Maps, records of the County of Los Angeles. To be known as CLARA STREET. Description approved 9-20-39 by F. S. Dodds, Deputy Form approved by W. B. McKesson, Deputy
Accepted by Bd. of Sup. 9-26-39; Min. Vol. 254, Page Copied by G. Cowan Oct. 5, 1939; compared by Stephens. PLATTED ON INDEX MAP NO. 7 BY Hyde 12-19-39 PLATTED ON CADASTRAL MAP NO. BY PLATTED ON ASSESSOR'S BOOK NO. PY BY Minball CHECKED BY CROSS REFERENCED BY Rockhold 12-8-39 Recorded in Book 16907 Page 216 Official Records Sept. 29, 1939 Grantor: George Molnar, Jr. and Charlotte Kutnyak Molnar Grantee: County of Los Angeles
Nature of Conveyance: Road Deed
Date of Conveyance: March 22, 1939 Consideration: C.S. B-1319-4 Granted for: Granted for: <u>CLARA STREET</u> Road District: 114 Search No. 5 - 45 c. S. Map No. Description: The northerly 5 feet of the westerly 52.5 feet of Lot 5, Block E, Tract No. 1662, as shown on map recorded in Book 21, pages 10 and 11, of Maps, records of the County of Los Angeles. E-32

```
To be known as CLARA STREET
Description approved 9-20-39 by F. S. Dodds, Deputy
Form approved by W. B. McKesson, Deputy
Accepted by Bd. of Sup. 9-26-39; Min. Vol. 254, Page -
Copied by G. Cowan Oct. 5, 1939; compared by Stephens.
                                                            7 BY Hyde 12-19-39
PLATTED ON INDEX MAP NO.
PLATTED ON CADASTRAL MAP NO.
                                                          ತ್ತ್ B¥
PLATTED ON ASSESSOR'S BOOK NO.
                     Shimball CROSS REFERENCED BY Rockhold 12-8-39
CHECKED BY
Recorded in Book 16896 Page 263 Official Records Sept. 29, 1939
Grantor: Louis M. Molnar
Grantee: County of Los Angeles
Nature of Conveyance: Road Deed
Date of Conveyance: April 3, 1939
                                                                            C.S.B-1319-4
Consideration:
Granted for: CLARA STREET
Road District: 114
Search No. 5
 Search No. 5 - 44
 C. S. Map No.
                       The northerly 5 feet of the easterly 55 feet of Lot 6, Block E, Tract No. 1662, as shown on map re-
 Description:
 corded in Book 21, pages 10 and 11, of Maps, records of the County of Los Angeles.

To be known as CLARA STREET.

Description approved 9-20-39 by F. S. Dodds, Deputy

Form approved by W. P. McKassan Description
Form approved by W. B. McKesson, Deputy
Accepted by Bd. of Sup. 9-26-39; Min. Vol. 254, Page -
Copied by G. Cowan Oct. 5, 1939; compared by Stephens.
                                                             7 BY Hyde 12-19-39
 PLATTED ON INDEX MAP NO.
 PLATTED ON CADASTRAL MAP NO.
 PLATTED ON ASSESSOR'S BOOK NO.
                         Kindel CROSS REFERENCED BY
 CHECKED BY
                                                                      Rockhold
 Recorded in Book 16970 Page 1 Official Records Sept. 29, 1939
                 John William Wallander and Claudia O. Wallander, also
 known as Claudie O. Wallander - Grantee: County of Los Angeles
Nature of Conveyance: Road Deed
 Date of Conveyance: March 22, 1939
 Consideration:
                                                                           C.S.B-1319-4
 Granted for: <u>CLARA STREET</u> Road District: 114
 Search No. 5 - 43
 C. S. Map No.
                       The northerly 5 feet of the westerly 50 feet of Lot 6, Block E, Tract No. 1662, as shown on map recorded in Book 21, pages 10 and 11, of Maps, records of the County of Los Angeles.
 Description:
         To be known as CLARA STREET.
 Description approved 9-20-39 by F. S. Dodds, Deputy Form approved by W. B. McKesson, Deputy
 Accepted by Bd. of Sup. 9-26-39; Min. Vol. 254, Page - Copied by G. Cowan Oct. 5, 1939; compared by Stephens.
 PLATTED ON INDEX MAP NO.
                                                              7 BY Hyde 12-19-39
```

BY

CROSS REFERENCED BY Rockhold 12-8-39

 \mathbf{E} 32 PLATTED ON CADASTRAL MAP NO. _

PLATTED ON ASSESSOR'S BOOK NO.

CHECKED BY Kumball

C.S.B-1319-4

Recorded in Book 16840 page 354 Official Records Sept. 29, 1939 Grantor: Claude Ware, also known as Claude E. Ware; Mrs. L. C. Ware, also known as Lettie C. Ware

Grantee: County of Los Angeles
Nature of Conveyance: Road Deed
Date of Conveyance: March 22, 1939
Consideration:

Granted for: <u>CLARA STREET</u>
Road District: 114 Search No. 5 - 42

C. S. Map No.

The northerly 5 feet of the easterly 30 feet of Lot 7, Block E, Tract No. 1662, as shown on map Description: recorded in Book 21, pages 10 and 11, of Maps, records of the County of Los Angeles.

To be known as CLARA STREET. Description approved 9-20-39 by F. S. Dodds, Deputy Form approved by W. B. McKesson, Deputy Accepted by Bd. of Sup. 9-26-39; Min.Vol.254, Page - Copied by G. Cowan Oct. 5, 1939; compared by Stephens.

PLATTED ON INDEX MAP NO.

7 BY Hyde 12-19-39

PLATTED ON CADASTRAL MAP NO.

BY

PLATTED ON ASSESSOR'S BOOK NO. _

CHECKED BY Jum (roll cross referenced by Rockhold 12-8-39

Recorded in Book 16845 Page 236 Official Records Sept. 29, 1939 Grantor: Carl R. Sprecher, also known as C. R. Sprecher, and

MrsJessie M. Sprecher Grantee: County of Los Angeles Nature of Conveyance: Road Deed Date of Conveyance: April 12, 1939 Consideration:

C.S.B-1319-4

Granted for: CLARA STREET
Road District: 114
Search No. 5 - 36

C. S. Map No.

The northerly 5 feet of the westerly 30 feet of Lot 8, Block E, Tract No. 1662, as shown on map Description: recorded in Book 21, pages 10 and 11, of Maps, records of the County of Los Angeles.

To be known as CLARA STREET.

Description approved 9-20-39 by F. S. Dodds, Deputy Form approved by W. B. McKesson, Deputy
Accepted by Bd. of Sup. 9-26-39; Min. Vol. 254, Page Copied by G. Cowan Oct. 5, 1939; compared by Stephens.

PLATTED ON INDEX MAP NO.

7 BY Hyde 12-19-39

PLATTED ON CADASTRAL MAP NO.

PLATTED ON ASSESSOR'S BOOK NO.

333 BY 1/2 - 20 20 1 2 2 2 2 2 2

CHECKED BY Kunball CROSS REFERENCED BY Rockhold 12.8.39

Recorded in Book 16855 Page 368 Official Records Sept. 29, 1939 Grantor: Frank Cimino

Grantee: County of Los Angeles Nature of Conveyance: Road Deed

Date of Conveyance: March 22, 1939

Consideration

Granted for: <u>CLARA STREET</u>
Road District: 114
Search No. 5 - 34
C. S. Map No.

E-32

C.S.B-1319-4

ption: The northerly 5 feet of the westerly 35 feet of the easterly 70 feet of Lot 9, Block E, Tract No. 1662, as shown on map recorded in Book 21, pages 10 and 11, of Maps, records of the County of Los Angeles. To be known as CLARA STREET. Description:

Description approved 9-20-39 by F. S. Dodds, Deputy Form approved by W. B. McKesson, Deputy Accepted by Bd. of Sup. 9-26-39; Min.Vol.254, Page -Copied by G. Cowan Oct. 5, 1939; compared by Stephens.

PLATTED ON INDEX MAP NO. __

7 BY Hyde 12-19-39

PLATTED ON CADASTRAL MAP NO.

BY

PLATTED ON ASSESSOR'S BOOK NO.

Kuuball cross referenced by Rockhold 12-8-39 CHECKED BY

Recorded in Book 16945 Page 79 Official Records Sept. 29, 1939 Grantor: Thomas Paul Wright and Ida M. Wright

Grantee: County of Los Angeles
Nature of Conveyance: Road Deed
Date of Conveyance: April 15, 1939

Consideration:

C.S.B-1319-4

CLARA STREET
114 Granted for: Road District:

Search No. 5 - 15 C. S. Map No.

The southerly 5 feet of the westerly 38 feet of Lot 25, Block D, Tract No. 1662, as shown on map recorded in Book 21, pages 10 and 11, of Maps, records of the County of Los Angeles. Descript ion:

To be known as CLARA STREET. Description approved 9-20-39 by F. S. Dodds, Deputy Form approved by W. B. McKesson, Deputy
Accepted by Bd. of Sup. 9-26-39; Min. Vol. 254, Page -Copied by G. Cowan Oct. 5, 1939; compared by Stephens.

PLATTED ON INDEX MAP NO.

7 BY Hyde 12-19-39

PLATTED ON CADASTRAL MAP NO.

BY

PLATTED ON ASSESSOR'S BOOK NO.

333 BY

Minball CHECKED BY CROSS REFERENCED BY Rockhold 12-8-39

Recorded in Book 16834 Page 383 Official Records Sept. 29, 1939

Grantor: Giovanni Ranelletti and Rosie Ranelletti

Grantee: County of Los Angeles
Nature of Conveyance: Road Deed
Date of Conveyance: March 17, 1939

Consideration:

C.S.B-1319-4

Granted for: <u>CLARA STREET</u> Road District: 114

Search No. 5 - 30 C. S. Map No.

The southerly 5 feet of Lot 10, Block W, Tract No. 349, as shown on map recorded in Book 14, pages 194 and 195, of Maps, records of the County of Los Description:

Angeles.

To be known as CLARA STREET. Description approved 9-20-39 by F. S. Dodds, Deputy Form approved by W. B. McKesson, Deputy Accepted by Bd. of Sup. 9-26-39; Min. Vol. 254, Page -Copied by G. Cowan Oct. 5, 1939; compared by Stephens.

PLATTED ON INDEX MAP NO.

7 BY Hyde 12-19-39

E-32 PLATTED ON CADASTRAL MAP NO. 99,8229 BY Drown -1-26-40

E-32

```
PLATTED ON ASSESSOR'S BOOK NO. __
                                                                     333 BY Hombord F-7-40
                      Kuinball
CHECKED BY
                                     CROSS REFERENCED BY Rockhold 12-11-39
Recorded in Book 16848 Page 389 Official Records Sept. 29, 1939 Grantor: Joseph H. Denman and Malinda Denman Grantee: County of Los Angeles
Nature of Conveyance: Road Deed
Date of Conveyance: March 13, 1939
Consideration:
                                                                              C.S.B-1319-4
Granted for: CLARA STREET
Road District: 114
Search No. 5 - 11
C. S. Wan No.
  . S. Map No.
       ription: The southerly 5 feet of the easterly 70 feet of Lot 22, Block D, Tract No. 1662, as shown on map recorded in Book 21, pages 10 and 11, of Maps, records of the County of Los Angeles.

To be known as CLARA STREET.
Description:
Description approved 9-20-39 by F. S. Dodds, Deputy
Form approved by W. B. McKesson, Deputy
Accepted by Bd. of Sup. 9-26-39; Min. Vol. 254, Page -
Copied by G. Cowan Oct. 5, 1939; compared by Stephens.
PLATTED ON INDEX MAP NO.
                                                                7 BY Hyde 12-19-39
PLATTED ON CADASTRAL MAP NO.
                                                                   RV
PLATTED ON ASSESSOR'S BOOK NO. 333 BY Hubband 2-7-40
                     Kunball.
CHECKED BY
                                      CROSS REFERENCED BY Rockhold 12-8-39
Recorded in Book 16873 Page 231 Official Records Sept. 29, 1939
                Maude H. Somerville and John A. Somerville
Grantor:
                 County of Los Angeles
Conveyance: Road Deed
Grantee: Councy Conveyance: Road Deeu Nature of Conveyance: March 19, 1939
Consideration:
                                                                                 C.S.B-1319-4
Granted for: CLARA STREET
Road District: 114
Search No. 5 - 10
C. S. Map No.
Description: The southerly 5 feet of the westerly 35 feet of
Lot 22, Block D, Tract No. 1662, as shown on map
recorded in Book 21, pages 10 and 11, of Maps,
records of the County of Los Angeles.
To be known as CLARA STREET.
Description approved 9-20-39 by F. S. Dodds, Deputy
Form approved by W. B. McKesson, Deputy
Form approved by W. B. McKesson, Deputy
Accepted by Bd. of Sup. 9-26-39; Min. Vol. 254, Page -
Copied by G. Cowan Oct. 5, 1939; compared by Stephens.
PLATTED ON INDEX MAP NO. _
                                                                 7 BY Hyde 12-19-39
PLATTED ON CADASTRAL MAP NO. ...
                                                                   BY
PLATTED ON ASSESSOR'S BOOK NO.
                                                             333 BY Hunkard 2-7-40
CHECKED BY
                                      CROSS REFERENCED BY Rockhold 12-8-39
Recorded in Book 16879 Page 350 Official Records Sept. 29, 1939
Grantor: H. Louise Leddy
Grantee: County of Los Angeles
Nature of Conveyance: Road Deed
Date of Conveyance: Merch 20, 1939
                                                                                   C.S.B-1319-4
Consideration:
Granted for:
                      CLARA STREET
```

Road District: Search No. 5 - 9

C. S. Map No.

C. S. Map No.

Description: The southerly 5 feet of the easterly one-half of
Lot 21, Block D, Tract No. 1662, as shown on map
recorded in Book 21, pges 10 and 11, of Maps, records
of the County of Los Angeles.

To be known as CLARA STREET.

Description approved 9-20-39 by F. S. Dodds, Deputy
Form approved by W. B. McKesson, Deputy
Accepted by Bd. of Sup. 9-26-39; Min.Vol.254, Page Copied by G. Cowan Oct. 5, 1939; compared by Stephens.

PLATTED ON INDEX MAP NO.

7 BY Hyde 12-19-39

PLATTED ON CADASTRAL MAP NO.

BY

333 BY Hoddord

PLATTED ON ASSESSOR'S BOOK NO.

Muiball CROSS REFERENCED BY Rockhold 12-8-39 CHECKED BY _

Recorded in Book 16895 Page 285 Official Records Sept. 29, 1939

Grantor: Joseph Segalini

Grantee: County of Los Angeles
Nature of Conveyance: Foad Deed
Date of Conveyance: March 29 1939

C.S.B-1319-4

Consideration:

Granted for: <u>CLARA</u>
Road District: 114 STREET

Search No. 5 - 7

C. S. Map No.

The southerly 5 feet of Lot 20, Block $^{\rm D}$, Tract No. 1662, as shown on map recorded in Book 21, pages 10 and 11, of Maps, records of the County of Los Description: Angeles.

To be known as CLARA STREET.

Description approved 9-20-39 by F. S. Dodds, Deputy

Form approved by W. B. McKesson, Deputy

Accepted by Bd. of Sup. 9-26-39; Min.Vol.254, Page
Copied by G. Cowan Oct. 5, 1939; compared by Stephens.

PLATTED ON INDEX MAP NO.

7 BY Hyde 12-19-39

PLATTED ON CADASTRAL MAP NO.

PLATTED ON ASSESSOR'S BOOK NO.

333 BY //

CHECKED BY Knighall

CROSS REFERENCED BY Rockhold 12-8-39

Recorded in Book 16904 Page 239 Official Records Sept. 29, 1939 Grantor: John J. Knott and Rosa M. Knott

Grantee: County of Los Angeles
Nature of Conveyance: Road Deed
Date of Conveyance: March 15, 1939

C.S.B-1319-4

Consideration:

Granted for: CLARA STREET Road District: 114

Search No. 5 - 6 C. S. Map No.

The southerly 5 feet of Lot 19, Block D, Tract No. 1662, as shown on map recorded in Book 21, pages 10 and 11, of Maps, records of the County of Los Angeles. Description:

To be known as CLARA STREET. Description approved 9-20-39 by F. S. Dodds, Deputy Form approved by W. B. McKesson, Deputy Accepted by Bd. of Sup. 9-26-39; Min. Vol. 254, Page -Copied by G. Cowan Oct. 5, 1939; compared by Stephens.

```
7 BY Hyde 12-19-39
PLATTED ON INDEX MAP NO. ____
                                                             RY
PLATTED ON CADASTRAL MAP NO.
PLATTED ON ASSESSOR'S BOOK NO. ___ 333 BY Hakkard - 2 40
                    Kuiball CROSS REFERENCED BY Rockhold 12-8-39
CHECKED BY
Recorded in Book 16815 Page 359 Official Records Sept. 29, 1939
Grantor: Lorus T. Holdaway and Grace C. Holdaway
               County of Los Angeles
Conveyance: Road Deed
Grantee:
Nature of Conveyance: Road Deed
Date of Conveyance: April 20, 1939
Consideration:
                                                                         C.S.B-1319-4
Granted for:
Granted for: <u>CLARA STREET</u> Road District: 114
Search No. 5 - 4
C. S. Map No.
                     The southerly 5 feet of that portion of Lot 18,
Description:
                     Block D, Tract No. 1662, as shown on map recorded in Book 21, pages 10 and 11, of Maps, records of the County of Los Angeles, which lies westerly of the easterly 35 feet of said lot.
      To be known as CLARA STREET.
Description approved 9-20-39 by F. S. Dodds, Deputy Form approved by W. B. McKesson, Deputy Accepted by Bd. of Sup. 9-26-39; Min. Vol. 254, Page - Copied by G. Cowan Oct. 5, 1939; compared by Stephens.
PLATTED ON INDEX MAP NO.
                                                          7 BY Hyde 12-19-39
PLATTED ON CADASTRAL MAP NO.
                                                             BY
PLATTED ON ASSESSOR'S BOOK NO.
                                                       3.33 BY
                       KimballCROSS REFERENCED BY Rochhold 12-8-39
CHECKED BY
Recorded in Book 16927 Page 197 Official Records Sept. 29, 1939
Grantor: James Hoy and Bessie Hoy
Grantee: <u>County of Los Angeles</u>
Nature of Conveyance: Road Deed
Date of Conveyance: March 17, 1939
Consideration:
                                                                         C.S.B-1319-4
Granted for: CLARA STREET Road District: 114
Search No. 5 - 3
C. S. Map No.
                      The southerly 5 feet of Lot 17, Block D, Tract No. 1662, as shown on map recorded in Book 21, pages 10 and 11, of Maps, records of the County of bs
Description:
                      Angeles.
To be known as CLARA STREET.

Description approved 9-20-39 by F. S. Dodds, Deputy
Form approved by W. B. McKesson, Deputy
Accepted by Bd. of Sup. 9-26-39; Min.Vol.254, Page -
Copied by G. Cowan Oct. 5, 1939p compared by Stephens.
                                                          7 BY Hyde 12-19-39
PLATTED ON INDEX MAP NO.
PLATTED ON CADASTRAL MAP NO.
PLATTED ON ASSESSOR'S BOOK NO. 333 BY Horrard 2-7-40
                   Murball CROSS REFERENCED BY Rockhold 12-8-39
```

Recorded in Book 16901 Page 244 Official Fecords Sept. 29, 1939
Grantor: Charles Zumbrunn and John J. Schmoltz and Clara I. Schmoltz
Grantee: County of Los Angeles
Nature of Conveyance: Road Deed
Date of Conveyance: March 1970 Date of Conveyance: May 4, 1939 Consideration: C.9.B-1319-4 Granted for: CLARA STREET
Road District: 114
Search No. 5 Search No. 5 - 5 C. S. Map No. otion: The southerly 5 feet of the easterly 35 feet of Lot
18, Block D, Tract No. 1662, as shown on map recorded
in Book 21, pages 10 and 11, of Maps, records of the
County of Los Angeles.
To be known as CLARA STREET. Description: Description approved 9-20-39 by F. S. Dodds, Deputy Form approved by W. B. McKesson, Deputy
Accepted by Bd. of Sup. 9-26-39; Min. Vol. 254, Page Copied by G. Cowan Oct. 5, 1939; compared by Stephens. 7 BY Hyde 12-19-39 PLATTED ON INDEX MAP NO. PLATTED ON CADASTRAL MAP NO. PLATTED ON ASSESSOR'S BOOK NO. CROSS REFERENCED BY Rockhold 12-8-39 CHECKED BY Recorded in Book 16893 Page 116 Official Records Sept. 29, 1939 Grantor: R. N. Hilleary
Grantee: County of Los Angeles
Nature of Conveyance: Road Deed
Date of Conveyance: March 23, 1939 C.S.B-1319-4 Consideration: Granted for: <u>CLARA STREET</u> Road District: 114 Search No. 5 - 2 C. S. Map No. Description: The southerly 5 feet of Lot 16, Block D, Tract No. 1662, as shown on map recorded in Book 21, pages 10 and 11, of Maps, records of the County of Los Angeles.

To be known as CLARA STREET. Description: Description approved 9-20-39 by F. S. Dodds, Deputy Form approved by W.B. McKesson, Deputy Accepted by Bd. of Sup. 9-26-39; Min. Vol. 254, Page - Copied by G. Cowan Oct. 5, 1939; compared by Stephens. PLATTED ON INDEX MAP NO. 7 BY Hyde 12-19-39 PLATTED ON CADASTRAL MAP NO. PLATTED ON ASSESSOR'S BOOK NO. 333 BY Suuball, CHECKED BY CROSS REFERENCED BY Rockhold 12.8-39 Recorded in Book 16928 Page 159 Official Records Sept. 29, 1939 Joe Bozigian and Azdehoohi Bozigian, also known as Azadoohi Bozigian Grantee: County of Los Angeles
Nature of Conveyance: Road Deed
Date of Conveyance: March 18, 1939 C.S.B · 1319-4 Consideration: Granted for: <u>CLARA STREET</u>
Road District: 114 Search No. 5 - 51 C. S. Map No. Description: The The northerly 5 feet of the westerly 110 feet of Lot 36, Block U, Tract No. 349, as shown on map recorded in Book 14, pages 194 and 195, of Maps, records of the County of Los Angeles.

To be known as CLARA STREET.

Description approved 9-15-39 by F. S. Dodds, Deputy Form approved by W. B. McKesson, Deputy Accepted by Bd. of Sup. 9-26-39; Min. Vol. 254, Page - Copied by G. Cowan Oct. 5, 1939; compared by Stephens.

PLATTED ON INDEX MAP NO.

7 BY Hyde 12-19-39

PLATTED ON CADASTRAL MAP NO. 998229

PLATTED ON ASSESSOR'S BOOK NO.

Kuiball CROSS REFERENCED BY Rockhold 12-11-39 CHECKED BY

Recorded in Book 16853 Page 310 Official Records Sept. 29, 1939

Henry Raymond Kennedy and Margaret M. Kennedy

Grantee: County of Los Angeles
Nature of Conveyance: Road Deed
Date of Conveyance: March 17, 1939

Consideration:

C.S. B-1319-4

Granted for: CLARA STREET Road District: 114
Search No. 5 - 23

C. S. Map No.

The southerly 5 feet of Lot 26, Block W, Tract No. 349, as shown on map recorded in Book 14, pages Description: 194 and 195, of Maps, records of the County of Los Angeles.

To be known as CLARA STREET. Description approved 9-20-39 by F. S. Dodds, Deputy Form approved by W. B. McKesson, Deputy
Accepted by Bd. of Sup. 9-26-39; Min.Vol.254, Page Copied by G. Cowan Oct. 5, 1939; compared by Stephens.

PLATTED ON INDEX MAP NO.

7 BY Hyde 12-19-39

BY Drown - 1-26-40 PLATTED ON CADASTRAL MAP NO. 998229

PLATTED ON ASSESSOR'S BOOK NO.

333 BY

CHECKED BY Knobell CROSS REFERENCED BY Rockhold 12-11-39

Recorded in Book 16959 Page 24 Official Records Sept. 29, 1939

Grantor: Frank S. Needham

Grantee: County of Los Angeles
Nature of Conveyance: Road Deed
Date of Conveyance: March 21, 1939

C.S.B-1319-4

Consideration:

Granted for: CLARA STREET Road District: 114
Search No. 5 - 28

C. S. Map No.

The southerly 5 feet of Lot 14, Block W, Tract No. 349, as shown on map recorded in Book 14, pages 194 and 195, of Maps, records of the County of Los Angeles. Description:

To be known as CLARA STREET. Description approved 9-20-39 by F. S. Dodds, Deputy Form approved by W. B. McKesson, Deputy Accepted by Bd. of Sup. 9-26-39; Min. Vol. 254, Page - Copied by G. Cowan Oct. 5, 1939; compared by Stephens.

PLATTED ON INDEX MAP NO.

7 BY Hyde 12-19-39

BY Drown 1-26-40 PLATTED ON CADASTRAL MAP NO. 998229

PLATTED ON ASSESSOR'S BOOK NO. 333 BY

Kuiball CROSS REFERENCED BY Rockhold 12-11-39 CHECKED BY

Recorded in Book 16955 Page 58 Official Records Sept. 29, 1939

Elizabeth Martin Grantor:

Grantee: County of Los Angeles
Nature of Conveyance: Road Deed
Date of Conveyance: March 16, 1939 Date of Conveyance: Consideration:

Granted for: CLARA STREET Road District: 114

Search No. 5 - 26 C. S. Map No. _

The southerly 5 feet of Lot 20, Block W, Tract No. 349, as shown on map recorded in Book 14, pages 194 and 195 of Maps, records of the County of Los Description: Ang eles.

To be known as CLARA STREET. Description approved 9-20-39 by F. S. Dodds, Deputy Form approved by W. B. McKesson, Deputy
Accepted by Bd. of Sup. 9-26-39; Min. Vol. 254, Page Copied by G. Cowan Oct. 5, 1939; compared by Stephens.

PLATTED ON INDEX MAP NO.

7 BY Hyde 12-19-39

PLATTED ON CADASTRAL MAP NO. _275229

PLATTED ON ASSESSOR'S BOOK NO. 333 BY

Mulball cross referenced by Rockhold 12-11-39 CHECKED BY

Recorded in Book 16897 Page 236 Official Records Sept. 29, 1939 Grantor: Denis T. Veazey, also known as Dennis T. Veazey, and Rose S. Veazey

County of Los Angeles Nature of Conveyance: Road Deed Date of Conveyance: March 16, 1939

Consideration:

C.S.B-1319-4

C.S. B-1319-4

Granted for: CLARA STREET
114

Road District:

Search No. 5 - 22 C. S. Map No.

ption: The southerly 5 feet of Lots 28 and 30, Block W,
Tract No. 349, as shown on map recorded in Book
14, pages 194 and 195 of Maps, records of the
County of Los Angeles.
To be known as CLARA STREET. Description:

Description approved 9-20-39 by F. S. Dodds, Deputy Form approved by W. B. McKesson, Deputy Accepted by Bd. of Sup. 9-26-39; Min. Vol. 254, Page -Copied by G. Cowan Oct. 5, 1939; compared by Stephens.

PLATTED ON INDEX MAP NO. _

7 BY Hyde 12-19-39

PLATTED ON CADASTRAL MAP NO. 928229 BY

PLATTED ON ASSESSOR'S BOOK NO. 333 BY

Kumball cross referenced by CHECKED BY Rockhold 12-11-39

Recorded in Book 16886 Page 182 Official Records Sept. 29, 1939

Clara Dennis Granter:

Grantee: County of Los Angeles Nature of Conveyance: Road Deed Date of Conveyance: April 15, 1939

Consideration:

Granted for: CLARA STREET Road District: 114

Search No. 5 - 20

C. S. Map No. The southerly 5 feet of Lot 28, Block D, Tract No. 1662, as shown on map recorded in Book 21, pages Description:

E-32

C.S.B-1319-4

C.S.B-1319-4

10 and 11, of Maps, records of the County of Los Angeles, and the southerly 5 feet of that portion of Lot 27, said block, which lies easterly of the westerly 90 feet of said last mentioned lot.

To be known as CLARA STREET.

Description approved 9-20-39 by F. S. Dodds, Deputy Form approved by W. B. McKesson, Deputy
Accepted by Bd. of Sup. 9-26-39; Min. Vol. 254, Page Copied by G. Cowan Oct. 5, 1939; compared by Stephens.

PLATTED ON INDEX MAP NO. ___ 7 BY Hyde 12-19-39

PLATTED ON CADASTRAL MAP NO. 99B 229 BY Orown

PLATTED ON ASSESSOR'S BOOK NO. 333 BY Hunkard 2-7-46

CHECKED BY Juniball CROSS REFERENCED BY Rockhold 12-8-39

Recorded in Book 16832 Page 377 Official Records Sept. 29, 1939 Grantor Mrs Isabelle Oakvid

Grantee: County of Los Angeles
Nature of Conveyance: Grant Deed
Date of Conveyance: March 19, 1939

Consideration:

Granted for: CLARA STREET Road District: 114

Search No. 5 - 19

C. S. Map No.

Description: The southerly 5 feet of the easterly 10 feet of the westerly 90 feet of Lot 27, Block D, Tract No. 1662, as shown on map recorded in Book 21, pages 10 and 11, of Maps, records of the County of Los Ang eles.

To be known as CLARA STREET.

Description approved 9-20-39 by F. S. Dodds, Deputy orm approved by W. B. McKesson, Deputy
Accepted by Board of Supervisors 9-26-39; Min.Vol.254, Page Copied by G. Cowan Oct. 5, 1939; compared by Stephens.

PLATTED ON INDEX MAP NO.

7 BY Hyde 12-19-39

PLATTED ON CADASTRAL MAP NO. 998229 BY Orown -1-26-40

PLATTED ON ASSESSOR'S BOOK NO. 333 BY Hickward 1-7-40

Limboloross referenced by Rockhold 12-8-39 CHECKED BY

Recorded in Book 16926 Page 178 Official Records Sept. 29, 1939 Grantor: Henry M. Imel and Lettie E. Imel

Grantee: County of Los Angeles
Nature of Conveyance: Road Deed
Date of Conveyance: March 22, 1939

Consideration:

Granted for: CLARA STREET Road District: 114

Search No. 5 - 17

C. S. Map No.

The southerly 5 feet of Lot 26, Block D, Tract No. 1662, as shown on map recorded in Book 21, pages 10 and 11, of Maps, records of the County of Los Description: Angeles.

To be known as CLARA STREET. Description approved 9-20-39 by F. S. Dodds, Deputy Form approved by W. B. McKesson, Deputy Accepted by Bd. of Sup. 9-26-39; Min.Vol.254, Page -Copied by G. Cowan Oct. 5, 1939; compared by Stephens.

PLATTED ON INDEX MAP NO.

7 BY Hyde 12-19-39

PLATTED ON CADASTRAL MAP NO.

BY

E-32

C.S.B-1319-4

```
PLATTED ON ASSESSOR'S BOOK NO. 333 BY Hubbard 2-7-40
                    Kuinball,
CHECKED BY
                                 CROSS REFERENCED
                                                               BY Rockhold 12-8-39
Recorded in Book 16888 Page 327 Official Records Sept. 29, 1939 Grantor: David Earl Raglin and/Thelda M. Raglin, also known as
               Thelda Mae Raglin
                                              /Mrs.
Grantee: County of Los Angeles
Nature of Conveyance: Road Deed
Date of Conveyance: March 22,
                                   March 22, 1939
Consideration:
                                                                        C.S.B-1319-4
Granted for: CLARA STREET Road District: 114
Road District: 1
Search No. 5 - 16
C. S. Map No.
                     The southerly 5 feet of the easterly 67 feet of Lot 25, Block D, Tract No. 1662, as shown on map recorded in Book 21, pages 10 and 11, of Maps, records of the County of Los Angeles.
Description:
         To be known as CLARA STREET.
Description approved 9-20-39 by F. S. Dodds, Deputy
Form approved by W. B. McKesson, Deputy
Accepted by Bd. of Sup. 9-29-39; Min.Vol.254, Page -
Copied by G. Cowan Oct. 5, 1939; compared by Stephens.
PLATTED ON INDEX MAP NO.
                                                         7 BY Hyde 12-19-39
PLATTED ON CADASTRAL MAP NO.
PLATTED ON ASSESSOR'SBOOK NO.
                                                      333 BY Howard
                       Similal CROSS REFERENCED BY Rockhold 12-8-39
CHECKED BY
Recorded in Book 16963 Page 13 Official Records Sept. 29, 1939
Grantor:
              B. B. Deem, also known as Basil B. Deem
               County of Los Angeles
                                                          COMPLETE AS TO SIGNATURES
Nature of Conveyance: Easement
Date of Conveyance: September 20, 1939
Consideration:
Granted for: Sanitary Sever (County Improvement 517) Road District: 1
Search No. 3 - 5 Re Par. Reconveyance see E:22-64,0.R.16986-284
C. S. Map No.
Description: The Southerly 3 feet of the northerly 50 feet of Lot 13, Block 35, of E. S. Field's Occidental Heights
Tract, as shown on map recorded in Book 15, pages 99
and 100, Miscellaneous Records of said county.

Also the southerly 3 feet of the northerly 50 feet of the easterly 5 feet of Lot 14, said Block.

Description approved 9-20-39 by F. S. Dodds, Deputy

Form approved by W. B. Mc Kesson, Deputy

Accepted by Bd. of Sup. 9-26-39; Min.Vol.254, Page -

Copied by G. Cowan Oct. 5, 1939; compared by Stephens.
PLATTED ON INDEX MAP NO. 74
                                                     BY H.B.R.
PLATTED ON CADASTRAL MAP NO. /208229 BY Drown 3-21-40
PLATTED ON ASSESSOR'S BOOK NO. 304 OK BY Kun vall 4-4-40
CHECKED BY Kimbal
                            CROSS REFERENCED BY Rockhold 11-8-39
```

Recorded in Book 16937 Page 158 Official Records Sept. 29, 1939 Grantor: C. G. Willis in Book C. G. Willis County of Los Angeles Road Deed Grantee: Nature of Conveyance: Pate of Conveyance: C.S.B- 1479-1 August 24, 1939 Consideration: Granted for: AMEBCO ROAD Road District: 4 Road Pistrict: 4
Search No. 1 - 3
C. S. Map No. B-1479-1
Description: The easterly 20 feet of the westerly 510 feet of the northerly 123.11 feet of the southerly 535 feet of Lot 4, Tract No. 1400, as shown on map recorded in Book 18, page 96, of Maps, records of the County of To be known as AMEBCO ROAD. The undersigned grantors hereby reserve all rights to any and all oil and mineral products lying within or under the easement described herein and it is understood that the County of Los Angeles is granted by these presence, the surface rights only for road and highway purposes.

Description approved 9-14-39 by F. S. Dodds, Deputy

***REMARK PROVIDED TO THE PROPERTY OF A Party

***THE PROPERTY OF A PARTY OF A P Accepted by Bd. of Sup. 9-26-39; Min. Vol. 254, Page - Copied by G. Cowan Oct. 5, 1939; compared by Stephens. 30 BY K.H. Brown 10-18-39 PLATTED ON INDEX MAP NO. PLATTED ON CADASTRAL MAP NO. PLATTED ON ASSESSOR'S BOOK NO. 132 BY Moore 2-6-40 CHECKED BY Kuntall CROSS REFERENCED BY Rockhold 11-10-39 Recorded in Book 16908 Page 219 Official Records Sept. 29, 1939 Grantor: Mark S. Collins and Stuart Collins Grantee: County of Los Angeles
Nature of Conveyance: Road Deed
Date of Conveyance: Rugust 17, 1939 L.S. 14-34 Road District: 502 Consideration: Search No. 4 - 2 C. S. Map No. Description: Those portions of Lot 11, Block E, of Crescenta Canada, as shown on map recorded in Book 5, pages 574 and 575, Miscellaneous Records of the County of Los Angeles, within the following described strips of land:

A strip of land 20 feet wide lying northeasterly of and adjacent to the northeasterly line of Parcel 7 as shown on map in Book 14, page 34, of Record of Surveys, on file in the office of the Recorder of said county, said strip of land being bounded north-

westerly and southeasterly by the northeasterly prolongations of the northwesterly and southeasterly lines of said Parcel 7.

A strip of land 20 feet wide lying northeasterly of and adjacent to the northeasterly line of Parcel 9 as shown on said last mentioned map, and being bounded northwesterly and southeasterly by the northeasterly prolongations of the northwesterly and south-

easterly lines of said last mentioned parcel.

A strip of land 20 feet wide lying northeasterly of and adjacent to the northeasterly line of Parcel 12 as shown on said last mentioned map, and being bounded northwesterly and southeasterly by the northeasterly prolongations of the northwesterly and south-easterly lines of said last mentioned parcel.

A strip of land 20 feet wide lying northeasterly of and adja-cent to the northeasterly line of Parcel 14 as shown on said last

mentioned map, and being bounded northwesterly and southeasterly

by the northeasterly prolongations of the northwesterly and south-easterly lines of said last mentioned parcel.

A strip of land 20 feet wide lying southwesterly of and adjacent to the southwesterly line of Parcel 27 as shown on said last mentioned map, and being bounded northwesterly and southeasterly by the southwesterly prolongations of the northwesterly and south-easterly lines of said last mentioned parcel.

A strip of land 20 feet wide lying southwesterly of and adja-

cent to the southwesterly lines of parcels 34 and 35, as shown on said last mentioned map, and being bounded westerly by the easterly line of Ramsdell Avenue as shown on said last mentioned map, and southeasterly by the southwesterly prolongation of the southeasterly line of said Parcel 34.

All of said strips of land to be known as PIEDMONT AVENUE. Description approved 9-14-39 by F. S. Dodds, Deputy Form approved by W. B. McKesson, Deputy
Accepted by Bd. of Sup. 9-26-39; Min. Vol. 254, Page Copied by G. Cowan Oct. 5, 1939; compared by Stephens.

PLATTED ON INDEX MAP NO. 5/BY Hyde 11-30-39

PLATTED ON CADASTRAL MAP NO. 1898213 BY - Drown 12-1-39

BY Moore 3-18-40 PLATTED ON ASSESSOR'S BOOK NO. 457

V. Wilson CROSS REFERENCED BY Rockhold 10-31-39 CHECKED BY _

Recorded in Book 16929 Page 117 Official Records Sept. 29, 1939 Grantor: Domenico Antonelli and Maria Antonelli and Joseph

Antonelli and Palmira Antonelli Grantee: County of Los Angeles Nature of Conveyance: Road Deed Date of Conveyance: March 25, 1939

C.5.B-1319-4

Consideration:

CLARA STREET Granted for:

Road District:

Search No. 5 - 29
C. S. Map No.
Description: The sutherly 5 feet of Lot 12, Block W, Tract No. 349,
as shown on map recorded in Book 14, pages 194 and 195,
of Maps, records of the County of Los Angeles.
To be known as CLARA STREET.
Description approved 9-20-39 by F. S. Dodds, Deputy
Form approved by W B McKesson Deputy

Form approved by W. B. McKesson, Deputy Accepted by Bd. of Sup. 9-26-39; Min. Vol. 254, Page -Copied by G. Cowan Oct. 5, 1939; compared by Stephens.

7 BY Hyde 12-19-39 PLATTED ON INDEX MAP NO.

PLATTED ON CADASTRAL MAP NO. 998229 BY Drown - /-26-40

PLATTED ON ASSESSOR'S BOOK NO. _____333BY

STREET

Kumball cross referenced by Rockhold 12-11-39

Recorded in Book 16944 Page 94 Official Records Sept. 29, 1939

Grantor: D. Eugene Newman and Mattie E. Newman Grantee: County of Los Angeles
Nature of Conveyance: Road Deed
Date of Conveyance: March 16, 1939 Consideration: **

C.S.B-1319-4

Granted for: CLARA Road District: 114

Search No. 5 - 27 C. S. Map No. Description: The

The southerly 5 feet of Lots 16 and 18, Block W, Tract No. 349, as shown on map recorded in Book 14, pages 194 and 195, of Maps, records of the County of Los Angeles.

7-32

C.S.B-1319.-4

To be known as CLARA STREET. Description approved 9-20-39 by F. S. Dodds, Deputy Form approved by W. B. McKesson, Deputy
Accepted by Bd. of Sup. 9-26-39; Min. Vol. 254, Page Copied by G. Cowan Oct. 5, 1939; compared by Stephens.

PLATTED ON INDEX MAP NO. 7 BY Hyde 12-19-39

PLATTED ON CADASTRAL MAP NO. 998229 BY Orown -1-26-40

PLATTED ON ASSESSOR'S BOOK NO. 333 BY Hobbard 2-7-40

Multiple CROSS REFERENCED BY Rockhold 12-11-39 CHECKED BY_

Recorded in Book 16965 page 5 Official Records Sept. 29, 1939
Grantor: Josephine O. Freas
Grantee: County of Los Angeles
Nature of Conveyance: Road Deed
Date of Conveyance: March 27, 1939
Consideration:

Consideration:

Granted for: CLARA STREET Road District: 114

Road District: Search No. 5 - 39

C. S. Map Nol

Description:

The northerly 5 feet of the easterly 15 feet of Lot 8, and the northerly 5 feet of the westerly 15 feet of Lot 7, all in Block E, Tract No. 1662, as shown on map recorded in Book 21, pages 10 and 11, of Maps, records of the County of Los Angeles.

To be known as CLARA STREET. Description approved 920-39 by F. S. Dodds, Deputy Form approved by W. B. McKesson, Deputy Accepted by Bd. of Sup. 9-26-39; Min. Vol. 254, Page - Copied by G. Cowan Oct. 5, 1939; compared by Stephens.

PLATTED ON INDEX MAP NO.

7 BY Hyde 12-19-39

PLATTED ON CADASTRAL MAP NO.

BY

PLATTED ON ASSESSOR'S BOOK NO. . .

333 BY Hunkard 2-6-40

N.G.

6.5.8-1319-4

CHECKED BY Jun ball CROSS REFERENCED BY Rockhold 12-8-39

Recorded in Book 16934 Page 135 Official Records Sept. 29, 1939

Grantor: Catherine Schneider and L. M. Deckert-Grantee: County of Los Angeles Nature of Conveyance: Road Deed Date of Conveyance: March 16, 1939

Consideration:

CLARA STREET Granted for:

Road District:

Search No. 5 - 25

C. S. Map No.

The southerly 5 feet of Lot 22, Block W, Tract No. 349, as shown on map recorded in Book 14, pages 194 and 195, of Maps, records of the County of Description: Los Angeles.

To be known as CLARA STREET. Description approved 9-20-39 by F. S. Dodds, Deputy Form approved by W. B. McKesson, Deputy
Accepted by Bd. of Sup. 9-26-39; Min.Vol.254, Page Copied by G. Cowan Oct. 5, 1939; compared by Stephens.

PLATTED ON INDEX MAP NO.

7 BY -

PLATTED ON CADASTRAL MAP NO. 998229 BY Drown -1-26-40 PLATTED ON ASSESSOR'S BOOK NO. 333 BY Makbara 2-7-46

will cross referenced by Rockhold 12-11-39 E-32 CHECKED BY

Recorded in Book 16960 Page 25 Official Records Sept. 29, 1939 Estate of Lou E. Mudge, an incompetent, by John R. Grantor: Mudge, Guardian, John R. Mudge Grantee: County of Los Angeles
Nature of Conveyance: Road Deed
Date of Conveyance: March 27, 1939 C.S. 8-1319-4 Consideration: Granted for: CLARA STREET
Road District: 114
Search No. 5 - 37 C. S. Map No. tion: The northerly 5 feet of the easterly 30 feet of the westerly 60 feet of Lot 8, Block E, Tract No. 1662, as shown on map recorded in Book 21, pages 10 and 11, of Maps, records of the County of Los Angeles.

To be known as CLARA STREET. Description: Description approved 9-20-39 by F. S. Dodds, Deputy Form approved by W. B. McKesson, Deputy Accepted by Bd. of Sup. 9-26-39; Min. Vol. 254, Page - Copied by G. Cowan Oct. 5, 1939; compared by Stephens. PLATTED ON INDEX MAP NO. 7 BY Hyde 12-19-39 PLATTED ON CADASTRAL MAP NO. PLATTED ON ASSESSOR'S BOOK NO. 333 BY House Fra 2-6-40 Kumball CROSS REFERENCED BY Rockhold 12-8-39 CHECKED BY Recorded in Book 16924 Page 194 Official Records Sept. 29, 1939 Grantor: Charles H. Power and Louisa F. Power Grantee: County of Los Angeles
Nature of Conveyance: Road Deed Date of Conveyance: March 27, 1939 C.S. B-1319-4 Consideration: Granted for: CLARA STREET
Road District: 114 Road District: Search No. 5 - 12 C. S. Map No. Description: The southedy 5 feet of the westerly 45 feet of Lot 23, Block D, Tract No. 1662, as shown on map recorded in Book 21, pages 10 and 11, of Maps, Records of the County of Los Angeles.

To be known as CLARA SREET.

Description approved 9-20-39 by F. S. Dodds, Deputy
Form approved by W. B. McKesson, Deputy
Accepted by Bd. of Sup. 9-26-39; Min. Vol. 254, Page Copied by G. Cowan Oct. 5, 1939; compared by Stephens. PLATTED ON INDEX MAP NO. 7 BY Hyde 12-19-39 PLATTED ON CADASTRAL MAP NO. BY

PLATTED ON ASSESSOR'S BOOK NO. 333 BY Home delated

Mul CROSS REFERENCED BY Rockhold 12-8-39

CHECKED BY

Recorded in Book 16921 Page 182 Official Records Sept. 29, 1939 Grantor: Margaret Krick, Julius E. Le Nove and Gladys F. Le Nove Grantee: County of Los Angeles
Nature of Conveyance: Road Deed
Date of Conveyance: March 2 7, 1939 C.S.B-1319-4 Consideration: Granted for: <u>CLARA STREET</u>
Boad District: 114 Search No. 5 - 33 C. S. Map No.

The northerly 5 feet of the westerly 35 feet of Lot 9, Block E, Tract No. 1662, as shown on map Description: recorded in Book 21, pages 10 and 11, of Maps, records of the County of Los Angeles.
To be known as CLARA STREET.

Description approved 9-20-39 by F. S. Dodds, Deputy Form approved by W. B. McKesson, Deputy Accepted by Bd. of Sup. 9-26-39; Min. vol. 254, Page - Copied by G. Cowan Oct. 5, 1939; compared by Stephens.

PLATTED ON INDEXMAP NO. _

7 BY Hyde 12-19-39

PLATTED ON CADASTRAL MAP NO.

PLATTED ON ASSESSOR'S BOOK NO.

320 BY

CHECKED BY (MUNULU CROSS REFERENCED BY Rockhold 12-8-39

Recorded in Book 16870 Page 349 Official Records Sept. 29, 1939 Grantor: Barbara Belle Rhoads Hess, formerly Barbara Belle Rhoades, also known as Barbara Belle Rhodes

Grantee: <u>County of Los Angeles</u>
Nature of Conveyance: Road Deed Date of Conveyance: July 19, 1939

C.S.B-1296

Consideration:

CANYON ROAD

Road District: 503 503

Search No. 1 - 8 C. S. Map No.

Description: That portion of the east 10 acres of the northeast quarter of the southeast quarter of fractional Section 31, Township 1 North, Range 18 West, S.B.M., within a strip of land 40 feet wide, lying 20 feet on each side of the following described center line:

Beginning at a point which is North 81°00'00" East 85.84 feet from a point which is North 61°31'00" East 33.37 feet from a point in the easterly line of said section which is North 0°01'10" East along said section line 1600.57 feet from the southeasterly corner of said section: thence from said point of beginning westerly of said section; thence from said point of beginning westerly along a curve concave to the south, tangent to said course of North 31'00'00" East, and having a radius of 500 feet; a distance of 170.02 feet; thence South 61'31'00" West 247.13 feet to the beginning of a curve concave to the southeast, tangent to said last mentioned course, and having a radius of 150 feet; thence southwesterly along said last mentioned curve 136.78 feet; thence South 9°16'20" West 52.69 feet.

To be known as LOBO CANYON ROAD. Description approved_9-15-39 by F. S. Dodds, Deputy Form approved by W. B. McKesson, Deputy
Accepted by Bd. of Sup. 9-26-39; Min. Vol. 254, Page Copied by G. Cowan Oct. 5, 1939; compared by Stephens.

PLATTED ON INDEX MAP NO.

19 BY V.H. Brown 11-16-39

PLATTED ON CADASTRAL MAP NO.

BY

PLATTED ON ASSESSOR'S BOOK NO. 400

BY Moore 3-29-40

CHECKED BY J. WILSON

CROSS REFERENCED BY Rockhold 11-1-39 Recorded in Book 16961 Page 15 Official Records Sept. 29, 1939 Carl Pauly and L. A. Decomposed Granite Company, a corp. Grantor: Grantee: County of Los Angeles Nature of Conveyance: Road Deed

Date of Conveyance: Augus 30, 1939 Consideration:

COMPLETE AS TO SIGNATURES

Granted for: FLORENCE AVENUE

C.S.B-158-2

C.S.B-1319-4

Road District: Search No. 16 - 1

C. S. Map No.

Description:

Those portions of Lot 12, I. Heyman Tract, as shown on map recorded in Book 7, page 249, of Deeds, records of the County of Los Angeles, which lie within the northerly 25 feet of Parcels 1, 6, 7, 9, 10, and 11, as shown on map in Book 42, page 3, of Recordof Surveys, on file in the office of the Recorder of said county.

To be known as FLORENCE AVENUE. Description approved 9-14-39 by F. S. Dodds, Deputy Form approved by W. B. McKesson, Deputy
Accepted by Bd. of Sup. 9-26-39; Min. Vol. 254, Page Copied by G. Cowan Oct. 5, 1939; compared by Stephens.

PLATTED ON INDEX MAP NO.

36 BY Woodley 10-24-39

PLATTED ON CADASTRAL MAP NO. 998237 BY Drown 11-30-39

BY MOORE 2-5-40 PLATTED ON ASSESSOR'S BOOK NO. 3/4

CHECKED BY Kimball CROSS REFERENCED BY Rockhold 11-14-39

Recorded in Book 16866 Page 220 Official Records Sept. 29, 1939

Grantor: Maria Molnar

Grantee: County of Los Angeles Nature of Conveyance: Road Deed Grantee: Date of Conveyance: March 22, 1939

Consideration:

Granted for: CLARA STREET Road District: 114 Search No. 5 - 46

C. S. Map No.

The northerly 5 feet of Lot 4 and the northerly 5 feet of the easterly 52.5 feet of Lot 5, all in Description: Block E, Tract No. 1662, as shown on map recorded in Book 21, pages 10 and 11, of Maps, records of the County of Los Angeles.

To be known as CLARA STREET.

Description approved 9-20-39 by F. S. Dodds, Deputy Form approved by W. B. McKesson, Deputy Accepted by Bd. of Sup. 9-26-39; Min.Vol. 254, Page - Copied by G. Cowan Oct. 5, 1989; compared by Stephens.

PLATTED ON INDEX MAP NO.

7 BY Hyde 12-19-39

PLATTED ON CADASTRAL MAP NO.

PLATTED ON ASSESSOR'S BOOK NO. _ 332 BY

Im boll cross referenced by CHECKED BY Rockhold 12-8-39

Recorded in Book 16851 Page 309 Official Records Sept. 29, 1939

Josie B. Sayles Grantor:

Grantee: County of Los Angeles
Nature of Conveyance: Road Deed
Date of Conveyance: March 18, 1939

Consideration: Granted for: CLARA STREET

C.S.B-1319-4

Road District: 114 Search No. 5 - 57

C. S. Map No.

The northerly 5 feet of Lot 30, Block U, Tract No. 349, as shown on map recorded in Book 14, pages 194 and 195, of Maps, records of the County of Los Description:

Angeles. To be known as CLARA STREET.

Description approved 9-20-39 by F. S. Dodds, Deputy

Form approved by W. B. McKesson, Deputy
Accepted by Bd. of Sup. 9-26-39; Min. Vol. 254, Page Copied by G. Cowan Oct. 5, 1939; compared by Stephens.

PLATTED ON INDEX MAP NO. _

7 BY Hyde 12-19-39

PLATTED ON CADASTRAL MAP NO. BY

PLATTED ON ASSESSOR'S BOOK NO. 333 BY

Muball cross referenced by Rockhold 12-11-39 CHECKED BY

Recorded in Book 16853 Page 322 Official Records Oct. 2, 1939

Charles Edwin Reynolds Grantor:

Grantee: State of California
Nature of Conveyance: Grant Deed
Date of Conveyance: August 18, 1939
Consideration: \$10.00

C.S.B-1281-1

Granted for:

The Southerly 96.00 feet of Lot 23 in Block 28 of H. T. Hazard's East Side Addition as shown on Description:

map recorded in Book 24 at pages 25 to 28 inclusive, of Miscellaneous Records in the office of the Recorder of said Los Angeles County.

Accepted by State of California Aug. 25, 1939
Copied by G. Cowan Oct. 6, 1939; compared by Stephens.

PLATTED ON INDEX MAP NO.

7 B**Y** V.H. Brown 12-13-39

PLATTED ON CADASTRAL MAP NO. __/238229 $\mathbf{B}\mathbf{Y}$ Drown 3.27.40

PLATTED ON ASSESSOR'S BOOK NO.435

₽Y

CHECKED BY Kuiball CROSS REFERENCED BY Rockhold 10-17-39

Recorded in Book 16937 Page 160 Official Records Oct. 2, 1939 Grantor: Southern California Telephone Company, a corporation

Grantee: State of California
Nature of Conveyance: Quitcl

Quitclaim Deed

C.S.B-1291

Date of Conveyance: September 5, 1939 Consideration: \$1.00

Granted for:

Description: The rear 4 feet of Lots 1 to 108 inclusive, of Tract No. 6144, as per map recorded in Book 66, page 29 et seq., of Maps, in the office of the County Recorder of said County.

Accepted by State of California Sept. 18, 1939
Copied by G. Cowan Oct. 6, 1939; compared by Stephens.

PLATTED ON INDEX MAP NO.

7 BY V.H. Brown 12-14-39

PLATTED ON CADASTRAL MAP NO. 1328229 BY

PLATTED ON ASSESSOR'S BOOK NO. 433 OK BY La Rouche 1-4-40 Knilfall CHECKED BY CROSS REFERENCED BY Rockhold 10-26-39 Recorded in Book 16901 Page 275 Official Records Oct. 2, 1939

William L. Clarke and Ola M. Clarke

State of California Nature of Conveyance: Grant Deed

CS B-1690

Date of Conveyance: September 11, 1939

Sht 1

Consideration: - \$10.00

Granted for: State Highway
Description: That portion of Lot 3 of Tract No. 2501 as per map
recorded in Book 24, Page 30, of Maps, in the office
of the County Recorder of said County, described as follows:

Beginning at the most northerly corner of said Lot 3; thence Southwesterly along the northwesterly line of said lot to the most westerly corner of said Lot; thence Southeasterly along the southwesterly line of said lot a distance of 41.07 feet; thence Easterly along a curve concave southerly and having a radius of 975 feet to a point in the northeasterly line of said lot distant Southeasterly thereon 46.49 feet from the said most northerly corn Southeasterly thereon 46.49 feet from the said most northerly corner of said Lot 3; thence Northwesterly along said northeasterly

line, 46.49 feet to the point of beginning.

For the considerations named above, the undersigned hereby grant to the State of California the privilege and right to extend and maintain drainage structures and excavation and embankment slopes on the land of the undersigned, not to exceed 4 feet beyond the southeasterly line of the parcel of land hereinabove described; also the privilege and right to plant and maintain grass, plants and/or trees on said slopes for the protection and beautification

same.

It is understood that the intention of the grantee herein is to construct and maintain on lands hereby conveyed in fee, a

State highway and appurtenances thereto.

It is further understood that the remaining property of the grantors will abut upon and have access to a 30-foot service road which will be separated from the main thoroughfare, with openings between said service road and said main thoroughfare only at such points as may be established by the State Highway Engineer. Accepted by State of California Sept. 16, 1939 Copied by G. Cowan Oct. 6, 1939; compared by Stephens.

PLATTED ON INDEX MAP NO.

8 BY Just Ourran 11-30-39.

PLATTED ON CADASTRAL MAP NO.

BY

PLATTED ON ASSESSOR'S BOOK NO.

BY

CHECKED BY

CROSS REFERENCED BY Rockhold 10-18-39

Recorded in Book 16844 Page 294 Official Records Oct. 2, 1939 Horace F. Gillett and Lucile Dexter Gillett

State of California

Nature of Conveyance: Grant Deed

C.S.B-1525-2

Date of Conveyance: September 14, 1939

Consideration: \$10.00

Granted for:

The East 1/2 of Lot 1 of Tract No. 7057 as per map recorded in Book 85, page 29 of Maps, records of Description: said County.

Subject to easements and reservations of record. Accepted by State of California Sept. 18, 1939 Copied by G. Cowan Oct. 6, 1939; compared by Stephens.

PLATTED ON INDEX MAP NO.

7 BY

PLATTED ON CADASTRAL MAP NO.

BY

BY J. Wilson - 1-2- 20 PLATTED ON ASSESSOR'S BOOK NO. . 10

Milall CROSS REFERENCED BY Rockhold 12-21-39 CHECKED BY

Recorded in Book 16845 page 253 Official Records Oct. 2, 1939 Grantor: Marblehead Land Company, a corporation

Grantee: State of California Nature of Conveyance: Highway Easement September 18, 1939 Date of Conveyance:

C.S.B-1260-2+3

\$1.CO Consideration:

Public Highway Granted for:

Those portions of the Rancho Topanga Malibu Sequit described as follows: Description:

PARCEL 1: - Beginning at a point in the northerly line of the 80-PARCEL 1: - Beginning at a point in the northerly line of the 80-foot strip of land described in deed from T. R. Cadwalader, et al, to the State of California recorded October 8, 1937, in Book 15228, page 342, of Official Records of Los Angeles County, which point bears N. 19°02'25" w., 40 feet from Engineer's Station 737+69.57 at the westerly end of that certain tangent course having a bearing of N. 70°57'35" E., and a length of 1205.42 feet in the center line of said 80-foot strip of land (said station and all stations hereinafter mentioned being the State Highway Engineer's Center Line Stations of the 80-foot strip of land described in said deed to the State of California); thence from said point of beginning, N. 19°02'25" W., 20 feet to a point in a line parallel with and distant 60 feet northerly, measured at right angles, from the said center line of the 80-foot strip of land; thence in a general Easterly direction, along said parallel line at a uniform distance Easterly direction, along said parallel line at a uniform distance of 60 feet northerly at right angles from the said center line following its various tangents and curves, a distance of approximately 2.38 miles to a point which bears N. 14°55'45" E., 60 feet from Engineer's Station 863+10.82 at the easterly end of that certain tangent course having a bearing of S. 75°04'15" E., and a length of 1689.09 feet in said center line; thence leaving said parallel line, S. 75°04'15" E., 16.35 feet; thence Easterly, along a tangent curve concave northerly having a radius of 1950 feet, through an angle of 31°26'45", an arc distance of 1070.22 feet to the point of tangency in a line parallel with and distant 50 feet northerly, measured at right angles, from said center line, which point of tangency bears N. 16°31' W., 50 feet from Engineer's Station 874+27.66; thence in a general Easterly direction, along Station 874+27.66; thence in a general Easterly direction, along said last mentioned parallel line at a uniform distance of 50 feet northerly, at right angles from said center line, following its various tangents and curves, a distance of approximately 0.60 miles to a point at right angles from said center line at Engineer's Station 906+08.56 = Engineer's Station 886+49.60 (for alignment ahead); said Engineer's Equation Station being the westerly end of that certain tangent course having a bearing of N. 83°11'15" E., and a length of 3983.81 feet in said center line; thence N. 83°11'15" E., parallel with and distant 50 feet northerly, measured at right angles, from said last mentioned certain tangent course, 3968.03 feet to a point which bears N. 6 48 45 W., 50 feet from Engineer's Station 926+17.63 in said center line; thence Easterly from a tangent bearing N. 83°11'15" E., along a curve concave northerly having a radius of 1450 feet, through an angle of 39°19'30", an arc distance of 995.21 feet to the point of tangency in a line parallel with and distant 60 feet northerly measured at right angles, from that certain tangent course having a bearing of N. 43°51'45" E., and a length of 362.63 feet in said center line; thence N. 43°51'45" E., and a length of 362.63 feet in said center line; thence N. 43°51'45" E., along said last mentioned parallel line, 12.21 feet to a point which bears N. 46°08'15" W., 60 feet from Engineer's Station 936+62.94; thence in a general Easterly direction, at a uniform distance of 60 feet northerly, at right angles from said center line, following its various tangents and curves. a distance of approximately 1.84 miles, to the point and curves, a distance of approximately 1.84 miles, to the point of intersection of said last mentioned parallel line with the northwesterly line of Rambla Vista as shown on map of Tract No. 10570 recorded in Book 161, pages 36 to 42, inclusive, of Maps, records of Los Angeles County; thence Southwesterly, along said northwesterly line of Rambla Vista to the point of intersection thereof with the northerly line of said 80-foot strip of land;

beginning.

thence in a general Westerly direction along the northerly line of said 80-foot strip of land, through all its various tangents and curves, to the point of beginning.
PARCEL 2: - Beginning at a point in the southerly line of the 80-FARCEL 2: - Beginning at a point in the southerly line of the 80foot strip of land described in deed from T. R. Cadwalader, et al,
to the State of California recorded October 8, 1937, in Book 15228,
page 342, of Official Records of Los Angeles County, which point
bears S. 33°16'30" E., 40 feet from Engineer's Station 897+80
in that certain tangent course having a bearing of N.56°43'30" E.
and a length of 187.81 feet in the center line of said 80-foot
strip of land which station is distant Easterly, along said course
107.36 feet from the westerly end thereof (said station and all
stations hereirafter mentioned being the State Highway Engineer's 107.36 feet from the westerly end thereof (said station and all stations hereinafter mentioned being the State Highway Engineer's Center Line Stations of the 80-foot strip of land so described in said deed to the State of California); thence, from said point of beginning, S. 33°16'30" E., 10 feet to a point in a line parallel with and distant 50 feet southerly, measured at right angles, from said center line of the 80-foot strip of land; thence, in a general Westerly direction, along said parallel line at a uniform distance of 50 feet southerly at right angles from said center line, along the following courses: lst, S. 56°43'30" W., 107.36 feet; thence, 2nd, Westerly along a curve concave northerly having a radius of 2040 feet, through an angle of 16°45'30", an arc distance of 596.68 feet; thence, 3rd, S. 73°29'00" W., 1662.93 feet to a point distant S. 16°31'00" E., 50 feet from Engineer's Station 874+27.66; thence, leaving said parallel line, Westerly along a curve concave distant S. 16°31'00" E., 50 feet from Engineer's Station 874+27.66; thence, leaving said parallel line, Westerly along a curve concave northerly having a radius of 2050 feet, through an angle of 31°26' 45", an arc distance of 1125.11 feet; thence N. 75°04'15" W., 16.35 feet to a point in the southerly line of said 80-foot strip of land, which point bears S. 14°55'45" W., 40 feet from Engineer's Station 863+10.82 at the easterly end of that certain tangent course having a bearing of S. 75°04'15" E., and a length of 1689.09 feet in said center line; thence in a general Easterly direction along the said southerly line of said 80-foot strip of land, through all its various tangents and courses, to the point of beginning.

PARCEL 3: - A strip of land 10 feet wide, the northerly line of which is coincident with the southerly line of the 80 foot strip of land described in deed from T. R. Cadwalader, et al, to the State of California recorded October 8, 1937, in Book 15228, page 342, of Official Records of Los Angeles County, which 10-foot strip of land is bounded at its westerly terminus by a line drawn through State Highway Engineer's Center Line Station 893+80 and at right angles to that certain tangent course having a bearing of N. 83°11'15" E., and a length of 3983'81 feet in the center line of said 80-foot strip of land (said Station is distant Easterly along said certain tangent course 730.40 feet from the westerly end thereof); and said 10-foot strip of land is bounded at its easterly terminus by that certain course having a bearing of S. 60°48'45" E. in the boundary of the parcel of land described in deed from the Marblehead Land Company to Rhoda R. Adamson recorded December 28, 1938, in Book 16322, page 60, of Official

Records of Los Angeles County.

PARCEL 4: - Beginning at State Highway Engineer's Center Line

| Station 1033+59.37 at the Westerly end of that certain tangent
| course having a bearing of N. 63°12'30" E. and a length of 145.32
| feet in the center line of the 80 foot wtrip of land described in
| deed from T. R. Cadwalader, et al, to the State of California
| recorded in Book 15228, page 342 of Official Records of Los Angeles
| County; thence S. 21°47'30" E., 40 feet to a point in the southerly
| line of said 30-foot strip of land; thence Westerly along said
| southerly line on a curve concave northerly having a radius of southerly line on a curve concave northerly having a radius of 1040 feet, through an angle of 13°39'33", an arc distance of 247.93 feet to the TRUE POINT OF BEGINNING of this description; thence continuing Westerly along said curve having a radius of 1040 feet, through an angle of 2°12'13", an arc distance of 40 feet; thence radially S. 5°55'44" E., 25.00 feet to a point in a curve concave northerly having a radius of 1065 feet and concentric with the above described curve; thence Easterly, along said last mentioned curve to a point which bears radially S. 3007'57" E., 25.00 feet from the said True Point of Beginning; thence N. 3007' W., 25.00 feet to the True Point of Beginning.

This grant of easement is made subject to all matters of record and is limited by, and shall not exceed the right, title and interest of the grantor in and to the real property herein described.

It is understood that the State proposed to divide the said highway, State Road VII-LA-60-A, by the construction of a central dividing strip between State Highway Engineer's Center Line Stations 950+00 and 1025+00, with not loss than three openings between the above mentioned stations, for the purpose of increasing

the safety of the public.

It is further mutually agreed and understood by and between the grantor and grantee herein that, upon recordation of this deed, that certain covenant and condition referred to under Paragraph 10 of said deed from T. R. Cadwalader, et al, to the State of California, relative to grantee therein consenting not to construct any buildings within a width of 10 feet on both sides of the State highway right of way between certain limits therein described, shall cease and determine as completely as if never made as to that portion only of the 10-foot setback area lying between the terminal limits and southerly of Parcel 2 above described.

It is the intention of Marblehead Land Company that this deed shall not be deemed delivered or effective for any purpose unless and until its acceptance and approval are acknowledged in writing by the State of California on this instrument as herein-

after indicated.

Accepted by State of California Sept. 23, 1939 Copied by G. Cowan Oct. 6, 1939; compared by Stephens.

PLATTED ON INDEX MAP NO.

19 V.H. Brown 11-16-39 59 BY Woodley 12-22-39

PLATTED ON CADASTRAL MAP NO.

 $\mathsf{B}\mathsf{Y}$

PLATTED ON ASSESSOR'S BOOK NO. ___ 482BY Jungor 4-n-40

CHECKED BY Wilson 364 Kimball 482

CROSS REFERENCED BY Rockhold 2.8-40

Recorded in Book 16896 Page 316 Official Records Oct. 5, 1939 Grantor: Josie I. Beasley, also known as Josie I. Phillips,

Grantee: County of Los Angeles
Nature of Conveyance: Easement

Date of Conveyance: August 18, 1939

Consideration:

Granted for: <u>Drainage Purposes</u>

Road District: 110 Search No.: 341-1

C.S. Map No.:

Description: That portion of Lot S, Tract No. 4298, as shown on map recorded in Book 52, pages 26 and 27, of Maps, records of the County of Los Angeles, within the

following described boundaries:

Beginning at a point in the easterly line of said lot which is 25 feet westerly, measured at right angles to said easterly line, from a point in the center line of Towne Avenue as shown on said map, that is northerly thereon 1312.84 feet from the southerly line of said tract; thence northerly along said easterly line 18 feet; thence westerly at right angles to said easterly line, 13 feet; thence southerly parallel with said easterly line, 18 feet; thence easterly in a direct line 13 feet to the point of beginning.

Also that portion of Lot 11, above mentioned tract, within the following described boundaries:

Beginning at a point in the westerly line of said lot which is 25 feet easterly, measured at right angles to said westerly line, from a point in above mentioned center line of Towne Avenue that is northerly thereon 1341.84 feet from above mentioned southerly boundary of said tract; thence southerly along said westerly line, 15 feet; thence easterly at right angles to said westerly line, 13 feet; thence northerly parallel with said westerly line 18 feet; thence westerly in a direct line 13 feet to point of beginning.
Accepted by County October 3, 1939; Min. Bk. 254, Page
Copied by Hilliker October 11, 1939; compared by Stephens

PLATTED ON INDEX MAP NO. 49%

H.B.R.

PLATTED ON CADASTRAL MAP NO.

PLATTED ON ASSESSOR'S BOOK NO. 342 of BY J. Wilson

CHECKED BY Kinball

CROSS REFERENCED BY Rockhold 11-20-39

Recorded in Book 16914 Page 102 Official Records Oct. 5, 1939

Grantors: Johanna D. Hyde and Frances M. Hall

County of Los Angeles

Highway Easement Nature of Conveyance: Date of Conveyance: August 21, 1939

Consideration:

Granted for: San Gabriel Boulevard

Road Dist.:103

Search No.: 20- 43

C.S. Map No.: <u>B 144-2</u>
Description: That portion of Lot 3 of Richard Garvey's Addition No. 2 to the Tract known as the Garvey Ranch, as shown on map recorded in Book 70, page 69 et seq. of Miscellaneous Records of the County of Los

Angeles, within the following described boundaries: Beginning at the southeasterly corner of Tract No. 7107, as shown on map recorded in Book 80, pages 64 and 65, of Maps, records of said county; thence southerly along the westerly line of San Gabriel Boulevard as shown on said last mentioned map to the most northerly corner of Parcel 23 as shown on map in Book 30, page 18 of Record of Surveys on file in the office of the Recorder of said county; thence southwesterly along the northwesterly line of said Parcel 23 to a line parallel with and 20 feet westerly, measured at right angles, from said westerly line of San Gabriel Boulevard; thence northerly along said parallel line to the southerly line of said Tract No. 7107; thence easterly in a direct line to the point of beginning.

To be known as SAN GABRIEL BOULEVARD. Accepted by Bd. of Supervisors Oct. 3, 1939; Min. Vol. 254, Page Copied by Hilliker October 11, 1939; compared by Stephens.

PLATTED ON INDEX MAP NO.

36 BY H. Moodley 10-24-39

PLATTED ON CADASTRAL MAP NO. 1328257 BY

PLATTED ON ASSESSOR'S BOOK NO. 826 BY Moore 2-7-40

CHECKED BY Kuifall CROSS REFERENCED BY Rockhold 11-10-39 Recorded in Book 16975 Page 18 Official Records Oct. 5, 1939

Grantor: Charlotte Estelle Tompkins Fuller

County of Los Angeles Grantee:

Nature of Conveyance: Road Deed Date of Conveyance: August 31, C.S.B-1521 August 31, 1939

Consideration:

Granted for: Schueren Road COMPLETE AS TO SIGNATURES

Road Dist: 503
Search No.: 2 - 1

C.S. Map No.:

Description: That portion of the southeast quarter of Section 15,

Township 1 South, Range 17 West, S.B.M., within a strip of land 60 feet wide, lying 30 feet on each

side of the following described center line: Beginning at a point in the southerly line of said section which is S. 89°46'25" W. thereon 1108.09 feet from the southeasterly corner of said section; said point of beginning being the beginning of a curve concave to the west, having a radius of 200 feet, a radial line of said curve to said beginning thereof bearing South 80°53'17" E.; thence northerly along said curve
14.85 feet; thence N. 4°51'25" East 166.75 feet to the beginning
of a curve concave to the southeast and having a radius of 250 of a curve concave to the southeast and having a radius of 250 feet; thence northeasterly along said last mentioned curve 166.16 feet; thence N. 42°56'15" E. 178.84 feet to the beginning of a curve concave to the northwest and having a radius of 300 feet; thence northeasterly along said last mentioned curve 141.62 feet; thence N. 15°53'25" E. 356.91 feet to the beginning of a curve concave to the southeast and having a radius of 300 feet; thence northeasterly along said last mentioned curve 145.13 feet; thence N. 43°36'30" E. 150.70 feet to the beginning of a curve concave to the west and having a radius of 200 feet; thence northerly along said last mentioned curve 397.28 feet; thence N.70°12'10" W. 314.89 feet to the beginning of a curve concave to the south and having a radius of 1000 feet; thence westerly along said last mentioned curve 812.55 feet; thence S. 63°14'30" W. 433.65 feet to the beginning of a curve concave to the northeast and having a radius of 178 feet; thence northwesterly along said last mentioned curve 552.35 feet; thence North 61°02'10" E. 298.49 feet to the beginning of a curve concave to the northwest and feet to the beginning of a curve concave to the northwest and feet to the beginning of a curve concave to the northwest and having a radius of 1500 feet; thence northeasterly along said last mentioned curve 215.40 feet; thence N. 52°48'30" E. 530.49 feet to the beginning of a curve concave to the southwest and having a radius of 40 feet; thence northwesterly along said last mentioned curve 114.42 feet to its point of tangency with the center line of Saddle Peak Road as described in deed recorded in Book 11956, page 105, Official Records of the County of Los Angeles; said point being westerly along said center line 43.59 feet from the easterly terminus of the course therein having a bearing and length of South 68°54'45" W. 247.40 feet.

The above described curves are tangent to the straight lines

which they join.

The curve in the westerly line of above described strip of land, at the beginning thereof, shall be continued southerly to said southerly line of Section 15.

To be known as SCHUEREN ROAD. Accepted by Bd. of Supervisors Oct. 3, 1939; Min. Vol. 254, Page_Copied by Hilliker October 11, 1939; compared by Stephens.

PLATTED ON INDEX MAP NO.

59 BY Woodley 12-22-39

PLATTED ON CADASTRAL MAP NO.

BY

PLATTED ON ASSESSOR'S BOOK NO.

13.1 BY Hubbard 2-29-40

CROSS REFERENCED BY Rockhold 10-31-39 Kimball CHECKED BY

Recorded in Book 16853 Page 356, Official Records Oct. 5, 1939

Grantors: Elmer Lester Jones and Alice Elisabeth Jones

Grantee: County of Los Angeles
Nature of Conveyance: Road Deed
Date of Conveyance: August 1,

~ N.G. -? August 1, 1939

Consideration:

Earle Street Granted for:

Road Dist.: 103 Search No. 1 C.S. Map No.:

That portion of Lot 6, Tract No. 3315, as shown on map recorded in Book 36, page 22, of Maps, records of the County of Los Angeles, within the following Description:

described boundaries:

Beginning at the southwesterly corner of said lot; thence northerly along the westerly line of said lot a distance of 56 feet; thence easterly parallel with the northerly line of said lot a distance of 25 feet; thence southerly parallel with said westerly line to the southerly line of said lot; thence westerly in a direct line to the point of beginning.

To be known as EARLE STREET.

Accepted by Bd. of Supervisors Oct. 3, 1939; Min. Vol. 254, Page -Copied by Hilliker October 11, 1939; compared by Stephens.

PLATTED ON INDEX MAP NO.

44 BY Woodley 11-14-39

PLATTED ON CADASTRAL MAP NO.

3/826/ BY

PLATTED ON ASSESSOR'S BOOK NO.

99 BY La Rouche 4-17-40

CHECKED BY Kimball

CROSS REFERENCED BY Rockhold 10-31-39

Recorded in Book 16892 Page 357 Official Records Oct. 5, 1939 Grantors: Frank O. Campe and Alma M. Campe

Grantee:

County of Los Angeles COMPLETE AS TO SIGNATURES Nature of Conveyance: Road Deed

Date of Conveyance: August 15, 1939

Consideration:

Granted for: Banna Avenue

Road Dist.: 108 Search No. 1 - 1 C.S. Map No.:

Description: That portion of the northeast quarter of the north-east quarter of Section 30, Township 1 North, Range 9 West, S.B.M., within the following described

boundaries:

boundaries:

Beginning at a point in the westerly line of said northeast quarter of the northeast quarter which is S. 0°19'20" W. thereon 266.88 feet from the northwesterly corner of said northeast quarter of the northeast quarter; thence N. 19°11'10" E. 45.93 feet; thence North 2°55'30" E. 82.33 feet to the beginning of a curve concave to the east, tangent to said last mentioned course, and having a radius of 100 feet; thence northerly along said curve 50.16 feet; thence N. 31°39'50" E. 47.10 feet; thence N. 47°40'40" E. 60.00 feet; thence N. 76°31' E. 22.90 feet; thence N. 0°01'50" E. 8.00 feet to a point in the northerly line of said northeast quarter of the northeast quarter which is N.89°58'10"W. thereon 1197.63 feet from the northeasterly corner of said secthereon 1197.63 feet from the northeasterly corner of said section; thence North 89°58'10" W. along said northerly line to a line parallel with and 30 feet northwesterly, measured at right angles, from the above described course of N. 47°40'40" E.;

thence S. 47°40'40" W. along said parallel line to a line parallel with and 30 feet northwesterly, measured at right angles, from the above described course of N. 31°39'50" E.; thence S. 31°39'50" W. along said last mentioned parallel line to a curve concentric with and 30 feet northwesterly, measured radially, from the above described curve having a radius of 100 feet; thence southwesterly along said concentric curve to above mentioned westerly line; thence southerly in a direct line to the point of beginning.

To be known as BANNA AVENUE. Reference is hereby made to map in Book 47, page 8, of Record of Surveys on file in the office of the Recorder of the County of Los Angeles.

Accepted by Bd. of Supervisors Oct. 3, 1939; Min.Vol. 254, Page - Copied by Hilliker October 11, 1939; compared by Stephens.

PLATTED ON INDEX MAP NO.

48 BY Woodley 12-5-39

PLATTED ON CADASTRAL MAP NO.

BY

PLATTED ON ASSESSOR'S BOOK NO.

CHECKED BY / Wilson CROSS REFERENCED BY Rockhold 10-31-39

Recorded in Book 16928 Page 212 Official Records Oct. 5, 1939

Glendora Irrigating Company, a corporation County of Los Angeles

Nature of Conveyance: Road Deed

Date of Conveyance: June 22, 1939

COMPLETE AS TO SIGNATURES

Consideration:

Banna Avenue Granted for:

Road Dist.: 108Search No.: 1 - 2

Re Par. Reconveyance see O.R.16907-267

D.S. Map No.

Description: That portion of the northwest quarter of the north-east quarter of Section 30, Township 1 North, Range 9 West, S.B.M. within a strip of land 30 feet wide, the easterly line of which is described as follows:

Beginning at a point in the easterly line of said northwest quarter which is S. 0°19'20" W. thereon 266.88 feet from the northeasterly corner of said northwest quarter; thence N.19°11' 10" E. 45.93 feet; thence N. 2°55'30" E.82.33 feet to the beginning of a curve concave to the east, tangent to said last mentioned course, and having a radius of 100 feet; thence northerly along said curve 50.16 feet.

To be known as BANNA AVENUE

Reference is hereby made to map in Book 47, page 8, of Record of Surveys on file in the office of the Recorder of the County of Los Angeles.

Accepted by Bd. of Supervisors Oct. 3, 1939; Min.Vol.254, Page - Copied by Hilliker October 11, 1939; compared by Stephens PLATTED ON INDEX MAP NO.

48 BY Woodley 12-5-39

PLATTED ON CADASTRAL MAP NO.

BY

PLATTED ON ASSESSOR'S BOOK NO.

813 BY Hubbard 3-27-40

CROSS REFERENCED BY Rockhold 10-31-39 CHECKED BY WILSON

Recorded in Book 16946 Page 144 Official Records Oct. 6, 1939 Phoebe Hawley, Executrix for the Estate of Charles W.

Hawley, deceased (COURT ORDER 154503 attached)

State of California

Nature of Conveyance: Grant Deed Date of Conveyance: 9-25-39

Consideration: \$10.00

Granted for:

Lot 25 in Block 134 of Tract No. 5609, per map re-Description: corded in Book 76, pages 68 to 71 inclusive, of Maps, records of Los Angeles County.

Subject to taxes for the fiscal year 1939;

Subject also to conditions, restrictions, reservations,

easements and/or Rights of Way of record.

Reference is hereby made to the Orders made by the Superior Court of the State of California, in and for the County of Los Angeles, and the Notices given, and the proceedings had in the Matter of the Estate of Charles W. Hawley, Deceased, No. 154,503, and particularly to the Order Authorizing Conveyance of the real property to the State of California for Highway purposes, under Section 587 of the Probate Code, dated September 15, 1939, certified copy of which Order is filed concurrently herewith in the office of the County Recorder of Los Angeles County, and reference is hereby made to said Order and recordation thereof, and this Deed is given pursuant to said proceedings and Order. Accepted by State of California October 2, 1939 Copied by G. Cowan Oct. 13, 1939; compared by Stephens.

21 BY 1.H. Brown 1-31-40 PLATTED ON INDEX MAP NO.

PLATTED ON CADASTRAL MAP NO. /23B 229 BY Drown 3-27-40

PLATTED ON ASSESSOR'S BOOK NO. 544 BY Roughe 1-10-40

CHECKED BY

CROSS REFERENCED BY Rockhold 10-26-39

Recorded in Book 16946 Page 150 Official Records Oct. 6, 1939

Mary L. Blackburn

State of California

C.S.B-1281-1

Mature of Conveyance: Grant Deeu September 21, 1939

\$10.00 Consideration:

Granted for:

The West 50.00 feet of Lot 12 of Hazard's Annex as shown on map recorded in Book 7 at page 89 of Maps, in the office of the Recorder of said Los Angeles Description:

County.

Accepted by State of California Oct. 2, 1939 Copied by G. Cowan Oct. 13, 1939; compared by Stephens.

PLATTED ON INDEX MAP NO.

7 BY V.H. Brown 12-13-39

PLATTED ON CADASTRAL MAP NO. ____ /33/ 52/ BY

BY MOOVE 3-25-40 PLATTED ON ASSESSOR'S BOOK NO. 436

CHECKED BY J. Wilson CROSS REFERENCED BY Rockhold 10-26-39

Recorded in Book 16951 Page 133 Official Records Oct. 6, 1939

Peter Martish Grantor:

C.S.B-1281-1

Grantee: State of California
Nature of Conveyance: Highway Deed
Date of Conveyance: September 28, 1939

Consideration: \$1.00

Public Highway Purposes Granted for:

The Southerly 40.00 feet of Lot 22 in Block 29 of Description: H. T. Hazard's East Side Addition as shown on map recorded in Book 24 at pages 25 to 28 inclusive, of Miscellaneous Records in the office of the Recorder

of said Los Angeles County.

E-32

For the considerations named above, the undersigned hereby grant to the State of C_a lifering the privilege and right to extend and maintain drainage structures, 1 to 1 excavation slopes and 1-1/2 to 1 embankment slopes on the land of the undersigned, beyond the limits of the above described portion thereof, where required for the construction and maintenance of a 100 foot width of roadbed, also the privilege and right to plant and maintain grass, plants, and/or trees on said slopes for the protection and beautification of same.

Accepted by State of California Oct. 2, 1939 Copied by G. Cowan Oct. 13, 1939; compared by Stephens.

PLATTED ON INDEX MAP NO.

7 BY V.H. Brown 12-13-39

PLATTED ON CADASTRAL MAP NO. 1238229 BY Drown 3-27-40

PLATTED ON ASSESSOR'S BOOK NO. 436 BY MOONE 7-25-40

CHECKED BY J. Wilson

CROSS REFERENCED BY Rockhold 10-26-39

Recorded in Book 16900 Page 321 Official Records Oct. 6, 1939

Louis Incurvati and Tony Incurvati

State of California Grantee:

C S B-1690

Nature of Conveyance: Grant Deed
Date of Conveyance: September 15, 1939 Date of Conveyance:

Sht 2

Consideration: \$10.00

Granted for:

State Highway
A strip of land 32 feet wide, being the Southerly
32 feet of Lot 40 of Tract No. 6129, as per map
recorded in Book 63, page 77 of Maps in the office Description: of the County. Recorder of said County.

It is understood that the intention of the grantee herein is to construct and maintain on lands hereby conveyed in fee, a

State Highway and appurtenances thereto.

It is further understood that the remaining property of the grantors will abut upon and have access to a service road which will be separated from the main thoroughfare, with openings between said service road and said main thoroughfare only at such points as may be established by the State Highway Engineer.
Subject to reservations and restrictions of record.
Accepted by State of California October 2, 1939
Copied by G. Cowan Oct. 13, 1939; compared by Stephens.

PLATTED ON INDEXMAP NO.

8 BY Hugh Ourran 11-30-39

PLATTED ON CADASTRAL MAP NO.

PLATTED ON ASSESSOR'S BOOK NO. 449

BY L Wilson 3-18-40

CROSS REFERENCED BY Rockhold 10-26-39 CHECKED BY

Recorded in Book 16946 Page 143 Official Records Oct. 6, 1939

Grantor: Oscar Miller and Jennie E. Miller

Grantee: State of California
Nature of Conveyance: Grant Deed
Date of Conveyance: September 19, 1939

C S B-1690

Sht 2

Consideration: \$10.00

Granted for:

Lots 32, 45, 46 and 47 of Ethel Park Tract, Sheet 1, as per map recorded in Book 16, page 157 of Maps, in the office of the County Recorder of said County. Description:

Subject to reservations and restrictions of record. Accepted by State of California Oct. 2, 1939 Copied by G. Cowan Oct. 13, 1939; compared by Stephens.

PLATTED ON INDEX MAP NO.

PLATTED ON CADASTRAL MAP NO.

BY Rockhold 10-26

PLATTED ON ASSESSOR'S BOOK NO. 449

BY J. Wilson 3-18-40

CHECKED BY La Rouch CROSS REFERENCED

BY Rockhold 10-26-39

Recorded in Book 16900 Page 314 Official Records Oct. 6, 1939

Grantor: Mary J. Paule

Grantee: State of California
Nature of Conveyance: Grant Deed

Date of Conveyance: September 14, 1939 Consideration: \$10.00

C.S.B-860

Granted for:

Scription: Lot 401 of Tract No. 7812, as per map recorded in Book 82, pages 1 to 7 inclusive, of Maps, in the office of the County Recorder of said County.

Subject to an easement granted to State of California by deed Description:

recorded in Book 12521, page 96 of Official Records of said County Accepted by State of California Oct. 2, 1939

Copied by G. Cowan Oct. 13, 1939; compared by Stephens.

PLATTED ON INDEX MAP NO. _

36 ° BY Woodley 10-24-39

PLATTED ON CADASTRAL MAP NO. _____ 1848 221 BY

PLATTED ON ASSESSOR'S BOOK NO.

CHECKED BY

CROSS REFERENCED BY Rockhold 10-26-39

Recorded in Book 16907 Page 269 Official Records Oct. 6, 1939 E. F. Jewell, as Administrator of the Estate of Carrie Jewell, Deceased

Grantee: Los Angeles City High School District of Los Angeles County
Nature of Conveyance: Grant Deed
Date of Conveyance: July 21, 1939

\$1250.00 Consideration:

Granted for:

Description: The Westerly 60.27 feet of the Northerly 120 feet of Lot 26 of Tract No. 3722, in the City of South Gate, County of Los Angeles, State of California, as per map recorded in Book 40 Page 54 of Maps, in the office of the County Recorder of said County.

EXCEPT all underground streams and all subsurface water.

Accepted by Board of Education October 2, 1939
Copied by G. Cowan Oct. 13, 1939; compared by Stephens.

PLATTED ON INDEX MAP NO. 70k

BY H.B.R.

PLATTED ON CADASTRAL MAP NO.

PLATTED ON ASSESSOR'S BOOK NO. ____ BY

Win well CROSS REFERENCED BY Rockhold 10-26-39

Recorded in Book 16881 Page 389 Official Records Oct. 5, 1939

Mary Palmer and Charles B. Palmer Grantor:

State of California Grantee:

Nature of Conveyance: Highway Deed

Date of Conveyance: September 23, 1939

Consideration: \$1.00

Granted for:

Public Highway
A strip of land 25 feet wide, being the East 25 feet of the North 2 acres of Lot 6 of Tract No. Description: 1201, shown on map thereof recorded in Book 17 at Page 181 of Maps in the office of the County Recorder of said Los Angeles County. EXCEPTING therefrom the

North 111 feet thereof.

It is understood that the State of California may, at its option, divide said public highway by the construction of a central dividing strip and the undersigned hereby consents to same.

Said right of way above described consists of 0.054 acre

more or less.

Accepted by State of California Oct. 2, 1939 Copied by G. Cowan Oct. 11, 1939; compared by Stephens.

PLATTED ON INDEX MAP NO.

55 BY K.H. Brown 11-29-39

C.S.B-1515-3

PLATTED ON CADASTRAL MAP NO.

BY

PLATTED ON ASSESSOR'S BOOK NO. 566

CHECKED BY / WISon CROSS REFERENCED BY Rockhold 12-4-39

Recorded in Book 16907 Page 268 Official Records Oct. 5, 1939

Grantor: William Tiplady and Emma M. Tiplady

C.S.B-1515-2

Grantor: William Lipiday
Grantee: State of California
Nature of Conveyance: Highway Deed
Date of Conveyance: September 18, 1939

Consideration: \$1.00

Granted for: Public Highway

Description: A strip of land 20 feet wide, being the easterly 20 feet of Lot 320 of Tract No. 2899, shown on map thereof recorded in Book 30 at page 34 of Maps, in the office of the County Recorder of said Los
Angeles County, EXCEPTING THEREFORE, the Northerly
186 feet thereof.

It is understood that the State of California may, at its
option, divide said public highway by the construction of a

central dividing strip and the undersigned hereby consent to same. Accepted by State of California Oct. 2, 1939
Copied by G. Cowan Oct. 11, 1939; compared by Stephens.

PLATTED ON INDEX MAP NO.

56 BY V.H. Brown 12-4-39

PLATTED ON CADASTRAL MAP NO.

BY

PLATTED ON ASSESSOR'S BOOK NO.

 $\mathbf{B}\mathbf{Y}$

CHECKED BY

CROSS REFERENCED BY Rockhold 12-5-39

Recorded in Book 16906 Page 262 Official Records Oct. 5, 1939

Grantor: Darrell L. Smith and Elsie S. Smith

C.S.B-1515-2

Grantee: State of California
Nature of Conveyance: Highway Deed
Date of Conveyance: September 19, 1939

Consideration: \$1.00
Granted for: Public Highway
Description: A strip of land 20 feet wide, being the easterly 20
feet of Lot 313 of Tract No. 2899, shown on map
thereof recorded in Book 30 at page 34 of Maps, in

the office of the County Recorder of said Los

Angeles County.

E-32

It is understood that the State of California may, at its option, divide said public highway by the construction of a central dividing strip and the undersigned hereby consent to same. Accepted by State of California Oct. 2, 1939 Copied by G. Cowan Oct. 11, 1939; compared by Stephens.

PLATTED ON INDEX MAP NO.

56 BY KH. Brown 12-4-39

PLATTED ON CADASTRAL MAP NO.

PLATTED ON ASSESSOR'S BOOK NO. 689

BY Kurbell 1-5-40

Swuld CROSS REFERENCED BY Rockhold 12-5-39 CHECKED BY

Recorded in Book 16919 Page 228 Official Records Oct. 5, 1939

Grantor: Derward L. Rand Grantee: <u>State of California</u> Nature of Conveyance: Highway Deed Date of Conveyance: September 19, 1939

C.S.B-1515-2

Consideration: \$1.00

Public Highway Granted for:

Description:

A strip of land 20 feet wide, being the westerly 20 feet of Lot 206 of Tract No. 2800, Sheet No. 1, as shown on map thereof recorded in Book 28 at page 53 of Maps, in the office of the County Recorder of said Los Angeles County. ALSO that portion of said Lot 206 described as follows:

Beginning at the northeast corner of the above described 20-foot strip of land; thence Easterly along the north line of said lot, a distance of 15 feet; thence Southwesterly in a direct line to a point on the east line of said 20-foot strip of land, distant Southerly thereon, 10 feet from said northeast corner; thence Northerly along said east line 10 feet to said northeast corner.

It is understood that the State of California may, at its option, divide said nublic highway by the construction of a central dividing

divide said public highway by the construction of a central dividing strip and the undersigned hereby consents to same. Accepted by State of California Oct. 2, 1939

Copied by G. Cowan Oct. 11, 1939; compared by Stephens

PLATTED ON INDEX MAP NO.

53 BY Hyde 2-8-40

PLATTED ON CADASTRAL MAP NO. _

PLATTED ON ASSESSOR'S BOOK NO. 689

 $\mathtt{B}\mathbf{Y}$

Thinball CROSS REFERENCED BY Rockhold 12-6-39 CHECKED BY __

Recorded in Book 16929 Page 168 Official Records Oct. 5, 1939 Grantor: L. A. Decomposed Granite Co., a corporation, and Carl Pauly

Grantee: County of Los Angeles
Nature of Conveyance: Road Deed
Date of Conveyance: August 21, 1939

Consideration:

Granted for: FRY STREET Road District: 2012

Search No. 1 - 1

C. S. Map No.

That portion of Lot 12 of the I. Heyman Tract, as shown on map recorded in Book 7, page 249, of Deeds, records of the County of Los Angeles, which lies within the southerly 30 feet of Parcel 2 and within the north-Description: erly 30 feet of Parcel 3 as said parcels are shown on map in Book 42, page 3, of Record of Surveys, on file in the office of the Recorder of said county.

To be known as FRY STREET.

Description approved 9-14-39 by F. S. Dodds, Deputy

Form approved by W. B. McKesson, Deputy

Accepted by Bd. of Sup. Oct. 3, 1939; Min. Vol. 254, Page Copied by G. Cowan Oct. 11, 1939; compared by Stephens.

E-32

PLATTED ON INDEX MAP NO. 36. BY Woodley 10-24-39 PLATTED ON CADASTRAL MAP NO. 998237 BY Drown 11-30-39 PLATTED ON ASSESSOR'S BOOK NO. _3/4 BY MOORE 2-5-40 Kunball CROSS REFERENCED BY Rockhold 11-13-39 CHECKED BY

Recorded in Book 16976 Page 37 Official Records Oct. 7, 1939 Granter: L. W. Dymond and J. D. Baer, and J. W. Thomas by his attorney in fact L. A. Dymond

Grantee: Burbank Unified School District of Burbank

Nature of Conveyance: Grant Deed

Date of Conveyance: September 27, 1939

Consideration: #14 200 00

Consideration: \$14,800.00

Granted for:

Lots 50 to 68 both inclusive; 70 to 83 both inclusive; 85, 87 to 89 both inclusive of Tract Description: Number 10168, as per map recorded in Book 142, Pages 87 and 88 of Maps, in the office of the County Recorder of said County.

Accepted by Board of Education October 4, 1939 Copied by G. Cowan Oct. 14, 1939; compared by Stephens.

PLATTED ON INDEX MAP NO. 40°

BY H.B.R.

PLATTED ON CADASTRAL MAP NO. 132/3/

PLATTED ON ASSESSOR'S BOOK NO. 751

BY MOORE 4-9-40

CHECKED BY J. W//802

CROSS REFERENCED BY Rockhold 10-26-39

Recorded in Book 16915 Page 282 Official Records Oct. 7, 1939

Burbank City Unified School District, which acquired title Grantor:

as Burbank Grammar School District of Los Angeles

County, California

J. W. Thomas as to a 299/1000 interest; J. D. Baer Grantee:

as to a 318/1000 interest, and L. A. Dymond as to a

383/1000 interest

Nature of Conveyance: Grant Deed Date of Conveyance: October 2, 1939

Consideration: \$10.00

Granted for:

Lots 74 to 81, both inclusive, and Lots 146 to 163 both inclusive, of Tract No. 8710, as per map recorded in Book 108, Page 78 et seq. of Maps, in the office of the County Recorder. Description:

Accepted by Board of Education of Burbank School District 9/20/39 Copied by G. Cowan Oct. 16, 1939; compared by Stephens.

PLATTED ON INDEX MAP NO. 40 0K

BY H.B.R.

PLATTED ON CADASTRAL MAP NO.

174818 BY

PLATTED ON ASSESSOR'S BOOK NO. 45/

BY Moore 4-9-40

CHECKED BY J Wilson

CROSS REFERENCED BY Rockhold 10-26-39

Recorded in Book 16884 Page 398 Official Records Oct. 9, 1939 Grantor: Title Guarantee and Trust Company, a corporation
Grantee: Los Angeles City High School District of Los Angeles
Nature of Conveyance: Quitclaim Deed

County
Date of Conveyance: August 12, 1939

Consideration: \$10.00

Granted for:

Lots 4 to 31, inclusive, in Block 17 of Tract 8012, and Lots 4 to 17, inclusive, in Block 18 of Tract 8012, as per map recorded in Book 90, Pages 48 to 50 of Maps, in the office of the County Recorder of said Description:

County.

The purpose of this deed is to convey that certain easement over the rear end of said lots for pole lines, conduits and incidental purposes, as reserved in the Declaration of Establishment of Conditions and Restrictions affecting said Tract 8012, executed by Title Guarantee and Trus Company and recorded in Book 3045, Page 231 of Official Records of said County. Accepted by Board of Education October 2, 1939 Copied by G. Cowan Oct. 17, 1939; compared by Stephens.

PLATTED ON INDEX MAP NO. 22 4

BY H.B.R.

PLATTED ON CADASTRAL MAP NO.

BY

PLATTED ON ASSESSOR'S BOOK NO. 577 ansy Inight 2-19-10

CHECKED BY

CROSS REFERENCED BY Rockhold 10-26-39

Recorded in Book 16961 Page 91 Official Records Oct. 9, 1939 Bank of America National Trust & Savings Association, as Trustee

Grantee: Los Angeles City High School District of Los Angeles
Nature of Conveyance: Quitclaim Deed County

Date of Conveyance: September 20, 1939

\$10.00 Consideration:

Granted for:

Lot 8, Block 17, Tract 8012, as per Map recorded in Book 90, Pages 48 to 50 of Maps, Records of said Description: County.

Subject to all Matters of Record.

The purpose of this deed is to convey all right, title and interest of the Grantor in and to that certain easement reserved for pole lines, conduits and incidental purposes, as reserved in that certain Deed recorded in Book 11155, Page104 of Official Records of

said County.
Accepted by Board of Education Oct. 2, 1939 Copied by G. Cowan Oct. 17, 1939; compared by Stephens.

PLATTED ON INDEX MAP NO. 22 %

BY H.B.R.

PLATTED ON CADASTRAL MAP NO.

PLATTED ON ASSESSOR'S BOOK NO. 577 and BY thingho

Sumball cross referenced by Rochhold 10-26-39 CHECKED BY

Recorded in Book 16966 Page 59 Official Records Oct. 9, 1939 Grantor: Security-First National Bank of Los Angeles Grantee: State of California

Nature of Conveyance: Grant Deed Date of Conveyance: August 28, 1939

C.S.B-860

\$10.00 Consideration:

Granted for:

escription: Lot 489 of Tract No. 7812 as per map recorded in Book 82, pages 1 to 7 inclusive, of Maps, in the office of the County Recorder of said County.

Subject to an easement granted to State of California by deed Description:

recorded in Book 12409, page 300 of Official Records of said County.

Accepted by State of California Oct. 4, 1939 Copied by G. Cowan Oct. 17, 1939; compared by Stephens.

36 °K BY Woodley 10-24-39 PLATTED ON INDEX MAP NO.

 $\mathbf{B}\mathbf{Y}$

PLATTED ON ASSESSOR'S BOOK NO. BY

CHECKED BY CROSS REFERENCED BY Rockhold 10-26-39

Recorded in Book 16964 Page 88 Official Records Oct. 13, 1939 Grantor: County of Los Angeles Grantee: Fannie A. Rengler and Mae E. Rengler Nature of Conveyance: Grant Deed Date of Conveyance: September 19, 1939

Consideration: \$1.00

Granted for:

That portion of the northerly 10 feet of Lot E, Tract No. 180, as shown on map recorded in Book 13, page 198, of Maps, records of the County of Los Angeles, which lies between the southerly prolongation of the westerly line of Lot 42 said tract and the southerly Description:

Lot 42, said tract, and the southerly prolongation of the easterly line of the west half of Lot 41, said tract.

Copied by G. Cowan Oct. 19, 1939; compared by Stephens.

PLATTED ON INDEX MAP NO. 70k

BY H.B.R.

PLATTED ON CADASTRAL MAP NO. OK 998229 BY Drown - 1-26-40

PLATTED ON ASSESSOR'S BOOK NO.

CHECKED BY Juntal CROSS REFERENCED BY Rockhold 10-26-39

Recorded in Book 16912 Page 333 Official Records Oct. 14, 1939

Grantor: William L. Baker and Ruth A. Baker

Grantee: Bellflower School District
Nature of Conveyance: Grant Deed
Date of Conveyance: August 19, 1939

\$10.00 Consideration:

Granted for:

Description: Lot 152 of Bell Flower Acres, as per map recorded in Book 16, Page 136 of Maps, in the office of the County Recorder of said County.

Accepted by Board of Directors of Bellflower School Dist. 9-1-39

Copied by G. Cowan Oct. 20, 1939; compared by Stephens.

PLATTED ON INDEX MAP NO. 33 %

BY H.B.R.

PLATTED ON CADASTRAL MAP NO.

BY

PLATTED ON ASSESSOR'S BOOK NO. 201

BY might 2 10-40

CHECKED BY Kimbel

CROSS REFERENCED BY Rockhold 10-26-39

-Accepted by State of California Oct. 4, 1979-Copied by G. Cowan Oct. 17, 1939; compared by Stephens. PLATTED ON INDEX MAP NO. -BY -PLATTED ON CADASTRAL MAP NO. PLATTED ON AGGESSOR'S BOOK NO. CROSS REFERENCED -CHECKED BY Recorded in Book 16872 Page 344 Official Records Oct. 10, 1939 Grantor: Burley E. Campbell and Borothy O. Campbell Bellflower School District Grantee: Nature of Conveyance: Grant Deed Date of Conveyance: September 25, 1939 \$10.00 Consideration: Granted for: All of Lot 154 except the East one-half thereof, of Bell Flower Acres, in the County of Los Angeles, State of California, as per map recorded in Book 16, Page 136 of Maps, in the office of the County Recorder of said County. Description: Accepted by Bellflower School District Sept. 1, 1939 Copied by G. Cowan Oct. 17, 1939; compared by Stephens. PLATTED ON INDEX MAP NO. 3304 BY H.B.R. PLATTED ON CADASTRAL MAP NO. BY Whish 2 2006. PLATTED ON ASSESSOR'S BOOK NO. 401 CHECKED BY Kimball CROSS REFERENCED BY Rockhold 10-26-39 Recorded in Book 16872 Page 346 Official Records Oct. 10, 1939 Grantor: Jewell A. Campbell and Hazel W. Campbell Grantee: Bellflower School District
Nature of Conveyance: Grant Deed
Date of Conveyance: September 25, 1939 Consideration: \$10.00 Granted for: The East one-half of Lot 154, of Bell Flower Acres, in the County of Los Angeles, State of California, as per map recorded in Book 16, Page 136 of Maps, in the Description: office of the County Recorder of said County. Accepted by Bellflower School District Sept. 1, 1939 Copied by G. Cowan Oct. 17, 1939; compared by Stephens. PLATTED ON INDEX MAP NO. 3304 BY H.B.R. PLATTED ON CADASTRAL MAP NO. BY PLATTED ONASSESSOR'S BOOK NO. 20/ Kimball CROSS REFERENCED BY Rockhold 10-26-39 Recorded in Book 16943 Page 203 Official Records Oct. 10, 1939 Grantor: C. E. Yest and Mabel M. Yest
Grantee: Bellflower School District
Nature of Conveyance: Grant Deed
Date of Conveyance: August 19, 1939 Consideration: \$10.00

Lot 153 of Bell Flower Acres, as per map recorded in Book 16 Page 136 of Maps, in the office of the County Recorder of said County.

Accepted by Bell Flower School District Sept. 1, 1939

Granted for: Description:

Copied by G. Cowan Oct. 17, 1939 Compared by Stephens 10-17-39

PLATTED ON INDEX MAP NO.33 %

BY H.B.R.

PLATTED ON CADASTRAL MAP NO.

BY

PLATTED ON ASSESSOR'S BOOK NO. 20/

BY wight 2

CHECKED BY Kimbal CROSS REFERENCED BY Rockhold 10-26-39

Recorded in Book 16924 Page 301 Official Records Oct. 14, 1939 Grantor: Palmdale Irrigation District

Arthur C. Jacobson and Mary A. Jacobson

Nature of Conveyance: Grant Deed Date of Conveyance: March 25, 1939

Consideration: Granted for:

That portion of Section 25, Township 6 North, Range 12 West, S.B.&M., which is included within the Description:

following boundaries:

Beginning at the intersection of the Westerly line of 12th Street East, (formerly Buchanan Street), with the Southerly line of Avenue Q-8 Pearblossom Highway, (formerly Palmdale Llano Road), as said street and road are shown on the map of Tract No. 7682, recorded in Book 120, Pages 74 and 75 of Maps, Records of Los Angeles County, thence Southerly, along the Westerly line of 12th Street East, 296.59 feet, thence Westerly, parallel with the Southerly line of Avenue Q-8 Pearblossom Highway, 146.87 feet, thence Northerly, parallel with the Westerly line of 12th Street East, 296.59 feet to the Southerly line of Avenue Q-8 Pearblossom Highway, thence Easterly along said Southerly line, 146.87 feet to the point of beginning. Copied by G. Cowan October 20, 1939; compared by Stephens.

PLATTED ON INDEX MAP NO. 65°

BY H.B.R.

PLATTED ON CADASTRAL MAP NO._____

PLATTED ON ASSESSOR'S BOOK NO. 124

BY SCK 12-29-39

CHECKED BY Minhal CROSS REFERENCED BY Pockhold 11-2-39

Recorded in Book 16922 Page 313 Official Records Oct. 16, 1939 Grantors: Solomon Kachok and Marguerite Kachok, who acquires

title as Margarita Kachok State of California

C.5.B-1281-1

Nature of Conveyance: Highway Deed March 15, 1939 Date of Conveyance:

\$1.00 Consideration:

Granted for:

or: Public Highway
on: That portion of Lot 3 in Block 1 of E.S. Field's
Occidental Heights Tract as shown on map recorded in
Book 15 at pages 99 and 100 of Miscellaneous Records,
in the office of the Recorder of said Los Angeles Description:

County, described as follows:
Beginning at the northwest corner of said Lot 3; thence Easterly along the northerly line of said Lot 3; thence Easterly along the northerly line of said Lot 3 to the westerly line of the easterly 50.00 feet of said Lot 3; thence Southerly along said westerly line, 12.70 feet; thence westerly in a direct line to a point on the westerly line of said Lot 3, distant Southerly thereon, 14.24 feet from the said point of beginning; thence northerly along said last mentioned westerly line, 14.24 feet to the point of beginning.

For the considerations named above, the undersigned hereby grant to the State of California the privilege and right to extend and maintain drainage structures, 1 to 1 excavation slopes and $1-\frac{1}{2}$ to 1 embankment slopes on the land of the undersigned beyond the limits of the above described portion thereof, where required for the construction and maintenance of a 100-foot width of roadbed, also the privilege and right to plant and maintain grass, plants, and/or trees on said slopes for the protection and beautification of same.

Accepted by State October 6, 1939 Copied by Hilliker Oct. 23, 1939; compared by Stephens

PLATTED ON INDEX MAP NO.

V.H. Brown 12-13-39 7 BY

PLATTED ON CADASTRAL MAP NO. /238 229 BY Drown 9-27-40

BY Ka Rouche 2-8-40 PLATTED ON ASSESSOR'S BOOK NO. 304

CHECKED BY Kimbal CROSS REFERENCED BY Rockhold 11-3-39

Recorded in Book 16996 Page 14 Official Records Oct. 16, 1939 Grantors: Burdett V. Swartz, by the County of Los Angeles, his attorney in fact; and County of Los Angeles.

Grantees: Joseph A. Jacobs and Sadie Jacobs

Nature of Conveyance: Deed (under power of sale mortgage)
Date of Conveyance: August 29, 1939

Consideration: Granted for:

Lot 5, Block 20, Tract No. 6521, as shown on map recorded in Book 69, pages 31 and 32, of Maps, Description:

records of the County of Los Angeles.
In Re Charities Dept.: Order by Bd. Supv. Sept. 12, 1939,
authorizing and directing Chairman to execute deed. Copied by Hilliker Oct. 23, 1939; compared by Stephens.

PLATTED ON INDEX MAP NO. 32 %

BY H.B.R.

PLATTED ON CADASTRAL MAP NO. ___

PLATTED ON ASSESSOR'S BOOK NO.

ZRE BY

CHECKED BY Kimball

CROSS REFERENCED BY Rockhold 11-2-39

Recorded in Book 16976 Page 107 Official Records Oct. 17, 1939 Grantors: Veterans Welfare Board of the State of California, William H. Ball and Louise Ethel Ball

State of California

Nature of Conveyance: Grant Deed

C.F. 2100

Date of Conveyance: September 21, 1939

\$10.00 Consideration:

Granted for:

Description: Lot 2 in Block 134 of Tract No. 5609 per map recorded ed in Book 76, pages 68 to 71, inclusive, of Maps, records of Los Angeles County.

Accepted by State October 9, 1939. Copied by Hilliker Oct. 24, 1939; compared by Stephens.

PLATTED ON INDEX MAP NO. _

21 BY 1.4. Brown 1-31-Lo

PLATTED ON CADASTRAL MAP NO.

ΒŸ

544 BY Takencle 1-10-40 PLATTED ON ASSESSOR'S BOOK NO.

CHECKED BY Jun val CROSS REFERENCED BY Rockhold 11-2-39

Recorded in Book 16904 Page 376 Official Records Oct. 17, 1939

Lillian A. T. Thompson Grantor:

Grantee: State of California Nature of Conveyance: Grant Date of Conveyance:

Grant Deed Sept. 28, 1939

Consideration:

\$10.00 Granted for: -

Description: -- in fee simple all that real property in the City of Los Angeles, County of Los Angeles, State of

California, described as:

Lot 7 in Block 135 of Tract No. 5609 per map recorded in Book 76, pages 68 to 71 inclusive, of Maps, records of Los Angeles County.

Accepted by State October 9, 1939 Copied by Hilliker Oct. 24, 1939; compared by Stephens

PLATTED ON INDEX MAP NO.

21 BY 1. H. Brown 1-31-40

PLATTED ON CADASTRAL MAP NO.

BY Ra Roucles 1-10-40 PLATTED ON ASSESSOR'S BOOK NO. 544

CHECKED BY _ Kimball CROSS REFERENCED BY Rockhold 11-2-39

Recorded in Book 16899 Page 259 Official Records Oct. 17, 1939

Grantors: Armin L. Schreiber and Ruth D. Schreiber

State of California: Grantee:

Nature of Conveyance: Highway Deed Sept. 28, 1939 Date of Conveyance:

C.F. 2100

\$1.00 Consideration:

Public Highway Purposes Granted for:

Description:

The Southwesterly 30 feet of Lot 6 of Tract No. 7038 shown on map recorded in Book 73 at pages 31 and 32 of Maps in the office of the Recorder of said Los Angeles County.

Accepted by State October 9, 1939 Copied by Hilliker Oct. 24, 1939; compared by Stephens

PLATTED ON INDEX MAP NO.

21 BY V.H. Brown 1-31-40

PLATTED ON CADASTRAL MAP NO.

PLATTED ON ASSESSOR'S BOOK NO. 573 BY Hubbard 1-10-40

CHECKED BY Soul CROSS REFERENCED BY Rockhold 11-2-39

Recorded in Book 16988 Page 63 Official Records Oct. 17, 1939 Grantor: San Fernando Lemon Association, a corporation

State of California Grantee:

Nature of Conveyance: Highway Easement Deed

June 20, 1939 Date of Conveyance:

C.S.B-15154

\$1.00 Consideration:

Granted for:

Public Highway

Description:

-- upon, over and across all that certain real property hereinafter described, lying and being in

the City of Los Angeles, County of Los Angeles, State of California, and particularly described as

follows, to wit:

A strip of land 5 feet wide, being the Westerly 5 feet of that portion of Pico Reserve (as shown on map of Subdivision No. 1 of the property of the Porter Land & Water Company, recorded in Book 31 at pages 3 to 6 inclusive, of Miscellane ous Records, in the office of the County Recorder of said Los Angeles County) conveyed to San Fernando Lemon Association, by deed recorded in Book 7190 at page 341 of Deeds, in the office of said County Recorder. EXCEPTING THERETROM in the office of said County Recorder. EXCEPTING THEREFROM that portion conveyed to San Fernando Heights Orange Association, by deed recorded in Book 14084 at page 194 of Official Records, in the office of said County Recorder. Said right of way above described consists of 1377

square feet.

Accepted by State June 29, 1939 Copied by Hilliker Oct. 24, 1939; compared by Stephens Accepted by State June 29

PLATTED ON INDEX MAP NO.

56 BY 1.H. Brown 12-4-39

PLATTED ON CADASTRAL MAP NO.

PLATTED ON ASSESSOR'S BOOK NO. 237 Minball CROSS REFERENCED BY Kockhold 12-5-39 CHECKED BY

Recorded in Book 16957 Page 178 Official Records Oct. 17, 1939 Grantors: Christopher C. Spohr and Maggie C. Spohr

State of California Grantee:

Nature of Conveyance: Highway Deed Date of Conveyance: Sept. 27, 1939

C.S.B-1515-2

Consideration:

\$1.00 R/Way for Public Highway Granted for:

Description:

-- upon, over and across all that certain real property hereinafter described, lying and being in the City of Los Angeles, County of Los Angeles, State of California, and particularly described

as follows, to wit:
A strip of land 20 feet wide, being the westerly 20 feet of Lots 204 and 205 of Tract No. 2800, Sheet No. 1, as shown on map thereof recorded in Book 28 at page 53 of Maps, in the office of the County Recorder of said Los Angeles County.

It is understood that the State of California may, at its option, divide said public highway by the construction of a central dividing strip and the undersigned hereby consent to

Accepted by State October 9, 1939 Copied by Hilliker Oct. 24, 1939; compared by Stephens

PLATTED ON INDEX MAP NO.

53 BY Hyde 2-8-40

PLATTED ON CADASTRAL MAP NO.

PLATTED ON ASSESSOR'S BOOK NO. 689

CROSS REFERENCED BY Rockhold 12-6-39

Recorded in Book 16953 Page 205 Official Records Oct. 17, 1939

Grantors: Bert Richard Holloway and Elsie S. Holloway

State of California

Nature of Conveyance: Highway Deed

C.S.B-1515-2 Date of Conveyance: Sept. 22, 1939

Consideration: \$1.00

R/W for Public Highway Granted for:

Description: --upon, over and across all that certain real property hereinafter described, lying and being in the City of Los Angeles, County of Los Angeles, State of California, and particularly described as foll-

ows, to wit:
A strip of land 25 feet wide, being the West 25 feet of Lot 523 of Tract No. 1000, as shown on map thereof recorded in Book 19 at pages 1 to 34 of Maps, in the office of the County Recorder of said Los Angeles County. ALSO that por-

tion of said Lot 523 described as follows:
Beginning at the northeast corner of the above described 25-foot strip of land; thence Easterly along the north line of said lot, a distance of 10 feet; thence Southwesterly in a direct line to a point on the east line of said 25-foot strip of land, distant Southerly thereon, 10 feet from the said point of beginning; thence Northerly along said east line, 10 feet to the point of beginning.

Said right of way above described consists of 0.349 acre

more or less.
Accepted by State October 7, 1939
Copied by Hilliker October 24, 1939; compared by Stephens

PLATTED ON INDEX MAP NO.

55 BY V.H. Brown 11-29-39

PLATTED ON CADASTRAL MAP NO.

PLATTED ON ASSESSOR'S BOOK NO. 905

BY Kimball 1-9- 40

Numball CROSS REFERENCED BY Rockhold 12-5-39 CHECKED BY

Recorded in Book 16995 Page 22 Official Records Oct. 17, 1939

Grantors: Henry S. Christie and Mary E. Christie Grantee: State of California
Nature of Conveyance: Highway Deed C.S. Sept. 26, 1939 Date of Conveyance:

C.S.B-1515-2

Consideration: \$1.00

Granted for:

Public Highway
A strip of land 20 feet wide, being the West
20 feet of the North one-half of Lot 1 of Tract Description: No. 5302, shown on map thereof recorded in Book 57 at page 78 of Maps, in the office of County Recorder of said Los Angeles County. EXCEPTING THEREFROM the North 115 feet thereof.

It is understood that the State of California may, at its option, divide said public highway by the construction of a central dividing strip and the undersigned hereby consent to

Said right of way above described consists of 0.092 acre

more or less.

Accepted by State October 9, 1939
Copied by Hilliker October 24, 1939; compared by Stephens
PLATTED ON INDEX MAP NO. 55BY (CADASTRAL MAP NO. BY

CROSS REFERENCED BY Rockhold 12-5-39 CHECKED BY

Recorded in Book 16894 Page 381 Official Records Oct. 17, 1939

Albert L. Sneed Grantor:

State of California Grantee:

Nature of Conveyance: Highway Deed Sept. 28, 1939

Date of Conveyance: Consideration: \$1.00

Granted for:

Public Highway

C.S.B-1515-2

BY

Description:

A strip of land 20 feet wide, being the Easterly 20 feet of Lot 321 of Tract No. 2899, as shown on map thereof recorded in Book 30, at page 34, of Maps, in the office of the County Recorder of said

Los Angeles County.

ALSO, that portion of said Lot 321 described as follows: Beginning at the southwest corner of the above described 20-foot strip of land; thence Westerly along the south line of said lot a distance of 15 feet; thence Northeasterly in a direct line to a point on the west line of said 20-foot strip of land, distant Northerly thereon 10 feet from the said point of beginning; thence Southerly along said west line 10 feet to the point of beginning.

Accepted by State October 9, 1939 Copied by Hilliker October 24, 1939; compared by Stephens

PLATTED ON INDEX MAP NO.

56 BY K.H. Brown 12-4-39

PLATTED ON CADASTRAL MAP NO. _

BY

PLATTED ON ASSESSOR'S BOOK NO. 689

BY Kunball 1-5-40

Minball CROSS REFERENCED BY Rockhold 12-4-39 CHECKED BY

Recorded in Book 16942 Page 237 Official Records Oct. 17, 1939

Jennie M. Edmonds Grantor: Grantee: State of California

C.S.B-1515-3

Nature of Conveyance: Highway Deed Date of Conveyance: October 4, 1939

Consideration: \$1.00

Granted for:

Public Highway
A strip of land 25 feet wide, being the East 25
feet of that portion of Lot 5 of Tract No. 1201 Description: (shown on map thereof recorded in Book 17 at page 181 of Maps, in the office of the County Recorder of said Los Angeles County) described in deed to Jennie M. Edmonds, recorded in Book 2887 at page 225 of Official Records, in the office of

said County Recorder.

ALSO that portion of said Lot 5 described as follows:

Beginning at the intersection of the south line of said lot with a line parallel with and distant 25 feet Westerly, measured at right angles, from the east line of said lot; thence Westerly from said intersection along said south line, a distance of 15 feet; thence Northeasterly in a direct line to a point on said parallel line, distant Northerly thereon, 10 feet from said intersection; thence Southerly along said parallel line, 10 feet to said intersection.
Said right of way above described consists of 0.09 acre

more or less.
Accepted by State October 9, 1939
Copied by Hilliker October 24, 1939; compared by Stephens

PLATTED ON INDEX MAP NO.

55 BY 1.4. Brown 11-29-39

PLATTED ON CADASTRAL MAP NO.

PLATTED ON ASSESSOR'S BOOK NO. 566

CHECKED BY J. WI/Son

CROSS REFERENCED BY Rockhold 12-4-39

Recorded in Book 16872 Page 397 Official Records Oct. 17, 1939

George Darian

State of California

Nature of Conveyance: Highway Deed C.S.B-1515-3

Date of Conveyance: October 5, 1939 Consideration: \$1.00

Consideration:

Public Highway Granted for:

That portion of Lot 412 of Tract No. 1000 Description:

(as shown on map thereof recorded in Book 19 at pages 1 to 34 inclusive, of Maps, in the office of the County Recorder of said Los Angeles County)

described as follows:

Beginning at a point on the east line of said lot distant thereon N. 0°07'28" W., 468.96 feet from the southeast corner thereof; thence continuing along said east line, N. 0°07'28"W., 70 feet; thence N. 78°49'13" W., to a line parallel with and 70 feet; thence N. 78°49'13" W., to a line parallel with and distant 25 feet Westerly, measured at right angles, from said east line; thence along said parallel line, S. 0°07'28" E., 70 feet; thence S. 78°49'13" E., to the point of beginning.

It is understood that the State of California may, at its option, divide said public highway by the construction of a central dividing strip and the undersigned hereby consents to

Accepted by State October 9, 1939 Copied by Hilliker Oct. 24, 1939; compared by Stephens

PLATTED ON INDEX MAP NO.

55 BY K.H. Brown 11-29-39

PLATTED ON CADASTRAL MAP NO.

PLATTED ON ASSESSOR'S BOOK NO. 566

CHECKED BY Julison CROSS REFERENCED BY Rockhold 12-4-39

Recorded in Book 16872 Page 389 Official Records Oct. 17, 1939

Grantor: County of Los Angeles

Lawrence M. Wilcox and Edith B. Wilcox Grantees:

Nature of Conveyance: Grant Deed

October 3, 1939 Date of Conveyance:

\$805.00 Consideration:

Granted for:

Description:

Lots 9, 10 and 11, Block 18, of Lawndale, as recorded in Book 9, page 122 and 123 of Maps, records of the County of Los Angeles.

Subject to: Taxes, if any, conditions, restrictions, reservations, easements, leases, conveyances, mortgages and encumbrances of record.

Recites order of Bd.Supv. August 29, 1939, for publication and sale. Copied by Hilliker Oct. 24, 1939; compared by Stephens.

PLATTED ON INDEX MAP NO.25 24

BY H.B.R.

PLATTED ON CADASTRAL MAP NO.

BY

PLATTED ON ASSESSOR'S BOOK NO.

BY

CHECKED BY

CROSS REFERENCED BY Rockhold 11-3-39

Recorded in Book 16982 Page 83 Official Records Oct. 17, 1939

Jefferson James Graves and Roberta H. Graves

State of California Grantee:

Nature of Conveyance: Deed Highway C.F. 2085

Date of Conveyance: August 16, 1939

Consideration: \$1.00

Public Highway Granted for:

Description:

The Southwesterly 30 feet of Lots 7 and 8 of Tract No. 7038 shown on map recorded in Book 73 at pages 31 and 32 of Maps, in the office of the Recorder

of said Los Angeles County.

Accepted by State October 17, 1939 Copied by Hilliker October 24, 1939; compared by Stephens.

PLATTED ON INDEX MAP NO.

2/ BY V.H. Brown 1-31-40

PLATTED ON CADASTRAL MAP NO.

BY

PLATTED ON ASSESSOR'S BOOK NO. 573 BY Hubbard 1-9-40

CHECKED BY Kuilfall CROSS REFERENCED BY Rockhold 11-2-39

Recorded In Book 17007 Page 8, Official Records Oct. 18, 1939

M. R. Yant

Grantee: State of California
Nature of Conveyance: Highway Deed C.S.B-1261-2&3

Date of Conveyance: January 14, 1938

\$1.00 Consideration:

Public Highway Granted for:

ption: Those portions of Sections 30 and 31, T. 4 N., R.

15 W., S.B.B.& M., included within a strip of land
100 feet wide, being 50 feet wide on each side of
the following described center line:

Beginning at a point in the south line of said Section 31, Description:

distant along said south line N. 87°21'40" E., 61.13 feet from a brass capped County Surveyor's Monument, marking the south quarter corner of said section; thence from said point of beginning, Northeasterly from a tangent having a bearing of ginning, Northeasterly from a tangent naving a 2011 N. 23°53'44" E., along a curve concave northwesterly having a fact through an angle of 2°02'29", an arc disradius of 3500 feet, through an angle of 2°02'29", an arc distance of 124.71 feet; thence tangent N. 21°51'15" E., 1728.35 feet; thence Northeasterly along a tangent curve, concave north-westerly, having a radius of 4000 feet, through an angle of 8°20'00", an arc distance of 581.78 feet; thence tangent N. 13°31'15" E., 602.73 feet; thence Northeasterly along a tangent curve concave southeasterly, having a radius of 5000 feet, through an angle of 9°00'00", an arc distance of 785.40 feet; thence tangent N. 22°31'15" E., 1054.88 feet; thence Northeasterly along a tangent curve concave southeasterly, having a radius of 3500 feet, through an angle of 15° 59' 57", an arc distance of 977.33 feet to a point in the north line of said Section 31, distant along said north line S. 88°29'27" W., 343.66 feet from a 2-inch iron pipe marking the northeast corner of said Section; thence continuing Northeasterly along said curve a distance of 507.22 feet to the east line of said Section 30, distant thereon N. 0°00'35" W., 363.56 feet from the said 2-inch iron pipe marking the northeast corner of said Section 31, which pipe also marks the southeast corner of said Section 30; thence continuing Northeasterly along said curve, 200 feet.

For the considerations named above, the undersigned hereby grants to the State of California the privilege and right

to extend and maintain drainage structures, 1 to 1 excavation slopes and $1-\frac{1}{2}$ to 1 embankment slopes on the land of the undersigned, beyond the limits of the above described 100-foot strip of land, where required for the construction and maintain of a 100 foot strip of land. tenance of a 100-foot width of roadbed, also the privilege and right to plant and maintain grass, plants, and/or trees on said slopes for the protection and beautification of same.

It is understood that the undersigned grantor grants only that portion of the above described strip of land which is included within land owned by said grantor or in which said

grantor is interested.

The above described center line is delineated on County Surveyor's Map No. B-1261 on file in the office of the Surveyor of Los Angeles County.

Accepted by State of California October 9, 1939 Copied by Hilliker Oct. 25, 1939; compared by Stephens

PLATTED ON INDEX MAP NO.

 (\Box)

62 BY Hugh Curran 12-20-39.

PLATTED ON CADASTRAL MAP NO.

382

By Triplet V-10-10

PLATTED ON ASSESSOR'S BOOK NO.790

BY MOOTE 4-5-40

Snight 382 CHECKED BY J. Wilson 790 CROSS REFERENCED BY Rockhold 11-2-39

Recorded in Book 16958 Page 179 Official Records Oct. 18, 1939 Grantors: Paul C. Groce and Marie C. Groce Grantee: State of California C S B-1690

Nature of Conveyance: Grant Deed

Sht 2 September 18, 1939 Date of Conveyance:

Consideration: \$10.00
Granted for: State Highway Purposes
Description: A strip of land 32 feet wide being the Southerly 32 feet of Lot 136 of Tract No. 6129 as per map recorded in Book 63, page 77 of Maps in the office of the County Recorder of said County.

It is understood that the intention of the grantee herein

is to construct and maintain on lands hereby conveyed in fee,

a State highway and appurtenances thereto.

It is further understood that the remaining property of the grantors will abut upon and have access to a service road which will be separated from the main thoroughfare, with openings between said service road and said main thoroughfare only at such points as may be established by the State Highway Engineer.

Accepted by State October 9, 1939 Copied by Hilliker Oct. 25, 1939; compared by Stephens

PLATTED ON INDEX MAP NO.

8 BY Hugh Couran 11-30-39.

PLATTED ON CADASTRAL MAP NO.

PLATTED ON ASSESSOR'S BOOK NO. 449 BY J.W./Son 3-18-40

CHECKED BY Kerlowsey CROSS REFERENCED BY Rockhold 11-3-39

Recorded in Book 16886 Page 324 Official Records Oct. 18, 1939

Grantors: Thomas M. Frew Jr. and Clara G. Frew Grantee: State of California

Highway Deed Nature of Conveyance: Sept. 28, 1939 Date of Conveyance:

Consideration: \$1.00

Public Highway

C.S.B-1261-2

Granted for: Description:

The southeast + of Section 30, T. 4 N., R. 15 W., S. B. B. & M.

Excepting therefrom that portion thereof conveyed to M. R. Yant by deed recorded in Book 14265, page 226 of Official Records of Los Angeles County.

That portion of the above described real property included within a strip of land 100 feet wide, being 50 feet wide on each side of the following described center line:

Beginning at a point in the southerly line of said Section 30, distant thereon S. 88°29'27" W., 343.66 feet from a 2 inch iron pipe marking the southeast corner of said section; thence Northeasterly from a tangent which bears N. 38°31'12" É., along a curve concave southeasterly having a radius of 3500 feet, through an angle of 8° 18' 12", an arc distance of 507.22 feet to a point in the easterly line of said Section, distant thereon N. 0.00'35" W., 363.56 feet from the said southeast corner of Section 30.

The northwesterly line of said 100-foot strip of eland to be prolonged so as to terminate in the southerly line of said sec-

The above described 100-foot strip of land is delineated on County Surveyor's Map No. B-1261 on file in the office of the Surveyor of said Los Angeles County.

Subject to the effect of deed executed by M. R. Yant to J. O. Bovey and M. R. Bovey, recorded in Book 14364, page 180

of Official Records of said County.

For the considerations named above, the undersigned hereby grant to the State of California the privilege and right to extend and maintain drainage structures, 1 to 1 excavation slopes and $1-\frac{1}{2}$ embankment slopes on the land of the undersigned, beyond the limits of the above described 100-foot strip of land, where required for the construction and maintenance of a 100foot width of roadbed, also the privilege and right to plant and maintain grass, plants, and/or trees on said slopes for the protection and beautification of same.

It is understood that the undersigned grantors grant only that portion of the above described strip of land which is included within land owned by said grantors, or in which said

grantors are interested.

Accepted by State October 9, 1939.

Copied by Hilliker Oct. 25, 1939; compared by Stephens.

PLATTED ON INDEX MAP NO.

62 BY Jugh Cura 12-39.

PLATTED ON CADASTRAL MAP NO.

BY

PLATTED ON ASSESSOR'S BOOK NO. 382 200 BY

CHECKED BY & CROSS REFERENCED BY Rockhold 11-2-39

\$10.00

Recorded in Book 16972 Page 118 Official Records Oct. 18, 1939

Grantors: Lee W. Sanders and Zetta Fern Sanders

State of California Grantee:

Nature of Conveyance: Grant Deed

Date of Conveyance:

September 18, 1939

C.S.B-860

Consideration:

Granted for: .

Description:

--in fee simple x x: Lot 103 of Tract No. 7813 as per map recorded in Book 99, pages 95 to 98 inclusive, of Maps, in the office of the County Recorder of said County. SUBJECT TO an easement granted to the State of California by deed recorded in Book 12409, page 300 of Official Records of said County.

Accepted by State October 9, 1939

Copied by Hilliker Oct. 25, 1939; compared by Stephens

PLATTED ON INDEX MAP NO.

BY Tugh Ourraw 3-13-40. 36

PLATTED ON CADASTRAL MAP NO.

BY

PLATTED ON ASSESSOR'S BOOK NO.

461 BY Hockward 2-16-40

CHECKED BY Kumbell CROSS REFERENCED BY Rockhold 11-3-39

Recorded in Book 16904 Page 385 Official Records Oct. 17, 1939

Grantor: Susan M. Barnett
Grantee: State of California
Nature of Conveyance: Grant Deed

C.F. 2100

Date of Conveyance: September 12, 1939 Consideration: \$10.00

Granted for:

Lot 3 in Block 134 of Tract No. 5609, per Map Description:

recorded in Book 76, Pages 68 to 71 inclusive, of Maps, records of Los Angeles County.

Accepted by State of California September 19, 1939
Copied by G. Cowan Oct. 26, 1939; compared by Stephens.

PLATTED ON INDEX MAP NO.

21 BY V.H. Brown 1-31-40

PLATTED ON CADASTRAL MAP NO. __

PLATTED ON ASSESSOR'S BOOK NO. 544 BY Renche 1-10-40

CHECKED BY

CROSS REFERENCED BY Rockhold 11-2-39

Recorded in Book 16918 Page 137 Official Records Oct. 19, 1939 Grantor: Esther E. Ryder and C. C. Ryder Grantee: County of Los Angeles
Nature of Conveyance: Road Deed
Date of Conveyance: August 25, 1939

Consideration:

Granted for: <u>WEST RAMONA BOULEVARD</u> COMPLETE AS TO SIGNATURES Road District: 109

Search No. 7 - 7

C. S. Map No.

Description:

A strip of land 60 feet wide, being the southerly 60 feet of that portion of Lot 3, Section 18, Township 1 South, Range 10 West, S.B.M., which lies between the westerly line of the Hart Tract, as shown on map recorded in Book 78, page 52, Miscellaneous Records of the County of Los Angeles, and the easterly line of La Rica Avenue, declared a public highway as noted in Road Book 17, page 201, on file highway as noted in Road Book 17, page 201, on file in the office of the Board of Supervisors of said county.

To be known as WEST RAMONA BOULEVARD. Description approved 9-15-39 by F. S. Dodds, Deputy Form approved by W. B. McKesson, Deputy
Accepted by Bd. of Sup. Oct. 10, 1939; Min. Vol. 254, Page Copied by G. Cowan Oct. 26, 1939; compared by Stephens.

PLATTED ON INDEX MAP NO.

46BY Woodley 11-29-39

PLATTED ON CADASTRAL MAP NO.

PLATTED ON ASSESSOR'S BOOK NO. 828

BY Snight - 1- 2-40

CHECKED BY

CROSS REFERENCED BY Rockhold 11-24-39

Recorded in Book 16969 Page 148 Official Records Oct. 19, 1939

Grantor: Carrie D. Gribble
Grantee: County of Los Angeles
Nature of Conveyance: Road Deed COMPLETE AS TO SIGNATURES

Date of Conveyance: September 13, 1939

Consideration:

WELLS STREET Granted for:

Road District: 103 Search No. 1 - 5

C. S. Map No. 8587

Description: That portion of Lot 17, Block B, Tract No. 5808, as shown on map recorded in Book 64, page 94, of Maps, records of the County of Los Angeles, within a strip of land 30 feet wide, the northerly line of which is parallel withand 30 feet northerly, measured at right angles, from the east and west quarter section line of Section 13, Township 1 South, Range 12 West, S.B.M., as shown on map of Tract No. 10698, recorded in Book 165, pages 43 and 44, of Maps, records of said county. To be known as WELLS STREET.

Description approved 10-4-39 by F. W. Haskell, Deputy

Form approved by W. B. McKesson, Deputy Accepted by Bd. of Sup. 10-10-39; Min. Vol. 254, Page - Copied by G. Cowan Oct. 26, 1939; compared by Stephens.

PLATTED ON INDEX MAP NO.

44 BY Woodley 11-14-39

BY B. J. RETNOLDS 6-6-40 PLATTED ON CADASTRAL MAP NO. 141 B 261

PLATTED ON ASSESSOR'S BOOK NO. 727 BY MOORE 2-7-40

CHECKED BY Kimball

CROSS REFERENCED BY Rockhold 12-18-39

Recorded in Book 16921 Page 336 Official Records Oct. 19, 1939

Grantor: Cornelius L. Kreim and Hazel Clair Kreim

COMPLETE AS TO SIGNATURES

Grantee: County of Los Angeles
Nature of Conveyance: Road Deed
Date of Conveyance: October 5, 1939

Consideration:

Granted for: PACIFIC AVENUE AND ROSECRANS AVENUE

Road District: 410

Search No. 8, 12 - 1, 1

C. S. Map No.

Description:

That part of Lot 2, Range 6, Temple & Gibson Tract, as shown on map recorded in Book 2, pages 540 and 541, Miscellaneous Records of the County of Los Angeles, within a strip of land 50 feet wide, lying 25 feet on each side of the following described center line:

Beginning at the intersection of the northerly line of Tract No. 4186, as shown on map recorded in Book 71, page 43, of Maps, records of said county, with the center line of Pacific Avenue as shown on said last mentioned map; thence northerly in a direct line to the intersection of the center line of Rosecrans Avenue (formerly Orange Avenue) (33 feet wide) as said center line is delineated on map of Tract No. 8174 recorded in Book 91 pages delineated on map of Tract No. 8174, recorded in Book 91, pages 5 and 6, of Maps, records of said County, with the southerly prolongation of the center line of Pacific Avenue as shown on said last mentioned map.

The side lines of said strip of land, at the beginning thereof, shall be prolonged or shortened so as to terminate in said north-

erly line of Tract No. 4186.

To be known as PACIFIC AVENUE.

Also the northerly 28.5 feet of that portion of above mentioned Lot 2 which lies easterly of a line that is parallel with the westerly line of said lot, and passes through a point in the north erly line of said lot which is easterly thereon 49 rods from the northwesterly corner of said lot. To be known as ROSECRANS AVENUE.

Description approved 10-9-39 by F. W. Haskell, Deputy Form approved by W. B. McKesson, Deputy

E-32

Accepted by Bd. of Sup. 10-10-39; Min. Vol. 254, Page -Copied by G. Cowan Oct.26, 1939; compared by Stephens.

PLATTED ON INDEX MAP NO.

32 BY Augh (Oursan 10-31-39

PLATTED ON CADASTRAL MAP NO.

PLATTED ON ASSESSOR'S BOOK NO.

734 BY La Rouche 2-2-40

(Miled) CROSS REFERENCED BY Rockhold 1-5-40 CHECKED BY

Recorded in Book 17014 Page 8 Official Records Oct. 19, 1939

Carolyn A. Nash Grantor:

County of Los Angeles

Nature of Conveyance: Easement
Date of Conveyance: August 10, 1939

Consideration:

Granted for: Drainage Purposes (East Compton Creek No. 1)

Road District:

C. S. Map No.

C.S. B-1177-1.

Search No. 1 - 2 Description:

That portion of the San Antonio Rancho as shown on map recorded in Book 1, page 389, of Patents, records of the County of Los Angeles, within a strip of land 60 feet wide lying northeasterly of and adjacent to the northeasterly line of the Los Angeles and Salt Lake Railroad Company's 80 foot right of way (San Pedro Branch); said strip of land being bounded southerly by a line parallel with and 5 feet northerly, measured at right angles, from the northerly line of Southern Avenue (formerly Stewart and Gray Road) as shown on County Surveyor's Map No. 7228, on file in the office of the Surveyor of said county, and northerly by the southerly line of Lot 1 of the I. Heyman Tract, as shown on map recorded in Book 7, page 249, of Deeds, records of said county.

Also that portion of said rancho within the following de-

scribed boundaries:

Beginning at a point in above described parallel line which is easterly thereon 140.18 feet from above mentioned northeasterly railroad right of way line, said point of beginning being also the beginning of a curve concave to the northeast, tangent to said parallel line and having a radius of 120 feet; thence northwesterly along said curve 130.17 feet to the northeasterly line of above described 60 foot strip of land; thence southeasterly along said last mentioned northeasterly line to said parallel line; thence easterly in a direct line to the point of beginning. Description approved 10-9-39 by F. S. Dodds, Deputy Form approved by W. B. McKesson, Deputy Accepted by Bd. of Sup. 10-10-39; Min. Vol. 254, Page - Copied by G. Cowan Oct 26, 1939; compared by Stephens.

PLATTED ON INDEX MAP NO. 704

BY H.B.R.

PLATTED ON CADASTRAL MAP NO.

BY

PLATTED ON ASSESSOR'S BOOK NO. 424 OF BY MOOFE 2-19-46

CHECKED BY Michall CROSS REFERENCED BY Rockhold 12-11-39

Recorded in Book 17000 Page 45 Official Records Oct. 21, 1939

Bessie May Clement

Grantee: State of California
Nature of Conveyance: Highway Deed
Date of Conveyance: October 4, 1939

Consideration: \$1.00

Granted for:

Public Highway

A strip of land 20 feet wide, being the Easterly 20 feet of Lot 307 of Tract No. 2899, per map recorded in Book 30 at page 34 of Maps, in the office of the County Recorder of said County. Description:

It is understood that the State of California may, at its option, divide said public highway by the construction of a central dividing strip and the undersigned hereby consents to same. Accepted by State of California Oct. 17, 1939 Copied by G. Cowan Oct. 27, 1939; compared by Stephens.

PLATTED ON INDEX MAP NO. 56 BY Y.H. Brown 12-4-39

C.S.B-1515-1

PLATTED ON CADASTRAL MAP NO.

BY

PLATTED ON ASSESSOR'S BOOK NO. 689

BY Kunball 1-4-40

Sumball CROSS REFERENCED BY Rockhold 12.5-39 CHECKED BY

Recorded in Book 16980 Page 127 Official Records Oct. 21, 1939

Thomas W. Kilshaw, also known as T. W. Kilshaw

State of California

Nature of Conveyance: Highway Deed Date of Conveyance: Sept. 20, 1939

C.S.B-1515-1

Consideration: \$1.00

Granted for:

Public Highway

A strip of land 20 feet wide, being the Westerly 20 feet of the Easterly 50 feet of Lot 8 in Section 20 of Subdivision No. 1 of the property of the Porter Description: Land & Water Company, as shown on map thereof recorded in Book 31 at pages 3 to 6 inclusive, of Miscellaneous Records, in the office of the County Recorder of said Los Angeles County.

Accepted by State of California Oct. 17, 1939 Copied by G. Cowan Oct. 27, 1939; compared by Stephens.

PLATTED ON INDEX MAP NO. _

56 BY 1.H. Brown 12-4-39

PLATTED ON CADASTRAL MAP NO.

PLATTED ON ASSESSOR'S BOOK NO. 689

BY Shinball 1-5-40

CHECKED BY

Kunball CROSS REFERENCED BY Rockhold 12-5-39

Recorded in Book 16970 Page 169 Official Records Oct. 21, 1939 Grantor: Mae S. Judy Grantee: State of California Nature of Conveyance: Highway Deed C.S.B-1515-1

Date of Conveyance: October 5, 1939

Consideration: \$1.00

Public Highway

Granted for:

That portion of Lot 8 in Section 17 of Subdivision
No. 1 of the property of the Porter Land & Water
Company (shown on map thereof recorded in Book 31 at
pages 3 to 6 inclusive, of Miscellaneous Records, in
the office of the County Recorder of said Los Angeles Description:

County) described as follows:

Beginning at the intersection of the north line of said lot, with a line parallel with and distant 50 feet Westerly, measured at right angles, from the east line of said lot; thence Westerly along

```
said north line a distance of 15 feet; thence Southeasterly in a direct line to a point on said parallel line, distant Southerly thereon, 10 feet from said intersection; thence Northerly along said parallel line, 10 feet to said intersection.

Accepted by State of California Oct. 17, 1939
Copied by G. Cowan Oct. 27, 1939; compared by Stephens.
PLATTED ON INDEX MAP NO.
                                                                   56 BY V.H. Brown 12-4-39
PLATTED ON CADASTRAL MAP NO. ____
                                                                          BY tright 2-8-40
PLATTED ON ASSESSOR'S BOOK NO. 237
CHECKED BY Kimball CROSS REFERENCED BY Rockhold 12-5-39
Recorded in Book 16937 Page 339 Official Records Oct. 21, 1939 Grantor: Henry Blake and Isabelle Drew Blake
Grantee: State of California
Nature of Conveyance: Highway Deed
Date of Conveyance: September 28, 1939
                                                                                                       C.S.B-1515-1
                          $1.00
Public Highway
Consideration:
Granted for:
Description:

A strip of land 20 feet wide, being the Easterly 20 feet of Lot 305 of Tract No. 2899, as per map recorded in Book 30 at page 34 of Maps, in the office of the County Recorder of said County.

It is understood that the State of California may, at its
option, divide said public highway by the construction of a central dividing strip and the undersigned hereby consent to same. Accepted by State of California Oct. 17, 1939 Copied by G. Cowan Oct. 27, 1939; compared by Stephens.
PLATTED ON INDEX MAP NO.
                                                                     56 BY V.H. Brown 12-4-39
PLATTED ON CADASTRAL MAP NO. _____
                                                                          BY Kuiball 1-5- 40
 PLATTED ON ASSESSOR'S BOOK NO. 689
 CHECKED BY Jumball CROSS REFERENCED BY Rockhold 12-5-39
Recorded in Book 16898 page 325 Official Records Oct. 21, 1939
Grantor: Bessie M. Clement, who acquired title as Bessie May Clement Grantee: State of California
Nature of Conveyance: Highway Deed
Date of Conveyance:
                                       October 4, 1939
                                                                                           C.S.B-1515-1
 Consideration: $1.00
                          Public Highway
That portion of Lot 307 of Tract No. 2899, per map
recorded in Book 30 at page 34 of Maps, in the office
of the County Recorder of said County, described as
 Granted for:
 Description:
                           follows:
Beginning at the southwesterly corner of the easterly 20 feet of said lot; thence Northerly along the westerly line of the said easterly 20 feet, a distance of 10 feet; thence Southwesterly in a direct line to a point in the southerly line of said lot distant thereon 15 feet westerly from said point of beginning; thence Easterly along said southerly line 15 feet to the point of beginning. Accepted by State of California Oct. 17, 1939
 Copied by G. Cowan Oct. 27,1939; compared by Stephens.
 PLATTED ON INDEX MAP NO.
                                                                    56 BY V.H. Brown 12-4-39
                                                                           BY
 PLATTED ON CADASTRAL MAP NO.
 PLATTED ON ASSESSOR'S BOOK NO.
                                                                          \mathtt{BY}
 CHECKED BY_
                                          CROSS REFERENCED BY Rockhold 12-5-39
```

Recorded in Book 16958 Page 211 Official Records Oct. 21, 1939

Henry K. Shaffer and Mary E. Shaffer State of California

Nature of Conveyance: Highway Deed Date of

October 5, 1939 Conveyance:

Consideration: \$1.00

Granted for: Public Highway

That portion of Lot 1 of Tract No. 9321 (as shown on map thereof recorded in Book 129 at pages 97 and 98 Description: of Maps, in the office of the County Recorder of said

of Maps, in the office of the County Recorder of said Los Angeles County) described as follows:

Beginning at the point of intersection of the north line of said lot, with the Southerly prolongation of a line parallel with and distant 60 feet Easterly, measured at right angles, from the west line of Lot 16 in Section 28 of Subdivision No. 1 of the property of the Porter Land & Water Company, shown on map thereof recorded in Book 31 at pages 3 to 6 inclusive, of Miscellaneous Records, in the office of said County Recorder; thence Southerly along the prolongation of said parallel line, a distance of 90.90 feet to a point in the westerly line of said lot; thence Northerly Northeasterly and Easterly along the boundary lines of said lot to the point of beginning.

Accepted by State of California Oct. 17, 1939

Accepted by State of California Oct. 17, 1939 Copiedby G. Cowan Oct. 27, 1939; compared by Stephens.

PLATTED ON INDEX MAP NO.

53 BY Hyde 2-8-40

PLATTED ON CADASTRAL MAP NO.

PLATTED ON ASSESSOR'S BOOK NO. 689

BY Kuntall 1-5-40

C.S.B-1515-1

CHECKED BY Kinkall CROSS REFERENCED BY Rockhold 12-6-39

Recorded in Book 16903 Page 339 Official Records Oct. 21, 1939

Grantor: Frances Jane Wilson and John K. Wilson Grantee: State of California
Nature of Conveyance: Quitclaim Deed
Date of Conveyance: September 19, 1939

C.S.B-1515-1

Consideration: \$1.00

Public Highway Purposes Granted for:

Description:

An easement for public highway purposes upon, over and across all that certain real property, lying and being in the City of Los Angeles, County of Los Angeles, State of California, and particularly described as follows to wit:

scribed as follows, to wit: A strip of land 20 feet wide, being the Westerly 20 feet of Lot 221 of Tract No. 2800, Sheet No. 1, as shown on map thereof recorded in Book 28 at page 53 of Maps, in the office of the County Recorder of said Los Angeles County. Accepted by State of California Oct. 17, 1939 Copied by G. Cowan Oct. 27, 1939; compared by Stephens.

PLATTED ON INDED MAP NO.

53 BY Hyde 2-8-40

PLATTED ON CADASTRAL MAP NO.

PLATTED ON ASSESSOR'S BOOK NO.

BY

CHECKED BY

CROSS REFERENCED BY Rockhold 12-6-39

Recorded in Book 16909 Page 364 Official Records Oct. 21, 1939

Grantor: Belle Stallings

Grantee: State of California
Nature of Conveyance: Highway Deed
Date of Conveyance: October 4, 1939

C.S.B-1515-2

\$1.00 Consideration:

Granted for:

Public Highway
A strip of land 20 feet wide, being the westerly 20 feet of the North one-half of Lot 212 of Tract No. 2800, Sheet No. 1, as shown on map thereof recorded Description:

in Book 28 at page 53 of Maps, in the office of the County Recorder of said Los Angeles County.

It is understood that the State of California may, at its option, divide said public highway by the construction of a central dividing strip and the undersigned hereby consents to same. Accepted by State of California Oct. 17, 1939

Copied by G. Cowan Oct. 27, 1939; compared by Stephens.

PLATTED ON INDEX MAP NO.

53 BY Hyde 2-8-40

PLATTED ON CADASTRAL MAP NO.

PLATTED ON ASSESSOR'S BOOK NO. 689

BY Kinhall 1-8-40

Kumball CHECKED BY

CROSS REFERENCED BY Rockhold 12-6-39

Recorded in Book 17002 Page 51 Official Records Oct. 21, 1939
Grantor: Arthur H. Bunnell and Kathryn Bunnell
Grantee: State of California
Nature of Conveyance: Highway Deed
C.S.B-1515-2

Date of Conveyance: September 26, 1939

Consideration: \$1.00

Granted for:

Public Highway

Description:

A strip of land 20 feet wide, being the westerly 20 feet of Lot 207 of Tract No. 2800, Sheet No. 1, as shown on map thereof recorded in Book 28 at page 53 of Maps, in the office of the County Recorder of said Los Angeles County. ALSO that portion of said Lot 207 described as follows:

Beginning at the southeast corner of the above described 20-foot strip of land; thence Easterly along the south line of said lot, a distance of 15 feet; thence Northwesterly in a direct line to a point on the east line of said 20-foot strip of land, distant Northerly thereon, 10 feet from said southeast corner; thence Southerly along said east line, 10 feet to the southeast corner

It is understood that the State of California may, at its option, divide said public highway by the construction of a central dividing strip and the undersigned hereby consent to same. Said rigt of way above described consists of 0.061 acre

more or less.

Accepted by State of California Oct. 17, 1939 Copied by G. Cowan Oct. 27, 1939; compared by Stephens.

PLATTED ON INDEX MAP NO.

53 BY Hyde 2-8-40

PLATTED ON CADASTRAL MAP NO.

BY

PLATTED ON ASSESSOR'S BOOK NO. 689

BY

Kninbell CROSS REFERENCED BY Rockhold 12-6-39

Recorded in Book 16935 Page 297 Official Records Oct. 21, 1939 San Fernando Mission Land Company, a corporation

Grantee: State of California
Nature of Conveyance: Quitclaim Deed
Date of Conveyance: October 2, 1939

C.S.B-1515-1&2

Consideration: \$1.00

Granted for: Public Highway

Description: An easement for public highway purposes upon, over and across all that real property in the City of Los

Angeles, County of Los Angeles, State of California, described as:

PARCEL 1: - Six strips of land, each 20 feet wide, being the West 20 feet of Lots 221, 217, 209, 208, 207, 206, 205, 204, 202, 201 and 198 of Tract No. 2800, Sheet No. 1, as shown on map thereof recorded in Book 28 at page 53 of Maps, in the office of the County Recorder of said Los Angeles County.

PARCEL 2: - Three strips of land, each 20 feet wide, being the East 20 feet of Lots 310, 311, 313, 318, 319, 320 and 321 of Tract No. 2899, as shown on map thereof recorded in Book 30 at page 34 of Maps, in the office of the County Recorder of said Los Angeles County. Accepted by State of California Oct. 17, 1939 Copied by G. Cowan Oct. 27, 1939; compared by Stephens.

PLATTED ON INDEX MAP NO. _

56 BY V.H. Brown 12-6-39

PLATTED ON CADASTRAL MAP NO.

PLATTED ON ASSESSOR'S BOOK NO. 689 OK BY Kimball 1-8-140

CHECKED BY Kumball CROSS REFERENCED BY Rockhold 12-6-39

Recorded in Book 16987 Page 94 Official Records Oct. 21, 1939

Angeles Mesa Land Company, a corporation

State of California

Nature of Conveyance: Quitclaim Deed Date of Conveyance: October 2, 1939

C.S.B-1515-1-2

Consideration: \$1.00

Granted for: Public Highway Purposes

An easement for public highway purposes upon, over and across all that real property in the City of Los Angeles, County of Los Angeles, State of California, Description: described as:

PARCEL 1: - A strip of land 20 feet wide, being the East 20 feet of Lot 314 of Tract No. 2899, as shown on map thereof recorded in Book 30 at page 34 of Maps, in the office of the County Recorder of said Los Angeles County.

Los Angeles County.

PARCEL 2: - A strip of land 20 feet wide, being the West 20 feet of
Lot 220 of Tract No. 2800, Sheet No. 1, recorded in Book 28 at page
53 of Maps, in the office of said County Recorder.

PARCEL 3: - That portion of Lot 222 of Tract No. 2800, Sheet No. 1
(as shown on map thereof recorded in Book 28 at page 53 of Maps,
in the office of said County Recorder) described as follows:

Beginning at the most northerly corner of said Lot; thence along
the west line of said lot, S. 0°22'27" W., to the southwest corner of
said lot; thence along the south line thereof, S. 89°37'33" E., 20
feet; thence N. 0°22'27" E., 5.59 feet; thence Northerly and tangent
to the last described course, along a curve, concave Easterly, having
a radius of 1464 feet, through an angle of 6°16'46", an arc distance
of 160.45 feet; thence radially to said curve, S. 83°20'47" E.,
42.91 feet to a point in the northeasterly line of said lot, distant
Southeasterly thereon, 174.46 feet from said most northerly corner;
thence Northwesterly along said northeasterly line, 174.46 feet to thence Northwesterly along said northeasterly line, 174.46 feet to said most northerly corner.
Accepted by State of Calif. Oct. 17, 1939
Copied by G. Cowan Oct. 27, 1939; compared by Stephens.

PLATTED ON INDEX MAP NO.

53 56 BY V.H. Brown 12-4-39

PLATTED ON CADASTRAL MAP NO.

PLATTED ON ASSESSOR'S BOOK NO. 669 OK BY

CHECKED BY Kingall CROSS REFERENCED BY Rockhold 12-5-39

Recorded in Book 16981 Page 119 Official Records Oct. 21, 1939 Grantor: John M. Andrews and Lura I. Andrews Grantee: State of California
Nature of Conveyance: Highway Deed

C.S.B-1515-3

Date of Conveyance: October 10, 1939

Consideration: \$1.00

Public Highway Granted for:

A strip of land 25 feet wide, being the East 25 feet of the North 64.75 feet of the South 224.25 feet of Lot 411 of Tract No. 1000, as shown on map thereof recorded in Book 19 at pages 1 to 34 inclusive, of Maps, in the office of the County Recorder of said Los Angeles Description: County.

E-32

It is understood that the State of California may at its option divide said public highway by the construction of a central dividing strip and the undersigned hereby consent to same.

Accepted by State of California Oct. 17, 1939
Copied by G. Cowan Oct. 27, 1939; compared by Stephens.

PLATTED ON INDEX MAP NO.

55 BY V.H. Brown 11-29-39

PLATTED ON CADASTRAL MAP NO. ___

BY

PLATTED ON ASSESSOR'S BOOK NO.*566*

 $\mathbf{B}\mathbf{Y}$

CHECKED BY JWILD CROSS REFERENCED BY Rockhold 12-4-39

Recorded in Book 16935 Page 295 Official Records Oct. 21, 1939 Grantor: DeWitt Hansen and Ruth M. Hansen Grantee: State of California

Nature of Conveyance: Grant Deed pate of Conveyance: October 2, 1939

C.F. 2100

Consideration: \$10.00

Granted for:

Description: Lot 19 in Block 123 of Tract No. 5609, per map recorded in Book 76, pages 68 to 71 inclusive, of Maps, records of said Los Angeles County.

Accepted by State of California Oct. 11, 1939

Copied by G. Cowan Oct. 27, 1939; compared by Stephens.

PLATTED ON INDEX MAP NO.

21 BY 1. H. Brown 1-31-40

PLATTED ON CADASTRAL MAP NO.

BY

PLATTED ON ASSESSOR'S BOOK NO. 544 BY LARONCE E-10-10-

CHECKED BY Jumple CROSS REFERENCED BY Rockhold 12-21-39

Recorded in Book 16947 Page 272 Official Records Oct. 21, 1939 Grantor: Board of Water and Power Commissioners of the City of Grantee: State of California Los Angeles

Nature of Conveyance: Easement and R/W Date of Conveyance: September 7, 1939

C.F.2085

Consideration:

\$50.00

Granted for: Public Road and Highway Purposes

Description: Those portions of Lots 25, 26 and 27 of The Venice
Addition (shown on map recorded in Book 7 at Page 9
of Maps in the office of the Recorder of said Los
Angeles County) described as a whole as follows:

Beginning at the most easterly corner of said Lot 26; thence
Northwesterly along the Northeasterly line of said Lots 26 and

Northwesterly along the Northeasterly line of said Lots 26 and 25 to the most northerly corner of said Lot 25; thence Southwesterly along the Northwesterly line of said Lot 25 to a line parallel with and distant 10.00 feet Southwesterly, measured at right angles from the said Northeasterly line of said lots; thence Southeasterly along said parallel line, 119.63 feet; thence Southerly in a direct line to a point on the Northwesterly line of Broadway, 50 feet wide (formerly Waldo Street, described in Parcel 4 of Final Judgment of Condemnation in Superior Court Case No. 66579 and shown on Clerk's Filed Map No. 560 in said Case) distant Southwesterly thereon, 21.23 feet from the intersection thereof with the northeasterly 21.23 feet from the intersection thereof with the northeasterly line of said Lot 27; thence Northeasterly along said Northwesterly line of Broadway, 21.23 feet to the said Northeasterly line of Lot 27; thence Northwesterly along said Northeasterly line to the point of beginning.

Excepting and reserving to the Grantor the right to use said real property and the said easement and right of way for all public utility purposes.

This easement and right of way is granted upon the express condition that the same be continuously used and maintained by Grantee

for the purposes for which said easement and right of way is granted, and that in the event said Grantee does not so continuously use and maintain said easement and right of way for said purposes, as hereinbefore provided, then, and in that event, all rights hereunder shall be forfeited, extinguished, and terminated, and all interests and rights herein granted shall thereupon revert to, and revest in, the Grantor.

This grant is made subject to all matters of record, and is limited by, and shall not exceed, the right, title, and interest of the grantor in and to the real property herein described. Accepted by State of California Oct. 13, 1939 Copied by G. Cowan Oct. 27, 1939; compared by Stephens.

PLATTED ON INDEX MAP NO.

23 BY V.H. Brown 3-4-40

PLATTED ON CADASTRAL MAP NO.

 $\mathbf{B}\mathbf{Y}$

PLATTED ON ASSESSOR'S BOOK NO.

573 BY Hubbard 1-10-40

CHECKED BY Kunball CROSS REFERENCED BY Rockhold 12-26-39

Recorded in Book 17003 Page 69 Official Records Oct. 23, 1939

Grantor: M. V. Hartranft and Henry V. Brummel, Trustees for Western Empire Suburban Farms Association, a dissolved Corporation Grantee: Los Angeles City High School District of Los Angeles County Nature of Conveyance: Quitclaim Deed

Date of Conveyance: September 30, 1939

Consideration: \$1.00

Granted for:

Description:

Lots 1 to 51, both inclusive, Tract No. 4002, as per map recorded in Book 61 Page 6 of Maps; a portion of Lot 160, Western Empire Tract, Sheet No. 1 as per map recorded in Book 18 Pages 150 and 151 of Maps; also portions of Potential Avenue, Sackstedder Avenue and Oswego Street, as vacated by Ordinance No. 77148 of the City of Los Angeles.

the City of Los Angeles.
Accepted by Board of Education October 16, 1939
Copied by G. Cowan Oct. 27, 1939; compared by Stephens.

PLATTED ON INDEX MAP NO. 52%

BY H.B.R.

PLATTED ON CADASTRAL MAP NO.

BY

PLATTED ON ASSESSOR'S BOOK NO.

687 BY Hubbard 4-5-40

CHECKED BY Willow CROSS REFERENCED BY Rockhold 12-26-39

Recorded in Book 16922 Page 388 Official Records Oct. 25, 1939 State of California

State of California : ss
County of Los Angeles:

O. W. Finley, being duly sworn, deposes and says:
That he is the Engineer engaged in the survey of Tract No.
10821 and making the map thereof as recorded in Book 205,
page 11 of Maps, Records of Los Angeles County, and that on
account of a clerical error in the preparation of said map,
the following correction should be made thereon:
The number of the lot lying east of lot 5, Block C was
inadvertently omitted and should be numbered 6.

O. W. FINLEY

O. W. FINLEY Subscribed and sworn to before me this 23rd day of October, 1939 G. M. Paull, Notary Public Copied by G. Cowan Oct. 31, 1939; compared by Stephens.

44 BY Woodley 11-14-39 PLATTED ON INDEX MAP NO.

PLATTED ON CADASTRAL MAP NO. 747.827 BY

PLATTED ON ASSESSOR'S BOOK NO. 817 OKBY La Render 2-1-00 CHECKED BY Win ball CROSS REFERENCED BY Rockhold 12-26-37

Recorded in Book 16952 Page 280 Official Records Oct. 26, 1939

John V. Barrow

Grantee: State of California
Nature of Conveyance: Highway Deed
Date of Conveyance: October 26, 1939 Date of Conveyance:

C.F. 2085

Consideration: \$1.00

Granted for:

Public Highway
A portion of the 805.35354 Acre tract of land in the Rancho La Ballona in the County of Los Angeles, shown on Clerk's Filed Map No. 64, District Court Description: Case No. 2722 (more particularly described in deed to John V. Barrow, recorded in Book 6585 at page 251 of Deeds, in the office of the Recorder of said Los Angeles County) described as follows:

Beginning at the intersection of the northwesterly line of Rose Avenue, 60 feet wide, with the southwesterly line of Lincoln Boulevard, 60 feet wide, as said intersection is shown on map of Tract No. 4372, recorded in Book 47 atpage 98 of Maps, in the office of said Recorder; thence Northwesterly along the said southwesterly line of Lincoln Boulevard, 503.04 feet to the most easterly corner of Lot 18 of Tract No. 1763 shown on map recorded in Book 21 at page 94 of Maps in the office of said Bocorder: thereo South at page 94 of Maps in the office of said Recorder; thence South-westerly along the southeasterly line of said Lot 18 to a line parallel with and distant 10.00 feet Southwesterly, measured at right angles, from the said southwesterly line of Lincoln Boulevard; thence Southeasterly along said parallel line, 489.68 feet; thence Southerly in a direct line, 13.90 feet to a point on the said northwesterly line of Rose Avenue, distant Southwesterly thereon, 24.65 feet from the said point of beginning; thence Northeasterly along said last mentioned line, 24.65 feet to the point of beginning. along said last mentioned line, 24.65 feet to the point of beginning. Accepted by State of California Oct. 26, 1939 Copied by G. Cowan Nov. 1, 1939; compared by Stephens.

PLATTED ON INDEX MAP NO. _ 23 BY V.H. Brown 3-4-40

PLATTED ON CADASTRAL MAP NO.

BY

PLATTED ON ASSESSOR'S BOOK NO.

573 BY Hubbard 1-9-40

CHECKED BY Kindall CROSS REFERENCED BY Rockhold 12-26-39

Recorded in Book 16939 Page 346 Official Records Oct. 27, 1939 Grantor: J. A. Potter and Emma C. Potter

Grantee: State of California
Nature of Conveyance: Highway Deed
Date of Conveyance: October 13, 1939

Consideration: \$1.00

Public Highway Granted for:

A strip of land 25 feet wide, being the West 25 feet of the North one-half of the South one-half of Lot 367 of Tract No. 1000, as shown on map thereof re-Description: corded in Book 19 at pages 1 to 34 inclusive, of Maps, in the office of the County Recorder of said Los

Angeles County.

It is understood that the State of California may, at its option, divide said public highway by the construction of a central dividing strip and the undersigned hereby consent to same.

Said right of way above described consists of 0.186 acre more

or less.

Accepted by State of California Oct. 23, 1939 Copied by G. Cowan Nov. 2, 1939; compared by Stephens.

PLATTED ON INDEX MAP NO.

55 BY V. H. Brown 11-29-39

C.S.B-1515-3

PLATTED ON CADASTRAL MAP NO.

BY

PLATTED ON ASSESSOR'S BOOK NO. 67/

Moore 2-1-40 BY

CHECKED BY Jun ball CROSS REFERENCED BY Rockhold 12-4-39

Recorded in Book 16961 Page 228 Official Records Oct. 27, 1939 Grantor: Bernard I. Gliever and Mary T. Gliever

State of California Grantee:

C.S.B-1515-3

Nature of Conveyance: Highway Deed October 16, 1939 Date of Conveyance:

Consideration: \$1.00

Granted for:

Description:

Public Highway
A strip of land 25 feet wide, being the west 25 feet of the North 1/2 of Lot 367 of Tract No. 1000, as shown on map thereof recorded in Book 19 at pages 1

to 34 inclusive, of Maps, in the office of the County
Recorder of said Los Angeles County.

ALSO that portion of said Lot 367 described as follows:
Beginning at the northeast corner of the above described 25-foot
strip of land; thence Easterly along the north line of said lot, a
distance of 15 feet; thence Southwesterly in a direct line to a
point on the east line of said 25-foot strip of land, distant
Southerly thereon 10 feet from said northeast corner; theree

Southerly thereon, 10 feet from said northeast corner; thence
Northerly along said east line, 10 feet to said northeast corner.

EXCEPTING from said North 1/2 of said Lot 267 that portion
thereof described in deed to Carl F. Siess, recorded in Book 16297
at page 132 of Official Records, in the office of said County

Recorder.

It is understood that the State of California may, at its option, divide said public highway by the construction of a central dividing strip and the undersigned hereby consent to same.

Said right of way above described consists of 0.246 acre more or

Copied by G. Cowan Nov. 2, 1939; compared by Stephens. Accepted by State of California Oct. 23, 1939

PLATTED ON INDEX MAP NO.

55 BY KH. Brown 11-29-39

PLATTED ON CADASTRAL MAP NO.

PLATTED ON ASSESSOR'S BOOK NO. 671 BY MOORE 2-1-40

CROSS REFERENCED BY Rockhold 12-4-39 CHECKED BY

Recorded in Book 16969 Page 216 Official Records Oct. 27, 1939

Grantor: David Graham and Aleada C. Graham Grantee: State of California
Nature of Conveyance: Highway Deed October 10, 1939 Date of Conveyance:

C.S.B-1515-3

Consideration: \$1.00

Granted for:

Public Highway

A strip of land 25 feet wide, being the West 25 feet of the South 90 feet of the North 446.05 feet of Lot 261 of Tract No. 1000, as shown on map thereof re-Description: corded in Book 19, at pages 1 to 34 inclusive, of Maps, in the office of the County Recorder of said Los Angeles County.

It is understood that the State of California may, at its option, divide said public highway by the construction of a central dividing strip and the undersigned hereby consent to same.

Satd right of way above described consists of 0.048 acre more

or less.

Accepted by State of California Oct. 23, 1939 Copied by G. Cowan Nov. 2, 1939; compared by Stephens.

PLATTED ON INDEX MAP NO.

55 BY N.H. Brown 11-29-39

PLATTED ON CADASTRAL MAP NO.

BY

PLATTED ON ASSESSOR'S BOOK NO.

BY

CHECKED BY _

CROSS REFERENCED BY Rockhold 12-4-39

Recorded in Book 17026 Page 14 Official Records Oct. 27, 1939

Anton Soder and Mildred Soder

C.S.B-1515-3

Grantee: State of California
Nature of Conveyance: Highway Deed
Date of Conveyance: October 4, 1939

Consideration: \$1.90

Granted for:

Description:

Public Highway
A strip of land 25 feet wide, being the West 25 feet
of the South 82.5 feet of the North 195 feet of Lot
261 of Tract No. 1000, as shown on map thereof recorded in Book 19 at pages 1 to 34 inclusive, of Maps, in the office of the County Recorder of Los Angeles County.

It is understood that the State of California may, at its option, divide said public highway by the construction of a central dividing strip and the undersigned hereby consent to same.

Said right of way above described consists of 0.025 acre

more or less. Accepted by State of California Oct. 23, 1939 Copied by G. Cowan Nov. 2, 1939; compared by Stephens.

PLATTED ON INDEX MAP NO.

55 BY V.H. Brown 11-29-39

PLATTED ON CADASTRAL MAP NO._

PLATTED ON ASSESSOR'S BOOK NO.

BY

CHECKED BY

CROSS REFERENCED BY Rockhold 12-4-39

Recorded in Book 16973 Page 190 Official Records Oct. 27, 1939 Grantor: Lester F. Welling and Leonard A. Welling Grantee: State of California

Nature of Conveyance: Highway Deed October 9, 1939 Date of Conveyance:

C.S.B-1515-3

Consideration: \$1.00

Granted for:

Public Highway

A strip of land 25 feet wide, being the West 25 feet of the South 176 feet of the North 330 feet of the South 660 feet of Lot 258 of Tract No. 1000, as shown on map thereof recorded in Book 19 at pages 1 Description:

to 34 inclusive, of Maps, in the office of the

E-32

County Recorder of said Los Angeles County.
It is understood that the State of California may, at its option, divide said public highway by the construction of a central dividing strip and the undersigned hereby consent to same.

Said right of way above described consists of 0.101 acre more

or less.

Accepted by State of California Oct. 23, 1939 Copied by G. Cowan Nov. 2, 1939; compared by Stephens.

PLATTED ON INDEX MAP NO.

55 BY K.H. Brown 11-29-39

PLATTED ON CADASTRAL MAP NO.

BY

PLATTED ON ASSESSOR'S BOOK NO.905

Kimball 1-9-40 BY

CHECKED BY Juilan

CROSS REFERENCED BY Rockhold 12-4-39

Recorded in Book 17000 Page 96 Official Records Oct. 27, 1939 Charles A. Hoffman and Jessie Hoffman, also known as Jessie M. Hoffman

Grantee: State of California
Nature of Conveyance: Highway Deed Date of Conveyance: October 20, 1939

C.S.B-1515-3

\$1.00 Consideration:

Granted for:

Description:

Public Highway
A strip of land 25 feet wide, being the East 25
feet of that portion of Lot 411 of Tract No. 1000,
(shown on map thereof recorded in Book 19 at pages
1 to 34 inclusive, of Maps, in the office of the
County Recorder of said Los Angeles County) lying North of the north line of Morrison Street, 30 feet wide, as dedicated by Tract No. 5526, recorded in Book 94 at pages 87 and 88 of Maps, in the office of said County Recorder.

It is understood that the State of California may, at its option, divide said public highway by the construction of a central dividing strip and the undersigned hereby consent to same.

Said right of way above described consists of 0.297 acre more

or less.

Accepted by State of California Oct. 25, 1939 Copied by G. Cowan Nov. 2, 1939; compared by Stephens.

PLATTED ON INDEX MAP NO.

55 BY V.H. Brown 11-29-39

PLATTED ON CADASTRAL MAP NO.

PLATTED ON ASSESSOR'S BOOK NO. 566

CHECKED BY J. W/Son CROSS REFERENCED BY Rockhold 12-4-39

Recorded in Book 16918 Page 211 Official Records Oct. 27, 1939

Eugene M. Pattison and Rose Pattison State of California

Nature of Conveyance: Highway Deed Conveyance: October 5, 1939

C.S.B-1515-1

\$1.00 Consideration:

Granted for:

Public Highway

Description:

That portion of Pico Reserve (shown on map of Subdivision No. 1 of the property of the Porter Land & Water Company, recorded in Book 31 at pages 3 to 6 inclusive, of Miscellaneous Records, in the office of the County Recorder of said Los Angeles County) described as follows:

E-32

Beginning at the Northwesterly terminus of that certain course described as having a bearing and length of "North 59°14'21" West, 15 feet" in deed to Eugene M. Pattison and wife, recorded in Book 16469 at page 225 of Official Records, in the office of said County Recorder; thence from said point of beginning, along the North-westerly prolongation of said course so described in said deed, a distance of 10 feet to the intersection thereof with a curve, concave Westerly, having a radius of 1614.47 feet; thence Northerly along said curve, from a tangent which bears N. 1°05'41" W., an arc distance of 33.56 feet; thence radially to said curve, S. 87° 42'51" W., 10 feet to that portion of the Easterly line of Sepulveda Boulevard, 100 feet wide, described in deed to the City of Los Angeles, recorded in Book 13858 at page 330 of said Official Records; thence Southerly along said Easterly line, along a curve, concave Westerly, having a radius of 1604.47 feet, an arc distance of 33.36 feet to a point of reverse curve in a line of said Sepulveda Boulevard, which curve is concave Northerly and having a radius of 10 feet; thence curve is concave Northerly and having a radius of 10 feet; thence Easterly along said last mentioned curve, an arc distance of 25.86 feet to the point of beginning. Accepted by State of California Oct. 23, 1939 Copied by G. Cowan Nov. 2, 1939; compared by Stephens. *53 56* BY PLATTED ON INDEX MAP NO. V.H. Brown 12-4-39 PLATTED ON CADASTRAL MAP NO. By Tright 2-8-50 PLATTED ON ASSESSOR'S BOOK NO. 237 CHECKED BY Kimball CROSS REFERENCED BY Kachhold 12-5-39 Recorded in Book 17012 Page 65 Official Records Oct. 27, 1939 Grantor: Foothill Orchards Company, a corporation Grantee: State of California Nature of Conveyance: Easement C.S.B-1515-1 pate of Conveyance: October 2, 1939 \$1.00 Consideration: Public Highway
That portion of Lot 32 in Section 16 of Subdivision
That portion of the Porter Land & Water Granted for: Description: No. 1 of the Property of the Porter Land & Water Company, as shown on map thereof recorded in Book 31 at pages 3 to 6 inclusive, of Miscellaneous Records of said Los Angeles County, described as follows:

Beginning at the southeasterly corner of the westerly 50 feet of said lot; thence Northerly along the easterly line of said Westerly said lot; thence Northerly along the easterly line of said westerly for feet a distance of 10 feet; thence Southeasterly in a direct line to a point in the southerly line of said lot distant thereon 15 feet easterly of the said point of beginning; thence Westerly along said southerly line 15 feet to the point of beginning. Accepted by State of California Oct. 23, 1939 compared by Stephens. 53 BY Hyde 2.8-40 PLATTED ON INDEX MAP NO. PLATTED ON CADASTRAL MAP NO. BYBY Tright L-8-40 PLATTED ON ASSESSOR'S BOOK NO. _237 CHECKED BY ______ CROSS REFERENCED BY Rockhold 12-6-39 Recorded in Book 17013 Page 67 Official Records Oct. 27, 1939 Grantor: Joseph F. Sartori
Grantee: State of California
Nature of Conveyance: Highway Deed C.S.B-1515-1

Date of Conveyance: October 4, 1939

Consideration: \$1.00 Granted for: Public Highway Description: That portion of Lot 25 in Section 17 of Subdivision No. 1 of the Property of the Porter Land & Water Company, as shown on map thereof recorded in Book 31 at pages 3 to 6 inclusive, of Miscellaneous Records in the office of the County Recorder of said Los

Angeles County described as follows:

Beginning at the southwesterly corner of the Easterly 50 feet of said Lot 25; thence Northerly along the westerly line of said easterly 50 feet, a distance of 10 feet; thence Southwesterly in a direct line to a point in the southerly line of said lot distant thereon 15 feet westerly from the said point of beginning; thence Easterly along said southerly line 15 feet to the point of beginning.

Said right of way above described consists of 75 square feet

more or less.

Accepted by State of California Oct. 23, 1939 Copied by G. Cowan Nov. 2, 1939; compared by Stephens.

PLATTED ON INDEX MAP NO.

56 BY V.H. Brown 12-6-39

PLATTED ON CADASTRAL MAP NO.

PLATTED ON ASSESSOR'S BOOK NO. 237

BY Inight 2-8-40

CHECKED BY Kimbal BROSS REFERENCED BY Rockhold 12-6-39

Recorded in Book 16935 Page 346 Official Records Oct. 27, 1939 Grantor: Edith M. Raeder C S H-1690

Grantor: Edith M. Raeder

H-1690

Grantee: State of California
Nature of Conveyance: Grant Deed

Sht 1

Date of Conveyance: September 28, 1939

\$10.00 Consideration:

Granted for:

State Highway
That portion of Lot 128 of Granada Place (as shown on map thereof recorded in Book 11 at page 157 of Maps, in the office of the County Recorder of said Description: Los Angeles County) described as follows:

Beginning at the most southerly corner of said lot; thence North-easterly along the southeasterly line of said lot to the most easterly corner thereof; thence Northwesterly along the northeasterly line of said lot, a distance of 55.10 feet to a point in a curve concave Northwesterly, having a radius of 975 feet; thence Southwesterly along said curve, through an angle of 2°38'06", an arc distance of 44.84 feet to a point of compound curve, which curve is concave Northerly with a radius of 12.48 feet and a central angle of 78°08'43"; thace Westerly along said curve an arc distance of 17.02 feet to the point of tangency thereof with the rest of 17.02 feet to the point of tangency thereof with the south-westerly line of saidlot, distant Northwesterly thereon, 75.35 feet from said most southerly corner; thence Southeasterly along said southwesterly line, 75.35 feet to said most southerly corner.

For the considerations named above, the undersigned hereby grants to the State of California the privilege and right to extend 4 to 1 embankment slopes upon the remaining portion of said Lot 128, not to exceed 6 feet beyond the most northerly corner of the above described portion thereof, nor to exceed 2 feet beyond the most westerly corner of said above described portion herein conveyed; also the privilege and right to plant and maintain grass, plants and/or trees on said slopes for the protection and beautification same.

It is understood that the intention of the Grantee herein is to

construct and maintain on the lands hereby conveyed in fee, a State

Highway and appurtenances thereto.

It is further understood that the remaining property of the Grantor herein will abut upon and have access to a Service Road which will be separated from the main thoroughfare, with openings between said Service Road and said main thoroughfare only at such points as may be established by the State Highway Engineer. Accepted by State of California Oct. 11, 1939 Copied by G. Cowan Nov. 2, 1939; compared by Stephens.

259 8 By Hugh Couran 11-30-19. PLATTED ON INDEX MAP NO. PLATTED ON CADASTRAL MAP NO. PLATTED ON ASSESSOR'S BOOK NO. BY CHECKED BY CROSS REFERENCED BY Rockhold 12-28-39 Recorded in Book 17016 Page 36 Official Records Oct. 27, 1939 Security-First National Bank of Los Angeles State of California Nature of Conveyance: Grant Deed
Date of Conveyance: September 22, 1939 C.S.B-1291 Consideration: \$10.00 Granted for: Lots 131 and 132 of Tract No. 7812, as per map recorded in Book 82, pages 1 to 7, inclusive, of Maps, in the office of the County Recorder of said County. Description: Subject to an easement for highway purposes over the North-westerly 11 feet of said lots, granted to State of California by deed recorded in Book 12409, page 300, of Official Records of said County. Accepted by State of California Oct. 23, 1939 Copied by G. Cowan Nov. 2, 1939; compared by Stephens. PLATTED ON INDEX MAP NO. 7 BY V.H. Brown 12-14-39 PLATTED ON CADASTRAL MAP NO. 182 BY PLATTED ON ASSESSOR'S BOOK NO. BY CHECKED BY CROSS REFERENCED BY Rockhold 12-27-39 Recorded in Book 16909 Page 400 Official Records Oct. 27, 1939 Grantor: Elnora M. Hesketh and William R. Hesketh Grantee: State of California
Nature of Conveyance: Grant Deed
Date of Conveyance: October 9, 1939 Consideration: \$10.00 Granted for: That portion of Lot "A" of Tract No. 915, as per map recorded in Book 16, page 132, of Maps, records of Los Angeles County, included within the following Description: described boundaries: Beginning at the most southerly corner of said lot; thence FIRST---Northeasterly along the southeasterly line of said lot to a line parallel with and distant Northeasterly 9 feet, measured at right angles, from the southwesterly line of said lot; thence SECOND--Northwesterly along said parallel line 64 feet; thence, THIRD---Northwesterly in a direct line to a point in the northwesterly line of said lot distant thereon Northeasterly 37 feet from the most westerly corner of said lot; thence,
FOURTH--Southwesterly along said northwesterly line 37 feet to
said most westerly corner of said lot; thence,
FIFTH---Southeasterly, along the southwesterly line of said lot to the point of beginning; together with all rights of ingress to or egress from the remaining portion of said Lot "A" over and across the hereinabove described SECOND and THIRD

Accepted by State of California Oct. 23, 1939 Copied by G. Cowan Nov. 2, 1939; compared by Stephens. 8 BY Hugh Quean 11-28-39.

PLATTED ON INDEX MAP NO.

PLATTED ON CADASTRAL MAP NO.

PLATTED ON ASSESSOR'S BOOK NO. 585 BY 3-12 40

CROSS REFERENCED BY Rockhold 1-15-40 E-32 CHECKED BY Kimball

Recorded in Book 17016 Page 35 Official Records Oct. 27, 1939

Grantor: Adda Strever

C.S.B-1514-5

Grantee: State of California
Nature of Conveyance: Grant Deed
Date of Conveyance: October 16, 1939

Consideration: \$10.00

Granted for:

Those portions of Lots 12 and 13 in Block 6 of G. W. Description: Morgans Sycamore Grove Tract, as per map recorded in Book 11 at pages 57 and 58 of Miscellaneous $R_{\mbox{ec}}$ of said Los Angeles County, described as a whole as

follows:

Beginning at a point on the southerly line of said Lot 13, 40 feet Easterly from the southwesterly corner thereof; thence Northerly parallel with the westerly line of said Lots 12 and 13, 70 feet; thence Easterly parallel with the side lines of said Lots, 40 feet; thence Southerly, parallel with the easterly line of said Lots, 70 feet to the southerly line of said Lot 13; thence Westerly along said southerly line, 40 feet to the point of beginning. Accepted by State of California Oct. 23, 1939
Copied by G. Cowan Nov. 2, 1939: compared by Stephens. Copied by G. Cowan Nov. 2, 1939; compared by Stephens.

PLATTED ON INDEX MAP NO.

8 BY Hugh Qurran 11-28-39.

PLATTED ON CADASTRAL MAP NO.

PLATTED ON ASSESSOR'S BOOK NO.

2 BY Hubbard 1-2-40

CHECKED BY

Kimball CROSS REFERENCED BY Rockhold 12-28-39

Recorded in Book 16963 Page 226 Official Records Oct. 27, 1939

Grantor: Iona A. Wilson

Grantee: State of California
Nature of Conveyance: Grant Deed

C.S.B-1514-4

Date of Conveyance: October 17, 1939 Consideration: \$10.00

C.F.2084

Granted for:

Description:

PARCEL 1: - The South 10 feet of Lots 18 and 19 of Sycamore Glen Tract, as per map recorded in Book 10, page 85 of Maps, in the office of the County Recorder of said County.

PARCEL 2: - The South 100 feet of the West 50 feet of Lot 20 of Sycamore Glen Tract as per map recorded in Book 10, page 85 of Maps, in the office of the County Recorder of said County; together with all rights of ingress to or egress from the remaining portion of said West 50 feet of Lot 20, over or across the Northerly line of that portion of said Lot 20 herein conveyed.

Accepted by State of California Oct. 24, 1939 Copied by G. Cowan Nov. 2, 1939; compared by Stephens.

PLATTED ON INDEX MAP NO.

8 BY Nugh Curran 11-28-39.

PLATTED ON CADASTRAL MAP NO.

PLATTED ON ASSESSOR'S BOOK NO.

43 BY Hubbard 4-5-40

CROSS REFERENCED BY Rockhold 12-28-39 J. Wilson CHECKED BY

Recorded in Book 16991 Page 125 Official Records Oct. 27, 1939

Pearl L. Thornton State of California Grantee:

Nature of Conveyance: Grant Deed Date of Conveyance: October 18, 1939

Consideration: **\$10.00**

State Highway Granted for:

That portion of Lot 4 in Block 135 of Tract No. 5609 per map recorded in Book 76, pages 68 to 71 inclusive, of Maps, records of Los Angeles County, described as Description:

follows:

Beginning at the most southerly corner of said Lot 4; thence Northeasterly along the southeasterly line of said lot to the most easterly corner of said lot; thence Northwesterly along the northeasterly line of said lot a distance of 0.01 feet; thence in a direct line to a point in the southwesterly line of said lot, distant northwesterly thereon, 5.49 feet from the said point of beginning; thence southwesterly along said southwesterly line 5.49 feet to the noise Southeasterly along said southwesterly line 5.49 feet to the point

of beginning.

The grantors herein do hereby waive any and all claim to compensation for any and all damages to adjoining lands of the grantors by reason of the location, establishment and construction of a State highway upon, over and across the lands hereby conveyed; and by reason of the lowering of the grade of Patricia Avenue to an elevation not to exceed 1 foot below the present center line grade fronting grantors' property; said grade change being necessary in order to provide a continuous and uninterrupted grade connection of said Avenue with said State highway.

Accepted by State of California Oct. 25, 1939 Copied by G. Cowan Nov. 2, 1939; compared by Stephens.

PLATTED ON INDEX MAP NO.

21 BY V.H. Brown 1-31-40

C.F. 2100

PLATTED ON CADASTRAL MAP NO.

PLATTED ON ASSESSOR'S BOOK NO. 544 BY Koncle 1-10-40

Kimball CROSS REFERENCED BY Rockhold 12-21-39 CHECKED BY

Recorded in Book 17014 Page 80 Official Records Oct. 27, 1939

W. S. Jackman and Freda L. Jackman

C.S.B-1291

Grantee: State of California
Nature of Conveyance: Quitclaim Deed Date of Conveyance: September 12, 1939 Consideration: \$1.00

Granted for:

Description: Lots 131 and 132 of Tract No. 7812, as per map recorded in Book 82, pages 1 to 7 inclusive, of Maps, in the office of the County Recorder of said County.

Accepted by State of California Oct. 17, 1939 Description:

Copied by G. Cowan Nov. 2, 1939; compared by Stephens.

PLATTED ON INDEX MAP NO.

7 BY V. H. 3rown 12-14-39

PLATTED ON CADASTRAL MAP NO. 1028250

BY

PLATTED ON ASSESSOR'S BOOK NO.

BY

CHECKED BY

CROSS REFERENCED BY Rockhold 12-27-39

Recorded in Book 16950 Page 320 Official Records Oct. 27, 1939

Grantor: Security-First National Bank of Los Angeles
Grantee: State of California
Nature of Conveyance: Grant Deed
Date of Conveyance: September 30, 1939

C.5.B-860

\$10.00 Consideration: Granted for:

Lot 104 of Tract No. 7813, as per map recorded in Book 99, pages 95 to 98 inclusive, of Maps, in the office of the County Recorder of said County. Description: E-32 SUBJECT to an easement granted to the State of California by deed recorded in Book 12409, page 300 of Official Records of said County.

Accepted by State of California Oct. 11, 1939 Copied by G. Cowan Nov. 2, 1939; compared by Stephens.

PLATTED ON INDEX MAP NO.

PLATTED ON CADASTRAL MAP NO.

PLATTED ON ASSESSOR'S BOOK NO.

Striball CROSS REFERENCED BY Rockhold 12-28-39 CHECKED BY

Recorded in Book 16931 Page 146 Official Records Oct. 27, 1939

Alva L. Kitselman Grantor:

COMPLETE AS TO SIGNATURES

Grantee: <u>County of Los Angeles</u>
Nature of Conveyance: Easement Easement

August 31, 1939 Date of Conveyance:

Consideration:

DRAINAGE PURPOSES Granted for:

Road District:

C.S.B. 1180-5

Search No. 343 C. S. Map No.

Description: That portion of the northwest quarter of Section 23, Township 3 South, Range 14 West, S.B.M., within the PARCEL 1: following described boundaries:

Beginning at the intersection of a line parallel with and 30 feet easterly, measured at right angles, from the westerly line of said section, with the southeasterly line of the 60 foot right of way for drainage purposes described in deed to the County of Los Angeles recorded in Book 3437, page 135, Official Records of said county; thence northeasterly along said southeasterly line to a line parallel with and 40 feet easterly, measured at right angles, from said westerly section line; thence southerly along said last from said westerly section line; thence southerly along said last mentioned parallel line 30.53 feet; thence westerly at right angles to said last mentioned parallel line 10 feet; thence northerly in a direct line 20 feet to the point of beginning.

PARCEL 2: - That portion of above mentioned northwest quarter

within the following described boundaries:

Beginning at the intersection of above mentioned southeasterly
line with a line parallel with and 30 feet southerly, measured at right angles, from the northerly line of said section; thence easterly along said last mentioned parallel line 20 feet; thence southerly at right angles to said last mentioned parallel line 10 feet; thence westerly parallel with said northerly section line 29.52 feet to said southeasterly line; thence northeasterly in a direct line to the point of beginning.

Description approved 10-6-39 by F. W. Haskell, Deputy

Form approved by W. B. McKesson, Deputy
Accepted by Bd. of Sup. 10-24-39; Min. Vol. 254, Page -Copied by G. Cowan Nov. 2, 1939; compared by Stephens.

PLATTED ON INDEX MAP NO. 25 %

.... B**Y**

PLATTED ON CADASTRAL MAP NO.

OK BY Kimball 2-7-40 PLATTED ON ASSESSOR'S BOOK NO. 739

CHECKED BY Kimball CROSS REFERENCED BY Rockhold 11-22-39 Recorded in Book 16971 Page 205 Official Records Oct. 27, 1939 Grantor: La Habra Heights Co., a corporation, and Union Oil

Company of California, a corporation

Grantee: <u>County of Los Angeles</u>
Nature of Conveyance: Road Dee Road Deed

Date of Conveyance: August 29, 1939

C.S. 8842-3

Consideration:

Granted for: SKYLINE DRIVE Road District: 105

Search No. 9 - 1 & 2

C. S. Map No.

Those portions of Lots 1, 2 and 63, Division 185, Region 46, as shown on map in Book 2, pages 17 and 18, of Official Maps, records of the County of Los Angeles, within the 80 foot strip of land and corner cutoffs at Hacienda Boulevard, designated as Skyline Drive on map in Book 46, page 39, of Record of Surveys, on file in the office of the Recorder of said County. Description:

To be known as SKYLINE DRIVE. Union Oil Company of California, owner of the mineral rights in the above described real property, expressly reserves unto itself, its successors and assigns, the right and privilege, without procuring a franchise therefor, to construct, operate, maintain, renew and remove, in, over, under, along and across the roadway herein above described, pipe lines, telephone, telegraph, electric light and power lines, and such other structures and equipment as may be required by said Union Oil Company of California in the conduct of its business, and also Union Oil Company of California reserves unto itself, its successors and assigns, all rights and privileges contained in that certain deed granted by H. T. Rudisill and Ida M. Rudisill to Union Oil Company of California, dated March 12, 1904, and recorded March 20, 1904, in Book 1994, page 236 of Deeds, records of Los Angeles County.

In consideration of the dedication of the above described roadway, said Los Angeles County, by the acceptance or recordation of the above deed, agrees to pay to the undersigned, its successors or assigns, all cost and expense of relocation, change of grade, repairs or treatment of any structure now existing upon the aforesaid parcel of land or constructed pursuant to the rights herein reserved which may be occasioned by the construction, reconstruction, use, maintenance, relocation or change of grade of said roadway.

Description approved 10-5-39 by F. W. Haskell, Deputy

Form approved by W. B. McKesson, Deputy
Accepted by Bd. of Sup. 10-24-39; Min. Vol. 254, Page Copied by G. Cowan Nov. 2, 1939; compared by Stephens.

PLATTED ON INDEX MAP NO.

38 BY Woodley 3-21-40

PLATTED ON CADASTRAL MAP NO.

BY

PLATTED ON ASSESSOR'S BOOK NO.798

BY Moore 2-29-40

CHECKED BY Kumboll

CROSS REFERENCED BY Rockhold 11-20-39

Recorded in Book 16985 Page 143 Official Records Oct. 27, 1939

S. A. Guiberson, Jr. County of Los Angeles

COMPLETE AS TO SIGNATURES

G.S.B-1527

Road Deed Nature of Conveyance:

Date of Conveyance: September 14, 1939

Consideration:

Granted for: SOLEDAD CANYON ROAD

Road District: 507 Search No. 14 - 1

C. S. Map No. Description:

That portion of the southeast quarter of Section 10, Township 4 North, Range 14 West, S.B.M., that portion of the southwest quarter of the southwest quarter of the southwest quarter of Section 11, said 11

township and range; and that portion of the north half of the northwest quarter of Section 14, said township and range, all within a strip of land 60 feet wide lying 30 feet on each side of the following described center line:

Beginning at the easterly terminus of the curve in the center line of Soledad Canyon Road, as described in deed recorded in Book 12502, page 295, Official Records of the County of Los Angeles, which has a radius of 300 feet and a length of 332.69 feet; thence North 58°46'10" East, tangent to said curve, 418.06 feet to the beginning of a curve concave to the south, having a radius of 400 feet to the south, ha feet; thence easterly along said last mentioned curve 321.84 feet; thence south 75°07'50" East 70.84 feet to the beginning of a curve concave to the north, having a radius of 800 feet; thence easterly along said last mentioned curve 505.02 feet; thence North 63°42'00" East 1115.16 feet to the beginning of a curve concave to the south, having a radius of 650 feet; thence easterly along said last mentioned curve 137.05 feet to a point in the easterly line of above mentioned Section 10 which is northerly thereon 285.07 feet from the southeasterly corner of said last mentioned section; thence continuing easterly along said last mentioned curve 341.98 feet: thence tinuing easterly along said last mentioned curve 341.98 feet; thence South 69°04'30" East 38.67 feet to the beginning of a curve concave to the southwest, having a radius of 300 feet; thence southeasterly along said last mentioned curve 331.89 feet; thence South 5041'20" East 171.12 feet to the beginning of a curve concave to the northeast, having a radius of 325 feet; thence southeasterly along said last mentioned curve 435.87 feet; thence South 82°31'50" East 458.93 feet to the beginning of a curve concave to the north, having a radius of 300 feet; thence easterly along said last mentioned curve 210.88 feet; thence North 57011'40" East 216.39 feet tioned curve 210.88 feet; thence North 57°11'40" East 216.39 feet to the beginning of a curve concave to the southeast, having a radius of 1000 feet; thence northeasterly along said last mentioned curve 172.06 feet; thence North 67°03'10" East 38.40 feet to the beginning of a curve concave to the northwest, having a radius of 500 feet; thence northeasterly along said last mentioned curve 268.64 feet to the southwesterly terminus of the course having a bearing and length of South 36°16'10" West 115.51 feet in the center line of Soledad Canyon Road, as described in deed recorded in Book 12747, page 235, Official Records of said county.

The above described curves are tangent to the straight lines

The above described curves are tangent to the straight lines

which they join.

To be known as SOLEDAD CANYON ROAD.

Description approved 10-5-39 by F. W. Haskell, Deputy

B. McKesson. Deputy Form approved by W. B. McKesson, Deputy Accepted by Bd. of Sup. 10-24-39; Min. vol. 254, Page - Copied by G. Cowan Nov. 2, 1939; compared by Stephens.

PLATTED ON INDEX MAP NO.

V.H. Brown 4-18-40 /6 BY

PLATTED ON CADASTRAL MAP NO.

BY

PLATTED ON ASSESSOR'S BOOK NO.

1/69 BY J. Wilson - 1- 3- 40

CHECKED BY Kimball 123

CROSS REFERENCED BY Rockhold 12-18-39

Recorded in Book 16987 Page 142 Official Records Oct. 27, 1939 Grantor: Albert Castle Johnson, Alfred B. Johnson, also known as Alfred Bandini Johnson, Chas. R. Johnson, also known as Charles R. Johnson, also known as Charles Robinson Johnson, Arthur B. Johnson, also known as Arthur Bandini Johnson; Franc R. Johnson, also known as Franc Roth Johnson; Lola M. Carrillo, also known as Dolores Johnson

Carrillo; and Emily J. Meyer Grantee: County of Los Angeles
Nature of Conveyance: Road Deed Date of Conveyance: June 15 1939

COMPLETE AS TO SIGNATURES

Consideration:

Granted for: SLAUSON AVENUE

Road District: 114 Search No. 19 - 12

C. S. Map No. B-388 and C.S. B-1736

That portion of Lot 25 of East Laguna as shown on map filed as Exhibit "A" in Case No. B-81961 of the Superior Court of the State of California, in and for the County of Los Angeles, within a strip of land 100 feet wide, lying 50 feet on each side of the following described courts line. Description:

lowing described center line:

Beginning at the most easterly corner of Lot 43, said East Laguna; thence South 62°08'50" East along the northeasterly line of above mentioned Lot 25 to a point which is northwesterly thereon 96.60 feet from the most southerly corner of Lot 27, said East Laguna; thence easterly along a curve concave to the north, tangent to said northeasterly line, and having a radius of 1600 feet a distance of 969.08 feet; thence North 83091-00" East 664.39 feet to the center line of Anaheim Telegraph Road as shown on said map.

To be known as SLAUSON AVENUE.

Description approved 10-5-39 by F. W. Haskell, Deputy Form approved by W. B. McKesson, Deputy
Accepted by Bd. of Sup. 10-24-39; Min. Vol. 254, Page Copied by G. Cowan Nov. 2, 1939; compared by Stephens.

PLATTED ON INDEX MAP NO.

36 By Hugh Ourran 3-15-40.

PLATTED ON CADASTRAL MAP NO. 1028344 BY Drown 2-20-40

PLATTED ON ASSESSOR'S BOOK NO. 835 BY Hubbard 2-2-40

CHECKED BY Smilel CROSS REFERENCED BY Rockhold 11-17-39

Recorded in Book 16886 Page 390 Official Records Oct. 27, 1939

Grantor: Rinaldo A. Phelps & Lillian Maude Phelps

County of Los Angeles Nature of Conveyance: Road Deed Date of Conveyance: August 25, 1939

Road District: 502
Search No 4

Search No. 4 - 9

C. S. Map No. Description:

That portion of Lot 11, Block E, of Crescenta Canada, as shown on map recorded in Book 5, pages 574 and 575, Miscellaneous Records of the County of Los Angeles, within a strip of land 20 feet wide lying northeasterly of and adjacent to the northeasterly line of Parcel 10, as shown on map in Book 14, page 34, of Record of Surveys, on file in the office of the Recorder of said County, said strip of land being bounded northwesterly and southeasterly by the northeasterly prolongations of the northwesterly and southeasterly lines of said parcel.

To be known as PIEDMONT AVENUE. Description approved 10-5-39 by F. W. Haskell, Deputy Form approved by W. B. McKesson, Deputy
Accepted by Bd. of Sup. 10-24-39; Min. Vol. 254, Page Copied by G. Cowan Nov. 2, 1939; compared by Stephens.

PLATTED ON INDEX MAP NO.

51 BY Hyde 11-30-39

PLATTED ON CADASTRAL MAP NO. __/89.8 21/3 BY Drown 12-1-39

PLATTED ON ASSESSOR'S BOOK NO. 453 BY Moore 3-18-40

CROSS REFERENCED BY Rockhold 1-12-40 CHECKED BY WISON

Recorded in Book 17008 Page 84 Official Records Oct. 27, 1939
Grantor: Clyde L. Miller, Eva M. Miller, John F. Miller, Bertha
L. Miller, Thomas L. Jones, Mary Ellen Jones, Standard Oll Company of Culifornia, a corporation, and East Bell Land Company; a corporation Grantee: County of Los Angeles Nature of Conveyance: Moad Deed (CONSERT STANDARD OIL COMPANY OF CALIFORNIA Date of Conveyance: August 9, 1939 ATTACHED) Consideration: Granted for: FLORENCE AVENUE C.S.B-158-2 Road District: COMPLETE AS TO SIGNATURES Search No. 16 - 4 C. S. Map No. That portion of the San Antonio Rancho, as shown on map recorded in Book 1, page 389, of Patents, records of the County of Los Angeles, which lies within the southerly 25 feet of Parcels 11 and 12, as shown on map in Book 42, page 34, of Record of Surveys, on file in the office of the Recorder of said county. Description: It is understood that the southerly lines of said Parcels 11 and 12 are in the northerly line of Florence Avenue (50 feet wide) as shown on said last mentioned map. To be known as FLORENCE AVENUE. Description approved 10-7-39 by F. S. Dodds, Deputy Form approved by W. B. McKesson, Deputy Accepted by Bd. of Sup. 10-24-39; Min. Vol. 254, Page - Copied by G. Cowan Nov. 2, 1939; compared by Stephens. PLATTED ON INDEX MAP NO. _ 36 Byann PLATTED ON CADASTRAL MAP NO. 998237 BY Drown 11-30-39 PLATTED ON ASSESSOR'S BOOK NO. 3/4 BY MOORE 2-5-40 KuibullCROSS REFERENCED BY Rockhold CHECKED BY Recorded in Book 16934 Page 345 Official Records Oct. 27, 1939 Clyde L. Miller, Eva M. Miller, John F. Miller, Bertha L. Miller, Thomas L. Jones, Mary Ellen Jones, and East Bell Land Company, a corporation; Standard Oil Company County of Los Angeles (CONSENT OF CALIFORNIA ATTICH) County of Los Angeles Nature of Conveyance: Road Deed Date of Conveyance: August 9, 1939 COMPLETE AS TO SIGNATURES Consideration: Granted for: EL SELINDA AVENUE Road District: 1 C. S. B-158-2 Road District: R.S. 42-34 Search No. 2 - 1 C. S. Map No. That portion of the San Antonio Rancho, as shown on map recorded in Book 1, page 389, of Patents, records of the County of Los Angeles, within the following Description: described boundaries:

Beginning at the northeasterly corner of Tract No. 10428, as shown on map recorded in Book 219, pages 26 and 27, of Maps, records of said county; thence easterly along the easterly prolongation of the northerly line of said tract to a line parallel with and 60 feet easterly, measured at right angles, from the westerly line of El Selinda Avenue as shown on said last mentioned map; thence southerly along said parallel line to the northerly line of Florence Avenue (50 feet wide) as shown on said last mentioned map; thence westerly along said last mentioned northerly line to the southeasterly corner of said tract; thence northerly in a direct line to the point of beginning.

To be known as EL SELINDA AVENUE.

To be known as EL SELINDA AVENUE.

Description approved 9-1-39 by F. S. Dodds, Deputy
Form approved by W. B. McKesson, Deputy

Accepted by Bd. of Sup. 10-24-39; Min. Vol. 254, Page Copied by G. Cowan Nov. 2, 1939; compared by Stephens.

PLATTED ON INDEX MAP NO.

PLATTED ON CADASTRAL MAP NO.

998237 BY Drown (1-30-39)

PLATTED ON ASSESSOR'S BOOK NO. 3/4 BY Moore 2-5-90 Kun ball CROSS REFERENCED BY Rockhold 11-15-39 CHECKED BY

Recorded in Book 16939 Page 343 Official Records Oct. 27, 1939

Grantor: Carl F. Siess

Grantor: Caller State of California
Nature of Conveyance: Highway Deed
Date of Conveyance: October 17, 1939

C.S.B-1515-3

\$1.00 Consideration:

Granted for:

Description:

Public Highway
A strip of land 25 feet wide, being the West 25
feet wide, being the West 25 feet of that portion of Lot 367 of Tract No. 1000, (as shown on map thereof recorded in Book 19 at pages 1 to 34 inclusive, of Maps, in the office of the County Recorder of said Los Angeles County) described in deed to Carl F. Siess, recorded in Book 16297 at page 132 of Official Records, in the office of said County Recorder.

It is understood that the State of California may, at its option, divide said public highway by the construction of a central dividing strip and the undersigned hereby consent to same.

Said right of way above described consists of 0.057 acre more or less.
Accepted by State of California Oct. 23, 1939

Copied by G. Cowan Nov. 2, 1939; compared by Stephens.

PLATTED ON INDEX MAP NO.

55 BY 1. H. Brown 11-29-39

PLATTED ON CADASTRAL MAP NO.

PLATTED ON ASSESSOR'S BOOK NO. 67/

BY MOORE 9-1-40

CHECKED BY

CROSS REFERENCED BY Rockhold 12-4-32

Recorded in Book 17000 Page 92 Official Records Oct. 27, 1939 Mose Shubin and Mary Shubin, also known as Mose Shuben Grantor:

and Mary Shuben
Grantee: County of Los Angeles
Nature of Conveyance: March 22, 1939

C.S.B-1319-4

Consideration:

Granted for: <u>CLARA STREET</u> Road District: 114

Search No. 5 - 8

C. S. Map No.

The southerly 5 feet of the westerly 1/2 of Lot 21, Block D, Tract No. 1662, as shown on map recorded in Book21, pages 10 and 11, of Maps, records of the Description: County of Los Angeles.

To be known as CLARA STREET.

Description approved 10-4-39 by F. W. Haskell, Deputy Form approved by W. B. McKesson, Deputy
Accepted by Bd. of Sup. 10-24-39; Min.Vol.254, Page Copied by G. Cowan Nov. 2, 1939; compared by Stephens.

PLATTED ON INDEX MAP NO.

7 BY Hyde 12-19-39

PLATTED ON CADASTRAL MAP NO.

BY

PLATTED ON ASSESSOR'S BOOK NO.

. BY

Kimball CROSS REFERENCED BY Rockhold 1-12-40 CHECKED BY

Recorded in Book 16975 Page 188 Official Records Oct. 27, 1939 Grantor: MrsAnna Wunderley; also known as Anna W. Wunderly; Mildred Wunderley O'Mara, also known as Mildred Wunderly; Agnes Wunderley Fredericks, also known as Agnes Wunderly; Edna Wunderley Kearns, also known as Edna Wunderly; Katherine Wunderley Mowrer, also known as Katherine Wunderly;
Vera Wunderley Booker; also known as Vera Wunderly; Bill
Wunderley, also known as Willie Wunderly
County of Los Angeles
Conveyance: Road Deed Nature of Conveyance: Road Deed Date of Conveyance: March 20, 1939 Consideration: C.S.B-1319-4 Granted for: CLARA STREET
Road District: 114 Search No. 5 - 14 C. S. Map No. The southerly 5 feet of Lot 24, Block D, Tract No. 1662, as shown on map recorded in Book 21, pages 10 and Description: 11, of Maps, records of the County of Los Angeles. To be known as CLARA STREET. Description approved 10-4-39 by F. W. Haskell, Deputy Form approved by OW. B. McKesson, Deputy
Accepted by Bd. of Sup. 10-24-39; Min. Vol. 254, Page -Copied by G. Cowan Nov. 2, 1939; compared by Stephens. PLATTED ON INDEX MAP NO. 7 BY Hyde 12-19-39 PLATTED ON CADASTRAL MAP NO. BY 333 BY Maria 4007 2~70 PLATTED ON ASSESSOR'S BOOK NO. Mulall CROSS REFERENCED BY Rockhold 1-12-40 CHECKED BY Recorded in Book 16976 Page 182 Official Records Oct. 27, 1939 Grantor: Paul Ambroze and Mary Ambroze; Elizabeth C. Wetzel and Paul C. Wetzel Grantee: <u>County of Los Angeles</u>
Nature of Conveyance: Road Dee COMPLETE AS TO SIGNATURES Road Deed Date of Conveyance: April 14, 1939 C.S.B - 1319 - 4 Consideration: Granted for: CLARA STREET
Road District: 114 Search No. 5 - 18 C. S. Map No. The southerly 5 feet of the westerly 80 feet of Lot 27, Block D, Tract No. 1662, as shown on map recorded in Book 21, pages 10 and 11, of Maps, records Description: of the County of Los Angeles. To be known as CLARA STREET. Description approved 10-4-39 by F.W. Haskell, Deputy Form approved by W. B. McKesson, Deputy Accepted by Bd. of Sup. 10-24-39; Min. Vol. 254, Page -Copied by G. Cowan Nov. 2, 1939; compared by Stephens. 7 BY Hyde 12-19-39 PLATTED ON INDEX MAP NO. PLATTED ON CADASTRAL MAP NO. RY PLATTED ON ASSESSOR'S BOOK NO. BY CROSS REFERENCED BY Rockhold 1-12-40

CHECKED BY

```
Recorded in Book 16971 Page 200 Official Records Oct. 27, 1939 Grantor: C. C. White and Lula M. White
Grantee: County of Los Angeles
Nature of Conveyance: Road Deed
                                                        COMPLETE AS TO SIGNATURES
Date of Conveyance: March 20, 1939
Consideration:
                                                                     C.S.B-1319-4
Granted for: <u>CLARA STREET</u> Road District: 114
Search No. 5 - 35
C. S. Map No.

Description: The northerly 5 feet of the easterly 35 feet of Lot 9,

Block E, Tract No. 1662, as shown on map recorded in

Book 21, pages 10 and 11, of Maps, records of the

County of Los Angeles.
Description approved 10-4-39 by F. W. Haskell, Deputy
Form approved by W. B. McKesson, Deputy Accepted by Bd. of Sup. 10-24-39; Min. Vol. 254. Page - Copied by G. Cowan Nov. 3, 1939; compared by Stephens.
PLATTED ON INDEX MAP NO.
                                                        7 BY Hyde 12-19-39
PLATTED ON CADASTRAL MAP NO.
                                                           BY
PLATTED ON ASSESSOR'S BOOK NO.
                                                     333 BY
                                                                Hendan 1 2-6-40.
                    Juneal CROSS REFERENCED BY Rockhold 1-12-40
Recorded in Book 16931 Page 144 Official Records Oct. 27, 1939
Grator: John P. Hagel, also known as John Hagel Grantee: County of Los Angeles
Nature of Conveyance: Road Deed
Date of Conveyance: April 29, 1939
                                                                             C.S.B-1319-4
Consideration:
Road District: 114
Search No. 5 - 60
C. S. Map No.
                     The northerly 5 feet of Lot 24, Block U, Tract No. 349, as shown on map recorded in Book 14, pages 194 and 195, of Maps, records of the County of Los
Description:
                     Angeles.
To be known as CLARA STREET.

Description approved 10-4-39 by F. W. Haskell, Deputy
Form approved by W. B. McKesson, Deputy
Accepted by Bd. of Sup. 10-24-39; Min. Vol. 254, Page -
Copied by G. Cowan Nov. 3, 1939; compared by Stephens.
PLATTED ON INDEX MAP NO.
                                                       7 BY Hyde 12-19-39
                                              998229 BY Drown- 1-26-40
PLATTED ON CADASTRAL MAP NO.
                                                     333BY Hukbard 2-6-40
PLATTED ON ASSESSOR'S BOOK NO.
                   Tuibas CROSS REFERENCED BY Rockhold 1-12-40
CHECKED BY
Recorded in Book 16981 Page 168 Official Records Oct. 27, 1939
Grantor:
               William Bock Richards, Ramona Richards Gibbs, John
               S. Richards
Grantee: County of Los Angeles
Nature of Conveyance: Road Deed
Date of Conveyance: September 1, 1939
Consideration:
Granted for: CALIFORNIA AVENUE Road District: 102
 Search No. 8 - 3
C. S. Map No.
Description: The
                     That portion of Lot 5, Section 35, Township 1 North, Range 11 West, in the Subdivision of the Rancho
                      Azusa de Duarte, as shown on map recorded in Book 6
```

pages 80 et seq., Miscellaneous Records of the County of Los Angeles, within the following described boundaries:

Beginning at the intersection of the southerly line of said Lot 5 with the westerly line of California Avenue as described in deed recorded in Book 7081, page 263, of Deeds, records of said county; thence northerly along said westerly line to the most northerly corner of said California Avenue, being also an angle point in the westerly line of California Avenue as shown on map recorded in Book 1438, page 48, of Deeds, records of said county; thence southerly along the southerly prolongation of the course of "South 0°07' East" in said last mentioned westerly line, 41.78 feet to the beginning of a curve concave to the west; tangent to said prolongation, and having a radius of 980 feet; thence southerly along said curve to above mentioned southerly line; thence easterly in a direct line to the point of beginning direct line to the point of beginning.
To be known as CALIFORNIA AVENUE.

Description approved 10-5-39 by F. W. Haskell, Deputy Form approved by W. B. McKesson, Deputy
Accepted by Bd. of Sup. 10-24-39; Min. Vol. 254, Page Copied by G. Cowan Nov. 3, 1939; compared by Stephens.

PLATTED ON INDEX MAP NO.

46 BY Woodley 11-29-39

PLATTED ON CADASTRAL MAP NO.

BY

PLATTED ON ASSESSOR'S BOOK NO.

BY

Kuntall CHECKED BY

CROSS REFERENCED BY Rockhold 11-22-39

Recorded in Book 17035 Page 1 Official Records Oct. 27, 1939 Grantor: Elvira M. Burks and Lloyd W. Burks Grantee: County of Los Angeles
Nature of Conveyance: Road Deed

Date of Conveyance: August 21, 1939

Road District: 407
Search No. 7

C. S. Map No. B-1479-/
Description: The easterly 20 feet of the westerly 510 feet of the southerly 200 feet of Lot 4, Tract No. 1400, as shown on map recorded in Book 18, page 96, of Maps,

records of the County of Los Angeles.

To be known as AMEBCO ROAD. The undersigned grantors hereby reserve all rights to any and all oil and mineral products lying within or under the easement described herein and it is understood that the County of Los Angeles, is granted by these presences, the surface rights only, for road and highay purposes.

Description approved 10-4-39 by F. W. Haskell, Deputy

Form approved by W. B. McKesson, Deputy Accepted by Bd. of Sup. 10-24-39; Min. Vol. 254, Page - Copied by G. Cowan Nov. 2, 1939; compared by Stephens.

PLATTED ON INDEX MAP NO.

1. H. Brown 3-17-40 *30* BY

PLATTED ON CADASTRAL MAP NO.

PLATTED ON ASSESSOR'S BOOK NO. /32

BY MOORE 2-6-40

CHECKED BY Kin bell

CROSS REFERENCED BY Rockhold 12-18-39 Recorded in Book 17010 Page 59 Official Records Oct. 27, 1939 Grantor: Andrew M. Encinas and Louise Encinas Grantee: County of Los Angeles

Nature of Conveyance: Road Deed Date of Conveyance: August 21, 1939

Consideration:

Road District: 407

Search No. 1 - 5

C. S. Map No. B-1479-/ Description: The easterly 20 feet of the westerly 510 feet of the southerly 103.48 feet of the northerly 335 feet of the southerly 535 feet of Lot 4, Tract No. 1400, as shown on map recorded in Book 18, page 96, of Maps, records of the County of Los Angeles.

To be known as AMEBCO ROAD. The undersigned grantors hereby reserve all rights to any and all oil and mineral products lying within or under the easement described herein and it is understood that the County of Los Angeles is granted, by these presence, the surface rights only for road and highway purposes. Description approved 10-4-39 by F. W. Haskell, Bputy

Form approved by W. B. McKesson, Deputy
Accepted by Bd. of Sup. 10-24-39; Min. Vol. 254, Page Copied by G. Cowan Nov. 3, 1939; compared by Stephens.

PLATTED ON INDEX MAP NO.

V.H. Brown 3-27-40 30 BY

PLATTED ON CADASTRAL MAP NO.

BY

PLATTED ON ASSESSOR'S BOOK NO. 132

BY Moore 2-6-40

CHECKED BY Jumbal()

Rockhold 12-18-39 CROSS REFERENCED BY

Recorded in Book 16980 Page 175 Official Records Oct. 27, 1939

Grantor: Matilde M. Stacy Grantee: County of Los Angeles Nature of Conveyance: Road Deed

Date of Conveyance: September 18, 1939

Considera ion:

Granted for: <u>AMEBCO ROAD</u>
Road District: <u>407</u>

Search No. 1 - 4

C. S. Map No. B-1479-/
Description: The easterly 20 feet of the westerly 510 feet of the southerly 108.41 feet of the northerly 231.52 feet of the southerly 535 feet of Lot 4, Tract No. 1400, as shown on map recorded in Book 18, page 96, of Maps, records of the County of Los Angeles.

To be known as AMEBCO ROAD.

The undersigned grantors hereby reserve all rights to any and all oil and mineral products lying within or under the easement described herein and it is understood that the County of Los Angeles, is granted by these presences, the surface rights only for road and highway purposes. Description approved 10-4-39 by F. W. Haskell, Deputy Form approved by W. B. McKesson, Deputy Accepted by Board of Supervisors 10-24-39; Min. Vol. 254, Page - Copied by G. Cowan Nov. 3, 1939; compared by Stephens.

PLATTED ON INDEX MAP NO.

30 BY K.H. Brown 3-27-40

PLATTED ON CADASTRAL MAP NO.

BY

PLATTED ON ASSESSOR'S BOOK NO. /32 BY Maore 2-6-40

CHECKED BY Kunbalf CROSS REFERENCED BY Rockhold 12-18-39 Recorded in Book 16999 Page 109 Official Records Oct. 27, 1939 Grantor: John Kobzeff and Stella Kobzeff, by John J. Knott, Grantee: County of Los Angeles (Chas. E. Hall and Frances Shubin, Nature of Conveyance: Road Deed Witnesses)

Date of Conveyance: March 22, 1939

Consideration:

C.S.B-1319-4

Granted for: CLARA STREET
Road District: 114 Search No. 5 - 13

C. S. Map No.

tion: The southerly 5 feet of the easterly 60 feet of
Lot 23, Block D, Tract No. 1662, as shown on map
recorded in Book 21, pages 10 and 11, of Maps, records
of the County of Los Angeles.
To be known as CLARA STREET. Description:

Description approved 10-4-39 by F. W. Haskell, Deputy Form approved by W. B. McKesson, Deputy Accepted by Bd. of Sup. 10-24-39; Min. Vol. 254, Page - Copied by G. Cowan Nov. 3, 1939; compared by Stephens.

PLATTED ON INDEX MAP NO. ___

7 BY Hyde 12-19-39

PLATTED ON CADASTRAL MAP NO.

PLATTED ON ASSESSOR'S BOOK NO.

333 BY

Fruball CHECKED BY

CROSS REFERENCED BY Rockhold 1-12-40

Recorded in Book 16924 Page 397 Official Records Oct. 27, 1939 La Habra Heights Co., a corporation, and Union Oil Grantor: Company of California, a corporation

County of Los Angeles Nature of Conveyance: Road Deed

Date of Conveyance: August 29, 1939

Consideration:

ARDSHEAL DRIVE Granted for:

Road District: 105 Search No. 1 - 1,2

C. S. Map No.

Those portions of Lots 2 and 63, Division 185, Description: Region 46, as shown on map in Book 2, pages 17 amd 18, of Official Maps, records of the County of Los Angeles, within a strip of land 50 feet wide, lying 25 feet on each side of the following described center line:

Beginning at the most northerly corner of Parcel 1 as shown on map in Book 46, pages 39 and 40, of Record of Surveys on file in the office of the Recorder of said county; thence in general southerly and easterly directions along the boundary of said parcel to the most southerly corner thereof; thence in a general southeasterly direction along the southwesterly boundaries of Parcels 2 to 6, as shown on said last mentioned map, and southerly along the westerly boundary of said last mentioned parcel, to the easterly terminus of the center line of Ardsheal Drive (40 feet wide) as shown on said last mentioned map; thence westerly along said center line 300 feet.

Also that portion of said Lot 63 within the following described

boundaries:

Beginning at the intersection of the southeasterly line of above described 50 foot strip of land with the southwesterly line of the 80 foot strip of land shown as Skyline Drive on last above mentioned map; thence southwesterly along said southeasterly line 13.29 feet to the westerly terminus of the curve having a radius of 13.29 feet and a length of 20.88 feet as shown on said last mentioned map; thence easterly along said curve to said southwesterly line of the 80 foot strip of land; thence northwesterly along said last mentioned line to the point of beginning.

Excepting from above described 50 foot strip of land that portion thereof within said 80 foot strip of land.

To be known as ARDSHEAL DRIVE.

Union Oil Company of California, owner of the mineral rights in the above described real property, expressly reserves unto itself, its successors and assigns, the right and privilege, without procuring a franchise therefor, to construct, operate, without procuring a franchise therefor, to construct, operate, maintain, renew and remove, in, over, under, along and across the roadway herein above described, pipe lines, telephone, telegraph, electric light and power lines, and such other structures and equipment as may be required by said Union Oil Company of California in the conduct of its business, and also Union Oil Company of California reserves unto itself, its successors and assigns, all rights and privileges contained in that certain deed granted by H. T. Rudisill and Ida M. Rudisill to Union Oil Company of California, dated March 12, 1904, and recorded March 20, 1904, in Book 1994, page 236 of Deeds, records of Los Angeles County.

In consideration of the dedication of the above described roadway, said Los Angeles County, by the acceptance or recordation of the above deed, agrees to pay to the undersigned, its successors or assigns, all cost and expense of relocation, change of grade, repairs or treatment of any structure now existing upon the aforesaid parcel of land or constructed pursuant to the rights herein reserved which may be occasioned by the construction, reconstruction, use, maintenance, relocation or change of grade

reconstruction, use, maintenance, relocation or change of grade

of said roadway.

Description approved 10-4-39 by F. W. Haskell, Deputy Form approved by W. B. McKesson, Deputy
Accepted by Bd. of Sup. 10-24-39; Min. Vol. 254, Page Copied by G. Cowan Nov. 3, 1939; compared by Stephens.

PLATTED ON INDEX MAP NO.

38 BY Woodley 3-21-40

PLATTED ON CADASTRAL MAP NO.

PLATTED ON ASSESSOR'S BOOK NO. 798

BY Moore 2-29-40

CHECKED BY Jumbel

CROSS REFERENCED BY Rockhold 11-20-39

Recorded in Book 16956 Page 272 Official Records Oct. 27, 1939 Grantor: Mark Noble and Gladys Noble

County of Los Angeles Nature of Conveyance: Road Deeu Post of Conveyance: August 22, 1939 Grantee:

C.S.B-1526

Consideration

Granted for: SAND CANYON ROAD

Road District: 507 Re Par. Reconveyance see E:22-64.0.R./7/05-/6

Search No. 5 - 1 & 2 " " E:22-67, o.R./7385-320 E:22-67, O.R. 17385-320

C. S. Map-No. Description:

That portion of the northwest quarter of the southeast quarter, and of the southwest quarter of the northeast quarter of Section 23, Township 4 North, Range 15 West, S.B.M., within a strip of land 40 feet wide, lying 20 feet on each side of the following described center line:

Beginning at a point in the center line of Sand Canyon Road as described in deed recorded in Book 3096, page 163, Official Records of the County of Los Angeles, which point is South 18°29'45" East along said center line 137.24 feet from the northerly terminus of the course therein having a bearing and length of North 18°29' 45" West 1043.03 feet; thence from said point of beginning, northwesterly along a curve concave to the southwest, tangent to said center line, and having a radius of 500 feet, a distance of 201.71 feet; thence North 41°36'35" West 144.43 feet to the beginning of a curve concave to the northeast, tangent to said last mentioned curve concave to the northeast, tangent to said last mentioned course, and having a radius of 400 feet; thence northwesterly along said last mentioned curve 170.44 feet; thence North 1701145 West 233.06 feet to the beginning of a curve concave to the southwest,

tangent to said last mentioned course, and having a radius of 1280 feet; thence northwesterly along said last mentioned curve 356.36 feet to its point of tangency in said center line of Sand Canyon Road.

Excepting therefrom that portion thereof lying westerly of Sand

Canyon Road of record.

To be known as SAND CANYON ROAD. Description approved 10-5-39 by F. W. Haskell, Deputy Form approved by W. B. McKesson, Deputy Accepted by Bd. of Sup. 10-24-39; Min. Vol. 254, Page - Copied by G. Cowan Nov. 3, 1939; compared by Stephens.

PLATTED ON INDEX MAP NO.

62 BY Augh Co

PLATTED ON CADASTRAL MAP NO.

PLATTED ON ASSESSOR'S BOOK NO. 169

BY J. Wilson 1-3-40

CHECKED BY Kimball

CROSS REFERENCED BY Rockhold 12-6-39

Recorded in Book 16955 Page 269 Official Records Oct. 27, 1939 Southern California Gas Company, a corporation

County of Los Angeles Grantee:

R.S.40-11 Nature of Conveyance: Quitclaim Deed Date of Conveyance: August 28, 1939

Consideration:
Granted for: PURDY AVE., et al

Road District: Search No. 1 - 58 C. S. Map No.

Description:

Those portions of those certain 10 foot strips of land conveyed to Southern California Gas Company by deed recorded in Book 13655, page 143, Official Records of the County of Los Angeles, which lie within Purdy Avenue, El Selinda Avenue, Adamson Avenue, and Lubec Street, as described in deeds to the County of Los Angeles recorded in Book 14185,

page 307, and Book 14247, page 93, both Official Records of said county.

Southern California Gas Company hereby expressly reserves unto itself, its successors and assigns, all rights and privileges in the land crossed by the above described proposed roadways, granted in the contain might of way from Cabban Lond Company details in that certain right of way from 8 mburban Land Company, dated August 1, 1935, and recorded in Book 13655, Page 143, of Official

Records, Los Angeles County. The rights and privileges herein reserved shall be exercised in accordance with and subject to such Los Angeles County Ordinances as are in force and effect and applicable, and in such a manner as not to obstruct or interfere with the free use of said roadways for highway purposes. Said Southern California Gas Company shall repair all damage to said highway which may be caused by the laying, construction, use, operation, repair, maintenance, renewal or removal of said structures, or any thereof.

This road deed is executed upon condition that the County of Los Angeles, its successors and assigns, shall reimburse the Southern California Gas Company, its successors and assigns, for any and all damages caused to it by reason of the exercise of any of the rights acquired by said County of Los Angeles hereunder.

Description approved 10-5-39 by F. W. Haskell, Deputy

Form approved by W. B. McKesson, Deputy
Accepted by Bd. of Sup. 10-24-39; Min. Vol. 254, Page Copied by G. Cowan Nov. 3, 1939; compared by Stephens.

PLATTED ON INDEX MAP NO.

36 BY Hugh Couran 3-15-40

998237 PLATTED ON CADASTRAL MAP NO. 1028237 BY Drown 11-30-39

PLATTED ON ASSESSOR'S BOOK NO. 3/4 OKBY MOORE 2-6-40

CHECKED BY Jumball

CROSS REFERENCED BY Roch4old

Recorded in Book 16977 Page 202 Official Records Oct. 28, 1939 Josephine S. Fouillet, who acquired title as Josephine Barela

Grantee: State of California

Nature of Conveyance: Grant Deed Date of Conveyance: October 11, 1939

C.S.B-1525-3

Consideration: \$10.00

Granted for:

STATE HIGHWAY
That portion of Lot 3 in Block 18 of De Soto Heights
That portion of Lot 3 in Book 31 pages 71 and 72 of Description: as per map recorded in Book 31, pages 71 and 72 of Miscellaneous Records of said County, included within

the following described boundary lines:

Beginning at the northwest corner of said Lot; thence Easterly along the northerly line of said Lot to the northeast corner of said Lot; thence Southerly along the easterly line of said Lot a distance of 18.73 feet; thence Westerly along a curve concave southerly having a radius of 2290 feet, to a point in the westerly line of said Lot distant southerly thereon 24.79 feet from said northwest corner; thence Northerly along said westerly line to the point of beginning.

It is understood that the intention of the grantee herein is to construct and maintain on lands hereby conveyed in fee, a State

Highway and appurtenances thereto.

It is further understood that the remaining property of the grantor will abut upon and have access to a service road which will be separated from the main thoroughfare, with openings between said service road and said main thoroughfare only at such points as may be established by the State Highway Engineer. Accepted by State of California Oct. 25, 1939 Copied by G. Cowan Nov. 3, 1939; compared by Stephens.

PLATTED ON INDEX MAP NO.

7 BY Hyde - 1-17-40

PLATTED ON CADASTRAL MAP NO.

PLATTED ON ASSESSOR'S BOOK NO.

8

BY La Rosacles 2-23-40

CHECKED BY Kimball

CROSS REFERENCED BY Rockhold 12-27-39

Recorded in Book 16920 Page 373 Official Records Oct. 29, 1939

Grantor: Lonnie H. Coffman Grantee: State of California Nature of Conveyance: Highway Deed Date of Conveyance: October 20, 1939

C.S.B-1515-3

Consideration: \$1.00

Granted for: Public Highway

Description: A strip of land 25 feet wide, being the West 25 feet

of the South 1/2 of the South 1/2 of Lot 367, of Tract No. 1000, as shown on map thereof recorded in

Book 19 at pages 1 to 34 inclusive, of Maps, in the office of the County Recorder of said Los Angeles County It is understood that the State of California may, at its option, divide said public highway by the construction of a central dividing str p and the undersigned hereby consents to same.

Said right of way above described consists of 0.186 acre

more or less.

Accepted by State of California Oct. 25, 1939 Copied by G. Coman Nov. 3, 1939; compared by Stephens.

PLATTED ON INDEX MAP NO.

55 BY V.H. Brown 11-29-39

PLATTED ON CADASTRAL MAP NO.

BY

PLATTED ON ASSESSOR'S BOOK NO. 671

BY Moore 2-1-40

CHECKED BY Jumball

CROSS REFERENCED BY Rockhold 12-4-39

Recorded in Book 17014 Page 86 Official Records Oct. 28, 1939 Grantor: Thomas Foley and John Foley

Grantee: State of California
Nature of Conveyance: Highway Deed
Date of Conveyance: October 20, 1939 C.S.B-1515-3

Consideration: \$1.00

Public Highway Granted for:

A strip of land 25 feet wide, being the East 25 feet of the North 150 feet of the South 307.09 feet of Description: Lot 5 of Tract No. 1201, as shown on map thereof recorded in Book 17 at page 181 of Maps, in the office of the County Recorder of said Los Angeles County.

It is understood that the State of California may, at its option, divide said public highway by the construction of a central dividing strip and the undersigned hereby consents to same.

Said right of way above described consists of 0.086 acre more

or less.

Accepted by State of California Oct. 25, 1939 Copied by G. Cowan Nov. 3, 1939; compared by Stephens.

PLATTED ON INDEX MAP NO.

55 BY V.H. Brown 11-29-39

PLATTED ON CADASTRAL MAP NO.

PLATTED ON ASSESSOR'S BOOK NO. 566

C. S. B-1515-2

CROSS REFERENCED BY Rockhold 12-4-39 CHECKED BY J. Wilson

Recorded in Book 16932 Page 308 Official Records Oct. 28, 1939

J. L. Vest and Edith M. Vest Grantor:

Grantee: State of California
Nature of Conveyance: Highway Deed

Date of Conveyance: October 18, 1939

Consideration: \$1.00

Granted for:

Public Highway

A strip of land 10 feet wide, being the Easterly 10 feet of the North 100 feet of the South 230 feet of Description: Lot 473 of Tract No. 1000, as shown on map thereof recorded in Book 19 at pages 1 to 34 inclusive of Maps, in the office of the County Recorder of said Los Angeles County.

It is understood that the State of California, may at its option, divide said public highway by the construction of a central dividing strip and the undersigned hereby consent to same. Copied by G. Cowan Nov. 3, 1939; compared by Stephens. Accepted by State of California Oct. 25, 1939;

PLATTED ON INDEX MAP NO.

55 BY V.H. Brown 11-29-39

PLATTED ON CADASTRAL MAP NO.

PLATTED ON ASSESSOR'S BOOK NO. 905

BY

Vimbal CROSS REFERENCED BY Rockhold 12-5-39 CHECKED BY

Recorded in Book 16957 Page 267 Official Records Oct. 28, 1939

Grantor: Leopold B. Verweire
Grantee: State of California
Nature of Conveyance: Highway Deed
Date of Conveyance: October 17, 1939

C.S.B-1515-2

Consideration: \$1.00

Granted for:

Public Highway

A strip of land 10 feet wide, being the Easterly 10 feet of the North 100 feet of Lot 473 of Tract No. Description: 1000, as shown on map thereof recorded in Book 19 at pages 1 to 34 inclusive of Maps, in the office of the County Recorder of said Los Angeles County.

It is understood that the State of California, may at its option, divide said public highway by the construction of a central dividing strip and the undersigned hereby consent to same. Copied by G. Cowan Nov. 3, 1939; compared by Stephens. Accepted by State of California Oct. 25, 1939

PLATTED ON INDEX MAP NO.

55 BY V.H. Brown 11-29-39

PLATTED ON CADASTRAL MAP NO.

BY

PLATTED ON ASSESSOR'S BOOK NO.

BY

CHECKED BY

CROSS REFERENCED BY Rockhold 12-5-39

Recorded in Book 17032 Page 15 Official Records Oct. 28, 1939 Grantor: Gabriel Adorno and Rose Adorno

Grantee: State of California
Nature of Conveyance: Grant Deed

C.S.B-129/ Not for St.

Date of Conveyance: October 3, 1939 Consideration: \$10.00

Granted for:

Description:

A strip of land 10 feet wide, being the Southerly 10 feet of Lot 35 in Block 4 of Tract M. 6332 as per map recorded in Book 67, pages 89 to 97 inclusive, of Maps, in the office of the County Recorder of

said County.

For the considerations named above, the undersigned hereby grant to the State of California, or its assigns, the privilege and right to extend excavation slopes on the remaining land of the undersigned, not to exceed 1 foot beyond the Northerly line of the parcel of land herein conveyed, also the privilege and right to plant and maintain grass, plants and/or trees on said slopes for the protection and beautification of same.

It is understood that the State of California may, at its option, grant and convey the hereinabove described property, together with such slope rights, as acquired herein, to the Pacific Electric

Railway Company, a corporation.

Accepted by State of California Oct. 25, 1939 Copied by G. Cowan Nov. 3, 1939; compared by Stephens

PLATTED ON INDEX MAP NO.

7 BY V.H. Brown 12-14-39

PLATTED ON CADASTRAL MAP NO. ___ //22 229 BY

PLATTED ON ASSESSOR'S BOOK NO. 433

BY La Renche 1-5-AO

CHECKED BY Kingball CROSS REFERENCED BY Rockhold 12-20-39

Recorded in Book 16983 Page 202 Official Records Oct. 31, 1939

Grantor: W. G. Mayer and Marguerite E. Mayer

Grantee: State of California
Nature of Conveyance: Grant Deed
Date of Conveyance: October 26, 1939

C.F. 2100

Consideration: \$10.00

Granted for:

Description: Lot 11 in Block 3 of Tract No. 5609, per map recorded in Book 60, pages 34 to 36 inclusive, of Maps, records of Los Angeles County.

Accepted by State of California Oct. 31, 1939

Copied by G. Cowan Nov. 6, 1939; compared by Stephens.

PLATTED ON INDEX MAP NO. __

21 BY V.H. Brown 1-31-40

PLATTED ON CADASTRAL MAP NO.

PLATTED ON ASSESSOR'S BOOK NO.

CROSS REFERENCED BY Rockhold 12-21-39 E-32

CHECKED BY

Recorded in Book 16943 Page 364 Official Records Oct. 31, 1939

Littlerock Creek Irrigation District

elville K. Duryee Grantee:

Nature of Conveyance: Grant Deed Date of Conveyance: Oct. 3, 1939

\$250.00 Consideration:

Granted for:

5 Acres, being the South half of the Northeast Description:

Quarter of the Southeast Quarter of the Southeast Quarter of Section 6, Township 5 North, Range 10

West, S.B.B.&M. Copied by G. Cowan Nov. 6, 1939; compared by Stephens.

PLATTED ON INDEX MAP NO. 66 %

BY H.B.R.

PLATTED ON CADASTRAL MAP NO.

BY

PLATTED ON ASSESSOR'S BOOK NO.

126BY

Krimball CHECKED BY CROSS REFERENCED BY Rockhold 12-26-39

Recorded in Book 16966 Page 225 Official Records Oct. 31, 1939

I. X. L. Stores Company , a corporation State of California Grantor:

Grantee:

Nature of Conveyance: Grant Deed Date of Conveyance: October 20, 1939

\$10.00 Consideration:

Granted for:

Lot 160 of Somerset Acres as per map recorded in Book 13, page 81, of Maps, records of Los Angeles Description:

County.

Accepted by State of California Oct. 31, 1939

Copied by G. Cowman Nov. 6, 1939; compared by Stephens.

PLATTED ON INDEX MAP NO.

33 BY Woodley

PLATTED ON CADASTRAL MAP NO.

PLATTED ON ASSESSOR'S BOOK NO. 483

BY Moore 3-12-40

CHECKED BY Limball

CROSS REFERENCED BY Rockhold 1-15-40

Recorded in Book 16975 Page 232 Official Records Nov. 2, 1939

County of Los Angeles

Grantee: Southern California Edison Company, Ltd., a corporation Nature of Conveyance: Grant of Easement Date of Conveyance: October 24, 1939

Date of Conveyance:

Consideration:

Granted for:

Description:

r: <u>Electric Energy Purposes</u> n: Said real property is described as follows: Lot 83 of lands of the San Gabriel Improvement Company, as per map recorded in Book 54 of Miscellaneous Records, page 71, records of said Los Angeles County.

All poles shall be erected and maintained within one foot of the following described line:

Beginning at a point in the north line of said Lot 83, distant easterly thereon 15 feet from the northwest corner of said lot; thence from said point of beginning southerly, parallel with the west line of said Lot 83 to a point in the south line thereof. Copied by G. Cowan Nov. 9, 1939; compared by Stephens.

PLATTED ON INDEX MAP NO. 44°K

BY H.B.R.

PLATTED ON CADASTRAL MAP NO. 1358257 BY

SŞESSOR'S BOOK NO. 827 ok BY MOORE 2-15-40

Sunball CHECKED BY CROSS REFERENCED BY Rockhold 1-15-40

E-32

279 Entered on Certificate KE-90841 Sept. 13, 1939 Document No. 14933-H Grantor: Robert A. Millar and Belle Millar Grantee: County of Los Angeles
Nature of Conveyance: Road Deed COM COMPLETE AS TO SIGNATURES Date of Conveyance: July 7, 1939 Consideration: Granted for: LIBERTY AVENUE Road District: 502 Granted for: Search No. 1 - 6 C. S. Map No. A strip of land 25 feet wide, being the westerly 25 feet of that portion of Lot 11, Block F, Crescenta Canada, as shown on map recorded in Book 5, pages 574 and 575, Miscellaneous Records of the County of Los Angeles, shown as Pancel 39 on man in Book 13 Description: Los Angeles, shown as Parcel 39 on map in Book 13, page 18 of Record of Surveys, on file in the office of the Recorder of said county. To be known as LIBERTY AVENUE.

Description approved 8-24-39 by F. S. Dodds, Deputy Form approved by W. B. McKesson, Deputy
Accepted by Bd. of Sup. 9-5-39; Min. Vol. 253, Page Copied by G. Cowan Nov. 9, 1939; compared by Stephens. 51 BY Hyde 4-11-40 PLATTED ON INDEX MAP NO. BY Reynolds 3-20-40 PLATTED ON CADASTRAL MAP NO. 189 B 213 PLATTED ON ASSESSOR'S BOOK NO. 750 CHECKED BY Minball CROSS REFERENCED BY Rockhold 1-12-40 Entered on Certificates JL-85164 and HI-68618 Sept. 19, 1939 Document No. 15444-H Harriett E. Musgrove and Joseph Musgrove; Earl Martin Grantor: and J. M. Goold, dba Martin and Goold Water Company, a co-partnership Grantee: County of Los Angeles
Nature of Conveyance: Road Deed COMPLETE AS TO SIGNATURES Date of Conveyance: February 1, 1939 Consideration: Granted for: MAGNOLIA STREET Road District: 106 Search No. 2 - 6 C. S. Map No. Those portions of those certain parcels of land in Lots 4 and 5, Tract No. 3262, as shown on map recorded in Book 35, page 90, of Maps, records of the County of Los Angeles, described in Certificates of Title No. HI-68618 and JL-85164 on file in the office Description:

of the Registrar of Titles of said county, within a strip of land 60 feet wide, lying 30 feet on each side of a line bearing North 89°54' West through a point in the easterly line of said Lot 4 distant South thereon 603.73 feet from the northeasterly cor-

ner of said last mentioned lot.

Tobe known as MAGNOLIA STREET.

Description approved 6-13-39 by F. W. Haskell, Deputy
Form approved by W. B. McKesson, Deputy

Accepted by Bd. of Sup. 8-22-39; Min.Vol.253, Page -G. Cowan Nov. 9, 1939; compared by Stephens. Dopied by

PLATTED ON INDEX MAP NO.

46 BY Hyde 4-3-40

PLATTED ON CADASTRAL MAP NO.

BY Rouch 2-15-40 PLATTED ON ASSESSOR'S BOOK NO. 344 Limball CROSS REFERENCED BY Rockhold 12-15-39 CHECKED BY

Recorded in Book 17006 Page 136 Official Records Nov. 3, 1939

Grantor: Security-First National Bank of Los Angeles Grantee: State of California
Nature of Conveyance: Grant Deed
Date of Conveyance: September 13, 1939

\$10.0C Consideration:

C.S.B-1291 - Not for Rd.

Granted for: Description:

A-strip of land 10 feet wide, being the Southerly 10 feet of Lot 31 in Block 4 of Tract No. 6332, as per map recorded in Book 67, pages 89 to 97 inclusive, of Maps, in the office of the County Recorder of said County.

It is understood that the State of California may, at its

option, grant and convey the hereinabove described property to the Pacific Electric Railway Company, a corporation.

Subject to the lien of all unpaid taxes, and to all assessments, bonds and liens for street improvements of all kinds and other public improvements, and to all existing restrictions, reservations, conditions, easements, rights of way and encumbrances of record. Accepted by State of California Oct. 31, 1939 Copied by G. Cowan Nov. 10, 1939; compared by Stephens

PLATTED ON INDEX MAP NO.

7 BY V.H. Brown 12-14-39

PLATTED ON CADASTRAL MAP NO. 182 B 322

BY La Rouch 1-5-40 PLATTED ON ASSESSOR'S BOOK NO. 433

Mundall CROSS REFERENCED BY Rockhold CHECKED BY 12 -20-39

Recorded in Book 16957 Page 313 Official Records Nov. 3, 1939

Security-First National Bank of Los Angeles

State of California:

Nature of Conveyance: Grant of Easement Date of Conveyance: September 13, 1939

Consideration: \$1.00

C.S.B-1291 - Not for Rd.

Granted for: Description:

Excavation Slopes

An easement for the construction and maintenance of excavation slopes upon, over and across a strip of land 2 feet wide, being the Southerly 2 feet of Lot 21 in Block 4 of Tract No. 6332, as per map recorded in Book 67, pages 89 to 97 inclusive, of Maps, in the office of the County Recorder of said County.

It is understood that the State of California, at its option, may convey, transfer or assign said easement to the Pacific Electric

Railway Company.

Subject to the lien of all unpaid taxes, and to all assessments, bonds and liens for street improvements of all kinds and other public improvements, and to all existing restrictions, reservations, conditions, easements, rights of way and encumbrances of record.
Accepted by State of California Oct. 31, 1939 Copied by G. Cowan Nov. 10, 1939; compared by Stephens.

PLATTED ON INDEX MOP NO. 7 ok

PLATTED ON CADASTRAL MAP NO. 1328229 BY

PLATTED ON ASSESSOR'S BOOK NO. 433 OK BY La Rouche 1-4-40

Mindful cross referenced by Rockhold 12-20-39 CHECKED BY

Recorded in Book 16970 Page 269 Official Records Nov. 3, 1939 Hunting ton Land and Improvement Company

Grantee: State of California
Nature of Conveyance: Grant Deed
Date of Conveyance: October 6, 1939

Consideration: \$10.00

Granted for: State Highway CS B-1691

B-1691-2 - Pin 1

Description:

PARCEL 1: - A strip of land 22 feet wide, being the Southerly 22 feet of Lot 3 in Block 7 of Rosemead, Sheet 2, as per map recorded in Book 21, pages 114 and 115 of Maps in the office of the County Recorder of said County; EXCEPTING THEREFROM, that portion thereof lying Easterly of the Northeasterly line of the 60-foot strip of land described in deed to the Los Angeles County Flood Control. District, recorded in Book 9484, page 45 of Official Records of said County. said County.

Subject to an easement granted to Los Angeles County Flood Control District by said deed recorded in Book 9484, page 45 of said Official Records.

PARCEL 2: - Those portions of Lots 2, 3 and 4 of Tract No. 4778 as per map recorded in Book 53, pages 92 and 93 of Maps in the office of the County Recorder of said County, described as a whole as follows:

Beginning at the Northeasterly corner of said Lot 4; thence Westerly along the Northerly lines of said Lots to the Northwesterly corner of said Lot 2; thence Southerly along the Westerly line of said Lot 2 to a line parallel with and distant 22 feet Southerly, measured at right angles, from the said Northerly lines of said lots; thence Easterly along said parallel line a distance of 313.29 feet; thence Southeasterly in a direct line to a point on the Easterly line of said Lot 4, distant thereon, 37 feet Southerly from the said Northeasterly corner thereof; thence Northerly along said Easterly line of Lot 4, a distance of 37 feet to the point of beginning. beginning.

PARCEL 3: - That portion of Lot 19 of Tract No. 4778, as per map recorded in Book 53, pages 92 and 93 of Maps in the office of the County Recorder of said County, described as follows:

Beginning at the Northwesterly corner of said Lot 19; thence

Beginning at the Northwesterly corner of said Lot 19; thence Easterly along the Northerly line of said lot to the Northeasterly corner thereof; thence Southeasterly along the Northeasterly line of said lot to a point on a line parallel with and distant 22 feet Southerly, measured at right angles, from said Northerly line; thence Westerly along said parallel line to a point distant thereon, 17 feet Easterly from the intersection of said parallel line with the Westerly line of said lot; thence Southwesterly in a direct line to a point on said Westerly line distant thereon, 37 feet Southerly, from the said Northwesterly corner; thence Northerly along said Westerly line, 37 feet to the point of beginning.

PARCEL 4: - Those portions of Lots 28, 29, 30, 31 and 32 of Tract No. 4778 as per map recorded in Book 53, pages 92 and 93 of Maps, in the office of the County Recorder of said County, described as a whole as follows: a whole as follows:

Beginning at the most Westerly corner of said Lot 28; thence Easterly along the Northerly lines of said Lots 28, 29 and 30 to the Northeasterly corner of said Lot 30; thence Southerly along the Easterly lines of said Lots 30, 31 and 32 to the most Southerly corner of said Lot 32; thence N. 40°34'39" W., along the Southwesterly line of said Lot 32, a distance of 1.87 feet; thence Northerly, from a tangent that bears N. 0°31' W., along a curve concave Westerly and having a radius of 210.84 feet, through an angle of 35°59'51", an arc distance of 132.47 feet to a point of reverse curve: thence Northerly along a curve concave Easterly and reverse curve; thence Northerly along a curve concave Easterly and having a radius of 184.24 feet, through an angle of 28°24'16", an arc distance of 91.34 feet to a point of compound curve; thence Northerly along a curve concave Easterly and having a radius of 1156 feet, through an angle of 7°06'20", an arc distance of 143.36 feet to the point of tangency thereof with a line parallel with and

distant 159 feet Westerly, measured at right angles, from the center line of the 100-foot State Highway right of way described in deed to the State of California, recorded in Book 13523, page 168, of Official Records of said County; thence N. 1°00'15" w., along said parallel line, a distance of 113.15 feet; thence Northwesterly along a curve, tangent to last described course and having a radius of 46.13 feet, through an angle of 67°03'06", an arc distance of 53.98 feet to a point of compound curve; thence Westerly along a curve concave Southerly and having a radius of 465 feet, through an angle of 22°48' 24", an arc distance of 185.09 feet to a point of reverse curve; thence Westerly along a curve concave Northerly and having a radius thence Westerly along a curve concave Northerly and having a radius of 1035 feet, through an angle of 6000'43", an arc distance of 108.60 feet to a point of reverse curve; thence Westerly along a curve concave Southerly and having a radius of 965 feet, through an angle of 3°49'47", an arc distance of 64.50 feet to a point on the Southwesterly line of said Lot 28, distant thereon, S. 40°34'39" E., 55.47 feet from the most Westerly corner thereof; thence N. 40°34'39" W., along said Southwesterly line of Lot 28, a distance of 55.47 feet to the point of beginning.

Subject to easements of record.

PARCEL 5: - Those portions of fractional Sections 19 and 20, T. 1 S., R. 11 W., S.B.B.&M., included within the following described boundaries:

Beginning at the intersection of the E_{a} sterly line of the 100-foot S_{t} ate E_{a} sterly line of the 100-foot E_{a} sterly line of $E_$ recorded in Book 13523, page 168 of Official Records of said County, recorded in Book 13523, page 168 of Official Records of said County, with the Southerly line of the 120-foot strip of land of the Pacific Electric Railway Co., FIRST described in deed to Los Angeles Inter-Urban Railway Company, recorded in Book 2669, page 252 of Deeds, in the office of the County Recorder of said County; thence along the Easterly line of saidState Highway Right of Way, the following courses, curve and distances: S. 1000'15" E., a distance of 294.85 feet; thence Southerly along a curve concave Easterly, tangent to last described course and having a radius of 950 feet; through an angle of 400'14'50", an arc distance of 667.32 feet; thence tangent S. 41'15' 50" E., a distance of 757.35 feet to the Northeasterly line of E. J. Baldwin's First Subdivision. as per map recorded in Book 66. pages 94 Baldwin's First Subdivision, as per map recorded in Book 66, pages 94 and 95 of Miscellaneous Records of said County; thence S. 77°27'10" E., along said northeasterly line to a line parallel with and distant and 95 of Miscellaneous Records of said County; thence S. 772710" E., along said northeasterly line to a line parallel with and distant \$34 feet Northeasterly, measured at right angles, from said last menstioned course in the Easterly line of State Highway Right of Way; thence N. 41°15'05" W., along said parallel line, a distance of 801.67 feet; thence Northerly along a curve concave Easterly, tangent an angle of 42°40'05", an arc distance of 477.77 feet to a point of reverse curve; thence Northerly along a curve concave Westerly and having a radius of 257.20 feet, through an angle of 12°25'56", an arc distance of 55.81 feet to a point of reverse curve; thence Northerly along a curve concave Easterly and having a radius of 844 feet, through an angle of 7°00'41", an arc distance of 103.28 feet to the point of tangency thereof with a line parallel with and distant 109 feet Easterly, measured at right angles, from that certain course hereinabove described as having a length of 294.85 feet; thence N. 1°00'15" W., along said last mentioned parallel line, a distance of 98.90 feet; thence Northeasterly, along a curve concave Southeasterly, tangent to last described course and having a radius of 50 feet, through an angle of 90°08'30", an arc distance of 78.66 feet to the point of tangency thereof with a line parallel with and distant 146 feet Courtherly measured at right angles from said Southerly line point of tangency thereof with a line parallel with and distant 146 feet Southerly, measured at right angles, from said Southerly line of the 120-foot strip of land of the Pacific Electric Railway Company; thence N. 89 08 15 E., along said last mentioned parallel line, a distance of 352.70 feet; thence Easterly along a curve concave Northerly, tangent to last described course and having a radius of 720.14 feet, through an angle of 18026'46", an arc distance of 231.85 feet to a point of reverse curve; thence Easterly along a **Curve** concave Southerly and having a radius of 720.14 feet, through an angle of 18°26'46", an arc distance of 231.85 feet to the point of tangency thereof with a line parallel with and distant 72 feet southerly, measured at right angles, from said southerly line of

120-foot strip of land of the Pacific Electric Railway Company; thence N. 39°08'15" E., along said last mentioned parallel line and the Easterly prolongation thereof, a distance of 6137 feet, more or less, to the Northwesterly line of the Right of Way of the Rio Hondo Flood Control Channel, described as Parcel No. 1 indeed to Les Angeles County Electrical District recorded in Rock 310 Rio Hondo Flood Control Channel, described as Parcel No. 1 indeed to Los Angeles County Flood Control District recorded in Book 310, page 173 of Official Records of Los Angeles County; thence N. 68° 33'40" E., along said Northwesterly line, a distance of 91.05 feet to the Southerly line of the strip of land described as SECOND in said deed to the Los Angeles Inter-Urban Railway Company; thence S. 89°08'15" W., along said last mentioned Southerly line, a distance of 996.43 feet to an angle point therein; thence N. 0°51'45" W., a distance of 40 feet to the said Southerly line of the 120-foot strip of land of the Pacific Electric Railway Company; thence S. 89°08'15" W., along said last mentioned Southerly line, a distance of 6194.06 feet to the point of beginning.

Subject to an easement for Eaton Wash Flood Control Channel described as Parcel 2 in said deed to Los Angeles County Flood Control District recorded in Book 310, page 173 of Official Records

Control District recorded in Book 310, page 173 of Official Records

of said County. Subject to any rights the public may have in and to Rio Hondo

- A strip of land 22 feet wide being the Southerly 22 $m ilde{
u}$ feet of Lots 2, 3, 4 and 5 in Block 10 of Rosemead, Sheet 2, as per map recorded in Book 21, pages 114 and 115 of Maps in the office of the County Recorder of said County.

Subject to an easement for flood control purposes granted to

Los Angeles Flood Control District by deed recorded in Book 13760, page 116 of Official Records of said County.

Subject to reservations, restrictions and easements of record. It is understood that the intention of the grantee herein is to construct and maintain on the lands hereby conveyed in fee, a State highway and appurtenances thereto.

It is further understood that the remaining property of the grantor will abut upon and have access to a service road which will be separated from the main highway with openings between said service road and said main highway only at such points as may be established by public authority.
Accepted by State of California Oct. 1, 1939
Copied by G. Cowan Nov. 10, 1939; compared by Stephens.

PLATTED ON INDEX MAP NO. 44 BY Woodley 2-8-40 /38826/ /388265 /388269 BY Reynolds 5-28-40 PLATTED ON CADASTRAL MAP NO.

843 BY Hubbard 4-26-40 PLATTED ON ASSESSOR'S BOOK NO.

CHECKED BY Kniball CROSS REFERENCED BY Rockhold 1-2-40

Recorded in Book 17041 Page 23_Official Records Nov. 3, 1939

Gfantor: Huntington Land and Improvement Company Grantee: State of California
Nature of Conveyance: Grant Meed
Date of Conveyance: October 6, 1939

C S B-1690

\$10.00 Consideration:

Sht 2-3

Granted for:

PARCEL 1: - Lots 41 and 42 of Tract No. 4704, as per map recorded in Book 50, page 45, of Maps, in the office of the County Recorder of said County.

PARCEL 2: - Lots 217 and 218 of Tract No. 6129, as per map recorded in Book 63, page 77, of Maps, in the office of the County Recorder of said County. Description:

Accepted by State of California Oct. 31, 1939 Copied by G. Cowan Nov. 10, 1939; compared by Stephens.

PLATTED ON INDEX MAP NO.

8 BY Augh Couran 4-17-40. BY Inight 4 reach

PLATTED ON CADASTRAL MAP NO. 209
PLATTED ON ASSESSOR'S BOOK NO. 450

BY Mgere 3-26-40

CHECKED BY Wisson 450

CROSS REFERENCED BY

Recorded in Book 16991 Page 190 Official Records Nov. 3, 1939 Grantor: Huntington Land and Improvement Company

State of California

Nature of Conveyance: Grant Deed Date of Conveyance: October 18, 1939

CS E-1690

Consideration: \$10.00

Sht 3

Granted for:

Description: Lots 166, 167 and 259 of Tract No. 5868, as per map recorded in Book 64, page 29, of Maps, in the office of the County Pecorder of said County.

Accepted by State of California Nov. 1, 1939

Copied by G. Cowan Nov. 10, 1939; compared by Stephens.

PLATTED ON INDEX MAP NO.

44 BY Woodley 2-13-40

PLATTED ON CADASTRAL MAP NO.

PLATTED ON ASSESSOR'S BOOK NO. 450

BY Moore 3-26-40

CHECKED BY J. WILSON

CROSS REFERENCED BY

Rockhold 12-29-39

Recorded in Book 16988 Page 202 Official Records Nov. 3, 1939 Grantor: Huntington Land and Improvement Company

Grantee: State of California
Nature of Conveyance: Grant Deed

CS B-1690

Date of Conveyance: October 18, 1939

Sht 2

Consideration: \$10.00

Granted for: Description:

Those portions of Lots 7 and 3 in Block 51, those portions of the S. 1/2 of Lots 3 and 4 in Block 52, and that portion of the S. 1/2 of Lot 4 in Block 59, as shown on Revised Map of a portion of Map No. 2 of Ramona recorded in Book 60, pages 21 and 22 of Miscellaneous Records in the office of the County Recorder of said County, lying Northerly of the 100-foot strip of land described first in deed to Los Angeles Inter-Urban Reciber Company and add in Book 8571 Railway Company, recorded in Book 2731, page 48 of Deeds, in the office of the County Recorder of said

County.
Accepted by State of California Nov. 1,1939 Copied by G. Cowan Nov. 10, 1939; compared by Stephens.

PLATTED ON INDEX MAP NO. _

8 BY Hugh Ourran 4-17-40.

PLATTED ON CADASTRAL MAP NO.

BY

PLATTED ON ASSESSOR'S BOOK NO. 449

BY J. Wilson 3-18-40

CHECKED BY Rouch CROSS REFERENCED BY Rockhold 1-2-40

Recorded in Book 16918 Page 257 Official Records Nov. 3, 1939 Grantor: Santiago Gubaldon and Maria Gubaldon, sometimes known as

Maria Gabaldon and Santiago Gabaldon

<u>State of California</u> Grantee:

Nature of Conveyance: Grant Deed

C.S.B-1525-3

Date of Conveyance: October 18, 1939

Consideration: \$10.00

State Highway Granted for:

Description:

That portion of Lot 5 in Block 13 of De Soto Heights, as per map recorded in Book 31, pages 71 and 72 of Miscellaneous Records of said County, included within the

following described boundary lines:

Beginning at the northwest corner of said Lot; thence Easterly along the northerly line of said Lot to the northeast corner of said Lot; thence Southerly along the easterly line of said Lot a distance of 34.87 feet; thence Westerly in a direct line to a point in the westerly line of said Lot distant southerly thereon 44.96 feet from said northwest corner; thence Northerly along said westerly line to the point of beginning.

E-32

Subject to easements and rights of way of record. It is understood that the intention of the grantee herein is to construct and maintain on lands hereby conveyed in fee, a State

highway and appurtenances thereto.

It is further understood that the remaining property of the grantors will abut upon and have access to a service road which will be separated from the main thoroughfare, with openings between said service road and said main thoroughfare only at such points as may be established by the State Highway Engineer.

Accepted by State of California Oct. 31, 1939
Conied by G. Cowag Nov. 10, 1939, compared by Standard Copied by G. Cowan Nov. 10, 1939; compared by Stephens.

PLATTED ON INDEX MAP NO.

7 BY

PLATTED ON CADASTRAL MAP NO.

BY

PLATTED ON ASSESSOR'S BOOK NO.

8 BY

La Rouch 2-23-20

CHECKED BY Kimball

CROSS REFERENCED BY Rockhold 12-27-39

Recorded in Book 100...
Grantor: Asa V. Call
Grantee: State of California
Nature of Conveyance: Grant of Easement
Of Conveyance: October 20, 1939 Recorded in Book 16974 Page 237 Official Records Nov. 3, 1939

C.S.B-594

Consideration: ₩1.00

Granted for: Draimage Purposes Description:

An easement for drainage purposes upon, over and across that portion of Fractional Section 31, T. 1 S., R. 16 W., S.B.B.&M., in the County of Los Angeles, State of California; described in deed to Asa V. Call, recorded in Book 13907, page 58 of Official Records of said County, and included within a strip of land 30 feet wide, lying 15 feet on each side of the following described center line:

Beginning at a point known as Engineer's Center Line Station 123+67.52, in the center line of State Highway Improvement, as said center line is described in Parcel A of that certain Resolution of Abandonment recorded in Book 14098, page 353 of Official Records of said County; said point being distant along said center line 63.22 feet Easterly from the intersection thereof with the Compromise Line as established in that certain agreement recorded in Book 5886, page 313 of Deeds, records of said County; (a tangent to said center line at said point of beginning bears N. 92°30'23" E.); thence N. 18°50'42" W., a distance of 165 feet; together with the right of ingress and egress over and across that portion of said Section 31, lying Westerly of the aforedescribed 30-foot strip of land for the purpose of constructing, cleaning and maintaining drainage structures.

Reference is made to County Surveyor's Map No. B-594, filed in the office of the County Surveyor of said County.

Accepted by State of California Oct. 31, 1939 Copied by G. Cowan Nov. 10, 1939; compared by Stephens.

PLATTED ON INDEX MAP NO.

58 BY Woodley 12-18-39

PLATTED ON CADASTRAL MAP NO.

BY

PLATTED ON ASSESSOR'S BOOK NO.

0.K. 364 BY Hubbard 3-19-40

CHECKED BY J. W//Son CROSS REFERENCED BY Rockhold 1-4-40 Recorded in Book 16962 Page 278 Official Records Nov. 3, 1939

George H. Wilson and Lena C. Wilson Grantor:

Grantee: State of California
Nature of Conveyance: Highway Deed

October 21, 1939

C.S.B-1515-2

Date of Conveyance: Consideration: \$1.00

Granted for:

Description:

scription: Public Highway
scription: A strip of land 20 feet wide, being the westerly 20
feet of Lots 199, 200, 201 and 202 of Tract No. 2800,
Sheet No. 1, as shown on map thereof recorded in Book
28 at page 53 of Maps, in the office of the County
Recorder of said Los Angeles County.

It is understood that the State of California may, at its option,

divide said public highway by the construction of a central dividing strip and the undersigned hereby consent to same.

Accepted by State of California Nov. 1, 1939

Copied by G. Cowan Nov. 10, 1939; compared by Stephens.

PLATTED ON INDEX MAP NO. _

53 BY Hyde 2-8-40

PLATTED ON CADASTRAL MAP NO.

BY

PLATTED ON ASSESSOR'S BOOK NO. 689

BY Suisball 1-8-140

CHECKED BY Kunball CROSS REFERENCED BY Rockhold 12-26-39

Recorded in Book 16962 Page 279 Official Records Nov. 3, 1939 Grantor: Albert G. Cooper and Harriet R. Cooper, also known as

Harriette R. Cooper State of California

C.S.B-1515-2

Nature of Conveyance: Highway Deed Date of Conveyance: Oct. 5, 1939

\$1.00 Consideration:

Public Highway Granted for:

Description:

ription: A strip of land 20 feet wide, being the West 20 feet of the North 115 feet of Lot 1 of Tract No. 5302, shown on map thereof recorded in Book 57 at page 78 of Maps, in the office of the County Recorder of said Los Angeles County.

It is hereby understood that the State of California may, at serious divide said public highway by the construction of a

Accepted by State of California Oct. 31, 1939

its option, divide said public highway by the construction of a central dividing strip and the undersigned hereby consent to same. Said right of way above described consists of 0.053 acremore

Copied by G. Cowan Nov. 10, 1939; compared by Stephens.

55 BY Hyde 3-7-40

PLATTED ON INDEX MAP NO.

PLATTED ON CADASTRAL MAP NO.

PLATTED ON ASSESSOR'S BOOK NO. 305

BY Kimball 1-9-40

Krinball CHECKED BY_ CROSS REFERENCED BY Rockhold 12-27-39

Recorded in Book 17002 Page 143 Official Records Nov. 3, 1939

Grantor: William J. Saager and Hazel M. Saager

Grantee: State of California
Nature of Conveyance: Highway Deed
Date of Conveyance: October 19, 1939

C.S.B-1515-2

\$1.00 Consideration:

Public Highway Granted for:

Description:

A strip of land 20 feet wide, being the easterly 20 feet of Lot 316 of Tract No. 2899, shown on map thereof recorded in Book 30 at page 34 of Maps, in the office

of the County Recorder of said Los Angeles County.

It is understood that the State of California may, at its option, divide said public highway by the construction of a central dividing strip and the undersigned hereby consent to same.

E-32

```
Accepted by State of California Oct. 31, 1939
Copied by G. Cowan Nov. 10, 1939; compared by Stephens.
PLATTED ON INDEX MAP NO.
                                                  56 BY Hyde 3-15-40
PLATTED ON CADASTRAL MAP NO.
                                                             BY
                                                            BY Kinball 1-8-40
PLATTED ON ASSESSOR'S BOOK NO. 689
CHECKED BY Kimball CROSS REFERENCED BY Rockhold 12-27-39
Recorded in Book 16925 Page 312 Official Records Nov. 3, 1939 Grantor: Arthur S. Harding and Alice Maria Harding Grantee: State of California
Nature of Conveyance: Highway Deed Date of Conveyance: October 25, 1939
                                                                                 C.S.B-1515-3
Date of Conveyance:
                        $1.00
Consideration:
                     Public Highway
Granted for:
                    A strip of land 25 feet wide, being the East 25 feet
Description:
                     of Lot 5 of Tract No. 1201, as shown on map thereof recorded in Book 17 at page 181 of Maps, in the office of the County Recorder of said Los Angeles County. EXCEPTING from said Lot 5 the Southerly 407.09
                      feet and also excepting from said lot the Northerly
100 feet thereof.

It is understood that the State of California may, at its option, divide said public highway by the construction of a central dividing strip and the undersigned hereby consent to same.
         Said right of way above described consists of 0.073 acre
more or less
Accepted by State of California Oct. 31, 1939
Copied by G. Cowan Nov. 10, 1939; compared by Stephens.
                                              55 BY Hyde 3-7-40
PLATTED ON INDEX MAP NO.
PLATTED ON CADASTRAL MAP NO. _
                                                            BY Thingho 3. 20
PLATTED ON ASSESSOR'S BOOK NO. 566
CHECKED BY ____ Wilson
                                  CROSS REFERENCED BY Rockhold 12-27-39
Recorded in Book 16977 Page 251 Official Records Nov. 3, 1939 Grantor: Cyrus J. Long and Fern Long Grantee: State of California
Nature of Conveyance: Highway Deed
Date of Conveyance: October 25, 1939
                                                                                   C.S.B-1515-3
Consideration: $1.00
                     Public Highway
A strip of land 25 feet wide, being the East 25 feet
of the North 64.75 feet of the South 289 feet of Lot
Granted for:
Description:
                      411 of Tract No. 1000, as shown on map thereof recorded in Book 19 at pages 1 to 34 inclusive, of Maps, in the office of the County Recorder of said Los
Angeles County.

It is understood that the State of California may at its option, divide said public highway by the construction of a central dividing strip and the undersigned hereby consent to same.

Accepted by State of California Oct. 31, 1939

Conied by G. Compan New 10, 1070: 2070.
Copied by G. Cowan Nov. 10, 1939; compared by Stephens.
                                                      55 BY Hyde 3-7-40
PLATTED ON INDEX MAP NO.
                                                             BY
 PLATTED ON CADASTRAL MAP NO. _
                                                             BY Thush
 PLATTED ON ASSESSOR'S BOOK NO. 566
 CHECKED BY JWILLON CROSS REFERENCED BY Rockhold 12-27-39
                                                                                              E-32
```

Recorded in Book 16982 Page 215 Official Records Nov. 3, 1939

George A. Yarnell and Edith H. Yarnell

Grantee: State of California
Nature of Conveyance: Grant Deed
Date of Conveyance: October 6, 1939

Date of Conveyance:

\$10.00⁻ Consideration:

Granted for:

State Highway
That portion of Lot 17 in Block 133 of Tract No. 5609
per map recorded in Book 76, pages 68 to 71 inclusive,
The records of Los Angeles County, described as Description: follows:

Beginning at the most southerly corner of said Lot 17; thence Westerly along the southerly line of said lot a distance of 21.15 feet; thence in a direct line to a point in the easterly line of said lot distant northerly thereon 20.28 feet from the said point of beginning; thence Southerly along said easterly line 20.28 feet to the point of beginning.

The grantors herein do hereby waive any and all claim to compensation for any and all damages to adjoining lands of the grantors by reason of the location, establishment and construction of a State Highway upon, over or across the lands hereby conveyed; and by reason of the raising of the grade of Louisiana Avenue to an elevation not to exceed 1 foot above the present center line grade fronting grantors' property, said grade change being necessary in order to provide a continuous ad uninterrupted grade connection of said Aronno with said State Highway said Avenue with said State Highway. Accepted by State of California Nov. 1, 1939 Copied by G. Cowan Nov. 10, 1939; compared by Stephens.

PLATTED ON INDEX MAP NO.

21 BY V. H. Brown 1-31-40

C.F. 2100

PLATTED ON CADASTRAL MAP NO.

BY

BY LaRoucles 1-10-40 PLATTED ON ASSESSOR'S BOOK NO. 544

Jun ball CROSS REFERENCED BY Rockhold 12-21-39

Recorded in Book 17032 Page 63 Official Records Nov. 3, 1939

Lincoln J. Scales and Elizabeth J. Scales Grantor:

State of California

Nature of Conveyance: Grant Deed

C.F. 2100

Date of Conveyance: October 27, 1939 ₩10.00

Consideration:

Granted for:

That portion of Lot 16 in Block 133 of Tract No. 5609 Description: per map recorded in Book 76, pages 68 to 71, inclusive, of Maps, records of said County, described as follows:
Beginning at the northwesterly corner of said lot; thence

Southerly along the westerly line of said lot to the southwesterly corner thereof; thence Easterly along the southerly line of said lot to the southeasterly corner thereof; thence Northerly along the easterly line of said lot to the northeasterly corner thereof; thence N. 79°32'21" W., along the Northerly line of said lot a distance of 21.15 feet; thence S. 56°40'01" W. to the intersection thereof with a line drawn at right angles thereto, having a bearing of N. 33°19'59" W. and passing through the point of beginning; thence N. 33°19'59" W., along the last mentioned line to the point of beginning. of beginning.

AND ALSO, the privilege and right to extend 2 to 1 excavation slopes upon the remaining portion of said Lot 16. Accepted by State of California Nov. 1, 1939 Copied by G. Cowan Nov. 10, 1939; compared by Stephens.

PLATTED ON INDEX MAP NO.

2/ BY V. H. Brown 1-31-40

PLATTED ON CADASTRAL MAP NO. PLATTED ON ASSESSOR'S BOOK NO. _ _ _ BY

Kumball CROSS REFERENCED BY Rockhold 12-21-39 E-38 CHECKED BY

Recorded in Book 16981 Page 231 Official Records Nov. 6, 1939 Howard S. Whiffen and Amy E. Whiffen, and Citizens National Trust & Savings Bank of Los Angeles Grantor:

County of Los Angeles
Conveyance: Easement Grantee: Count,
Nature of Conveyance: Easement
Conveyance: October 10, 1939

C.S.B - 1197-3

Consideration:

Granted for: <u>Drainage Purposes</u> (West Hollywood Drainage System)
Road District: 3

Search No. 2 - 1 Re Par. Reconveyance see E'22-63,0.P.16964-269

C. S. Map No.

The easterly 4 feet of the southerly 15 feet of Lot 7, Tract No. 1501, as shown on map recorded in Book 23, page 64, of Maps, records of the County of Los Angeles. Description:

Description approved 10-30-39 by F. S. Dodds, Deputy Form approved by W. B. McKesson, Deputy Accepted by Bd. of Sup. 10-31-39; Min.Vol.254, Page - Copied by G. Cowan Nov. 13, 1939; compared by Stephens.

PLATTED ON INDEX MAP NO. 22%

BY H.B.R.

PLATTED ON CADASTRAL MAP NO. 144-18173 BY SILVERMAN 3-4-41

BY Kimball 1-10-40 PLATTED ON ASSESSOR'S BOOK NO. 3// oK

Krinball CHECKED BY CROSS REFERENCED BY Rockhold 1-4-40

Recorded in Book 16993 Page 193 Official Records Nov. 6, 1939

Helen I. Wood Grantor:

Grantee: County of Los Angeles
Nature of Conveyance: Easement COMPLETE AS TO SIGNATURES

C.S.B-1170-3

Date of Conveyance: October 9, 1939 Consideration:

Granted for: <u>Drainage Purposes</u>
Road District: 201

Search No. 342 - 6

C. S. Map No.

Description: The easterly 2 feet of the westerly 32 feet of the northerly 8 feet of the southerly 16.5 feet of Lot 72 of the Conrad Tract, as shown on map recorded in Book 12, page 28, of Maps, records of the County of Los Angeles.

Description approved 10-20-39 by F. W. Haskell, Deputy Form approved by W. B. McKesson, Deputy
Accepted by Bd. of Sup. 10-31-39; Min. Vol. 254, Page Copied by G. Cowan Nov. 13, 1939; compared by Stephens.

PLATTED ON INDEX MAP NO. 706

BY H.B.R

PLATTED ON CA ASTRAL MAP NO. 998209 BY Drown - 1-22-40

<u>o.k.</u> 427 BY Hubbard 2-20-40 PLATTED ON ASSESSOR'S BOOK NO.

CHECKED BY Kimball CROSS REFERENCED BY Rockhold 1-3-40

Recorded in Book 16993 Page 193 Official Records Nov. 6, 1939

Grantor: Grace Bolton and St. Clair Bolton

Grantee: County of Los Angeles
Nature of Conveyance: Easement Date of Conveyance: Oct. 6, 1939

Consideration:

Granted for: Drainage Purposes

C.S.B-1170-3

Road District:

Search No. 342 - 7 C. S. Map No. Description: The The easterly 2 feet of the westerly 32 feet of the northerly 8 feet of the southerly 16.5 feet of Lot 120 of the Conrad Tracf, as shown on map recorded in Book 12, page 28, of Maps, records of E-32

the County of LosAngeles. Description approved 10-20-39 by F. W. Haskell, Deputy Form approved by W. B. McKesson, Deputy Accepted by Bd. of Sup. 10-31-39; Min.Ek. 254, Page - Copied by G. Cowan Nov. 13; compared by Stephens.

PLATTED ON INDEX MAP NO. 7%

BY H.B.R

PLATTED ON CADASTRAL MAP NO. 998209 BY Drown 1-22-40 o.k. 427 BY PLATTED ON ASSESSOR'S BOOK NO. Hubbard 2-20-40

CHECKED BY Kimball CROSS REFERENCED BY Rockhold 1-3-40

Recorded in Book 16981 Page 232 Official Records Nov. 6, 1939 Grantor: Ruth Bradley and Annie K. Bradley

County of Los Angeles Grantee: Nature of Conveyance: Road Deed

Date of Conveyance: September 12, 1939

Consideration:

C.S.B-1521

Road District: SCHUEREN ROAD Search No. 3

Search No. 1 - 3

C. S. Map No.

Description:

That portion of the northeast quarter of the northwest quarter and that portion of the north half of the northeast quarter, all in Section 22, Township 1 South, Range 17 West, S.B.M., within a strip of land 60 feet wide, lying 30 feet on each side of the following described center line:

Beginning at a point in the center line of Piuma Road as devibed in deed to the County of Loc Angeles, recorded in Deal 1410.

Beginning at a point in the center line of Piuma hoad as described in deed to the County of Los Angeles recorded in Book 14166, page 381, Official Records of said county, said point being north-westerly along said center line 80.01 feet from the southeasterly terminus of the curve therein having a radius of 350 feet and a length of 336.23 feet; thence North 64°37'10" East along the northeasterly prolongation of the radial line of said curve which passes through said point of beginning, a distance of 143.33 feet to the beginning of a curve concave to the northwest and having a radius of 200 feet; thence northeasterly along said last mentioned curve 128.56 feet; thence North 27°47'20" East 145.32 feet to the beginning of a curve concave to the west and having a radius of 300 beginning of a curve concave to the west and having a radius of 300 feet; thence northerly along said last mentioned curve 272.43 feet; thence North 24 14 30 West 84.24 feet to the beginning of a curve concave to the east and having a radius of 300 feet; thence northerly along said last mentioned curve 467.20 feet; thence North 64°59'10" East II0.61 feet to the beginning of a curve concave to the west and having a radius of 175 feet; thence northerly along said last mentioned curve 332.62 feet; thence North 43°54'50" West said last mentioned curve 332.62 feet; thence North 43 54 50 wes 84.35 feet to the beginning of a curve concave to the northeast and having a radius of 400 feet; thence northwesterly along said last mentioned curve 189.73 feet; thence North 16 44 15 west 90.71 feet to the beginning of a curve concave to the southeast and having a radius of 175 feet; thence northerly along said last mentioned curve 111.46 feet to a point in the northerly line of said section which is South 89 46 25 west thereon 652.87 feet from the quarter section corner in said northerly line; thence from the quarter section corner in said northerly line; thence continuing northeasterly along said last mentioned curve 325.15 feet; thence South 53047'20" East 36.65 feet to the beginning of a curve concave to the northeast and having a radius of 400 feet; thence southeasterly along said last mentioned curve 166.17 feet; thence South 77°35'30" East 207.34 feet to the beginning of a thence South 77~35'33" East 207.84 Feet to the beginning of a curve concaveto the north and having a radius of 400 feet; thence easterly along said last mentioned curve 158.99 feet; thence North 79°33'05" East 30.72 feet to the beginning of a curve concave to the south and having a radius of 300 feet; thence easterly along said last mentioned curve 176.45 feet; thence south 66°40'00" East 84.40 feet to the beginning of a curve concave to the north and having a radius of 500 feet; thence easterly along said last mentioned curve 98.96 feet; thence South 76°51'40" East 114.24

feet to the beginning of a curve concave to the north and having a radius of 1500 feet; thence easterly along said last mentioned curve 495.96 feet; thence North 8401140" East 197.45 feet to the beginning of a curve concave to the northwest and having a radius of 200 feet; thence northeasterly along said last mentioned curve 262.09 feet to a point in above mentioned northerly line which is South 89°46'25" West thereon 1108.09 feet from the northeasterly corner of said section; thence continuing northerly along said last mentioned curve 14.85 feet.

All curves are tangent to the straight lines which they join.

To be known as SCHUEREN ROAD.

Description approved 10-17-39 by F. S. Dodds, Deputy Form approved by W. B. McKesson, Deputy
Accepted by Bd. of Sup. 10-31-39; Min. Vol. 254, Page -Copied by G. Cowan 11-14-39; compared by Stephens.

59 BY Woodley 12-22-39 PLATTED ON INDEX MAP NO. _

PLATTED ON CADASTRAL MAP NO.

PLATTED ON ASSESSOR'S BOOK NO. 364BY Hubbard 3-20-40

CHECKED BY J. Wilson CROSS REFERENCED BY Rockhold 1-3-40

Recorded in Book 16981 Page 233 Official Records Nov. 6, 1939 Bank of America National Trust and Savings Association

Grantee: County of Los Angeles
Nature of Conveyance: Quitclaim Deed
Date of Conveyance: October 5, 1939

Consideration:

PRIORY STREET Granted for:

Road District: Search No. 3 - 2 114

C. S. Map No.

ė į

The southerly 30 feet of Lot A, Tract No. 9964, as shown on map recorded in Book 139, page 69, of Maps, Description: records of the County of Los Angeles.

To be known as PRIORY STREET. Description approved 10-23-39 by F. W. Haskell, Deputy Form approved by W. B. McKesson, Deputy
Accepted by Bd. of Sup. 10-31-39; Min. Vol. 254, Page Copied by G. Cowan Nov. 14, 1939; compared by Stephens.

PLATTED ON INDEX MAP NO.

36 BY Augh Ourran 3-15-40.

C.S.B-149-1

PLATTED ON CADASTRAL MAP NO. __998237 BY Drown - 1-29-40

BY Moore 2-6-40 PLATTED ON ASSESSOR'S BOOK NO. 314

CROSS REFERENCED BY Rockhold 1-4-40 CHECKED BY

Recorded in Book 17084 Page 1 Official Records Nov. 6, 1939 John O. Newton and Louise M. Newton; Henry Hansen and Grantor:

Ethel May Hansen

Grantee: County of Los Angeles
Nature of Conveyance: Road Deed Date of Conveyance: August 2, 1939

Consideration:

PIEDMONT AVENUE Granted for:

Road District: Search No. 4 - 3 502

C. S. Map No. Description:

That portion of Lot 11, Block E, of Crescenta Canada, as shown on map recorded in Book 5, pages 574 and 575, Miscellaneous Records of the County of Los Angeles, within a strip of land 20 feet wide, lying

southwesterly of and adjacent to the southwesterly line of Parcel 33, as shown on map in Book 14, page 34, of Record of Surveys, on file in the office of the Recorder of said county; said strip of land being bounded northwesterly and southeasterly by the southwesterly prolongations of the northwesterly and southeasterly lines of said parcel.

To be known as PIEDMONT AVENUE.

Description approved 10-20-39 by F. W. Haskell, Deputy
Form approved by W. B. McKesson, Deputy
Accepted by Bd. of Sup. 10-31-39; Min. Vol. 254, Page Copied by G. Cowan Nov. 14, 1939; compared by Stephens.

PLATTED ON INDEX MAP NO. 51 BY Hyde 4-11-40

PLATTED ON CADASTRAL MAP NO. 1898213

PLATTED ON ASSESSOR'S BOOK NO. 453 BY MOORE 3-18-40

CHECKED BY ... CROSS REFERENCED BY Rockhold 1-12-40

Recorded in Book 16931 Page 209 Official Records Nov. 6, 1939
Grantor: King Hong Tong, who acquired title as Tom King Hong
Grantee: County of Los Angeles
Nature of Conveyance: Easement
Road District: 1 COMPLETE AS TO SIGNATURES
Road District: 1 Date of Conveyance: June 3, 1939 Consideration:

yance: Lasement Road District: I Search No. 1 - 4

C.S. B-//77-/.C. S. Map No.

Drainage Purposes (Compton Creek Drainage System)

That portion of Lot 1 of the I. Heyman Tract as shown on map recorded in Book 7, page 249, of Deeds, records of the County of Los Angeles, within a strip of land 60 feet wide lying northeasterly of and adjacent to the northeasterly line of the Los Angeles and Salt Lake Railroad Company's 80 foot right of way (San Pedro Branch): said strip of land being Granted for: Description: way (San Pedro Branch); said strip of land being bounded southeasterly by a line parallel with and 120 feet northerly, measured at right angles, from the southerly line of said Lot 1, and northwesterly by the northwesterly line of said lot.

Description approved 10-23-39 by F. W. Haskell, Deputy

Form approved by W. B. McKesson, Deputy

Form approved by W. B. McKesson, Deputy
Accepted by Bd. of Sup. 10-31-39; Min. Vol. 254, Page Copied by G. Cowan Nov. 14, 1939; compared by Stephens.

PLATTED ON INDEX MAP NO. 70K BY

PLATTED ON CADASTRAL MAP NO. _

PLATTED ON ASSESSOR'S BOOK NO. 424 BY Moore 2-19-40

Mulalcross REFERENCED BY Rockhold 12-12-39 CHECKED BY

Recorded in Book 17011 Page 115 Official Records Nov. 6, 1939

Grantor: Doris I. Smith

COMPLETE AS TO SIGNATURES

Grantee: County of Los Angeles
Nature of Conveyance: Easement

Date of Conveyance: August 3, 1939 C.S. B-1177-1.

Consideration:

Granted for: <u>Drainage Purposes</u> (Compton Creek Drainage System) Road District:

Search No. 1 - 5 C. S. Map No.

The southwesterly 60 feet of that portion of "Adam Clements 36.68 Acs." as shown on map of the Clements Description: Tract, recorded in Book 43, page 46, Miscellaneous Records of the County of Los Angeles, which lies southerly of the southerly line of Firestone Boulevard as described in deed recorded in Book 11516, page 154, Official Records of said county.

Description approved 10-23-39 by F. W. Haskell, Deputy Form approved by W. B. McKesson, Deputy Accepted by Bd. of Sup. 10-31-39; Min. Vol.254, Page - Copied by G. Cowan Nov. 14, 1939; compared by Stephens.

PLATTED ON INDEX MAP NO. 70%

BY *H.B.R.*

PLATTED ON CADASTRAL MAP NO.

BY

PLATTED ON ASSESSOR'S BOOK NO. 424

BY Moore 2-19-40

Numball CROSS REFERENCED BY Rockhold 12-12-39

Recorded in Book 16947 Page 389 Official Records Nov. 6, 1939 Grantor: Anna L. Carrico and William Joseph Carrico

Grantee: County of Los Angeles
Nature of Conveyance: Road Deed

Date of Conveyance: October 5, 1939

C.S.B-843-2

Consideration:

Road District: 408 Search No. 1 - 7a

C. S. Map No.

Description:

That portion of Lot 227, Tract No. 848, as shown on map recorded in Book 16, pages 90 and 91, of Maps, records of the County of Los Angeles, which lies easterly of the southerly prolongation of the easterly line of Lot 2, Tract No. 4609, as shown on map recorded in Book 45, page 88, of Maps, records of said county.

To be known as APPIAN WAY. Description approved 10-20-39 by F. W. Haskell, Deputy Form approved by W. B. McKesson, Deputy Accepted by Bd. of Sup. 10-31-39; Min.Vol.254, Page - Copied by G. Cowan Nov. 14, 1939; compared by Stephens.

PLATTED ON INDEX MAP NO.

28 BY Woodley 4-1-40

PLATTED ON CADASTRAL MAP NO.

PLATTED ON ASSESSOR'S BOOK NO. 315

BY La Planc

COMPLETE AS TO SIGNATURES

CHECKED BY JUNEAU CROSS REFERENCED BY Rockhold 1-12-40

Recorded in Book 16987 Page 201 Official Records Nov. 6, 1939 Grantor: Marlow-Burns & Company, a co-partnership

Grantee: County of Los Angeles
Nature of Conveyance: Road Deed

Date of Conveyance: October 10, 1939

Consideration:

Granted for: ALLEY Road District: 403

Search No. 97 - 1

C. S. Map No.

That portion of Lot 11, Tract No. 11638, as shown on map recorded in Book 211, pages 9 and 10, of Maps, records of the County of Los Angeles, which Description: lies northwesterly of the northeasterly prolongation of the southeasterly line of Lot 6, said Tract.

To be known as ALLEY.
Description approved 10-23-39 by F. W. Haskell, Deputy Form approved by W. B. McKesson, Deputy Accepted by Bd. of Sup. 10-31-39; Min. Vol. 254, Page -Copied by G. Cowan Nov. 14, 1939; compared by Stephens.

24-BY Woodley 3-1-40 PLATTED ON INDEX MAP NO. PLATTED ON CADASTRAL MAP NO. 1088/81 BY Drown 3-1-40

PLATTED ON ASSESSOR'S BOOK NO. 839

CHECKED BY Kindall CROSS REFERENCED BY Fockhold 1-4-40E-32

```
Recorded in Book 16981 Page 234 Official Records Nov. 6, 1939
               Etta Mae Howard Timm, formerly Etta Mae Howard
                 County of Los Angeles
Nature of Conveyance: Road Deed
Date of Conveyance: September 21, 1939
                                                                                C.S.B-1342
Road District: 507
Search No. 1 - 6
C. S. Map No.
Description:
Description: The easterly 30 feet of the west half of the southwest quarter of Section 24, Township 5 North, Range 13 West, S.B.M.

To be known as GOVERNOR MINE ROAD.

Reference is hereby made to C. S. Map No. B 1342, on file in the
office of the Surveyor of the County of Los Angeles.
Description approved 10-23-39 by F. W. Haskell, Deputy Form approved by W. B. McKesson, Deputy Accepted by Bd. of Sup. 10-31-39; Min.Vol.254, Page - Copied by G. Cowan Nov. 14, 1939; compared by Stephens.
                                                 16 BY V.H. Brown 4-18-40
PLATTED ON INDEX MAP NO.
PLATTED ON CADASTRAL MAP NO. __
                                                  _____ BY
PLATTED ON ASSESSOR'S BOOK NO.
CHECKED BY
                             CROSS REFERENCED BY Rockhold 1-4-40
Recorded in Book 16971 Page 276 Official Records Nov. 6, 1939
Grantor: Standard Oil Company of California
                 County of Los Angeles
Conveyance: Grant Deed
Grantee:
                                                               COMPLETE AS TO SIGNATURES
Nature of Conveyance:
                                 September 21, 1939
Date of Conveyance:
Consideration:
Granted for: Public Highway
Road District: 402
Search No. 2
                        -Exposition Blvd.
C. S. Map No.
                      That portion of Lot 3 of Tract No. 2163 as per map recorded in Book 22, page 11 of Maps, records of
Description:
said county, described as follows:

Beginning at the southeast corner of said Lot 3; thence along the easterly line of said lot, North 18°52' East 51.16 feet; thence parallel with the southerly line of said lot, North 83°19' West 250.08 feet; thence parallel with the easterly line of said lot South 18°52' West 51.16 feet; thence South 83°19' East 250.08
feet to the point of beginning, being the southerly 50 feet of that certain parcel of land conveyed by grant deed dated April 5, 1922 and recorded in Book 962, page 370 of Official Records, records
of said County.
Description approved 10-20-39 by F. W. Haskell, Deputy
Form approved by W. B. McKesson, Deputy Accepted by Bd. of Sup. 10-31-39; Min. Vol. 254, Page - Copied by G. Cowan Nov. 14, 1939; compared by Stephens.
                                             22 BY K.H. Brown 2-20-40
PLATTED ON INDEX MAP NO. __
                                                            BY
PLATTED ON CADASTRAL MAP NO.
PLATTED ON ASSESSOR'S BOOK NO. 94 BY J. Wilson 4-11-40
CHECKED BY Jumbell CROSS REFERENCED BY Rockhold 1-4-40
```

Recorded in Book 16987 Page 204 Official Records Nov. 6, 1939

Gregorio T. Encinas Grantor: County of Los Angeles Grantee: Nature of Conveyance: Road Deed

Date of Conveyance: September 21, 1939

Consideration:

Road District: 407
Search No. 1

Search No. 1 - 3

C. S. Map No. B-1479
Description: The easterly 20 feet of the westerly 510 feet of the northerly 123.11 feet of the southerly 535 feet in Book 18, page 96, of Maps, records of the County

of Los Angeles.

To be known as AMEBCO ROAD. Description approved 10-17-39 by F. S. Dodds, Deputy

Form approved by W. B. McKesson, Deputy Accepted by Bd. of Sup. 10-31-39; Min. Vol. 254, Page -Copied by G. Cowan Nov. 14, 1939; compared by Stephens.

PLATTED ON INDEX MAP NO. _

30 BY K.H. Brown 3-27-40

PLATTED ON CADASTRAL MAP NO.

BY

PLATTED ON ASSESSOR'S BOOK NO. /32

BY MOORE 2-6-40

CHECKED BY Kimball

CROSS REFERENCED BY Rockhold 1-4-40

Recorded in Book 17077 Page 27 Official Records Nov. 3, 1939

Hunting ton Land and Improvement Company, a corporation

Grantee: State of California
Nature of Conveyance: Grant Deed
Date of Conveyance: October 13, 1939

C S B-1690

\$10.00 Consideration:

Sht 2

Granted for:

State Highway

Those portions of Lots 302, 303 and 306 of Tract No. 8115, as per map recorded in Book 88, pages 49 and 50 of Maps, in the office of the County Recorder of Description:

said County, described as a whole as follows:

Beginning at the most Northerly corner of said Lot 303; thence Southerly along the Easterly line of said Lot 303 to a line parallel with and distant 33 feet Southeasterly measured at right angles, from the Northwesterly line of said Lots 302 and 303; thence Southwesterly along said parallel line, a distance of 238.74 feet; thence Southerly, along a curve, concave Easterly, tangent to last described course and having a radius of 15 feet, an arc distance of 38.78 feet to the point of tangency thereof with that certain course in the Southerly line of said Lot 302, having a length of 107.75 feet; said point being distant along said course 44.99 feet Easterly from the Westerly end thereof; thenceWesterly along said Scutherly line, a distance of 44.99 feet to said Westerly end of said course; thence Northerly along a curve in the westerly line of said Lot 302, an arc distance of 51.71feet to the northerly end of said curve; thence Northeasterly along the northwesterly line of said Lots 302 and 303, a distance of 294.92 feet to the point of beginning.

It is understood that the intention of the grantee herein is to construct and maintain on the lands hereby conveyed in fee, a

State highway and appurtenances thereto.

It is further understood that the remaining property of the grantor will abut upon and have access to a service road which will be separated from the main thoroughfare, with openings between said service road and said main thoroughfare only at such points as may be established by the State Highway Enginee.

Accepted by State of California Nov. 1, 1939 Copied by G. CowanNov. 14, 1939; compared by Stephens.

PLATTED ON INDEX MAP NO.

8 BY High Ou

PLATTED ON CADASTRAL MAP NO.

BY

PLATTED ON ASSESSOR'S BOOK NO. 449 BY J. Wilson 3-18-40

CHECKED BY Kallonchecross REFERENCED BY Rockhold 1-2-40

Recorded in Book 17023 Page 107 Official Records Nov. 8, 1939

Southern California Gas Company

State of California Grantee:

Nature of Conveyence: Quitclaim Deed October 19, 1939 Date of Conveyance:

C.S.B-1515-3

\$1.00 Consideration:

Granted for:

Description:

Public Road and Highway Purposes

This strip of land 25 feet wide, being the West 25 feet of Lot 370 of Tract No. 1000, as shown on map thereof recorded in Book 19 at pages 1 to 34 of Maps, in the office of the County Recorder of said Los Angeles County.

Southern California Gas Company hereby expressly reserves unto itself, its successors and assigns, all rights and privileges in the land crossed by the above described proposed roadway granted in the following easements:

(a)

That certain right of way granted by Ludwig G. B. Erb and Emma Erb to Southern California Gas Company dated May 27,

Emma Mrb to Southern California Gas Company dated May 27, 1929, and recorded July 2, 1929, in Book 9189, Page 390, Official Records Los Angeles County.

(b) That certain right of way granted by California Bank, a corporation, to Southern California Gas Company dated September 4, 1936, and recorded September 19, 1936, in Book 14423, Page 36, Official Records Los Angeles County. Accepted by State of California Mov. 1, 1939; Compared by Stephens.

PLATTED ON INDEX MAP NO.

55 BY Hyde 3-7-40

PLATTED ON CADASTRAL MAP NO.

BY

PLATTED ON ASSESSOR'S BOOK NO.

OK BY

CHECKED BY Juil ball

CROSS REFERENCED BY Rockhold 12-27-39

Recorded in Book 16994 Page 218 Official Records Nov. 9, 1939

Grantor: Anton Schulz

Grantee: State of California
Nature of Conveyance: Highway Deed Date of Conveyance: November 8, 1939

C.S.B-1515-2

\$1.00 Consideration:

Granted for:

Public Highway

A strip of land 10 feet wide, being the West 10 feet of Lot 58 of Tract No. 1532, as shown on map thereof recorded in Book 22 at pages 130 and 131 of Maps, Description: in the office of the County Recorder of said Los ALSO that portion of said Lot 58 Angeles County. described as follows:

Beginning at the southeast corner of the above described 10-foot strip of land; thence Easterly along the south line of said lot, a distance of 15 feet; thence Northwesterly in a direct line to a point on the East line of said 16 foot strip of land, distant Northerly thereon, 10 feet from said southeast corner; thence Southerly, along said East line, 10 feet to said southeast corner EXCEPTING from said 16 foot strip of land the North 100 foot thence EXCEPTING from said 16 foot strip of land the North 100 feet thereof.

It is understood that the State of California may, at its option, divide said public highway by the construction of a central dividing strip and the undersigned hereby consent to same. Said right of way above described consists of 2125 square feet

more or less.

Accepted by State of California Oct. 9, 1939 Copied by G. Cowan Nov. 15, 1939; compared by Stephens.

PLATTED ON INDEX MAP NO.

55 BY Hyde 3-7-40

PLATTED ON CADASTRAL MAP NO.

BY

PLATTED ON ASSESSOR'S BOOK NO._

BY

CHECKED BY

CROSS REFERENCED BY Rockhold 12-27-39

Recorded in Book 17021 Page 115 Official Records Nov. 10, 1939

Edith M: Raeder State of California

CS B-1690

Nature of Conveyance: Grant Deed
Date of Conveyance: October 23, 1939

Sht 1

Consideration: \$1.00

Granted for:

Description:

Slopes of Fills and/or Cuts
The right and privilege to construct and maintain slopes of fills and/or cuts for the vertical and lateral support of El Paseo Street (formerly Laguna Street) upon, over and across a strip of land 3 feet wide, being the Southwesterly 3 feet of the Northwesterly 75 feet of Lot 128 of Granada Place, as per map recorded in Book 11, page 157 of Maps, in the office of the County Recorder of Los Angeles

County, California.

Accepted by State of California November 6, 1939
Copied by G. Cowan Nov. 16, 1939; compared by Stephens.

PLATTED ON INDEX MAP NO.

oh Couran 4-17-40. 8 BY A

PLATTED ON CADASTRAL MAP NO.

BY

PHATTED ONASSESSOR'S BOOK NO. 199 ok

Kinball 1-2-40 BY

Kuiball CROSS REFERENCED BY CHECKED BY Rockhold 1-2-40

Recorded in Book 16983 Page 272 Official Records Nov. 10, 1939

Grantor: Henry A. Juarez and Carmen L. Juarez Grantee: State of California

Grantee:

C.S. B-1525-3

Nature of Conveyance: Grant Deed Date of Conveyance: October 27, 1939

Consideration: \$10.00

Granted for:

State Highway
A strip of land 9.00 feet wide, being the Northerly
9.00 feet of Lot 4 in Block 15 of De Soto Heights, Description:

as per map recorded in Book 9, page 178 of Maps, records of said County.

For the considerations named above, the undersigned hereby grant to the State of California the privilege and right to extend and maintain drainage structures, extavation and embankment slopes on the land of the undersigned, not to exceed 3 feet beyond the southerly line of the parcel of land hereinabove described, also the privilege and right to plant and maintain grass, plants and/or

trees on said slopes for the protection and beautification of same. It is understood that the intention of the grantee herein is to construct and maintain on the lands hereby conveyed in fee, a

State highway and appurtenances thereto.

It is further understood that the remaining property of the grantors will abut upon and have access to a service road which will be separated from the main thoroughfare, with openings between said service road and said main thoroughfare only at such points as may be established by the State Highway Engineer.

Accepted by State of California Nov. 6, 1939

Conied by G. Cowen Nov. 16, 1939 Copied by G. Cowan Nov. 16, 1939; compared by Stephens.

7 BY Hyde 1-17-40 PLATTED ON INDEX MAP NO.

PLATTED ON CADASTRAL MAP. NO. 1328229 BY H.W. Kohn 8-23-40

BY L PLATTED ON ASSESSOR'S BOOK NO.

CHECKED BY lumball CROSS REFERENCED BY Rockhold 12-27-39

Recorded in Book 16965 Page 289 Official Records Nov. 10, 1939

Grantor: C. A. Rupp Grantee: State of California Nature of Conveyance: Grant Deed Date of Conveyance: October 26, 1939

\$10.00 Consideration:

Granted for:

Description: That portion of Lot 8 in Block 1 of Cornwell and Green Subdivision of the City View Tract, as per map recorded in Book 15, page 41 of Miscellaneous Records of said County, included within the following described boundary lines:

C.S.B-1525-2

Beginning at the most northerly corner of said Lot; thence Southeasterly along the northeasterly line of said Lot to the most Easterly corner of said Lot; thence Southwesterly along the southeasterly line of said Lot, a distance of 47.42 feet; thence Westerly in a direct line to a point in the northwesterly line of said Lot distant southwesterly thereon 59.81 feet from the said point of beginning; thence Northeasterly along said northwesterly line, 59.81 feet to the point of beginning; together with all rights of ingress and egress over or across the southerly boundary line (and the westerly prolongation thereof) of the land hereby conveyed, to or from the remaining portion of said Lot and that portion of St. Louis Place lying southerly of said westerly prolongation of said southerly boundary line. long ation of said southerly boundary line.

Subject to easements and reservations of record.

And further, the undersigned grantor hereby consents to the abandonment and vacation of that portion of St. Louis Place abutting grantor's property on the west, and hereby waives any and all claim to compensation for damage by reason of such abandonment and vacation.

Accepted by State of California Nov. 6, 1939 Copied by G. Cowan Nov. 16, 1939; compared by Stephens.

PLATTED ON INDEX MAP NO.

7 BY Hyde 1-17-40

PLATTED ON CADASTRAL MAP NO.

PLATTED ON ASSESSOR'S BOOK NO. __/O BY J. W/Son 1-2-40

(Muhall CROSS REFERENCED BY Rockhold 12-27-39 CHECKED BY

Recorded in Book 16999 Page 196 Official Records Nov. 10, 1939

Martha E. Turkle

Grantee: Whittier City School District of Los Angeles County
Nature of Conveyance: Grant Deed
Date of Conveyance: September 16, 1939

\$10.00 Consideration:

Granted for: Description:

That portion of Lot 12 in Block "C" of the Pickering Land and Water Company's Subdivision of the John M. Thomas Ranch, in the City of Whittier, County of Los Angeles, State of California, as per map recorded in Book 57 Base 97 Missellersons Beauty of the in Book 53 Page 87, Miscellaneous Records of the said County (being a reversion to acreage of Dr. C. N. Harlan's Subdivision) as per map recorded in Book 23, Page 81 of said Miscellaneous Records, described as follows:

Beginning at the Southwest corner of said Lot 12, in Block "C", as shown on said first mentioned map; thence East 140 feet; thence North 52 feet; thence West 140 feet to the East line of Pickering Avenue; thence South along said East line to the point of beginning.

General and special county and city taxes for Subject to:

the fiscal year 1939-1940.

This deed is made, executed and delivered, by the grantor, in accordance with the provisions of that certain decree of the Superior Court of the State of Californias in and for the County of Los Angeles, duly given and made on the 22nd day of November, 1934, it being necessary for the comfortable support of the grantor and the preservation of the estate referred to in said decree that the property herein above described be sold and disposed of by the grantor at this time.
Accepted by Board of Trustees of Whittier City School District Sept. 27, 1939 Copied by G. Cowan Nov. 17, 1939; compared by Stephens.

PLATTED ON INDEX MAP NO. 37%

BY H.B.R.

PLATTED ON CADASTRAL MAP NO.

PLATTED ON ASSESSOR'S BOOK NO. /38

Byo hight

CHECKED BY Kindrall

_CROSS REFERENCED BY Rockhold 12-27-39

Recorded in Book 16997 Page 238 Official Records Nov. 14, 1939

Ralph A. Chase Grantor:

Grantee: County of Los Angeles
Nature of Conveyance: Easement
Date of Conveyance: October 31, 1939

COMPLETE AS TO SIGNATURES

Consideration: \$150.00

Granted for: East Compton Creek No. 1

Road District: Search No. 1 - 1

C.S. B-1177-1

C. S. Map No. Description:

That portion of the San Antonio Rancho, as shown on map recorded in Book 1, page 389, of Patents, records of the County of Los Angeles, within the following described boundaries:

Beginning at the intersection of a line parallel with and 5 feet southerly, measured at right angles, from the southerly line of southerly, measured at right angles, from the southerly line of Southern Avenue (formerly Stewart and Gray Road) (50 feet wide), as shown on County Surveyor's Map No. 7228, on file in the office of the Surveyor of said county, with the westerly line of Parcel 561 of the Los Angeles River Flood Control Channel as shown on County Surveyor's Map No. 8210, Sheet 2, on file in the office of said Surveyor; thence westerly along said parallel line 184.01 feet to the beginning of a curve concave to the southwest, tangent to said parallel line, and having a radius of 270 feet; thence southeasterly along said curve 204.11 feet to said westerly line; thence northerly along said westerly line 73.55 feet to the point

of beginning.

This easement is granted upon the following conditions: (1) That the grantee, upon completion of the proposed storm drain, shall, at the direction of the grantor, fill and grade that portion shall, at the direction of the grantor, fill and grade that portion of the land of said grantor, bounded northerly by Southern Avenue, easterly by the embankment of the Los Angeles River and spur track of the Los Angeles County Flood Control District, and southwesterly by the Los Angeles and Salt Lake Railroad Right of Way, to a level not exceeding 3 feet above the present level of said land;

(2) That the grantee shall, if the grantor so requests, fill and grade said land in excess of said 3 feet, provided there be earth available for such purpose within practicable hauling distance of said land

said land.

Description approved 11-1-39 by F. S. Dodds, Deputy Form approved by W. B. McKesson, Deputy
Accepted by Bd. of Sup. 11-8-39; Min.Vol.254, Page Copied by G. Cowan Nov. 20, 1939; compared by Stephens.

PLATTED ON INDEX MAP NO.

704 BY H.B.R.

PLATTED ON CADASTRAL MAP NO.

PLATTED ON ASSESSOR'S BOOK NO. 424

BY Moore 2-20-40

CHECKED BY Kuntal CROSS REFERENCED BY Rockhold 12-12-39

Recorded in Book 17039 Page 145 Official Records Nov. 17, 1939

C.S.B-1515-3

Grantor: Marian Holmes Grantee: State of California Nature of Conveyance: Quitclaim of Easement

October 17, 1939 Date of Conveyance:

Consideration: \$1.00

Public Highway Granted for:

Description: An easement for public highway purposes upon, over and across all that certain real property, lying and being in the City of Los Angeles, County of bs Angeles, State of California, and particularly described as follows, to wit:

A strip of land 25 feet wide, being the West 25 feet of the North 1/2 of Lot 367 of Tract No. 1000, shown on map thereof recorded in Book 19 at pages 1 to 34 inclusive, of Maps, in the office of the County Recorder of said Los Angeles County.

It is understood that the State of California may, at its option, divide said public highway by the construction of a central divi-

ding strip and the undersigned hereby consents to same.

It is understood that the undersigned grantor grants only that portion of the above described strip of land which is included within land owned by said grantor or in which said grantor is interested.

Accepted by State of California Oct. 23, 1939 Copied by G. Cowan Nov. 24, 1939; compared by Stephens.

PLATTED ON INDEX MAP NO. _

55 BY Hyde 3-7-40

PLATTED ON CADASTRAL MAP NO.

BY

PLATTED ON ASSESSOR'S BOOK NO. 67/ BY Moore 2-1-40

Numbel _ CROSS REFERENCED BY Rockhold 12-27-39 CHECKED BY