Recorded in Book 18213 Page 126 Official Records Mar. 31, 1941 Grantor: Fred Pfarrer and Clara Pfarrer Grantee: LOS ANGELES CITY HIGH SCHOOL DISTRICT OF LOS ANGELES COUNTY Nature of Conveyance: Grant Deed Date of Conveyance: Mar. 11, 1941 Consideration: \$10.00 Granted for: Description: Lot 7 of Tract No. 7495, as per map recorded in Book 96 Page 42 Of Maps in the office of the County Recorder of said County. Accepted by Bd. of Ed. of L.A.City High School Dist. cf L.A.County March 24, 1941 Copied by Fielding Apr. 10, 1941; compared by Stephens. PLATTED ON INDEX MAP NO. 8th ΒY H.B.R. PLATTED ON CADASTRAL MAP NO. ΒY PLATTED ON ASSESSOR'S BOOK NO. ΒY CHECKED BY H. M. KIMBALL CROSS REFERENCED BY Houston 5-1-41

Recorded in Book 18229 Page 168 Official Records Mar. 31, 1941 THE PEOPLE OF THE STATE OF CALIFORNIA, acting by and through the Department of Public Works, Plaintiff, vs.

SOUTHERN PACIFIC RAILROAD COMPANY, A corporation, et al.

Defendants.) NOW, THEREFORE, IT IS HEREBY ORDERED, ADJUDGED AND DECREED that the following described parcel of land be and it is hereby condemned to the use of the plaintiff for the purposes set forth in said complaint, to wit: for a State highway, said land being situated in the County of Los Angeles, State of California, and described as follows, to wit: <u>PARCEL 1</u>: That portion of the Rancho San Vicente Y

Santa Monica as per map recorded in Book 3, pages 30 and 31 of Patents, records of Los Angeles County, included within the following described boundaries:

Beginning at the most northerly corner of Lot 1 in Block 24 of Gird's Pacific Garden Tract, as shown on map recorded in Book 12, page 147, of Maps, records of Los Angeles County; thence Northwesterly, along the northeasterly line of Lot "A" and along the northeasterly line of Lots 4 and 3 in Block 23 of said Tract, a distance of 110 feet to the intersection thereof with a line parallel with and distant 5 feet northwesterly measured at right angles from the southeasterly line of said Lot 3; thence Northeasterly along the northeasterly prolongation of said parallel line, a distance of 40 feet, to the southwesterly line of Sepulveda Boulevard, (formerly Military Avenue) 60 feet wide, as shown on map of Tract No. 5609 recorded in Book 60, pages 34 to 36 inclusive, of Maps, records of Los Angeles County; thence Southeasterly along said southwesterly line of Sepulveda Boulevard, a distance of 110 feet, to the intersection thereof with the northeasterly prolongation of the northwesterly line of said Lot 1 in Block 24 of said Gird's Pacific Garden Tract;

E-47

C.F. 2/00

thence Southwesterly, along said northeasterly prolongation, a distance of 40 feet to the point of beginning.

Containing 4400 square feet. AND IT IS FURTHER ORDERED, ADJUDGED AND DECREED that the defendant Southern Pacific Railroad Comapny, a corporation, its successors and assigns, be and they are hereby entitled to a reservation in and to the above-described property for the purpose of constructing, maintaining and operating its pre-sent and additional railroad tracks, adjuncts and appurtenances upon said land.

AND IT IS FURTHER ORDERED that a copy of this order and judgment be filed in the office of the County Recorder of the County of Los Angeles, State of California, and thereupon the property hereinbefore described and the title thereto shall vest in the plaintiff.

The purpose of this condemnation is for the use of the People of the State of California and the public, as a right of way for a State Highway. DATED: This 18th day of March, 1941.

B. REY SCHAUER Presiding Judge of the Superior Court. Copied by Fielding Apr. 10, 1941; compared by Stephens.

PLATTED ON INDEX MAP NO. \_\_ \_\_\_\_\_ 21 BY E.L.Stimple 6-17-41 PLATTED ON CADASTRAL MAP NO. BY BY Kunball 3-13-42 PLATTED ON ASSESSOR'S BOOK NO. 274 Simball cross referenced by Houston 5-1-41 CHECKED BY

Recorded in Book 18262 Page 358 Official Records Mar. 31, 1941 Grantor: CITIZENS NATIONAL TRUST & SAVINGS BANK OF LOS ANGELES Grantee: STATE OF CALIFORNIA

Nature of Conveyance: Grant De	ed
Date of Conveyance: Mar. 7, 19	41
Consideration: \$10.00	
Granted for: Freeway	

C.F. 2/45 C.S.B-1657

Description: Lots 48, 49 and 50 of Dayton Avenue Home Tract, as per map recorded in Book 7, page 69 of Maps, in the office of the County Recorder of said County. Subject to an easement for public street purposes upon, over and across a portion of said Lot 50, described in decree in Case No. 256421 in the Superior Court, in and for the County of Los Angeles.

Subject to reservations and restrictions of record. This conveyance is made for purposes of a freeway and, for the considerations named above, the grantor hereby grants to the grantee all rights of ingress to or egress from grantor's remaining property, to or from said freeway. This deed is executed and delivered subject to the

condition that the Grantor is not liable to the Grantee for any warranty of the condition of the title of the land conveyed. (Other conditions not copied.)

Accepted by State of California Mar. 20, 1941 Copied by Fielding Apr. 10, 1941; compared by Stephens.

8 BY Hyde 10-28-41 PLATTED ON INDEX MAP NO. PLATTED ON CADASTRAL MAP NO. ΒY BY Atkins 3-17-42 PLATTED ON ASSESSOR'S BOOK NO.6/0 CHECKED BY H. M. KIMBALL CROSS REFERENCED BY Houston 5-1-41 Recorded in Book 18344 Page 9 Official Records Mar. 31, 1941 Grantor: Roy E. Thomas and Mary Margaret Thomas

Grantee: STATE OF CALIFORNIA

Į.

Nature of Conveyance: Deed--Highway Date of Conveyance: Dec. 9, 1940 Consideration: \$1.00

Granted for: <u>Public Highway Purposes</u> Description: A strip of land 25 feet wide, being the Easterly . 25 feet of that portion of Lot 1 of Tract No. 2400, as per map recorded in Book 25, page 56 of Maps, in the office of the County Recorder of said County, described in deed to Roy E. Thomas et ux recorded in Book 15451, page 395 of Official Records of said County.

C.S.B-1551-1

For the considerations named above, the undersigned hereby grant to the State of California the privilege and right to extend and maintain drainage structures, 1 to 1 excavation slopes and 1-1/2 to 1 embankment slopes on the land of the undersigned, beyond the limits of the above described strip of land, where required for the construction and maintenance of a 100-foot width of/roadbed; also the privilege and right to plant and maintain grass, plants and/or trees on said slopes for the protection and beautification of same. Accepted by State of California Mar. 7, 1941

Copied by Fielding Apr. 10, 1941; compared by Stephens.

PLATTED ON INDEX MAP NO. \_\_\_\_\_ 36 BY Hyde 5-13-41 PLATTED ON CADASTRAL MAP NO. \_ ΒY PLATTED ON ASSESSOR'S BOOK NO. 118 BY Alking 5-9-41 CHECKED BY H. M. KIMBALL CROSS REFERENCED BY Houston 5-1-41

Entered on Certificate No. V-26 Feb. 8, 1941 Document No. 3316-J Grantor: John C. Delhousaye and Viviéan M. Delhousaye Grantee: BURBANK UNIFIED SCHOOL DISTRICT OF LOS ANGELES COUNTY Nature of Conveyance: Grant Deed Date of Conveyance: Dec. 30, 1940 Consideration: \$10.00 Granted for: Description: Lot 6 in Tract 11599 as per map recorded in Book 212 Page 44 of Maps, in the Office of the County Recorder of said County. SUBJECT TO: Covenants, conditions, restrictions, reservations, rights, rights of way, and easements now of re-

cord, if any. Accepted by Burbank Unified School Dist. of L.A.Co. 1-8-41 Copied by Fielding Apr. 14, 1941; compared by Stephens.

PLATTED ON INDEX MAP NO. 40 °K BY H.B.R.

PLATTED ON CADASTRAL MAP NO. 172 B/87 BY H.W. 8.20-41

BY Kinball 5-15-41 PLATTED ON ASSESSOR'S BOOK NO. 760

CHECKED BY Kimball CROSS REFERENCED BY Houston 5-1-41

3

Entered on Certificate No. HY-73209 Feb. 8, 1941 Document No. 3348-J Grantor: Etta L. DeGarmo Grantee: <u>COUNTY OF LOS ANGELES</u> Nature of Conveyance: Road Deed Date of Conveyance: Dec. 30, 1940 Consideration: Granted for: BESSIE AVENUE CUlter L. we want is a UKING 103 Road District: Search No. 1-1 C. S. Map No. Description: That portion of Lot 4 of F. W. Gibson's Tract as shown on map recorded in Book 15, page 39, of Miscellaneous Records, in the office of the Recorder of the County of Los Angeles, within the following described boundaries: Beginning at the northeasterly corner of said lot; thence southerly along the easterly line of said lot to the southerly line of the northerly 50 feet of said lot; thence westerly along said southerly line 212.91 feet to the begin-ning of a curve concave to the southeast and having a radius of 15 feet; said curve being tangent to said southerly line and tangent to the easterly line of the westerly 30 feet of Parcel 10, Block B, as shown on map in book 40, page 49, of Record of Surveys, on file in the office of said recorder; thence southwesterly along said curve 24.49 feet to said last mentioned easterly line; thence northerly along said last mentioned line to the northerly line of said Lot 4; thence easterly in a direct line to the point of beginning. to be known as BESSIE AVENUE. Description approved 1-22-41 by Haskell, Dep. Co. Surveyor Form approved by McKesson, Dep. Co. Counsel Accepted by Bd. of Sup. 2-4-41; Min. Vol. 265, Page -Copied by Fielding Apr. 14, 1941; compared by Stephens. 44 BY 1.H. Brown 5-7-41 PLATTED ON INDEX MAP NO. \_

PLATTED ON CADASTRAL MAP NO. 141 B 269 BY DeLancey 11-21-41 PLATTED ON ASSESSOR'S BOOK NO. 727 BV Hubbard 5-19-41 CHECKED BY \_\_\_\_\_\_ KIMBALL \_\_CROSS REFERENCED BY L. WILLIS 5-14-41

Entered on Certificate No. HY-73209 Feb. 17, 1941 Document No. 3841-J Grantor: Etta L. DeGarmo Grantee: COUNTY OF LOS ANGELES Nature of Conveyance: Road Deed Date of Conveyance: Dec. 30, 1940 COMPLETE AS TO SIGNATURES Consideration: Granted for: ROSE STREET Road District: 103 Search No. 5-1 C. S. Map No. Description: That portion of Lot 4 of F. W. Gibson's Tract, as shown on map recorded in Book 15, page 39, of Miscellaneous Records, in the office of the Recorder of the County of Los Angeles, within the following described boundary lines: Beginning at the southeasterly corner of Parcel 1, Block B, as shown on map in Book 40, page 49, of Record of Surveys, on file in the office of said Recorder; thence northerly along the easterly line of said parcel to the northerly line of the southerly 25 feet of said parcel; thence westerly along said northerly 23.43 feet to the beginning of a curve concave to the northeast, tangent to said northerly line and tangent to the easterly line of the westerly 30 feet of said Parcel 1, and having a radius of 15 feet; thence northwesterly along said curve 23.57 feet to said last mentioned easterly line; thence southerly along said last mentioned line, and southerly along the easterly line of the westerly 30 feet of Parcel 12, Block A, as shown on said last mentioned map, to the beginning of a curve concave to the southeast, tangent to said last mentioned easterly line, and tangent to the southerly line of the northerly 25 feet of said last mentioned parcel, and having a radius of 15 feet; thence northeasterly along said last mentioned curve 23.56 feet to said southerly line; thence easterly along said last mentioned  $\frac{1-i}{1}$  nete-the line to the easterly line of said last mentioned  $\frac{1-i}{1}$  nete-the line to the easterly line of said last mentioned parcel; thence northerly in a direct line to the point of beginning. To be known as ROSE STREET.

Description approved 1/28-41 by Haskell, Dep. Co. Surveyor Form approved by McKesson, Dep. Co. Counsel Accepted by Bd. of Sup. 2-11-41; Min. Vol. 265--Page -Copied by Fielding Apr. 14, 1941; compared by Stephens.

PLATTED ON INDEX MAP NO. 44 BY VH. Brown 5-7-41 PLATTED ON CADASTRAL MAP NO. 141 B 269 BY Delancey 11-21-41 PLATTED ON ASSESSOR'S BOOK NO. BY CHECKED BY H. M. KIMBALL CROSS REFERENCED BY L. Willis 5-14-41

Entered on Certificate No. KU-95652 Feb. 10, 1941 Document No. 3365-J Grantor: Winston F. Stoody and Virginia J. Stoody Grantee: <u>STATE OF CALIFORNIA</u> Nature of Conveyance: Quitclaim Deed C.S.B-/652 Date of Conveyance: Jan. 14, 1941 Consideration: \$1.00

Granted for: Highway Purposes

Description: ...an easement for highway purposes in all that certain real property, e lying and being in the County of Los Angeles, State of California, and particularly described as follows, to wit: That portion of Lot 21 of Cohn's Partition of Lots

That portion of Lot 21 of Cohn's Partition of Lots 26, 27, 29 and 32 of the land shown on a map made by a decree of the Superior Court, Case No. 20613, as per map recorded in Book 60, pages 3 and 4 of Miscellaneous Records of said County, described as-fellews in Certificate of Title No. KU-95652 filed in the office of the Registrar of Titles of Los Angeles County, included within a strip of land 80 feet wide, lying 40 feet on each side of the following described center line:

Beginning at a pertien point in the center line of Workman Mill Road, as shown on map of Cohn's Partition, recorded in Book 60, pages 3 and 4 of Miscellaneous Records of said County, said point being distant along said center line and the prolongation thereof, S. 39° 11' 50" W., 654.38 feet from the southwesterly line of Lot 34, as per map of the partition of the Rancho Paso de Bartolo, recorded in Book 999, pages 81 to 93 inclusive, of Deeds, records of said County; thence from said point of beginning, Northeasterly along a curve concave southeasterly, tangent to said center line, and having a radius of 1300 feet, through an angle of 26°

E-47

20' 50", an arc distance of 597.80 feet; thence tangent N. 65° 32' 40" E., 186.67 feet; thence Northeasterly along a curve concave northwesterly, tangent to the last described course, and having a radius 1 of 1500 feet, through an angle of 18° 37' 50", an arc distance of 487.75 feet to the point of tangency of said curve with the center line of that portion of Workman Mill Road adjoining the northwesterly line of Lot "T" of Tract No. 2712, as per map recorded in Book 31, page 43 of Maps, records of said County; said point of tangency being distant along said last mentioned center line N. 46° 54' 50" E., 559.05 feet from said southwesterly line of Lot 34; thence tangent along said last mentioned center line, N. 46° 54' 50" E., 1200 feet.

For the considerations named above, the undersigned hereby consent to the construction and maintenance by the State of California of 1 to 1 excavation slopes, 1-1/2 to 1 embankment slopes and the extension and maintenance of drainage structures upon the land herein described in which the undersigned are interested, beyond the limits of the above described portion of land, where required for the construction and maintenance of an 80-foot width of roadbed; also the privilege and right to plant and maintain grass, plants and for trees on said slopes for the protection and beautification of same.

Accepted by State of California Jan. 22, 1941 Copied by Fielding Apr. 14, 1941; compared by Stephens.

PLATTED ON INDEX MAP NO. \_\_\_\_\_ 37 BY E.L.Stimple 7-7.41 PLATTED ON CADASTRAL MAP NO. \_\_\_\_\_ BY PLATTED ON ASSESSOR'S BOOK NO. 849 or BY Kinball 5-14-44

CHECKED BY Simbalf CROSS REFERENCED BY Houston 5-1-41

Entered on Certificate No. HY-73209, J-39, M-94, G-55, LA-97278 Document No. 3842-J February 17, 1941 Grantor: Edward J. Edwards, Wanda N. Edwards, Clair E. Graham, Eunice M. Graham, Earl H. Welch, and Etta L. DeGarmo Grantee: COUNTY OF LOS ANGELES Nature of Conveyance: Road Deed Date of Conveyance: Jan. 2, 1941 CONCLERE 15 Consideration: Granted for: <u>ROWLAND AVENUE</u> Road District: 103 Search No. 2-2,-3 C. S. Map No. Description: That portion of Lot 4 of F. W. Gibson's Tract, as shown on map recorded in Book 15, page 39, of Miscellaneous Records, in the office of the Recorder of the County of Los Angeles, which lies within the westerly 30 feet of Blocks A and B, as shown on map in Book 40, page 49, of Record of Surveys, on file in the office of said Recorder. To be known as ROWLAND AVENUE. Description approved 1-29-41 by Haskell, dep. Co. Surveyor Form approved by McKesson, Dep.Co. Counsel Accepted by Bd. of Sup. 2-11-41; Min. Vol. 265, Page -Copied by Fielding Apr. 14, 1941; compared by Stephens. PLATTED ON INDEX MAP NO. 44BY V.H. Brown 5-7-41

PLATTED ON CADASTRAL MAP NO. 141 B 269BYDelancey 11-21-41PLATTED ON ASSESSOR'S BOOK NO.BYCHECKED BY H. M. KIMBALLCROSS REFERENCED BYL. Willis 5-23-41

Recorded in Book 18314 Page 126 Official Records Apr. 3, 1941 Grantor: COUNTY OF LOS ANGELES Grantee: <u>James Sagor and Ida Sagor</u> Nature of Conveyance: Grant Deed Date of Conveyance: Apr. 16, 1940 Consideration: \$1050 Granted for:

Description: Lots 6 and 7, Block 1, Porter Land & Water Com-pany's Resurvey of the Town of San Fernando, as shown on map recorded in Book 34, pages 65 and 66, of Miscellaneous Records, records

of the County of Los Angeles.

Subject to conditions, restrictions, reservations and rights of way of record, if any. Copied by Fielding Apr. 14, 1941; compared by Stephens.

PLATTED ON INDEX MAP NO. 53 \*\* BY H.B.R.

PLATTED ON CADASTRAL MAP NO. BY

PLATTED ON ASSESSOR'S BOOK NO. 129 629 BY Kimball 2-27-42

CHECKED BY M KIMBALL CROSS REFERENCED BY Houston 5-1-41

Recorded in Book 18292 Page 258 Official Record Apr. 3, 1941 IN THE DISTRICT COURT OF THE UNITED STATES IN AND FOR THE SOUTHERN DISTRICT OF CALIFORNIA CENTRAL DIVISION

UNITED STATES OF AMERICA,

Plaintiff,	) No. 453-Y Civil
VS.	AMENDED FINAL JUDGMENT AND
CERTAIN PARCELS OF LAND IN	DECREE IN CONDEMNATION
THE COUNTY OF KERN, STATE OF	) (Per Stipulation)
CALIFORNIA, etc., et al.,	(As to Parcel 7 Only)
Defendants.	C.S.B-1568
סיירוסה עבידים די די די	

••••IT IS HEREBY ORDERED, ADJUDGED AND DECREED as follows:

That the sum of \$2225.00 constitutes a fair, just and adequate compensation and award of damages for the condemnation and taking of said Parcel 7 by Plaintiff, and that said sum of \$2225.00 shall be paid to defendant Cora A. Bigelow out of the sum now on deposit with the Clerk in

the registry of this Court, as follows: That the Clerk of this Court, upon receiving no-tice from plaintiff by and through the United States Attorney for the Southern District of California that the Title Insurance and Trust Company, a corporation, is ready to execute and deliver to the United States of America a final certificate of title to said Parcel 7showing title to same vested in the United States in fee simple absolute, free and clear and discharged from all liens, encumbrances, charges, restrictions and covenants whatsoever, including taxes and assessments appearing of record as having accrued against such real property to the date when such title vested in the United States, shall pay to Cora A. Bigelow the sum of \$2225.00, or such sum as shall remain after the payment of any unpaid taxes, it being further ordered that if it shall be ascertained that there is an amount of unpaid taxes against said parcel of land the clerk of this court shall pay said amount to the County Tax Collector out of the amount now on deposit.

The real property hereinabove referred to as Parcel 7 is that certain piece or parcel of real property situated and located in the County of Los Angeles, State of California, and more particularly described as:

E-47

The Northwest quarter of Section 2 in Township 8 North, Range 9 West, S.B.B.M. IT IS FURTHER ORDERED that that certain Final Judgment and Decree in Condemnation in this action entered July 31, 1940, in Civil Order Book 3, at page 438 in the of-July 31, 1940, in Civil Order Book 3, at page 438 in the of-fice of the Clerk of the United States District Court for the Southern District of California, be vacated and set aside and this amended judgment and decree be entered in lieu thereof. MARCH 19th, 1941. Dated: LEON R. YANKEWICH United States District Judge. Copied by Fielding Apr. 15, 1941; compared by Stephens. PLATTED ON INDEX MAP NO. \_\_\_\_\_ 68 BY Booth - 10 - 27-41 PLATTED ON CADASTRAL MAP NO. \_ BY PLATTED ON ASSESSOR'S BOOK NO. \_\_\_\_ 485 of BY Strandword 3-30.42 CHECKED BY CARL M. STRANGED CROSS REFERENCED BY Houston 5-1-41 Recorded in Book 18320 Page 86 Official Records Apr. 3, 1941 Grantor: CITY OF HAWTHORNE, a Municipal Corporation Grantee: <u>HAWTHORNE SCHOOL DISTRICT OF LOS ANGELES COUNTY</u> Nature of Conveyance: Quitclaim Deed Date of Conveyance: Nov. 25, 1940 Consideration: \$10.00 Granted for: Description: North 63 feet of Lot 11, Block B, (Except East-erly 20 feet thereof reserved for street purposes), Tract No. 3044, as per map recorded in Book 29, Page 49 of Maps, Records of Los Angeles County. This property is conveyed free from all general taxes and free from all assessments levied to secure the payment of Bonds issued under the Improvement Bond Act of 1915. Accepted by Hawthorne School Dist. of L. A. County 3-27-41 Copied by Fielding Apr. 15, 1941; compared by Stephens. PLATTED ON INDEX MAP NO. 25 4 BY H.B.R. PLATTED ON CADASTRAL MAP NO. ΒY ight PLATTED ON ASSESSOR'S BOOK NO. 488 BY. V-0-41 CHECKED BY H. M. KIMBALL CROSS REFERENCED BY Houston 5-1-41 Recorded in Book 18276 Page 361 Official Records Apr. 4, 1941 Grantor: Camillo Cereghino and Marie Louise Cereghino Grantee: CULVER CITY SCHOOL DISTRICT OF LOS ANGELES COUNTY Nature of Conveyance: Grant Deed Date of Conveyance: Jan. 24, 1941 Consideration: \$10.00 Granted for: Description: The Easterly 10 feet of Lot 13 in Block 22 of Tract 1775, as per map recorded in Book 21 Pages 190 and 191 of Maps, in the office of the County Recorder of said County. Accepted by Culver City School Dist. of L. A. County 4-3-41 Copied by Fielding Apr. 15, 1941; compared by Stephens.

BY H.B.C. PLATTED ON INDEX MAP NO. 2304 PLATTED ON CADASTRAL MAP NO. ΒY BY Smight J=J-41 PLATTED ON ASSESSOR'S BOOK NO. 369 CHECKED BY H. M. KIMBALL CROSS REFERENCED BY Houston 5-1-41 Recorded in Book 18292 Page 278 Official Records Apr. 4, 1941 Grantor: John Mish and Mary Mish Grantee: <u>STATE OF CALIFORNIA</u> Nature of Conveyance: Deed--Highway C.S.B-1676 Date of Conveyance: Sept. 25, 1940 Consideration: \$1.00 Granted for: <u>Public Highway Purposes</u> Description: A strip of land 10 feet wide, being the Easterly 10 feet of Lots 27 and 28 of Tract No. 223, as per map recorded in Book 13, page 193, of Maps, records of Los Angeles County. Accepted by State of California Oct. 10, 1940 Copied by Fielding Apr. 15, 1941; compared by Stephens. PLATTED ON INDEX MAP NO. 25 BY Stimple 4-30-41 PLATTED ON CADASTRAL MAP NO. BY 188 BY Atkins 5-2-41 PLATTED ON ASSESSOR'S BOOK NO. CHECKED BY H. M. KIMBALL CROSS REFERENCED BY Houston 5-1-41 Recorded in Book 18283 Page 333 Official Records Apr. 4, 1941 Grantor: Deed-- John Mish and Mary Mish Grantee: <u>STATE OF CALIFORNIA</u> Nature of Conveyance: Deed--Highway C.S.B-1676 Date of Conveyance: Sept. 25, 1940 Consideration: \$1.00 Granted for: <u>Public Highway Purposes</u> Description: A strip of land 10 feet wide, being the Easterly 10 feet of Lot 1 in Block C of Redondo Hermosa Tract, as per map recorded in Book 7, page 151 of Maps, records of Los Angeles County. Accepted by State of Californiasetp Sept. 26, 1940 Copied by Fielding Apr. 15, 1941; compared by Stephens. 25 BY Stimple 4-30-41 PLATTED ON INDEX MAP NO. PLATTED ON CADASTRAL MAP NO. BY PLATTED ON ASSESSOR'S BOOK NO. BY CHECKED BY H. M. KIMBALL CROSS REFERENCED BY Houston 5-2-41 Recorded in Book 18336 Page 101 Official Records Apr. 4, 1941 Grantor: Marie T. Madden Grantee: <u>COUNTY OF LOS ANGELES</u> Nature of Conveyance: Road Deed Date of Conveyance: Feb. 3, 1941 Consideration: E-47

Granted for: ALAMEDA STREET Road District: 409 Search No. 25-18 & -19 C. S. Map No. Description: The easterly 31 feet of Lots 7 and 8, Block L, Watts Park Tract, as shown on map recorded in Book 8, page 70, of Maps, records of the County of Los Angeles. To be known as ALAMEDA STREET. of Los Angeles. To be known as ALAMEDA STREE Description approved 3-10-41 by Haskell, Dep. Co. Surveyor Form approved by McKesson, Dep. Co. Counsel Accepted by Bd. of Sup. 3-25-41; Min. Vol. 266, Page -Copied by Fielding Apr. 15, 1941; compared by Stephens. PLATTED ON INDEX MAP NO. 26 BY 1. H. Brown 5-12-41 PLATTED ON CADASTRAL MAP NO. 8782/7 BY DeLancey 6-12-41 PLATTED ON ASSESSOR'S BOOK NO. 890BY Atkins 5-7-41 CHECKED BY M. M. KIMBALL CROSS REFERENCED BY L. Willis 6-3-41 Recorded in Book 18347 Page 36 Official Records Apr. 4, 1941 Grantor: Alex Mecredy Grantee: <u>COUNTY OF LOS ANGELES</u> Nature of Conveyance: Road Deed Date of Conveyance: Jan. 21, 1941 Consideration: Granted for: 11 110TH STREET WEST Road District: 508 Search No. 1-31 C. S. Map No. **Delify** *Met Shows* Description: A strip of land 30 feet wide, being the westerly 30 feet of the southwest quarter of Section **df** 12, Township 7 North, Range 14 West, S.B.M. To be known as 110TH STREET WEST. Description approved 3-7-41 by Haskell, Dep. Co. Surveyor Form approved by McKesson, Dep. Co. Counsel Accepted by Bd. of Sup. 3-25-41; Min. Vol. 266, Page -Copied by Fielding Apr. 15, 1941; compared by Stephens. PLATTED ON INDEX MAP NO. 12 BY ELStimple 6-4-41 PLATTED ON CADASTRAL MAP NO. ΒY BY Might PLATTED ON ASSESSOR'S BOOK NO. 7/ CHECKED BY M. M. BARBARA CROSS REFERENCED BY L. Willis 7.22-41 Recorded in Book 18347 Page 37 Official Records Apr. 4, 1941 Grantor: Wilburn N. Hancock and Mrs. Grace E. Hancock Grantee: <u>COUNTY OF LOS ANGELES</u> Nature of Conveyance: Road Deed Date of Conveyance: Feb. 20, 1941 Consideration: COMPLETE AS TO SIGNATURES Granted for: <u>ALAMEDA STREET</u> -Road District: 409 Search No. 25-28 C. S. Map No. Description: The easterly 31 feet of Lot 7, Block &; Watts Park Tract, as shown on map recorded in Book 8, Page 70, of Maps, records of the County of Los Angeles. To be known as ALAMEDA STREET.

Description approved 3-10-41 by Haskell, Dep. Co. Surveyor Form approved by McKesson, Dep. Co. Counsel Accepted by Bd. of Sup. 3-25-41; Min. Vol. 266, Page -Copied by Fielding Apr. 15, 1941; compared by Stephens. PLATTED ON INDEX MAP NO. \_ 26 BY V.H. Brown 5-12-41 PLATTED ON CADASTRAL MAP NO. 378-7 BY 390 BY Alkins 5-7-41 PLATTED ON ASSESSOR'S BOOK NO. CHECKED BY KIMPALL CROSS REFERENCED BY L. WILL'S 6-3-4 Recorded in Book 18307 Page 175 Official Records Apr. #4, 1941 Grantor: Wilburn N. Hancock and Mrs. Grace E. Hancock Grantee: COUNTY OF LOS ANGELES C.S.B. 1498-2 Nature of Conveyance: Road Deed Date of Conveyance: Feb. 20, 1941 Consideration: COMPLETE AS TO SIGNATURES Granted for: ALAMEDA STREET Road District: 409 Search No. 25-29 C. S. M\_ap No. Description: The easterly 31 feet of Lot 8, Block S, Watts Park Tract, as shown on map recorded in Book 8, Page 70 of Maps, records of the County of Los Angeles. To be known as ALAMEDA STREET. Description approved 3-10-41 by Haskell, Dep. Co. Surveyor Form approved by McKesson, Dep. Co. Counsel Accepted by Bd. of Sup. 3-25-41; Min. Vol. 266, Page -Copied by Fielding Apr. 15, 1941; compared by Stephens. 26 BY V.H. Brown 5+2-41 PLATTED ON INDEX MAP NO. PLATTED ON CADASTRAL MAP NO. \_8782/7 BY Delancey 6-12-41 PLATTED ON ASSESSOR'S BOOK NO. BY CHECKED BY H. M. KIMBALL L. Willis 6.3.41 CROSS REFERENCED BY Recorded in Book 18294 Page 189 Official Records Apr. 4, 1941 Grantor: Wilburn N. Hancock and Mrs. Grace E. Hancock Grantee: COUNTY OF LOS ANGELES CSB -1498-2 Nature of Conveyance: Road Deed Date of Conveyance: Feb. 20, 1941 COMPLETE AS TO SIGNATURES Consideration: Granted for: <u>ALAMEDA STREET</u> Road District: 409 Search No. 25-31 C. S. Map No. Description: The easterly 31 feet of Lots 1 and 2, Block T, Watts Park Tract, as shown on map recorded in Book 8, page 70, of Maps, records of the County of Los Angeles. To be known as ALAMEDA STREET. Description approved 3-10-41 by Haskell, Dep. Co. Surveyor Form approved by McKesson, Dep. Co. Counsel. Accepted by Bd. of Sup. 3-25-41; Min. Vol. 266, Page -Copied by Fielding Apr. 15, 1941; compared by Stephens.

PLATTED ON INDEX MAP NO.

PLATTED ON CADASTRAL MAP NO. 878217 BY Delancey 6-12-41 390 BY Atkins 5-7-41 PLATTED ON ASSESSOR'S BOOK NO. CHECKED BY H. M. KIMBALL CROSS REFERENCED BY L. WIIIIS 6.3.41 Recorded in Book 18330 Page 90 Official Records Apr. 4, 1941 Grantor: Rudolph A. Schwandt and Charlotte A. Schwandt Grantee: <u>COUNTY OF LOS ANGELES</u> Nature of Conveyance: Road Deed <u>B-1158-2</u> B-1158-2 Date of Conveyance: Nov. 18, 1940 Consideration: Granted for: <u>110TH STREET WEST</u> Road District: 508 Search No. 1-32, -39 C. S. Map No. B-1158-2 Description: A strip of land 30 feet wide being the westerly 30 feet of the northwest quarter of Section 24, Township 7 North, Range 14 West, S.B.M. Also the easterly 30 feet of the northeast quarter of Section 14, said township and range. To be known as 110TH STREET WEST. Description approved 3-7-41 by Haskell, Dep. Co. Surveyor Form approved by Mckesson, Dep. Co. Counsel Accepted by Bd. of Sup. 3-25-41; Min. Vol. 266, Page -Copied by Fielding Apr. 15, 1941; compared by Stephens. PLATTED ON INDEX MAP NO. 72BY ELStimple 6:4:41 PLATTED ON CADASTRAL MAP NO. BY PLATTED ON ASSESSOR'S BOOK NO. 7/ BY Might CHECKED BY H. M. KIMBALL CROSS REFERENCED BY L.Willis 7.24-41 Recorded in Book 18337 Page 61 Official Records Apr. 4, 1941 Grantor: Rudolph A. Schwandt and Charlotte A. Schwandt Grantee: <u>COUNTY OF LOS ANGELES</u> Nature of Conveyance: Road Deed B-//58-2 B-1158-2 Date of Conveyance: Nov. 18, 1940 Consideration: Granted for: <u>llOth STREET WEST</u> Road District: 508 Search No. 1-33 C. S. Map no. B-1158-2 Description: A strip of land 30 feet wide, being the westerly 30 feet of the northwest quarter of Section 13, Township 7 North, Range 14 West, S.B.M. To be known as llOTH STREET WEST. Description approved 3-7-41 by Haskell, Dep. Co. Surveyor

26 BY 1. H Brown 5-12-41

Form approved by McKesson, Dep. Co. Counsel Accepted by Bd. of Sup. 3-25-41; Min. Vol. 266, Page -Copied by Fielding Apr. 14, 1941; compared by Stephens.

PLATTED	ON	INDEX MAP 1	NO. 72	ВŸ	EL.Stimple 6441
				ВY	
PLATTED	ON	ASSESSOR'S	BOOK NO. 7/	BY	Thight 5-6-41
		H. M. KIMBAC			

Recorded in Book 18303 Page 233 Official Records Apr. 4, 1941 Grantor: Rudolph A. Schwandt and Charlotte A. Schwandt Grantee: <u>COUNTY OF LOS ANGELES</u> Nature of Conveyance: Road Deed R- 1158-2 Date of Conveyance: Nov. 18, 1940 Consideration: Granted for: 110TH STREET WEST Road District: 508 Search No. 1-35 C. S. Map No. B-1158-2 Description: A strip of land 30 feet wide, being the easterly 30 feet of Section 23, Township 7 North, Range 14 West, S.B.M. To be known as 110TH STREET WEST. Description approved 3-7-41 by Haskell, Dep. Co. Surveyor Form approved by McKesson, Dep. Co. Counsel Accepted by Bd. of Sup. 3-25-41; Min. Vol. 266, Page -Copied by Fielding Apr. 15, 1941; compared by Stephens. 72 BY EL.Stimple 6441 PLATTED ON INDEX MAP NO. PLATTED ON CADASTRAL MAP NO. ΒY BY Tright 5-6-41 PLATTED ON ASSESSOR'S BOOK NO. 7/ L. Willis 7.24.41 CHECKED BY H. M. MIMBAN CROSS REFERENCED BY Recorded in Book 18213 Page 177 Official Records Apr. 4, 1941 Grantor: Otto F. Schwandt and Helen Schwandt Grantee: COUNTY OF LOS ANGELES Nature of Conveyance: Road Deed B-1158-2 Date of Conveyance: Dec. 2, 1940 Consideration: Granted for: 110TH STREET WEST COMPLETE AS TO SIGNATURES Road District: 5 Search No. 1-39 C. S. Map No. Description: The Westerly 30 feet of the northwest quarter of Section 24, Township 7 North, Range 14 West, S.B.M. To be known as 110TH STREET WEST. Description approved 3-7-41 by Haskell, Dep. Co. Surveyor Form approved by McKesson, Dep. Co. Counsel Accepted by Bd. of Sup. 3-25-41; Min. Vol. 266--Page -Copied by Fielding Apr. 15, 1941; compared by Stephens. 72 BY ELStimple 6.4.41 PLATTED ON INDEX MAP NO. PLATTED ON CADASTRAL MAP NO. BY BY Tright V-6-21 PLATTED ON ASSESSOR'S BOOK NO. \_\_\_7/ CROSS REFERENCED BY \_\_\_\_\_. Willis 7.24.41 CHECKED BY H. M. KIMBALL Recorded in Book 18258 Page 343 Official Records Apr. 4, 1941 Grantor: Dolores Johnson Carrillo Grantee: <u>COUNTY OF LOS ANGELES</u> Nature of Conveyance: Road Deed COMPLETE AS TO SIGNATURES Date of Conveyance: Feb. 11, 1941 C. S.B - 1736 Consideration: Granted for: <u>SLAUSON AVENUE</u> Road District: 101 Search No. 23-1 C. S. Map No. E-47

13

1,3

southwesterly prolongation of the northwesterly line of Lot 27, said East Laguna, and the southwesterly prolongation of the southeasterly line of Lot 26, said East Laguna. Excepting therefrom that portion thereof within Slauson Avenue as described in deed to said county recorded in Book 16987, page 142, of Official Records, in the office of the Recorder of said County. To be known as SLAUSON AV of the Recorder of said County. To be known as SLAUSON AVENUE. Description approved 3-7-41 by Haskell, Dep, Co. Surveyor Form approved by McKesson, Dep. Co. Counsel Copied by Fielding Apr. 15, 1941; compared by Stephens. (Accepted by Bd. of Sup. 3-25-41; Min. Vol. 266, Page - ) 36 BY Hyde 5-13-41 PLATTED ON INDEX MAP NO. PLATTED ON CADASTRAL MAP NO. \_\_\_\_\_\_\_B2455 BY CC.D. - 8-5-41 PLATTED ON ASSESSOR'S BOOK NO. 835 BY Hubbard 5-23-41 hunder cross referenced by L willis 4.7.42 CHECKED BY Recorded in Book 18337 Page 61 Official Records Apr. 4, 1941 Grantor: Frank T. Hines, Administrator of Veterans' Affairs, acting on behalf of the United States of America. Grantee: <u>COUNTY OF LOS ANGELES</u> Nature of Conveyance: Easement Date of Conveyance: Nov. 15, 1940 Consideration: COMPLETE AS TO SIGNATURES Granted for: <u>Sidewalk Purposes</u> Road District: 3 Search No. C. S. Map No. Description: .... in the following described property located at Veterans' Administration Facility Los Angeles, California: "The southerly ten feet of lot 1, block 23, of the subdivision of Rancho San Jose de Buenos Ayres, as shown on map recorded in book 26, pages 19 and the following, of Miscellaneous Records of the County of Los Angeles, this pro-perty being a strip of land ten feet in width abutting the north line of Wilshire Boulevard and extending between the east street line of Veteran Avenue and the west street line of Gayley Avenue. "The easement authorized by this Act shall contain the express reservation that should the land cease to be used for sidewalk purposes then all right, title, and interest therein shall immediately revert to and revest in the United States." Description approved 3-5-41 by Haskell, Dep. Co. Surveyor Form approved by McKesson, Dep. Co. Counsel Accepted by Bd. of Sup. 3-25-41; Min. Vol. 266, Page -Copied by Fielding Apr. 15, 1941; compared by Stephens. PLATTED ON INDEX MAP NO. 210k BY H.B.R. PLATTED ON CADASTRAL MAP NO. BY PLATTED ON ASSESSOR'S BOOK NO. 94 Hubbard 5-6-'41 BΥ CHECKED BY M. M. KIMBALL CROSS REFERENCED BY \_\_\_\_WIIIS 5-14-41 E-47

Description: The northeasterly 50 feet of that portion of Lot

25 of East Laguna, as shown on map filed as Exhibit "A" in Case No. B-81961 of the Superior Court of the State of California in and for the County of Los Angeles, which lies between the

Recorded in Book 18336 Page 102 Official Records Apr. 4, 1941 Grantor: SAN CAYETANO LAND AND EXPLORATION COMPANY Grantee: COUNTY OF LOS ANGELES Nature of Conveyance: Easement Date of Conveyance: Feb. 10, 1941 Consideration: CSB 1629 Granted for: <u>IMPERIAL HIGHWAY</u> Road District: 4 COMPLETE AS TO SIGNATURES Search No. 6-20 C. S. Map No. Description: The northerly 50 feet of the westerly 230 feet of the easterly 14.87 acres of lot 4 of the R. W. Poindexter's Subdivision of a portion of Section 12, Township 3 South, Range 14 West, S.B.B.& M., in the said County and State, as per map recorded in Book 59, Page 82, of the Miscellaneous Records of said County, the said northerly 50 feet being a strip of land 50 feet wide lying southerly of and adjacent to the south line of the southeast quarter of Section 1, Township 3 South, Range 14 West, S.B.B.& M. To be known as IMPERIAL HIGHWAY.

The grantor expressly reserves unto itself, its successors or assigns,

(1) All oil and mineral rights in and to said strip of land;

(2) The right and privilege without procuring a fran-(B) The right and privilege without procuring a fran-chise therefor, to construct, to operate, to maintain, to renew, in, under, over, along and across the roadway herein above described, pipe lines, telephones, telegraph, electric light and power lines, and such other structures and equip-ment as may be required by the said grantor in the conduct of the oil business. (Further conditions not copied.) Description approved 3-7-41 by Haskell, Dep. Co. Surveyor Form approved by McKesson, Dep. Co. Counsel Accepted by Bd. of Sup. 3-25-41; Min. Vol. 266, Page -Copied by Fielding Apr. 15, 1941; compared by Stephens.

PLATTED ON INDEX MAP NO. 26 BY V.H. Brown 5-12-41

PLATTED ON CADASTRAL MAP NO.

PLATTED ON ASSESSOR'S BOOK NO. 443

CHECKED BY H. M. KIMBALL

BY Might V-7-4 CROSS REFERENCED BY \_\_\_\_Willis 7.30.41

BY

Recorded in Book 18213 Page 168 Official Records Apr. 4, 1941 Grantor: SOUTHERN CALIFORNIA TELEPHONE COMPANY Grantee: <u>RECORD OWNERS</u> Nature of Conveyance: Quitclaim Deed Date of Conveyance: Nov. 15, 1940 Consideration: \$1.00 COMPLETE AS TO SIGNATURES Granted for: MABEL AVENUE Road District: 1 Search No. C. S. Map No.

Description: That certain right of way dated September 27, 1918, and recorded October 25, 1918 in Book 6738, Page 173 of Deeds, Records of Los Angeles County, California and shown, Registrar's Certi-ficate No. L-7101 in the office of the Registrar of Titles for Los Angeles County, California. Description approved 3-7-41 by Haskell, Dep. Co. Surveyor Form approved by McKesson, Dep. Co. Counsel Accepted by Bd. of Sup. 3-25-41; Min. Vol. 267, Page -Copied by Fielding Apr. 15, 1941; compared by Stephens. Platted on Incer Mar No. 37 ELStimple 7.7.41 Accourt BR BIBAR Tringfor Jon -41 135 B 265 OK. Delancey 10-2:41 E-47

Chkd, H. M. KIMBALL

Recorded in Book 18301 Page 203 Official Records Apr. 4, 1941 Grantor: Joseph P. Wasserburger, Trustee Grantee: <u>Abner H. Ferguson, of Washington, D. C., as Federal</u> <u>Housing Administrator, acting in behalf and for the</u> <u>United States of America</u> Nature of Conveyance: Trustee's Deed Jone Comercia Date of Conveyance: Mar. 18, 1941 Consideration: \$2,452.83 plus expenses of sale Granted for: Description: Lot 14 of Tract 7515 City of Los Angeles, County of Los Angeles, State of California, as per map recorded in Book 84, Page 18 of Maps, in the of-fice of the County Recorder of said County. Copied by Fielding Apr. 16, 1941; compared by Stephens. PLATTED ON INDEX MAP NO. 530k BY H.B.R. PLATTED ON CADASTRAL MAP NO. BY 564 OK PLATTED ON ASSESSOR'S BOOK NO. ΒY CROSS REFERENCED BY Houston 5-2-41 CHECKED BY \_\_\_\_\_\_ KIMBALL Recorded in Book 18338 Page 93 Official Records Apr. 5, 1941 Grantor: HUNTINGTON LAND AND IMPROVEMENT COMPANY Grantee: <u>STATE OF CALIFORNIA</u> Nature of Conveyance: Grant Deed CS B-1690 Date of Conveyance: Feb. 28, 1941 Sht 2,3 Consideration: \$10.00 Granted for: Freeway and Adjacent Service Road Description: PARCEL 1: Those portions of Lots 45, 46 and 47 of Tract No. 4704, as per map recorded in Book 50, page 45 of Maps, in the office of the County Recorder of said County, described as a whole as follows: Beginning at the Northeasterly corner of said Lot 47; thence Westerly along the Northerly line of said Lots to the Northwesterly corner of said Lot 45; thence S. 0° 25' 00" E., along the Westerly line of said Lot 45, a distance of 60.10 feet; thence No. 84° 35' 40" E., a distance of 136.72 feet; thence Southeasterly along a curve conceve Southwesterly thence Southeasterly along a curve concave Southwesterly, tangent to last described line and having a radius of 15 feet, through an angle of 94° 59' 20", an arc distance of 24.87 feet to a point on the Easterly line of said Lot 47, distant thereon, 64.19 feet Southerly, from said Northeasterly cor-ner; thence Northerly along said Easterly line of said Lot 47, a distance of 64.19 feet to the point of beginning. EXCEPTING THEREFROM those portions of said Lots con-veyed to the State of California by deed recorded in Book 16518, page 295 of Official Records of said County. PARCEL 2: Those portions of Lots 211, 212, 213 and 214 of Tract No. 6129, as per map recorded in Book 63, page 77 of Maps, in the office of the County Recorder of said County, described as a whole as follows: Beginning at the Northeasterly corner of said Lot 214; thence Westerly along the Northerly line of said Lots to the Northwesterly corner of said Lot 211; thence S. 0° 25' 05" E., along the Westerly line of said Lot 211, a distance of 61.09 feet; thence Northeasterly along a curve con-cave Southeasterly, tangent to said Westerly line and having a radius of 15 feet, through an angle of 94° 12' 45", an arc distance of 24.66 feet; thence tangent S. 86° 12' 20" E., a distance of 180.37 feet to a point on the Easterly line

of said Lot 214, distant thereon, 60.70 feet Southerly from said Northeasterly corner of Lot 214; thence Northerly along said Easterly line of Lot 214, a distance of 60.70 feet to the point of beginning. EXCEPTING THEREFROM that portion thereof conveyed to the State of California by deed recorded in Book 16518, page 295 of Official Records of said County.

This conveyance is made for purposes of a freeway and adjacent service road and, for the considerations named above, the grantor hereby grants to the grantee all rights of ingress to or egress from the remaining portions of said Lots, to or from said freeway, provided, however, that such remaining portions of said Lots shall abut upon and have access to said service road which will be connected with said freeway only at such points as may be established by public authority.

Accepted by State of California Mar. 28, 1941 Copied by Fielding Apr. 16, 1941; compared by Stephens.

PLATTED ON INDEX MAP NO. \_\_\_\_\_ 8 BY Hyde 10-29-41

PLATTED ON CADASTRAL MAP NO.

PLATTED ON ASSESSOR'S BOOK NO. 449 ..... Atking 5-12-41 450---BY Kunball 5-8-41

CHECKED BY Kundall 449 CROSS REFERENCED BY \_ L. WIIIIS 5-5-41

BY

Recorded in Book 18330 Page 101 Official Records Apr. 5, 1941 Grantor: HUNTINGTON LAND AND IMPROVEMENT COMPANY Grantee: <u>STATE OF CALIFORNIA</u> Nature of Conveyance: Grant Deed Date of Conveyance: Feb/ 28, 1941 Consideration: \$10.00 Granted for:

Description: Lots 215 and 216 of Tract No. 6129, as per map recorded in Book 63, page 77 of Maps, in the office of the County Recorder of said County.

EXCEPTING THEREFROM that portion thereof conveyed to the State of California by deed recorded in Book 16518, page 295 of Official Records of said County.

Subject to reservations, restrictions and easements of record.

Accepted by State of California Mar. 28, 1941 Copied by Fielding Apr. 16, 1941; compared by Stephens.

PLATTED ON INDEX MAP NO. BY Hyde 10-29-41 PLATTED ON CADASTRAL MAP NO. BY PLATTED ON ASSESSOR'S BOOK NO. 449 BY Alkins 5-12-41

CHECKED BY H. M. KIMBALL CROSS REFERENCED BY L. WILLS 5-5-41

Recorded in Book 18319 Page 124 Official Records Apr. 5, 1941 Grantor: Frank Haynes and Harriet Haynes Grantee: <u>STATE OF CALIFORNIA</u> Nature of Conveyance: Grant Deed Date of Conveyance: Mar. 14, 1941 Consideration: \$10.00 Granted for: <u>Freeway</u>

E-47

Description: A strip of land 55 feet wide, being the Northerly 55 feet of Lot 116 of Tract No. 2826, as per map recorded in Book 33, page 92 of Maps, in the office of the County Becorder of said County. This conveyance is made for purposes of a freeway

This conveyance is made for purposes of a freeway and, for the considerations named above, the grantors hereby grant to the grantee all rights of ingress to or egress from grantors' remaining property, to or from said freeway. Accepted by State of California Mar. 28, 1941 Copied by Fielding Apr. 16, 1941; compared by Stephens.

PLATTED ON INDEX MAP NO. <u>44BY</u> <u>IH. Brown 5-7-41</u> PLATTED ON CADASTRAL MAP NO. <u>138 B 253</u> BY <u>Delancey 10-6-41</u> PLATTED ON ASSESSOR'S BOOK NO. <u>375</u> BY <u>Stript - 5-45</u> CHECKED BY <u>N. M. KIMBAD</u> CROSS REFERENCED BY <u>D. Fensler</u> 12-21-42

Recorded in Book 18354 Page 25 Official Records Apr. 5, 1941 Grantor: Russell J. Walsh and Vera L. Walsh Grantee: <u>STATE OF CALIFORNIA</u> Nature of Conveyance: Grant Deed <u>C.S.B-/786-2</u> Date of Conveyance: Mar. 1, 1941 Consideration: \$10.00

Granted for: Freeway and Adjacent Service Roads Description: PARCEL 1: Those portions of Lots 7 and 8 in Block 30 of Phillips Tract (shown on map thereof recorded in Book 9 at pages 3 and 4 of Miscellaneous Records, in the office of the County of the County Recorder of said Los Angeles County) described as follows:

Beginning at the point of intersection of the west line of said Lot 7 with the north line of those certain portions of said Lots 7 and 8 described in deed to the State of California recorded in Book 12093 at page 340 of Official Records in the office of said Fecorder (said north line being also the north line of Garvey Avenue, 100 feet wide, shown on County Surveyor's Map No. B-596, on file in the office of the County Surveyor of said County); thence from said point of intersection, along said north line, S. 89° 19' 40" E., to the east line of said Lot 8; thence along said east line, N. 0° 12' 50" W., to a line parallel with and distant 212 feet, measured at right angles, from the center line of said Garvey Avenue; thence along said parallel line, N. 89° 19' 40" W., 59.66 feet; thence Westerly and tangent to said parallel line, along a curve, concave Southerly, having a radius of 271 feet, through an angle of 17° 02' 00", an arc distance of 80.56 feet; thence tangent to said curve, S. 73° 58' 20" W., 201.21 feet; thence Westerly and tangent to the last described course, along a curve, concave Northerly, having a radius of 779 feet, through an angle of 17° 02' 00", an arc distance of 221.59 feet to the point of tangency thereof with a line parallel with and distant 107 feet Northerly, measured at right angles, from said center line of Garvey Avenue; thence along said parallel line, N. 89° 19' 40" W., to the said west line of Lot 7; thence Southerly along said west line to the point of beginning. ALSO all right, title and interest in and to those said portions of Lots 7 and 8 so described in said deed to the State of California. <u>PARCEL 2</u>: That portion of said Lot 8 described as

follows:

Beginning at the point of intersection of the east

line of said Lot with said parallel line described in Parcel l above as being distant 212 feet Northerly, measured at right angles, from the center line of Garvey Avenue; thence Westerly along said parallel line, 15 feet; thence Northeasterly in a direct line to a point on said east line, distant Northerly thereon, 10 feet from said point of intersection; thence Southerly along said east line 10 feet to the said point of beginning.

ALSO for the considerations named above, the undersigned hereby grants to the State of California the privilege and right to extend and maintain drainage structures, 1 to 1 excavation slopes and 1-1/2 to 1 embankment slopes upon said Lots 7 and 8, beyond the limits of the above described portions thereof, where required for the construction and maintenance of roadbeds occupying the whole of said portions; also the privilege and right to plant and maintain grass, plants, and/or trees on said slopes for the protection and beautification of same.

This conveyance is made for purposes of a freeway and adjacent service roads and, ALSO for the consideration named above, the grantor hereby grants to the grantee all rights of ingress to or egress from the remaining portions of said Lots 7 and 8, to or from said freeway, provided, however, that such remaining portions shall abut upon and have access to said service roads which will be connected with said freeway only at such points as may be established by public authority.

Accepted by State of California Mar. 28, 1941 Copied by Fielding Apr. 16, 1941; compared by Stephens.

PLATTED ON INDEX MAP NO. 47 BY Hyde 5-21-41 PLATTED ON CADASTRAL MAP NO. BY PLATTED ON ASSESSOR'S BOOK NO. 4/5 BY Kuuball 5-6-4/

CHECKED BY shuball CROSS REFERENCED BY L. Willis 5-5-41

Recorded in Book 18278 Page 344 Official Records Apr. 5, 1941 Grantor: Harry M. Shupe and Myra E. Shupe Grantee: <u>STATE OF CALIFORNIA</u> Nature of Conveyance: Grant Deed C S B-1691 Date of Conveyance: Mar. 17, 1941 Consideration: \$10.00 Sht 1

Granted for: <u>Freeway</u> Description: The Northerly 66 feet of the Easterly 45 feet of the Westerly 67.5 feet of Lot 84 of Tract No. 2826, as per map recorded in Book 31, page 99 of Maps, in the office of the County Recorder of said County.

This conveyance is made for purposes of a freeway and, for the considerations named above, the grantor hereby grant to the grantee all rights of ingress to or egress from grantor remaining property, to or from said freeway. Accepted by State of California Mar. 28, 1941; ee Copied by Fielding Apr. 16, 1941; compared by Stephens.

PLATTED ON INDEX MAP NO. 44 BY 14. Brown 5-7-41 PLATTED ON CADASTRAL MAP NO. 138 6257 BY PLATTED ON ASSESSOR'S BOOK NO. 375 BY Tright 1-V-44 CHECKED BY 1. M. NINBALL CROSS REFERENCED BY L. WILLIS 5-7-41

19

Recorded in in Book 18341 Page 80 Official Records Apr. 5, 1941 Grantor: Perez N. Cobb and Martha M. Cobb Grantee: <u>STATE OF CALIFORNIA</u> Nature of Conveyance: Deed--Highway C.S.B-1676 Date of Conveyance: Mar. 10, 1941 Consideration: \$1.00 Granted for: <u>Public Highway Purposes</u> Description: A strip of land 10 feet wide, being the Easterly 10 feet of Lot 26 of Walter Ransom Company's Venable Place, as per map recorded in Book 9, page 150 of Maps, records of Los Angeles County. Accepted by State of California Mar. 28, 1941 Copied by Fielding Apr. 17, 1941; copied by Stephens. 25 BY Stimple 4-30-41 PLATTED ON INDEX MAP NO. PLATTED ON CADASTRAL MAP NO. BY PLATTED ON ASSESSOR'S BOOK NO. BY Strandwold 12-31-41 188 CHECKED BY H. M. KIMBALL CROSS REFERENCED BY L. Willis 3. 26.42 Recorded in Book 18316 Page 153 Official Records Apr. 5, 1941 Grantor: Perez N. Cobb and Martha M. Cobb Grantee: <u>STATE OF CALIFORNIA</u> Nature of Conveyance: Deed--Highway CSB-1616 Date of Conveyance: Mar. 10, 1941 Consideration: \$1.00 Granted for: <u>Public Highway Purposes</u> Description: A strip of land 10 feet wide, being the Easterly 10 feet of Lot 60 of Walter Ransom Company's Venable Place, as per map recorded in Book 9, page 150 of Maps, records of Los Angeles County. Accepted by State of California Mar. 28, 1941 Copied by Fielding Apr. 17, 1941; compared by Stephens. 25 BY Stimple 4-30-41 PLATTED ON INDEX MAP NO. \_\_\_ PLATTED ON CADASTRAL MAP NO. BY PLATTED ON ASSESSOR'S BOOK NO. \_\_ 188 BY Strandwold 12-31-41 CHECKED BY H. M. KIMBALL CROSS REFERENCED BY 1. Will'S 3-26-42 Recorded in Book 18349 Page 46 Official Records Apr. 5, 1941 Grantor: Perez N. Cobb and Martha M. Cobb Grantee: STATE OF CALIFORNIA C.SB-1676 Nature of Conveyance: Deed--Highway Date of Conveyance: Mar. 10, 1941 Consideration: \$1.00 Granted for: <u>Public Highway Purposes</u> Description: A strip of land 10 feet wide, being the Easterly 10 feet of Lot 61 of Walter Ransom Company's Venable Place, as per map recorded in Book 9, page 150 of Maps, records of Los Angeles County. Accepted by State of California Mar. 23, 1941 Copied by Fielding Apr. 17, 1941; compared by Stephens.

PLATTED ON INDEX MAP NO. 25 BY Stimple 4-30-41 PLATTED ON CADASTRAL MAP NO. BY PLATTED ON ASSESSOR'S BOOK NO. \_\_188 BY Strandwold 12-31-41 CHECKED BY H. M. KIMBALL CROSS REFERENCED BY L. Willis 3.26-42

Recorded in Book 18316 Page 142 Official Records Apr. 5, 1941 Grantor: Ralph W. Mingura and Lucrecia H. Mingura Grantee: <u>STATE OF CALIFORNIA</u> Nature of Conveyance: Grant Deed C.S.B-1657 C.F. 2/55 Date of Conveyance: Mar. 12, 1941 Consideration: \$10.00 Granted for: <u>Freeway</u> Description: Lot 90 of Tract No. 2208, as per map recorded in Book 24, pages 19 and 20 of Maps, in the of-fice of the County Recorder of said County.

Subject to reservations, restrictions, and easements of record.

This conveyance is made for the purpose of a freeway. Accepted by State of California Mar. 28, 1941 Copied by Fielding Apr. 17, 1941; compared by Stephens.

PLATTED ON INDEX MAP NO. 2 BY Hyde 1-27-42 PLATTED ON CADASTRAL MAP NO. BY

BY Alkins 12-24-41 PLATTED ON ASSESSOR'S BOOK NO. 40

CHECKED BY M. M. KIMBALL CROSS REFERENCED BY **B.** Clinite.

Recorded in Book 18278 Page 345 Official Records Apr. 5, 1941 Grantor: Andrew Filkovich, Carlo Bongiovanni, James L. Ferry, and Catherine B. Ferry Grantee: <u>STATE OF CALIFORNIA</u> Nature of Conveyance: Quitclaim Deed

C.F. 2/45 C.S. B-1657 Date of Conveyance: Mar. 1, 1941

Consideration: \$1.00

Granted for: <u>Purposes of a Freeway</u> Description: Lots 48, 49 and 50 of Dayton Avenue Home Tract, as per map recorded in Book 7, page 69 of Maps, in the office of the County Recorder of said County.

This Quitclaim Deed is made for purposes of a freeway and, for the considerations named above, the undersigned hereby quitclaim to the grantee all rights of ingress to or egress from the remaining property in which the undersigned have some right, title or interest, to or from said freeway. Accepted by State of California Mar. 29, 1941 Copied by Fielding Apr. 17, 1941; compared by Stephens.

8 BY Hyde 10-28-41 PLATTED ON INDEX MAP NO. PLATTED ON CADASTRAL MAP NO. \_ BY might PLATTED ON ASSESSOR'S BOOK NO. 610 Contest

CHECKED BY H. M. KIMBALL CROSS REFERENCED BY L. WILLIS 5.7.41

Recorded in Book 18318 Page 116 Official Records Apr. 5, 1941 Grantor: Minnie Joughin

C. S. B-1666-2.

Grantee: <u>STATE OF CALIFORNIA</u> Nature of Conveyance: Grant Deed Date of Conveyance: Feb. 10, 1941 Consideration: \$10.00 Granted for: Purposes of a Freeway

Granted for: <u>Purposes of a Freeway</u> Description: <u>PARCEL 1:</u> Part of Rancho San Antonio described <u>A-835</u> as follows:

Beginning at the intersection of the southerly line of Anaheim Telegraph Road, 60 feet wide, and the easterly line of Gage Avenue, 30 feet wide (formerly Gage Road), as shown on map of East Laguna filed in Case No. B-81961 Superior Court; thence along said easterly line of Gage Avenue, S. 51° 52' 10" W., 420 feet, or thereabouts, to its intersection with the northerly line of the 100-foot strip of land described in deed to the Pacific Electric Railway Company recorded in Book 1814, page 7 of Deeds, records of said County; thence along said last mentioned line in a Southeasterly direction to its intersection with the westerly line of the 300-foot strip of land described in said deed; thence along the same northerly, at right angles, 150 feet to the most northerly line thereof, Easterly at right angles, to its intersection with the said southerly line of the Anaheim Telegraph Road; thence Westerly along said southerly line to the point of beginning; being the real property first described in deed to Minnie Joughin recorded in Book 14269, page 234, of Official Records of Los Angeles County.

EXCEPTING therefrom the following portion thereof: Commencing at the above described point of beginning; thence along said easterly line of Gage Avenue, S. 51° 52'
10" W., 114.03 feet; thence S. 32° 56' E., 181.51 feet to the westerly prolongation of the northerly line of said 300-foot strip of land; thence along said last mentioned northerly line and said westerly prolongation thereof S. 69° 43' 10"
E., 102.12 feet; thence Easterly from a tangent which bears N. 87° 13' 44" E., along a curve concave northerly and having a radius of 750 feet, through an angle of 7° 47' 00", an arc distance of 101.88 feet, to a point in said southerly line of Anaheim Telegraph Road, said point being in a curve concave northeasterly and having a radius of 2030 feet; thence Northwesterly from a tangent which bears N. 39° 54' 12" W., along said curve through an angle of 0° 00' 54", an arc distance of 0.53 feet; thence tangent to said curve, continuing along said southerly line, N. 39° 53' 18" W., 320.52 feet to the point of commencement.

A-835 <u>PARCEL 2:</u> That portion of Rancho San Antonio, as patented, conveyed to Minnie Joughlin by deed mentioned in Parcel 1 hereinabove, lying Easterly of the curve hereinafter described as having a radius of 5500 feet:

Beginning at a spike and washer marking the intersection of the center line of Anaheim Telegraph Road, as said road is shown on County Surveyor's Map No. 6789 on file in the office of the Surveyor of Los Angeles County, with the center line of Paramount Boulevard, 40 feet wide, as said Boulevard is described in deeds to the Board of Supervisors of Los Angeles County recorded in Book 473, pages 150 and 151, of Deeds, records of said County; thence along said center line of Paramount Boulevard and the southwesterly prolongation thereof, S. 62° 07! 22" W., 1366.15 feet; thence N. 14° 26' 50" W., 1043.13 feet; thence Northwesterly along a tangent curve concave southwesterly and having a radius of 5500 feet, through an angle of 16° 14' 51", an arc distance of 1559.65 feet to a point in the southerly line of the 300-foot

strip of land herein mentioned in Parcel 1 above.

TOGETHER WITH ALL RIGHT, TITLE OR INTEREST IN AND TO that portion of said Gage Avenue, lying southwesterly of the northwesterly prolongation of that certain tangent course, described in the Exception under Parcel 1 hereinabove, as having a bearing of S. 32° 56' E. and a length of 181.51 feet, and lying northerly of the northerly line of said 100-foot strip of land herein mentioned in said Parcel 1 above.

This conveyance is made for purposes of a freeway and, for the considerations named above, the grantor hereby grants to the grantee all rights of ingress to or egress from the grantor's remaining property, to or from said freeway, over and across that certain course described as having a length of 181.51 feet in the Exception under Parcel 1 hereinabove, and over and across said curve having a radius of 5500 feet.

AND FURTHER, for the considerations named above, the undersigned grantor, her successors or assigns, hereby consents to the abandonment and vacation of that portion of said Gage Avenue lying southerly of the southerly line of said Anaheim Telegraph Road and lying northerly of the northerly line of the 100-foot strip of land herein mentioned in Parcel 1 above, upon completion and opening to public travel of the freeway on the lands hereinabove conveyed, and the undersigned hereby waives any and all claims to compensation for damages by reason of such abandonment and vacation.

Accepted by State of California Mar. 28, 1941 Copied by Fielding Apr. 17, 1941; compared by Stephens.

PLATTED ON INDEX MAP NO. 36 BY W.N. GREEN. 10.30.41

PLATTED ON CADASTRAL MAP NO. / 102 B249 BY L.Willis 12.28-41

PLATTED ON ASSESSOR'S BOOK NO.835 BY Alking 2-6-A2

CHECKED BY M. M. KIMBALL CROSS REFERENCED BY E. POGGIONE OCT 9 1941

Recorded in Book 18316 Page 179 Official Records Apr. 8, 1941 Grantor: Antoinette Merz Grantee: LOS ANGELES CITY SCHOOL DISTRICT OF LOS ANGELES COUNTY Nature of Conveyance: Grant Deed Date of Conveyance: Mar. 6, 1941 Consideration: \$10.00 Granted for: Description: The Northerly 10 feet of Lot 7 in Block N of Tract No. 6447, as per map recorded in Book 75, Pages 80 to 83 inclusive of Maps in the office

Pages 80 to 83 inclusive of Maps in the office of the County Recorder of said County. SUBJECT TO general and special county and city taxes for the fiscal year 1941-42, a lien not yet payable, and the

second installment of the 1940-41 taxes. SUBJECT ALSO TO covenants, conditions, restrictions, and easements of record.

Accepted by L. A. City School Dist. of L. A. County Mar. 31, 1941 Copied by Fielding Apr. 18, 1941; compared by Stephens.

PLATTED ON INDEX MAP NO. 224 BY H.B.R. PLATTED ON CADASTRAL MAP NO. BY PLATTED ON ASSESSOR'S BOOK NO. 229 BY Kinball 3-31-42 CHECKED BY M. M. KIMBALL CROSS REFERENCED BY L. WILLIS 5-7-41

Recorded in Book 13291 Page 259 Official Records Apr. 8, 1941 Grantor: LOS ANGELES CITY SCHOOL DISTRICT OF LOS ANGELES COUNTY, By BOARD OF EDUCATION Grantee: <u>ANTOINETTE MERZ</u> Nature of Conveyance: Grant Deed Date of Conveyance: Feb. 6, 1941 Consideration: \$10.00 Granted for: Description: That portion of land in the City of Los Angeles, County of Los Angeles, State of California, con-veyed by Theodor Wendler to Fred Beltran, and M. Beltran, his wife, by deed dated Setptember 1, 1922, in Book 1602, Page 276, Official Records of said County, lying Easterly of the Northerly prolongation of the Easterly line of Lot 130 of Tract 5900, as per map recorded in Book 69, Page 47 of Maps, Records of said County; and Southerly of the Westerly prolongation of a line parallel to and distant 10 feet Southerly, measured at right angles, from the Northerly line of Lot 7 in Block N of Tract No. 6447, as per map recorded in Book 75, Pages 80 to 83 inclusive of Maps in the office of the County Recorder of said County. Subject to such easements, rights-of-way, conditions, and restrictions, if any, as are of public record. Copied by Fielding Apr. 18, 1941; compared by Stephens. PLATTED ON INDEX MAP NO. 22 % BY H.B.C. PLATTED ON CADASTRAL MAP NO. ΒY PLATTED ON ASSESSOR'S BOOK NO. 577 BY Hubbard 5-9-41 CHECKED BY H. M. KIMBALL CROSS REFERENCED BY L. WIIIIS 5-7-41 Recorded in Book 18304 Page 182 Official Records Apr. 8, 1941 Grantor: Hollywest Corporation Grantee: <u>STATE OF CALIFORNIA</u> Nature of Con\_veyance: Grant Deed Date of Conveyance: Feb. 21, 1941 C.S.B-/666-/. Consideration: \$10.00 Granted for: Purposes of a freeway Description: Lot 5 of Tract No. 8047, as per map recorded in Book 93, page 72, of Maps, records of Los Angeles County. ALSO that portion of Lot 1 of said Tract lying between the northerly prolongations of the easterly and westerly lines of said Lot 5. This conveyance is made for purposes of a freeway. Accepted by State of California Mar. 24, 1941 Copied by Fielding Apr. 18, 1941; compared by Stephens. PLATTED ON INDEX MAP NO. 36 BY Hyde 5-13-41 PLATTED ON CADASTRAL MAP NO. 14P237 BY PLATTED ON ASSESSOR'S BOOK NO. \_ ΒY CROSS REFERENCED BY E. POGGIONE OCT 7 1941 CHECKED BY H. M. KIMBALL

Recorded in Book 18304 Page 183 Official Records Apr. 8, 1941 (7) Grantor: HOLLYWEST CORPORATION Grantee: STATE OF CALIFORNIA Nature of Conveyance: Grant Deed (C. S. B-1666-1) Date of Conveyance: Feb. 26, 1941 Consideration: \$10.00 Granted for: <u>Purposes of a Freeway</u> Description: Lot 190 of Tract No. 8181, as per map recorded in Book 115, pages 34 and 35, of Maps, records of Los Angeles County. This conveyance is made for purposes of a freeway. Accepted by State of California Mar. 24, 1941 Copied by Fielding Apr. 18, 1941; compared by Stephens. 36 BY Hyde 5-13-41 PLATTED ON INDEX MAP NO. PLATTED ON CADASTRAL MAP NO. \_1148237 BY BY Might J-N-41 PLATTED ON ASSESSOR'S BOOK NO. 787 CROSS REFERENCED BY E. POGGIONE OCT 7 1941 CHECKED BY H. M. KIMBALI Recorded in Book 18304 Page 183 Official Records Apr. 8, 1941 (2) Grantor: HOLLYWEST CORPORATION Grantee: <u>STATE OF CALIFORNIA</u> Nature of Conveyance: Grant Deed (C. S. B-1666-1) Date of Conveyance: Feb. 26, 1941 Consideration: \$10.00 Granted for: Purposes of a Freeway Description: Lot 191 of Tract No. 8181, as per map recorded in Book 115, pages 34 and 35, of Maps, records of Los Angeles County. This conveyance is made for purposes of a freeway. Accepted by State of California Mar. 24, 1941 Copied by Fielding Apr. 18, 1941; compared by Stephens. 36 BY Hude 5-13-41 PLATTED ON INDEX MAP NO. PLATTED ON CADASTRAL MAP NO. 1/48 207 BY By Inight V=N-HI PLATTED ON ASSESSOR'S BOOK NO. 787 CHECKED BY H. M. KIMBALL CROSS REFERENCED BY ELEOGGIONE OUT 7 1941 Recorded in Book 13313 Page 192 Official Records Apr. 8, 1941 Grantor: HOLLYWEST CORPORATION Grantee: <u>STATE OF CALIFORNIA</u> Nature of Conveyance: Grant Deed C.S.B-1666-1 Date of Conveyance: Feb. 26, 1941 Consideration: \$10.00 Granted for: <u>Purposes of a Freeway</u> Description: Lot 192 of Tract No. 8181, as per map recorded in Book 115, pages 34 and 35, of Maps, records of Los Angeles County. This conveyance is made for purposes of a freeway. Accepted by State of California Mar. 24, 1941 Copied by Fielding Apr. 4, 1941; compared by Stephens. 36 BY Hyde 5-13-41 PLATTED ON INDEX MAP NO. PLATTED ON CADASTRAL MAP NO. \_1148231 BY BY Aniphr V-N-41 PLATTED ON ASSESSOR'S BOOK NO. 787 CROSS REFERENCED BY E. POGGIONE CHECKED BY H. M. KIMBALA E-47

Recorded in Book 18313 Page 191 Official Records Apr. 8, 1941 Grantor: HOLLYWEST CORPORATION Grantee: <u>STATE OF CALIFORNIA</u> Nature of Conveyance: Grant Deed Date of Conveyance: Feb. 21, 1941 C. S. B-1666-1 Consideration: \$10.00 Granted for: <u>Purposes of a Freeway and Adjacent Service Road</u> Description: Lot 196 of Tract No. 8181, as per map recorded in Book 115, pages 34 and 35, of Maps, records of Los Angeles County. This conveyance is made for purposes of a freeway and adjacent service road. Accepted by State of California Mar. 24, 1941 Copied by Fielding Apr. 18, 1941; compared by Stephens. 36 BY Hyde 5-13-41 PLATTED ON INDEX MAP NO. \_ PLATTED ON CADASTRAL MAP NO. 1142237 BY BY Might V-N-41 PLATTED ON ASSESSOR'S BOOK NO. 787 OCT 7 1941 CROSS REFERENCED BY COOGIONE CHECKED BY H. M. KHMBALL Recorded in Book 18313 Page 190 Official Records Apr. 8, 1941 Grantor: HOLLYWEST CORPORATION Grantee: STATE OF CALIFORNIA Nature of Conveyance: Grant Deed Date of Conveyance: Feb. 21, 1941 C.S.B-1666-1 Consideration: \$ 10.00 Granted for: <u>Purposes of a freeway</u> Description: Lot 197 of Tract No. 8181, as per map recorded in Book 115, pages 34 and 35, of Maps, records of Los Angeles County. This conveyance is made for purposes of a freeway. Accepted by State of California Mar. 24, 1941 Copied by Fielding Apr. 18, 1941; compared by Stephens. PLATTED ON INDEX MAP NO. 36 BY Hyde 5-13-41 PLATTED ON CADASTRAL MAP NO. 148217 BY BY Fright V-N-141 PLATTED ON ASSESSOR'S BOOK NO. 787 CHECKED BY H. M. KIMBALL CROSS REFERENCED BY E. POGGIONE OCT 7 1041 Recorded in Book 18282 Page 358 Official Records Apr. 8, 1941 Grantor: R. M. Pitcher, as administrator of the estate of Lura A. Hubbard, also known as Mrs. A. G. Hubbard, deceased. (Court Order attached.) Grantee: <u>STATE OF CALIFORNIA</u> Nature of Conveyance: Grant Deed C.S. B-1657 Date of Conveyance: Feb. 28, 1941 Consideration: \$10.00 Granted for: Description: Lots 10, 11, 12 and 13 in Block 6 of the Portion of the Beaudry Tract No. 2, lying East of Pearl Street, as per map recorded in Book 7, pages 62 and 63 of Miscellaneous Records, in the office of

the County Recorder of said County;

Subject to an easement for street purposes, con-demned in a certain action by the City of Los Angeles, a certified copy of the Final Decree therefor having been recorded in Book 13193, page 390 of Official Records of said County;

Subject to reservations, restrictions and ease-ments of record; and also all of the right, title and interest that the estate of said decedent may have acquired by operation of law or otherwise, other than or in addition to that of said decedent at the time of her death, in and to said real property.

On March 24, 1941, the Superior Court of the State of California, in and for the County of San Bernardino, in the ma ter of the estate of said decedent, made an order confirming the sale of said property by grantor herein, as said administrator, to grantee herein and directing this conveyance to be executed.

Accepted by State of California Mar. 7, 1941 Copied by Fielding Apr. 18, 1941; compared by Stephens.

PLATTED ON INDEX MAP NO. 2 BY Hyde 1-27-42 BΥ PLATTED ON CADASTRAL MAP NO. PLATTED ON ASSESSOR'S BOOK NO. 4/ BY Kiuball 5-7-4/ CHECKED BY Kunball CROSS REFERENCED BY B. Clinite

Recorded in Book 18298 Page 261 Official Records Apr. 8, 1941 Grantor: James Edwards, Jr. Grantee: <u>STATE OF CALIFORNIA</u> Nature of Conveyance: Easement Date of Conveyance: Mar. 15, 1941 Consideration: \$1.00 Granted for: <u>Storm drain</u> Description: That portion of Lot 20 of Tract No. 11213 as per map recorded in Book 225, pages 46 and 47 of Maps, in the office of the County Recorder

of said County described as follows:

Beginning at the Southerly terminus of that certain course in the Westerly line of said Lot 20, having a length of 97.74 feet; thence Northerly along said course in said Westerly line a distance of 28 feet; thence Easterly, at right angles, a distance of 4 feet; thence Southerly, paral-lel with said Westerly line of Lot 20, a distance of 31 feet, more or less to a point on that certain course in the more or less, to a point on that certain course in the Southwesterly line of said Lot, having a length of 36.13 feet; thence Northwesterly, along said last mentioned course to the point of beginning. Accepted by State of California Apr. 2, 1941

Copied by Fielding Apr. 13, 1941; compared by Stephens.

PLATTED ON INDEX MAP NO. 44 °K BY H.B.R.

PLATTED ON CADASTRAL MAP NO. 150-B-265 BY H. Woodley 7-21-41 PLATTED ON ASSESSOR'S BOOK NO.\_\_\_\_ II By Strandwold 2-27-42 CHECKED BY M. M. KIMBALL CROSS REFERENCED BY

18272 Recorded in Book/398 Page 398 Official Records Apr. 8, 1941 THE PEOPLE OF THE STATE OF CALIFORNIA, acting by and through the Department of Public Works

No. 447580 Parcel No. 26

vs. THE ALBERTSON COMPANY, a corporation, et al

CONDEMNATION CSB-1515-3

FINAL ORDER OF

Defendants NOW, THEREFORE, IT IS HEREBY ORDERED, ADJUDGED AND DECREED that the following-described parcel of land be and it-is hereby condemned and become the property of the plaintiff in fee simple absolute for the uses and purposes set forth in said complaint, to wit: for a State highway, said land being situated in the County of Los Angeles, State of California, and described as follows: and described as follows:

Plaintiff

PARCEL NO. 26:

A strip of land 25 feet wide, being the East 25 feet of: (a) the North 610.10 feet of Lot 260 of Tract No. 1000, shown on maps thereof recorded in Book 19 at pages 1 to 34 inclusive, of Maps, in the office of the County Recorder of said Los Angeles County, and the East 25 feet of: (b) the South 609.90 feet of Lot 259 of said Tract #1000.

Containing .700 acres, more or less. AND IT IS FURTHER ORDERED that a copy of this order and judgment be filed in the office of the County Recorder of the County of Los Angeles, State of California, and thereupon the property hereinbefore described and the title there-to shall vest in the plaintiff in fee simple absolute.

The purposes of this condemnation is for the use of the People of the State of California and the public, as a the People of the State of State of State Fighway. DATED: this 24th day of March, 1941. B. REY SCHAUER

Presiding Judge of the Superior Court. Copied by Fielding Apr. 18, 1941; compared by Stephens. 55 BY Gracn. 6. 15. 42 PLATTED ON INDEX MAP NO. PLATTED ON CADASTR AL MAP NO. BY 905 BY Kimball 3-17-42 PLATTED ON ASSESSOR'S BOOK NO. CROSS REFERENCED BY \_\_\_\_\_ Kilks 5-8-41 CHECKED BY M. M. KIMBAU

Recorded in Book 18343 Page 114 Official Records Apr. 8, 1941 CITY OF HAWTHORNE, a municipal corporation,

Plaintiff vs. AMELIA E. SAGER, MRS. VEDA M. FILBERT, as guardian of the Estate of Amelia E. Sager, an incompetent person,

No. 456369 JUDGMENT QUIETING TITLE AFTER DEFAULT

Defendants)

IT IS HEREBY ORDERED, ADJUDGED AND DECREED:

That the plaintiff, City of Hawthorne, a municipal corporation, is the owner of the hereinafter described proreal property.

That the above named defendant Mrs. Veda M. Filbert, as guardian of the Estate of AMELIA E. SAGER, an incompetent person, has no estate whatever in or to the following described real property situate in the City of Hawthorne, County of Los Angeles, State of California, more particularly described as:

Lot 24, Tract 1084, as per map recorded in Book 17, Page 82 of Maps, Records of Los Angeles County, and that said defendant be forever enjoined and debarred from asserting any claim whatever in or to said land or premises adverse to the plaintiff; that plaintiff's title herein is hereby quieted against any claim of the defendants and each of them.

Dated this 1st day of April, 1941. WILSON Judge. Copied by Fielding Apr. 18, 1941; compared by Stephens. PLATTED ON INDEX MAP NO. 25<sup>-24</sup> PLATTED ON CADASTRAL MAP NO. BY PLATTED ON ASSESSOR'S BOOK NO. 488 BY Moore 1-5-42 CHECKED BY L. KIMESAU CROSS REFERENCED BY L. Willis 5-8-41

Entered on Certificate No. KU-95652 Feb./19, 1941 Document No. 3365-J 3349-J Grantor: Charles H. Hamburg and Elsie B. Hamburg Grantee: STATE OF CALIFORNIA Nature of Conveyance: Deed--Highway C.S. B-1652 Date of Conveyance: Jan. 14, 1941 Consideration: \$10. \$1.00 Granted for: Public Highway Purposes Description: That portion of Lot 21 of Cohn's Partition of

Lots 26, 27, 29 and 32 of the land shown on a map made by a decree of the Superior Court, Case No. 20613, as per map recorded in Book 60, pages 3 and 4 of Miscellaneous Records of said gounty, described in Certificate of Title No. KU-95652 filed in the office of the Registrar of Titles of Los Angeles County, included within a strip of land 80 feet wide, lying 40 feet on each side of the following described center line.

each side of the following described center line: Beginning at a point in the center line of Workman Mill Road, as shown on map of Cohn's Partition, recorded in Book 60, pages 3 and 4 of Miscellaneous Records of said County, said point being distant along said center line and the prolongation thereof, S. 39° ll' 50" W., 654.38 feet from the southwesterly line of Lot 34, as mer map of the partition of the Rancho Paso de Bartolo, recorded in Book 999, pages 81 to 93 inclusive, of Deeds, records of said County; thence from said point of beginning, Northeasterly along a curve concave southeasterly, tangent to said center line, and having a radius of 1300 feet; thence tangent N. 65° 32' 40" E., 186.67 feet; thence Northeasterly along a curve concave northwesterly, tangent to the last described course, and having a radius of 1500 feet, through an angle of 18° 37' 50", an arc distance of 487.75 feet to the point of tangency of said curve with the center line of that portion of Workman Mill Road adjoining the northwesterly line of Lot "T" of Tract No. 2712, as per map recorded in Book 31, page 43 of Maps, records of said County; said point of tangency being distant along said last mentioned center line N. 46° 54' 50" E., 559.05 feet from said southwesterly line of Lot 34: thence tangent

F-47

along said last mentioned center line, N. 46° 54' 50" E., 1200 feet. For the considerations named above, the undersigned hereby grants to the State of California the privilege and right to extend and maintain drainage structures, 1 to 1 excavation slopes and 1-1/2 to 1 embankment slopes on the land of the undersigned, beyond the limits of the above described 80-foot strip of land, where required for the con-struction and maintenance of an 80-foot width of roadbed; also the privilege and right to plant and maintain grass, plants, and/or trees on said slopes for the protection and beautification of same. Accepted by State of California Jan. 24, 1941 Copied by Fielding Apr. 21, 1941; compared by Stephens. 37 BY E.L. Stimple 7-7.41 PLATTED ON INDEX MAP NO. ΒY PLATTED ON ASSESSOR'S BOOK NO. BY Snight 5-15-141 849 PLATTED ON CADASTRAL MAP NO. CHECKED BY H. M. KIMPALL CROSS REFERENCED BY Houston 5-1-41 Entered on Certificate No. HY-73380 Feb. 13, 1941 Entered on Document No. # 3669-J Entered on Document No. Grantor: Evelyn E. Riley and John J. Riley Grantee: COUNTY OF LOS ANGELES CSB-1498-4 Nature of Conveyance: Road Deed Date of Conveyance: Dec. 4, 1940 Consideration: Granted for: ALAMEDA STREET Road District: 201 Search No. 23-28 C. S. Map No. Description: The easterly 31 feet of the northerly 5 feet of Lot 2, Tract No. 3204, as shown on map recorded in Book 33, page 10, of Maps, records of the County of Los Angeles, and the easterly 31 feet of that portion of Lot 1, said tract, lying southerly of the northerly 5 feet of said last mentioned lot. To be known as ALAMEDA STREET. Description approved 1-21-41 by Haskell, Dep. Co. Surveyor Form approved by McKesson, Dep. Co. Counsel Accepted by Bd. of Sup. 29 2-4-41; Min. Vol. 265, Page -Copied by Fielding Apr. 21, 1941; compared by Stephens. PLATTED ON INDEX MAP NO. 7 BY Hyde 6-5-41 PLATTED ON CADASTRAL MAP NO. 99 8 2/7 BY DeLancey 7-2-41 PLATTED ON ASSESSOR'S BOOK NO. 83 BY Atkins 5-6-41 CROSS REFERENCED BY \_ L Willis 6-4-41

## 1147

30

Entered on Certificate No. F-5256 & V-98 Feb. 14, 1941 Document No. 3693-J Grantor: Alphons Edward Dressell and Mary Baker Dressell Grantee: <u>STATE OF CALIFORNTA</u> Nature of Conveyance: Grant Deed . Date of Conveyance: F January 29, 1941 Consideration: \$10.00 Granted for: <u>Purposes of a Freeway and Adjacent Service Roads</u>

Description: That portion of the East 1/2 of the Northwest 1/4 of Section 27, Township 3 South, Bange 11 West, S. B. B. & M., included within a strip of land 190 feet wide, being 95 feet on each side of the center line of Firestone Boulevard, 80 feet wide, shown on map filed in Case No. 268704 of the Superior Court of the State of California, in and for the County of Los Angeles, and regis-tered as Document No. 13202-C on Certificate of Title No. F-5256 on file in the office of the Registrar of Titles of said County.

Colorises

~~ 31

SUBJECT to an easement for road purposes over that portion thereof included within the lines of said Firestone Boulevard.

This conveyance is made for purposes of a freeway and adjacent service roads and, for the considerations named above, the grantors hereby grant to the grantee all rights of ingress to or egress from grantors / remaining property to or from said freeway, provided, however, that such remaining property of the grantors shall abut upon and have access to said service roads which will be connected with said freeway only at such points as may be established by public authority.

Accepted by State of California Feb. 3, 1941 Copied by Fielding Apr. 21, 1941; compared by Stephens.

. BY W.N.GREEN . 11-28-41 PLATTED ON INDEX MAP NO. 34 -PLATTED ON CADASTRAL MAP NO. BY PLATTED ON ASSESSOR'S BOOK NO. \_\_\_\_ BY CHECKED BY CROSS REFERENCED BY E, POGGIONE NOV 2 1941

Entered on Certificate No. S-281 & V-99 Feb. 14, 1941 Document No. 3694-J Grantor: CROWN ZELLEBBACH COPPORATION Grantee: STATE OF CALIFORNIA C.S.B-1552-1. Nature of Conveyance: Grant Deed Date of Conveyance: Jan. 23, 1941 Consideration: \$10.00 Granted for: <u>Purnose of a Freeway and Adjacent Service Road</u> Description: That portion of the East 1/2 of the West 1/2

of the Southwest 1/4 of the Southeast 1/4 of Section 21, Township 3 South, Range 11 West, in the Rancho Los Coyotes, lying southwesterly of a line parallel with and distant Northeasterly 95 feet, measured at right angles, from the center line of Firestone Boulevard, 80 feet wide, as shown on map filed in Case No. 268704 of the Superior Court of the State of California, in and for the County of Los Angeles, and filed as Document No. 8357-C under Certificate of Title No. HG-67975 on file in the office of the Registrar of Titles of Los Angeles County.

EXCEPTING therefrom the Westerly 10 feet thereof. SUBJECT to the easement for public road and highway purposes over that portion e thereof included within said Fire-stone Boulevard, as per said Document No. 8357-C

This conveyance is made for purposes of a freeway and adjacent service road and, for the considerations named above, the grantor hereby grants to the grantee all rights of ingress to or egress from grantor's remaining property, to or from said freeway, provided, however, that such pernerty remaining property of the grantor shall abut upon and

have access to said service road which will/be connected with said freeway only at such points as amay be established by public authority. Accepted by State of California Feb. 3, 1941 Copied by Fielding Apr. 21, 1941; compared by Stephens. BY GREEN - 11. 28. 41 PLATTED ON INDEX MAP NO. 34 PLATTED ON CADASTRAL MAP NO. \_ BY BY Kimball 5-7-41 PLATTED ON ASSESSOR'S BOOK NO. /52 Juibal CROSS REFERENCED BY E. POGGIONE NOV 12 1941 CHECKED BY Entered on Certificate No. V-141 Feb. 17, 1941 Document No. 3795-J Grantor: Lester I. DeDiemar and Phyllis L. DeDiemar Grantee: WHITTIER UNION HIGH SCHOOL DIST. OF L. A. COUNTY Nature of Conveyance: Grant Deed Date of Conveyance: Jan. 20, 1941 Consideration: \$10.00 Granted for: Description: Lots 5 and 6 of Tract No. 5192, as per map recor-ded in Book 58, Page 22 of Maps, in the office of the Recorder of said County. Subject to second installment of taxes for the fiscal year of 1940-41. Accepted by Whittier Union High School Dist. of L.A. Co. 2-5-41 Copied by Fielding Apr. 21, 1941; compared by Stephens. PLATTED ON INDEX MAP NO. 3704 BY H.B.R. ВΥ PLATTED ON CADASTRAL MAP NO. BY Kumball 5-7-41 PLATTED ON ASSESSOR'S BOOK NO. 345 Minball CROSS REFERENCED BY L. WILLS- 5-8-41 CHECKED BY Recorded in Book 18365 Page 42 Official Records April 10, 1941 Zada B. Young Grantor: Grantee: <u>Housing Authority of the City of Los Angeles</u> Nature of Conveyance: Warranty Deed Date of Conveyance: March 28, 1941 \$400.00 Consideration: Granted for: Lot 35 in Block "E" of the Furlong Home Tract, in Description: the City of Los Angeles, as per map recorded in Book 6 Page 116 of Maps in the office of the County Recorder of said County. Together with all improvements, hereditaments and appurten-ances thereunto belonging, free and clear of all liens (except liens for current taxes and assessments), easements, restrictions, delinquent taxes and assessments, leases and encumbrances of any kind, existing or inchoate, and together with any and all right, title and interest of party of the first part in and to any streets or alleys adjoining or abutting upon said property. Accepted by The Housing Authority of the City of Los Angeles April 3, 1941. Copied by Mc Cullough April 22, 1941; compared by Stephens. PLATTED ON INDEX MAP NO. 7 % BY H.B.K. PLATTED ON CADASTRAL MAP NO. 1288213 BY PLATTED ON ASSESSOR'S BOOK NO. ΒY

CROSS REFERENCED BY

L. Willis 5.8-41

32

CHECKED BY

Recorded in Book 18322 Page 155 Official Records April 10, 1941 Grantor: Bernard Lassere and Alice Lassere Grantee: <u>The Housing Authority of the City of Los Angeles</u> Nature of Conveyance: Warranty Deed Date of Conveyance: March 15, 1941 \$4000**.**00 Consideration: Granted for: Lot 30 of Peck's Subdivision of Block 49 of San Pedro, in the City of Los Angeles, as per map Description: recorded in Book 26 Page 84 of Miscellaneous Records in the office of the County Recorder of said County; together with all improvements, hereditaments and appurtenances thereunto belonging, free and clear of all liens (except liens for current taxes and assessments), easements, restrictions, delinguent taxes and assessments, leases and encumbrances of any kind, existing or inchoate, and together with any and all right, title and interest of parties of the first part, or any of them, in and to any streets or alleys adjoining or abutting upon said property. Accepted by the Housing Authority of the City of Los Angeles March 27, 1941 Copied by Mc Cullough April 22, 1941; compared by Stephens. PLATTED ON INDEX MAP NO. 29 ... BY H.B.K. PLATTED ON CADASTRAL MAP NO. BY PLATTED ON ASSESSOR'S BOOK NO. 291 BY Mickey 2-6-42 CHECKED BY H. M. KIMBALL CROSS REFERENCED BY L. WILLS 5-8-41 Recorded in Book 18369 Page 35 Official Records April 10, 1941 Addie L. Kennison also known as Addie L. Kinnison Grantor: The Housing Authority of the City of Los Angeles Grantee: Nature of Conveyance: Warranty Deed Date of Conveyance: April 1, 1941 \$2000<u>.</u>00 Consideration: Granted for: Lots 20 and 21 in Block "H" of the Furlong Home Description: Tract, in the City of Los Angeles, as per map recorded in Book 6 Page 116 of Maps, in the office of the County Recorder of said County. ALSO the East one-half of Holmes Avenue adjoining said land on the West; together with all improvements, hereditaments and appurtenances thereunto belonging, free and clear of all liens (except liens for current taxes and assessments), easements (except an easement for street purposes over that portion of said property included within the lines of Holmes Avenue as dedicated on the map of said Furlong Home Tract, as per map recorded in Book 6, Page 116 of Maps in the office of the County Recorder of Los Angeles County), restrictions, delinquent taxes and assessments, leases and encumbrances of any kind, existing or inchoate, and together with any and all right, title and interest of party of the first part in and to any streets or alleys adjoining ar abutting upon said property. Accepted by The Housing Authority of the City of Los Angeles April 3, 1941. Copied by Mc Cullough April 22, 1941; compared by Stephens. PLATTED ON INDEX MAP NO.7 . BY H.B.R. PLATTED ON CADASTRAL MAP NO. 1088213 BΥ PLATTED ON ASSESSOR'S BOOK NO. BY CHECKED BY CROSS REFERENCED BY \_L WILLS - 5-8-41

E-47

34Recorded in Rook 12336 Rage 135 Official Records April 101 1941 Grankory Manking K. S. Ong, Mary Rugenia Ong, Mira Ong Brown, K. WAXAN ONA, ANGRESSA &. ONA, JR. **GRANKEEX** Recorded in Book 18372 Page 15 Official Records April 10, 1941 H.A. Starzingar, Roy S. Madden and Lorraine Tweedy Grantor: McNealy, Trustees under the will of James Tweedy, Dec'd. County of Los Angeles Grantee: Nautre of Conveyance: C.5.8 · 1498·3 Road Deed February 3, 1941 Date of Conveyance: Consideration: Granted for: Alameda Street **GOMPLETE** AS TO SIGNATURES Search No. 24-6 C.S. Map No. Road Dist. 409 That portion of the San Antonio Rancho, as shown on map recorded in Book 1, page 389, of Patents, records Description: of the County of Los Angeles, within the following described boundaries: Beginning at a point in the westerly line of Alameda Street as described in deed to the County of Los Angeles recorded in Book 6061 page 303, of Deeds, records of said county, said point being southerly along said westerly line 125 feet from the southeasterly corner of the parcel of land shown as Lot **A** on map in Book 13, page 44, of Record of Surveys, on file in theoffice of the Recorder of said county; thence southerly along said westerly line of Alameda Street 145.2 feet; thence westerly parallel with the southerly line of said parcel of land shown as Lot A to a line concentric with and 31 feet westerly, measured radially, from said westerly line; thence northerly along said concentric line to a line parallel with said southerly line and passing through the point of beginning; thence easterly along said last mentioned parallel line to said point of beginning. To be known as Alameda Street. Description approved 3-11-41 by Haskell, Dep. Co. Surveyor Form approved by McKesson, Dept. Co. Counsel Accepted by Bd. of Sup. 4-1-41; Min. Vol. 267, Page -Copied by Mc Cullough April 22, 1941; compared by Stephens. 26 BY 1. H. Brown 5-12-41 PLATTED ON INDEX MAP NO. PLATTED ON CADASTRAL MAP NO. 908217 BY DeLancey 6-17-4/ PLATTED ON ASSESSOR'S BOOK NO. BY CHECKED BY CROSS REFERENCED BY L. Willis 8-12-41 Recorded in Book 18304 Page 207 Official Records April 10, 1941 Grantor: Ruth Edna Halff Currie and Carlton E. Currie County of Los Angeles Grantee: C.S.B 1498-3 Nature of Conveyance: Road Deed Date of Conveyance: February 17, 1941 Consideration: Granted for: Alameda Street COMPLETE AS TO SIGNATURES Search No. 23-47 With deed O.R. 18297 - 323 page 36, C.S. Map No. B-479 Road Dist. 201 Description: That portion of Lot 30, Eberle Villa Tract, as shown on map recorded in Book 6, page 134, of Maps, records of the County of Los Angeles, which lies easterly of a line parallel with and 161 feet westerly, measured at right angles, from the easterly line of the right of way of the Southern Pacific Railroad Company. To be known as Alameda Street Description approved 3-18-41 by Haskell, Dep. Co. Surveyor Form approved by McKesson, Dep. Co. Counsel Accepted by Bd. of Sup. 4-1-41; Min. Vol. 267, Page -Copied by Mc Cullough April 22, 1941; compared by Stephens. E-47

7 BY Hyde 6-5-41 PLATTED ON INDEX MAP NO. PLATTED ON CADASTRAL MAP NO. \_\_\_\_\_\_\_\_ More Pare ΒY PLATTED ON ASSESSOR'S BOOK NO. 358 BY Atkins 5-8-41 CHECKED BY H. M. KIMBALL CROSSREFERENCED BY \_L. WILLIS G. 4. Al Recorded in Book 18313 Page 218 Official Records April 10, 1941 Granter: Norman L. Kneeland and Marie T. Kneeland Grantee: <u>County of Los Angeles</u> Nature of Conveyance: Road Deed CSB 1498 CSB 1498-3 Date of Conveyance: Janurary 4, 1941 Consideration: Granted for: Alameda Street Search No. 23-65 C.S. Maps No. B-479 Road Dist. 201 The easterl y 21 feet of Lots 15 to 21, inclusive, Description: Block K, Starks Palm Tract, as shown on map recorded in Book 8, page 98, of Maps, records of the County of Los Angeles. To be known as Alameda Street. Description approved 3-18-41 by Haskell, Dep. Co. Surveyor Form approved by McKesson, Dep. Co. Counsel Accepted by Bd. of Sup. 4-1-1941; Min. Vol. 267 Page -Copied by Mc Cullough April 22, 1941; compared by Stephens. 7 BY Hyde 6-5-41 PLATTED ON INDEX MAP NO. PLATTED ON GADASTRAL MAP NO. 93 B 217 BY DeLancey 6-18-41 BY Shindall 5-5-41 PLATTED ON ASSESSOR'S BOOKN NO. 93 Kinball CROSS REFERENCED BY L. WILLS 6-4-41 CHECKED BY Recorded in Book 18352 Page 86 Official Records April 10, 1941 Granter: Samuel E. Downs, and Mary Catherine Downs County of Los Angeles Grantee: C.S.B 1498-3 Nature of Conveyance: Road Deed February 14, 1941 Date of Conveyance: Consideration: Granted for: <u>Alameda Street</u> Nature of Kon Search No. 23-67 C.S. Maps No. B-479 Road Dist. 201 Description: The easterly 21 feet of Lots 13, 14, 15, and 16, Block L, Starks Palm Tract, as shown on map recorded in Book 8, page 98, of Maps, records of the County of Los Angeles. To be known as Alameda St. Description approved 3-18-41 by Haskell, dep. Co. Surveyor Form approved by McKesson, Dep. Co. Counsel Accepted by Bd. of Sup. 4-1-41; Min. Vol. 267 Page -Copied by Mc Cullough April 22, 1941; compared by Stephens. 7 BY Hyde 6.5-41 PLATTED ON INDEX MAP NO. De Lancey 6-18-41 PLATTED ON CADASTRAL MAP NO. 93 B 2/7 BY PLATTED ON ABSESSOR'S BOOK NO. BY CHECKED B Y CROSS REFERENCED BY L. WILLIS G-4-41

E-47

• 35

Recorded in Book 18354 Page 75 Official Records April 10, 1941 Joseph Gelber and Tillie Gelber Grantor: County of Los Angeles Grantee: <u>Conveyance</u>: Road Deea Nature of Conveyance: February 25, 1941 Grantee: CSB 1498-3 Consideration: Granted for: Alameda Street Search No. 23-46 C.S. Map No. B-479 Road Dist. 201 Description: That portion of the San Antonio Rancho, as shown on map recorded in Book 1, page 389, of Patents, records of the County of Los Angeles, within the following described boundaries: Beginning at the intersection of the northerly line of Lot 30 Eberle Villa Tract, as shown on map recorded in Book 6, page 134, of Maps, records of said county, with a line parallel with and 130 feet westerly, measured at right angles, from the easterly line of the right of way of the Southern Pacific Railroad Company; thence northerly along said parallel line to a line parallel with and 10.2 feet southerly, measured at right angles, as shown on map of Tract No. 10846, recorded in Book 188, pages 33 and 34, of Maps, records of said county; thence westerly along said last mentioned parallel line to a line parallel with ind 161 feet westerly, measured at right angles, from above mentioned easterl y line of the right of way of the Southern Pacific Railroad Company; thence southerly along said last mentioned parallel line to above mentioned portherly line. thereas conterly from the most easterly course in the southerly line of 88th Street parallel line to above mentioned northerly line; thence easterly in a direct line to the point of beginning. To be known as Alameda Street. Description approved 3-18-41 by Haskell, Dep. Co. Surveyor Form approved by McKesson, Dep. Co. Counsel Accepted by Bd. of Sup. 4-1-41; Min. Vol. 267 Page -Copied by Mc Cullough April **22**, 1941; compared by Stephens. 7 BY Hyde 6-5-41 PLATTED ON INDEX MAP NO. PLATTED ON CADASTRAL MAP NO. 96 B 217 BY De Lancey 6-24-41 358 BY Atkins 5-8-41 PLATTED ON ASSESSOR'S BOOK NO. L.W.1115 6-3.41 CHECKED BY M. M. KIMBALL CROSS REFERENCED BY Recorded in Book 18297 Page 323 Official Records April 10, 1941 H. A. Steed and Cordie Steed Grantor: County of Los Angeles Grantee: CSB-1498-3 Nature of Conveyance : Quitclaim Deed Date of Conveyance: February 19, 1941 Consideration: Granted for: <u>Alameda Street</u> Search No. 23-47 With deed E: 97-39, OF 10 309-207 C.S. Map No. Road Dist. 201 Description: That portion of Lot 30, Eberle Villa Tract, as shown on map recorded in Book 6, page 134, of Maps, records of the County of Los Angeles, which lies easterly of a line parallel with and 161 feet westerly, measured at right angles, from the easterly line of the right of way of the Southern Pacific Railroad Company. To be known as Alameda Street. Description approved 3-18-41 by Haskell Dep. Co. Surveyor Form approved by McKesson, Dep. Co. Counsel Accepted by Bd. of Sup. 4-1-41; Min. Vol. 267, Page -Copied by Mc Cullough April 22, 1941; compared by Stephens.

7 BY Hyde 6-5-41 PLATTED ON INDEX MAP NO. BY DeLancey 6-24-4/ PLATTED ON CADASTRAL MAP NO. 96 8 2/7 PLATTED ON ASSESSOR'S BOOK NO. or 358BY Atkins 5-8-41 CHECKED BY M. M. Mahamat CROSS REFERENCED BY L. WIIIIS 6.4.41 Recorded in Book 18290 Page 276 Official Records April 10, 1941 Richfield Oil Corporation Grantor: County Of Los Angeles Grantee: Nature of Conveyance: Quitclaim Deed Date of Conveyance: January 28, 1941 Consideration: \$1.00 Granted for: <u>Public Highway Purposes</u> Search No. Imperial Highway 18-53 C. S. Map No. B-1629 Road Dist. 404 The northerly 20 feet of the westerly 100 feet Description: of Lot 1, Fairfax Park as shown on map recorded in book 20, pages 138 and 139 of Maps, Records of Los Angeles County, and does further quitclaim to said County of Los Angeles all of its right, title and interest in and to said property arising out of or in connection with that certain lease executed under date of May 6, 1938, by **and** between Walter N. Caseley & Winifred D. Caseley, as "Lessor", and Richfield Oil Corporation, as "Lessee" TO HAVE AND TO HOLD unto said County of Los Angeles and its successors forever. Description approved by Haskell, Dep. Co. Surveyor 3-18-41 Form approved by McKesson, Dep. Co. Counsel. Accepted by Bd. of Sup. 4-1-41; Min. Vol. 267 Page -Copied by Mc Cullough April 22, 1941; compared by Stephenes 25 BY Stimple 4-30 - 41 PLATTED ON INDEX MAP NO. PLATTED ON CADASTRAL MAP NO. BY PLATTED ON ASSESSOR'S BOOK NO. 410 BY Hubbard 5-20-'41 CHECKED BY H. M. KUMPALL CROSS REFERENCEDDBY Houston 6-17-41 Recorded in Book 18305 Page 247 Official Records April 10, 1941 Grantor: Alphonso Lieber See C.S.B. - 901 Grantee: <u>County of Los Angeles</u> Nature of Conveyance: Road Deed Date of Conveyance: February 28, 1941 Consideration: Granted for: Walnut Grove Avenue COMPLETE AS TO SIGNATURES Search No. 6-2 C. S. Map No. Road Dist. 103 The westerly 10 feet of Lot 3, Tract No. 701, as shown on map recorded in Book 16, pages 110 and 111, of Maps, records of the County of Los Angeles. Description: To be known a s Walnut Grove Avenue. Description approved 3-17-41 by Haskell, Dep Co. Surveyor Form approved by Mc Kesson, Dep. Co. Counsel. Accepted by Bd. of Sup 4-1-41; Min. Vol. 267- Page -Copied by Mc Cullough April 22, 1941; compared by Stephens.

E-47

36 BY Hyde 5-13-41 PLATTED ON INDEX MAP NOL 1298261 BY DeLancey 9-15-41 PLATTED ON CADASTRAL MAP NO. BY Kunbd ( 5-20-4/ PLATTED ON ASSESSOR'S BOOK NO. 826 Kunball CROSS REFERENCED B Y \_L. WILLIS 5-14-41 CHECKED BY

Recorded in Book 18285 Page 393 Official Records April 10, 1941 Granter:Mm.Nellie B. Beach also known as Nettie B. Beach Grantee: County of Los Angeles Nature of Conveyance: Road Deed C 5,8960+2 Date of Conveyance: March 4, 1941 Consideration: Western Avenue Granted for: Search No. 22-47 C.S. Map No.

Road Dist. 408 Description: A strip of land 20 feet wide, being the easterly 20 feet of Lot 1, Block 117, of Tract No. 2937, as shown on map recorded in Book 37, page 26, of Maps, records of the County of Los Angeles. To be known as Western Avenue. Description approved 3-11-41 by Haskell, Dep. Co. Surveyor Form approved by McKesson, Dep. Co. Counsel. Accepted by Bd. of Sup. 4-1-41; Min. Vol. 267 Page -Copied by Mc Cullough April **28**, 1941; compared by Stephens.

28 BY Hyde 5-27-41 PLATTED ON INDEX MAP NO.

PLATTED ON CADASTRAL MAP NO. \_ BY BY MOORE 1-23-42 PLATTED ON ASSESSOR'S BOOK NO. 315 CROSS REFERENCED BY L Willis 7-31-41 CHECKED BY \_H. M. KIMBALL

Recorded in Book 18335 Page 131 Official Records April 10, 1941 Grantor: Jones Lumber Company, Inc. Grantee: <u>County of Los Angeles</u> Nature of Conveyance: Road Deed Date of Conveyance: February 4, C.S.B 1498-2 February 4, 1941 Consideration: COMPLETE AS TO SIGNATURES Granted for: <u>Alameda Street</u> Search No. 25-2 C.S. Map No. Road Dist. 409 Description: The Easterl y 31 feet of Lots 1 to 10, inclusive, Block C. Watts Park Tract, as shown on map recorded in Book 8, page 70, of Maps, records of the County of Los Angeles. To be known as Alameda Street. Description approved 3-18-41 by Haskell, Dep. Co. Surveyor Form approved by McKesson, Dep. Co. Counsel. Accepted by Bd. of Sup. 4-1-41; Min. Vol. 267 Page -Conjed by Mc Cullough April 22, 1941, compared by Stephens Copied by Mc Cullough April 22, 1941, compared by Stephens. PLATTED ON INDEX MAP NO. . **26** BY V.H, Brown 5-12-41 PLATTED ON CADASTRAL MAP NO. \_8782/7 BY DeLancey-6-12-41 PLATTED ON ASSESSOR'S BOOK NO. 390 BY Atkins 5-7-41

CHECKED BY A M LARBALL CROSS REFERENCED BY \_\_\_\_ Will'S G. G. 4/

Recorded in Book 18373 Page 19 Official Records April 10, 1941 Joseph X. Kieffer and Georgia R. Kieffer County of Los Angeles cs Grantor: Grantee: C. S.8 1498-2 Nature of Conveyance: Road Deed Date of Conveyance: February 25, 1941 Consideration: Granted for: Alameda Street Search No. 25-9 COMPLETE AS TO SIGNATURES C.S. Map No. Road Dist. 409 The Easterly 31 feet of Lots 8, 9, and 10, Block Description: G, Watts Park Tract, as shown on map recorded in Book 8, page 70, of Maps, Records of the County of Los Angeles. To be known as Alameda Street. Description approved 3-18-41 by Haskell, Dep. Co. Surveyor Form approved by McKesson, Dep. Co. Counsel. Accepted by Bd. of Sup. 4-1-41; Min. Vol. 267 Page -Copied by M c Cullough April 22, 1941; compared by Stephens. PLATTED ON INDEX MAP NO. 26 BY V.H. grown 5-12-41 PLATTED ON CADASTRAL MAP NO. 878217 BY DeLancey 6-12-41 PLATTED ON ASSESSOR'S BOOK NO. 390 BY Atkins 5-7-41 CHECKED BY H. M. KIMBALL CROSS REFERENCED BY \_ L. WILLS 6-3-41 Recorded in Book 18344 Page 117 Official Records April 10, 1941 Grantor: Wm. Lasar also known as William Lasar Grantee: <u>County of Los Angeles</u> Nature of Conveyance: Road Deed C.5.8 / C.5.B 1498-2 Date of Conveyance: February 28, 1941 Consideration: Granted for: <u>Alameda Street</u> Search No. 25-25 C.S. Map No. Road Dist. 409 Description: The easterl y 31 feet of Lots 1, 2, 3, and 4, Block S, Watts Park Tract, as shown on map recorded in Book 8, page 70, of Maps, records of the County of Los Angeles. To be known as Alameda St. Description approved 3-18-41 by Haskell, Dep. Co. Surveyor Form Approved by McKesson, Dep. Co Counsel. Accepted by Bd. of Sup. 4-1-41; Min. Vol. 267 Page -Copied by M c Cullough April 22, 1941; compared by Stephens. PLATTED ON INDEX MAP NO. 26 BY 1.H. Brown 5-12-41 PLATTED ON CADASTRAL MAP NO. 878217 BY DeLancey 6-12-41 PLATTED ON ASSESSOR'S BOOK NO. 390 BY Atkins 5-7-41 CHECKED BY H. M. KIMP CROSS REFERENCED BY L. Willis 6-3-41 Recorded in Book 18373 Page 12 Official Records April 10, 1941 Ernest P. Sudberry also known as Earnest P. Sudberry Grantor: and Mattie L. Subberry CS.B. 1498-2 <u>County of Los Angeles</u> Grantee: Nature of Conveyance: Road Deed Date of Conveyance: February 26, 1941 Consideration: Granted for: <u>Alameda Street</u> Search No. 25-34A C.S. Map No. Road Dist. 409 E-47

2-

1

5 40 The easterly 31 feet of Lot 8, Block T, Watts Park Description: Tract, as shown on map recorded in Book 8, page 70, of Maps, records of the County of Los Angeles. To be known as Alameda Street. Description approved 3-18-41 By Haskell, Dep. Co. Surveyor Form approved by McKesson, Dep. Co. Counsel. Accepted by Bd. of Sup. 4-1-41; Min. Vol. 267 Page -Copied by Mc Cullough April 22, 1941; compared by Stephens. PLATTED ON INDEX MAP NO. 26 BY 1.H. Brown 5-12-41 PLATTED ON CADASTRAL MAP NO. 8782/7 BY Déhancey 6-12-41 PLATTED ON ASSESSOR'S BOOK NO. 390 BY Atkins 5-7-41 CHECKED BY H. M. KIMBALL CROSS REFERENCED BY L. Willis 6-4-41 Recorded in Book 18350 Page 103 Official Records April 10, 1941 Vincie Migliazzo and Nota Migliazzo, Carlota Pinanonte Grant**er:** also known as Charlotta Pinamonti also known as Carlotta Pinamonte. Grantee: County of Los Angeles Nature of Conveyance: Road Deed Date of Conveyance: February 19, 1941 COMPLETE AS TO SIGNATURES Consideration: Granted for: Imperial Highway Search No. 17-44 C. S. Map No. *B-1629* Road Dist. 404  $b_{e}^{*}$ The northerly 20 feet of Lot 666, Tract No. 2603, as shown on map recorded in Book 26, page 64, of Description: Maps, records of the County of Los Angeles. Tobe known as Imperial Highway. Description approved 3-17-41 by Haskell, Dep. Co. Surveyor Form approved by McKesson, Dep. Co. Counsel. Accepted by Bd. of Sup. 4-1-41; Min. Vol. 267 Page -Copied by M c Cullough April 22, 1941; compared by Stephens. PLATTED ON INDEX MAP NO. 25 BY Stimple 4-30-41 PLATTED ON CADASTRAL MAP NO. BY Hubbard 5-20-41 PLATTED ON ASSESSOR'S BOOK NO. 410 BY H. M. KIMEAL \_\_\_ CROSS REFERENCED BY Houston 6-17-41 CHECKED BY Recorded in Book 13304 Page 207 Official Records April 10, 1941 Grantor: S. A. Guiberson, Jr. Grantee: <u>County of Los Angeles</u> Nature of Conveyance: Road Deed **COMPLETE AS TO SIGNATURES** Date of Conveyance: January 21, 1941 Search No. 18-1 C. S. Map No. B-1663-1 Road Dist. 507 Description: Those portions of the south halfof the southeast quarter of the southeast guarter of Section 10, T. 4 N. R. 14 W. S.B.B.&M.; of the southwest quarter of the southwest quarter of the southwest quarter of Section 11, said township and range; and of the north half of the northwest quarter of Section 14, said township and range, all within a strip of land 60 feet wide, lying 30 feet on each side of the following described center line:

Beginning at a point which is S.68°42'00" W. 142.00 feet from a point in the easterly line of said Section 10 that is N.1º10'50" E. thereon 300.65 feet from the southeasterly corner of said last mentioned section; thence N.68<sup>®</sup>42'00" E. 36.89 feet to the beginning of a curve concave to the southwest, tangent to said last mentioned course, and having a radius of 525 feet; thence southeasterly along said curve 790.62 feet to a point in the southerly line of said Section 11 that is S.89°31'30" E. thereon 574.46 feet from the southwesterly conner of said last mentioned section; thence continuing southeasterly along said curve 34.10 feet; thence S.21°17'40" E. 158.00 feet to the beginning of a curve concave to the northeast, tangent to said last mentioned course, and having a radius of 500 feet; thence southeasterl y along said last mentioned curve 534.39 feet; thence S.82°31'50" E. 205.46 feet to the beginning of a curve concave to the north, tangent to said last mentioned course, and having a radius of 500 feet; thence easterly along said last mentioned curve 351.47 feet; thence N.57°11'40"E. 793.48 feet to a point in said southerly line of Section 11 that is N.89°31'30"W. thereon 421.43 feet from the quarter section corner in said southerly line; thence N.57°11'40"E. 49.71 feet to the beginning of a curve concave to the south, tangent to said last mentioned course, and having a radius of 500 feet; thence easterly along said last mentioned curve 100 feet,

To be known as Soledad Canyon Road. Description approved 3-14-41 by Haskell, Dep. Co. Surveyor Form Approved by McKesson, Dep. Co. Counsel Accepted by Be. of Sup. 4-1-41; Min. Vol. 267 Page -Copied by Mc Cullough April 22, 1941; compared by Stephens.

16 BY Booth 4 - AN-AV PLATTED ON INDEX MAP NO. PLATTED ON CADASTRAL MAP NO. BY PLATTED ON ASSESSOR'S BOOK NO. No change-/69 BY Kimball 5-20-41 CHECKED BY H. M. KIMBALL 169 CROSS REFERENCED BY Houston 8-13-41

Recorded in Book 18285 Page 385 Official Records April 10, 1941 Grantor: A. L. Howell Grantee: <u>County of Los Angeles</u> Nature of Conveyance: Road Deed Date of Conveyance: February 7, 1941 Consideration: Granted for: Soledad Canyon Road Search No.  $18-\overline{2}$ C. S. Map No. B-1663-1

Road Dist. 507 That portion of the south half of the southeast Description:

T.4 N., R.14 W., S.B.B.&M., within a strip of land 60 feet wide, lying 30 feet on each side of the following described center line: quarter of the southwest guarter of Section 11,

Beginning at a point in the southerly line of said section that is N.89°31'30" W. thereon 421.43 feet from the quarter section corner in said southerly line; thence N.57°11'40" E. 49.71 feet to the beginning of a curve concave to the south, tangent to said last mentioned course, and having a radius of 500 feet; thence easterly along said curve 346.42 feet; thence S.83°06'30" E. 143.38 feet.

The northwesterly line of said strip of land shall be prolonged southwesterly to said southerly section line.

To be known as Soledad Canyon Road. Description approved 3-14-41 by Haskell, Dep. Co. Surveyor Form Approved by McKesson, Dep. Co. Counsel. Accepted by Bd. of Sup. 4-1-41; Min. Vol. 267 Page -Copied by Mc Cullough April 22, 1941; compared by Stephens. 41

16 BY Booth - 4-21-41 PLATTED ON INDEX MAP NO. BY PLATTED ON CADASTRAL MAP NO. OK 123 BY Atkins 5-7-41 PLATTED ON ASSESSOR'S BOOK NO. CROSS REFERENCED BY Houston 8-13-41 CHACKED BY M. M. MMIAL Recorded in Book 18363 Page 60 Official Records April 10, 1941 John J. Reynolds and Isabella J. Reynolds Grantor: County of Los Angeles Grantee: CS B. 185-1 Nature of Conveyance: Road Deed Date of Conveyance: February 26, 1941 Consideration: Escandido Canyon Road COMPLETE AS TO SIGNATURES Granted for: Search No. 2-12A C. S. Map No. Road Dist.5 That portion of the west half of the northeast quarter of Section 30, T.5 N., R.13 W., S.B.M., within a Description: strip of land 60 feet wide, lying 30 feet on each side of the following described center line: Beginning at a point in the easterly line of said section that is S.3°51'50" E. thereon 633.69 feet from the northeasterly corner of said section; thence S.65°51'00" W. 608.23 feet to the beginning of a curve concave to the southeast, tangent to said last mentioned course, and having a radius of 1000 feet; thence southwesterly along said curve 219.91 feet; thence S.53°15'00" W. 162.46 feet to the beginning of a curve concave to the northwest, tangent to said last mentioned course, and having a radius of 1000 feet; thence southwesterly along said last mentioned curve 164.25 feet; thence S.62°39'40" W. 751.57 feet to the beginning of a curve concave to the north, tangent to said last mentioned course, and having a radius of 500 feet; thence westerly along said last mention-ed curve 260.78 feet; thence N.87°27'20" W. 931.24 feet. To be known as Escondido Canyon Road. Reference is hereby made to County Surveyor's Map No. B-185, Sheet 1, on file in the office of the Surveyor of the County of Los Angeles. Description approved 3-14-41 by Haskell, Dep. Co. Surveyor Form Approved by McKesson, Dep. Co. Counsel. Accepted by Bd. of Sup. 4-1-41; Min. Vol. 267 Page +-Copied by Mc Cullough April 22, 1941; compared by Stephens. 16 BY Booth 4-21-41 PLATTED ON INDEX MAP NO. PLATTED ON CADASTRAL MAP NO. BY 721 BY Hubbard 5-16-41 PLATTED ON ASSESSOR'S BOOK NO. H. M. KRABALL CROSS REFERENCED BY L. Willis 5-22-41 CHECKED BY Recorded in B ook 18368 Page 32 Official Records Apr. 10, 1941 Sam J. Crawford, Also known as Samuel J. Crawford and Grantor: Charlotte Crawford, Santa Monica Commercial & Savings Bank, a corporation, William P. Keane, Jr., and Martha T. Kéane, County of Los Angeles Grantee: Nature of Conveyance: Road Deed Date of Conveyance: January 30, 1941 Consideration: Granted for: <u>Slauson Avenue</u> Search No. 23-2

E-47

C. S. Map No. Road Dist. 101

Description:

That portion of Lot 25 of East Laguna, as shown on map filed as Exhibit "A" in Case No. B-81961 of the Superior Court of the State of California in and

for the County of Los Angeles, within a strip of land 100 feet wide, lying 50 feet on each side of the following described center line:

Beginning at the most southerly conner of Lot 26 of said East Laguna; thence southeasterly along the southeasterly prolongation of the southwesterly line of said last mentioned lot to the northwesterl y line of Lot 24 of said East Laguna. Excepting therefrom that portion thereof within Slauson

Excepting therefrom that portion thereof within Slauson Avenue as described in deed to said county recorded in Book 16987, page 142, of Official Records, in the office of the Recorder of said county.

To be known as Slauson Avenue. Description approved 3-14-41 by Haskell Dep. Co. Surveyor Form Approved by McKesson, Dep. Co. Counsel Accepted by Bd. of <sup>S</sup>up. 4-1-41; Min. Vol. 267 Page -Copied by M c Cullough April 22, 1941; compared by <sup>S</sup>tephens.

PLATTED ON INDEX MAP NO.

36 BY Hyde 5-14-41

PLATTED ON CADASTRAL MAP NO. 102 B 245-9 BY De Lancey 8-5-41

PLATTED ON ASSESSOR'S BOOK NO. 835 BY Hubbard 5-23-41

CHECKED BY limball CROSS REFERENCED BY L. Willis 4-7-42

Recorded in Book 18287 Page 342 Official Records April 10, 1941 Grantor: Edna R. Doyle, Louise Doyle Hurley, Lucy D,.Doyle also known as Lucy Dimple Doyle.

Grantee: County of Los Angèles Nature of Conveyance: Road Deed Date of Conveyance: February 21,,1941

Consideration:

Granted for: <u>West Ramona Boulevard</u> & <u>Maine Avenue</u> Search No. 1-30 and 13-30

C. S. Map No. 8776 CF 1924

Road' Dist: No. 1

Description: That portion of Block A of the Hart Tract, as . <u>PARCEL 1</u> shown on map recorded in Book 78, page 52, of Miscellaneous Records, in the office of the Recorder of

the County of Los Angeles, within the following described boundaries:

Beginning at the southeasterly corner of Lot 90, Tract No. 7541, as shown on map recorded in Book 90, pages 93 and 94, of Maps, in the office of said Recorder; thence easterly along the boundary of said last mentioned tract a distance of 20 feet; thence southerly along the westerly line of Maine Avenue. (50 feet wide) as shown on said last mentioned map, a distance of 60 feet to the northerly line of West Pamona Boulevard (formerly Puente Avenue) as shown on said last mentioned map; thence westerly along said last mentioned line to the southerly prolongation of the easterly line of said Lot 90; thence northerl y in a direct line to the point of heginning.

To be known as Maine Avenue. <u>PARCEL 2</u> That portion of said Block A within the following described boundaries:

Beginning at the southeasterly corner of Lot 89, said Tract No. 7541; thence southerly and easterly along the boundary of said last mentioned tract to the southwesterly corner of above described Parcel 1; thence northerly along the westerly line of said Parcel 1 a distance of 30.65 feet; thence southwesterl y in a direct line to a point in the easterly prolongation of the southerly line of said Lot 89 that is westerly thereon 10 feet from said westerl y line of Parcel 1; thence westerly in a direct line to the point of beginning. To be known as West Ramona Boulevard.

Description approved 3-14-41 by Haskell, Dep. Co. Surveyor Form Approved by McKesson, Dep. Co. Counsel Accepted by B d. of Sup. 4-1-41; Min. Vol. 267 Page -Copied by Mc Cullough April 22, 1941; compared by Stephens.

PLATTED ON INDEX MAP NO. 46 BY Hyde 7.24.41

PLATTED ON CADASTRAL MAP NO. ΒY PLATTED ON ASSESSOR'S BOOK NO. 828 BY Atkins 5-21-11

CHECKED BY H. M. KIMBALL CROSS REFERENCED BY \_L. WIIIIS 5-7-41

Recorded in Book 18289 Page 305 Official Records, Apr. 10, 1941 Grantor: Union Pacific Railroad Company Grantee: <u>State of California</u> Nature of Conveyance: Grant Deed See map next page C.F. 2132 Date of Conveyance: Dec. 19, 1940 Consideration: \$10.00 Granted for:

Those portions of Blocks 4 and 5 of the Description: FIRST: Amended Map of the Eastern Portion of Jeffries Tract, as per map recorded in Book 29, page 44, Miscellan-eous Records of said County, included within that certain strip of land of the uniform width of 50 feet conveyed to Los Angeles Terminal Railway Company by deed

recorded in Book 765, page 114 of Deeds, records of said County. <u>SECOND:</u> That portion of Lot 4 in Tract No. 2358, as per map recorded in Book 23, pages 118 and 119 of Maps, records of said County, described as follows:

said county, described as Iollows: Beginning at a point in the northwesterly line of said Lot 4, distant N. 7607'40" E. 21.83 feet from the most westerly corner of said lot, said point also being in a curve concave westerly and having a radius of 1044.68 feet, the tangent to said curve at said point bearing S. 46054'30" E.; thence south-easterly along said curve 215.66 feet to a point distant N. 720 45'30" E. 38.60 feet from a point in the southwesterly line of said lot. said last mentioned point being distant southerly said lot, said last mentioned point being distant southerly 210.31 feet from the most westerly corner of said lot; thence N. 72°45'30" E. 62.86 feet to a point in a curve, concave west-erly and having a radius of 1104.68 feet, the tangent to said curve at said point bearing N. 34°04'54" W.; thence northwesterly along said curve 208.73 feet to a point in said northwesterly line of said lot 4, distant easterly 92.60 feet from the most westerly corner of said Lot 4; thence along said northwesterly line S. 76.07'40" W. 70.77 feet to the point of beginning.

SUBJECT TO

1. City and County taxes for the fiscal year 1940-1941, including any special district levies, payment for which is included therein and collected therewith, and 2. All easements, licenses, conditions, restrictions, reservations and encumbrances of record.

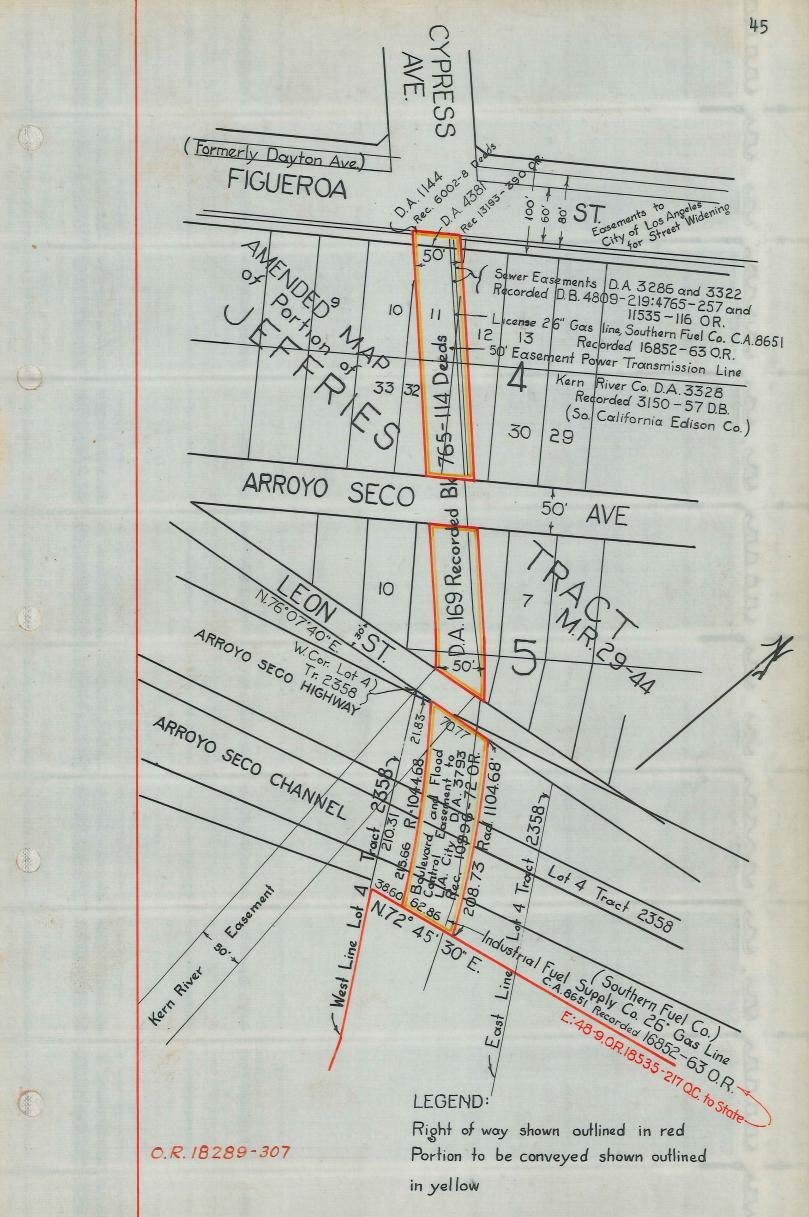
(Further conditions not copied) Accepted by State of California Apr. 2, 1941. Copied by Houston Apr. 23, 1941; Compared by Stephens.

8 BY Hyde 10-28-41 PLATTED ON INDEX MAP NO.

PLATTED ON CADASTRAL MAP NO.

Ama Snift V-5-41

610 BY PLATTED ON ASSESSORS BOOK NO. CHECKED BY H. M. KIMBALL & CROSS REFERENCED BY L. WILLIS 5-9-41



This Page Is Intentionally Blank

Recorded in Book 18380 Page 20 Official Records April 11, 1941 Long Beach City School District of Los Angeles County Grantor: Harold T. Hansen and Bernice V. Hansen Grantee: Nature of Conveyance: Grant Deed Date of Conveyance: February 25, 1941 \$1200.00 Consideration: Granted for: Lots 3, 4, 5, and 6, in block 4 of Moorland Tract, in the City of Long Beach, County of Los Angeles, Description: State of California, as per map recorded in Book 8, page 140 of Maps, in the office of the County Recorder of said County. Copied by Mc Cullough April 23, 1941; compared by Stephens. PLATTED ON INDEX MAP NO. 30 °K BY H.B.E. PLATTED ON CADASTRAL MAP NO. BY PLATTED ON ASSESSORUS BOOK NO. 158 BY Anight CHECKED BY N. M. KIMBALL CROSS REFERENCED BY L. WILLIS 5-9-41 Recorded in Book 18329 Page 159 Official Records April 11, 1941 Los Angeles Extension Company Grantor: Grantee: Los Angeles City High School District of Los Angeles County. Nature of Conveyance: Grant Deed Date of Conveyance: March 31, 1941 Consideration: \$10.00 Granted for: PARCEL I Lot 15 of Tract No. 12365, in the City of and County of Los Angeles, State of Description: California, as per map recorded in Book 238 Pages 49 and 50 of Maps, in the office of the County Recorder of said County. EXCEPT therefrom the Southerly 50 feet thereof. PARCEL II That portion of the Southwest one-Quarter (SW1) of Section 31 T.2S, R.14 W., in the Rancho Sausal Redondo, in the City of and County of Los Angeles, State of California, described as follows: of California, described as follows: Beginning at the intersection of the Easterl y line of Sepulveda Boulevard (formerly unnamed) 66 feet wide, as granted to County of Los Angeles, by deed reforded in Book 5626, Page 289 of Deeds, in the office of the County Recorder of said County, with the Westerly prolongation of the Northerly line of Lot 15 of Tract No. 12365, as per map recorded in Book 238 Pages 49 and 50 of Maps, Records of said County, thence Easterly along said Westerl y prolongation, said Northerly line and its Easterly prolongation, 657 feet to its intersection with the Northerly prolongation of the center line of Vicksburg Avenue, as shown on said map of said Tract No. 12365; thence Northerly along said Northerly prolongation of said center line of Vicksburg Avenue, Northerly prolongation of said center line of Vicksburg Avenue, 50 feet; thence Westerly along a line parallel with the Northerly line of said Lot 15, a distance of 657 feet, more or less, to the Easterly line of said Sepulveda Boulevard, 66 feet wide; thence southerly along said Easterly line, 50 feet to the point of beginning. The Grantor hereunder reserves to itself, its successors and assigns an easement over the Westerly 27 feet (a portion of which now lies within Sepulveda Boulevard) and the Easterly 30 feet of said Parcel II for street purposes, with the right to dedicate the same to public use for road purposes, provided that such dedication of the Easterly 30 feet of said Parcel II shall be made only in connection and/or concurrently with the dedication to public use for road purposes of a 30 foot strip of land immediately Easterly of and adjoining said Parcel II The right to dedicate such portions of said Parcel II for such road purposes shall not be exclusive in the Grantor and all other right, title and interest in and to said portions of said Parcel and the

reversion in and to the same shall be vested in the Los Angeles City High School District of Los Angeles County.

E-47

Accepted by The Board of Education April 7, 1941 Copied by Mc Cullough April 23, 1941; compared by Stephens. PLATTED ON INDEX MAP NO. 23 0k BY H.B.R. PLATTED ON CADASTRAL MAP NO. ΒY PLATTED ON ASSESSOR'S BOOK NO. 273 BY Strandwold 1-21-22 CHECKED BY N. M. KIMBALL CROSS REFERENCED BY L. Will's 3.26.42 Recorded in Book 18312 Page 168 Official Records April 11, 1941 Grantor: Los Angeles County Flood Control District United States of America Grantee: Nature of Conveyance: Warranty Deed CF. 2080 Date of Conveyance: April 1, 1941 Consideration: \$10,975.00 Granted For: All that certain real property situate, lying and being in the County of Los Angeles, State of Description: California, and particularly described as follows, to-wit: The northwesterly 5 acres of the southerly 10 acres in Block 83 of The Maclay Rancho Ex Mission of San Fernando, as shown on a map recorded in Book 37, pages 5 to 16, inclusive, of Miscellaneous Records of Los Angeles County. Except the water of the Los Angeles River and its branches owned by the City of Los Angeles. Also subject to an action commenced May 17, 1939, in the Superior Court entitled "The City of Los Angeles vs. Henry Jensen et al." to condemn an easement for Osborne Street. Case No. 440457 Copied by Mc Cullough April 23, 1941; compared by Stephens. PLATTED ON INDEX MAP NO. 530K BY H.B.R. PLATTED ON CADASTRAL MAPNO. ΒY PLATTED ON ASSESSOR'S BOOK NO. 285 BY Atkins 1-1A-A2 CHECKED BY H. M. KIMBALL CROSS REFERENCED BY L. WILLIS 5-9-41 Recorded in Book 18365 Page 57 Official Records April 11, 1941 Grantor: Los Angeles County Flood Control District United States of America Grantee: Nature of Conveyance: C.F. 2080 Warranty Deed Date of Conveyance: April 1, 1941 Consideration: \$12,005.00 Granted for: Description: All that certain real property situate, lying and being in the County of Los Angeles, State of California, and particularly described as follows, to-wit: The southeasterly 5 acres of the southerly 10 acres in Block 83 of The Maclay Rancho Ex Mission of San Fernando, as shown on a map recorded in Book 37, pages 5 to 16, inclusive, of Miscell-aneous Records of Los Angeles County. Except the waters of the Los Angeles River and its branches Wwned by the City of Los Angeles. Copied by Mc Cullough April 23, 1941; compared by Stephens. PLATTED ON INDEX MAP NO. 53 . BY H. B. R. PLATTED ON CADASTRAL MAP NO. BY PLATTED ON ASSESSOR'S BOOK NO. 285 BY Atkins 1-14-42 CHECKED BY A MANAGEL CROSS REFERENCED BY L. WILLIS 59-41

Recorded in Book 18383 Page 16 Official Records April 11, 1941 Grantor: Petroleum Trading Company, Ltd., Grantee: <u>The Metropolitan Water District of Southern California</u> Nature of Conveyance: Permanent Easement 1408-15-1 Date of Conveyance: March 27, 1941 See C.F. 2129 \$10.00 Consideration Tunnel for water transportation Granted for: That portion of Lot 2 of Tract No. 8888, in the City Description: and County of Los Angeles, State of California, as per map recorded in Book 132, pages 55 to 58 inclusive of Maps, Records of said County, which is included within a strip of land 15 feet wide, lying 7.5 feet on each side of the following described survey line: Beginning at a point in the Westerly prolongation of the Southerly line of Lot 55 of Tract No. 8945, as per map recorded in Book 122, pages 92 to 96 inclusive of Maps, Records of said County, said point being 15.35 feet Westerly, measured along said Westerly prolongation, from the Southwest corner of said Lot 55; thence South 12°23'52" West, a distance of 521.74 feet to a point of intersection of said survey line with a line perpendicular therewith; said perpendicular line marks the Southerly end of said strip of land 15 feet wide; thence contin-uing S.12°23'52" W., a distance of 122.54 feet, more or less, to a point in that certain course having a bearing of N.56°14'31" E. and a length of 26 feet, as described under Parcel No. 2 in the easement as granted from the Bank of America to the City of Los Angeles and recorded in Book 10772, page 211, Official Records of said County, said point being 8.61 feet Southwesterly, measured along said certain course, from its Northeasterly extremity. The side lines of the above described strip of land terminate Northerly in the Northerly line of said L ot 2. Containing 0.181 acres, more or less. Subject to rights of way and easements of record. Accepted by The Metropolitan Water District of Southern California Resolution No. 1042 Copied by Mc Cullough April 23, 1941; compared by Stephens. PLATTED ON INEDEX MAP NO. 40 % BY H.B.R. PLATTED ON CADASTRAL MAP NO. BY BY MOORE 1 - 21-42 PLATTED ON ASSESSOR'S BOOK NO. 526 OK CHECKED BY H. M. KIMBALL CROSS REFERENCED BY L. Willis 5-9-41 Recorded in Book 18303 Page 303 Official Records April 11, 1941 Petroleum Trading Company, Ltd. Grantor: Grantee: <u>The Metropolitan Water District of Southern California</u> Nature of Conveyance: Permanent Easement 1408-15-7 Date of Conveyance: March 27, 1941 1408-15-9 Consideration: \$10.00 Water Transportation See CF 2129 That portion of Lot 2 of Tract No. 8888, in the City and County of Los Angeles, State of California, as per map recorded in Book 132, pages 55 to 58 Granted for: Description: inclusive of Maps, Records of said County, described as follows: Beginning at a point in that certain curve in the Southerly boundary of said Lot 2 as shown on Map of Tract No. 8888, as having a radius of 90 feet and a length of 146.59 feet, said point being 62.76 feet Westerly, measured along said certain curve from its most Easterly terminus; thence Northeasterly along a curve concave to the Northwest, tangent to said certain curve and having a radius of 28 feet, a distance of 26.79 feet; thence North 29°42'11" East, tangent to said curve, a distance of 66.78 feet; thence S.60°17'49" E., a distance of 7.50 feet: thence Northeasterly along a curve concave to the Southeast and having a 1 . A E-47

radius of 156.59 feet, a distance of 71.30 feet, a radial line at the beginning of said curve bears N.60°17'49" W.; thence Northerly along a curve concave to the West, tangent to said last-mentioned curve and having a radius of 57.47 feet, a distance of 63.77 feet; thence N.7°47'29"W., tangent to said curve, a distance of 21.55 feet; thence Northerly along a curve concave to the East, tangent to said course and **having a** radius of 91.95 feet, a distance of 70.74 feet; thence N.36°17'21" E., tangent to said curve, a distance of 135.42 feet; thence Northerly along a curve concave to the West, tangent to said course and having a radius of 164.94 feet, a distance of 91.87 feet; thence N.0°34'20" W., a distance of 87.10 feet; thence Northwesterly along a curve concave to the Southwest and having a radius of 157.65 feet, a distance of 13.06 feet, a radial line at the beginning of said curve bears N.60°59' 22" E.; thence N.33°45'29" W., tangent to said curve, a distance of 29.07 feet; thence S.4°11'01" E., a distance of 121.58 feet; thence Southerly along a curve concave to the West and having a radius of 149.94 feet, a distance of 83.51 feet, a radial line at the beginning of said curve bears S.85°36'52" E.; thence S.36°17' 21" W., tangent to said curve, a distance of 135.42 feet; thence southerly along a curve convave to the East, tangent to said course and having a radius of 106.95 feet, a distance of 82.28 feet; thence S.7°47'29" E., tangent to said curve, a distance of 21.55 feet; thence Southerly along a curve concave to the West, tangent to said course and having a radius of 42.47 feet, a distance of 47.13 feet; thence Southwesterly along a curve concave to the Southeast, tangent to said last mentioned curve and having a radius of 171.59 feet, a distance of 58.41 feet; thence S.36°17' 12" W., tangent to said curve, a distance of 116.32 feet to a point in the above described certain curve; thence Easterly along said certain curve, a distance of 10.00 feet to the point of begin

ning. Containing 0.227 acres, more or less. ALSO, that portion of Lot 2 of Tract No. 8888, in the City of and County of Los Angeles, State of California, as per map recorded in Book 132, pages 55 to 58 inclusive of Mans, Fecords of said County, described as follows:

Commencing at the Northeasterly extremity of that certain course having a bearing of North 56°14'31" East, and a length of 26 feet, as described under Parcel No. 2 in the easement as granted from the Bank of America to the City of Los Angeles and recorded in Book 10772, page 211, Official Records of said County; thence Southeasterly along a curve, concave to the Southwest, tangent to a line bearing S.33°45'29" E. and having a radius of 157.65 feet, a distance of 13.06 feet to the true point of beginning; thence continuing Southwesterly along said curve, a distance of 60.80 feet; thence S.83°95'99" W., a distance of 18.17 feet; thence N.0°34'20" W., a distance of 59.66 feet to the point of beginning. Containing 0.015 acres, more or less.

the point of beginning. Containing 0.015 acres, more or less. Subject to easement in favor of the City of LosAngeles for Sanitary sewer and storm drain purposes as recorded in Book 10772, page 211, Official Records of said County.

Together with the right to discharge water from Grantee's Hollywood Tunnel into the existing natural water course near the Northerly end of said strip of land, in the event the Grantee deems it necessary to drain said tunnel. Accepted by The Metropolitan Water District of Southern California Copied by Mc Cullough April 23, 1941; compared by Stephens.

 PLATTED ON INDEX MAP NO. 40\*\*
 BY H. B. C.

 PLATTED ON CADASTRAL MAP NO.
 BY

 PLATTED ON ASSESSOR'S BOOK NO. 526 of BY MOORE1-21-42.

 CHECKED BY N. M. KIMBALL
 CROSS REFERENCED BY L.Willis 5-9:41

Recorded in Book 18376 Page 45 Official Records April 12, 1941 Grantor: John W. Lee and Augusta Lee Grantee: <u>State of California</u>

Grantee: <u>State of California</u> Nature of Conveyance: Grant Deed Date of Conveyance: March 21, 1941 Consideration: \$10.00 Granted for:

C.S.B-1552-1.

51

Description: <u>PARCEL 1</u> That portion of Lot 17 in Block 25 of Tract No. 7521, as per map recorded in Book 90, pages 16 to 20, inclusive, of Maps, records of Los Angeles County, lying southwesterly of a line parallel with and distant Northeasterly 95 feet, measured at right angles, from the center line of Firestone Boulevard, 100 feet wide shown as Manchester Boulevard on said map.

PARCEL 2 That portion of said Lot 17, described as follows: Beginning at the intersection of the easterly line of said lot with the northeasterly line of Parcel 1 above; thence Northwesterly along said northeasterly line 12.5 feet; thence Northeasterly in a direct line to a point in said easterly line distant Northerly thereon 12.5 feet from the point of beginning; thence Southerly along said easterly line 12.5 feet to said point of beginning. This conveyance is made for purposes of a freeway and adjacent service road and, for the considerations named above, the grantors hereby grant to the grantee all rights of ingress to or egress from the remaining portion of said Lot 17, to or from said freeway, provided, however, that such remaining portion shall abut upon and have access to said service road which will be connected with said freeway only at such points as may be established by public authority. Accepted by State of California March 29, 1941

Copied by Mc Cullough April 23, 1941; compared by Stephens.

 PLATTED ON INDEX MAP NO.
 34
 BY
 Green 12.1.41

 PLATTED ON CADASTRAL MAP NO.
 BY

 PLATTED ON ASSESSOR'S BOOK NO. 348
 BY Moore 1-20-42

CHECKED BY M. M. KIMBALL CROSS REFERENCED BY E POGGIONE NOV 12 1941

Recorded in Book 18363 Page 79 Official Records April 12, 1941 Grantor: Lawrence Haussinger and Jessie Elmira Houssinger Grantee: <u>State of California</u> Nature of Conveyance: Grant Deed Date of Conveyance: February 24, 1941 Consideration: \$10.00 Granted for: Description: Lot 23 in Block 10 of Ramona Park, as per map recorded in Book 11, page 114 of Maps, in the office of the County Recorder of said County. Subject to reservations, restrictions and easements of record Accepted by State of California March 29, 1941 Copied by Mc Cullough April 23, 1941; compared by Stephens.

 PLATTED ON INDEX MAP NO.
 Map NO.
 Map NO.

 PLATTED ON CADASTRAL MAP NO.
 BY

 PLATTED ON ASSESSOR'S BOOK NO.
 BY

 CHECKED BY
 CROSS REFERENCED BY
 L. willis 5-12-41

0/11 52

Grantor:

Grantee:

Nature of Conveyance: Grant Deed Date of Conveyance: March 21, 1941 CE B-1690 \$10.00 Consideration: Sht 2 Freeway That portion of Lot 66 of Tract No. 6112 as per map recorded in Book 95, page 90 of Maps, in the office Granted for: Description: of the County Recorder of said County, described as follows: Beginning at the Northeasterly corner of said Lot; thence Westerly along the Northerly line of said Lot to the Northwesterl y corner thereof; thence Southerly along the Westerly line of said Lot to a line parallel with and distant 32 feet Southerly, measured Lot to a line parallel with and distant 32 feet Southerly, measured at right angles, from said Northerly line of said Lot; thence Easterly along said parallel line a distance of 35.96 feet; thence Southeasterly along a curve concave southwesterly, tangent to ladt described course and having a radius of 15 feet, through and angle of 90°22'50", an arc distance of 23.66 feet to the point of tangency thereof with the Easterly line of said Lot; said point of tangency being distant along said Easterly line 47.10 feet Southerly from said Northeasterly corner; thence Northerl y along said Easterly line a distance of 47.10 feet to the point of beginning. This conveyance is made for purposes of a freeway and adjacent This conveyance is made for purposes of a freeway and adjacent outer highway and, for the considerations named above, the grantors hereby grant to the grantee all rights of ingress to or egress from grantor's remaining portion of said Lot 66, to or from said freeway, provided, however, that such remaining portion of said lot shall abut upon and have access to said outer highway which will be connected with said freeway only at such points as may be established by public authority. Accepted by State of California March 29, 1941 Copied by Mc Cullough April 23, 1941; compared by Stephens. 8 BY Hyde 10-28-41 PLATTED ON INDEX MAP NO. PLATTED ON CADASTRAL MAP NO. ·BY BY Atkins 1-16-42 PLATTED ON ASSESSOR'S BOOK NO.449 CHECKED BY M. M. KIMBALL CROSS REFERENCED BY \_\_\_\_ Willis 5.12-41 Recorded in Book 18338 Page 182 Official Records April 12, 1941 Elma W. Evans Grantor: CSB 596 State of California Grantee: Nature of Conveyance: Grant Deed C.S.B-1786-3 Date of Canveyance: March 25, 1941 Consideration: \$10.00 Granted for: Freeway Those portions of Lots 7 and 8 in Block 28 of Phillips Tract (shown on map tthereof recorded in Book 9 at Description: pages 3 and 4 of Miscellaneous Records, in the office of the County Recorder of said Los Angeles County) described as follows: Beginning at the point of intersection of the west line of said Lot 7 with the north line of those portions of said lots described in deed to the State of California, recorded in Book 12125 at page 48 of Official Records of said County (said north line being also the north line of Garvey avenue, 100 feet wide, as shown on County Surveyor's Map No. B-596, on file in the office of the County Surveyor of said County); thence along said north line. S.89°19'40" For to the east line of said Lot 8: thence line, S.89°19'40" E., to the east line of said Lot 8; thence along said east line, N.0°13'25" W., to a line parallel with and distant 212 feet Northerl y, measured at right angles, from the center line of said Garvey Avenue; thence along said parallel line, E-47

Recorded in Book 18368 Page 70 Official Records April 12, 1941 William L. Raymond and Jean K. Raymond

State of California

N.89°19'40" W., 39.64 feet; thence Westerl y and tangent to the last described course, along a **EXEX** curve, concave Southerly, having a radius of 271 feet, through an angle of 17°02', an arc distance of 80.56 feet; thence tangent to said curve, S.73°38' 20" W., 201.21 feet; thence Westerl y and tangent to the last described course, along a curve, concave Northerly, having a radius of 779 feet, through an angle of 17°02', an arc distance of 231.59 feet to the point of tangency thereof with a line parallel with and distant 107 feet Northerly, measured at right angles, from the said center line of Garvey Avenue; thence along said parallel line, N.89°19'40" W., to the said west line of Lot 7; thence Southerly along said west line to the point of beginning. ALSO that portion of said Lot 8 described as follows:

Beginning at the point of intersection of the east line of said Lot 3 with said line which is parallel with and distant 212 feet Northerly, measured at right angles, from said center line of Garvey Avenue; thence Northerly along said east line, 10 feet; thence Southwesterly in a direct line to a point on said parallel line, distant Westerly thereon, 15 feet from said point of intersection; thence Easterly along said parallel line, 15 feet to said point of beginning. ALSO all right, title and interest in and to those portions of said Lots 7 and 8 described in said deed to the State of California. ALSO for the consideration named above, mathe undersigned hereby grants to the State of California the privilege and right to extend and maintain drainage structures, 1 to 1 excavation slopes and 1-1/2 to 1 embankment slopes upon said Lots 7 and8, beyond the limits of the above described portions thereof, where required for the construction and maintenance of roadbeds accupying the whole of said portions; also the privilege and right to plant and maintain plants, grass, and/or trees on said slopes for the protection and beautification of same.

This conveyance is made for purposes of a freeway and adjacent service road and, A<sup>LPO</sup> for the consideration named above, the grantor hereby grants to the grantee all rights of ingress to or egress from the remaining portions of Lots 7 and 8 to or from said freeway, provided, however, that such remaining portions shall abut upon and have access to said service road which will be connected with said freeway only at such points as may be established by public authority.

Accepted by State of California March 29, 1941 Copied by Mc Cullough April 23, 1941; compared by Stephens.

PLATTED ON INDEX MAP NO. 47 BY Hyde. 5-21-41 PLATTED ON CADASTRAL MAP NO. BY

PLATTED ON ASSESSOR'S BOOK NO.415 BY Atkins 1-29-42

CHECKED BY H. M. KIMBALL CROSS REFERENCED BY L. WILLS 5-12-41

Recorded in Book 18300 Page 332 Official Records April 12, 1941 Grantor: Ernest R. Hayward and Helen M. Hayward Grantee: <u>State of California</u> Nature of Conveyance: Grant Deed C S B-1691 Date of Conveyance: March 25, 1941 Consideration: \$10.00 Granted for: Description: Lot 13 of Tract No. 2826, as per map reforded in Book 28, pages 47 and 48 of Maps, in the office of the County Recorder of said County. EXCEPTING THEREFROM, the East 45 feet thereof. Accepted by State of California March 29, 1941

Copied by Mc Cullough April 24, 1941; compared by Stephens.

K.H.B. PLATTED ON INDEX MAP NO. or BY PLATTED ON CADASTRAL MAP NO. /38 B 257 ΒY DeLancey 10-8-41 PLATTED ON ASSESSOR'S BOOK NO. 375. BY Shight CHECKED BY \_\_\_\_\_ A. M. KIMBALL CROSS REFERENCED BY L. WILLIS 5-12-41 Hecorded in Book 18296 Page 315 Official Records April 12, 1941 Emma V. Thiessen Grantor: Los Angeles City School District of Los Angeles County Grantee: Nature of Conveyance: Grant Deed Date of Conveyance: March 20, 1941 \$10.00 Consideration: Granted for: Lot Two Hundred Ninety-nine (299) of Tract Number Description: Forty-seven Hundred Minety-mine (299) of Tract Number Forty-seven Hundred Fifty-three (4753) in the City of South Gate, County of Los Angeles, State of California, as per map recorded in Book 50 Page 51 of Maps, in the office of the County Recorder of said County. EXCEPT the West 40 feet thereof. SUBJECT TO: 1. All General and Special taxes for 1941-42. 2. Conditions, restrictions, reservations, rights, rights of way and easements, now of record, if any. Accepted by Board of Education April 7, 1941 Copied by Mc Cullough April 24, 1941; compared by Stephens. PLATTED ON INDEX MAP NO. 32 % BY H.B.R. PLATTED ON CADASTRAL MAP NO. 928221 BY Mickey 2-2-42 725 BY PLATTED ON ASSESSOR'S BOOK NO. CHECKED BY M. M. KIMBALL CROSS REFERENCED BY \_L. WILLIS 5-12-41 Recorded in Book 18296 Page 512 Official Records April 12, 1941 Trinidad Basulto and Delfina Basulto who acquired title Grantor: as Delfina Medina Grantee: <u>Housing Authority of the County of Los Angeles</u> Nature of Conveyance: Grant Deed Date of Conveyance: April 7, 1941 Consideration: \$**10.0**0 Granted for : Lot 51 of Tract 4824, as per map recorded in Book 52 Page 74 of Maps, in the office of the County Description: Recorder of said County. Subject to: Second half taxes for the fiscal year 1940-41; Conditions, restrictions, reservations and rights of way of record, if any. Accepted by The Housing Authority of the County of Los Angeles (March 26, 1941) Copied by Mc Cullough April 24, 1941; compared by Stephens. PLATTED ON INDEX MAP NO. 36 .K BY H.B.E. PDATTED ON CADASTRAL MAP NO. 126 B 237 BY De Lancey 9-8-41 Alkins 1-9-42 PLATTED ON ASSESSOR'S BOOK NO. 325 BY CHECKED BY H. M. KIMBALL CROSS REFERENCED BY L. Willis 5-9-41

Recorded in Book 18287 Page 373 Official Records April 12, 1941 Grantor: Ophelia Northern Curtis formerly Ophelia Northern Housing Authority of the City of Los Angeles Grantee: Nature of Conveyance: Warranty Deed Date of Conveyance: March 28, 1941 \$1150**.**00 Consideration: Granted for: Description: Lot 6, except the Northerly 27 feet thereof and all of Lot 7 in Block "F", of the Furlong Home Tract, in the City of Los Angeles, as per map recorded in Book 6 Page 116 of Maps in the office of the County Recorder of said County; ALOO the West half of Holmes Avenue adjoining said land on the East; together with all improvements, hereditaments and appurtenances thereunto belonging, free and clear of all liens (except liens for current taxes and assessments), easements (except an easement for street purposes over that portion of said property in cluded within the lines of Holmes Avenue as dedicated on the map of said Furlong Home Tract, as per map recorded in Book 6, Page 116 of Maps in the office of the County Recorder of Los Angeles County), restrictions, delinquent taxes and assessments, leases and encumbrances of any kind, existing or inchoate, and together with any and all right, title and interest of party of the first part in and to any streets or alleys adjoining or abutting upon said property. Accepted by Housing Authority April 2, 1941 Copied by Mc Cullough April 24, 1941; compared by Stephens. PLATTED ON INDEX MAP NO. Zek BY H.B.R. PLATTED ON CADASTRAL MAP MO. 1088213 BY PLATTED ON ASSESSOR'S BOOK NO. \_ BY CROSS REFERENCED BY L. WILLS 5-9-41 CHECKED BY Document Number 3795-J Entered on Certificate Number V-141 February 17, 1941 Grantor: Lester I. DeDiemar and Phyllis L. DeDiemar Grantee: Whittier Union High School District of L.A. County Nature of Conveyance: Grant Deed Date of Conveyance: January 20, 1941 Consideration: \_\$10.00 Granted for: Lots 5 and 6 of Tract No. 5192, as per map recorded Description: in Book 58, Page 22 of Maps, in the office of the Recorder of April County. Subject to second installment of taxes for the fiscal year of 1940-41 Accepted by Whittier Union High School Dist. of L.A. County February 5, 1941 Copied by Mc Cullough April 24, 1941; compared by Stephens PLATTED ON INDEX MOP NO. 37 es BY H.B.R. PLATTED ON CADASSRAL MAP NO. RY 0 BY Kimball 5-7-14/ PLATTED ON ASSESSOR'S BOOK NO. 345 Kinball CROSS REFERENCED BY CHECKED BY

55

Grantor:

Grantee:

E-47

Document Number 3694-J

Nature of Conveyance: Grant Deed Date of Conveyance: January 23, 1941 Condideration: \$10.00 Granted for: Freeway That portion of the East 1/2 of the West 1/2 of the SW 1/4 of the SE 1/4 of Section 21, T.3 S., R.11 W., Description: in the Rancho Los Acyotes, lying southwesterly of a line parallel with and distant Northeasterly 95 feet, measured at right angles, from the center line of Firestone Boulevard, 80 feet wide, as shown on map filed in Case No. 268704 of the Superior Court of the State of California, in and for the County of Los Angeles, and filed as Document No. 8357-C under Certificate of Title No. HG-67975 on file in the office of the Registrar of Titles of Los Angeles County. EXCEPTING therefrom the Westerly 10 feet thereof. SUBJECT to the easement for public road and highway purposes over that portion thereof included within said Firestone Boulevard, as per said Document No. 3357-C. This conveyance is made for the purposes of a freeway and adjacent service road and, for the considerations named above, the grantor hereby grants to the grantem all rights of ingress to or egress from grantor's remaining property, to or from said freeway, provided however, that such remaining property of the grantor provided, however, that such remaining property of the grantor shall abut upon and have access to said service road which will be connected with said freeway only at such points as may be established by public authority. Accepted by State of California February 3, 1941 Copied by Mc Cullough April 24, 1941; compared by Stephens. 34 BY PLATTED ON INDEX MAP NO. PLATTED ON CADASTRAL MAP NO. BΥ BY Kunball 5-7-41 PLATTED ON ABSESSOR'S BOOK NO. 152 Kuubell CROSS REFERENCED BY CHECKED BY Document Number 3971-J Entered on Certificates Number V-206 & JL-85082, Feb. 19, 1941 Grantor: Harold Gale Clague and Dewitt Edward Clague Grantee: <u>State of California</u> Nature of Conveyance: Grant Deed C.S.B-1786-2 C.S.B-596 Date of Conveyance: February 1, 1941 Consideration: \$10.00 Freeway Granted for: That portion of Lot 3 of the Reichard Tract (shown on map thereof recorded in Book 10 at page 121 of Maps, records of said County) EXCEPTING THEREFROM Description: the Westerly 14 feet thereof, described as follows: Beginning at the point of intersection of the east line of said Lot 3 with the north line of that portion thereof acquired by the County of Los Angeles in Final Decree rendered in Case No. 269877 of the Superior Court of the State of California, in and for said County, a copy of which Decree is recorded in Book 10043 at page 297 of Official Records of said County; thence along said north line, N.89°19'40" W., to the east line of said Westerly 14 feet of Lot 3; thence Northerly along said east line to a line parallel with and distant 77 feet, measured at right angles, from said north line; thence along said parallel line, S.89°19'40" E., to the east line of said lot; thence Southerly along said last mentioned east line to the point of beginning. SUBJECT to an easement for a State Highway over the South 20 feet of the above described portion of said Lot 3, as granted to the State of Calif-ornia by deed registered as Document No. 2027 B or Contificate of

ornia by deed registered as Document No. 8037-B on Certificate of

Entered on Certificates Number S-281 & V-99, Feb. 14, 1941

Crown Zellerbach Corporation

State of California

Title No. FN-54575 of Register of Titles, in the office of the Registrar of Titles of said Los Angeles County. The north line of said easement being also the north line of Garvey Avenue, 100 feet wide, as shown on County Surveyor's Map No. B-596, on file in the office of the County Surveyor of said Los Angeles County.

ALSO for the consideration named above, the undersigned hereby grant to the State of California the privilege and right to extend and maintain drainage structures, 1 to 1 excavation slopes and 1-1/2 to 1 embankment slopes upon the grantors' remaining portion of said Lot 3, beyond the limits of the above described portions thereof, where required for the construction and maintenance of roadbeds occupying the full width of said portions; also the privilege and right to plant and maintain grass, plants, and/or trees on said slopes for the protection and beautification of same.

This conveyance is made for the purposes of a freeway and adjacent service road and ALSO for the consideration named above, the grantors hereby grant to the grantee all rights of ingress to or egress from grantors' remaining portion of said Lot 3, to or from said freeway, provided, however, that such remaining portion shall abut upon and have access to said service road which will be connected with said freeway only at such points as may be established by public authority.

And further, the undersigned hereby grant to the State of California any reversionary right, title or interest in and to that said portion of Lot 3 described in said Final Decree above mentioned. Accepted by State of <sup>C</sup>alifornia February 15, 1941

Copied by Mc Cullough April 24, 1941; compared by Stephens.

PLATTED ON INDEX MAP NO. 47 BY Hyde 5-22-41 PLATTED ON CADASTRAL MAP NO. BY PLATTED ON ASSESSOR'S BOOK NO. 415 BY Limball 5-6-41 CHECKED BY LIMBAL CROSS REFERENCED BY L. WILLIS 5-12-41

Document Number 3969-J Entered on Certificate NumberGM-62007, Feb. 19, 1941 Grantor: Henry E. Stout and Minnie May Stout Grantee: <u>State of California</u> Nature of Conveyance: Highway Deed C.S.B. 1551-1 Date of Conveyance: November 30, 1940 Consideration: \$1.00 Granted for: <u>Public Highway</u>

Description: A strip of land 25 feet wide, being the Easterly 25 feet of that portion of Lots 28 and 29 of Cohn's Partition of Lots 25, 28 and 30, as per

map recorded in Book 60, Page 5, Miscellaneous Records, in the office of the County Recorder of said County, described in Certificate of Title No. GM-62007, filed in the office of the Registrar of Titles of Los Angeles County.

For the considerations named above, the undersigned hereby grant to the State of California the privilege and right to **extend** and maintain drainage structures, 1 to 1 excavation slopes and 1-1/2 to 1 embankment slopes on the land of the undersigned, beyond the limits of the above described strip of land, where required for the construction and maintenance of a 100-foot width of roadbed; also the privilege and right to plant and maintain grass, plants, and/or trees on said slopes for the protection and beautification of same. Accepted by State of California December 9, 1940 Copied by Mc Cullough April 24, 1941; compared by Stephens.

PLATTED ON INDEX MAP NO.

PLATTED ON CADASTRAL MAP NO.

PLATTED ON ASSESSOR'S BOOK NO.

CROSS REFERENCED BY L. WILLIS 5-12-41 CHECKED BY H. M. KIMBALL Document Number 4032-J. Entered on Certificate Number KW-96163, Feb. 20, 1941 William Monia Grantor: <u>State of California</u> Grantee: CSB-1549 Nature of Conveyance: Highway Deed Date of Conveyance: Janruary 15, 1941 Consideration: \$1.00 Granted for: Public Highway Description: All that certain real property hereinafter described, lying and being in the County of Los Angeles, State of California, and particularly described as follows, to-wit: That portion of the NE 1/4 of the SE 1/4 of Section 3 T.1 S., R.10 W., S.B.B.& M., described in Certificate of Title No. KW-96163 filed in the office of the Registrar of Titles of said Los Angeles County, included within a strip of land lying Easterly of a line which is parallel with and distant 50 feet , measured at right angles, from the East line of said Westerly, Section 3. For the considerations named above, the undersigned hereby grants to the State of California the privilege and right to extend and maintain drainage structures, 1 to 1 excavation slopes and 1-1/2 to 1 embankment slopes on the land of the undersigned, beyond the limits of the above described strip of land, where required for the construction and maintenance of a 100-foot width of roadbed; also the privilege and right to plant and maintain grass, plants, and/or trees on said slopes for the protection and beautification of same. Accepted by State of California Janruary 30, 1941 Copied by Mc Cullough April 24, 1941; compared by Stephens. 47 BY Hyde 5-21-41 PLATTED ON INDEX MAP NO. PLATTED ON CADASTRAL MAP NO. BY 335 BY Atkins 5-8-41 PLATTED ON ASSESSOR'S BOOK NO. \_ M. M. KIMBALL CHECKED BY \_ CROSS REFERENCED BY L. Willis 5-12-41 Recorded in Book 18294 Page 266 Official Records April 14, 1941 Grantor: Mae Crockett and J.F. Crockett Grantee: <u>State of California</u> Nature of Conveyance: Grant Deed C.S.B-1548 Date of Conveyance: December 12, 1940 Consideration: \$10.00 Granted for: That portion of Lot 12 of Tract No. 3097 as per map recorded in Book 32, page 12 of Maps, records Description: of said County, described as follows: Beginning at the intersection of the westerly line of said-Lot, with a line parallel with and distant 20 feet northerly, measured at right angles, from the southerly line of said Lot; thence Easterly along said parallel line a distance of 39.26 feet; thence Northwesterly in a direct line to a point in said westerly line distant thereon 18.07 feet northerly from said intersection; thence Southerly along said westerly line, 18.07 feet to the point of beginning. Accepted by State of California April 2, 1941 Conjed by Mc Cullough April 25, 1941; compared by Stephens.

36 BY Hyde 5-13-41

118 BY Atkins 5-12-41

BY

59 40 BY Hyde 5-2-41 PLATTED ON INDEX MAP NO. 1328187 BY PLATTED ON CADASTRAL MAP NO. PLATTED ON ASSESSOR'S BOOK NO. 307 BY Kumbell 5-8-44 CHECKED BY Limball CROSS REFERENCED BY L. Willis 5-28-4 Recorded in Book 18288 Page 340 Official Records April 14, 1941 Grantor: Standard Oil Company of California Grantee: State of California Nature of Conveyance: Quitclaim Deed C.J. B-1548 Date of Conveyance: March 20, 1941 Consideration: \$1.00 Granted for: Description: All leasehold interest in that real property in the City of Burbank, County of Los Angeles, State of California, described as: That portion of Lot 12 of Tract No. 3097 as per map recorded in Book 32, page 12 of Maps, records of said County, described as follows: as follows: Beginning at the intersection of the westerly line of said Lot, with a line parallel with and distant 20 feet northerly, measured at right angles, from the southerly line of said Lot; thence Easterly along said parallel line a distance of 39.26 feet; thence Northwesterly in a direct line to a point in said westerly line distant?thereon 18.07 feet northerly from said intersection; thence Southerly along said westerly line, 13.07 feet to the point of beginning. Accepted by State of California April 2, 1941 Conied by Mc Cullough April 25, 1941; compared by Stephens

100

E-47

Copied by Mc Cullough April 25, 1941; compared by Stephens.

40 BY Hyde 5-2-41 PLATTED ON INDEX MAP NO. PLATTED ON CADASTRAL MAP NO. 182 B187 BY PLATTED ON ASSESSOR'S BOOK NO. 307 OK BYAtkins 1-21-42 CHECKED BY H. M. KIMBALL CROSS REFERENCED BY \_\_\_\_. Killis -5.28-41

Recorded in Book 18318 Page 186 Official Records April 14, 1941 Grantor: Horace Edwin Beals CSB 1283 State of California Grantee: Nature of Conveyance: Highway Deed Date of Conveyance: March 27, 1941 Consideration: \$1.00 Public Highway A strip of land 20 feet wide, being the westerly 20 feet of Lot 2 in Block "J" of Michillinda as Granted for: Description: maps in the office of the Recorder of said Los Angeles County. Accepted by State of California April 3, 1941

Copied by Mc Cullough April 25, 1941; compared by Stephens. 44 BY 1.H. Brown 5-6- -1 PLATTED ON INDEX MAP NO.

PLATTED ON CADASTRAL MAP NO. 159 B 265 BY DeLancey 5-2-41 PLATTED ON ASSESSOR'S BOOK NO. 768 BY HORNBROOK 1.9.42 CROSS REFERENCED BY 1 Willis 5-12-41 CHECKED BY H. M. KIMBALL

60 Document Number 5062-J Entered on Certificate Number R-114 March 7, 1941 Olen Mc Elhaney and Cecilia M. Mc Elhaney Grntor: Grantee: <u>County of Los Angeles</u> Nature of Conveyance: Road Deed Grantee: January 8, 1941 Date of Conveyance: Consideration: Granted for: <u>Mabel Avenue</u> COMPLETE AS TO SIGNATURES Search No. 1-7 C.S. Map No. Road Dist. 106 That portion of the southerly 315 feet of the east-erly 50 feet of the westerly 150 feet of Lot 1, Description: Tract No. 830, as shown on map recorded in Book 16, page 117, of Maps, records of the County of Los Angeles, within a strip of land 60 feet wide, lying northerly of and adjacent to the easterly prolongation of the southerly line of Mabel Avenue as shown on map of Tract No. 10231, recorded in Book 175, page 30 et seq., of Maps, records of said county. To be known as Mabel Avenue. Description approved 1-23-41 by F. W. Haskell Dep. Co. Surveyor Form approved by W.B.McKesson Dept Co. Counsel Accepted by Board of Sun. Feb. 4, 1941 Min. Vol. 265 Page -Copied by Mc Cullough April 25, 1941; compared by Stephens. 37 BY E.L.Stimple 7.7.41 PLATTED ON INDEX MAP NO. Woodley 4-20-42 PLATTED ON CADASTRAL MAP NO. /32 8 265 DeLancey 10-2.41 ΒY Bilmight V-m-41 PLATTED ON ASSESSOR'S BOOK NO. 8/8 CROSS REFERENCED BY \_L. WILLS 5-20-41 CHECKED BY H. M. KIMBALL Recorded in Book 18297 Page 382 Official Records April 15, 1941 Clinton R. Douglas and Dorothy Douglas Grantor: Grantee: Housing Authority of the City of Los Angeles, California Nature of Conveyance: Warranty Deed Date of Conveyance: March 18, 1941 Consideration: \$1500.00 Granted for: Description: Lots 26 and 27 and the South 5 feet of Lot 25 of Sub of lot 25 of Jane's Subdivision of Block 47 of San Pedro, in the City of Los Angeles, as per map recorded in Book 52 Page 91, miscellaneous Records in the office of the County Recorder of said County, ALSO Lots 22 and 23 of Janes Subdivision of Block 47 of San Pedro, in the City of Los Angeles, as per map recorded in Book 5 Page 591, Miscellaneous Records in the office of the County Recorder of said County. Accepted by Housing Authority April 2, 1941 Copied by Mc Cullough April 25, 1941; compared by Stephens. PLATTED ON INDEX MAP NO.29 \*\* BY H.B.R. PLATTED ON CADASTRAL MAP NO. BY PLATTED ON ASSESSOR'S BOOK NO. 291 BY Mickey 2-6-42 CHECKED BY H. M. KIMBALL CROSS RERERNCED BY L. WILLIS 5.13.41 Recorded in Book 18342 Page 185 Official Records April 15, 1941 Grantor: Cave J. Couts State of California Grantee: Nature of Conveyance: Grant Deed C.S. B-1666-1 Date of Conveyance: March 18, 1941 Consideration: \$10.00 Granted for: Freeway

. . Description:

A strip of land 162 feet wide, being the northeasterly 162 feet of Lot 30 of East Laguna, as shown

on map marked "Exhibit A" and attached to the Decree of Partition, Superior Court Case No. B-81961, in and for the County of Los Angeles, State of California, a certified copy of which Decree is filed in Book 122, Page 162, et sec., of Official Records of said County.

This conveyance is made for purposes of a freeway and adjacent service road and, for the considerations named above, the grantor hereby grants to the grantee all rights of ingress to or egress from grantor's remaining property, to or from said freeway, provided, however, that such remaining property of the grantor shall abut upon and have access to said service road which will be connected with said freeway only at such points

which will be connected with said freeway only at such points as may be established by public authority. EXCEPTING and reserving to the grantor herein, his successors or assigns, all oil, oil rights, minerals, mineral rights, natural-gas, natural gas rights, and other hydrocarbons, by whatsoever name known, that may be within or withunder the land hereby conveyed, without, however, the right ever to drill, dig or mine through the surface of said land therefor, or otherwise in such manner as to endanger the freeway, service roads, ramps and other structures to be constructed by the State of California on said land. on said land.

Accepted by State of California April 3, 1941. Copied by Mc Cullough April 25, 1941; compared by Stephens.

36 BY Hyde 5-14-41 PLATTED ON INDEX MAP NO.

PLATTED ON CADASTRAL MAP NO. 1058245 BY

BY Atkins 2-5-42 PLATTED ON ASSESSOR'S BOOK NO.835

CHECKED BY H. M. KIMBALL CROSS REFERENCED BY E. POGGIONE OCT 7 1941

Recorded in Book 18365 Page 112 Official Records April 15, 1941 Carolina Winston Grantor: State of California Grantee:

Nature of Conveyance: Grant Deed

Date of Conveyance: March 21, 1941

Consideration: \$10.00 Freeway

Granted for:

A strip of land 162 feet wide, being the Northeast-Description: erly 162 feet of Lot 28 of East Laguna, as shown on of Partition, Superior Court Case No. B-81961, in and for the County of Los Angeles, State of California, a certified copy of which Decree is filed in Book 122, page 162, et see., of Official

C. S. B-1666-1.

Records of said County. This conveyance is made for purposes of a freeway and adjacent service road and, for the considerations named above, the grantor hereby grants to the grantee all rights of ingress to or egress from grantor's remaining property, to or from said freeway, provided, however, that such remaining property of the grantor shall abut upon and have access to said service road which will be connected with said freeway only at such points as may be

established by public authority.. EXCEPTING and reserving to the grantor herein, her successors or assigns, all oil, oil rights, minerals, mineral rights, natural gas, natural gas rights, and other hydrocarbons, by whatsoever mame known, that may be within or withunder the land hereby conveyed, without, however, the right ever to arill, dig or mine through the surface of said land therefor, or otherwise in such manner as to endanger the freeway, service roads, ramps and other structures to be constructed by the State of California on said land.

Accepted by State of California April 3, 1941 Copied by Mc Cullough April 25, 1941; compared by Stephens.

E-47

36 BY Hyde 5-14-41		
--------------------	--	--

PLATTED ON CADASTRAL MAP NO. 1058245 BY

PLATTED ON ASSESSOR'S BOOK NO. 835

PLATTED ON INDEX MAP NO.

BY Atkins 2-5-42

CHECKED BY H. M. KIMBALL CROSS REFERENCED BY E. POGGIONE OCT 7 1941

Recorded in Book 18365 Page 111 Official Records April 15, 1941 Grantor: Julia W. Flowers Grantee: <u>State of California</u>

Nature of Conveyance: Grant Deed Date of Conveyance: March 19, 1941 Consideration: \$10.00 Granted for: Freeway

C.S. B-1666-1.

Description: A strip of land 162 feet wide, being the northeasterly 162 feet of Lot 27 of East Laguna, as shown on map marked "Exhibit A" and attached to the Decree of Partition, Supprior Court Case No. B-81961, in and for the County of Los Angeles, State of California, a certified copy of which Decree is filed in Book 122, page 162, et seq., of Official Records of said County.

This conveyance is made for purposes of a freeway and adjacent service road and, for the considerations named above, the grantor hereby grants to the grantee all rights of ingress to or egress from grantor's remaining property, to or from said freeway, provided, however, that such remaining property of the grantor shall abut upon and have access to said service road which will be connected with said freeway only at such points as may be established by public authority.

EXCEPTING and reserving to the grantor herein, her successors or assigns, all oil, oil rights, minerals, mineral rights, natural gas, natural gas rights, and other hydrocarbons, by whatsoever name known, that may be within or withunder the land hereby conveyed, without, however, the right ever to drail, dig or mine through the surface of said land therefor, or otherwise in such manner as to endanger the freeway, service roads, ramps and other structures to be constructed by the State of California on said land.

Accepted by State of <sup>C</sup>alifornia April 3, 1941 Copied by Mc Cullough April 25, 1941; compared by Stephens.

PLATTED ON INDEX MAP NO. 36 BY Hyde 5-14-41

PLATTED ON CADASTRAL MAP NO. 105B245 BY

PLATTED ON ASSESSOR'S BOOK NO.835 BY Atkins 2-5-42

CHECKED BY N. M. KIMBALL CROSS REFERENCED BY E. POGGIONE OCT 7 941

Recorded in Book 18313 Page 265 Official Records April 15, 1941 Grantor: Michillinda Park Association, Inc. Grantee: State of California California

Grantee: <u>State of California</u> Nature of Conveyance: Grant Deed Date of onveyance: March 26, 1941 Consideration: \$10.00 Granted for:

Description: A strip of land 20 feet wide, being the most westerly 20 feet of Lot "L" of Michillinda as per map recorded

in Book 21, pages 14 and 15, of Maps, records of Los Angeles County, Said strip of land lies easterly of and adjoins the easterly line of Romemead Boulevard, shown as Walnut Avenue on said Map.

Accepted by State of California April 3, 1941 Copied by Mc Cullough April 25, 1941; compared by Stephens.

PLATTED ON INDEX MAP NO. 44 BY V.H. Brown 5-6-41 PLATTED ON CADASTRAL MAP NO. 1598265 BY De Lancey 5-2-41 BY HORNBROOK 1.9.42 PLATTED ON ASSESSOR'S BOOK NO. 768 CHECKED BY M. M. KIMBALL CROSS REFERENCED BY 1. WILLS 5-13-41 Recorded in Book 18342 Page 184 Official Records April 15, 1941 Grantor: Charles F. Smith Grantee: <u>State of California</u> CC.\$B.-1283 Nature of Conveyance: Highway Deed Date of Conveyance: March 5, 1941 Consideration: \$1.00 Granted for: <u>Public Highway</u> Description: <u>All that certain real property hereinafter described</u> lying and being in the County of Los Angeles, State of California, and particularly described as follows, to wit: A strip of land 20 feet wide, being the westerly 20 feet of Lot 1 in Block "H" of Michillinda, as per map recorded in Book 21, pages 14 and 15 of Maps, in the office of the Recorder of said Los Angeles County. Accepted by State of California March 29, 1941 Copied by Mc Cullough Apri 1 25, 1941; compared by Stephens. PLATTED ON INDEX MAP NO. \_\_\_\_\_ 44BY V.H. Brown 5-6- ~/ PLATTED ON CADASTRAL MAP NO. 159-8 265 BY DeLancey 5-2-41 PLATTED ON ASSESSOR'S BOOK NO. 768 \_\_ BY HERNERCOL 1-9-42 CHECKED BY M. M KIMPAIL CROSS REFERENCED BY \_\_\_\_\_ CROSS REFERENCED BY \_\_\_\_\_ Recorded in Book 18313 Page 264 Official Records April 15, 1941 Grantor: J. William Miles and Mabel I Miles Grantee: <u>State of California</u> Nature of Conveyance: Highway Deed Date of Conveyance: March 14, 1941 C.S.B. - 1283 Consideration: \$1.00 Public Highway Granted for: Description: All that certain real property, hereinafter described lying and being in the County of Los Angeles, State of California, and particularly described as follows, to wit: A strip of land 20 feet wide, being the westerly 20 feet of Lot 3 and the westerly 20 feet of the southerly 41.84 feet of Lot 2 in Block "G" of Michillinda, as per map recorded in Book 21, pages 14 and 15 of Maps, in the office of the Recorder of said Los Angeles County. Accepted by State of California March 29, 1941 Copied by Mc Cullough April 25, 1941; compared by Stephens. 44BY V.H. Brown 5-6-21 PLATTED ON INDEX MAP NO. PLATTED ON CADASTRAL MAP NO. 162 8265 BY HORN BROOK 1-9-42 BY PLATTED ON ASSESSOR'S BOOK NO. 768 CHECKED BY H. M. KHIBALL CROSS REFERENCED BY L. WILLS 5-13-41

Recorded in Book 18297 Page 384 Official Records April 15, 1941 Helen Hollingsworth Grantor: State of California Grantee: Nature of Conveyance: Highway Deed March 12, 1941 C.S.B. 117-3 Date of Conveyance: Consideration: \$1.00 Public Highway Granted for: All that certain real property, hereinafter described, lying and being in the County of Los Angeles, State Description: of California, and particularly described as follows, to wit: The Easterly 20 feet of the Southerly 50 feet of the North-erly 105 feet of Lot 181 of Bell Flower Acres, as per map recorded in Book 16, page 136 of Maps, records of said County; EXCEPTING THEFEFROM the Easterly 10 feet thereof, conveyed to the County of Los Angeles by deed recorded Feb. 26, 1932, in Book 11461 Page 112 of Official Records, records of said County. Accepted by State of California April 2, 1941; Conied by Mc Cullough April 25, 1941; compared by Stephens. 33 BY 1. H. Brown 4-30- 41 PLATTED ON INDEX MAP NO. PLATTED ON GADASTRAL MAP NO. ΒY Mickey 1-9-42 401 ΒY PLATTED ON ASSESSOR'S BOOK NO. H. M. KIMBALL CROSS REFERENCED BY CHECKED BY L.WIIIIS 5-13-41 Recorded in Book 18389 Page 30 Official Records April 15, 1941 Title Insurance and Trust Company Grantor: State of California Grantee: Nature of Conveyance: Grant Deed C.S. B-1666-1. Date of Conveyance: March 27, 1941 \$10.00 Consideration: Granted for: Freeway A strip of land 162 feet wide, being the North-easterly 162 feet of Lot 26 of East Laguna, as Description: shown on map marked "Exhibit A" and attached to the Decree of Partition, Superion Court Case No. B-81961, in and for the County of Los Angeles, State of California, a certified copy of which Decree is filed in Book 122, page 162, et seq., of Official Records of said County. This conveyance is made for purposes of a freeway and adjatent service road and, for the considerations named above, the grantor hereby grants to the grantee all rights of ingress to or egress from grantor's remaining property, to or from said freeway, provided, however, that such remaining property of the grantor shall abut upon and have access to said service road which will be connected with said freeway only at such points as may be established by public authority. EXCEPTING and reserving to the grantor herein, its successors or assigns, all oil, oilrrights, minerals, mineral rights, natural gas, natural gas rights, and other hydrocarbons, by whatsoever name known, that may be within or withunder the land hereby conveyed, without, however, the right ever to drill, dig or mine through the surface of said land therefor, or otherwise in such manner as to endanger the freeway, service roads, ramps and other structures to be constructed by the State of <sup>C</sup>alifornia on said land. Accepted by State of California April 3, 1941 copied by Mc Cullough April 25, 1941; compared by Stephens. 36 BY Hyde 5-14-41 PLATTED ON INDEX MAP NO. PLATTED ON CADASTRAL MAP NO. 1053:45 BY BY Atkins 2-5-42 PLATTED ON ASSESSOR'S BOOK NO.835 CROSS REFERENCED BY E. POGGIONE OCT 7 <u>\_\_\_\_</u> CHECKED BY H. M. KIMBALL

Recorded in Book 18340 Page 187 Official Records April 15, 1941 Title Insurance and Trust Company Grantor:

Grantee: State of California

Nature of Conveyance: Highway Deed Date of Conveyance: March 22, 1941 Highway Deed - - Easement \$1.00 Consideration: See page 66A

Granted for: Description:

<u>Highway purposes</u>

That portion of Allotment No. 2 to Bonifacio Marquez of Rancho Boca de Santa Monica as per map.

filed in Case No. 2405 of the Seventeenth Judicial District Court of Los Angeles County, lying within a strip of land 80 feet wide, being 40 feet on each side of the following described center line:

Beginning at a point which bears N.21º06'47" W. 6690.47 feet from the Northeasterly terminus of that certain course having a bearing of N. 67°57'15" E. and a length of 300 feet in the center line of the 80-foot strip of land described in Parcel B 25- 259 l in deed to the State of California recorded in Book 15962 B<sup>24</sup> Page 277 of Official Records of said County; thence from said POINT OF BEGINNING, N.80°28'25" W., a distance of 48 feet; thence Northwesterly along a curve concave Northeasterly, tangent to last described course, and having a radius of 300 feet, through an angle of 76°31'10", an arc distance of 400.65 feet; thence tangent N.3°57'15" W. a distance of 238.19 feet; thence North-erly along a curve concave easterly, tangent to last described course, and having a radius of 400 feet, through an angle of 21°48'00", an arc distance of 152.19 feet; thence tangent N.17°50'45" E. a distance of 109.59 feet; thence Northerly along a curve concave westerly tangent to last described course, and 1 in deed to the State of California recorded in Book 15962 a curve concave westerly tangent to last described course, and having a radius of 640 feet, through an angle of 27°00'00", an arc distance of 301.59 feet; thence tangent N.9°09'15" W. a distance of 299.79 feet.

Together with the privilege and right to construct and maintain drainage structures, excavation and embankment slopes on the lands of the undersigned, beyond the limits of the above described 80-foot strip of land, where required for the construction and maintenance of a road bed occopying the full width of said 80-foot strip of land; also the privilege and right to plant and maintain grass, plants and/or trees on said slopes for protection and beautification of same. Accepted by State of California March 28, 1941 Copied by Mc Cullough April 28, 1941; compared by Stephens.

58 BY Hyde 10-16-44 PLATTED ON INDEX MAP NO. 132 8109 PLATTED ON CADASTRAL MAP NO. 135 8109 ΒY BY Atkins 2-18-42 PLATTED ON ASSESSOR'S BOOK NO. 364 CHECKED BY \_\_ N. KIMBALL CROSS REFERENCED BY \_L.Willis 9.9.91

Recorded in Book 18303 Page 357 Official Records April 15, 1941 B.F. Failor, also known as Benjamin F. Failor, and Grantor: Mary A. Failor, also known as Mary Anne Failor.

State of California Grantee: Nature of Conveyance: Highway Deed Date of Conveyance: March 26, 1941 CSB-201 Consideration: \$1.00 Public Highway Granted for: Description:

All that certain real property hereinafter described lying and being in the County of Los Angeles, State of California, and particularly described as follows, to wit:

That portion of the West 1/2 of the NE 1/4 of the SW 1/4 of Section 30, T. 1 N., R. 16 W., S.B.B.&M., and that portion of the East 1/2 of Government Lot 7 in said section 30, included within a strip of land 100 feet wide, being 50 feet on each side of the following described center line:

Beginning at the intersection of the center line of Topanga Canyon Road, 80 feet wide, as described in deed to the County of Los Angeles recorded in Book 7476, page 173 of Official Records of said County, with the Northerly line of said Southwest 1/4 of Section 30; thance S. 8°05'55" E., along said center line and the Southerly prolongation thereof, a distance of 124.34 feet; thence Southeasterly along a curve concave Northeasterly, thagent to said course and having a radius of 200 feet, through an angle of 65°49'17", an arc distance of 229.76 feet; thence tangent S.73°55'12" E., a distance of 37.44 feet; thence Southeasterly along a curve concave Southwesterly, tangent to last described course and having a radius of 500 feet, through an angle of 37°36' 15", an arc distance of 328.16 feet; thence tangent S.36°18'57" E., a distance of 363.85 feet; thence Southeasterly along a curve concave Northeasterly, tangent to last described course and having a radius of 600 feet, through an angle of 6°05'40", an arc distance of 63.82 feet to a point on the Northwesterly prolongation of that certain course in said center line of Topanga Canyon Road described as having a bearing of <u>S.42°23!35</u>" <u>E.</u>, and a length of <u>368.26</u> feet in said deed to the County of Los Angeles; said point being distant along said Northwesterly prolongation N.42°24'37" W., 29.31 feet from the Northwesterly terminus thereof; thence S.42° 24'37" E., along said Northwesterly prolongation of said course, a distance of 29.31 feet to the Northwesterly terminus of said course.

The side lines of the above described 100-foot staip of land shall be prolonged or shortened at the Northerly end thereof, so as to terminate in said Northerly line of the Southwest 1/4 of Section 30.

For the considerations named above, the undersigned hereby grant to the State of California the privilege and right to extend and maintain drainage structures, 1 to 1 excavation slopes and 1-1/2 to 1 embankment slopes on the land of the undersigned, beyond the limits of the above described land, where required for the construction and maintenance of a 100-foot width of roadbed; also the privilege and right to plant and maintain grass, plants, and/or trees on said slopes for the protection and beautification of same.

Excepting therefrom that portion of said 100-foot starp of land included within the 80-foot strip of land described in said deed to the County of Los Angeles recorded in Book 7476, page 173 of said Official Records. Accepted by State of California April 2, 1941

Copied by Mc Cullough April 28, 1941; compared by Stephens.

PLATTED ON INDEX MAP NO. 60 BY Brown 7-30-+2-

PLATTED ON CADASTRAL MAP NO. 1628105 BY

PLATTED ON ASSESSOR'S BOOK NO.

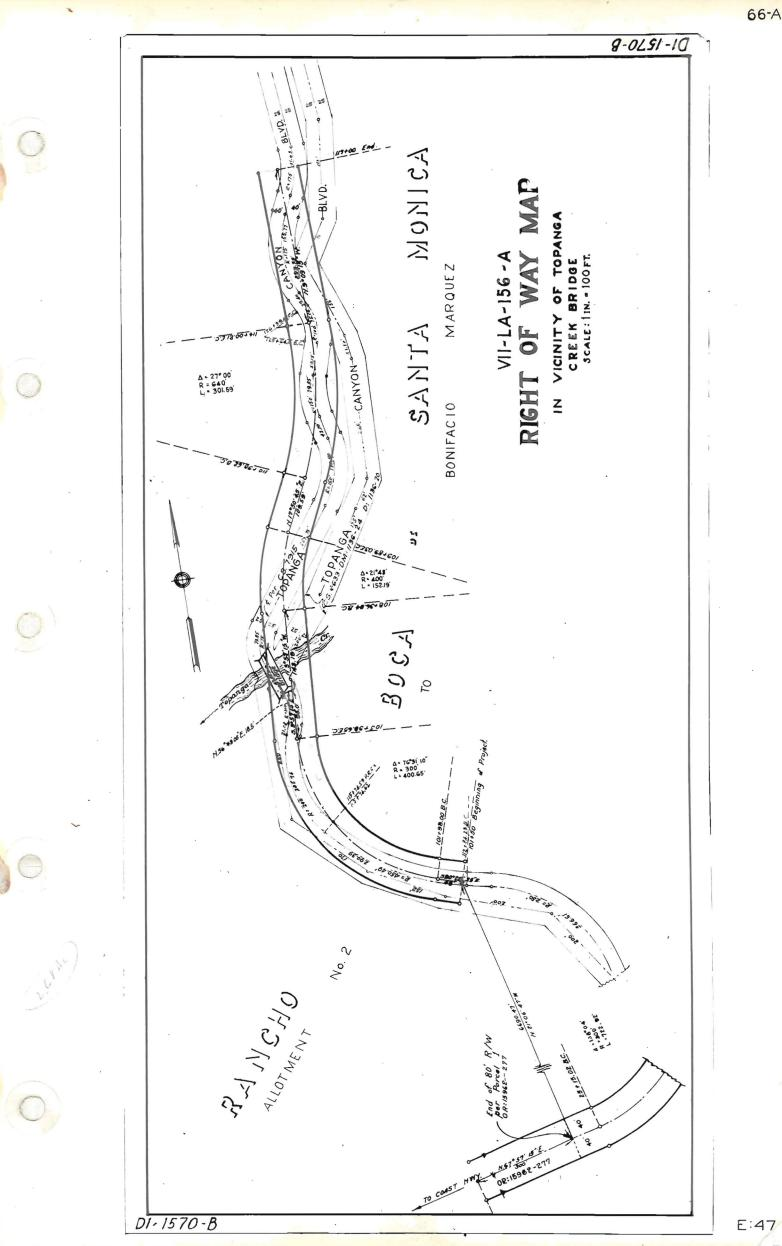
CHECKED BY

CROSS REFERENCED BY

BY

L. Willis 3-27-42

Recorded in Book 18347 Page 165 Official Records April 17, 1941 Ban k of America National Trust and Savings Association Grantor: as administrator-with-the-will-annexed of the estate of Alexander Muhlberg, Deceased. Housing Authority of the City ofLos Angeles, California, Grantee: Nature of Conveyance: Administrator's Deed Date of Conveyance: March 31, 1941 Consideration: \$5,900.00 Granted for: Lot 23 of Peck's Subdivision of Block 49 of the Description: Town of San Pedro, in the City of Los Angeles, County of Los Angeles, State of California, as per map recorded in Book 26, Page 84 of Miscellaneous Records in the office of the County Recorder of said County.



Together with all improvements, hereditaments and appurte-

nances whatsoever to the same belonging or in anywise appertaining. TO HAVE AND TO HOLD, all and singular, the above-mentioned and described premises, together with the appurtenances, unto the said party of the second part, together with any and all right, title, and interest in and to any streets or alleys adjoining or abutting upon said property. Subject to liens for current taxes and assessments.

Subject also to all conditions, restrictions, reservations, easements and rights of way of record. Accepted by Housing Authority April 3, 1941

Copied by McCullough April 29, 1941; compared by Stephens. #.42 PLATTED-ON- INDEX MAP NO. 2904 BY H.B.L.

PLATTED ON CADASTRAL MAP NO. BY BY Mickey 2-6-43 PLATTED ON ASSESSOR'S BOOK NO. \_29/

CHECKED BY H. M. KIMBALL CROSS REFERENCED BY \_\_\_\_WILLS 5.14-41

Recorded in Book 18364 Page 132 Official Records April 17, 1941 Grantor: Hollywest Corporation Grantee: <u>State of California</u>

Nature of Conveyance: Grant Deed

Date of Conveyance: November 25, 1940 C.S. B-/666-/ Consideration: \$10.00

Granted for: Freeway

Lots 219, 220, 221 and 230 of Tract No. 8181, as Description: per Maps recorded in Book 115, Pages 34 and 35 of Maps, records of Los Angeles County.

This conveyance is made for purposes of a freeway and adjacent service road.

Accepted by State of California March 24, 1941 Copied by Mc Cullough April 29, 1941; compared by Stephens. # 55

36 BY Hyde 5-13-41 PLATTED ON INDEX MAP NO.

PLATTED ON CADASTRAL MAP NO. 1148237 BY

By Fright 5-15-41 PLATTED ON ASSESSOR'S BOOK NO. 787

CHECKED BY H. M. KIMBALL CROSS REFERENCED BYE. POGGIONE OCT 7 1941

Recorded in Book 18293 Page 121 Official Records April 17, 1941 Grantor: County of Los Angeles

James A. Howland Grantee: Nature of Conveyance: Grant Deed C.S. B-20/ ? Date of Conveyance: March 25, 1941 Consideration: \$10.00 Granted for:

All that certain real property situated in the Description: County of Los Angeles, State of California, described as follows:

That portion of Topanga Canyon Boulevard (formerly Topanga Canyon Road) as shown on map of Tract No. 3729, recorded in Book 41, page 17 et seq. of Maps, Records of the County of Los Angeles, within the following described boundaries: Beginning at a point in the easterly line of Lot 28, said

tract, which is northerly thereon 198 feet from the southerly terminus of the course therein having a bearing and length of North 9°48'35" East 246.51 feet; thence N.9°48'35" E. along said easterly line 48.51 feet to the beginning of a curve therein having a radius of 100 feet and a length of 93.12 feet; thence northerly along said furve 73.12 feet; thence N.66°35'47" E. to the westerly line of the 80 foot strip of land described in deed for Topanga Canyon Boulevard, recorded in Book 7407, page 205, Official Records of said county; thence southerly along said E-47

westerl y line to a line bearing N.76°55'30" W. and passing through the point of beginning of this description; thence N.76° 55'30" W. to said point of beginning. Copied by Mc Cullough April 29, 1941; compared by Stephens. # 920 **59°**BY PLATTED ON INDEX MAP NO. 156-8-105 156-8-109 BY } H. Woodley 8-3-41 PLATTED ON CADASTRAL MAP NO. PLATTED ON ASSESSOR'S BOOK NO. BY L.W.Ilis 3.30.42 CROSS REFERENCED BY CHECKED BY \_ M. M. KIMBALL Recorded in Book 18356 Page 188 Official Records April 17, 1941 Denver D. Coleman Grantor: State of California C.S.B. 129/ Grantee: Nature of Conveyance: Grant Deed Date of Canveyance: March 31, 1941 Consideration: \$10.00 Freeway Granted for: NATNER OF COMPERANCES Those portions of Lots 98, 99 and 100 of Tract Description: No. 6144, as per map recorded in Book 66, page 29 et seq., of Maps, in the office of the County Recorder of said County, described as a whole as follows: Beginning at the Northwesterly corner of said Lot 98; thence Easterly along the Northerly lines of said Lots to the Northeasterly corner of said Lot 100; thence Southerly along the Easterly line of said Lot 100, a distance of 68.01 feet; thence westerly in a direct line to a point on the Westerly line of said Lot 98, distant thereon, 66.22 feet Southerly from said Northwesterly corner thereof; thence Northerly along said Westerly line of Lot 98, a distance of 66.22 feet to the point of beginning. This conveyance is made for purposes of a freeway and, for the considerations named above, the grantor hereby grants to the grantee all rights of ingress to or egress from grantor's remaining property, to or from said freeway. Accepted by State of California April 11, 1941 Copied by Mc Cullough Apr. 39, 1941; compared by Stephens. # 1065 7 RV Hyde 6-5-41 PLATTED ON INDEX MAP NO. PLATTED ON CADASTRAL MAP NO. 1328229 BY DeLancey 9-17-41 BY Kunbell 4-2-42 PLATTED ON ASSESSOR'S BOOK NO. 433 CHECKED BY Kuibal CROSS REFERENCED BY \_1. Willis 5-14-41 Recorded in Book 18315 Page 307 Official Records April 17, 1941 Los Angeles Athletic Club. a corporation Granter: State of California Grantee: CSB. 884-1 C.F. 2089 Nature of Conveyance: Grant Deed Date of Conveyance: April 4, 1941 \$**10.**00 Consideration: Granted for: Description: Those portions of Lots 14 and 15 in Tract No. 1940 as per map recorded in Book 22, page 15 of Maps, records of Los Angeles County lying northeasterly of the following described line: Beginning at a noint in the southeasterly line of said Lot distant southwesterly thereon, 16,34 feet from the most 15, easterly corner of said Lot 15; thence Northwesterly in a direct

line, to a point in the northeasterly line of said Lot 14, distant northwesterly thereon, 10.34 feet from the most easterly corner of said Lot 14. Accepted by State of California April 11, 1941

Copied by Mc Cullough Apr. 29, 1941; compared by Stephens. #1066 E-47

21 BY \_E.L.Stimple 6-17-41

mitt

7-9-4-

BY

PLATTED ON CADASTRAL MAP NO.

PLATTED ON INDEX MAP NO.

PLATTED ON ASSESSOR'S BOOK NO. 326

L. WIIIIS 5.14.41 CHECKED BY H. H. M. BALL CROSS REFERENCED BY

Recorded in Book 18391 Page 19 Official Records April 17, 1941 Grantor: Bixby Land Company Grantee: Conveyance: Fasement Deeu Nature of Conveyance: January 9, 1941 County of Los Angeles Conveyance: Easement Deed B-1654

Consideration: XXX \$1.00

MEXERXINATION Granted for: Highway Purposes

Description: <u>PARCEL 1</u>: That portion of Lot 13 of Tract No. 10548 as per map recorded in Book 174, pages 15 to 23 inclusive, of Maps, in the office of the County Recorder of said County, included within a strip of land 30 feet wide, lying 40 feet on each side of the following described center line:

Beginning at a point on the Northeasterly line of the Alamitos Tract as per map recorded in Book 36, page 37 et seq. of Miscellaneous Records of said County, distant thereon S.48° 33'05" E., 572.69 feet from the intersection thereof with the center line of State Street, as said street is shown on said map of the Alamitos Tract; thence Northerly and Westerly from a tangent that bears N.41°37'02" H., along a curve concave Westerly and Southerly and having a radius of 600 feet, through an angle of 137°49'56", an arc distance of 1443.33 feet to a point on the center line of Lakewood Boulevard, shown as Bennett Avenue on said map of Tract No. 10548; said point being distant along said center line of Lakewood Boulevard, N.0°09' 30" E., 615.91 feet from the intersection thereof with the said center line of State Street as shown on said map of the Alamitos Tract.

EXCEPTING THEREFROM that portion thereof lying within that portion of said Lot 13 conveyed to Osmond L. St. Clair and Murphy Maggiore by deed recorded in Book 16479, page 96 of Official Records of said County. <u>PARCEL 2:</u> That portion of Lot 13 of said Tract No. 10548,

described as follows:

Beginning at the intersection of the Southerly line of the 80-foot strip of land hereinbefore described in Parcel 1, with that certain course in said Lot 13, having a length of 299.60 feet as shown on said map of Tract No. 10548; said point of intersection being distant along said course, S.39°58'45" W., 178.71 feet from the Easterly terminus thereof; thence Westerly, from a tangent that bears N.81º11'23" W., along a curve concave Southerly and having a radius of 560 feet, through an angle of 10°21'03", an arc distance of 101.17 feet to a point on the Easterly line of that portion of Lakewood Boulevard described in deed to the State of California recorded in Book 13137, page 166 of Official Records of said County, said point being distant along said Easterly line, N.0°09'30" E., 6.44 feet from aforesaid course having a length of 299.60 feet; thence S.0° 09'30" W., along said Easterly line, a distance of 6.44 feet to said course; thence N.89°58'45" E., along said course, a

distance of 100.84 feet to the point of beginning. <u>PARCEL 3:</u> That portion of said Lot 13 of Tract No. 10548 described as follows:

Beginning at the intersection of the Northerly line of the 80-foot strip of land hereinabove described in Parcel 1, with the Easterly line of that portion of Lakewood Boulevard described in deed to the State of California recorded in Book 13137, page 166 of Official Records of said County; thence Easterly along said Northerly line a distance of 15 feet; thence Northwesterl y in a direct line to a point on said Easterly line of Lakewood

Boulevard, distant thereon 15 feet Northerly from said point of beginning; thence Southerly along said Easterly line, a distance of 15 feet to the point of beginning. <u>PARCEL 4:</u> That portion of said Lot 13 of Tract No. 10548

described as follows:

Beginning at the intersection of the Northwesterl y line of the 80-foot strip of land hereinabove described in Parcel 1 with the Mortheasterly line of that portion of Hathaway Avenue described in deed to the State of <sup>C</sup>alifornia recorded in Book 11870, page in deed to the State of California recorded in Book 11870, page 319 of Official Records of said County; thence Northeasterly along said Northwesterly line a distance of 15 feet; thence Westerly in a direct line to the most southerly corner of that portion of said Lot 13, described in deed to Osmond L. St. Clair and Murphy Maggiore recorded in Book 16479, page 96 of Official Records of said County; said most southerly corner being on said Northeasterly line of Hathaway Avenue; thence S. 49°42'46" E., along said Northeasterly line of Hathaway Avenue, a distance of 14.37 feet to the point of beginning beginning.

That portion of said Lot 13 of Tract No. 10548 PARCEL 5: described as follows:

Beginning at the intersection of the Southeasterly line of the 80-foot strip of land hereinabove described in Parcel 1, with the Northeasterly line of that portion of Hathaway Avenue described in deed to the State of California recorded in Book 11870, page 319 of Official Records of said County; thence Northeasterly along said Southeasterly line, a distance of 15 feet; thence Southerly in a direct line to a point on said Northeasterly line of Hathaway Avenue, distant thereon, 15 feet Southeasterl y from said point of beginning; thence Northwesterly along said Northeasterly line, a distance of 15 feet to the point of beginning.

PARCEL 6: That portion of Lot 13 of Said Tract No. 10548 described as follows:

Beginning at the Northeasterly terminus of that certain Beginning at the Northeasterly terminus of that certain course described as having a bearing of N. 47°40'25" E., and a length of 65.01 feet, in deed to the County of Los Angèles recorded in Book 12261, page 157 of Official Records of said County thence N.47°40'25" E., along the Northeasterly prolongation of said course, a distance of 225.36 feet to a point on a curve concave Southwesterly and having a radius of 560 feet in the Southwesterly line of the 80-foot strip of land herein described in Parcel 1; thence Northwesterly, from a tangent that bears N.33° 43'43" W., along said curve, through an angle of 10°15'50", an arc distance of 100.32 feet to a point on a line parallel with and distant 100 feet Northwesterly. measured at right angles. from the distant 100 feet Northwesterly, measured at right angles, from the first course of this description; thence S.47°40'25" W., along said parallel line, a distance of 231.41 feet to the Northwesterly terminus of that certain course described as having a bearing of N.42919135" W., and a length of 100 feet in said deed to the County of Los Angeles; thence S. 42°19'35" E., along said course so described in said deed, a distance of 100 feet to the point of beginning.

PARCEL 7: That portion of Lot 13 of said Tract No. 10548 described as follows:

Beginning at the intersection of the Southeasterly line of the 199-foot strip of land herein described as Parcel 6, with the Southwesterly line of the 80-foot strip of land herein described as Parcel 1; thence Southeasterly along said Southwesterly line, a distance of 15 feet; thence Westerly in a direct line to a point on said Southeasterly line, distant thereon 15 feet Southwesterly from said point of beginning; thence Northeasterly along said southeasterly line, a distance of 15 feet to the point of beginning.

PARCEL 8: That portion of Lot 13 of said Tract No. 10548 described as follows:

> 567.31 A-151

Beginning at the intersection of the Northwesterly line of the 100-foot strip of land herein described as Parcel 6 with the Southwesterly line of the 80-foot strip of land herein described as Parcel 1; thence Northwesterly along said Southwesterly line, a distance of 15 feet; thence Southerly in a direct line to a point on said Northwesterly line, distant thereon, 15 feet E-47

Southwesterly from said point of beginning; thence Northeasterly along said Northwesterly line, a distance of 15 feet to the point of beginning.

Description approved 4-2-41 by Haskell Dep. Co. Surveyor Form approved by W.B. McKesson Dep. Co. Counsel Accepted by Board of Supervisors April 8, 1941 Min. Vol. 267 Page -Copied by McCullough Apr. 30, 1941; compared by Stephens. # 1425 30 PLATTED ON INDEX MAP NO. 31 BY 1.4. Brown 4-28-41 PLATTED ON CADASTBAL MAP NO. BY PLATTED ON ASSESSOR'S BOOK NO. 151 BY Hubbard 5-7-'41 CHECKED BY H. M. KIMBALL CROSS REFERENCED BY L. WILLIS 5-27-41

Recorded in Book 18254 Page 342 Official Records, Mar. 27, 1941 Grantor: Julia Hanson C S B-1690

Grantee: <u>State of California</u> Nature of Conveyance: Grant Deed Date of Conveyance: Jan. 7, 1941 Sht 1 Consideration: \$10.00

Granted for: <u>Freeway and adjacent service road</u> Description: That portion of Lot 113 of Granada Place, as per map recorded in Book 11, page 157 of Maps, in the office of the County Recorder of said County, described as follows:

Beginning at the most Easterly corner of said lot; thence Southwesterly along the Southeasterly line of said lot to the most Southerly corner of said lot; thence Northwesterly along the Southwesterly line of said lot a distance of 47.80 feet to a point on a curve concave Northwesterly and having a radius of 975 feet; thence Northeasterly along said curve an arc distance of 54.43 feet to a point on the Northeasterly line of said lot, distant thereon 54.71 feet Northwesterly from said most Easterly corner; thence Southeasterly along said Northeasterly line a

distance of 54.71 feet to the point of beginning. This conveyance is made for purposes of a freeway and ad-jacent service road and, for the considerations named above, the grantor hereby grant to the grantee all rights of ingress to or egress from grantors remaining property, to or from said freeway, provided, however, that such remaining property of the grantors shall abut upon and have access to said service road which will be connected with said freeway only at such points as may be established by public authority. Accepted by State Jan. 21, 1941. Copied by Houston Apr. 30, 1941; Compared by Stephens. #394

PLATTED ON INDEX MAP NO. 8 BY Hyde 10-28-41 BY PLATTED ON CADASTRAL MAP NO. BY Anight 5-6-41 PLATTED ON ASSESSORS BOOK NO. 199 CROSS REFERENCED BY L. WILLIS 5-15-41 CHECKED BY H. M. KIMBALL

Recorded in Book 18364 Page 150 Official Records April 18, 1941 Grantor: Rosalie M. Furman State of California Grantee: **C** S **B-1690** Nature of Conveyance: Grant Deed Date of Caonveyance: March 24, 1941 Sht 3 Consideration: \$10.00 Granted for:

Lot 14 in Block 5 of Ramona Park, as per map recorded in Book 11, page 114 of Maps, in the office of the County Recorder of said County. Description: Subject to reservations, restrictions and easements of record. Accepted by State of California April 18, 1941 Copied by McCullough May 1, 1941; comapred by Stephens. # 1401 44 MM PLATTED ON INDEX MAP NO. BY Green 1-26.42 PLATTED ON CADASTRAL MAP NO. BY PLATTED ON ASSESSOR'S BOOK NO. 450 BY Mickey 12-31-41 CHECKED BY CROSS REFERENCED BY L. WILLS 5.16.41 H. M. KIMBALL Recorded in Book 18355 Page 150 Official Records April 18, 1941 County of Los Angeles Edna F. Hunt Grantor: Grantee: Nature of Conveyance: Grant Deed Date of Conveyance: April 8, 1941 \$1.00 Consideration: Granted for: Description: That portion of the northerly 10 feet of Lot E, Tract Number 180, as shown on map recorded in Book 13, page 198, of Maps, records of the County of Los Angeles, which lies between the southerly prolongations of the easterly and westerly lines of the easterly 52.5 feet of Lot 38, said tract. Copied by McCullough May 1, 1941; compared by Stephens. # 1423 705 PLATTED ON INDEX MAP NO. BY L. Willis PLATTED ON CADASTRAL MAP NO. 99 8 229 BY De Lancey 7-7-41 PLATTED ON ASSESSOR'S BOOK NO. 333 OK BY MOORE 1-12-42 CROSS REFERENCED BY L. Willis 5.16.41 CHECKED BY H. M. KIMBAU Recorded in Book 18886 Fage %% OFFicial Records April 18, 1941 Recorded in Book 18340 Page 252 Official Records, Apr. 19, 1941 Granter: Calvin C. Green Grantee: <u>State of California</u> Nature of Conveyance: Grant Deed C.S.B-1657 C.F. 2156 Date of Conveyance: Feb. 13, 1941 Consideration: \$10.00 Granted for: <u>Freeway</u> Description: Lots 17, 18, 19, 20 and 21 of the Cottage Home Tract, as per map recorded in Book 59, page 22 of Miscellaneous Records of said County, and those portions of Lots 15 and 16 of said Cottage Home Tract, described as follows: Beginning at the most Northerly corner of said Lot 16; thence Southwesterly along the Northwesterly line of said Lot 16 to the most Westerly corner thereof; thence Southeasterly along the Southwesterly lines of said Lots 16 and 15, a distance of 50.76 feet to the Northwesterly line of Figueroa Street as described in Parcel 167 of the decree in Case No. 256421 in the Superior Court, in and for the County of Los Angeles; thence Northeasterly along said Northwesterly line of Figueroa Street, a distance of 120.67 feet to a point on the Northeasterly line of said Lot 16; thence Northwesterly along the Northeasterly line of said Lot 16, a distance of 39.81 feet to the point of beginning.

Subject to reservations, restrictions, encumbrances, easements, and other matters of record. This conveyance is made for the purpose of a freeway. Accepted by State of California Apr. 8, 1941. Copied by Houston May 1, 1941; Compared by Stephens. #46 2 BY Hyde 1-27-42 PLATTED ON INDEX MAP NO. PLATTED ON CADASTRAL MAP NO. BY PLATTED ON ASSESSORS BOOK NO.40 BY Atkins 12-24-41 CHECKED BY H. M. KIMBALL CROSS REFERENCED BY B. Clinite Document No. 5186-J Entered on Certificate No. IP-78309 March 10. 1941 Grantor: Joseph G. Evans and Mildred Hunter Evans Grantee: <u>State of California</u> Nature of Conveyance: Highway Deed C5 B 1549 Date of Conveyance: January 6, 1941 Consideration: §1.00 Granted for: Public Highway Description: All that certain real property hereinafter described, lying and being in the County of Los Angeles, State of California, and particularly described as follows, to wit: That portion of the SE 1/4 of the SE 1/4 of Section 3, T.1 S., R.10 W., S:B.B.& M., described in Certificate of Title No. IP+78309, filed in the office of the Registrar of Titles of said Los Angeles County, included within a strip of land lying Easterly of a line which is parallel with and distant 50 feet Weste ly, measured at right angles, from the East line of said Section 3. Accepted by State of California January 30, 1941 Copied by Mc Cullough May 1, 1941; compared by Stephens. # -47 BY Hyde 5-22-47 PLATTED ON INDEX MAP NO. PLATTED ON CADASTRAL MAP NO. BY BY Mickey 1-13-42 PLATTED ON ASSESSOR'S BOOK NO. 335 CHECKED BV H. M. KIMBALL CROSS REFERENCED BY L. WILLIS 5-16-41 Document No. 5187-J Entered on Certificates No. W-211 & KG-91492 March 10, 1941 Grantor: Arthur P. Carter and Edna E. Carter Grantee: <u>State of California</u> C.S. B- 1786-2-5 Nature of Conveyance: Grant Deed CS13 519-2 Date of Conveyance: February 15, 1941 \$**10.**00 Consideration: Granted for: Freeway PARCEL 1: That portion of Lot 113 of E. J. Baldwin's Description: 4th Subdivision (shown on map thereof recorded in Book 8 at page 186 of Mans, in the office of the County Recorder of said Los Angeles County) and that portion of Arroyo Avenue, as shown on said map, now vacated described as follows: Beginning at a point on the southwesterly line of said lot, distant along said line, S.48°38'35" E., 142.33 feet from the most westerly corner of said lot (said point being the inter-section of said southwesterly line with the center line of Garvey Avenue, as described in Document No. 7591-A, entered on Certificate of Title No. H@-70203, on file in the office of the Registrar of E-47

## Title of said County); thence from said boint of beginning, along

said southwesterly line, S.43°38'35" F., to a line parallel with and distant 117.00 feet Southerly , measured at right angles, from said center line of Garvey Avenue; thence along said parallel line N.32°48'10" F., 139.69 feet to a point hereinafter referred to as "Point A"; thence continuing along said parallel line. N.82°48'10" F., 136.16 feet to a point hereinafter referred to as "Point B"; thence continuing along said parallel line N.82°48'10" F., to a point therein which is distant thereon S.82°48'10" W.. 45.00 feet from the intersection thereof with the southeasterly line of said Lot 113; thence S.46°12'04" F., 29.78 feet to said southeasterly line; thence along said southeasterly line N.41°24'58" F., 63.49 feet to the intersection thereof with a line parallel with and distant 10.00 feet Easterly, measured at right angles, from the Southerly prolongation of the Easterly line of Lot 1 of Fugine Riggin's Subdivision of the Hathaway Tract (shown on map thereof recorded in Book 53 at page 37 of Miscellaneous Records, in the office of said County Recorder); thence along last described parallel line, N.4°23'03" E., 72.91 feet to the north line of said Lot 113; thence N.89°25'17" W., thereon, 10.02 feet to the Southerly prolongation of the said easterl y line of Lot 1; thence along said southerly prolonged line, N.4°23'03" F., 25.91feet to said center line of Garvey Avenue; thence along said center line, S.82°48'10" W., 1085.13 feet to the point of beginning. Subject to an easement granted to the State of California,

upon a portion of the above described parcel of land, described in said Document No. 7591-A.

PARCEL 2: That portion of said Lot 113 described as follows: Beginning at "Point B" described in Parcel 1 above; thence S.82°48'10" W., 136.16 feet to "Point A" described in Parcel 1 above; thence S.32° 52'52" E., 385.46 feet to a point on the southwesterly line of said Lot, distant thereon N.48°38'35" W., 165.00 feet from the most southerly corner of said lot; thence along said southwesterly line, S.43°38'35" E., 165.00 feet to said most southerly corner; thence along the southeasterly line of said lot, N.41°24'58" E., 38.00 feet; thence Northwesterly **Tox** from a tangent **xxxi** which bears N.48°35'02" W., along a curve, concave Northeasterl y, having a radius of 900 feet, through an angle of 29°42'38", an arc distance of 466.69 feet to said "Point B", the said point of beginning. <u>PARCEL 3:</u> That portion of said Lot 113 described as follows:

PARCEL 3: That portion of said Lot 113 described as follows: Beginning at the most easterly corner of that portion of said lot, described in Parcel 2 above; thence Northeasterly along the southeasterly line of said lot, a distance of 20 feet; thence Westerly in a direct line to a point in said curve described in Parcel 2 above ds having a radius of 900 feet, which point is distant North westerly along said curve 20 feet from said most easterl y corner; thence Southeasterly along said curve 20 feet to said most easterly corner.

Also for the consideration named above, the undersigned hereby grant to the State of California the privilege and right to extend and maintain drainage structures, 1 to 1 excavation slopes and 1-1/2 to 1 embankment slopes on the land of the undersigned, beyond the lim its of the above described portions thereof, where required for the construction and maintenance of road beds  $\infty$ occupying the whole of said prtions; also the privilege and right to plant and maintain grass, plants, and/or trees on said slopes for the protection and beautification of same.

This conveyance is made for the purposes of a freeway and adjacent service road, and also for the consideration named above, the grantors hereby grant to the grantee all rights on ingress to or egress from grantors' remaining property, to or from said freeway, provided, however, that such remaining property of the grantors shall abut upon and have access to said service road which will be connected with said freeway only at such points as may be established by public authority.

Accepted by State of California February 27, 1941 Copied by Mc Cullough May 1, 1941; compared by Stephens.

E-47

B⊻ PLATTED ON INDEX MAP NO. 47 Stimple - 9-23-41 PLATTED ON CADASTRAL MAP NO. BY BY Atking 1-29-42 PLATTED ON ASSESSOR'S BOOK NO.415 CHECKED BY H. M. KIMBALL CROSS REFERENCED BY L. Willis 5-16-41 Document No. 5657-J Entered on Certificate No. E-199 March 17, 1941 Grantor: Sidney V. Purdy and Myrtle M. Purdy Grantee: <u>County of Los Angeles</u> Nature of Conveyance: Easement Date of Conveyance: November 27, 1940 COMPLETE AS TO SIGNATURES Consideration: Granted for: <u>Alameda Street</u> Search No. 23 - 31 C. S. Map No. B-1498-4 Boad Dist. 201 The easterly 31 feet of Lots 5 and 6, Tract No. Description: 3204, as shown on map recorded in Book 33, page 10, of Maps, Records of the County of Los Angeles. To be known as ALAMEDA STREET. Description approved 12-20-40 by F. S. Dodds, Dep. Co. Surveyor Form approved by W. B. McKesson Accepted by Bd. of Sup. Jan. 14, 1941; Min. Vol. 265 Page -Copied by Mc Cullough May 2, 1941; compared by stephens. 7 BY Hyde 6-5-41 PLATTED ON INDEX MAP NO. PLATTED ON CADASTRAL MAP NO. 99 B 217 BY DeLancey 7-2-4/ PLATTPD ON ASSESSOP'S BOOK NO. 83 BY Atkins 12-23-41 CHECKED BY N. M. KIMBALL CROSS REPERENCED BY L. WILLIS 5-19-41 Recorded in Book 18324 Page 299 Official Records April 21, 1941 Montana Land Company Grantor: Grantee: <u>County of Los Angeles</u> Nature of Conveyance: Fasement Date of Conveyance: February 25, 1941 Consideration: Granted for: Casino Street name changed to Conant St. 49 Search No. 1 - 1, 2, 3, 4 C. S. Map No. Road Dist. 117 Those portionsx of Lots 35, 38, 52, and 53, Tract 8085, as shown on map recorded in Book 171, page Description: 24 et seq, of Maps, in the office of the Recorder of the County of Los Angeles, within the following described boundaries: Beginning at a point in the southerly line of the northerly 40 feet of said Lot 52, distant S.89°47'56" E. along said line 1310.49 feet from the westerly line of said last mentioned lot; thence N.0°12'14" E. 40 feet to the southerly line of said Lot 38; thence westerly along said last mentioned line to the easterly line of the westerly 1280.49 feet of said last mentioned lot; thence northerly along said last mentioned line 40 feet: thence easterly **parallel** with the southerly lines of said Lots 38 and 35, to the westerly line of the easterly 20 feet of said last mentioned lot; thence southerly along said last mentioned line, and southerly along the westerly line of the easterly 20 feet of said Lot 53, to the southerly line of the northerly 40 feet of said last mentioned lot; thence westerly along said last mentioned southerly line, and westerly along first above mentioned southerly line, to the point of beginning.

75

To be known as CASINO STREET. Form approved by W. B. McKesson Description approved 3-11-41 by F. W. Haskell Dep. Co. Surveyor Accepted by Board of Supervisors AprilX15, 1941 Min. Vol. 267 Pa. -Copied by Mc Cullough May 2, 1941; compared by Stephens. # 1071 31 BY Hyde 9-22-41 PLATTED ON INDEX MAP NO. PLATTED ON CADASTRAL MAP NO. 132 PLATTED ON ASSESSOR'S BOOK NO. CHECKED BY H. M. KIMBALL CROSS REFRENCED BY L. Willis 7.29-41 Becorded in Book 18229 Page 254 Official Records April 21, 1941 Grantor: County of Los Angeles Elizabeth G. Berman Grantee: Nature of Conveyance: Grant Deed Date of Conveyance: February 25, 1941 Consideration: #1300.00 Granted for: South one-half of the northeast one-quarter of the Description: northeast one-quarter of the south-east one-quarter of Section 10, T.7 N., R.12 W., S.B.B. and M. to: 1. County taxes for 1940-41, if any. Subject to: 2. Conditions, restrictions, reservations and rights of way of record, if any. Copied by Mc Cullough May 2, 1941; compared by Stephens. # 184 PLATTED ON INDEX MAP NO. 70 25 BY L. Willis 5-16-41 RV PLATTED ON CADASTRAL MAP NO. PLATTED ON ASSESSOR'S BOOK NO. BY Mickey 1-22-42 72 CROSS REFERENCED BY L. WILLIS 5-16-41 CHECKED BY H. M. KIMBALL Becorded in Book 18306 Page 358 Official Becords April 21, 1941 Grantor: Blanche M. Zinn Housing Authority of the City of Los Angeles Grantee: Nature of Conveyance: Warranty Deed Date of Conveyance: March 7, 1941 <u>ి</u>600**.**00 Consideration: Granted for: Lot 28 in Peck's Subdivision of Block 48, of San Description: Pedro, in the City of Los Angeles, as per map recorded in Book 18 Page 31, Miscellaneous Records in the office of the County Recorder of said County; together with all improvements, hereditaments and appurtenances thereunto belonging, free and clear of all liens (except liens for current taxes and assessments), easements, restrictions, delinquent taxes and assessments, leases and encumbrances of any kind, existing or inchoate, and together with any and all right, title and interest of parties of the first part, or any of them, in and to any streets or alleys adjoining or abutting upon said property. Accepted by Housing Authority March 7, 1931 Copied by Mc Cullough May 2, 1941; compared by Ptephens. # 6 29 er PLATTED ON INDEX MAP NO. BY L. Willis PLATTED ON CADASTRAL MAP NO. BY Mickey 2-6-42 PLATTED ON ASSESSOR'S BOOK NO. 291 BY CHECKED BY N. M. KIMBALL CROSS PEFERENCED BY L. Willis 5-16 41

E-47.

Recorded in Book 18391 Page 67 Official Records April 22, 1941 Residential Land Corporation Grantor: County of Los Angeles Grantee: Nature of Conveyance: Grant Deed Date of Conveyance: April 10, 1941 \$8,000.00 Consideration:

Granted for:

Description: That portion of the Rancho Boca de PARCEL A:

Santa Monica, in the City of Los Angeles, County of Los Angeles, State of California, as per map recorded in Book 3, Page 12 and 13 of Patents in the office of the County Recorder of said County, within the following described boundaries:

Beginning at a point in the Southerly side line of the 80 foot strip of land described in deed to the State of California recorded in Book 11209, Page 58, Official Records of said County, which point is Westerly along said Southerly line 271.91 feet from the Easterly terminus of the curve therein having a radius of 2340 feet and a central angle of 22°54'30"; thence Westerly along said Southerly line along said curve 98.73 feet to a point (a radial line to said curve at said point bearing S.7°53'09" E); thence Southerly along the prolongation of said radial line to the line of the mean high tide of the Pacific Ocean; thence Easterly along said mean high tide line to a line having a bearing of N.10°18'12" W. which passes through the point of beginning of this description; thence N.10°18'12" W. to the point of beginning (a radial line to said curve at said point of beginning bearing S.10°18'12" E).

Except that portion of said land, if any, now owned by the State of California or the County of Los Angeles, or the City of Los Angeles, or other public body.

PARCEL B: Any and all lands adjoining said Parcel A and lying between the exterior boundary line or lines thereof and the Pacific Ocean and attaching to said Parcel

A, except that portion, if any, owned by the State of California, or the County of Los Angeles, or the City of Los Angeles or other public body.

SUBJECT TO:

- 1. Second installment of general and special County and City taxes for the fiscal year 1940-41, Assessment Nos. 211764 and 211463 on this and other property, including levies for Los Angeles Municipal Improvement Districts Nos. 11, 31 and 60.
- 2. General and special County and City taxes for the fiscal year 1941-42, including levies, if any, for Los Angeles Municipal Improvement Districts Nos. 11, 31 and 60. 3. A covenant affecting said land that the right to maintain
- drainage structures beyond the limits of the 80 foot . easement granted to the State of California by deed recorded in Book 11209, Page 58, Official Records, will be granted to said State upon application therefor in writing by the State Division of Highways, as contained in said deed.
- 4. Covenants, conditions and restrictions as set forth in a declaration of restrictions recorded in Book 12240, Page 95, Official Records, in so far as the use of said real property is prohibited for or in connection with the storage, advertisement for sale or sale of gasoline, kerosene, distillate, diesel oil, or other motor vehicle or internal combustion engine fuel; or any other liquid or product the chief use of which is in the propulsion of motor vehicles.
- 5. An easement over the North 30 feet of said land for public street purposes, dedicated by the map of Tract No. 10238.

recorded in Book 206, Page 23 of Maps. Accepted by Bd. of Sup. April 15, 1941 Min Vol. 267 Page -Copied by Mc Cullough May 5, 1941; compared by Stephens. #739

PLATTED ON INDEX MAP NO. 58 <sup>er</sup> BY L. WIIIIS PLATTED ON CADASTRAL MAP NO. ΒY BY Attins 3-24-42 PLATTED ON ASSESSOR'S BOOK NO. 270 H. M. RIMBALL CROSS REFERENCED BY L. WILLS 5-19-41 CHECKED BY

Recorded in Book 18352 Page 227 Official Records April 23, 1941 Fifty-Eight Mutual Water Company Grantor: Grantee: <u>Littlerock Creek Irrigation District</u> Nature of Conveyance: Quitclaim Deed 2nd. paragraph - Grant Deed Date of Conveyance: March 20, 1941 lst. Paragraph \$10.00 Consideration: Pipe lines Granted for:

Description: That certain parcel of land in the County of Los Angeles State of California, described as follows: The South 49.5 feet of the East 220 feet of the South Half

of the North Half of the Southeast Quarter of Section 12, T.5 N., R.11 W., S.B.B.& M.

Together with the well, pumping plant, pipe lines and other improvements thereon and the right to pump water from said well up to the capacity of said pumping plant, subject to any easements of record, and said Fifty-Eight Mutual Water Company hereby remises, releases and quitclaims to said Littlerock Creek Irrigation District any part of the South half of said Southeast Quarter of the South-east Quarter of said Section 12, if any there be, that may be included in the parcels of land described in that certain deed to the Company by Geo. R. Bones and Jessie M. Bones, his wife, dated October 23, 1926, and recorded in Book 6113 of Official Records at page 266, Los Angeles County records, and also remises, releases and quitclaims to said District a certain pipe line and the right of way therefor extending from said pumping plant Southerly to the Southeast corner of the South Half of the Northeast quarter of the Northeast Quarter of Section 13, said Township and Range, and all other pipe lines and the rights of way therefor connecting with said pumping plant or appurtenant thereto. Accepted by Littlerock Creek Irigation District April 1, 1941. Copied by Mc Cullough May 6, 1941; compared by Stephens. # 876

PLATTED ON INDEX MAP NO. 6500 BY L. Willis

PLATTED ON CADASTRAL MAP NO.

BY Atkins 3-19-42 PLATTED ON ASSESSOR'S BOOK NO. 126 OK

CROSS REFERENCED BY L Willis 5-19-41 CHECKED BY H. M. KIMBALL

Recorded in Book 18325 Page 302 Official Records April 23, 1941 Harry F. Johnson and Della Johnson Grantor: State of California Grantee: Nature of Conveyance: Grant Deed C.S.B-1545 Date of Conveyance: March 10, 1941 C.S. B-/666-2 Consideration: \$10.00 Freeway Granted for:

That portion of Rancho Santa Gertrudes, as per map

BY

recorded in Book.l, page 156, et seq., of Patents, records of Los Angeles County, described in deed to Harry F. Johnson, et ux, recorded in Book 15445, page 394 of Official Records of said County, and that portion of said Rancho lying northwesterly of the northwesterly line of the real property described in said deed and lying southeasterly of the center line of Lexington and Gallatin Road, as said road is delineated on County Surveyor's Map No. B-1107, filed in the office of the Sur-veyor of said County, included within the following described boundary lines:

Description:

Beginning at a spike in pavement marking the intersection of the center line of Lexington and Gallatin Road, 50 feet wide, with the center line of Lakewood Boulevard, 100 feet wide (formerly Orangewood Boulevard), as said road and boulevard are shown on map of Tract No. 9389, recorded in Book 149, nages 64 and 65, of Maps, records of Los Angeles County; thence

1st--along said center line of Lexington and Gallatin Road, N.53°20'35" E., 398.80 feet to the intersection thereof with the northwesterly prolongation of the northeasterly line of the real property described in deed to Anna E. Crawford recorded in Book 5266, page 38, of Deeds, records of said County; thence,

2nd--along said northeasterly line and said northwesterly prolongation thereof, 8.52°46'30" E., 26.02 feet to a line parallel with and distant Southeasterly 25 feet, measured at right angles, from said center line of Lexington and Gallatin Road; thence, 3rd--S.21°22'30" W., 738.80 feet; thence,

4th--Southerly along a tangent curve concave easterly and having a radius of 20 feet through an angle of 67°58'30", an arc distance of 23.73 feet: thence, 5th--tangent S.46°36' E., 556.43 feet; thence, 6th--S.49°08'25" E., 100 feet; thence,

7th--S.40°51'35" W., 110 feet; thence,

7th--S.40°51.00 8th--N.49°08'25"W., 100 feet; money N 52°50' W., 310.50 feet; thence,

9th--N.52°50' W., 310.50 feet; thence, 10th--N.49°08'25" W., 185.64 feet; thence, 11th--Westerly along a tangent curve concave southerly and having a radius of 20 feet, through an angle of 99°49'03", an arc distance of 34.84 feet, to a point of Compound Curve; thence,

12th--Southwesterly along a curve concave southeasterly and having a radius of 2000 feet, through an angle of 7°21'10", an arc distance of 256.66 feet, to a point of Reverse Curve; thence,

13th--Southwesterly along a curve concave northwesterly and having a radius of 92 feet, through an angle of 78°44'53". an arc

distance of 126.45 feet, to a point of Reverse Curve; thence, 14th--Southwesterly along a curve concave southeasterly and having a radius of 72 feet, through an angle of 78°44'53", an arc distance of 98.96 feet; thence,

15th--radially to the last described curve N.66°18'38" W., 59 feet to a point in the center line of Lakewood Boulevard, 80 feet wide, as described in Document No. 3766-F under Certificate of Title No. W-10265 on file in the office of the Registrar of Titles of Los Angeles County, said last mentioned point being distant along said center line of said Lakewood Boulevard, S.23°41'22" W., 1092.91 feet from the point of heginning; thence,

16th--continuing N.66°18'38" W., 59 feet to a line narallel with said last mentioned center line; thence,

17th--Northerly along a curve concave westerly, tangent to said varallel line and having a radius of 72 feet, through an angle of 78044153", an arc distance of 98.96 feet, to a point of Reverse Curve; thence,

18th--Northerly along a curve concave easterly and having a radius of 92 feet, through an angle of 73°39'50", an arc distance of 118.28 feet, to a point of Reverse Curve: thence,

19th--Northerly along a curve concave westerly and having a radius of 15 feet, through an angle of 71029147", an arc distance of 18.7? feet, to a point of tangency of said curve with that certain tangent course in the southwesterly line of the real property descirbed in the above mentioned deed to Harry F. Johnson et ux, described as having a length of 18.81 chains; thence,

Poth--along said southwesterly line and the northwesterly prolongation thereof, N.52°53'28" W.. 268.70 feet to a line narallel with and distant southeasterly 25 feet, measured at right angles, from the above mentioned center line of Lexington and Gallatin Boad; theree,

21st--along the last montioned parallel line N. 53020135" E., 74.15 feet: thence,

22nd--Southerly along a curve concave easterly, tangent to said last mentioned parallel line and having a radius of 15 feet, through an angle of 106°14'03", an arc distance of 27.81 feet: # thence.

23rd--tangent S.52053128" F., 213.56 feet; thence,

24th--Fasterly along a tangent curve concave northerly and having a radius of 15 feet, through an angle of 103°25'10", an arc distance of 27.08 feet to a point of Compound Curve; thence,

25th--Northerly along a curve concave westerly and having a radius of 4500 feet, through an angle of 3°08' 29", an arc distance of 246.57 feet; thence,

26th--tangent N.20°33' E., 68.47 fest; thence, 27th--Northerly along a tangent curve concave westerly and having a radius of 25 feet, through an angle of 69°41'25", an arc distance of 30.41 feet; thence, 28th--N.49°08'25" W., 68.40 feet to a point in said center

line of Lexington and Gallatin Road; thence, 29th--along the last mentioned center line N.53°20'35" E.,

574.91 feet to the point of beginning.

SUBJECT to the rights of the public over that portion thereof included within the lines of said Lexington and Gallatin Road, and SUBJECT to the easement for road purposes over that portion thereof included within the lines of said Lakewood Boulevard, as per deed to the State of California recorded in Book 13970, page 196, of Official Records of Los Angeles County.

This conveyance is made for purposes of a freeway and service roads, and, for the consideration named above, the grantors hereby grant to the grantee all rights of ingress to or egress from the remaining portions of grantors' property, over and across the 4th, 5th, 6th, 8th, 9th, 10th, 11th, and 27th above described boundary lines and over and across that portion of the 28th above described boundary line, lying southeasterly of a line parallel with and distant Southeasterly 25 feet, measured at right angles, from said center line of Lexington and Gallatin Boad, provided, however, that said service roads shall be connected with said free way anly at such points as may be established by public authority.

And further, for the consideration named above, the under-signed grantors, their successors or assigns, consent to the abandonment and vacation of that portion of said Levington and Gallatin Road, lying northwesterly of said Lakewood Poulevard and lying northeasterly of Vista Del Bio Avenue, as said Avenue is shown on map of Tract No. 9856 recorded in Book 140, pages 24 and 25, of Maps, records of Los Angeles County, upon the completion and opening to public travel of the freeway and service roads on the lands hereinabove conveyed. and the undersigned hereby waive any and all claim to compensation for damage by reason of such abandonment and vacation.

The above described parcel of land is delineated on County Surveyor's Map No. B-1545 on file in the office of the Surveyor of Los Argeles County.

EXCHPTING and reserving to the grantors herein, their successors or assigns, all oil, oil rights, minerals, mineral rights, natural gas, natural gas rights, and other hydrocarbons, by whatsoever name known, that may be within or whthunder the land hereby conveyed, without, however, the right ever to drell, dig or mine through the surface of said land therefor, or otherwise in such manner at to endanger the freeway, service roads, ramps and other structures to be constructed by the State of California on said land.

Accepted by State of California March 13, 1941 Copied by Mc Cullough May 6, 1941; compared by Stephens. # 1051

PIATTED (	ЛЛ	INDEX MAP	10 •	33 <b>33</b>	Br Green. 1.7.42
PLATTED (	ЭM	CADASTPAL N	AP NO.		RY
PI,ATTED C	ЛV	ASSESSORIS	BOOK NO.	350	Ry Strandwold 1-20-42
снъскър в	ςv	M. M. KIMBALL	REAR SOAD	RENCED	BY L. Willis 5-20-41

F-47

Pecorded in Book 18311 Page 365 Official Records April 23, 1941 William E. Beece and Lamona W. Beece Grantor: State of California Grantee: Nature of Conveyance: Grant Deed CS **B-1691** Date of Conveyance: April ?, 1941 -Sht 1 Consideration: \$10.00 Granted for: Description: The East 100 feet of Lot C of Tract No. 4197. as ner map recorded in Book 51, Page 16, of Maps, in the office of the County Recorder of said County. Subject to reservations, restrictions and easements of record. Accepted by State of California April 14, 1941 Copied by Mc Cullough May 6, 1941; compared by Stephens. # 1052 PLATTED ON INDEX MAP NO. 44 BY Green - 1- 26-42 PLATTED ON CADASTRAL MAP NO. B⊻ PLATTED ON ASSESSOR'S BOOK NO. 362 BY MOORE 1-13-42 CROSS REFERENCED BY L. Willis 5-20-4/ CHECKED BY N. M. KIMBALL Recorded in Book 18403 Page 14 Official Records April 23, 1941 Grantor: O. D. Bryant and Mary E. Bryant Grantee: <u>State of California</u> CS **B-1691** Nature of Conveyance: Quitclaim Deed Date of Conveyance: April 4. 1941 Sht 1 Consideration: \$1.00 Granted for: All that certain real property, lying and being in the City of Monterey Park County of Los Angeles, Description: State of California, and particularly described as follows, to wit: The Northerly 15 feet of the Easterly 50 feet of Lot C of Tract No. 4197, as per map recorded in Book 51, page 16 of Maps, in the office of the County Recorder of said County. Accepted by State of California April 14, 1941 Copied by Mc Cullough May 6, 1941; compared by Stephens. # 1053 44°K PLATTED ON INDEX MAP NO. BY L. Willis PLATTED ON CADASTRAL MAP NO. RV PLATTED ON ASSESSOR'S BOOK NO. 362 OK BY MOORE 1-13-42 N. M. KIMBALL CROSS REFERENCEDDRY L. WILLS 5-20-41 CHECKED BY Recorded in Book 18359 Page 214 Official Records April 23, 1941 Carl H. Bolton and Myrtle M. Bolton Grantor: State of California Grantee: **C** S B-1690 Nature of Conveyance: Quitclaim Deed Date of Conveyance: April 14, 1941 Sht 3 Consideration: \$1.00 Freeway Granted for: Description: A strip of land 32 feet wide, being the Mortherly 32 feet of Lot 19 in Block I of Ramona Park, as the office of the County Recorder of said County. This Guitclaim Deed is made for purposes of a freeway and adjacent service road and, for the considerations named above. the undersigned hereby quitclaims to the grantee all rights of ingress to or egress from the remaining portion of said lot in which the undersigned has some right, title or interest, to or from said freeway, provided, however, that such remaining portion of said lot shall abut upon and have access to said service road, which will be connected with said freeway only at such points as may be established by public authority. Accepted by State of California April 17, 1941 Copied by Mc Cullough May 6, 1941; compared by Stephens. # 1054 E-47

PLATTED ON INDEX MAP NO.

PLATTED ON CADASTRAL MAP MO. BY BY Mickey 12-31-41 450 PLATTED ON ASSESSOF'S BOOK NO. CROSS REFERENCED BY L. Willis 5-20-41 CHECKED BY H. M. KIMBALL Fecorded in Book 18395 Page 60 Official Records April 23, 1941 Grantor: Harley D. Fink and Julia Fink State of California Grantee: Nature of Conveyance: Grant Deed C S B-1690 Date of Conveyance: April 8, 1941 Sht 2 \$10.00 Consideration: Granted for: Lot 43 of Tract No. 4376, as per man recorded in Book 48, pages 86 and 87 of Maps, in the office of the Description: County Becorder of said County. EXCEPTING THEREFROM, that portion of said Lot described as. follows: Beginning at the southeasterly corner of said Lot; thence Northerly along the Easterly line of said Lot to the Northeasterly corner thereof; thence Westerly along the Northerly line of said Lot, a distance of 68.14 feet; thence Southerly in a direct line to a point on the Southerly line of said Lot distan**t** thereon, 70.34 feet Westerly from said Southeasterly corner; thence Easterly along said Southerly line of said Lot, a distance of 70.34 feet to the point of beginning. Subject to reservations, restrictions and easements of record. Accepted by State of California April 14, 1941 Copied by Mc Cullough May 6, 1941; compared by Stephens. # 1055 PLATTED ON INDEX MAP NO. 8 BY Hyde 10-29-41 PLATTED ON CADASTRAL MAP NO. ΒV PLATTED ON ASSESSOR'S BOOK NO. 449 BY Alkins 1-16-42 CHECKED BY H. M. KIMBALL CROSS REFERENCED BY L.Willis 5.20-41 Recorded in Book 18365 Page 213 Official Records April 23, 1941 Grantop: Donald W. Loomer and Thelma A. Loomer State of California Grantee: Nature of Conveyance: Highway Deed B-1264 Date of Conveyance: March 22, 1941 13-021 Consideration: \$**1.**00 Granted for: A strip of land 10 feet wide, being the Westerly 10 feet of the Easterly 20 feet of Lot 82 of Tract No. Description: 5904, as per map recorded in Book 69, page 29 of Maps, in the office of the County Recorder of said County. Accepted by State of California April 14, 1941 Copied by Mc Cullough May 6, 1941; compared by STephens. # 1058 PLATTED ON INDEX MAP NO. 44 BY Green. 1-26.42 PLATTED ON CADASTRAL MAP NO 153-8-265BY Woodley 8-1-41 PLATTED ON ASSESSOR'S BOOK NO. 430 BΥ Mickey 2-9-42

BY Hyde 10-29-41

CHECKED BY H. M. KIMBALL CROSS BEFERENCED BY L. WILLS 5-21-41

Recorded in Book 18338 Page 315 Official Records April 23, 1941 Grantor: Augusta Johanna Link Grantee: State of California C.S.B. 1283 Nature of Conveyance : Grant Deed Date of Conveyance: March 14, 1941 \$10.00 Consideration: Granted for: A strip of land 20 feet wide, being the westerly 20 feet of Lot 18 in Block "C" of Michillinda as Description: per map recorded in Book 21, pages 14 and 15, of Maps, Records of Los Angeles County. Accepted by State of California April 14, 1941 Copied by Mc Cullough May 6, 1941; compared by Stephens. # 1059 44 PLATTED ON INDEX MAP NO. BY Green. 1. 26.42 PLATTED ON CADASTRAL MAP NO. 159-8-265BY H. Woodley 8-11-41 PLATTED ON ASSESSOR'S BOOK NO. 768 BY HORNBROOK 1.2.42 CHECKED BY H. M. KIMBALL CROSS REFERENCED BY L. Willis 5-21-41 Recorded in Book 18338 Page 315 Official Records April 23, 1941 (2)Augusta Johanna Link Grantor: · C.S.B. 1283 State of California Grantee: Nature of Conveyance: Grant Deed Date of Canveyance: March 14, 1941 \$10.00 Consideration: Granted for: A strip of land 20 feet wide, being the westerly Description: 20 feet of Lot 17 in Block "C" of Michillinda as per map recorded in Book 21, pages 14 and 15, of Maps, records of Los Angeles County. Accepted by State of California April 14, 1941 Copied by Mc Cullough May 6, 1941; compared by S ephens. # 1060 BY Green 1. 26. 42 PLATTED ON INDEX MAP NO. 44 159.8.265 BY H. Woodley 8-11-41 PLATTED ON CADASTRAL MAP NO. PLATTED ON ASSESSOR'S BOOK NO. 768 BY NORNBROOK 1-9.42 CHECKED BY H. M. KIMBALL CROSB REFERENCED BY L. Willis 5-21-41 Recorded in Book 18310 Page 383 Official Records April 23, 1941 IN THE SUPERIOR COURT OF THE STATE OF CALIFORNIA IN AND FOR THE COUNTY OF LOS ANGELES CSB-1281-1 THE PEOPLE OF THE STATE OF CALIFORNIA, acting by the through the Department of Public Works No. 442598 FINAL ORDER OF CONDEM-Plaintiff NATION vs. SAMUEL L. BARTON et al Defendants. NOW, THEREFORE, IT IS HEREBY ORDERED, ADJUDGED AND DECREED that the following-described parcel of land be and it is hereby condemned to the use of plaintiff in fee simple for the purposes set forth in said complaint, to wit: for a State highway, said land being situated in the County of Los Angeles, State of California, and described as follows, to wit: <u>PARCEL 11:</u> Lot 25 of Hazard's Annex as shown on map thereof recorded in Book 7 at page 89 of Maps, in the office of the County Recorder of Los Angeles County, California. Containing 7740 square feet. AND IT IS FURTHER ORDERED that a copy of this order and judgment be filed in the office of the County Recorder of the County of Los Angeles, State of California, and thereupon the

83

property hereinbefore described and the title thereto shall vest in the plaintiff in fee. The purpose of this condemnation is for the use of the People of the State of California and the public, as a right of way for a State Highway. Dated: April 14, 1941. B. REY SCHAUER Presiding Judge of the Superior Court Copied by Mc Cullough May 6, 1941; compared by Stephens. # 1061 7 BY Hyde 6-5-41 PLATTED ON INDEX MAP NO. PLATTED ON CADASTRAL MAP NO. 123 B 229 BY DeLancey 8-20-41 436 BY Mickey 1-21-42 PLATTED ON ASSESSOR'S BOOK NO. CROSS REFERENCED BY L. Willis 5-21-41 CHECKED BY H. M. KIMBALL Recorded in Book 18299 Page 217 Official Records April 23, 1941 IN THE SUPERIOR COURT OF THE STATE OF CALIFORNIA IN AND FOR THE COUNTY OF LOS ANGELES THE HOUSING AUTHORITY OF THE COUNTY OF LOS ANGELES, a public body, corporate and No. 452-148 politic, Plaintiff, FINSL JUDGMENT vs. MARIA ENCABO, et al, and consolidated cases: Martin Medina, et al(No. 450-912) Carl Altheim, et al, (No. 450-214) Defendants. NOW, THEREFORE, IT IS ORDERED, ADJUDGED AND DECREED that the real property hereinabove referred to and described as Parcels Nos. 17, 25-A, 46, 91, 96, 98, 99, 104, 114, 118, 136, 153, and Lot 25 of Parcel 161 in the complaints of the plaintiff on file herein and in the Interlocutory Jundgment herein referred to, be and the same is hereby condemned as prayed, and the plaintiff THE HOUSING AUTHORITY OF THE COUNTY OF LOS ANGELES does take and acquire the fee title in and to said parcels of land, described in the complaints on file herein. Said parcels of land are more particularly described as follows, to-wit: PARCEL NO. 17: That portion of Lot 197 of Tract No. 4824, in the County of Los Angeles, State of California, as per map recorded in Book 52 page 74 of Maps in the office of the County Recorder, described as follows: Beginning at the northwest corner of said lot; thence south along the west line of said lot, 35.3 feet; thence east in a

along the west line of said lot, 35.3 feet; thence east in a direct line to a point in the east line of said lot, distant thereon 34.72 feet south from the northeast corner thereof; thence north along the east line of said lot, 34.72 feet to the northeast corner thereof; thence west along the north line of said lot, 108 feet to the point of beginning.

PARCEL NO. 25-A: Lot 184 of Tract No. 4824, in the County of Los Angeles, State of California, as per map recorded in Book 52, Page 74 of Maps in the office of the County Recorder.

PARCEL NO. 46: Lots 55 and 56 in Block 4 of Maravilla, in the County of Los Angeles, State of California, as per map recorded in Book 18 Page 168 of Maps, in the office of the County Recorder. PARCEL NO. 91: Lot 133 of Tract No. 4824, in the County of Los Angeles, State of California, as per map recorded in Book 52

PARCEL NO. 91: Lot 133 of Tract No. 4824, in the County of Los Angeles, State of <sup>C</sup>alifornia, as per map recorded in Book 52 Page 74 of Maps in the office of the County <sup>R</sup>ecorder.

.

E-47

240 PARCEL NO. 96: Lot 128 of Tract No. 4824, in the County of Los Angeles, State of California, as per map recorded in Book 52 Page 74 of Maps in the office of the County Recorder. PARCEL NO. 98: Lot 125 of Tract No. 4824, in the County of (~) Los Angeles, State of California, as per map recorded in Book 52 Page 74 of Maps, in the office of the County Recorder. A PARCEL NO. 104: Lot 119 of Tract No. 4824, in the County Recorder. A PARCEL NO. 99: Lots 113 and 114 of Tract No. 4824, in the County of Los Angeles, State of California, as per map recorded in Book 52 Page 74 of Maps, in the office of the County Recorder. A PARCEL NO. 104: Lot 119 of Tract No. 4824, in the County of Los Angeles, State of California, as per map recorded in Book 52 Page 74 of Maps, in the office of the County Recorder. <u>PARCEL NO. 114</u>: Lot 97 of Tract No. 4824, in the County of Los Angeles, State of California, as per map recorded in Book 52 Page 74 of Maps, in the office of the County Recorder. DARCEL NO. 119 PARCEL NO. 118: Lot 93 of Tract No. 4824, in the County of Angeles, State of California, as per map recorded in Book 52 Page 74 of Maps, in the office of the County Recorder. PARCEL NO. 136: Lot 63 of Tract No. 4824, in the County of Los Angeles, State of California, as per map recorded in Book 52 Page 74 of Maps in the office of the County "ecorder. Page 74 of Maps in the office of the County "ecorder. PARCEL NO. 153: Lot 34 of Tract No. 4824, in the County of Los Angeles. State of California. as per map recorded in Book 52 Los Angeles, State of California, as per map recorded in Book 52 Page 74 of Maps, in the office of the County Recorder. PARCEL NO. 161 (Lot 25 only): Lot 25 in Tract No. 4824, in the County of Los Angeles, State of California, as per map recorded in Book 52 Page 74 of Maps in the office of the County Recorder. Done in open court this 11th day of April, 1941. Myron Westover Judge of the Superior Court Copied by Mc Cullough May 6, 1941; compared by Stephens. # 1582 36 % PLATTED ON INDEX MAP NO. BY L. Willis PLATTED ON CADASTRAL MAP NO. 1298237 BY BY A-1kins 1-9-12 PLATTED ON ASSESSOR'S BOOK NO.325 CHECKED BY H. M. KIMBALL CROSS REFERENCED BY L. Willis 5-21-41 Recorded in Book 18301 Page 286 Official Records April 24, 1941 IN THE SUPERIOR COURT OF THE STATE OF CLAIFORNIA IN AND FOR THE COUNTY OF LOS ANGELES E 64-50 COUNTY OF LOS ANGELES, Plaintiff, No. 460,786 )FINAL ORDER OF CONDEMNATION vs. JOHN G. LEIPOLD, et al., CS 8043 Defendants. ) Lomita Blvd (3) NOW, THEREFORE, on motion of J. H. O'Connor, County Counsel, and Arthur Loveland, Deputy County Counsel, it is hereby ORDERED, ADJUDGED and DECREED, that the premises hereinafter described by and the same hereby are condemned for public road purposes, said premises being more particularly described as follows: The southwesterly 50 feet of Lot 31, Tract No. 47, as shown on map recorded in Book 12, page 181, of Maps, in the office of the Recorder of the County of Los Angeles, to be known as Lomita Boulevard. Done in open court this 14th day\_of\_April, 1941. B. Rey Schauor Presiding Judge Copied by Mc Cullough May 7, 1941; compared by Stephens. # 988 28 BY Hyde 5-27-41 BY PLATTED ON INDEX MAP NO. PLATTED ON CADASTRAL MAP NO. PLATTED ON ASSESSOR! BOOK NO. 718 BY Atkins 1-6-42 CHECKED BY H. M. KINDALL CROSS REFERENCED BY L Willis 5-21-41

85

1	_ 86	
		•
ţ		
	Recorded in Book 18333 Page 286 Official Records April 24, 1941 Grantor: Los Angeles County Flood Control District Grantee: United States of America	
	Nature of Conveyance: Warranty Deed C.F. 2080	
	Date of Conveyance: April 8, 1941 Consideration: \$11,405.00	
	Granted for: Description: That certain parcel of land in Block 41 of The	
	Maclay Rancho Ex Mission of San Fernando, as shown on a map recorded in Book 37, pages 5 to 16, inclus	ive,
	of Miscellantious Records of Los Angeles County, described in a deed to James H. Doolittle et ux., recorded in Book 15217, page	
	134, of Official Records of said county, containing 8.48 acres of land, more or less.	
	Except the waters of the Los Angeles River and its branches owned by the City of LosAngeles.	
	Subject to a easement for slopes, for cuts, and/or fills,	
	and for storm drain purposes as conveyed to the City of Los Angeles by deed dated March 4, 1937, and recorded in Book 15097,	
	Page 105, of Official Records. ALSO SUBJECT to the right of C.E. Downs to operate and	
	maintain the existing two-inch gas main as provided in an Interlocutory Judgment entered in Book 1018, Page 147, of Judgmen	ts.
	Copied by Mc Cullough May 7, 1941; compared by Stephens. # 1228	
	PLATTED ON INDEX MAP NO. 532 BY L. Willis	
	PLATTED ON CADASTRAL MAP NO. BY	
	PLATTED ON ASSESSOR'S BOOK NO. 285 BY Atkins 1-14-A2	
	CHECKED BY H. M. KIMBALL CROSS REFERENCED BY L. WILLS 5 22 41	378
	Recorded in Book 18407 Page 1 Official Records April 25, 1941	
	Grantor: J. D. Radcliff Grantee: State of California B-1548	
	Nature of Conveyance: Quitclaim Deed Date of Conveyance: December 16, 1940	
	Consideration: \$10.00	
	Granted for: Description: All that certain real property, lying and being in	
	the City of Burbank, County of Los Angeles, State of California, and particularly described as	
	follows, to wit: Lot 3 of Tract No. 7227, (as per map recorded in Book 73,	
	page 14 of Maps, records of Los Angeles County. Accepted by Staate of California April 14, 1941	- 750.
	Copied by Mc Cullough May 7, 1941; compared by Stephens. #.1169	
	PLATTED ON INDEX MAP NO 40 BY Hyde 7-8-41	
	PLATTED ON CADASTRAL MAP NO. 182 8 184 BY Hus 6-19-42	
	PLATTED ON ASSESSOR'S BOOK NO. 747 BY Mickey 2-4-42	1
	CHECKED BY N. M. KIMBALL CROSS REFERENCED, BY L. Willis 5-28-41	
μ <sup>1</sup> -	Recorded in Book 18391 Page 106 Official Records April 25, 1941	
	Grantor: Evelyn Segla Scott Grantee: State of California	
	Nature of Conveyance: Grant Deed <b>US E-1691</b>	
	Consideration: \$10.00 · Sht 1	
	Granted for: Description: Lot 32 of Tract No. 2826, as per map recorded in Description: Destroyage 47 and 48 of Mans in the office of	
	Book 28, pages 47 and 48 of Maps, in the office of the County Recorder of said County.	
	F-17	

Subject to reservations, restrictions and easements of record. Accepted by State of California April 18, 1941 Copied by Mc Cullough May 7, 1941; compared by Stephens. # 1171 44 °K-PLATTED ON INDEX MAP NO. BY 'Green. 1-26-42. PLATTED ON CADASTRAL MAP NO. 138 B 253 BY DeLancey 10-6-41 might 1-5-40 PLATTED ON ASSESSOR'S BOOK NO. 375 BY CROSS REFERENCED BY L. WIllis 5-22-41 CHECKED BY H. M. KIMBALL Recorded in Book 18391 Page 107 Official Records April 25, 1941 Paul L. Kochane and Mary L. Kochane Grantor: State of California Grantee: Nature of Conveyance: Grant Deed C S B-1690 Date of Conveyance: April 9, 1941 Sht 1 Consideration: \$10.00 Granted for: Description: A strip of land 32 feet wide, being the Southeasterly 32 feet of Lots 13 and 14 of Granada Place, as per map recorded in Book 11, page 157 of Maps, in the office of the County Recorder of said County. Subject to reservations and restrictions of record. Accepted by State of California April 17, 1941 Copied by Mc Cullough May 7, 1941; compared by Stephens. # 1172 8 BY Hyde 10-29-41 PLATTED ON INDEX MAP NO. BY PLATTED ON CADASTRAL MAP NO. PLATTED ON ASSESSOR'S BOOK NO. /99 BY Attins 1-14-42 CHECKED BY N. M. KIMP" CROSS REFERENCED BY L. Willis 5-22-41 Recorded in Book 18391 Page 108 Official Records April 25, 1941 Grantor: John M. Isaac and Marjorie Isaac Grantee: State of California C S B-1600 CS **B-1690** Nature of Conveyance: Grant Deed Date of Conveyance: April 3, 1941 Sht 3 Consideration: \$10.00 Granted for: The Southerly 95 feet of Lot 1 in Block 6 of Ramona Park, as per map recorded in Book 11, page 114 of Description: Maps, in the office of the County Recorder of said County. Subject to reservations, restrictions and easements of record. Accepted by State of California April 18, 1941. Copied by Mc Cullough May &, 1941; compared by Stephens. # 1173 8 BY Hyde 10-28-41 PLATTED ON INDEX MAP NO. BY PLATTED ON CADASTRAL MAP NO. PLATTED ON ASSESSOR'S BOOK NO. 450 BY Mickey 12-31-41 CHECKED BY H. M. KIMBALL CROSS REFERENCED BY L. W.II is 5-22-41 Recorded in Book 18401 Page 65 Official Records April 25, 1941 Grantor: Louis P. Beck and Alma M. Beck Grantee: <u>State of California</u> Nature of Conveyance: Grant Deed CS **B-1690** Sht 3 Date of Conveyance: April 7, 1941 Consideration: Granted for: \$10.00 / E-47

Lot 142 of Tract No. 5868, as per map recorded in Book 64, page 29 of Maps, in the office of the County Recorder of said County. Description:

Subject to reservations, restrictions and easements of record. Accepted by State of California April 17, 1941 Copied by Mc Cullough May 7, 1941; compared by Stephens. # 1174

BV

PLATTED ON INDEX MAP NO. 44 BY Green 1- 26-42.

PLATTED ON CADASTRAL MAP NO.

BY Mickey 12-31-11 PLATTED ON ASSESSOR'S BOOK MO. 450

CROSS REFERENCED BY L. WILL'S 5-22-41 CHECKED BV H. M. KIMBALL

Becorded in Book 18345 Page 294 Official Records April 25, 1941 Anna S. Sonnesyn Grantor: State of California Grantee: C.F. 2.089 Nature of Conveyance: Grant Deed Date of Caonveyance: April 8, 1941 Consideration: #10.00

Granted for:

22

Description: PARCEL 1: Lot 8 of the Moss Tract, as per map recorded in Book 36, pages 64 and 65 of Maps, records of Los Angeles County.

PARCEL 2: That portion of the Bancho San Vicente y Santa Monica and that portion of Lot 9 of the Moss Tract as per map recorded in Book 36, pages 64 and 65 of Maps, records of Los Angeles County, described as a whole as follows: Beginning at a point in the southwesterly line of Ocean

Avenue (100 feet wide) at the most northerly corner of Lot 23 of Carl F. Schader Seaside Terrace, as per map recorded in Book 17. mages 10 and 11 of Mans, records of Los Angeles County: thence Morthwesterly along said southwesterly line of Ocean Avenue to the most northerly corner of said Lot 9 of the Moss Tract; thence S.45°40'20" W., along the northwesterly line of said Lot 9 42.70 feet to a point in a curve concave northerly having a radius of 411 feet (the center of said curve bears N.10032107" W., from said last mentioned point); thence Easterly, along said curve, and arc distance of 35.85 feet; thence S.88°36'38" E., 17.29 feet to the point of beginning.

Accepted by State of California April 17, 1941 Copied by Mc Cullough May 7, 1941; compared by Stephens. # 1175

21 BY E.L. Stimple 6-17-41 PLATTED ON INDEX MAP NO. RV

PLATTED ON CADASTRAL MAP NO.

PLATTED ON ASSESSOR'S BOOK NO.

Beright 1-9.42 327

CROSS REFERENCED BY L. Willis 5-22-41 CHECKED BY H. M. KIMBALL

Recorded in Book 18349 Page 272 Official Records April 25, 1941 Grantor: Carl Clausen and Anna K. Clausen State of California Grantee: C. S.B. 1254-2 Nature of Conveyance: Highway Deed Date of Conveyance: March 16, 1941 Consideration: \$1.00 Granted for: Public Highway A strip of land 20 feet wide, being the Westerly 20 feet of the North one-half of Lot 46 of Bigby's Description: Townsite Farms, per map recorded in Book 71, at page 1 of Maps in the office of the Becorder of said Los Angeles . County. Accepted by State of California April 18, 1941

Copied by Mc Cullough May 7, 1941; compared by Stephens. #1176

PLATTED ON INDEX MAP NO.

B⊻

PLATTED ON CADASTRAL MAP NO.

PLATTED ON ASSESSOR'S BOOK NO. 351 BY Strandwold 1-28-42

CROSS REFERENCED BY L. Willis 5-28-41 CHECKED BY A. M. KIMBALL

Recorded in Book 18364 Page 231 Official Records April 25, 1941 Pichfield Oil Corporation Grantor:

State of California Grantee:

Highway Pasement Deed Nature of Conveyance: C.S.B-1659 Date of Conveyance: February 17, 1941

Consideration: \$1.00 Granted for: <u>Public Highway</u> Description: Those portions of Lots 1 and 2 of the "I. Heyman Tract", as per map recorded in Book 7, page 249 of Deeds, records of said County, lying easterly of the southeasterly line of Bayo Avenue, 54.22 feet wide, formerly Compton and Jaboneria Boad, and lying westerly of the Westerly line of Garfield Avenue, formerly Perry Boad, 40 feet wide, and included within a strip of land 100 feet wide lying 50 feet on each side of the following described center line:

Beginning at a point in the center line of said Rayo Avenue, shown as said Compton and Jaboneria Boad on Licensed Surveyor's Map filed in Book 40, nage 15 of Record of Surveys of said County, said point being distant along said center line N.41°59'45" F., 938.9] feet from the intersection thereof with the center line of the San Pedro Branch of the Los Angeles and Salt Lake Bailroad Company's 80-foot right of way; thence from said point of beginning S.79°46'10" E., a distance of 1947.22 feet; thence Easterly along a curve concave northerly. tangent to last described course and having a radius of 10,000 feet, through an angle of 2°51130", an arc distance of 498.87 feet to the point of tangency of said curve with that certain course, in, the center line of Firestone Boulevard described as having a length of 1562.42 feet in deed for said Boulevard to the City of South Gate recorded in Book 11546, page 141 of "fficial Becords of said County, said point of tangency being distant along said certain course S.82° 37'40" E., 56.08 feet from the westerly extremity thereof; thence along said certain course S.82°57'40" F., 1449.59 feet to a point in the center line of Garfield Avenue.

Excepting therefrom that portion thereof included within the 100-foot strip of land conveyed to the City of Los Angeles as unit 31 in deed recorded in Book 14788, page 1 of Official Becords of said County.

For the considerations named above, the undersigned hereby grants to the State of California the privilege and right to extend and maintain embankment slopes and maintain grass, plants, and/or trees thereon for the protection and beautification of same, Said embankment slopes shall be located within those nortions of said Lots 1 and 2, described as follows:

1. Beginning at the intersection of the northerly line of the hereinabove described 100-foot strip of land, with the southeasterly line of said Bayo Avenue, 54.22 feet wide; thence Easterly along said northerly line a distance of 454 feet; thence Northerly, at right angles to said northerly line, a distance of 36 feet; thence Westerly in a direct line to a point in said southeasterly line of Payo Avenue distant thereon 12 feet northeasterly from said point of beginning; thence southwesterly along said southeasterly line of RayolAvenue, a distance of 12 feet to the point of beginning.

2. Beginning at the intersection of the southerly line of the hereinabove described 100-foot strip of land, with the said southeasterly line of Payo Avenue: thence Easterly along said southerly line a distance of 515 feet; thence Southerly at

right angles to said southerly line a distance of 30 feet; thence Westerly in a direct line to the point of beginning. 3. Beginning at the intersection of the southerly line of the 100-foot strip of land hereinabove described, with the easterly line of the said 100-foot strip of land so conveyed to the

City of Los Angeles by deed recorded in Book 14788, page 1 of said Official Records; thence Easterly along said southerly line a distance of 390 feet; thence westerly in a direct line to a point in said easterly line distant thereon 27 feet southerly from the point of beginning; thence Northerly along said easterly line, 27 feet to the point of beginning.

The above described parcels constitute the land over which said right of way is given to said Grantee; but upon the express condition that said parcels of land shall be used only as a public highway, and if not so used the right and privilege hereby given shall cease and determine and the said grantor may thereupon reenter and take and hold possession of said parcels; and upon the further express condition and covenant by the said Grantee that during all the time said parcels are used as a highway, the said grantor and its successors and assigns, may lay, construct, maintain, operate, repair, renew, change the size of, increase the number of, and remove pipe lines for the transportation of oil, petroleum, gas, gasoline, water, and other substances, and erect, maintain, operate, repair, renew, add to and remove telegraph, telephone, and power pole lines, over, under, along and across said parcels (but in such manner as not to unnecessarily interfere with the use thereof for highway purposes); and the right so to do at any time, and from time to time, and at any place or places, is hereby expressly reserved to said Grantor and its successors and assigns.

ALSO, there is reserved unto the grantor, its successors, or assigns, the privilege and right to construct and maintain private road connections to the State highway improvement to be constructed on the right of way herein granted.

constructed on the right of way herein granted. Upon the acceptance of this deed by the grantee, it is mutually agreed and understood that all the privileges and rights herein reserved unto grantor, its successors, or assigns, shall apply with the same force and effect to all heretofore dedicated rights of way for public highway punposes on Firestone Boulevard included within the exterior limits of the right of way hereby conveyed.

All the rights and privileges herein reserved shall be exercised in accordance with and subject to the laws of the State of California and the rules and regulations of the Department of Public Works of said State pertaining to the safety of State Highways.

TO HAVE AND TO HOLD the same unto the said Grantee for the use and purpose of a public highway, subject, however, to all valid and existing licenses, leases, grants, exceptings and reservations affecting said premises, but more particularly subject to the reservations, conditions and covenants hereinbefore made and recited, and each of them, and not otherwise. Said right of way above described consists of 7.528 acres more or less. Accepted by State of California March 29, 1941 Conied by Mc Cullough May 8, 1941; compared by Stephens # 1177

Copied by Mc Cullough May 8, 1941; compared by Stephens. # 1177

PLATTED ON INDEX MAP NO. 32 BY E.L. Stimple 6-24-41

PLATTED ON CADASTRAL MAP NO. 938237 BY F. TOBIAS 11-18-41

PLATTED ON ASSESSOR'S BOOK NO.431 ..... BY Atkins 1-13-42 424 ..... Kimball 3-5-42 CHECKED BY H. M. KIMBALL 424 CROSS REFERENCED BY L. Willis 6-27-41

Recorded in Book 18349 Page 268 Official Records April 25, 1941 Grantor: Security-First National Bank of Los Angeles - as trustee under its declaration of trust D-5887. Grantee: <u>County of Los Angeles</u> Nature of Conveyance: Quitclaim Deed Date of Conveyance: April 11, 1941 Consideration:

Monthe Park Parkway Search D

Granted for:

XX X Y Х X  $\checkmark$ X A. + 740 , 140 741 Description approved 4-15-41 by F. S. Dodds Form approved by W. B. McKesson Accepted by Bd. of Sup. April 22, 1941 Min. Vol. 267 Page -Copied by Mc Cullough May 8, 1941; compared by Stephens. # 1251 BY W. N. GREEN - 10-30-41 36 PLATTED ON INDEX MAP NO. |14 8 24] |14 8 245 -PLATTED ON CADASTRAL MAP NO. 117 6 241 BY DeLancey 8-19-41 BY Walters 5-6-48 PDATTED ON ASSESSOR'S BOOKNNO. 740 741 CHECKED BY H. M. KIMBALL74/ CROSS REFERENCED BY L.Willis 6-19-41 Recorded in Book 18355 Page 252 Official Records April 28, 1941 County of Los Angeles Joseph B. Erkenbrecher and Byron Erkenbrecher, Junior Grantor: Grantee: Nature of Conveyance: Grant Deed Date of Conveyance: March 18, 1941 Consideration: \$10.00 Granted for: The southwesterly 10 feet of Lots 11 to 16, Description: inclusive, Block 46, of East Santa Monica, as shown on map recorded in Book 17, page 95, of Miscellaneous Records, in the office of the Recorder of the County of Los Angeles. Excepting therefrom that portion thereof within the southeasterly 10 feet of said Lot 11. Copied by Mc Cullough May 12, 1941; compared by Stephens. # 875 FLATTED ON INDEX MAP NO. 21 OK. BY PLATTED ON CADASTRAL MAP NO. BY BY Atkins 1-19-12 PLATTED ON ASSESSOR'S BOOK NO. 970K CHECKED BY H. M. KIMBALL CROSS REFERENCED BY L. Willis 5-28-41 Recorded in Book 18370 Page 124 Official Records April 29, 1941 Grantor: Remedios Cordero and A. B. Cordero Grantee: <u>State of California</u> CS 8-1657 Nature of Conveyance: Grant Deed Date of Canveyance: April 11, 1941 \$10:00 Consideration: Granted for: That portion of Lot 62 of Tract No. 2208, as per map recorded in Book 24, pages 19 and 20 of Maps, Description: in the office of the County Recorder of said County, described as follows: Beginning at the most Easterl y corner of said Lot; thanke Northwesterl y along the Northeasterly line of said Lot to the most Northerly corner thereof; thence Southwesterly along the Northwesterly line of said Lot a distance of 5 feet; thence Southerly in a direct line to a point on the Southeasterly line of said Lot, distant thereon, 25 feet Southwesterly from said most Easterly corner; thence Northeasterly along said South-easterly line, a distance of 25 feet to the point of beginning. Accepted by State of California April 24, 1941 Copied by Mc Cullough May 12, 1941; compared by Stephens. # 1589 E-47 -

PLATTED ON INDEX MAP NO. 2 BY Hyde 1-27-42 PLATTED ON CADASTRAL MAP NO. BY PLATTED ON ASSESSOR'S BOOK NO. 40 BY Atkins 12-26-41 CHECKED BY N. N. KIMBALL CROSS REFERENCED BY B. Clinite

Recorded in Book 18350 Page 350 Official Records May 1, 1941 Grantor: Pasadena City School District of Los Angeles County Grantee: <u>Security Investment Company of Riverside</u> Nature of Conveyance: Grant Deed Date of Conveyance: April 22, 1941 Consideration: \$22,825.00

Granted for: Description: Lots 1, 2, 3, 4, 5, 6, 7, and the east 20.9 feet of Lot 8, of Culver's Tract, as per map recorded in Book 6, Page 177, of Maps, in the office of the

County Recorder of said County. ALSO Lot "A" of Tract No. 1141, in said City, County and State, as per map recorded in Book 17, Page 93, of Maps, in the office of the County Recorder of said County.

This instrument is executed in duplicate, and said portion of lot 8 affected hereby is registered land; The registered owner of said portion of lot 8 is Pasadena City School <sup>D</sup>istrict of Los Angeles County, and the number of the certificate of last registration thereon is No. CY-34230.

This deed is made, executed and delivered pursuant to a resolution duly adopted by the Board of Education of the Pasadena City School District of Los Angeles County at a legal meeting thereof duly convened and hald on the 29th day of October, 1940. Copied by Mc Cullough May 14, 1941; compared by Stephens. # 770

PLATTED ON INDEX MAP NO. 44.95 BY L. Willis

PLATTED ON CADASTRAL MAP NO. BY

PLATTED ON ASSESSOR'S BOOK NO.\_\_\_ S ( B Y

CHECKED BY

92

CROSS REFERENCED B Y L. WILLIS 5-29-41

Recorded in Book 18365 Page 279 Official Records May 1, 1941 Grantor: Walter S. Gates and Faith M. Gates Grantee: <u>State of California</u> Nature of Conveyance: Grant Deed Date of Conveyance: April 26, 1941 C.S.B-1786-4 Consideration: \$10.00

Granted for: <u>Freeway</u> Description: <u>PARCEL 1</u>: Those portions of Lots 13 and 15 of Baldy View Drive and of Arroyo Avenue, of Tract No. 10330

(shown on map thereof recorded in Book 161 at pages 22 to 31 inclusive, of Maps, in the office of the County Recorder of said Los Angeles County) bounded and described as follows:

Beginning at the intersection of the easterly line of said Lot 15 with the northerly line of State Freeway, 100 feet wide, described in Parcel 1 of deed to the State of California, recorded in Books 11401 and 11424 at pages 95 and 45 respectively, of Official Records, in the office of said County Recorder, which point of intersection is distant along the easterly line of said Tract No. 10330, S.20°14'55" E., 1303.50 feet from a 4" x 4" concrete monument marking the northeasterl y corner of Lot 14 of said Tract No. 10330; thence from said point of beginning, along the northerly and northeasterly line of said State Freeway, the following courses, curve and distances: Westerly from a tangent which bears N.87°12'37" W., along a curve, concave Northerly,

having a radius of 1450 feet, through an angle of 29°39'32", an arc distance of 750.59 feet; thence tangent to said curve, N.57° 33'05" W., 956.52 feet; thence leaving said northerly line, Northerly and tangent to the last described course, along a curve concave Easterly, having a radius of 32.80 feet, an arc distance of 71.11 feet to the point of tangency thereof with a line parallel with and distant 20.00 feet Northwesterly, measured at right angles, from that certain portion of the northwesterly line of said Lot 13 shown on map of said Tract No. 10330 as having a length of 685.00 feet; thence along said parallel line, N.66°39' 25"E., 75.09 feet; thence Southerly and tangent to said parallel line, along a curve, concave Easterly, having a radius of 40.00 feet, through an angle of 128°35'58", an arc distance of 89.78 feet; thence tangent to said curve, S.61°56'33" E., 473.37 feet; thence S.54°02'15" E., 335.00 feet; thence S58°19'05" E., 200.00 feet; thence Easterly and tangent to the last described course, along a curve, concave Northerly, having a radius of 1219.00 feet, through an angle of 28°14'53", an arc distance of 600.99 feet to a point in the easterly line of said Lot 15, distant thereon, N.20°14'55" W., 52.78 feet from the said point of beginning; thence along said easterly line, S.20°14'55" E., 52.78 feet to the point of beginning. <u>PARCEL 8.</u> That portion of Lot 12 of said Tract No. 10330

PARCEL 2. That portion of Lot 12 of said Tract No. 10330 and that vacated portion of Arroyo Avenue, shown on said map, described as follows:

Beginning at a point in the south easterly line of said lot, distant thereon S.66°39'25" W., 514.00 feet from the most easterly corner of said lot; thence along the northerasterly line of that portion of said Lot 12 described in deed to Walter S. Gates and wife, recorded in Book 15726 at page 316 of said Official Records, N.23°20'35" W., 229.01 feet to a point in the north line of said lot; thence along said north line, N.89°19' 40" W., 342.35 feet; thence S.59°28'29" E., 480.82 feet to a line parallel with and distant 20.00 feet Southeasterly, measured at right angles from the said southeasterly line of Lot 12; thence along said parallel line, N.66°39'25" E., 29.20 feet to the intersection thereof with the Southeasterly prolongation of said northeasterly line so described in said last mentioned deed; thence along said prolonged line, N.23°20'35" W., 20.00 feet to the point of beginning.

thence along salu protonget hereby <u>PARCEL 3:</u> The grantors herein/grant to the State of California all rights of ingress to or egress from those portions of said Lots 12 and 13 of Tract No. 10330, and that portion of real property shown as Arroyo Avenue, 100 feet wide, on said map, lying Northeasterly of the northeasterly line of the State Freeway, 100 feet wide, (also known as Arroyo Avenue) to or from said State Freeway, over and across that portion of said northeasterly line extending from the west line of said Lot 12 to the southeasterly terminus of that certain curve hereinabove described in Parcel 1 as having a radius of 32.80 feet and an arc distance of 71.11 feet.

The grantors herein reserve all rights of ingress and egress hereby conveyed until such time as construction of the improvement known as Holt Avenue Unde pass Project is actually begun.

The conveyance of Parcel 1 above described is made for the purposes of a freeway and adjacent outer highway and, also for the consideration named above, the grantors hereby grant to the grantee all rights of ingress to or egress from the remaining portions of said Lots 13 and 15, to or from said freeway, provided, however, that such remaining portions shall abut upon and have access to said outer highway, which will be conhected with said freeway only at such points as may be established by public authority.

ccepted by State of California May 1, 1941.

Copied by McCullough May 15, 1941; compared by Stephens. #1650

PLATTED ON INDEX MAP NO. 48	BY Green - 11-20-42
PLATTED ON CADASTRAL MAP NO.	ВУ
PLATTED ON ASSESSOR'S BOOK NO. 305	BY Strandword 3-3-42
CHECKED BY M. M. KIMBALL CROSS REFERENCED	BY Breese 1-11-44
Recorded in Book 18406 Page 95 Official Grantor: Emmaline Wilson Boudreaux, Emmaline Wilson, Marynetta Mo Grantee: The Housing Authority of the	nmaline Boudreaux, cKenzie, Marynetta Wilson.
nia Nature of Conveyance: Quit Claim Deed Date of Conveyance: April 25, 1941. Consideration: \$10.00 Granted for: Description: Lots 31 and 32 in Block as per map recorded in Book 6, Page 116 county. Accepted by Housing Authority of the C: Copied by Harmon, May 16, 1941; compare	"K" of Furlong Home Tract, 6 of Maps, records of said ity of Los Angeles. 4/30/41
PLATTED ON INDEX MAP NO. 70K	BY L. WILLIS
PLATTED ON CADASTRAL MAP NO. 108 8000	ВХ
PLATTED ON ASSESSOR'S BOOK NO.	ВУ
CHECKED BY CROSS REFERENCED	BY L. WILLS 5-29-41
Recorded in Book 18347 Page 340 Officia Grantor: Emaline Wilson Boudreaux, as will annexed of the estate of Nettie W W. Riley (who acquired title to the he "N. W. Riley"), deceased. Grantee: <u>Housing Authority of the City</u> Nature of Conveyance: Grant Deed Date of Conveyance: April 5, 1941. Conside ation: \$1200.00	administratrix with the . Turner, formerly Nettie rein-described property as
Granted for: Descritption: All of the right, title ceased, at the time of her death, and interest that said estate has, by oper acquired other than, or in addition to at the time of his death, in and to Lo of Furlong Home Tract, as per map reco of Maps, in the office of the County r together with all improvements, heredi thereunto belonging, free and clear of current taxes and assessments), easemed quent taxes and assessments, leases and existing or inchoate, and together with and interest of said estate in and to joining or abutting upon said property This deed and conveyance are made order made and entered on March 27, 19 Superior Court of the state of Californ of Los Angeles, in the matter of the e certified copy of which order will be with the recording of this deed, in th recorder.	all the right, title and ation of law, or otherwise, , that of said deceased, ts 31 and 32 in Block K rded in Book 6, page 116, ecorder of said county, taments and appurtenances all liens (except liens for nts, restrictions, delin- d encumbrances of any kind, h any and all right, title any streets or alleys ad- and executed pursuant to 41, by the Judge of the nia, in and for the county state of said deceased, a found recorded simultaneous y e office of said county
Accepted by Howard L. Holtzendorff, Exe Housing Authority of the City of Los Ar Copied by Harmon, May 16, 1941; compare	

7.0K BY L. Willis PLATTED ON INDEX MAP NO. PLATTED ON CADASTRAL MAP NO. 10813213BY PLATTED ON ASSESSOR'S BOOK NO. 261 61 BY CHECKED BY CROSS REFERENCED BY L. Willis - 5-29-41 pure Recorded in Book 18416 Page 32 Official Records May 2, 1941 & Grantor: Emmaline Wilson Boudreaux, as Administratrix of the Grantee: Housing Authority of the city of Los Angeles, California Nature of Conveyance: Grant Deed - Date of Conveyance: 4/5/41 Consideration: \$1200.00 Granted for. Granted for: Description: All of the right, title and interest of Said deceased at the time of his death, and all the right, title and interest that said estate has, by operation of law, or otherwise, acquired other than or in addition to, that of said deceased, at the time of his death, in and to Lots 31 and 32 in Block K, of Furlong Home Description: All of the right, title and interest of said deceased, ments, Tract, as per map recorded in Book 6, Page 116, of Maps, in the office of the county recorder of said county, together with all improvements hereditaments and appurtenances thereunto belonging, free and clear of all liens (except liens for current taxes and assessments) leases and encumbrances of any kind, existing or inchoate, and together with any and all right, title and interest of said estate in and to any streets or alleys adjoining or abutting upon said property. This deed and conveyance are made and executed pursuant to order made and entered on March 27, 1941, by the judge of the Superior Court of the state of California, in and for the county of Los Angeles, in the matter of the estate of said deceased, a certified copy of which order will be found recorded simultaneously with the recording of this deed, in the office of said county recorder. Accepted by Howard L. Holtzendorff, Executive Director of the Housing Authority of the City of Los Angeles, California, 4/9/41 Copied by Harmon, May 16, 1941; compared by Stephens. #29. 705 PLATTED ON INDEX MAP NO. BY L. WILLIS PLATTED ON CADASTRAL MAP NO. 108 3213 BY PLATTED ON ASSESSOR'S BOOK NO. 26120 BY Junball 12-19-41 CROSS REFERENCED BY L. WILLIS 5-29-41 CHECKED BY Recorded in Book 18353 Page 285 Official Records May 2, 1941. Grantor: Glenn A. Davidson and Emma M. Davidson, husband and wife. Culver City School District of Los Angeles County Grantee: Nature of Conveyance: Grant Deed Date of Conveyance: April 14, 1941. Consideration: \$10.00 Granted for: Lot 7 in Block 22 of Tract 1775, as per map recorded Description: in Book 21 Pages 190 and 191 of Maps, in the office of the County Recorder of said County. General and special taxes for the fiscal year Subject to: 194-1942; Conditions, restrictions reservations, rights, rights of way and easements of record. Accepted by Alf N. Larsen, Clerk of Board of Education of Culver , City Schol District of Los Angeles County, California, 4/14/41.

Copied by Harmon; compared by Stephens. May 19, 1941. #689

E-47

230K. PLATTED ON INDEX MAP NO. BY White 5 PLATTED ON CADASTRAL MAP NO. ΒY Mickey 12-30-41 369 . BΥ PLATTED ON ASSESSOR'S BOOK NO. CROSS REFERENCED BY L WILLIS 5-29-41 CHECKED BY N. M. MMBALL Recorded in Book 18415 Page 34 Official Records May 2, 1941. Grantor: Arthur H. Newton and Ethel Newton, husband and wife. Grantee: <u>State of California</u> Nature of Conveyance: Grant Deed - Date of Conveyance: 4/10/41 Consideration: \$10.00 Consideration: \$10.00 Granted for: <u>Public purposes</u> Description: Lots 72 and 73 of Tract No. 437**Shta3** per map recorded in Book 48, pages 86 and 87 of Maps, in the office of the County Recorder of said County. Subject to reservations, restrictions and easements of record Accepted by Frank W. Clark, Director of Public Works, by Frank C. Balfour, Attorney in Fact and Supervising Right of Way Agent, Division of Highways. April 24, 1941. Copied by Harmon, May 19, 1941; compared by Stephens. #1032. 8 BY Hyde 10-29-41 PLATTED ON INDEX MAP NO. PLATTED ON CADASTRAL MAP NO. BY BY Mickey 1-2-42 PLATTED ON ASSESSOR'S BOOK NO. 450 CHECKED BY M. M. KIMBALL CROSS REFERENCED BY L. WIIIIS - G-2-41 Recorded in Book 18420 Page 9 Official Records May 2, 1941 Patten-Blinn Lumber Co. By E. C. Parker . F. W. Patten. Grantor: <u>State of California</u> Grantee: Nature of Conveyance: Grant Deed (Corporation) Dated: 4/14/41 Consideration: \$10.00. Granted for: <u>Public Purposes</u> Description: That portion of Block 84 of Ramona, as per-map re-corded in Book 83, pages 33 and 34 of Miscellaneous Records of said County, bounded and described as follows: Beginning at a point on the Easterly line of Garfield Avenue, as shown on said map, said point being distant thereon, N. 0°25' W., 226.99 feet from the Southwest corner of said Block 84; thence continuing along said Easterly line of Garfield Avenue, N. 0°25' W., a distance of 200 feet; thence N. 89° 18' E., a distance of 140 feet; thence S.0°25'E., parallel with said Easterly line of Garfield Avenue, a distance of 200 feet; thence S.89°18' W., a distance of 140 feet to the point of beginning 140 feet to the point of beginning. Subject to reservations, restrictions and easements of record. Accepted by Frank C. Balfour, Attorney in Fact and Supervising Right of Way Agent, Ddvision of Highways, for Frank W. Clark Director of Public Works. April 30, 1941. Copied by Harmon, May 19, 1941; compared by Stephens. #1033. Devision of Highways, for Frank W. Clark, PLATTED ON INDEX MAP NO. 44 BY Green. 1. 26. 42. PLATTED ON CADASTRAL MAP NO. BY BY Mickey 1-2-42 PLATTED ON ASSESSOR'S BOOK NO. 450 CROSS REFERENCED BY L. WILLS - G-2-4 CHECKED BY N. M. KIMBALL

Recorded in Book 18382 Page 221 Official Records May 2, 1941 Grantor: E. Morel and Frances Morel, Husband and wife. <u>State of California</u> Grantee:

Nature of Conveyance: Grant Deed Date of Conveyance: 4/18/41 Consideration \$10.00

Consideration \$10.00 Granted for: <u>Public purposes</u> - Freeway Sht 1 Description: That portion of Lot 119 of Tract NO. 2826, as per map recorded in Book 33, Page 92 of Maps, in the office of the County Recorder of said County, described as follows: Beginning at the Northesasterly corner of the West 40 feet of the East 80 feet of said Lot; thence Southerly along the Easterly line of said West 40 feet of the East 80 feet of said Lot, a dis-tance of 56.19 feet; thence Westerly in a direct line to a point on the Westerly line of said West 40 feet of the East 80 feet of said Lot, distant thereon 57.38 feet southerly from the North-westerly corner the eof; thence Northerly along said Westerly line a distance of 57,38 feet to said Northwesterly corner; thence Easterly along the Northerly line of said Lot; a distance of 40 feet to the point of beginning.

feet to the point of beginning. This conveyance is made for purposes of a freeway and, for the considerations named above, the grantor hereby grants to the grantee all rights of ingress to or egress from grantor's remaining property to or from said freeway.

Accepted by State of California, April 24, 1941. Copied by Harmon, May 19, 1941; compared by Stephens. #1035

PLATTED ON INDEX MAP NO. 44 BY Green . 1. 26. 42. PLATTED ON CADASTRAL MAP NO. 138 B 253 BY Delancey 10-6-41 PLATTED ON ASSESSOR'S BOOK NO. CHECKED BY N. M. KIMEAL CROSS REFERENCED BY L. Willis 6-2-41

Recorded in Book 18337 Page 322 Official Records May 2, 1941 Grantor: Katie Nikitin, a married woman, and Mike Nikitin, her husband. c. S, B860 State of California Grantee:

Nature of Conveyance: Grant Deed Date of Conveyance: 4/14/41 \$10.00 Consideration:

Granted for: <u>Public Purposes</u> Description: Lots 101 and 102 of Tract No. 7813, as per map recorded in Book 99, pages 95 to 98 inclusive, of Maps, in the office of the County Recorder of said County. Subject to reservations, restrictions and easements of record.

Accepted by State of California, April 30, 1941. Copied by Harmon, May 19, 1941; compared by Stephens. #1036.

PLATTED ON INDEX MAP NO. 36 BY W.N. GREEN, 10-30-41

PLATTED ON CADASTRAL MAP NO. /32-B-233 BY DeLancey 9-18-41

BY Strandwold 1-23-42 PLATTED ON ASSESSOR'S BOOK NO. 461

CHECKED BY H. M. KIMBALL - CROSS REFERENCED BY L. WILLIS 6-2-41

Recorded in Book #18383 Page 258 Official Records, May 2, 1941. Blanche R. Clay Earl H. Clary Grantor: State of California Grantee: Nature of Conveyance: Grant Deed Date of Conveyance: 4/19/41 **\$10.0**0 Consideration: Granted for: Public Purposes - Freeway CS B-1691

Sht 1

A strip of land 55 feet wide being the Northerly Description: 55 feet of Lot 115 of Tract No. 2826, as per map recorded in Book 33, Page 92 of Maps, in the office of the County Recorder of said County. EXCEPTING THEREFROM, the Westerly 45 feet and the Easterly

45 feet thereof. This conveyance is made for purposes of a freeway and, for the considerations named above, the grantors hereby grant to the grantee all rights of ingress to or egress from grantors' remain ing property, to or from said freeway. Accepted by State of California April 24, 1941. Copied by Harmon, May 19, 1941; compared by Stephens. #1034

PLATTED ON INDEX MAP NO. 44 BY Grean. 1. 26.42

PLATTED ON CADASTRAL M AP NO. 138-B 253 BY DeLoncey 10-6-41

PLATTED ON ASSESSOR'S BOOK NO. 375 CROSS REFERENCED BY L. Willis - 6-1- 41 CHECKED BY . . . . .

BY Vra

C.F. 2080

Recorded in Book 18423 Page 25 Official Records, May 5, 1941. Los Angeles County Flood Control District Grantors: United States of America Grantee: Nature of Conveyance: Warranty Deed

Date of Conveyance: April 15, 1941. Consideration: \$25,455.64

Granted for:

That portion of Block 41 in The Maclay Rancho Ex Description: Mission of San Fernando, as shown on a map recorded in Book 37, pages 5 to 16, inclusive, of Miscellaneous Records of Los Angeles County, lying southerly of the following described line and the

easterly and westerly prolongations thereof:
Beginning at a point in the conterline of Kagel Canyon Street,
60 feet wide, formerly Tejunga Avenue, as shown on said map,
distant S. 48°45'05" W. thereon 448.00 feet from the centerline of Fenton Avenue, 60 feet wide, fromerly Eleventh Street, as shown on said map; thence S. 59°35'53" E. 139.61 feet; thence N.48°45'05" E. 93.00 feet; thence S.77°59'56" E. 521.06 feet to a point in said centerline of Fenton Avenue, distant S. 41° 19'25" E. thereon 550.00 feet from said centerline of Kagel Canyon Street.

Excepting therefrom those portions thereof described in deeds to E. R. Cullity, recorded in Book 14012, page 386, of Official Records of said county, and to Cecil V. Brink et ux., recorded in Book 14066, page 260, of Official Records of said county; and also that portion thereof within a strip of land 200 feet wide, 100 feet on each side of the following described centerline:

Beginning at a point in said centerline of Fenton Avenue, distant thereon N. 41 19' 25" W.813.28 feet from the established centerline of Foothill Boulevard (formerly Osborne Avenue), 80 feet wide, said established centerline being a line parallel with and 50 feet southeasterly, measured at right angles, from the northwesterly line of Osborne Avenue, as same is shown on a map of Tract No. 8658, recorded in Book 114, pages 5 and 6, of Maps, records of said county; thence N. 83°48'14" W. 1533.81 feet, more or less, to a point in the centerline of said Kagel Canyon Street, as same is now established 60 feet wide along the southeasterly boundary line of block 40 in said Maclay Rancho Ex Mission of San Fernando, which point is N.48°45'05" E. 285.0 feet, measured along said last mentioned centerline of Kagel Canyon Street, from an old 2-inch by 2-inch stake set for the intersection of said last mentioned centerline of Kagel Canyon Street with the centerline of Gladstone Avenue, as same is now established 60 feet wide, along the southwesterly boundary line of said Block 40, said last

mentioned point being also S.48°45'05" W. 1035.84 feet, more or less, measured along said centerline of Kagel Canyon Street, from a 1-inch pipe set for the intersection of said centerline of Kagel Canyon Street with the centerline of Fenton Avenue above referred to.

The sidelines of the above described strip of land 200 feet wide, are to be prolonged or shortened so as to terminate north-westerly in said last mentioned centerline of Kagel Canyon Street.

The area of the above described parcel of land, exclusive of the exceptions and exclusive of any portion thereof within public streets, is 5.91 acres of land, more or less. Except the waters of the Los Angeles River and its branches

owned by the City of Los Angeles. SUBJECT to the right of C. E. Downs to operate a two-inch

BY

BY Atkins 1-14-12

gas main, as provided in an Interlocutory Judgment, entered May 19, 1939, in Book 1027, Page 332, of Judgments, Records of said County.

Copied by Harmon, May 19, 1941; compared by Stephens. #842.

PLATTED ON INDEX MAP NO. 5325 BY L. WILLIS

PLATTED ON CADASTRAL MAP NO.

PLATTED ON ASSESSOR'S BOOK NO. 285

CHECKED BY M. M. RIMANN CROSS REFERENCED BY L WILLIS 6-2-41

Recorded in Book 18367 Page 300 Official Records May 5, 1941. Grantors: Los Angeles County Flood Control District Grantee: <u>United States of America</u> Nature of Conveyance: Warranty Deed. Date of Conveyance: April 15, 1941. C.F. 2080

Consideration: \$27,308.24.

Granted for:

Description: The southerly 10 acres of Block 26 in The Maclay Rancho Ex Mission of San Fernando, as shown on a map recorded in Book 37, pages 5 to 16, inclusive, of Miscellaneous Records of Los Angeles County, and those portions of the northerly 10 acres and the westerly 10 acres of said Block 26, lying southerly of the following described line and the westerly prolongation thereof:

Beginning at a point in the centerline of Eldridge Avenue, 60 feet wide, formerly Twelfth Street, as shown on said map, dis-tant N. 41°16'00" W. thereon 420.98 feet from the centerline of Montague Street, 60 feet wide, formerly Grant Avenue, as shown on said map; thence N.82°47'44" W. 1070.26 feet; thence N. 64°57'47" W. 65.79 feet; thence N. 75°45'16" W. 194.16 feet to a point in the northwesterly line of the southeasterly 30 feet of Foothill Boulevard, 80 feet wide, formerly Osborne Avenue, as shown on a map of Tract No. 8658, recorded in Book 114, pages 5 and 6, of Maps, records of said county, distant N. 48°45'15" E. thereon 474.14 feet from the centerline of Fenton Avenue, 60 feet wide, formerly Eleventh Street, as shown on said first mentioned map. Excepting therefrom that portion thereof within a strip of

Land 200 feet wide, 100 feet on each side of the following described centerline:

Beginning at a point in the centerline of said Eldridge Avenue, distant thereon N. 41°16'00" W. 270.15 feet from the centerline of RoothillxBoulevardx(formerlyxOsbornexAvenue)xx80 feetxwidexxsaidxestablishedxcenterlinexbeingxaxlinexparallelxx. with xandx50xfeetxsouthpasterlyxxxeasuredxatxrightxanglesyxfromxthe 

said Montague Street; thence N. 82°47'44" W. 1566.07 feet, more o less, to a point in the established centerline of Foothill <sup>B</sup>oule-vard (formerly Osborne Avenue), 80 feet wide, said established more or centerline being a line parallel with and 50 feet southeasterly, measured at right angles, from the northwesterly line of Osborne Avenue, as same is shown on said map of Tract No. 8658, which last mentioned point is N. 48° 45'15" E. 281.81 feet, measured along said established centerline from the centerline of said Fenton Avenue, 60 feet wide.

The sidelines of the above described strip of land 200 feet wide, are to be prolonged or shortened so as to terminate westerly in said established centerlyne of Foothill Boulevard. The area of the above described parcel of land, exclusive of

the exception, is 17.29 acres of land, more or less.

Except the waters of the Los Angeles River and its branches owned by the City of Los Angeles.

SUBJECT TO AN EASEMENT for public street purposes as con-demned by The City of Los Angeles, by a Final Order of Condemnation entered November 17, 1939, and Recorded in Book 17015, Page 301, of Official Records of said county.

Copied by Harmon, May 19, 1941; compared by Stephens. #843.

PLATTED ON INDEX MAP NO. 53 er BY L. Willis

PLATTED ON CADASTRAL MAP NO.

PLATTED ON ASSESSOR'S BOOK NO. 285

H. M KIMBALL

CHECKED BY

CROSS REFERENCED BY L WIIIIS 6-2-41

BY Atkins 1-15-42

C.F. 2080

BY

Recorded in Book 18360 Page 335 Official Records May 5, 1941. Los Angeles Flood Control District

Grantors: United States of America Grantee:

Nature of Conveyance: Warranty Deed. Date of Conveyance: April 15, 1941.

Consideration: \$3,556.12 Description: That portion of that certain parcel of land in Block 14 of the Maclay Rancho Ex Mission of San Fernando, as shown on a map recorded in Book 37, pages 5 to 16, inclusive, of Miscellaneous Records of Los Angeles County, described in a deed to Adrain C. Murray et ux., recorded in Book 9772, page 188, of Official Records of said county, lying southerly of the following described line:

Beginning at a point in the centerline of Eldridge Avenue, 60 feet wide, formerly Twelfth Street, as shown on said map, distant N. 41° 16' 00" W. thereon 420.98 feet from the centerline distant N. 41° 16' 00" W. thereon 420.98 feet from the centerline of Montague Street, 60 feet wide, formerly Grant Avenue, as shown on said map; thence N. 89°09'56" E. 258.88 feet; thence S.84°28' 56" E. 151.65 feet; thence N.75°45'51" E. 132.19 feet; thence N.0°13'15" E., 162.00 feet to a point in the centerline of Foot-hill Boulevard, 60 feet wide, described as State Highway in a deed to the State of California, recorded in Book 6523, page 340, of Deeds, records of said county, distant N.89°46'45" W. thereon 308.00 feet from said centerline of Montague Street; thence easterly along said centerline of Foothill Boulevard to said center-line of Montague Street. line of Montague Street.

Excepting therefrom that portion thereof within a strip of land 200 feet wide, 100 feet on each side of the following described centerline:

Beginning at a point in the centerline of Montague Street, 60 feet wide, formerly Grant Avenue, as shown on said map, which point is N.48°44'53" E. 239.30 feet, measured along said centerline of Montague Street, from the centerline of Eldridge Avenue, 60 feet wide, formerly Twelfth Street, as shown on said map;

thence N.82°47!44" W. 360.93 feet, more or less, to a point in the centerline of said Eldridge Avenue, distant thereon N.41°16'00" W. 270.15 feet from the centerline of said Montague Street. The sidelines of the above described strip of land 200 feet

wide, are to be prolonged or shortened so as to terminate easterly and westerly in said centerline of Montague Street and Eldridge Avenue.

The area of the above described parcel of land, exclusive of the exception and exclusive of any portion thereof within public streets, is 0.99 of an acre of land, more or less. Except the waters of the Los Angeles River and its branches

owned by the City of Los Angeles.

SUBJECT to an easement for public street purposes as con-demned by The City of Los Angeles, by a Final Order of Condemna-tion entered November 17, 1939, and recorded in Book 17015, Page 301, of Official Records of said county.

BY

Copied by Harmon, May 20, 1941; compared by Stephens. #844.

PLATTED ON INDEX MAP NO. 5305 BY L. WILLS

PLATTED ON CADASTRAL MAP NO.

BY Atkins 1-15-42 PLATTED ON ASSESSOR'S BOOK NO. 285

CROSS REFERENCED BY L. WILLIS 6-241 CHECKED BY H. M. KIMBALI

Recorded in Book 18365 Page 319 Official Records May 5, 1941. Grantors: Wayne Clark Wilson and Irene Louise Wilson County of Los Angeles Grantee: Nature of Conveyance: Road Deed Date of Conveyance: March 7, 1941.

Consideration: Valuable

Granted for: Pacific Avenue

Search No. 9 -1

C. S. Map No.

Road Dist. No. 410

Description: That portion of Lot 100, Tract No. 7059, as shown on map recorded in Book 77, page 91, of Maps, in the office of the Recorder of the County of Los Angeles, which lies easterly of the following described line: Beginning at a point in the westerly line of Pacific Avenue

as shown on said map that is northerly thereon 50 feet from the southeasterly corner of Lot 101, said tract; thence southerly in a direct line to a point in the southerly line of said last mentioned lot that is westerly thereon 10 feet from said corner. To be known as PACIFIC AVENUE.

Accepted by: County of Los Angeles. Minutes, Vol. 267 Page -- April 29, 1941. Form approved by: W. B. McKesson Description approved by: F. W. Haskell, April 4, 1941. Copied by Harmon May 20, 1941; compared by Stephens. #1062

PLATTED ON INDEX MAP NO.

32 BY Hyde 12-22-41

might 1-8-12

PLATTED ON CADASTRAL MAP NO.

PLATTED ON ASSESSOR'S BOOK NO. 734

CHECKED BY H. M. KIMBALL CROSS REFERENCED BY L. WILLIS 6-19-41

ΒY

BY

Recorded in Book 18377 Page 164 Official Records May 5, 1941. Grantors: Carrie Borden Miller County of Los Angeles Grantee: Nature of Conveyance: Quit Claim Date of Conveyance: Ma Consideration: Valuable March 18, 1941. B-1629 Granted for: Imperial Highway Search No. 17 - 2 C. S. M ap No. Road Dist. No. 404 Description: The northerly 20 feet of Lots 661 to 671, inclusive, of Tract No. 2603, as shown on map recorded in Book 26, page 64, of Maps, records of the County of Los Angeles. To be known as IMPERIAL HIGHWAY. Accepted by: County of Los Angeles. April 29, 1941. Minutes, Vol. 267, page --Form approved by: W. B. McKesson F. W. Haskell Approved Description, April 4, 1941. Copied by Harmon May 20, 1941; compared by Stephens. #1063. PLATTED ON INDEX MAP NO. 25 BY E.L. Stimple 8.26-41 BY PLATTED ON CADASTRAL MAP NO. 410 ° BY Mickey 1-9-42 PLATTED ON ASSESSOR'S BOOK NO. CROSS REFERENCED BY L Willis 7.28-91 CHECKED BY H. M. KIMBALL Recorded in Book 18366 Page 321 Official Records May 5, 1941. Grantors: Artesia School District of Los Angeles County Los Angeles County Conveyance: Perpetual Easement Grantee: Nature of Conveyance: Perpetual Easem Date of Conveyance: January 20, 1941. Consideration: Granted for: Fourteenth Street **COMPLETE** AS TO SIGNATURES Search No. 2 - 1 C. S. Map No. **B-933-2** Road Dist. No. 1. Description: The southerly 40 feet of that portion of the southeast quarter of the southeast quarter of the northeast quarter of Section 36, Township 3 South, Range 12 West, in the Rancho Los Coyotes, as shown on map recorded in Book 7425, pages 20 and 21, of Official Records, in the office of the Recorder of the County of Los Angeles, which lies westerly of the easterly 165 feet of said northeast quarter. To be known as FOURTEENTH STREET. Board of Supervisors, April 29, 1941. Min. Vol. 267 Accepted by: Page --Form approved by: W. B. McKesson Descritpion approved by: F. W. Haskell, April 7, 1941. Copied by Harmon May 20, 1941; compared by Stephens. #1064. PLATTED ON INDEX MAP NO. 33 BY Booth- 7-14-41 BY · PLATTED ON CADASTRAL MAP NO. I Atkins 1-7-42 PLATTED ON ASSESSOR'S BOOK NO. //7 CROSS REFERENCED BY L. Willis 6-18-41 CHECKED BY B. M. KIMBALL

Recorded in Book 18376 Page 277 Official Records May 5, 1941. Grantors: John C. Martin and Pacific Builders, Inc. Grantee: <u>County of Los Angeles</u> Nature of Conveyance: Road Dee

Road Deed

Date of Conveyance: March 24, 1941.

Consideration: Valuable

Granted for: <u>Cherry Avenue</u> **COMPLETE AS TO SIGNATURES** 

Search No. 6 - 4

C. S. Map No. B-605

Road Dist. No. 1 Description: That portion of the Rancho Los Ceritos, as shown on map recorded in Book 2, page 202, of Patents, in the office of the Recorder of the County of Los Angeles, within the following described boundaries:

Beginning at a point in the westerly line of Cherry Avenue as shown on map of Tract No. 8084 recorded in Book 171, page 24 et seq, of Maps, in the office of said Recorder, distant south-erly thereon 624.90 feet from the southeasterly line of San Antonio Drive (Form erly an unnamed road) as shown on map record-ed in Book 3446, page 71, of Deeds, in the office of said re-corder; thence southerly along said westerly line 409.10 feet; thence westerly at right angles to said westerly line to a line parallel with and 130 feet westerly, measured at right angles, from the easterly line of the 80 foot strip of land described in Parcel 3 of a deed to said County for Cherry Avenue, recorded in Book 18150, page 81, of Official Records, in the office of said Recorder; thence northerly along said parallel line to a line perpendicular to said westerly line of Cherry Avenue and passing through above described point of beginning; thence easterly in a direct line to said point of beginning.

To be known as Cherry Avenue. Accepted by: Board of Supervisors Form approved by: W. B. M cKesson Min. Vol. 267 Page Description approved by: F. W. Haskell, April 7, 1941. Copied by Harmon May 20, 1941; compared by Stephens. #1065. Min. Vol. 267 Page -- 4/29/4

PLATTED ON INDEX M AP NO.

30 BY Hyde 6-23-41.

BK might 1-7-4

BY

PLATTED ON CADASTRAL MAP NO.

PLATTED ON ASSESSOR'S BOOK NO. 132

CROSS REFERENCED BY L. WILL'S 6:20-41 CHECKED BY H. M. KIMBALL

Recorded in Book #18386 Page 240 Official Records May 5, 1941. Grantors: Pacific Builders, Inc. Grantee: <u>County of Los Angeles</u> Nature of Conveyance: Road Deed

Date of Conveyance: March 24, 1941. Consideration: Valuable

Granted for: Cherry Avenue

Search No. 6 - 3

C. S. Map No. B-605

Road Dist. No. 1 Description: That portion of the Rancho Los Cerritos, as shown on map recorded in Book 2, page 202, of Patents, in the office of the Recorder of the County of Los Angeles, within the following described boundaries:

Beginning at the intersection of the westerly line of Cherry Avenue as shown on map of Tract No. 8084 recorded in Book 171, page 24 et seq, of Maps, in the office of said Recorder, with the south-easterly line of San Antonio Drive (formerly an unnamed road) as shown on map recorded in Book 3446, page 71, of Deeds, in the office of said Recorder; thence southerly along said westerly line 624.90 feet; thence westerly at right angles to said westerly line to a line parallel with and 130 feet westerly, measured at right angles, from the easterly line of the 80 foot strip of land described in Parcel 3 of a deed to said County for Cheny Avenue, recorded in Book 8150, page 81, of Official Records, in the office of said Recorder; E-47

thence southerly along said westerly line 624.90 feet; thence west
erly at right angles to said westerly line to a line parallel with and 150 feet westerly, measured at right angles, from the casterly
line of the 80 foot strip of land described in Pareel 3 of a deed
to said County for Cherry Avenue, recorded in Book 18150, page 81, of Official Records, in the office of said Recorder; thence north-
erly along said parallel line to said southeasterly line of San Antonio Drive; thence northeasterly in a direct line to the point of beginning.
Excepting therefrom that portion thereof within that certain parcel of land described in deed for Cherry Avenue recorded in Book 11718, page 255, of said Official Records. To be known as CHERRY AVENUE. Accepted by: Board of Supervisors. April 29, 1941.
Minutes, Vol. 267, Page Form approved by: W. B. McKesson Description approved by: F. W. Haskell, April 7, 1941. Copied by Harmon May 20, 1941; compared by Stephens. #1066.
PLATTED ON INDEX MAP NO. 30 BY Hyde 6-23-41
PLATTED ON CADASTRAL MAP NO. BY
PLATTED ON ASSESSOR'S BOOK NO. 132 BY Might 1-7-4-
CHECKED BY H. M. KIMBALL CROSS REFERENCED BY L. Willis G-20-41
Recorded in Book 18361 Page 168 Official Records May 5, 1941 Grantors: John C. Martin and Pacific Builders, Inc. Grantee: <u>County of Los Angeles</u> Nature of Conveyance: Road Deed Date of Conveyance 3/24/41. Consideration: Valuable
Granted for : <u>Cherry Avenue</u> Search No. 6 - 5 C. S. Map No: B-605 <b>COMPLETE AS TO SIGNATURES</b>
Road Dist. No. 1
Description: That portion of the Rancho Los Cerritos, as shown on map recorded in Book 2, page 202, of Patents, in the office of the Recorder of the County of Los Angeles, within the following des- cribed boundaries:
Beginning at a point in the westerly line of Cherry Avenue as shown on map of Tract No. 8084 recorded in Book 171, page 24 et seq, of Maps, in the office of said Recorder, distant southerly thereon 1034.00 feet from the southeasterly line of San Antonio Drive (formerly an unnamed road) as shown on map recorded in Book 3446,
page 71, of Deeds, in the office of said Recorder; thence southerly along said westerly line 937.79 feet; thence westerly at right angles to said westerly line to a line parallel with and 130 feet westerly, measured at right angles, from the easterly line of the 80 foot strip of land described in Parcel 3 of a deed to said County
for Cherry Avenue, recorded in Book 18150, page 81, of Official Records, in the office of said Recorder; thence northerly along said prallel line to a line perpendicular to said westerly line of Cherry Avenue and passing through above described point of begin- ning; thence easterly in a direct line to said point of beginning.
To be known as CHERRY AVENUE Accepted by: Board of Supervisors, April 29, 1941, Min. Vol. 267 Page
Form approved by: W. B. McKesson Description approved by: F. W. Haskell, April 15, 1941. Copied by Harmon May 20, 1941; compared by Stephens. #1067.
PLATTED ON INDEX MAP NO. 30 BY Hyde 6-23-41
PLATTED ON CADASTRAL MAP NO. BY
PLATTED ON ASSESSOR'S BOOK NO. 132 BY high (-)-4
CHECKED BY H. M. KAMBALL CROSS REFERENCED BY L. WILLIS 6.20.41 E-47

Recorded in Book 18372 Page 315 May 5, 1941. Grantor: Artesia School District of Los Angeles County. Grantee: <u>County of Los Angeles</u> Nature of Conveyance: Perpetual Easement Date of Conveyance: January 20, 1941. Consideration: Search No. 2-11 C. S. M. COMPLETE AS TO SIGNATURES C. S. Map No. B-933-2 Road Dist. No. 1 Section. That portion of that certain parcel of land in Section 36, T 3 S, R 12 W, as shown on map of Tract No. 7154, recorded in Book 82, page 85 of Maps, records of Los Angeles County, described in deed to Frank Wolanshek, recorded in Book 6414, page 278, Official Records of said county, within a strip of land 25 feet wide, lying easterly of and adjacent to the easterly line of said tract. To be known as ADAMS STREET. Accepted by: Board of Supervisors, April 29, 1941. Minutes, Vol. 267, page - -Form approved by: W. B. McKesson Description approved by: F. W. Haskell, April 4, 1941. Copied by Harmon May 20, 1941; compared by Stephens. # 1068. PLATTED ON INDEX MAP NO. 33 BY Booth - 7-14-41 BY PLATTED ON CADASTRAL MAP NO. BY Kunball 2-9-42 PLATTED ON ASSESSOR'S BOOK NO. 117 CHECKED BY H. M. KIMBAU CROSS REFERENCED BY L. Willis 6-19-41 Recorded in Book 18396 Page 198 Official Records May 5, 1941. Grantors: Benj. N. Grossberg. Sarah Grossberg. Grantee: <u>County of Los Angeles</u> Nature of Conveyance: Road Deed. Date of Conveyance: <u>March 12</u>, 1941. COMPLETE AS TO SIGNATURIS Consideration: Valuable Granted for: ALAMEDA STREET B- 1498-1 Search No.  $26-\overline{47}$ C. S. Map No. Road Dist. No. 409 The easterly 31 feet of Lots 59 and 60, Block 11, Description: Lynwood Park Tract, as shown on map recorded in Book 9, page 60, of Maps, records of the County of Los Angeles. To be known as Alameda Street. Accepted by: Board of Supervisors, April 29, 1941. M inutes Vol. 267, Page - -Form approved by: W. B. McKesson Description approved by: F. W. Haskell, April 3, 1941. Copied by Harmon May 20, 1941; compared by Stephens. #1069. 26 BY Hyde: 12-1-41 PLATTED ON INDEX MAP NO. 788217 BY PLATTED ON CADASTRAL MAP NO. BY Atkins 1-7-42 PLATTED ON ASSESSOR'S BOOK NO.758 CROSS REFERENCED BY L Willis 8-4-41 CHECKED BY H. M. KIMBALL

.

E-47

1

Recorded in Book 18362 Page 241 Official Records May 5, 1941. C. Mazet Grantor: County of Los Angeles Grantee: Date of Conveyance 3/12/41 Nature of Conveyance: Road Deed Valuable Consideration: CSB-1498-1 Granted for: <u>Alameda Street</u> Search No. 26 - 31 COMPLETE AS TO SIGNATURES C. S. Map No. Road Dist. No. 409 Description: The easterly 31 feet of Lots 1, 2, and 3, Block 8, Lynwood Park Tract, as shown on map recorded in Book 9, page 60, of Maps, records of the County of Los Angeles. To be known as ALAMEDA STREET. Accepted by: Board of Supervisors, April 29, 1941. Minutes, Vol. No. 267, Page - -Form approved by: W. B. McKesson Description approved by: F. W. Haskell, April 3, 1941. Copied by Harmon May 20, 1941; compared by Stephens. #1070. 26 BY Hyde 12-1-41 PLATTED ON INDEX MAP NO. 78 B 217 BY Woodley 2-24-42 PLATTED ON CADASTRAL MAP NO. BY Atkins 2-2-12 PLATTED ON ASSESSOR'S BOOK NO J72 CROSS REFERENCED BY L Willis 6-4-91 CHECKED BY H. M. KIMBALL Recorded in Book 18404 Page 120 Official Records, May 5, 1941. Grant or: W. M. Lamb County of Los Angeles Grantee: Nature of Conveyance: Re Consideration: Valuable Road Deed Date of Conveyance 3/11/41 CSB-1498-1 -Granted for: <u>Alameda Street</u> Search No. 26 - 43 COMPLETE AS TO SIGNATURES C. S. Map No. Road Dist. No. 409 Description: The easterly 31 feet of Lot 4, Block 12, Lynwood Park Tract, as shown on map recorded in Book 9, page 60, of Maps, records of the County of Los Angeles. To be known as ALAMEDA STREET. Accepted by: Board of Supervisors, April 29, 1941. Minutes, Vol. 267, Page - -Form approved by: W. B. McKesson Description approved by: F. W. Haskell, April 3, 1941 Copied by Harmon May 20, 1941; compared by Stephens. #1071 26 BY Hyde 12-1-41 PLATTED ON INDEX MAP NO. 217 78 9 821 PLATTED ON CADASTRAL MAP NO. BY BY Alkins 1-7-12 PLATTED ON ASSESSOR'S BOOK NO. 758 CHECKED BY H. M. KIME CROSS REFERENCED BY L. Willis 6-5-41 Recorded in Book 18341 Page 400 Official Records May 5, 1941. Grantors: Casimir Mazet C.S.B - 1498 -1 Grantee: <u>County of Los Angeles</u> Nature of Conveyance: Road Deed Date of Conveyance: March 12, 1941. COMPLETE AS TO SIGNATURES Consideration: Valuable Granted for: <u>Alameda Street</u> Search No. 26 - 30 C. S. Map No. Road Dist. No. 409 Description: The easterly 31 feet of Lots 4 and 5, <sup>B</sup>lock 8, Lynwood Park Tract, as shown on map recorded in Book 9, page 60, of E-47

Maps, records of the County of Los Angeles. To be known as ALAMEDA STREET. Accepted by: Board of Supervisors, April 29, 1941. Minutes, Vol. 267, Page - -Form approved by: W. B. McKesson Description approved by: F. W. Haskell, April 3, 1941. Copied by Harmon May 20, 1941; compared by Stephens. #1073 26 BY Hyda 12-1-41 PLATTED ON INDEX MAP NO. 818217 BY F.TOBIAS 10-8-41 PLATTED ON CADASTRAL MAP NO. BY Atkins 2-2-42 PLATTED ON ASSESSOR'S BOOK NO. 172 CHECKED BY H. M. KIMBALL CROSS REFERENCED BY L. WILLS 6-5-41 Recorded in Book 18414 Page 76 Official Records May 5, 1941. Grantors: Harry W. Stiner. Rub Grantee: <u>County of Los Angeles</u> Nature of Conveyance: Road Deed Ruby A. Stiner CS B-1498-1 Pate of Conveyance: March 18, 1941. Consideration: Valuable COMPLETE AS TO SIGNATURES <u>Alameda Street</u> Granted for: Search No. 26 - 29 C. S. Map No. Road Dist. Map No. 409 Description: The easterly 31 feet of Lots 72 and 73, Block 7, ynwood Park Tract, as shown on map recorded in Book 9, page 60, of Maps, records of the County of Los Angeles. To be known as ALAMEDA STREET. Accepted by: Board of Supervisors, April 29, 1941. Minutes, Vol. 267, Page - -Form approved by:W. B. McKesson Description approved by: F. W. Haskell, April 3, 1941. Copied by Harmon May 20, 1941; compared by Stephens. #1072 26 BY Hude 12-1-41 PLATTED ON INDEX MAP NO. 81 B217 PLATTED ON CADASTRAL MAP NO . BY F. TOBIAS 10-8-41 BY Atkins 2-2-42 PLATTED ON ASSESSOR'S BOOK NO. 172 CHECKED BY H. M. KIMBALL CROSS REFERENCED BY L WILLS 6-5-41 Recorded in Book 18388 Page 266 Official Records, May 5, 1941. Grantors: William A. Hadcock and Sydna Hadcock. Grantee: <u>County of Los Angeles</u> nature of Conveyance: Road Deed Date of Conveyance 3/26/41. Consideration: Valuable C.S.B-1498-1 Granted for: <u>Alameda Street</u> Search No. 26 - 12 COMPLETE AS TO SIGNATURES C. S. Map No. Road Dist. No. 409 Description: The easterly 31 feet of Lot 86, Block 3, Lynwood Park Tract, as shown on map recorded in Book 9, page 60, of Maps, records of the County of Los Angeles. To be known as ALAMEDA STREET. Accepted by: Board of Supervisors, April 29, 1941. Minutes, Vol. 267, Page - -Form approved by: W. B. McKesson Description approved by: F. W. Haskell, April 3, 1941. Copied by Harmon May 20, 1941; compared by Stephens. #1074 26 BY Hyde 12-1-41 81 B217 BY F. TOBIAS 10-8-41 PLATTED ON INDEX MAP NO. PLATTED ON CADASTRAL MAP NO. PLATTED ON ASSESSOR'S BOOK NO. 172 BY Atkins 2-2-42 CHECKED BY H. M. KIMBALL CROSS REFERENCED BY L. WILLS 6-5-41 E-47

Recorded in Book 18368 Page 308 Official Records May 5, 1941. Grantors: William O. Nickerson and Leila Nickerson Howlett Grantee: <u>County of Los Angeles.</u> Nature of Conveyance: Road Deed C.5.B-1498-2 Date of Conveyance: March 12, 1941. Consideration: Valuable Granted for: <u>Alameda Street</u> Searc h No. 25 - 41 COMPLETE AS TO SIGNATURES C. S. Map No. Read Dist. No. 409

Road Dist. No. 409 Description: That portion of the Omri J. Bullis 100.495 acres, as shown on map of the Bullis Land, recorded in Book 3, page 399, of Miscellaneous Records of the County of Los Angeles, within the following described boundaries:

Beginning at the intersection of the easterly line of said Omri J. Bullis 100.495 Acres with the easterly prlongation of the southerly line of that certain parcel of land described in deed to National Cylinder Gas Company-Pacific Coast, recorded in Book 16822, page 44, Official Records of said county; thence southerly along said easterly line to the easterly prolongation of the northerly line of that certain parcel of land described in deed to Chicago Pneumatic Tool Company, recorded in Book 16437, page 254, Official Records of said county; thence westerly along said last mentioned prolongation and northerly line to a line parallel with and 71 feet westerly, measured at right angles, from the westerly line of the 90 foot right of way of the Southern Pacific Railroad Company, as shown on map of the Commerce Tract, recorded in Book 146, pages 49 and 50, of Maps, records of said county; thence northerly along said parallel line to above mentioned southerly line; thence easterly in a direct line to the point of beginning.

Excepting therefrom that portion thereof within Alameda Street of record.

To be known as ALAMEDA STREET. Accepted by: Board of Supervisors, April 29, 1941. Minutes, Vol. 267, Page --Form approved by: W. B. McKesson Description approved by: F. W. Haskell, April 3, 1941. Copied by Harmon May 20, 1941; compared by Stephens. #1075 PLATTED ON INDEX MAP NO. 26 BY Hyde 12-1-41

PLATTED ON CADASTRAL MAP NO. 84B2/7 BY FD. TOBIAS

PLATTED ON ASSESSOR'S BOOK NO. 172 BY Atkins 2-3-42.

CHECKED BY M. M. KIMBALI CROSS REFERENCED BY L. Willis 8-12-41

Recorded in Book 18355 Page 331 Official Records May 5, 1941. Grantor: Laura S. Davis Grantee: <u>County of Los Angeles</u> Nature of Conveyance: Road Deed Date of Conveyance: March 18, 1941. Consideration: Valuable Granted for: <u>Alameda Street</u> Search No. 25 - 35 C. S. Map No. Road Dist. No. 409 Description: The easterly 31 feet of Lots 9 and 10, Block T, Watts Park Tract, as shown on map recorded in Book 8, page 70, of Maps, records of the County of Los Angeles. To be known as ALAMEDA STREET. Accepted by: Board of Supervisors, April 29, 1941. Minutes, Vol. 267, Page - -Form approved by: W. B. McKesson Description approved by: F. W. Haskell, April 3, 1941. Copied by Harmon May 20, 1941; compared by Stephens. #1076

26 BYHyde 12-1-41 PLATTED ON INDEX MAP NO. 87 B 217 F. TOBIAS 10-9-41 PLATTED ON CADASTRAL MAP NO. PLATTED ON ASSESSOR'S BOOK NO. 390 BY Mickey 1-5-42 CHECKED BY H. M. KIMBALL CROSS REFERENCED BY L. Willis 6-6-41 Recorded in Book 18406 Page 123 Official Records May 5, 1941. Grantors: John Dancila and Phoebe J. Dancila Grantee: County of Los Angeles CSB 1498-2 Nature of Conveyance: Road Deed Date of Conveyance: March 15, 1941 Consideration: Valuable Granted for: <u>Alameda Street</u> Search No. 25 - 33 COMPLETE AS TO SIGNATURES C. S. Map No. Road Dist. No. 409 Description: The easterly 31 feet of Lot 6, Block T, Watts Park Tract, as shown on map recorded in Book 8, page 70, of Maps, records of the County of Los Angeles. To be known as ALAMEDA STREET Accepted by: Board of Supervisors, April 29, 1941. Minutes, Vol. 267, Page --Form approved by: W. B. McKesson Description approved by: F. W. Haskell, April 3, 1941. Copied by Harmon May 20, 1941; compared by Stephens #1077 26 BY Hyde 12-2-41 PLATTED ON INDEX MAP NO. PLATTED ON CADASTRAL MAP NO. 878217 BY F. TOBIAS 10-9-41 PLATTED ON ASSESSOR'S BOOK NO. 390 BY Mickey 1-5-42 CHECKED BY M. M. KIMBALL CROSS REFERENCED BY L. WILLIS G. G. 41 Recorded in Book 18388 Page 265 Official Records, May 5, 1941. Grantors: J. R. Bond and Florence R. Bond County of Los Angeles Grantee: Nature of Conveyance: Road Deed Date of Conveyance: March 11, 1941. B-1498-2 Consideration: Valuable COMPLETE AS TO SIGNATURES Granted for: <u>Alameda Street</u> Search No. 25 - 8 C. S. Map No. C. S. Map No. Road Dist. No. 409 Description: The easterly 31 feet of Lots 5, 6, and 7, Block G, Watts Park Tract, as shown on map recorded in Book 8, page 70, of Maps, records of the County of Los Angeles. To be known as ALAMEDA STREET Accepted by: Board of Supervisors, April 29, 1941. Minutes, Vol. 267, Page --Form approved by: W. B. McKesson Description approved by: F. W. Haskell, April 3, 1941. Copied by Harmon May 20, 1941; compared by Stephens. #1078. 26 BY Hyde 12-2-41 26 PLATTED ON INDEX MAP NO. 878217 BY F. TOBIAS 10-9-41 PLATTED ON CADASTRAL MAP NO. BY Mickey 15-42 PLATTED ON ASSESSOR'S BOOK NO. 390 CHECKED BY M. M. KIMBALL CROSS REFERENCED BY L Willis 6-6-41

E-47

57

Recorded in Book 18351 Page 356 Official Records May 5, 1941. Grantors: Esther Luchetti Grantee: <u>County of Los Angeles</u> Nature of Conveyance: Road Deed CSB 1498.2 Date of Conveyance: March 8, 1941. Consideration: **COMPLETE AS TO SIGNATURES** Granted for: <u>Alameda Street</u> Search No. 25 - 6 C. S. Map No. Road Dist. No. 409 Description: The easterly 31 feet of Lot 1, Block G, Watts Park Tract, as shown on map recorded in Book 8, Page 70, of Maps, re-cords of the County of Los Angeles. To be known as ALAMEDA STREET. Accepted by: Board of Supervisors, April 29, 1941. Minutes, Vol. 267, Page --Form approved by: W. B. McKesson Description approved by: F. W. Haskell, April 3, 1941. Copied by Harmon May 21, 1941; compared by Stephens. #1079. 26 BY Hyde 12-2-41 PLATTED ON INDEX MAP NO. PLATTED ON CADASTRAL MAP NO. 8782171 BY F. TOBIAS 10-9-41 PLATTED ON ASSESSOR'S BOOK NO. **3**90 BY Mickey 1-5-42 CHECKED BY M. M. KIMBALL CROSS REFERENCED BY L. Willis 6-6-41 Recorded in Book 18429 Page 6 Official Records May 5, 1941. Linda Ritter Grantor: County of Los Angeles Grantee: C-3B 1498-2 Nature of Conveyance: Road Deed Date of Conveyance: March 19, 1941. Consideration: COMPLETE AS TO SIGNATURES Granted for: <u>Alameda Street</u> Search No. 25 - 5 C. S. Map No. Road Dist. No. 409 Description: The easterly 31 feet of Lots 8, 9, and 10, Block D, Watts Park Tract, as shown on map recorded in Book 8, page 70, of Maps, records of the County of Los Angeles. To be known as Alameda Street. Accepted by: Board of Supervisors, April 29, 1941. Minutes, Vol. 267, Page --Form approved by: W. B. McKesson Description approved by: F. W. Haskell, April 3, 1941. Copied by Harmon May 21, 1941; compared by Stephens. #1080. 26 BY Hyde 12-2-41 PLATTED ON INDEX MAP NO. 878221 BY . F. TOBIAS 10-9-41 PLATTED ON CADASTRAL MAP NO. BY Mickey 1-5-42 PLATTED ON ASSESSOR'S BOOK NO. 390 CHECKED BY H. M. KIMBALL CROSS REFERENCED BY L. WILLS 6-6-41 Recorded in Book 18373 Page 292 Official Records, May 5, 1941. Linda Ritter Grantor: County of Los Angeles Conveyance: Road Deed Grantee: COMPLETE AS TO SIGNATURE Nature of Conveyance: Date of Conveyance: March 19, 1941. C.5.B /498-2 Consideration: Granted for: Alameda Street

Search No. 25 - 21 C. S. Map No.

Road Dist. No. 409 Description: The easterly 31 feet of Lot 10, Block L. Watts Park Tract, as shown on map recorded in Book 8, page 70, of Maps, re-cords of the County of Los Angeles. To be known as ALAMEDA STREET. Accepted by: Board of Supervisors, April 29, 1941. Minutes, Vol. 267, Page --Form approved by: W. B. McKesson Description approved by: F. W. Haskell, April 3, 1941. Copied by Harmon May 21, 1941; compared by Stephens. #1081 26 BY Hyde 12-2-41 PLATTED ON INDEX MAP NO. PLATTED ON CADASTRAL MAP NO. 878217 BY F. TOBIAS 10-9-41 PLATTED ON ASSESSOR'S BOOK NO. 390 BY Micky 1-5-42 CHECKED BY H. M. KIMBALL CROSS REFERENCED. BY L. Willis 8-12-41 Recorded in Book 18424 Page 18 Official Records, May 5, 1941. Grantor: Manuel L. Rittenberg Grantee: <u>County of Los Angeles</u> Nature of Conveyance: Road Deed Date of Conveyance: March 19, 1941. C.S. 8-1498-4 Consideration: Granted for: <u>Alameda Street</u> Search No. 23 - 37 C. S. Map No. B-479 Road Dist. No. 201 Description: The easterly 31 feet of that certain parcel of land in fractional Section 27, Township 2 South Range 13 West, S.B.M. described in deed to Manuel L. Rittenberg recorded in Book 13928, page 267, Official Records of the County of Los Angeles. To be known as ALAMEDA STREET. Accepted by: Board of Supervisors, April 29, 1941. Minutes, Vol. 267, Page --Form approved by: W. B. McKesson Description approved by: F. W. Haskell, April 3, 1941. Copied by Harmon May 21, 1941; compared by Stephens. #1083 7 BY Hyde 6-5-41 PLATTED ON INDEX MAP NO. 993217 BY PLATTED ON CADASTRAL MAP NO. 83 BY Atkins 12-23-41 PLATTED ON ASSESSOR'S BOOK NO. CROSS REFERENCED BY L Willis 8-7-41 CHECKED BY H. M. KIMBALL Recorded in Book 18354 Page 356 Official Records, May 5, 1941. Grantors: Nathen S. Colen and Sarah Colen Grantee: <u>County of Los Angeles</u> Nature of Conveyance: Road Deed Date of Conveyance: March 13, 1941. C.S.B 1498-4 Consideration: Granted for: <u>Alameda Street</u> C.F. 2/73-/ Search No. 23 - 12 C. S. Map No. Road Dist. No. 201 Description: That portion of Lot A, Nadeau Heirs Tract, as shown on map recorded in Book 53, page 61, Miscellaneous Records of the County of Los Angeles, within the following described boundaries: Beginning at a point in the easterly line of said lot which is southerly thereon 130.41 feet from a line parallel with and 25 feet southerly, measured at right angles, from the northerly line of 76th Street (formerly Hudson Street) as shown on map of the E-47

Florence Villa Tract recorded in Book 6, page 150, of Maps, re-cords of said county; thence southerly along said easterly line to a point that is northerly thereon 200 feet from the southeasterly corner of said lot; thence westerly, parallel with the southerly line of said lot, to the westerly line of the easterly 21 feet of said lot; thence northerly along said westerly line to a straight line joining the point of beginning of this description with a point in the westerly line of said lot that is southerly thereon 129 feet from first above mentioned parallel line; thence easterly along said straight line to the point of beginning. Also the easterly 31 feet of the southerly 100 feet of said Lot A, said last mentioned distance being measured along the easterly line of said lot. To be known as ALAMEDA STREET. Accepted by: Board of Supervisors, April 29, 1941. Minutes, Vol. 267, Page --Form approved by: W. B. McKesson Description approved by: F. W. Haskell, April 3, 1941. Copied by Harmon May 21, 1941; compared by Stephens. #1084 7 BY Hyde 6-5-41 BY DeLoncey 7-1-41 PLATTED ON INDEX MAP NO. 99 8 2/7 PLATTED ON CADASTRAL MAP NO. 102 8 2/3 BY Kim Ball 2-20 -42 PLATTED ON ASSESSOR'S BOOK NO. 141 CHECKED BY \* M. KINT CROSS REFERENCED BY L WILLS 8-8-41 Recorded in Book 18280, Page 351 Official Records, May 5, 1941. Grantors: William H. Ruth, Josephine Ruth County of Los Angeles Grantee: Nature of Conveyance: Road Deed C58 /6/3 Date of Conveyance: February 11, 1941. Consideration: Granted for: <u>Avenue Q-8</u> Search No. 6 - 19 COMPLETE AS TO SIGNATURES C. S. Map No. Road Dist. No. 508 Description: The northerly 30 feet of the northwest quarter of the southwest quarter of Section 28, Township 6 North, Range 8 West, S. B. M. To be known as AVENUE Q-8. Accepted by: Board of Supervisors, April 29, 1941. Minutes, Vol. 267, Page --Form approved by: W. B. McKesson Description approved by: F. W. Haskell, April 4, 1941. Copied by Harmon May 21, 1941; compared by Stephens. #1085. PLATTED ON INDEX MAP NO. 67 BY Green. 3.20.42 PLATTED ON CADASTRAL MAP NO. BY BY Mickey 12-26-41 PLATTED ON ASSESSOR'S BOOK NO. 121 CHECKED BY H. M. KIMBALL CROSS REFERENCED BY L.Willis 10-30-41 /Recorded in Book 18320 Page 394 Official Records May 5, 1941. Grantor: Eleanor H. McNeill Grantee: <u>County of Los Angeles</u> Nature of Conveyance: Road Deed Date of Conveyance: February 21, 1941. CSB 1613 Consideration: COMPLETE AS TO SIGNATURES <u>Avenue Q-8</u> Granted for: Search No. 6 - 18 C. S. Map No. Road Dist. #508

Description: The northerly 30 feet of the Northeast quarter of the Southeast quarter of Section 29, Township 6 North, Range 8 West, S. B. M. To be known as AVENUE Q-8 Accepted by: Board of Supervisors, April 29, 1941. Minutes, Vol. 267, Page --Form approved by: W. B. McKesson Description approved by: F. W. Haskell, April 4, 1941 Copied by Harmon May 21, 1941; compared by Stephens. #1086. PLATTED ON INDEX MAP NO. 67 BY Green. 3-20-42 PLATTED ON CADASTRAL MAP NO. BY PLATTED ON ASSESSOR'S BOOK NO. 121 BY Mickey 12-26-41 H. M. KIMBALL CROSS REFERENCED BY L. Willis 10-30-41 CHECKED BY Recorded in Book 18358 Page 191 Official Records, May 5, 1941. Grantor: Donald G. Jerome Donald County of Los Angeles Grantee: Nature of Conveyance: Road Deed. Date of Conveyance: March 4, 1941. Consideration: Granted for: <u>Avenue Q-8</u> Search No. 6 - 3 COMPLETE AS TO SIGNATURES C. S. Map No. Road Dist. No. 508 Description: The southerly 30 feet of the southwest quarter of the northwest quarter of Section 25, Township 6 North, Range 9 West, S.B.M. To be known as AVENUE Q-8. Accepted by : Board of Supervisors, April 29, 1941. Minutes Vol. No. 267, Page --Form approved by: W. B. McKesson Description approved by: F. W. Haskell, April 4, 1941. Copied by Harmon, May 21, 1941; compared by Stephens. #1087. PLATTED ON INDEX MAP NO. 67 BY Green - 3-20-42 BY PLATTED ON CADASTRAL MAP NO. PLATTED ON ASSESSOR'S BOOK NO. /2/ BY Mickey 12-26-41 CHECKED BY H. M. KIMBALL CROSS REFERENCED BY L. Willis 10.30-41 Recorded in Book 18390 Page 227 Official Records, May 6, 1941. Matt Colombatto and Mary Columbatto Grantor: Grantee: <u>Housing Authority of the City of Los Angeles, Calif</u>. Nature of Conveyance: Warranty Deed Date of Conveyance: April 21, 1941. Consideration: \$2250.00. Granted for: Lot 18 of Peck's Subdivision of Block 48 of San Description: Pedro, in the City of Los Angales, as per map recorded in Book 18 Page 31 of Miscellaneous Records in the office of the County Recorder of said County; together with all improvements, hereditaments and appurtenances thereunto belonging, free and clear of all liens (except liens for current taxes and assessments), easements, restrictions delinquent taxes and assessments, leases and encumbrances of any kind, existing or inchoate, and together with any and all right, title and interest of parties of the

113

1

1

E-47

first part, or any of them, in and to any streets or alleys adjoining or abutting upon said property. Said parties of the first part, and each of them, for themselves, their heirs, successors and assigns, hereby release and waive all dower, curtesy, community and homestead interests or rights, if any, in or to said property. Accepted by: Howard L. Holtzendorff - Housing Authority of the - Housing Authority of the City of Los Angeles, California. April 22, 1941. Copied by Harmon, May 21, 1941; compared by Stephens. #1. PLATTED ON INDEX M AP NO. 29 or BY L. Willis PLATTED ON CADASTRAL MAP NO. BY BY Mickey 2-0-42 PLATTED ON ASSESSOR'S BOOK NO. 2.91 CHECKED BY H. M. KIMBALL CROSS REFERENCED BY L. WILLS 6.9.41 Recorded in Book 18384 Page 275 Official Records May 6, 1941. Grantor: Zada B. Young Housing Authority of the City of Los Angeles, Calif. Grantee: Nature of Conveyance: Nature of Conveyance: Warranty Deed Date of Conveyance: April 12, 1941. Consideration: \$1100.00. Granted for: Lots 40 and 41 in Block "G" of the Furlong Home Tract, Description: in the City of Los Angeles, as per m ap recorded in Book 6 Page 116 of Maps in the office of the County Recorder of said County; to-gether with all improvements, hereditaments and appurtenances thereunto belonging, free and clear of all liens (except liens for current taxes and assessments), easements, restrictions, delinquent taxes and assessments, leases and encumbrances of any kind, existing or inchoate, and together with any and all right, title and interest of party of the first part in and to any streets or alleys adjoining or abutting upon said property. Accepted by: Housing Authority of the City of Los Angeles, Calif. April 15, 1941. Copied by Harmon May 21, 1941; compared by Stephens. #33. 700 PLATTED ON INDEX MAP NO. BY L. Willis PLATTED ON CADASTRAL MAP NO. 108 3213 BY PLATTED ON ASSESSOR'S BOOK NO. BY CHECKED BY CROSS REFERENCED BY L. Willis 6-10-41 Recorded in Book 18427 Page 26 Official Records, May 6, 1941. Grantors: Georgia C. McGinley, Annie McGinley, Mary McGinley and Charles E. McGinley Grantee: <u>State of California</u> Nature of Conveyance: Highway Deed CSB 1551-2 Date of Conveyance: January 16, 1941. Consideration: \$1.00. Granted for: Public Highway That portion of Rancho La Merced described in Decree Description: of Distribution to Georgia C. McGinley, et al, recorded in Book 12350, Page 313 of Official Records of said County, described as follows: Beginning at the Southwesterly term inus of that certain course described in said Decree of Distribution to Georgia C. McGinley et as having a length of 357.06 feet and a bearing of S. 48°07'45" W; thence Westerly along the southerly line of said property, so des-cribed in said Decree of Distribution, a distance of 32.62 feet, more or less, to a point in a line parallel with and distant 50 feet

northwesterly from the center line of San Gabriel Boulevard, 50 feet wide, as described in deed to the County of Los Angeles, recorded in Book 5116, Page 11 of Deeds, records of said County; thence Northeasterly along said prallel line, a distance of 435.09 feet, more or less, to a point in the Westerly line of said San Gabriel Boulevard, 50 feet wide (now vacated), as described in said deed; thence Southerly along said westerly line, a distance of 62.31 feet to an angle point therein; thence Southwesterly along the northwesterly line of said San Gabriel Boulevard, 357.06 feet to the point of beginning. This grant of easement is made upon the condition that said

This grant of easement is made upon the condition that said easement shall be used solely for highway and street purposes and incidents thereto, and in the event said easement is used for any other purposes, said right of way shall immediately revert to the undersigned grantors, their successors or assigns.

Said right of way above described consists of 0.227 acre more or less.

Accepted by: State of California, March 7, 1941. Copied by Harmon May 21, 1941; compared by Stephens. #790

PLATTED ON INDEX M AP NO.

PLATTED ON CADASTRAL MAP NO..

PLATTED ON ASSESSOR'S BOOK NO. 810 of BY Strandwood 5-11-42

CHECKED BY CAPE M. STORDARD CROSS REFERENCED BY L. Willis 3-26-42

Recorded in Book 18368 Page 318 Official Records, May 6, 1941. LA CANADA IRRIGATION DISTRICT, a public corporation,

Plaintiff,

No. 400828 DECREE Jack 1-7-1937 QUIET TITLE

700 D.W.

37 BY Booth - 3-26-41

ΒY

C. H. MCWILLIAMS, et al.,

vs.

Defendants

IT IS HEREBY ORDERED, ADJUDGED AND DECREED that the plaintiff is the owner and entitled to the possession of the real property hereinafter described, and that the said defendants C. H. McWilliams, Jane Doe M cWilliams, Title Insurance and Trust Company, a corporation, Effie Purcell, H. P. Oates, Irene Louise Oates, Title Guarantee and Trust Company, a corporation, Title Guarantee and Trust Company, a corporation, as Trustee, Security Title Insurance and Guarantee Company, a corporation, Security Title Insurance and Guarantee Company, a corporation, Security Title Insurance and Guarantee Company, a corporation, as Trustee, Lincoln Loans Corporation, a corporation, County of Los Angeles, a political subdivision of the State of California, Rue D. McKinnie, V. A. Noland, H. C. Gillespie, Jane Doe Gillespie, H. V. D. Johns, and Jane Doe Johns, and each of them or either or any of them and those claiming under them or either of them have no right, title, estate or interest whatsoever in and to the said real property hereinafter described, and the title of plaintiff in and to said real property is adjudged to be quieted against all claims and demands of the said defendants or either or any of them and the said defendants and each of them and all persons claiming through or under them are hereby enjoined, nestrained and debarred from ever asserting any claim, right, title or interest in or to said lands and premises or any part thereof adverse to the plaintiff. The said real property is described as follows:

Lots 2, 13, 19, 20 and 30 of Tract No. 9351, in the County of Los Angeles, State of California, as per map recorded in Book 125, Pages 81 and 82 of Maps, Records of said County. Dated Jan 7, 1937.

FLETCHER BOWRON Judge of the Superior Court

E- CHECKED BY M. M. KINGALL

Copied by Harmon May 21, 1941; compared by Stephens. #1463 51.00 BY L. Willig PLATTED ON INDEX MAP NO. 1898221 MBY Drown PLATTED ON CADASTRAL MAP NO. 2-13.42 BY Atkins 1-28-02 PLATTED ON ASSESSOR'S BOOK NO.7770k CROSS REFERENCED BY L. Willis 6-10-41 CHECKED BY H. M. KIMBALL Recorded in Book 18299 Page 306 Official Records, May 7, 1941. Marguerite Salthu Grantor: Housing Authority of the City of Los Angeles, Calif. Grantee: Nature of Conveyance: Warranty Deed Date of Conveyance: April 10, 1941. \$800.0Ō Consideration: Granted for: The South 41 feet of Lot 3 of Janes' Subdivision of Description: Block 47 of San Pedro, in the City of Los Angeles, as per map re-corded in Book 5 Page 591, Miscellaneous Records in the office of the County Recorder of said County; together with all improvements hereditaments and appurtenances thereunto belonging, free and clear of all liens (except liens for current taxes and assessments), easements, restrictions, delinquent taxes and assessments, leases and encumbrances of any kind, existing or inchoate, and together with any and all right, title and interest of party of the first part in and to any streets or alleys adjoining or abutting upon said property. Accepted by Housing Authority of the City of Los Angeles. 4/15/41. Copied by Harmon, May 22, 1941; compared by Stephens. #l. 29:5 BY L. WILLS PLATTED ON INDEX MAP NO. PLATTED ON CADASTRAL MAP NO. ΒY PLATTED ON ASSESSOR'S BOOK NO. BY Mickey 2-6-42 291 CHECKED BY M. M. KIMBALL CROSS REFERENCED BY L. Willis 6-10-41 Recorded in Book 18355 Page 346 Official Records, May 7, 1941. Laurence Moffatt Grantor: Housing Authority of the City of Los Angeles, Calif. Grantee: Nature of Conveyance: Warranty Deed Date of Conveyance: April 21, 1941. \$2250.00 Consideration: Granted for: Lot 17 of Peck's Subdivision of Block 48 of San Pedro, Description: in the City of Los Angeles, as per map recorded in Book 18 Page 31, Miscellaneous Records in the office of the County Recorder of said County; together with all improvements, hereditaments and appurtenances thereunto belonging, free and clear of all liens (except liens for current taxes and assessments), easements, restrictions, delin-quent taxes and assessments, leases and encumbrances of any kind, existing or inchoate, and together with any and all right, title and interest of party of the first part in and to any streets or alleys adjoining or abutting upon said property. Accepted by Housing Authority of the City of Los Angeles, Calif. April 23, 1941. Copied by Harmon, May 22, 1941; compared by Stephens. #2. Z90K **PLATTED ON** INDEX MAP NO. BY L. WILLIS 900 PLATTED ON CADASTRAL MAP NO. ΒY 291 BY PLATTED ON ASSESSOR'S BOOK NO. Mickey 2-6-42

CROSS REFERENCED BY L. Willis 6-10-41

Recorded in Book 18394 Page 267 Official Records May 8, 1941 Lottie Stivers Grantor: Burbank Unified School District Grantee: Nature of Conveyance: Grant Deed Date of Conveyance: December 30, 1940 Consideration: \$10.00 Granted for: Description: Lot 16 in Block 8 of Tract 3548, as per map recorded in Book 40, Page 75 of Maps, in the office of the County Recorder of said County. Accepted by Board of Education January 8, 1941 Copied by Mc Cullough May 23, 1941; compared by Stephens. # 836 BY L WILLIS PLATTED ON INDEX MAP NO. 40°5 PLATTED ON CADASTRAL MAP NO. 180 B / 90 BY PLATTED ON ASSESSOR'S BOOK NO. 307 BY Atkins 1-21-42 CHECKED BY H. M. KIMBALL CROSS REFERENCED BY L. WILLIS 6-10-91 Recorded in Book 18422 Page 42 Official Records May 8, 1941 Grantor: Southern Counties Gas Company of California Grantee: <u>Housing Authority of the City of Los Angeles, California</u> Nature of Conveyance: Warranty Deed C<sub>alifornia</sub> Date of Conveyance: February 26, 1941 \$750.00 Consideration: Granted for: Lots 12 and 13 of Janes' Subdivision of Block 47, San Pedro, in the City of Los Angeles, as per map Description: recorded in Book 5 Page 591, Miscellaneous Records in the office of the County Recorder of said County; the together with all improvements, hereditaments and appurtenances thereunto belonging, free and clear of all liens (except liens for current belonging, free and clear of all liens (except liens for current taxes and assessments), easements, restrictions, delinquent taxes and assessments, leases and encumbrances of any kind, existing or inchoate, and together with any and all right, title and interest of the first part in and to any streets or alleys adjoining or abutting upon said property. And the said party of the first part, for itself, its successors and assigns, hereby covenants to and with the said party of the second part, its successors and assigns, that it has lawful authority to sell and property to the party of the second part; and that said party of the first part, for itself, its successors and assigns, warrants and will defend the title to said property against all claims whatsoever. Accepted by Housing Authority February 27, 1941 Copied by Mc Cullough May 23, 1941; compared by Stephens. # 3 0f 29 <u>or</u> BY L. Willis PLATTED ON INDEX MAP NO. BY PLATTED ON CADASTRAL MAP NO PLATTED ON ASSESSOR'S BOOK NO. 29/ BY Mickey 2-6-42 CROSS REFERENCED BY L. WILLS 6-10-41 CHECKED BY H. M. KIMBALL Recorded in Book 18429 Páge 38 Official Records May 8, 1941 Arcadia B. de Gaffey, As administratrix with the will annexed of the estate of John T. Gaffey, deceased. Grantor: Grantee: <u>Housing Authority of the City of Los Angeles</u>, California Nature of Conveyance: Grant Deed Date of Conveyance : April 7, 1941 \$500.00 Consideration: Granted for: Description: An undivided one-half interest in and to Lots 20 and 21 of Janes' Subdivision of Block 47 of the Town of San Pedro, in the City of Los Angeles, County of Los Angeles, State of California, as per map recorded in Book 5, Page 591, Miscellaneous Records in the office of the E-47

County Recorder of said County, subject to 1941-1942 taxes, including any special district levies payments for which are included in said taxes, and covenants, conditions, restrictions and easements of record, if any. Reference is hereby made to the orders made in the Superior

Court of the State of California, in and for the County of Los Angeles, and notices given and the proceedings had in the matter of the estate of John T. Gaffey, deceased, No. 148660, and part-icularly to the order confirming sale of real property made at private sale dated April 7, 1941, a certified copy of which order is to be filed in the office of the County Recorder of the County of Los Angeles, State of alifornia, concurrently herewith, and reference is hereby made to said order and the recordation thereof and this deed is given by Arcadia B. de Gaffey, as administratrix with the will annexed of the estate of John T. Gaffey, deceased, pursuant to said proceedings and order.

Accepted by Housing Authority April 15, 1941 Copied by Mc Cullough May 23, 1941; compared by Stephens. # 12

29 % BY L. Willis PLATTED ON INDEX MAP NO. PLATTED ON CADASTRAL MAP NO. BY PLATTED ON ASSESSOR'S BOOK NO. BY Mickey 2.6-42 291

CROSS REFERENCED BY L. Willis 6-10-41 CHECKED BY H. M. KIMBALL

Recorded in Book 18412 Page 117 Official Records May 8, 1941 Arcadia B. De Gaffey Grantor: Housing Authority of the City of Los Angeles, <sup>C</sup>alifornia Grantee: Nature of Conveyance: Warranty Deed Date of Conveyance: April 7, 1941 Consideration: \$500.00 Granted for: An undivided one-half interest in and to Lots 20 and Description:

21 of Janes' Subdivision of Block 47 of the Town of San Pedro, in the City of Los Angeles, County of Los Angeles, State of California, as per map recorded in Book 5, Page 591, Miscellaneous Records in the office of the County Recorder of said County, together with all improvements, hereditaments and appurtenances thereunto belonging, free and clear of all liens (except liens for current taxes and assessments which are present (except liens for current taxes and assessments which are present liens but not yet payable), easements (except an easement for street purposes over the South 5 feet of Lot 20, as condemned for the widening of First Street, by final decree of condemnation entered in Case No. 226185, Superior Court; a certified copy thereof being recorded in Book 8175, Mage 15, in the office of the County Recorder of Los Angeles County, restrictions, delinquent taxes and assessments, leases and encombrances of any kind, existing or inchoate, and together with any and all right, title and interest of the first party in and to any streets or alleys adjoining or of the first party in and to any streets or alleys adjoining or abutting upon said property.

Said party of the first part, for herself, her hiers, successors and assigns, hereby releases and waives all dower, curtesy, community and homestead interests or rights, if any, in or to said property

And the said party of the first part, for herself, her heirs, successors and assigns, hereby covenants to and with the said party of the second part, its successors and assigns, that she has lewful authority to sell said property to the party of the second part; and that said party of the first part, for herself, her heirs, successors and assigns, warrants and will defend the title to said property against all claims whatsoever. Accepted by Housing Authority April 15, 1941 Copied by Mc Cullough May 23, 1941; compared by Stephens. # 13

29 05 BY L. Willis PLATTED ON INDEX MAP NO PLATTED ON CADASTRAL MAP NO BΥ PLATTED ON ASSESSORS BOOK NO 29 BY Mickey 2-6-42 CHECKED BYM. KINDROSS REFERENCED BY L. WILLI'S 6-10-41

Recorded in Book 18387 Page 247 Official Records May 8, 1941 George Laudonio and Maggie Laudonio Grantor: State of California Grantee: Nature of Conveyance: Highway Deed C.S.B-1676 Date of Conveyance: April 25, 1941 Convideration: \$1.00 Public Highway Granted for: Description: All that certain real property hereinafter described, lying and being in the City of Hermosa Beach, County of Los Angeles, State of California, and particularly described as follows, to wit: A strip of land 10 feet wide, being the Easterly 10 feet of Lot 23 of Walter Ransom Company's Venable Place, as per map recorded in Book 9 page 150 of Mans, records of Los Angeles County. in Book 9, page 150, of Maps, records of Los Angeles County. Accepted by State of California May 1, 1941 Copied by Mc Cullough May 23, 1941; compared by Stephens. # 1123 PLATTED ON INDEX MAP NO. 25 BY E.L.Stimple 8-26-41 PLATTED ON CADASTRAL MAP NO. BY PLATTED ON ASSESSOR'S BOOK NO. 188 ΒY Strandwold 12-31-41 CROSS REFERENCED BY D. Fensler 2-2-44 CHECKED BY H. M. KIMBAN Recorded in Book 18421 Page 58 Official Records May 8, 1941 Rolland Alson Philleo and Florence Woods Philleo Grantor: State of California Grantee: B-1549 Nature of Conveyance: Highway Deed Date of Conveyance: April 21, 1941 \$1.00 Consideration: Public Highway Granted for: All that certain real property hereinafter described, Description: lying and being in the County of Los Angeles, State of California, and particularly described as follows, to wit: That portion of the Northeast 1/4 of the Southeast 1/4 of Section 3, Township 1 South, <sup>R</sup>ange 10 West, S. B. B. & M., described in deed to Rolland Alson Philleo and Florence Woods Philleo, husband and wife, recorded March 15, 1939 in Book 16480, Page 96 of Official Records of said County, included within a strip of land lying easterly of a line which is parallel with and distant 50 feet Westerly measured at right angles from the East line of 50 feet Westerly, measured at right angles, from the East line of said Section 3. Accepted by State of California May 1, 1941 Copied by Mc Cullough May 23, 1941; compared by Stephens. #1124 PLATTED ON INDEX MAP NO. 47 BY Stimple - 9-23-41 BY PLATTED ON CADASTRAL MAP NO. 335 BY Mickey 1-13-42 PLATTED ON ASSESSOR'S BOOK NO. CHECKED BY H. M. KIMBALL CROSS REFERENCED BY L. WILLS G-10-91 Recorded in Book 18408 Page 154 Official Records May 8, 1941 Grantor: Christine Ovri State of California Grantee: CS B-1691 Nature of Conveyance: Grant Deed Date of Conveyance: April 24, 1941 Sht 1 Consideration: Granted for: <u>H</u> \$10.00 Freeway A strip of land 61 feet wide, being the Northerly 61 feet of Lot 90 of Tract No. 2826, as per map recorded Description: in Book 31, page 99 of Maps, in the office of the County Recorder of said County. E-47

12Ò

This conveyance is made for purposes of a freeway and, for the considerations named above, the grantor hereby grants to the grantee all rights of ingress to or egress from grantor's remaining property, to or from said freeway. Accepted by State of California May 1, 1941 Copied by Mc Cullough May 23, 1941; compared by Stephens. # 1125 PLATTED ON INDEX MAP NO. 44 BY Green . 1 - 26 . 42 PLATTED ON CADASTRAL MAP NO. 138 B 253 BY De Loncey 10-6-41 BY Might 1-5-4 375 PLATTED ON ASSESSOR'S BOOK NO. CROSS REFERENCED BY, L WIIIIS 6.11-41 CHECKED BY N. M. KIMBALL Recorded in Book 18404 Page 175 Official Records, May 9, 1941. Grantors: Curtis E. Traweek and Maude Traweek Grantee: <u>County of Los Angeles</u> Nature of Conveyance: Road Deed Date of Conveyance: December 27, 1940. Consideration: Granted:for: Pauline Street Search #4 - 1 C. S. Map No. Road Dist. No. 410 Description: That portion of the northerly 30 feet of Lot 7, Range 6, Temple & Gibson Tract, as shown on map recorded in Book 2, pages 540 and 541, of Miscellaneous Records, in the office of the Recorder of the County of Los Angeles, which lies easterly of the northerly prolongation of the easterly line of Tract No. 12187, as shown on map recorded in Book 225, pages 49 and 50, of Maps, in the office of said recorder. To be known as PAULINE STREET. Accepted by: Board of Supervisors Minutes, Vol. 267, Page -- May 6, 1941. Form approved by W. B. McKesson Description approved by Ford S. Dodds, 4/23/41 Copied by Harmon May 26, 1941; compared by Stephens. #1323. 3232 BY Green 5-20.42 PLATTED ON INDEX MAP NO. PLATTED ON CADASTRAL MAP NO. BY PLATTED ON ASSESSOR'S BOOK NO. 734 OXBY Inight J-1-CHECKED BY M. M. KIMBALL L.Willis CROSS REFERENCED BY 3-27-42 Recorded in Book 18388 Page 314 Official Records, May 9, 1941. Grantors: Henry Schmalfeld and Anita Schmalfeld Grantee: <u>County of Los Angeles</u> Nature of Conveyance: Road Deed Date of Conveyance: April 16, 1941. C.SB 1498-2 Consideration: Alameda Street Granted for: COMPLETE AS TO SIGNATURES Search No. 25 - 36 C. S. Map No. Road Dist. No. 409 Description: The easterly 31 feet of Lots 1 to 10, inclusive, Block W, Watts Park Tract, as shown on Map recorded in <sup>B</sup>ook 8, Page 70, of Maps, records of the County of Los Angeles. To be known as ALAMEDA STREET. Accepted by: Board of Supervisors Minutes, Vol. 267 Page -- May 6, 1941. Form approved by: W. B. McKesson

Description approved by F. S. Dodds, April 23, 1941. Copied by Harmon May 26, 1941; compared by Stephens. #1324 PLATTED ON INDEX MAP NO. 26 BY Hyde 12-2-41 PLATTED ON CADASTRAL MAP NO. BY BYAtkins A-2-12 PLATTED ON ASSESSOR'S BOOK NO.390 CHECKED BY ". M. MMBALL CROSS REFERENCED BY / Willis 8-12-91 Recorded in Book 18317 Page 325 Official Records, May 9, 1941. Grantor: Sarah Morris Grantee: <u>County of Los Angeles</u> Nature of Conveyance: Road Deed Date of Conveyance: March 14, 1941. C.SB 1498-2 Consideration: COMPLETE AS TO SIGNATURES Granted for: <u>Alameda Street</u> Search No. 25 - 7 C. S. Map No. Road Dist. No. 409 Description: The easterly 31 feet of Lots 2,3, and 4, Block G, Watts Park Tract, as shown on map recorded in Book 8, page 70, of Maps, records of the County of Los Angeles. To be known as ALAMEDA STREET. Accepted by: Board of Supervisors Minutes, Vol. 267, Page -- May 6, 1941. Form approved by: W, B, McKesson Description approved by: F. S. Dodds, Copied by Harmon May 26, 1941; compared by Stephens. #1325 26 BY Hyde 12-2-41 PLATTED ON INDEX MAP NO. 28 PLATTED ON CADASTRAL MAP NO. 87 8 217 BY F. TOBIAS 10-9-41 BY Atkins 1-2-12 PLATTED ON ASSESSOR'S BOOK NO.390 CROSS REFERENCED BY L Willis 8-12-41 CHECKED BY H. M. NIMPER Recorded in Book 18363 Page 344 Official Records, May 9, 1941. Ellen C. Bush Ellen ... County of Los Angeres Towance: Road Deed Grantor: Grentee: Nature of Conveyance: COMPLETE AS TO SIGNATURES Date of Conveyance: March 24, 1941. 8-1498-1 Consideration: Franted for: <u>Alameda Street</u> Search No. 26 - 26 C. S. Map No. Road Dist. No. 409 Description: The easterly 31 feet of Lots 73, 74, and 75, Block 6, Lynwood Park Tract, as shown on map recorded in Book 9, Page 60, of Maps, records of the County of Los Angeles. To be known as ALAMEDA STREET. Accepted by: Board of Supervisors Minutes Vol. 267 Page -- May 6, 1941. Form approved by: W. B. McKesson D escription approved by: F. S. Dodds, April 24, 1941. Copied by Harmon May 26, 1941p compared by Stephens. # #1326 26 BY Hude 12-1-41 PLATTED ON INDEX MAP NO 810217 BY PLATTED ON CADASTRAL MAP NO. BY Atkin ( 5-1-42 PLATTED ON ASSESSOR'S BOOK NO. 172 CROSS REFERENCED BY L. Willie 8-4-41 CHECKED BY H. M. KINBALL E\_47

Recorded in Book 18334 Page 390 Official Records, May 9, 1941. Grantor: Louis A. Buda County of Los Angeles Grantee: COMPLETE AS TO SIGNATURES Nature of Conveyance: Road Deed Date of Conveyance: March 28, 1941. B-1498-1 Consideration: Alameda Street Granted for: Search No. 26 - 32 C. S. Map No. Road Dist. No. 409 Description: The easterly 31 feet of Lots 66 and 67, Block 8, Lynwood Park Tract, as shown on map recorded in Book 9, Page 60, of Maps, records of the County of Los Angeles. To be known as ALAMEDA STREET Accepted by: Board of Supervisors M inutes, Vol. 267 Page -- May 6, 1941. Form approved by: W. B. McKesson Description approved by: F. S. Dodds, April 24, 1941. Copied by Harmon May 26, 1941, compared by Stephens. #1327 26 BY Hyde 12-1-41 PLATTED ON INDEX MAP NO. 783217BY PLATTED ON CADASTRAL MAP NO. BY Atking 5-1-42 PLATTED ON ASSESSOR'S BOOK NO./72 L. Willis 8-4-91 CHECKED BY M. M. MINISALL CROSS REFERENCED BY Recorded in Book 18410 Page 155 Official Records May 9, 1941. John Veenstra Grantor: County of Los Angeles Grantee: CSB · 1498-2 Nature of Conveyance: Road Deed Date of Conveyance: March 28, 1941. Consideration: COMPLETE AS TO SIGNATURES Granted for: Alameda Street Search No. 25 - 26,27 C. S. Map N o. Road Dist. No. 409 Description: The easterly 31 feet of Lots 5 and 6, Block S, Watts Park Tract, as shown on map recorded in Book 8, page 70, of Maps, records of the County of Los Angeles. To be known as ALAMEDA STREET. Accepted by: Board of Supervisors Minutes, Vol. 267 Page --May 6, 1941. Form approved by W. B. McKesson Description approved by: F. S. Dodds, April 23, 1941. Copied by Harmon May 26, 1941; compared by Stephens. #1328 26 BY Hyde 12-2-41 26 PLATTED ON INDEX MAP NO. BY Pobes 8-30-48 PLATTED ON CADASTRAL MAP NO. 87B217 BY Atkins 4-2-42 PLATTED ON ASSESSOR'S BOOK NO. 390 CROSS REFERENCED BY L. Willis 8-12-41 CHECKED BY M. MMDALL Recorded in Book 18370 Page 232 Official Records May 9, 1941. Fred B. Cannon, Anna E. Cannon, Frank G. Cannon and Grantor: Lydia M. Cannon B- 1498-1 Grantee: <u>County of Los Angeles</u> Nature of Conveyance: Road Deed Date of Conveyance: April 1, 1941. COMPLETE AS TO SIGNATURES Consideration:

Granted for: <u>Alameda Street</u> Search No. 26 - 45 C. S. Map No. Road Dist. No. 409 The easterly 31 feet of Lots 4 and 5, Block 13, Description: Lynwood Park Tract, as shown on map recorded in Book 9, page 60, of Maps, records of the County of Lox Angeles. To be known as ALAMEDA STREET. Board of Supervisors Accepted by: Minutes, Vol. 267, Page -- May 6, 1941. Form approved by: W. B. McKesson Description approved by F. S. Dodds, April 24, 1941 Copied by Harmon May 26, 1941; compared by Stephens. #1329. 26 BY Hyde 12-1-41 PLATTED ON INDEX MAP NO. 788217 BY PLATTED ON CADASTRAL MAP NO. PLATTED ON ASSESSOR'S BOOK NO. 758 8 BY/> =27.41 the CHECKED BY CROSS REFERENCED BY L Willis 8-4-4/ Recorded in Book 18382 Page 284 Official Records, May 9, 1941. Grantor: Helen D. Long Grantee: <u>County of Los Angeles</u> Nature of Conveyance: Road Deed B-1498-1 Date of Conveyance: April 1, 1941. Consideration: Granted for: Alameda Street Search No. 26 - 38 C. S. Map No. Road Dist. No. 409 The easterly 31 feet of Lot 5, Block 11, Lynwood Description: Park Tract, as shown on map recorded in Book 9, page 60, of Maps, records of the County of Los Angeles. To be known as ALAMEDA STREET Accepted by: Board of Supervisors Minutes, Vol. 267, Page -- May 6 Form approved by: W. B. McKesson May 6, 1941. Description approved by: F. S. Dodds, April 24, 1941. Copied by Harmon May 26, 1941; compared by Stephens. #1330. 26 BY Hyde 12-1-41 PLATTED ON INDEX MAP NO. PLATTED ON CADASTRAL MAP NO. 78 8217 BY BEnight PLATTED ON ASSESSOR'S BOOK NO. 758 for L. Willig 8-4-41 CHECKED BY CROSS REFERENCED BY Recorded in Book 18383 Page 348 Official Records, May 10, 1941. Grantor: Benmar Hills Corporation Frantee: <u>Burbank Unified School District of Los</u> Nature of Conveyance: Grant Deed (Corporation) Burbank Unified School District of Los Angeles County Date of Conveyance: April 30, 1941. consideration: \$10.00 AL711 AK 307 Granted for: Description: Lots 2, 5, 6, 7, 8, 10, 12, 13, 15 and 17, in Block 8, of Tract No. 3548, as per map recorded in Book 40, page 75 of Maps, in the office of the County Recorder of said County. Subject to second installment taxes for the fiscal year 1940-41; covenants, conditions, restrictions, reservations, easements and rights-f-way of record, if any; Bonds of record. Accepted by: Board of Education, May 7, 1941. Copied by Harmon May 26, 1941; compared by Stephens. #130 BY L. Willis PLATTED ON INDEX MAP NO. 40°5 E-47

PLATTED ON CADASTRAL MAP NO. 180 B 190 BY 722 - BY Kinbell 2-20-42 307 - BY Atkins 3-20-42 PLATTED ON ASSESSOR'S BOOK NO. CHECKED BY N. M. KIMBALL 307 CROSS REFERENCED BY L. Willis G. 11-41 Recorded in Book 18426 Page 74 Official Records, May 10, 1941. Anna Steiner Grantor: State of California Grantee: C S **P-1690** Nature of Conveyance: Grant Deed Date of Conveyance: April 22, 1941. Sht 3 Consideration: \$10.00 Description: Lot 147 of Tract No. 5868, as per map recorded in Book 64, page 29 of M aps, in the office of the County Recorder of said County. Subject to reservations, restrictions and easements of record. Accepted by: State of California, May 5, 1941. Copied by Harmon May 26, 1941; compared by Stephens. #1061 PLATTED ON INDEX MAP NO. 44 BY Groon. 1. 26. 42 BY PLATTED ON CADASTRAL MAP NO. PLATTED ON ASSESSOR'S BOOK NO. 450 BY Mickey 1-2-42 CHECKED BY H. M. KIMBALI CROSS REFERENCED BY L. Willis 6-11-91 Recorded in Book 18429, Page 67 Official Records, May 10, 1941. Grantor: Helen m. Galifornia Grantee: <u>State of California</u> Nature of Conveyance: Grant Deed Date of Conveyance: April 23, 1941. Helen M. Guenther Grantor: **F-1690** CS aht. 2 Consideration: \$10.00 Granted for: Lot 148 of Tract No. 5868, as per map recorded in Description: Book 64, page 29 of Maps, in the office of the County Recorder of said County. Subject to reservations, restrictions and easements of record. Accepted by: State of California, May 1, 1941. Copied by Harmon May 26, 1941; compared by Stephens. #1062. 44 PLATTED ON INDEX MAP NO. BY Green 1- 26.44 PLATTED ON CADASTRAL MAP NO. BY PLATTED ON ASSESSOR'S BOOK NO. 450 ĐΥ Mickey 1-2-42 CHECKED BY H. M. KIMBALL CROSS REFERENCED BY L. Willis 6-11-41 Recorded in Book 18396 Page 277 Official Records, May 10, 1941. A. M. Hendrick; Helen D. Hendrick; Alida H. Lydell; Mabel Hendrick; Hulda Elliott; E. H. Hendrick. Grantor: Grantee: <u>State of California</u> Nature of Conveyance: Highway Deed. Date of Conveyance: April 22, 1941. 8-1549 Consideration: \$1.00 Public Highway Granted for: Description: A strip of land 50 feet wide, being the West 50 feet of the South 1/2 of the Southwest 1/4 of the Northwest 1/4 of Section 11, Township 1 South, Range 10 West, SBB&M. Accepted by: State of California, May, 1, 1941. Copied by Harmon May 26, 1941; compared by Stephens. #1064. PLATTED ON INDEX MAP NO. 47 BY ELStimple 9.23.41

## PLATTED ON CADASTRAL MAP NO.

BY

PLATTED ON ASSESSOR'S BOOK NO. 335 BY Mickey 1-13-42 H. M. KIMP D CHECKED BY CROSS REFERENCED BY L. WILLS 6-11-41 Recorded in Book 18439 Page 35 Official Records, May 10, 1941. Grantors: Pasquale Russo and Bonnie Russo Grantee: <u>State of California</u>: CS.B-1657 Nature of Conveyance: Grant Deed Date of Conveyance: April 22, 1941. C.F. 2156 Consideration: \$10.00 Granted for: <u>Freeway</u> Description: Lot 42 of Cottage Home Tract, as per map recorded in Book 59, page 22 of Miscellaneous Records of said County. Subject to an easement for street purposes as described in the decree in Case No. 256421 in the Superior Court, in and for the County of Los Angeles. This conveyance is made for the purposes of a freeway. Accepted by: State of California, May 3, 1941. Copied by Harmon May 26, 1941; compared by Stephens. #1066 2 BY Hyde 1-27-42 PLATTED ON INDEX MAP NO. PLATTED ON CADASTRAL MAP NO. BY PLATTED ON ASSESSOR'S BOOK NO. 40 BY Atkins 12-26-41 CHECKED BY H. M. KIMBALL CROSS REFERENCED BY B. Climita Recorded in Book 18430 Page 70 Official Records, May 10, 1941. Grantors: Nicola Bruno and Carmela Bruno Grantee: <u>State of California</u> Nature of Conveyance: Grant Deed Date of Conveyance: April 29, 1941. C.F. 2/56 G.V. 8-1657 Consideration: \$10.00 Granted for: <u>Freeway</u> Description: Lot 45 of the Cottage Home Tract, as per map re-corded in Book 59, page 22 of Miscellaneous Records of said County. Subject to reservations, restrictions, easements and encumbrances of record. This conveyance is made for the purpose of a freeway. Accepted by: State of California, May 5, 1941 Copied by Harmon May 26, 1941; compared by Stephens. #1067 2 BY Hyde 1-27-42 PLATTED ON INDEX MAP NO. PLATTED ON CADASTRAL MAP NO BY PLATTED ON ASSESSOR'S BOOK NO. 40 BY Atkins 12-26-4: CHECKED BY H. M. KIMBALL CROSS REFERENCED BY B. Clinite Recorded in Book 18388 Page 332 Official Records, May 10, 1941. Grantors: Harry H. Briggs and Charlotte Marie Briggs Grantee: <u>State of California</u> Nature of Conveyance: Grant Deed - Highway Date of Conveyance: April 17, 1941. B-1283 Consideration: \$1.00 Consideration: Public Highway Granted for: Public Highway Description: A strip of land 20 feet wide, b eing the Westerly 20 feet of Lot 4 in Block "H'" of Michillinda, as per map recorded in Book 21, pages 14 and 15 of Maps, in the office of the Recorder of said Los Angeles County. Accepted by: State of California, May 5, 1941. Copied by Harmon May 26, 1941; compared by Stephens. #1070 E-47

PLATTED ON INDEX MAP NO.

PLATTED ON ASSESSOR'S BOOK NO.

CROSS REFERENCED BY L. WILLS 6-11-41 CHECKED BY H. M. KIMBALL Recorded in Book 18392 Page 282 Official Records, May 10, 1941. Grantor: Barrett, Rogers & Rickey, Incorporated. Grantee: State of California Nature of Conveyance: Grant Deed (Corporation) Date of Conveyance: April 24, 1941. C.F. 2116 Consideration: \$10.00 Granted for: Description: That portion of Lot 15 of Tract No. 4737, as per map recorded in Book 95, page 16 of Maps, in the office of the Recorder of Los Angeles County, described as follows: Northwesterly along the northeasterly line of said Lot 15; thence of 18.34 feet; thence Westerly along a curve concave northerly, having a radius of 1945 feet, an arc distance of 149.22 feet to a point in the southwesterly line of said Lot, distant thereon 40.54 feet northwesterly from the most southerly corner of said Lot; thence Southeasterly along the southwesterly line of said Lot, a distance of 40.54 feet to said most southerly corner; thence Northeasterly along the southeasterly line of said Lot to the point of beginning. Accepted by: State of California, May 1, 1941. Copied by Harmon May 26, 1941; compared by Stephens. #1071. PLATTED ON INDEX MAP NO. BY W.N. GREEN 11-13-41 21 PLATTED ON CADASTRAL M AP NO. BY BY Atting 2-4-42. PLATTED ON ASSESSOR'S BOOK NO. 6.34 H. M. KIMBALL CHECKED BY CROSS REFERENCED BY I. WILLS GII 4 Recorded in Book 18422 Page 67 Official Records, May 10, 1941. Grantor: Los Angeles County Flood Control District Grantee: <u>State of California</u> Nature of Conveyance: Consent Date of Conveyance: C.S. B-1659 April 15, 1941. Consideration: Granted for: <u>Public Highway</u>. Description: Those portions of Lots 1 and 2 of the "I Heyman Tract" as per map recorded in Book 7, page 249 of Deeds, records of said County, described in Final Decrees in Condemnation Cases No. 161,817 and No. 406,284 of the Superior Court of the State of California in and for the County of Los Angeles, Recorded in Book 10373, page 187 and Book 16468, page 327, respectively, of Official Records of said County, included within a strip of land 100 feet wide, lying 50 feet on each side of the following described center line: Beginning at a point in the center line of Compton and Jaboneria Road as shown on Licensed Surveyor's Map filed in Book 40, page 15 of Record of Surveys of said County, distant along said center line N. 41°59'45"E., 938.91 feet from the intersection thereof with the center line of the San Pedro Branch of the Los Angeles and Salt Lake Railroad Company's 80-foot right of way; thence from said point of beginning S.79°46'10"E., a distance of 1247.22 feet; thence Easterly along a curve concave northerly, tangent to last described course and having a radius of 10,000 feet, through an angle of 2°51'30",

44

768

BY

PLATTED ON CADASTRAL MAP NO. 159.8.265 BY H. Woodley 8-11-41

BY Green 1- 26.42

HORNBROOK 1-9.42

an arc distance of 498.87 feet to the point of tangency of said curve with that certain course in the center line of Firestone Boulevard described as having a length of 1526.42 feet in deed for said Boulevard to the City of South Gate recorded in Book 11546, page 141 of Official Records of said County, said point of tangency being distant along said certain course S. 82°37' 40" E., 56.05 feet from the westerly extrem ity thereof; thence along said certain course S. 82°37'40" E., 1449.59 feet to a point in the center line of Garfield Avenue.

Said Los Angeles County Flood Control District also consents to the construction and maintenance by the State of California of 1 to 1 excavation slopes, 1-1/2 to 1 embankment slopes and the extension and maintenance of drainage structures upon the land herein described in which the undersigned is interested, beyond the limits of the above described strip of land, where required for the construction and maintenance of a 100-foot width of roadbed; and consents to the planting and maintaining of grass, plants and/or trees on said slopes for the protection and beautification of same.

The State of California hereby agrees that before it shall perform or arrange for the performance of any construction work upon or across the lands described herein the plans and specifications for such construction must be submitted to and approved by the Chief Engineer of the Los Angeles County Flood Control District in order that such construction shall not interfere with the proper arrangement and use of the flood control channel and structures existing thereon or contem plated by said District.

structures existing thereon or contem plated by said District. IN WITNESS WHEREOF said District has caused its corporate name and seal to be affixed hereunto and this instrument to be executed by the Chairman of its Board of Supervisors this 15th day of April, 1941.

LOS ANGELES COUNTY FLOOD CONTROL DISTRICT

By Roger Jessup (Signed)<br/>Chairman of its Board of SupervisorsApproved as to marm by:Roy W. DowdsDescription Approved by:C. J. Burnham, April 1, 1941.Accepted by State of California, May 1, 1941.Copied by Harmon Mar 26, 1941; compared by Stephens. #1072.PLATTED ON INDEX MAP NO.32 BY E.L.Stimple 6-25-41PLATTED ON CADASTRAL MAP NO.BYPLATTED ON ASSESSOR'S BOOK NO.431BY Atkins 1-13-42

CHECKED BY N. M. KIMBALL CROSS REFERENCED BY L. WILLS 6-27-41

Recorded in Book 18449 Page 20 Official Records, May 13, 1941. Grantor: Southern Pacific Company and Southern Pacific Railroad Co. Grantee: <u>County of Los Angeles</u> Nature of Conveyance: Highway Agreement See map next page Date of Conveyance: August12, 1940. Consideration: Granted for: <u>Highway purposes</u> Description: All that portion of the right of way, 100 feet wide, of the Southern Pacific Railroad Company (Son Podro Branch) lying 30 foot on each side of

All that portion of the right of way, 100 feet wide, of the Southern Pacific Railroad Company (San Pedro Branch) lying 30 feet on each side of the East and West center line of Section 27, Township 2 South, Range 13 West, S.B.M., in the County of Los Angeles, State of California, more particularly described as follows:

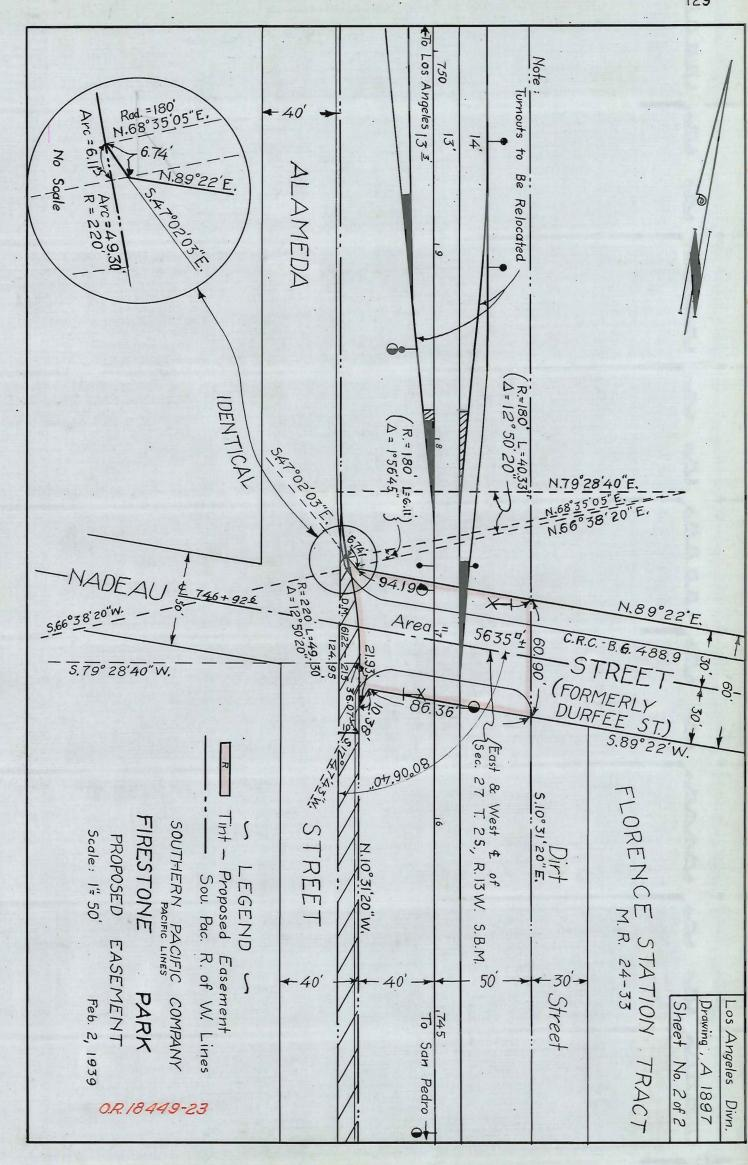
BEGINNING at the point of intersection of the Easterly line of said right of way with the 127

Southerly line of Nadeau Street (formerly Durfee Street), 60 feet wide, as shown on map of Florence Station Tract, recorded in Book 24, page 33, of Miscellaneous Records, records of said County; thence South 89°22' West along the Westerly prolongation of said Southerly line of Nadeau Street, 86.36 feet; thence South 17°47'43" West, 10.38 feet to a point in the Easterly line of the parcel of land over which an easement was granted to said County of Los Angeles for street purposes, as shown on map F-4125 contained in and made a part of that certain indenture dated June 22, 1915 recorded in Book 6122, pages 211 to 216, inclusive, of Deeds, records of said County; thence North 10°31'20" West along the Easterly line of said easement, 21.93 feet; thence Northerly along the Easterly line of said easement, being a tangent curve, concave Westerly, having a radius of 220 feet, a distance of 49.30 feet to a point of a reverse curve (a radial line from said point bears North 66°38'20" East); thence Northerly along said reverse curve, being the Easterly line of said easement, concave Easterly, having a radius of 180 feet, through an angle of 1°56'45", a distance of 6.11 feet; thence South 47°02'03" East, 6.74 feet to a point in the Westerly prolongation of the Northerly line of said right of way; thence South 10°31'20" East thereon, 94.19 feet to the easterly line of said right of way; thence South 10°31'20" East thereon, 60.90 feet to the point of beginning, containing an area of 5635 square feet, more or less, as shown in red tint on blueprint map Los Angeles Division Drawing A-1897 Sheet 2 of 2, dated February 2, 1939, hereto attached and made a part hereof.

In the construction of said highway over said land, second party shall furnish the material and perform the work in the manner and to the extent set forth in that certain agreement between the parties hereto, executed as of even date of this indenture, to which agreement reference is made for further particulars, and nothing in this agreement shall be construed as a modification of any of the terms and conditions thereof.

This agreement is executed in pursuance of and is subject to the conditions contained in Decision No. 32836 of the Railroad Commission of the State of California, dated February 27th, 1940 in Application No. 23071.

Accepted by: County of Los Angeles, 9/10/40, Min. -- Page --Form approved by: Fred Mann Description approved by: F. S. Dodds, August 29, 1940. Copied by Harmon May 27, 1941; compared by Stephens. #1028 PLATTED ON INDEX MAP NO. 7 BY Hyde 11-7-41 PLATTED ON CADASTRAL MAP NO. 99 B 217 BY DeLancey 7-2-41 PLATTED ON ASSESSOR'S BOOK NO. 83 BY Atkins 12-23-41 141 ..... Kimball 2-20-42 CHECKED BY H. M. KIMBALL<sup>83</sup> CROSS REFERENCED BY L Willis 6-12-41



E-47

This Page Is Intentionally Blank

Recorded in Book 18418 Page 118 Official Records, May 12, 1941. UNITED STATES OF AMERICA

## Plaintiff,

vs.

CERTAIN PARCELS OF LAND IN THE COUNTY OF LOS ANGELES, STATE OF CALIFORNIA: GEORGE AMBROSE, et al.,

Defendants.

No. 1054-H-Civil

FINAL JUDGMENT AND DECREE IN CONDEMNATION (As to Parcel 23 Only. E.O. 1103)

CF 2134

NOW, THEREFORE, IT IS HEREBY ORDERED, ADJUDGED AND DECREED that Parcel 23, E.O. 1103, more particularly described hereinafter, situated in Los Angeles County, State of California, together with the improvements thereon, if any, pertaining to the realty, be and the same are hereby condemned to the use of the plaintiff. That the real property hereby condemned, together with the improvements thereon, if any, pertaining to the realty, is situated in the County of Los Angeles, State of California, and is more particularly described as follows: Lot 20 in Tract No. 5231, as shown on a map recorded in Book 101, page 71, of Maps, Records of Los Angeles County, and that portion of Amestoy Avenue, 30 feet wide, as shown on said map, adjacent to said lot. as shown on said map, adjacent to said lot. The area of the above described parcel of land, exclusive of those portions thereof within public streets, is 0.22 of an acre of land, more or less. Dated: January 8, 1941. H. A. HOLLZER United States District Judge Copied by Harmon May 28, 1941; compared by Stephens. #697 55 or PLATTED ON INDEX MAP NO. BY L. WILLIS PLATTED ON CADASTRAL MAP NO. ΒY PLATTED ON ASSESSOR'S BOOK NO. ΒY CHECKED BY H. M. KIMBALL CROSS REFERENCED BY 1. WILLIS G-12-41 Recorded in Book 18411 Page 165 Official Records, May 12, 1941. UNITED STATES OF AMERICA No. 657-RJ Civil Plaintiff, FINAL JUDGMENT AND DECREE IN VS. CONDEMNATION CERTAIN PARCELS OF LAND IN THE (As to Parcel No. 39, also known as E. O. No. 1050) COUNTY OF LOS ANGELES, STATE OF CALIFORNIA: W. J. PETIT:

C.F. 2109

Defendants

B. BRODSKY AND ANN BRODSKY, et

al

IT IS, THEREFORE, ORDERED, ADJUDGED AND DECREED: 1. That on the 18th day of April, 1941, the absolute fee simple title to the said property vested in the United States of

E-47

America, its successors or assigns, free and clear of all liens and encumbrances of any kind or description. Said Parcel No. 39, also known as E. O. No. 1050, is more

particularly described as follows:

That portion of that certain parcel of land in Lot 411 of Tract No. 1000, situated in the City of Los Angeles, County of Los Angeles, State of California, as shown on a map recorded in Book 19, pages 1 to 34, inclusive, of Maps, Records of Los Angeles County, described in a deed to Paul A. Wathaway recorded in Book 16000 and 164 of to Paul A. Hathaway, recorded in Book 16077, page 164 of Official Records of said county, lying northeasterly of the following described line:

Beginning at a point in the easterly line of the westerly 25 feet of Sepulveda Boulevard, formerly San Fernando Avenue, 50 feet wide, as shown on said map, distant S. 0°01'52" W. thereon 1391.27 feet from the easterly prolongation of the centerline of <sup>M</sup>agnolia Boulevard, 80 feet wide, said centerline being the northerly line of Lot 410 in said Tract No. 1000; thence N. 75°53'28" W. 1429.08 feet; thence N. 54°41'52" W. 481.06 feet to a point in the westerly line of said Lot 411, distant S.0°25'22" W. thereon, and along the westerly line of said Lot 410, 765.99 feet from said centerline of Magnolia Boulevard, containing 0.69 of an acre of land, more or less.

That this Court retain jurisdiction of this proceeding 2. for the entry of such further orders and decrees as the Court may deem proper.

DONE this 6th day of M ay, 1941.

PAUL J. MC CORMICK

United States District Judge Copied by Harmon May 28, 1941; compared by Stephesn. #698. 55 =" PLATTED ON INDEX M AP NO. BY L. Willis PLATTED ON CADASTRAL MAP NO. BY BY Kunball, 1-27-42 PLATTED ON ASSESSOR'S BOOK NO. 566 CROSS REFERENCED BY L. WILLS 6.12-41 CHECK ED BY Kimball

Recorded in Book 18363 Page 371 Official Records, May 12, 1941 UNITED STATES OF AMERICA,

Plaintiff,

VS.

CERTAIN PARCELS OF LAND IN THE COUNTY OF LOS ANGELES, STATE OF CALIFORNIA: GEORGE AMBROSE, PHILLIP RICKWOOD, CHRISTINA LANTHIER, IDAMAE RIDGWAY, CLARIBEL LIPPMAN, ALICE RICKWOOD, LAZARD LIPPMAN, JACK RIDGWAY, et al.,

FINAL JUDGMENT AND DECREE IN CONDEMNATION (As to Parcel 40, E.O. 1120)

No. 1054-H Civil

CF. 2143-# 273d

NOW, THEREFORE, IT IS HEREBY ORDERED, ADJUDGED and DECREED that parcel 40, E.O. 1120, more particularly described herein-after, situated in Los Angeles County, State of California, to-

gether with the improvements thereon, if any, pertaining to the

Defendants.

realty, be, and the same is hereby condemned to the use of the plaintiff and to the public use as follows:

For the construction of reservoirs and related flood control works for protection of the metropolitan area in Los Angeles County, California, authorized by the Flood Control Act of June 22, 1936, as amended, and particularly for the purpose of the con-struction, establishment and maintenance of a retarding basin to be known as "Sepulveda Flood Control Basin", and all works incidental thereto, for the purpose of confining, controlling and conserving the flood and storm waters of the Los Angeles River, together with the acquisition of such lands as may be necessary to be acquired for the purpose of the re-location and construction of railroad rights of way and public highways now existing within and beyond the areas herein sought to be condemned and acquired, and that title thereto be vested in the United States of America in fee simple, free and clear of all encumbrances, charges, restrictions and covenants whatsoever, excepting the right or interest therein of the City of Los Angeles, a municipal corporation.

That the real property hereby condemned, together with the improvements thereon, if any, pertaining to the realty is situated in the County of Los Angeles, State of California, and is more particularl y described as follows: Parcel 40, E.O. 1120:

Lots 141 and 142 in Tract No. 5231, as shown on a m ap re-corded in Book 101, page 71, of Maps, Records of Los Angeles County, and that portion of the westerly 50 feet of Balboa Boulevard (the easterly 30 feet of said westerly/feet being in Balboa Avenue, as described in an easement deed to the City of Los Angeles, recorded in Book 1689, page 122, of Official Records of said county, and the westerly 20 feet of said westerly 50 feet being shown as Balboa Avenue on said map of Tract No. 5231) adjacent to said Lots 141 and 142.

The area of the above described parcel of land, exclusive of any portion thereof within a public street, is 0.44 of an acre of land, more or less. Dated: Feb. 7, 1941.

H. A. United S	HOLLZER States District Judge
Copied by Harmon May 28, 1941; compared	d by Step <b>hans.</b> #699
PLATTED ON INDEX MAP NO. 55 or	BY L. Willis
PLATTED ON CADASTRAL MAP NO.	ВΣ
PLATTED ON ASSESSOR'S M AP NO.	ΒΥ
CHECKED BY CROSS REFERENCED	BY L. Willis 6-12-41

Recorded in Book 18442 Page 27 Official Records, May 12, 1941. Grantor: Grantee: Los Angeles County Flood Control District United States of America Conveyance: Warranty Deed onveyance: April 22, 1941. Nature of Conveyance: CF. 2080 Date of Conveyance: Granted for: Consideration : \$9,004.50 Description: The southeasterly 5 acres of the easterly 10 acres of Block 26 in The Maclay Rancho Ex Mission of San Fernando, as shown on a map recorded in Book 37, pages 5 to 16, inclusive, of Miscellaneous Records of Los Angeles County.

Excepting therefrom that portion thereof within a strip of land 200 feet wide, 100 feet on each side of the following described centerline:

Beginning at a point in the centerline of Eldridge Avenue, 60 feet wide, formerly Twelfth Street, as shown on said map, distant thereon N. 41°16'00" W. 270.15 feet from the centerline 8h Mantague, Streete Nº feet, wide, formerly Grant Avenue, as shown

to a point in the established centerline of Foothill Boulevard (formerly Osborne Avenue), 80 feet wide, said established center-line being a line parallel with and 50 feet southeasterly, measured at right angles, from the northwesterly line of Osborne Avenue, as same is shown on a map of Tract No. 8658, recorded in Book 114, pages 5 and 6, of Maps, records of said county, which lastmentioned point is N. 48°45'15" E. 281.81 feet, measured along said established centerline from the centerline of Fenton Avenue, 60 feet wide.

The Southerly sideline of the above described strip of land 200 feet wide, is to be prolonged or shortened so as to terminate easterly in said centerline of Eldridge Avenue.

The area of the above described parcel of land, exclusive of the exception , is 4.50 acres of land, more or less. Except the waters of the Los Angeles River and its branches

owned by the City of Los Angeles.

Together with all and singular the tenem ents, hereditam ents and apprutenances thereunto belonging, or in any wise appertaining, and the reversion and remainder and remainders, rents, issues and profits thereof.

Copied by Harmon May 28, 1941; compared by Stephens. #1103.

<u>53 er</u> PLATTED ON INDEX M AP NO. BY L. Willis

PLATTED ON CADASTRAL MAP NO.

PLATTED ON ASSESSOR'S BOOK NO. 285

BY Atkins 1-15-42

BY

CROSS REFERENCED BY [. Willis 6-12-4] CHECKED BY H M EMRALI

Recorded in Book 18405 Page 201 Official Records, May 12, 1941. Los Angeles County Flood Control District Grantor: United States of America. Grantee: Nature of Conveyance: Warranty Deed. Date of Conveyance: April 22, 1941. C.F. 2080 Consideration: \$4,475.90

Granted for:

That portion of the northwesterly 5 acres of the Description: Easterly 10 acres of Bock 26 in The Maclay Rancho Ex Mission of San Fernando, as shown on a map recorded in Book 37, pages 5 to 16, inclusive, of Miscellaneous Records of Los Angeles County, lying southerly of the following described line and the easterly prolongation thereof:

Beginning at a point in the centerline of Eldridge Avenue, 60 feet wide, formerly Twelfth Street, as shown on said map, distant N. 41°16'00" W. thereon 420.98 feet from the centerline of Montague Street, 60 feet wide, formerly Grant Avenue, as shown on said map; thence N. 82°47'44" W. 1070.26 feet; thence N. 64° 57' 47" W. 65.79 feet; thence N. 75°45'16" W. 194.16 feet to a point in the northwesterly line of the southeasterly 30 feet of Foothill Boulevard, 80 feet wide, form erly Osborne Avenue, as shown on a map of Tract No. 8658, recorded in Book 114, pages 5 and 6 of Maps records of sid county, distant N. 48°45'15" E. and 6, of Maps, records of sid county, distant N. 48°45'15" E. thereon 474.14 feet from the centerline of Fenton Avenue, 60 feet wide, formerly Eleventh Street, as show n on said first mentioned map.

Excepting therefrom that portion thereof within a strip of land 200 feet wide, 100 feet on each side of the following described centerline:

Beginning at a point in the centerline of said Eldridge Avenue, distant thereon N. 41°16'00" W. 270.15 feet from the cen-terline of said Montague Street; thence N. 82°47'44" W. 1566.07 feet, more or less, to a point in the established centerline of Foothill Boulevard (formerly Osporne Avenue), 80 feet wide, said

established centerline being a line parallel with and 50 feet southeasterly, measured at right angles, from the northwesterly line of Osborne Avenue, as same is shown on said map of Tract No. 8658, which last mentioned point is N. 48°45'15" E. 281.81 feet, measured along said established centerline from the centerline of said Fenton Avenue, 60 feet wide, The area of the above described parcel of land, exclusive

of the exception, is 2.22 acres of land, more or less.

Except the/waters of the Los Angeles River and its branches owned by the Ci/ty of Los Angeles.

TOGETHER with all and singular the tenements, hereditaments and appurtenances thereunto belonging, or in any wise appertaining, and the reversion and remainder and remainders, rents, issues and profits thereof.

BY

Copied by Harmon May 28, 1941; compared by Stephens. #1104.

53°K PLATTED ON INDEX MAP NO. BY L.Willis

PLATTED ON CADASTRAL MAP NO.

BY Atkins 1-15-42 PLATTED ON ASSESSOR'S BOOK NO. 285

CHECKED BY M. M. KIMBALL CROSS REFERENCED BY L. Willis 6-12-41

Recorded in Book 18423 Page 111 Official Records, May 12, 1941. Los Angeles County Flood Control District Grantor: United States of America. Grantee: Nature of Conveyance: Warranty Deed. Date of Conveyance: April 22, 1941. CF. 2080

Consideration: \$1,332.87

Granted for:

That certain parcel of land in Block 27 of The Description: Maclay Rancho Ex Mission of San Fernando, as shown on a map recorded in Book 37, pages 5 to 16 inclusive, of Miscellaneous Records of Los Angeles County, described in a deed to Charles E. Van Sickle et ux., recorded in Book 15095, page 205, of Official Records of said county.

Excepting therefrom that portion thereof within a strip of land 200 feet wide, 100 feet on each side of the following described centerline:

Beginning at a point in the centerline of Clybourne Avenue as now established, which point is S.7°22'40" E. 399.65 feet, measured along said centerline of Clybourn Avenue, from the centerline of Foothill Boulevard, as now established along the north line of Lot 15 in Tract No.102, as shown on a map recorded in Book 13, page 57, of Maps, records of said county; thence N. 86°30'09" W. 583.57 feet to a point; thence N. 82°47'44" W. 165.68 feet, more or less, to a point in the centerline of Montague Street, 60 feet wide, formerly Grant Avenue as shown on said first mentioned map, which point is N. 48°44'53" E. 239.30 feet, measured along said centertine of Montague Street, from the cen-terline of Eldridge Avenue, 60 feet wide, formerly Twelfth Street, as shown on said first mentioned map. The sidelines of the above described strip of land 200 feet wide, are to be prolonged or mortened at all angle points so as to terminate at their points of intersection. The area of the above described parcel of land, exclusive of Beginning at a point in the centerline of Clybourne Avenue

The area of the above described parcel of land, exclusive of the exception, is 0.30 of an acre of land, more or less. Except the waters of the Los Angeles River and its branches

owned by the City of Los Angeles.

TOGETHER with all and singular the tenements, hereditaments, and appurtenances thereunto belonging, or in any wise appertaining, and the reversion and remainder and remainders, rents, issues and profits thereof.

Copied by Harmon May 28, 1941; compared by Stephens. #1105.

- 11

53 OK PLATTED ON INDEX MAP NO.

PLATTED ON ASSESSOR'S BOOK NO. 285

BY L. WILLIS

BY

PLATTED ON CADASTRAL MAP NO.

BY Atkins 1-15-42

H. M. KIMBALL CHECKED BY CROSS REFERENCED BY L. Willis 6.12.41

Recorded in Book 18358 Page 234 Official Records, May 12, 1941. Los Angeles County Flood Control District. Grantor: United States of America Grantee:

Nature of Conveyance: Warranty Deed. C.E. 2080 Date of Conveyance: April 22, 1941. Consideration: \$3,627.46

Granted For:

That certain parcel of land in Block 27 of The Description: Maclay Rancho Ex Mission of San Fernando, as shown on a map recorded in Book 37, pages 5 to 16, inclusive, of Miscellaneous Records of Los Angeles County, described in a deed to Grant 0. Anderson et ux., recorded in Book 3831, page 395, of Official Records of said county.

Excepting therefrom those portions thereof described in a deed to Willie F. Johnson, recorded in Book 5629, page 213, of Official Records of said County; in a deed to George J. DeLeon et ux., recorded in Book 10932, page 164, of Official Records of said county; in a deed to Elsie B. Adams, recorded in book 11728, page 391, of Official Records of said county; in a deed to Lucille M. McKeen, recorded in Book 13093, page 344, of Official Records of said county; in a deed to Bertha B. Brassell, recorded in Book 13857, page 358, of Official Records of said county; and in a deed to Charles E. Van Sickle et ux., recorded in Book 15095, page 205, of Official Records of said county; and also that portion thereof within a strip of land 200 feet wide, 100 feet

on each side of the following described centerline: Beginning at a point in the centerline of Clybourn Avenue as now established, which point is S.7°22'40" E. 399.65 feet, as now established, which point is 5.7-22.40 is 0.55.05 rece, measured along said centerline of Clybourn Avenue, from the centerline of Foothill Boulevard, as now established along the north line of Lot 15 in Tract No. 102, as shown on a map recorded in Book 13, page 57, of Maps, records of said county; thence N. 86°30'09" W. 583.57 feet to a point; thence N. 82°47'44" W. 165.68 feet, more or less, to a point in the centerline of Mon-tague Street 60 feet wide, formerly Grant Avenue as shown on tague Street, 60 feet wide, formerly Grant Avenue as shown on said first mentioned map, which point is N. 48944'53" E. 239.30 feet, measured along said centerline of Montague Street, from the centerline of Eldridge Avenue, 60 feet wide, formerly Twelfth Street, as shown on said first mentioned map.

The sidelines of the above described strip of land 200 feet wide, are to be prolonged or shortened so as to terminate westerly in said centerline of Montague Street and at all angle points so as to terminate at their points of intersection. The area of the above described parcel of land, exclusive of the exceptions, is 2.26 acres of land, more or less.

Except the waters of the Los Angeles River and its branches

owned by the City of Los Angeles.

TOGETHER with all and singular the tenements, hereditaments and appurtenances thereunto belonging, or in any wise appertaining, and the reversion and remainder and remainders, rents, issues and profits thereof.

Copied by Harmon May 28, 1941; compared by Stephens. #1106.

PLATTED ON	INDEX M AP NO.	53 05	BY L Willis
PLATTED ON	CADASTRAL M AP	NO.	BY
			•

PLATTED ON ASSESSOR'S BOOK NO. 285 BY P. W. A. 2-25-42 8:47 CHECKED BY N. M. KIMBALL CROSS REFERENCED BY L. Willis 6-12-41

Recorded in Book 18380 Page 364 Official Records, May 12, 1941. Los Angeles County Flood Control District. Grantor: Grantee: United State of America.

Nature of Conveyance: Warranty Deed. C.F. 2080 Date of Conveyance: April 22, 1941. Consideration: \$282.46

Granted for:

Description: That certain parcel of land in Block 27 of The Maclay Rancho Ex Mission of San Fernando, as shown on a map recorded in Book 37, pages 5 to 16, inclusive, of Miscellaneous Records of Los Angeles County, described in a deed to Lucille M. McKeen, recorded in Book 13093, page 344, of Official Records of said county.

Excepting therefrom that portion thereof within a strip of land 200 feet wide, 100 feet on each side of the following described centerline:

Beginning at a point in the centerline of Clybourn Avenue as now established, which point is S. 7° 22'40" E. 399.65 feet, measured along said centerline of Clybourn Avenue, from the centerline of Foothill Boulevard, as now established along the north line of Lot 15 in Tract No. 102, as shown on a m ap recorded in Book 13 page 57, of Maps, records of said county; thence N. 86°30'09" W. 583.57 feet to a point; thence N 82° 47'44" W. 165.68 feet, more or less, to a point in the centerline of Montague Street, 60 feet wide, formerly Grant Avenue as shown on said first mentioned map, which point is N.48°44'53" E. 239.30 feet, measured along said centerline of Montague Street, from the centerline of Eldridge Avenue, 60 feet wide, formerly Twelfth Street, as shown on said first mentioned map. The sidelines of the above described strip of land 200

feet wide, are to be prolonged or shortened at all angle points so as to terminate at their points of intersection.

The area of the above described parcel of land, exclusive

of the exception, is 0.15 of an acre of land, more or less. Except the waters of the Los Angeles River and its branches owned by the City of Los Angeles.

TOGETHER with all and singular the tenements, hereditaments and appurtenances thereunto belonging, or in any wise appertaining, and the reversion and remainder and remainders, rents, issues and profits thereof.

BY Atkins 1-15-12

E-47

Copied by Harmon May 28, 1941; compared by Stephens. #1107

PLATTED ON INDEX MAP	NO. <u>53 or</u>	BY L. Willis
PLATTED ON CADASTRAL	MAP NO.	BY

PLATTED ON ASSESSOR'S BOOK NO. 285

CROSS REFERENCED BY L. Willis 6-12-41 CHECKED BY M. M. KIMBALL

Recorded in Book 18399 Page 261 Official Records, May 12, 1941. Los Angeles County Flood Control District Grantor: United States-of America Grantee: Nature of Conveyance: Warranty Deed. C.F.2080 Date of Conveyance: April 22, 1941. \$2,082.14 Consideration: Granted for: That certain parcel of land in Block 27 of The Description: Maclay Rancho Ex Mission of San Fernando, as shown on a map recorded in Book 37, pages 5 to 16, inclusive, of Miscellaneous Records of Los Angeles County, described in a deed to Bertha B. Brassell, recorded in Book 13857, page 358, of Official Records of said county.

Excepting therefrom that portion thereof within a strip of land 200 feet wide, 100 feet on each side of the following described centerline:

Beginning at a point in the centerline of Clybourn Avenue as now established, which point is S.7°22'40" E. 399.65 feet, measured along said centerline of Clybourn Avenue, from the centerline of Foothill Boulevard, as now established along the north line of Lot 15 in Tract No. 102, as shown on a map recorded in Book 13, page 57, of Maps, records of said county; thence N. 86°30'09" W. 583.57 feet to a point; thence N. 82°47'44" W. 165.63 feet, more or less, to a point in the centerline of Montague Street, 60 feet wide, formerly Grant Avenue as shown on said first mentioned map, which point is N. 48°44'53" E. 239.30 feet, measured along said centerline of Montague Street, from the centerline of Eldridge Avenue, 60 feet wide, formerly Twelfth Street, as shown on said first mentioned map.

as shown on said first mentioned map. The area of the above described parcel of land, exclusive of the exception, is 0.73 mm of an acre of land, more or less.

Except the waters of the Los Angeles River and its branches owned by the <sup>C</sup>ity of Los Angeles.

TOGETHER With all and singular the tenements, hereditaments and appurtenances the reunto belonging, or in any wise appertaining, and the reversion and remainder and remainders, rents, issues and profits thereof.

Copied by Harmon M ay 28, 1941; compared by Stephens. #1108.

PLATTED ON INDEX MAP NO. 53 ° PLATTED ON CADASTRAL MAP NO. PLATTED ON ASSESSOR'S BOOK NO. 285

BY Afkins 1-15-42

BY L.Willis

BY

CHECKED BY H. M. KIMBALL CROSS REFERENCED BY L.Willis G-12-41

Recorded in Book 18437 Page 69, Official Records, May 14, 1941. RESOLUTION

WHEREAS, THAT certain one-foot strip of land, being Lot 62, Tract No. 11994, recorded in Book 228 Pages 26 and 27 inclusive, of Maps, Records of Los Angeles County, and designated as "1 foot Future Street Reserve" thereon, was dedicated for street purposes by said tract, the dedication to be completed at such time as the Council shall accept the same for public street purposes, and

Council shall accept the same for public street purposes, and WHEREAS, the acceptance of dedication and the opening of said strip of land as a public street at this time, is necessary to the public interest and convenience,

NOW THEREFORE BE IT RESOLVED, that the City of Los Angeles hereby accepts the above mentioned one-foot strip of land as a public street, to be known as Noble Avenue, and be it further resolved that the Real Estate Agent of the City of Los Angeles is hereby directed to record a certified copy of this resolution in the office of the County Recorder of Los Angeles County, State of California.

I vereby certify that the foregoing Resolution was adopted by the Council of the City of Los Angeles at its meeting held oril 7, 1941.

WALTER C. PETERSON CITY CLERK

Copied	by	Harmon	May	29,	1941;	compared	by	Stephens.	#1714
--------	----	--------	-----	-----	-------	----------	----	-----------	-------

<del>PLATTED ON</del> INDEX MAP NO. OK BY

<del>PLATTED ON</del> CADASTRAL MAP **NO. OK** . BY

PLATTED ONASSESSOR'S BOOK NO. OKBYCHECKED BYCROSS REFERENCED BY H.D. Houston.6.3.41

<u>F</u>47

Recorded in Book 18444 Page 28 Official Records, May 14, 1941. Grantors: County of Los Angeles Grantee: Frank X. Bruyere and Dora Bruyere Nature of Conveyance: Grant Deed Date of Conveyance: April 8, 1941. Consideration: \$500. Granted for: Lot 21, Block 6, Serra Vista Townsite, Description: as shown on map recorded in Book 6, page 138 of Maps, in the office of the Recorder of the County of Los Angeles. Subject: to: 1. Conditions, restrictions, reservations and rights of ways of record, if any. 2. City and County taxes for the fiscal year 1941-42, if any. Copied by Harmon; compared by Stephens. May 29, 1941. #1115 5108 BY L.Willis PLATTED ON INDEX MAP NO. PLATTED ON CADASTRAL MAP NO. BY PLATTED ON ASSESSOR'S BOOK NO. 329 BY - Mickey 1-2-42 CROSS REFERENCED BY L. Willis 6-12-41 CHECKED BY N. M. KIMBALL Recorded in Book 18431, Page 130, Official Records, May 15, 1941. THE PEOPLE OF THE STATE OF CALIFORNIA, ) acting by and through the Department of Public Works C.F. 2116 Plaintiff VS. N 0. 449089

HIROKO NAKAMAKI et al

Defendants

FINAL ORDER OF CONDEMNATION

PARCEL NO. 1

IT IS HEREBY ORDERED, ADJUDGED AND DECREED that the followingdescribed parcel of land be and it is hereby condemned in fee to the use of plaintiff for the purposes set forth in said complaint, to wit: for a State highway, said land being situated in the County of Los Angeles, State of California, and more particularly described as follows, to wit:

County of Los Angeles, State of California, and more particularly described as follows, to wit: <u>PARCEL NO. 1. A strip of land 5 feet wide, being the</u> Southeasterly 5 feet of Lot 3 in Block 18 of Girds Pacific Garden Tract, as per map recorded in Book 12, page 147 of Maps, in the office of the County Recorder of Los Angeles County.

Containing 654 Square feet.

AND IT IS FURTHER ORDERED that a copy of this order and judgment be filed in the office of the County Recorder of the County of Los Angeles, State of California, and thereupon the property hereinbefore described and the title thereto shall vest in the plaintiff in fee.

in the plaintiff in fee. The purpose of this condem nation is for the use of the People of the State of California and the public as a right of way for a State highway.

Dated: May 6th, 1941.

		-	•			RHODES					
				Ac	ting	Presiding	g Ji	idge o	f the	Superior	Court.
PLATTED	ON	INDEX N	MAP	NO.		21	BY	W. N. GI	REEN	11-13-41	
PLATTED	ON	CADASTI	RAL	MAP	NO.	·	BY			• •	
PLATTED CHFCKFD			DRIS	BOC CRC	K NO	274 EFFRENCED	BY BY	L. Willi	5 6-13	- 41	E-47

Recorded in Book 17809 Page 189 Official Records, Sep. 10, 1940 Grantor: Ida F. West Grantee: <u>State of California</u> Nature of Conveyance: Grant Deed Date of Conveyance: July 2, 1940 Consideration:\$10.00 Granted for: Description: That portion of Lot 86 of Tract No. 4408, as per map recorded in Book 48, pages 78 and 79 of Maps, records of said County, described as follows:

records of said County, described as follows: Beginning at the most southerly corner of said Lot; thence northwesterly along the southwesterly line of said Lot to the most westerly corner of said Lot; thence S. 89°23' E. along the northerly line of said Lot a distance of 35.01 feet; thence southeasterly along a curve concave northeasterly, tangent to a line having a bearing of S. 52°16'54" E., and having a radius of 7950 feet, through an angle of 0°31'34", an arc distance of 72.99 feet to a point of compound curve; thence northeasterly along a curve concave northwesterly having a radius of 10 feet, through an angle of 127°40'23" an arc distance of 22.28 feet to the point of tangency of said curve with the easterly line of said Lot, said point of tangency being distant northerly along said easterly line 51.58 feet from said most southerly corner; thence southerly along said easterly line 51.58 feet to the point of beginning.

Subject to easements and rights of way of record. AND FURTHER, the undersigned hereby waives any and all claim for compensation against the State of California and/or the City of Burbank for any and all damage in any way resultion to the remaining lands of the undersigned, by reason of the construction, maintenance and/or change of grade and alignment of Rowe Avenue and Landis Street, provided the elevation of the proposed surface of the ground at the new street line fronting said Lot on Rowe Avenue shall not exceed 2.2 feet below the present elevation of the ground thereat.

747

Accepted by State of California Aug. 30, 1940. Copied by Houston June 2, 1941; Compared by Stephens. #845

PLATTED ON INDEX MAP NO.

40 BY Hyde 7-8-41

PLATTED ON CADASTRAL MAP NO. 2 BY

PLATTED ON ASSESSORS BOOK NO.

By tri pho 6- 4-41

CHECKED BY CROSS REFERENCED BY L. Willis 6-13-4

Recorded in Book 17798 Page 228 Official Records, Sep. 10, 1940 Grantors: Stanley H. Turrell and Marie Turrell Grantee: <u>State of California</u> Nature of Conveyance: Grant Deed B-1548 Date of Conveyance: July 3, 1940 Consideration: \$10.00 Granted for: Description: That portion of Lot 87 of Tract No. 4408, as per map recorded in Book 48, pages 78 and 79 of Maps, records of said County, lying southwesterly of

the following described line:

Beginning at a point in the southerly line of said Lot distant thereon 35.01 feet easterly from the westerly end thereof; thence northwesterly along a curve concave northeasterly having a radius of 7950 feet to a point in the westerly line of

said Lot distant thereon 26.57 feet mortherly from the southerly end of said westerly line.

Subject to easements and rights of way of record. AND FURTHER, the undersigned hereby waive any and all claim for compensation against the State of California and/or the City of Burbank for any and all damage in any way result-ing to the remaining lands of the undersigned, by reason of the construction, maintenance and/or change of grade and align-ment of Rowe Avenue, provided the elevation of the proposed surface of the ground at the new street line fronting said Lot shall not exceed 1.9 feet below the present elevation of the ground thereat. Accepted by State of California Aug. 28, 1940. Copied by Houston June 2, 1941; Compared by Stephens. #846 40 BY Hyde 7-8-41 PLATTED ON INDEX MAP NO. PLATTED ON CADASTRAL MAP NO. 182 B187 BY BY Thight 6-4-41

PLATTED ON ASSESSORS BOOK NO. 747

CHECKED BY HOK CROSS REFERENCED BY L. Willis 6-13-41

Recorded in Book 17819 Page 131 Official Records, Sep. 10, 1940 Grantor: Lottie Riesch Grantee: <u>State of California</u> Nature of Conveyance: Grant Deed B-1548 Date of Conveyance: June 26, 1940 Consideration: \$10.00 Granted for: Description:

Lot 53 of Tract No. 4408, shown on map thereof recorded in Book 48 at Pages 78 and 79 of Maps, in the office of the County Recorder of said County of Los Angeles.

Subject to an easement for public street purposes over a portion of said Lot, as conveyed to the City of Burbank by deed recorded in Book 15335, Page 70 of Official Records of said County. Accepted by State of California Aug. 28, 1940.

Copied By Houston June 2, 1941; Compared by Stephens. #847

PLATTED ON INDEX MAP NO.

40 BY Hyde 7-8-41

BY Smight 6-4-.41

BY

PLATTED ON CADASTRAL MAP NO. 1825187

PLATTED ON ASSESSORS BOOK NO.

747

CHECKED BY CROSS REFERENCED BY L. WILLIS 6-13-41

Recorded in Book 17800 Page 195 Official Records, Sep. 10, 1940 Grantors: Chas. E. Howe and Nellie R. Howe Grantee: <u>State of California</u> Nature of Conveyance: Grant Deed Date of Conveyance: July 11, 1940 B-1548 Date of Conveyance: July 11, 1940 Consideration: \$10.00 Granted for: That portion of Lot 6 of Tract No. 4408, as per map recorded in Book 48, Pages 78 and 79 of Maps, Description: records of said County, described as follows: Beginning at the most northerly corner of said Lot; thence southeasterly along the northeasterly line of said Lot to the

E 47

of:

thence northwesterly along a curve concave northeasterly, having a radius of 8050 feet, to a point in the northwesterly line of said Lot distant southwesterly thereon 7.39 feet from said most northerly corner; thence northeasterly along said northwesterly line 7.39 feet to the point of beginning. Accepted by State of California Aug. 30, 1940. Accepted by State of California Aug. 30, 1940. Copied by Houston June 2, 1941; Compared by Stephens. #848 40 BY Hyde 7-8-41 PLATTED ON INDEX MAP NO. 1828187 BY PLATTED ON CADASTRAL MAP NO. PLATTED ON ASSESSORS BOOK NO. BY Mingher 6-4-41 747 CHECKED BY Dak CROSS REFERENCED BY L. Willis 6-17-41 Recorded in Book 17824 Page 128 Official Records, Sep. 10, 1940 Grantors: Russell C. Burton and Rose F. Burton Grantee: <u>State of California</u> Nature of Conveyance: Grant Deed Date of Conveyance: Aug. 7, 1940 C.S.B. 1548 Consideration: \$10.00 Granted for: That portion of Lot 8 of Tract No. 4408, as per map recorded in Book 48, Pages 78 and 79 of Maps, records of said County, described as follows: Description: Beginning at the most northerly corner of said Lot; thence southeasterly along the northeasterly line of said Lot to the most easterly corner of said Lot; thence south-

most easterly corner of said Lot; thence southwesterly along the southeasterly line of said Lot a distance of 4.42 feet;

westerly along the southeasterly line of said Lot a distance of 10.03 feet; thence northwesterly along a curve concave north-easterly, having a radius of 8050 feet to a point in the north-westerly line of said Lot distant thereon 12.36 feet southwesterly from said most northerly corner; thence northeasterly along said northwesterly line, 12.36 feet to the point of beginning. AND FURTHER, the undersigned hereby waive any and all claim

for compensation against the State of California and/or the City of Burbank for any and all damage in any way resulting to the remaining lands of the undersigned, by reason of the construction, maintenance and/or change of grade and alignment of Rowe Avenue, provided the elevation of the proposed surface of the ground at the new street line fronting said Lot shall not ex-ceed 0.4 feet below the present elevation of the ground thereat. Accepted by State of California Aug. 28, 1940. Copied by Houston June 2, 1941; Vompared by Stephens. #850

6-2-41

PLATTED	ON	INDEX MAP	NO. 40	BY Hyde 7-8-41
			MAP NO. 182 BIX7	
PLATTED	ÓN	ASSESSORS	BOOK NO. 747	BY Thight
CHECKED	BY,	tet	CROSS REFERENCEI	BY L. Willis 6.17.

Recorded in Book 18421 Page 167 Official Records, May 16, 1941 Grantors: Mabel Hendrick, E. H. Hendrick and Forrest Manning as Trustees under the will of W. C. Hendrick, Dec<sup>1</sup>d. Grantee: <u>State of California</u> Nature of Conveyance: Highway Deed B-1549 Date of Conveyance: Apr. 22, 1941 Consideration: \$1.00 Granted for: Public Highway

E 47

A strip of land 50 feet wide, being the West 50 feet of the South 1/2 of the Southwest 1/4 of the Northwest 1/4 of Section 11, Township 1 South, Description: Range 10 West, S. B. B. & M. Acepted by State of California May 1, 1941. Copied by Houston June 2, 1941; Compared by Stephens. #996 PLATTED ON INDEX MAP NO. 47 BY E.L.Stimple 9-23-41 PLATTED ON CADASTRAL MAP NO. BY 335 °K BY Mickey 1-13-42 PLATTED ON ASSESSORS BOOK NO. CHECKED BY H. M. KIMBALL CROSS REFERENCED BY L. Willis 6-17-41 Recorded in Book 18432 Page 133 Official Records, May 16, 1941 Grantors: Mike Frontino and Pasqua Frontino Grantee: <u>State of California</u> Nature of Conveyance: Grant Deed G.F. 2156 CS.B-1657 Date of Conveyance: Apr. 23, 1941 Consideration: \$10.00 Granted for: Freeway Description: Lot 54 of the Cottage Home Tract, as per map recorded in Book 59, Page 22 of Miscellaneous Records of said County. Subject to an easement for street purposes as described in the decree in Case No. 256421 in the Superior Court, in and for the County of Los Angeles. This conveyance is made for the purpose of a freeway. Accepted by State of California May 3, 1941. Copied by Houston June 2, 1941; Compared by Stephens. # 997 2 BY Hyde 1-27-42 PLATTED ON INDEX MAP NO. BY PLATTED ON CADASTRAL MAP NO. BY Atkins 12-26-41 PLATTED ON ASSESSORS BOOK NO. 40 CHECKED BY H. M. KIMBALL CROSS REFERENCED BY L. Willis G. 25-4/ Recorded in Book 18432 Page 146 Official Records, May 16, 1941

Recorded in Book 18432 Page 146 Official Records, May 10, 1941 Grantors: J. A. Grace and Ethel J. Grace Grantee: <u>State of California</u> Nature of Conveyance: Grant Deed Date of Conveyance; Apr. 29, 1941 Consideration: \$10.00 Granted for: Description: Lot 144 of Tract No. 5868, as per map recorded in Book 64, Page 29 of Maps, in the office of the County Recorder of said County. Subject to reservations, restrictions and easements of

record. Accepted by State of California May 5, 1941. Copied by Houston June 2, 1941; Compared by Stephens. #998 PLATTED ON INDEX MAP NO. 44 BY Green 1-26-42. PLATTED ON CADASTRAD MAP NO. BY PLATTED ON ASSESSORS BOOK NO. 450 BY Michey 1-2-42

CHECKED BY H. M. KIMBALL CROSS REFERENCED BY L. Willis 6-17-41

E 47

Recorded in Book 17792 Page 240 Official Records, Sep. 10, 1940 Grantors: James W. Styer and Mattie Styer Grantee: <u>State of California</u> Nature of Conveyance: Grant Deed C.S.B.-1548 Date of Conveyance: July 24, 1940 Consideration: \$10.00 Granted for: Description: That portion of Lot 10 of Tract No. 4408, as per

Description: That portion of Lot 10 of Tract No. 4408, as per map recorded in Book 48, Pages 78 and 79 of Maps, Records of said County, described as follows: Beginning at the most northerly corher of said Lot; thence southeasterly along the northeasterly line of said Lot to the most easterly corner of said Lot; thence southwesterly along the southeasterly line of said Lot a distance of 14.41 feet; thence horthwesterly along a curve concave northeasterly having a radius of 8050 feet, to a point in the northwesterly line of said Lot feet southwesterly from said most northerly corner; thence northeasterly along said northwesterly line, 16.10 feet to the point of beginning.

AND FURTHER, the undersigned hereby waive any and all claim for compensation against the State of California and/or the City of Burbank for any and all damage in any way resulting to the remaining lands of the undersigned, by reason of the construction, maintenance and/or change of grade and alignment of Rowe Avenue, provided the elevation of the proposed surface of the ground at the new street line fronting said Lot shall not exceed 0.6 feet below the present elevation of the ground thereat.

-4-41

Accepted by Stateoof California Aug. 28, 1940. Copied by Houston June 2, 1941; Compared by Stephens. #851

PLATTED ON INDEX MAP NO. 40 BY Hyde 7-8-41 PLATTED ON CADASTRAL MAP NO. 1828137 BY PLATTED ON ASSESSORS BOOK NO. 747 BY Thight 6-

CHECKED BY CROSS REFERENCED BY L.Willis 6-17-41

Recorded in Book 17797 Page 127 Official Records, Sep. 10, 1940 Grantors: Thomas B. Chapman and Edna C. Chapman Grantee: <u>State of California</u> Nature of Conveyance: Grant Deed CSB 1548 Date of Conveyance: July 12, 1940 Consideration: \$10.00 Granted for: Description: That portion of Lot 12 of Tract No. 4408, as per map recorded in Book 48, Pages 78 and 79 of Maps,

records of said County, described as follows: Beginning at the most northerly corner of said Lot; thence southeasterly along the northeasterly line of said Lot to the most easterly corner of said Lot; thence southwesterly along the southeasterly line of said Lot a distance of 17.49 feet; thence northwesterly along a curve concave northeasterly having a radius of 8050 feet, to a point in the northwesterly line of said Lot distant southwesterly thereon 18.62 feet from said most northerly corner; thence northeasterly along said northwesterly line, 18,62 feet to the point of beginning.

AND FURTHER, the undersigned hereby waives any and all claim for compensation against the State of California and/or the City of Burbank for any and all damage in any way result-ing to the remaining lands of the undersigned, by reason of the construction, maintenance and/or change of grade and align-ment of Rowe Avenue, provided the elevation of the proposed surface of the ground at the new street line fronting said Lot shall not exceed 1.3 feet below the present elevation of the ground thereat. Accepted Aug. 25, 1940 by State of California. Copied by Houston June 2, 1941; Compared by Stephens. #852

40 BY Hyde 7-8-41 BY PLATTED ON INDEX MAP NO. 182 B187 PLATTED ON CADASTRAL MAP NO. BY Smight 6-4-41 747 PLATTED ON ASSESSORS BOOK NO. CHECKED BY CROSS REFERENCED BY L. WIIIIS 6-17-41

Recorded in Book 17796 Page 152 Official Records, Sep. 10, 1940 Grantor: Ellen Kling Caple Grantee: <u>State of California</u> Nature of Conveyance: Grant Deed Date of Conveyance: July 12, 1940 C.S.B-1548 Consideration; \$10.00 Granted for: Description:

That portion of Lot 13 of Tract No. 4408, as per map recorded in Book 48, Pages 78 and 79 of Maps, records of said County, described as follows:

Beginning at the most northerly corner of said Lot; thence southeasterly along the northeasterly line of said Lot to the most easterly corner of said Lot; thence south-westerly along the southeasterly line of said Lot a distance of 18.62 feet; thence northwesterly along a curve concave north-easterly having a radius of 8050 feet, to a point in the northwesterly line of said Lot distant southwesterly thereon 19.37 feet from said most northerly corner; thence northeasterly along said northwesterly line, 19.37 feet to the point of beginning. AND FURTHER, the undersigned hereby waives any and all claim for compensation against the State of California and/or the City

of Burbank for any and all damage in any way resulting to the remaining lands of the undersigned, by reason of the construction, maintenance and/or change of grade and alignment of Rowe Avenue, provided the elevation of the proposed surface of the ground at the new street line fronting said Lot shall not exceed 1.3 feet below the present elevation of the ground thereat. Accepted by State of California Aug. 29, 1940. Copied by Houston June 3, 1941; Compared by Stephens. #853

40 BY Hyde 7-8-41 PLATTED ON INDEX MAP NO. PLATTED ON CADASTRAL MAP, NO. 1828187 BY BY Tright 6-44 PLATTED ON ASSESSORS BOOK NO. 747 CROSS REFERENCED BY L. Willis G-17-41 CHECKED BY

E 47

Recorded in Book 17772 Page 148 Official Records, Sep. 10, 1940 Grantors: Robert Allen Jr. and Bernice E. Allen Grantee: State of California Nature of Conveyance: Grant Deed Date of Conveyance: July 24, 1940 Consideration: \$10.00 Granted for: Description: That portion of Lot 14 of Tract No. 4408, as per

That portion of Lot 14 of Tract No. 4408, as per map recorded in Book 48, Pages 78 and 79 of Maps, records of said County, described as follows:

Beginning at the most northerly corner of said Lot; thence southeasterly along the northeasterly line of said Lot to the most easterly corner of said Lot; thence southwesterly along the southeasterly line of said Lot a distance of 19.37 feet; thence northwesterly along a curve concave northeasterly having a radius of 8050 feet, to a point in the northwesterly line of said Lot distant southwesterly thereon 19.81 feet from said most northerly corner; thence northeasterly along said northwesterly line, 19.81 feet to the point of beginning.

AND FURTHER, the undersigned hereby waives any and all claim for compensation against the State of California, and/or the City of Burbank for any and all damage in any way resulting to the remaining lands of the undersigned, by reason of the construction, maintenance and/or change of grade and alignment of Rowe Avenue, provided the elevation of the proposed surface of the ground at the new street line fronting said Lot shall not exceed 1.4 feet below the present elevation of the ground thereat.

Accepted by State of California Aug. 29, 1940. Copied by Houston June 3, 1941; Compared by Stephens. #854

PLATTED ON INDEX MAP NO.

PLATTED ON ASSESSORS BOOK NO.

40 BY Hyde 7-8-41

PLATTED ON CADASTRAL MAP NO. 182847

BY 6-4-61 BY N

CHECKED BY CROSS REFERENCED BY L. Willis 6-17-41

Recorded in Book 17753 Page 321 Official Records, Sep. 10, 1940 Grantors: Thomas B. Chapman and Edna C. Chapman Grantee: <u>State of California</u> Nature of Conveyance: Grant Deed C.S.B 1548

747

Date of Conveyance: Grant Deed C.S.B 1548 Date of Conveyance: July 12, 1940 Consideration: \$10.00 Granted for: Description: A strip of land 20 feet wide, being

A strip of land 20 feet wide, being the northeasterly 20 feet of Lot 18 of Tract No. 4408, as per map recorded in Book 48, Pages 78 and 79 of Maps, records of said County.

AND FURTHER, the undersigned hereby waive any and all claim for compensation against the State of California and/or the City of Burbank for any and all damage in any way resulting to the remaining lands of the undersigned, by reason of the construction, maintenance and/or change of grade and alignment of Mowe Avenue, provided the elevation of the proposed surface of the ground at the new street line fronting said Lot shall not exceed 1.1 feet below the present elevation of the ground thereat. Accepted by State of California Aug. 28, 1940. Copied by Houston June 3, 1941; Compared by Stephens. #858 PLATTED ON INDEX MAP NO.

40 BY Hyde 7-8-41

BY Knight 6-4-41

PLATTED ON CADASTRAL MAP NO. 122 8187 BY

PLATTED ON ASSESSORS BOOK NO. 747 CHECKED BY SCK

CROSS REFERENCED BY L. Willis 6.17-41

C.S.B-1548

Recorded in Book 17776 Page 353 Official Records, Sept. 10, 1940. Grantor: Elizabeth B. Brown Grantee: <u>State of California</u>

Nature of Conveyance: Grant Deed Date of Conveyance: July 25, 1940. Consideration: \$10.00 Granted for: Description:

That portion of Lot 15 of Tract No. 4408, as per map recorded in Book 48, pages 78 and 79 of Maps, records of said County, described as follows:

Beginning at the most northerly corner of said Lot; thence Southeasterly along the northeaster-ly Line of said Lot to the most easterly corner of said Lot; thence Southwesterly along the southeasterly line of said Lot; thence Southwesterly along the Southeasterly line of said Lot a distance of 19.81 feet; thence Northwesterly along a curve concave northeasterly having a radius of 8050 feet, to a point in the northwesterly line of said Lot distant southwesterly thereon 20.00 feet from said most northerly corner; thence North-easterly along said northwesterly line, 20.00 feet to the point of beginning.

And further, the undersigned hereby waives any and all claim for compensation against the State of California and/or the City of Burbank for any and all damage in any way resulting to the remaining lands of the undersigned, by reason of the construction, maintenance and/or change of grade and alignment of Rowe Avenue, provided the elevation of the proposed surface of the ground at the new street line fronting said Lot shall not exceed 1.7 feet below the present elevation of the ground thereat. Accepted by State of California August 28, 1940. Copied by Harmon June 3, 1941; compared by Stephens. #855.

PLATTED ON INDEX MAP NO.

40 BY Hyde 7-8-41

BY Minfit 6- 3-41

PLATTED ON CADASTRAL MAP NO. 182 8/87 BY

PLATTED ON ASSESSOR'S BOOK NO. 747

CHECKED BY TOK

Recorded in Book 17776 Page 354 Official Records, Sept. 10, 1940. Grantor: Theodore Elias and Frieda K. Elias Grantee: <u>State of California</u> Nature of Conveyance: Grant Deed Date of Conveyance: July 30, 1940. B 1548 Consideration; \$1.00 Granted for: Description: A strip of land 20 feet wide, being the north-easterly 20 feet of Lot 17 of Tract No. 4408, as per map recorded in Book 48, pages 78 and 79, of Maps, records of said County. Accepted by State of California, August 28, 1940. Copied by Harmon June 3, 1941; compared by Stephens. #856

CROSS REFERENCED BY L. Willis 6-17-41

PLATTED ON INDEX MAP NO. 40 BY Hude 7-8-41 PLATTED ON CADASTRAL MAP NO. 182 887 BY PLATTED ON ASSESSOR'S BOOK NO. 747 BY Thight 6-3-41 PLATTED ON ASSESSOR'S BOOK NO. 747 CROSS REFERENCED BY L Willis 6-17-41 CHECKED BY

148

Recorded in Book 17776 Page 354 Official Records, Sept. 10, 1940. Ellen Costly Grantor: State of California Grantee: B-1548 Nature of Conveyance: Grant Deed August 12, 1940. Date of Conveyance: **\$1.0**0 Consideration: Freeway Granted for: Lot 23 of Tract No. 4408, as per map recorded in book 48, Pages 78 and 79 of Maps, Records of said County. This conveyance is made for purposes of Description: a freeway. Accepted by State of California August 28, 1940. Copied by Harmon June 3, 1941; compared by Stephens. #857. 40 BY Hunde 7-8-41 PLATTED ON INDEX MAP NO. 1828181 BY PLATTED ON CADASTRAL MAP NO. BYAnifi 3-141 PLATTED ON ASSESSOR'S BOOK NO. フレフ CHECKED BY Slow CROSS REFERENCED BY L. Willis 6-17-41 Recorded in Book 17503 Page 395 Official Records June 4, 1940 L. E. McGuire Grantor: Los Angeles City High School District of Los Angeles Grantee: County Grant Deed Nature of Conveyance: Date of Conveyance: May 8, 1940 Consideration: \$10.00 Granted for: Description: Lot 4 of Tract 7495, in the County of Los Angeles, State of California, as per Map recorded in Book 96, Page 42 of Maps, in the office of the County Recorder of said County. Accepted by Board of Education May 20, 1940 Copied by Mc Cullough June 3, 1941; compared by Stephens. #690. 895 PLATTED ON INDEX MAP NO. BY L.Willis PLATTED ON CADASTRAL MAP NO. BY BY Mindell 1-20-41 PLATTED ON ASSESSOR'S BOOK NO. 23/ CHECKED BY Kunball CROSS REFERENCED BY L.Willis 6-17-41 Recorded in Book 18417 Page 219 Official Records, May 19, 1941. Grantor: Security-First National Bank of Los Angeles Grantee: <u>COUNTY OF LOS ANGELES</u> Nature of Conveyance: Corporation Quitclaim Deed. Date of Conveyance: April 9, 1941. Consideration: Granted for: Description: <u>PARCEL 1.</u> All of Tract No. 9286, as shown on map recorded in Book 130, pages 41 et seq., of maps, in the office of the Recorder of the County of Los Angeles, except-ing therefrom Lots 1 to 47, inclusive, Lot 123, Lot 178, and Lots A, B, and C, all of said tract. Subject to easement and right of way for water pipe lines and rights incident thereto granted to California Water Ser-vice Company by deed recorded in Book 18226, page 171, of Official Records, in the office of said recorder. Subject to right of way for gas mains and rights incident thereto granted to Southern California Gas Company by deed re corded in Book 18264, page 113, of said Official Records.

PARCEL 2. Lots 40 to 239, inclusive, and Lots 298 to 319, inclusive, all in Tract No. 6213, as shown on map recorded in Book 133, pages 25 et seq., of said M aps. Accepted by Board of Supervisors, May 6, 1941, Min. Book No.268 Page --Form approved by W. B. McKesson Description approved by F. S. Dodds, April 11, 1941. Copied by Harmon June 4, 1941; compared by Stephens. *#*911. PLATTED ON INDEX MAP NO. 7836 OK BY L. Willis PLATTED ON CADASTRAL MAP NO. 1298233**BY** PLATTED ON ASSESSOR'S BOOK NO. 61.1 BY . CROSS REFERENCED BY L. Willis 6-25-41 CHECKED BY H. M. KIMBALL Recorded in Book 18446 Page 107 Official Records, May 19, 1941. Charles A. Maini and Gina Maini Grantors: State of California. Grantee: Nature of Conveyance: Grant Deed. Date of Conveyance: April 28, 1941. B-1657 Consideration: \$10.00 Granted for: Lot 10 of the Solano Tract, as per map recorded in Description: Book 439, pages 11 and 12, of Deeds, in the office of the County Recorder of said County. Subject to reservations, restrictions and easements of record. Accepted by: State of California, May 13, 1941. Copied by Harmon June 4, 1941; compared by Stephens. #1107. PLATTED ON INDEX MAP NO. 2 BY Hyde 1-27-42 PLATTED ON CADASTRAL MAP NO. BY PLATTED ON ASSESSOR'S BOOK NO. 40 BY Atkins 12-26-41 CHECKED BY H. M. KIMBALL CROSS REFERENCED BY L.Willis 6-18-41 Recorded in Book 18481 Page 22 Official Records, May 21, 1941. Clarence L. Brown, Alice Joyce Brown and Lionel Barry-Grantors: more. State of California. Grantee: Nature of Conveyance: Grant Deed. Date of Conveyance: Feb. 27, 1941. B-1548 Consideration: \$10.00 Freeway, Parcel 2. <u>PARCEL 1:</u> That portion of the West 1/2 of the Southeast 1/4 of Section 3, Township 1 North, Granted for: Description: Range 14 West, S.B.B.&M., described as follows: Beginning at the intersection of the northeasterly line of Rowe Avenue, 70 feet wide, as described in deed to the City of Burbank recorded in Book 14216, page 168 of Official Records of said County, with the easterly line of said West 1/2 of the Southeast 1/4 of Section 3; thence from said point of beginning, Northwesterly along said northeasterly line of Rowe Avenue, a distance of 72.11 feet; thence Southeasterly along curve concave northeasterly, tangent to said northeasterly line of Rowe Avenue, and having a radius of 1180 feet, through an angle of 3°25'16", an arc distance of 70.46 feet to a point in said easterly line distance thereon 2.70 feet northerly from the point of beginning; thence Southerly along said easterly

149

line, 2.70 feet to the point of beginning.

line, 2.70 feet to the point of beginning. <u>PARCEL 2:</u> That portion of said West 1/2 of the Southeast 1/4 of Pection 3, described as follows: Beginning at the intersection of the south-westerly line of said Rowe Avenue, 70 feet wide, so described in said deed to the City of Burbank, with said easterly line of the West 1/2 of the Southeast 1/4 of Section 3; thence N . 51° 06' W., along said southwesterly line of Rowe Avenue, a distance of 171 feet; thence N. 72°06'W., a distance of 167.43 feet to a point in the southwesterly line of the parcel of land conveyed to Clarence L. Brown and Lionel Barrymore by deed recorded in Book 13249, page 376 of said Official Becords: thence along Book 13249, page 376 of said Official Records; thence along said southwesterly line S. 51°06' Ea, a distance of 375.77 feet to said easterly line of the West 1/2 of the Southeast 1/4 of Section 3; thence Northerly along said easterly line a distance 77.13 feet to the point of beginning. of

This conveyance of Parcel No. 2 is made for purposes of a freeway and, for the considerations named above, the grantors hereby grant to the grantee all rights of ingress to or egress from grantors' remaining property to or from said freeway, and to or from the property lying southwesterly of the Southwesterly line of said parcel of land so conveyed to Clarence L. Brown and Lionel Barrymore by said deed recorded in Book 13249, page 376 of said Official Records.

Accepted by State of California, May 8, 1941. Copied by Harmon June 6, 1941; compared by Stephens. #297

40 BY Hyde 7-8-41 PLATTED ON INDEX MAP NO. PLATTED ON CADASTRAL MAP NO. -182 Bis? BY PLATTED ON ASSESSOR'S BOOK NO. 747 Mickey 2-4-42 ΒY CHECKED BY H. M. KIMBALL CROSS REFERENCED BY L. Willis 6-18-41

Recorded in Book 18448 Page 123 Official Records, May 21, 1941. Grantors: Robert Woldship Grantee: <u>State of California</u> Nature of Conveyance: Grant Deed Date of Conveyance: May 10, 1941. Grantors: Robert Worthington and Bernice Worthington CS **E-1691** 

Consideration: \$10.00 Granted for: Freeway

**Description:** 

A strip of land 61 feet wide, being the Northerly 61 feet of the West 1/2 of Lot 88, and the Northerly 61 feet of the East 1/2 of Lot 89 of Tract No. 2826, as per map recorded in Book 31, page 99 of maps, in the office of the County Recorder of said County. EXCEPTING THEREFROM, the Northerly 45 feet thereof.

Sht 1

This conveyance is made for purposes of a freeway and, for the considerations named above, the grantors hereby grant to the grantee all rights of ingress to or egress from grantors' remaining property, to or from said freeway. Accepted by State of California, May 16, 1941. Copied by Harmon June 6, 1941; compared by Stephens. #1405

PLATTED ON INDEX MAP NO. 44 BY Green. 1- 26. 42 PLATTED ON CADASTRAL MAP NO. 138 B 253 BY DeLancey 10-6-41 PLATTED ON ASSESSOR'S BOOK NO. 375 BY Might in some CHECKED BY H. M. KIMBALL CROSS REFERENCED BY L. Willis 6.18.41

Recorded in Book 18472 Page 27 Official Records, May 21, 1941. Grantors: Simon Shuken and Helen R. Shuken Grantee: <u>State of California</u> Nature of Conveyance: Grant Deed Date of Conveyance: May 6, 1941. CS **B-1690** Sht 3 Consideration: \$10.00 Granted for: Description: That portion of Block 84 of Hamona, as per map recorded in Book 83, page 33 of Miscellaneous Records of Said County, described as follows: Beginning at a point on the West line of Beginning at a point on the West line of said Block 84, distant thereon, N. 0°25' W., 146.99 feet from the Southwesterly corner of said Block; thence N .89°18'E., a distance of 140 feet; thence S. 0°25' E., parallel with said Westerly line of said Block 84, a distance of 80 feet; thence S. 39°18'W., a distance of 140 feet to a point on said Westerly line of Block 84, distant thereon, N.0°25' W., 66.99 feet from said Southwesterly corner; thence N. 0°25' W., along said Westerly line of Block 84, a distance of 80 feet to the point of beginning; being the same property conveyed to grantors herein by deed recorded in Book 3494, page 195 of Official Re-cords of said County. Subject to reservations and restrictions of record Subject to reservations and restrictions of record. Accepted by State of California, May 13, 1941. Copied by Harmon June 6, 1941; compared by Stephens. #1408 PLATTED ON INDEX MAP NO. BY Green 1-26-42 44 PLATTED ON CADASTRAL MAP NO. BY BY Mickey 1-2-40 PLATTED ON ASSESSOR'S BOOK NO. 450 M. M. KIMPALL CROSS REFERENCED BY L. Willis 6-18-41 CHECKED BY Recorded in Book 18453 Page 50, Official Records, May 21, 1941. Grantors: Ernest Christensen and Ellen H. Christensen Grantee: <u>State of California</u> Nature of Conveyance: Grant Deed Date of Conveyance: April 30, 1941. CS **B-1690** Sht 3 Consideration: \$10.00 Granted for: Lot 71 of Tract 4376, as per map recorded in Book 48, pages 86 and 87 of Maps, in the office of the County Recorder of said County. Description: Subject to reservations, restrictions and easements of record. Accepted by State of California <sup>M</sup>ay 13, 1941. Copied by Harmon June 6, 1941; compared by Stephens. #1409 8 BY Hyde 10-29-41 PLATTED ON INDEX MAP NO. PLATTED ON CADASTRAL MAP NO. BY Mickey 1-2-42 450 PLATTED ON ASSESSOR'S BOOK NO. ΒY CHECKED BY N. M. KIMBALL CROSS REFERENCED BY LWillis 6-26-41 Recorded in Book 18423 Page 226 Official Records, May 21, 1941. Grantors: Wellesley P. Magan and Katherine Magan Grantee: <u>State of California</u> Nature of Conveyance: Grant Deed C S Date of Conveyance: April 30, 1941. C S B-1690 Sht 3 Consideration: \$10.00 Granted for: E-47

151

· . . .

152

Description Lot 149 of Tract No. 5868, as per map recorded in Book 64, page 29 of Maps, in the office of the County Recorder of said County.

Subject to reservations, restrictions and easements of record.

Accepted by State of California May 13, 1941. Copied by Harmon June 6, 1941; compared by Stephens. #1410 44 BY Green. 1- 26. 42 PLATTED ON INDEX MAP NO. PLATTED ON CADASTRAL MAP NO. BY

PLATTED ON ASSESSOR'S BOOK NO. 450 BY Mickey 1-2-42

CROSS REFERENCED BY L.Willis G.23-41 CHECKED BY H. M. KIMPALI

Recorded in Book 18469 Page 52 Official Records, May 21, 1941. Grantor: Romayne Thompson Grantee: <u>State of California</u> Nature of Conveyance: Grant Deed Date of Conveyance: May 6, 1941. C. S. B. 596 C. S. B- 1786-3 Consideration: \$10.00 Granted for: Freeway Description:

That portion of the West 1/2 of Lot 6 in Block 27 of the Phillips Tract (Shown on map thereof recorded in Book 9 at pages 3 and 4 of Miscellaneous Records of said County) included within a strip of land 57 feet wide, the south line of which is co-incident with the north line of that certain por-

tion of said lot described in deed from Romayne Thompson and Elnora Duer to the State of California, and recorded in Book 12047 at page 331 of Official Records of said County. Said north line being also the north line of Garvey Avenue, 100 feet wide, as shwon on County Surveyor's M ap No. B-596, on file in the office of the County Surveyor of said Los Angeles County. ALSO all right, title and interest in and to that portion of said West 1/2 of Lot 6 described in said deed to the State of California.

ALSO for the consideration named above, the undersigned hereby grants to the State of California the privilege and right to extend and maintain drainage structures, 1 to 1 excavation slopes and 1-1/2 to 1 embankment slopes upon the remaining portion of said West 1/2 of Lot 6, beyond the limits of the above described portions thereof, where required for the construction and maintenance of roadbeds occupying the full width of said portions; also the privilege and right to plant and maintain grass, plants and/or trees on said slopes for the protection and beautification of same. This conveyance is made for purposes of a freeway

and adjacent service road and ALSO for the consideration named above, the grantor hereby grants to the grantee all rights of ingress to or egress from grantor's remaining portion of said West 1/2 of Lot 6, to or from said freeway, provided, however, that such remaining portion shall abut upon and have access to said service road which will be connected with said freeway only at such points as may be established by public authority. Accepted by State of California, May 13, 1941. Copied by Harmon June 6, 1941; compared by Stephens.

#1411 PLATTED ON INDEX MAP NO. 47

PLATTED ON CADASTRAL MAP NO.

PLATTED ON ASSESSOR'S BOOK NO. 415

BY Atking 1-29-42

47 BY E.L. Stimple 9-19-41

CHECKED BY H. M. KIMBALL

CROSS RERERENCED BY L. Will'S 6-26-41

BY

Recorded in Book 18415 Page 246, Official Records, May 21, 1941. Grantors: Charles W. Kirkbride and Anna Kirkbride Grantee: <u>State of California</u> Nature of Conveyance: Quit Claim Deed - Easement Date of Conveyance: April 17, & 22nd, 1941. CSB 1515.3 Consideration: \$1.00 Granted for: <u>Public Highway Purposes</u> Description: <u>A strip of land 25 feet wide</u>, being the West 25 feet of the South 183.93 feet of the North 629.98 feet of Lot 261 of Tract No. 1000, as shown on map Recorder of said Los Angeles County. Accepted by State of California, May 13, 1941. Copied by Harmon June 6, 1941; compared by Stephens. #1413 TITT BY Green 10-15-41 55 PLATTED ON INDEX MAP NO. PLATTED ON CADASTRAL MAP NO. BY PLATTED'ON ASSESSOR'S BOOK NO. 90 905 By Kunball 3-17-42 CHECKED BY Kimball CROSS REFERENCED BY L. Willis 6-23-41 Recorded in Book 18470 Page 44, Official Records, May 21, 1941. Grantors: Luigi Nigro and Grantee: <u>State of California</u> Nature of Conveyance: Grant Deed Grantors: Luigi Nigro and Nezia Nigro C.S.B-1657 \$10.00 Consideration: Granted for: That portion of Lot 8 of the Solano Tract as per Description : map recorded in Book 439, pages 11 and 12 of Deeds, in the office of the County Recorder of said County, described as follows: Beginning at the Southwesterly corner of said Lot; thence Northerly along the Westerly line of said Lot to the Northwesterly cornfer thereof; thence Easterly along the Northerly line of said Lot, a distance of 11 feet; thence Southeasterly in a direct line to a point on the Southerly line of said Lot distant thereon, 20 feet Easterly from said Southwesterly corner; thence Westerly along said Southerl y line, a distance of 20 feet to the point of beginning. Accepted by State of California, May 16, 1941. Copied by Harmon June 6, 1941; compared by Stephens. #1415. 2 BY Hyde 1-27-42 PLATTED ON INDEX MAP NO. PLATTED ON CADASTRAL MAP NO. BY PLATTED ON ASSESSOR'S BOOK NO.40 BY Atkins 12-26-41 CROSS REFERENCED BY L. Willis 6.23-41 CHECKED BY H. M. KIMEAN Recorded in Book 18471 Page 63, Official Records, May 21, 1941. Grantor: Fructuoso De Carvalho Grantee: <u>State of California</u> Nature of Conveyance: Grant Deed Date of Conveyance: April 24, 1941. CSB-1657 CE2155 Consideration: \$10.00 Granted for: Description: Lot 76 of Tract No. 2208, as per map recorded in E-47

153

154

Book 24, pages 19 and 20 of Maps, in the office of the County Recorder of said County; EXCEPTING THEREFROM, that portion thereof condemned in a certain action by the City of Los Angeles, a certified copy of the Final Decree therefor having been recorded in Book 13193, page 390 of Official Records of said County. Accepted by State of California May 13, 1941. Copied by Harmon June 6, 1941; compared by Stephens. #1416 2 BY Hyde 1-27-42 PLATTED ON INDEX MAP NO. PLATTED ON CADASTRAL MAP NO. BY BY Atkins 12-26-41 PLATTED ON ASSESSOR'S BOOK N O. 40 CROSS REFERENCED BY L. Willis 6.23-41 CHECKED BY M. M. MARNE RECORDED IN BOOK 18432 Page 199 Official Records, May 21, 1941 Clara A. Rampley Grantor: •Grantee: State of California Nature of Conveyance: Quit Claim Deed Date of Conveyance: May 8, 1941. C.S.B. - 1657 C.F. 2155 Consideration: \$1.00 Granted for: Description: Lot 97 of Tract No. 2208, as per map recorded in Book 24, pages 19 and 20 of Maps, in the office of the County Recorder of said County. Accepted by State of California May 16, 1941. Copied by Harmon June 6, 1941; compared by Stephens. #1417 2 BY Hyde 1-27-42 PLATTED ON INDEX MAP NO. PLATTED ON CADASTRAL MAP NO. BY BY Atkins 12-26-41 PLATTED ON ASSESSOR'S BOOK NO. 40 CROSS REFERENCED BY L. Willis 6-23.41 CHECKED BY H. M. KIMBALL Recorded in Book 18428 Page 202, Official Records, May 21, 1941. Grantor: Fructuoso De Carvalho State of California Grantee: CSB 1657 Nature of Conveyance: Grant Deed G.F. 2155 Date of Conveyance: April 24, 1941. \$10.00 Consideration: Granted for: Lot 98 of Tract No. 2208, as per map recorded in book 24, pages 19 and 20 of M aps, in the office of the County Recorder of said County. Description: Subject to reservations and restrictions of record. Accepted by State of California May 13, 1941. Copied by Harmon June 6, 1941; compared by Stephens. #1418 2 BY Hyde 1-27-42 PLATTED ON INDEX MAP NO. ВΥ PLATTED ON CADASTRAL MAP NO. BY Atkins 12-26-41 PLATTED ON ASSESSOR'S BOOK NO. 40 CHECKED BY N. M. KIMBALL CROSS REFERENCED BY L. Willis G-23-41

Recorded in Book 18428 Page 201 Official Records, May 21, 1941. Angelo Busco and Emilia Busco Grantor: State of California Grantee: Nature of Conveyance: Grant Deed C.S.B.-1657 C.F. 2136 Date of Conveyance: May 2, 1941 Consideration:\_\_\_\$10.00 Freeway Granted for: Description: Lot 43 of the Cottage Home Tract as per map recorded in Book 59, page 22 of Miscellaneous Records of said County. Subject to an easement for street purposes as described in the decree in Case No. 256421 in the Superior Court, in and for the County of Los Angeles. This coneyance is made for the purpose of a freeway. Accepted by State of California M ay 13, 1941. Copied by Harmon June 6, 1941; compared by Stephens. #1419 Z BY Hyde 1-27-42 PLATTED ON INDEX MAP NO. PLATTED ON CADASTRAL M AP NO. BY PLATTED ON ASSESSOR'S BOOK NO.40 BY AtKins 12-26-11 CROSS REFERENCED BY L.Willis 6.24-41 CHECKED BY M. M. KIMBALL Recorded in Book 18455 Page 103 Official Records, May 21, 1941. Grantor: Antonio Frontino, Adolorata Frontino, Dolorata Frontino State of California Grantee: Nature of Conveyance: Grant Deed C.S. B. 1657 C.F. 5156 Date of Conveyance: April 28, 1941. Consideration: \$10.00 Granted for: Freeway Description: Lot 44 of the Cottage Home Tract, as per map recorded in Book 59, page 22 of Miscellaneous Records of said County. Subject to an easement for street purposes as described in the decree in Case No. 256421 in the Superior Court, in and for the County of Los Angeles. This conveyance is made for the purpose of a freeway. Accepted by State of California May 5, 1941. Copied by Harmon June 6, 1941; compared by Stephens. #1420. 2 BY Hyde 1-27-42 PLATTED ON INDEX MAP NO. PLATTED ON CADASTRAL MAP NO. \* BY PLATTED ON ASSESSOR'S BOOK NO. 40 BY Attins 12-26-41 CROSS REFERENCED BY L.Willis 6.24-41 CHECKED BY N. M. KIMBALL Recorded in Book 18434 Page 186 Official Records, May 21, 1941. Adolorata Frontino and Antonio Frontina. Grantor: State of California. Grantee: Nature of Conveyance: Grant Deed C.S.B.1657 Date of Conveyance: April 28, 1941. Consideration: \$10.00 Granted for: Description: The Westerly 1/2 of Lot 2 in Block 1 of West Depot Tract, as per map recorded in Book 7, page 32 of Miscellaneous Records of said County. Subject to reservations, restrictions and easements Accepted by State of California May 5, 1941.

156

2 BY Hyde 1-27-42 PLATTED ON INDEX MAP NO. PLATTED ON CADASTRAL MAP NO. BY PLATTED ON ASSESSOR'S BOOK NO. 40 BY Atkins 12-26-41 CROSS REFERENCED BY LWING 6-24-4 CHECKED BY M. M. KIMBALL

Copied by Harmon June 6, 1941; compared by Stephens. #1421.

Recorded in Book 18434 Page 190 Official Records, May 22, 1941. Grantors: Henry B. Moreno and Lyla W. Moreno Santa Monica City High School District of Los Angeles Grantees: County Nature of Conveyance: Grant Deed Date of Conveyance: April 7, 1941. \$10.00 Consideration: Granted for: Lot 20 of the Central Addition to Santa Monica, Description: in the City of Santa Monica, County of Los Angeles, State of California, as per map re-corded in Book 3 Pages 176 and 177 Miscellaneous Records of said County. Subject to general and special taxes 1941-42 Subject to the conditions, restrictions, reservations, rights, rights of way and easements of record. Accepted by Santa Monica City High School Board of Education April 14, 1941. #103. Copied by Harmon June 9, 1941; compared by Stephens. PLATTFD ON INDEX MAP NO. SIOK BY L. Willis PLATTED ON CADASTRAL MAP NO. BY BY Min PLATTED ON ASSESSOR'S BOOK N 0. 327 -1-9-42 CHECKED BY M. M. KIMBALL CROSS REFERENCED BY L. Willis 6-24-41 Recorded in Book 18437 Page 171 Official Records, May 20, 1941. Grantors: John E. Greer and Florence V. Greer Santa Monica City High School District of Los Angeles Granteę: County Nature of Conveyance: Grant Deed Date of Conveyance: May 10, 1941. \$**10.0**0 Consideration: Granted for: Lot 21 of Central Addition to Santa Monica, in the city of Santa Monica, County of Los Angeles, State of California, as per map recorded in Book 3 page 176 of Miscellaneous Records of said County. Description:

SUBJECT to the general and special taxes 1941-42. SUBJECT to the conditions, restrictions reserva-tions, rights, rights of way and easements of record. Accepted by Santa Monica City High School Board of Education May 12, 1941. Conied by Harmon June 9, 1941; compared by Stephens. #105. PLATTED ON INDEX MAP NO. 21 95 BY L. Willis PLATTED ON CADASTRAL MAP NO. PLATTED ON ASSESSOR'S BOOK NO. 327

BYNigh

CHECKED BY H. M. KIMBALL

E-47

CROSS REFERENCED BY L.Willis 6-24-41 LUSHARKS,

Recorded in Book 18441 Page 165 Official Records, May 22, 1941. Grantor: Security-First National Bank of Los Angeles Pasadena City High School District of Los Angeles Grantee:

County. Conveyance: Grant Deed Nature of Conveyance: Grant Deed Date of Conveyance: April 21, 1941. Consideration: \$10.00 and other Granted for:

That portion of Lot 14 of the Rancho La Canada, as per map recorded in Book 4, Page 351, Mis-cellaneous Records, in the office of the County Recorder of said County, described as follows: Beginning at the Northeast corner of the land described in Book 994, Page 203 of Deeds,

Records of said County, said corner being described in said deed as being in the center line of Michigan Avenue, distant N.61°23' W. 651.22 feet from the Northeast corner of said Lot 14; N.61°23' W. 651.32 feet from the Northeast corner of said Lot 1 thence from said point of beginning South along the East line of the land described in said deed, 748.70 feet; thence West 493.20 feet to a point in the West line of the land described in the deed recorded in Book 1542, Page 206 of said Deed Re-cords; thence North along said West line 1017.80 feet to a point in the center line of said Michigan Avenue; thence along the center line of said Avenue, South 61°23'East 561.80 feet to the point of beginning. EXCEPT the Westerly 22 feet thereof reserved for highway purposes in the deed from B. Hayman to Harry L. Hayman, recorded

purposes in the deed from B. Hayman to Harry L. Hayman, recorded in Book 6084, Page 107 Of Deeds. SUBJECT TO:

Description:

1. General and Special County and City Taxes for the fiscal year 1941-42.

2. Covenants, conditions, restrictions, reserva-tions, rights, rights of way, easements, and assessments of record, if any. Accepted by Board of Education of the Pasadena City High School District of Los Angeles County, M ay 6, 1941.

Copied by Harmon June 9, 1941; compared by Stephens. #298

51 ok PLATTED ON INDEX MAP NO. BY L. Willis

PLATTED ON CADASTRAL MAP NO. 1868225 BY

BY strandwold 12-24-41 PLATTED ON ASSESSOR'S BOOK NO. 70

CHECKED BY M. M. KIMBALL CROSS REFERENCED BY L. Willis 6.24-41

Recorded in Book 18466 Page 74 Official Records, May 22, 1941. Grantor: Alonzo A. Sherman - A. A. Sherman Grantee: <u>State of California</u> Nature of Conveyance: Quitclaim Deed - Easement

Date of Conveyance: October 14, 1940. B-117-3 \$1.00 Consideration: Highway purposes

Granted for: Description:

CHECKED BY H. M. KINGALLON

The Easterly 20 feet of Lot 121, of Bell Flower Acres, as per map recorded in Book 16, page 136 of Maps, records of said County; excepting therefrom the Easterly 10 feet thereof, conveyed to the County of Los Angeles b y deed recorded Feb. 26, 1932, in Book 11365, page 378, of Official Records,

Records of said County. Accepted by State of California March 20, 1941. Copied by Harmon June 9, 1941; compared by Stephens. #1063. 33 By Booth - 7-14.41 32 PLATTED ON INDEX MAP NO. BY PLATTED ON CADASTRAL MAP NO.

CPOSS PFFFFFMCFD BY

PLATTED ON ASSESSOR'S BOOK NO. 401 or BY Mickey 1-9-42

L. Willis 6. 24.41

Recorded in Book 18478 Page 31 Official Records, May 22, 1941 Lucy Mottet Grantor: State of California Grantee: Nature of Conveyance: Highway Deed C.S.B.117-3 September 16, 1940. Date of Conveyance: Consideration: \$1.00 Public Highway Granted for: The Easterly 20 feet of Lot 121 of Bell Flower Acres, as per map recorded in Book 16, page 136 of M aps, records of said County; FXCEPTING Description: therefrom the Easterly 10 feet thereof, con-veyed to the County of Los Angeles by deed recorded February 26, 1932, in Book 11365, page 378 of Of-ficial Records, records of said County. Accepted by State of California, May 16, 1941. Copied by Harmon June 9, 1941; compared by Stephens. #1064 33 BY Booth - 7- 14-41 PLATTFD ON INDEX MAP NO. BY PLATTED ON CADASTRAL MAP NO. BY Mickey 1-9-42 PLATTED ON ASSESSOR'S BOOK NO. 401 CROSS REFERENCED BY L.Willis 6.24.41 CHECKED BY " KINBALL Recorded in Book 18361 Page 374 Official Records, May 22, 1941. Grantors: William T. Hess and Estella M. Hess Grantee: <u>State of California</u> Nature of Conveyance: Highway Deed Date of Conveyance: September 12, 1940. CSB-117-4 \$1.00 Consideration: Public Highway Granted for: The Westerly 20 feet of Lot 529 of Somerset Acres, Sheet 7, as per map recorded in Book 14, Description: Page 105 of Maps, records of said County; EXCEPTING THEREFROM the Westerly 10 feet thereof, conveyed to the County of Los Angeles by deed recorded in Book 11399, Page 200 of Official Records of said County and by deed recorded in Book 11371, Page 369 of Official Records of said County. Accepted by State of California, March 20, 1941. Copied by Harmon June 9, 1941; compared by Stephens. #1065. 33 BY Booth - 7-14-41 PLATTED ON INDEX MAP NO. PLATTED ON CASASTRAL M AP NO. ! ВΥ BY Mickey 1-9-42 PLATTED ON ASSESSOR'S BOOK N O. 40/ CROSS REFERENCED BY L. Willis 6-25-41 CHECKED BY 8. M. KWIDALL Recorded in Book 18461 Page 85 Official Records, May 22, 1941. Edward Clark Grantors: <u>State of California</u> Grantee: Nature of Conveyance: Highway Deed Date of Conveyance: September 9, 1940. CSB-117-3 \$1.00 Consideration: Public Highway Granted for: The Westerly 20 feet of Lot 488 of Somerset Description: Acres, as per map recorded in Book 14, Page 105 of Maps, records of said County; EXCEPTING

THEREFROM the westerly 10 feet thereof, conveyed to the County of Los Angeles by deed recorded in Book 11448, Page 143 of Official Records, records of said County. Accepted by State of California, May 16, 1941. Copied by Harmon June 9, 1941; compared by Stephens. #1066 PLATTED ON INDEX MAP NO. 33 BY Booth 7-11-41 PLATTED ON CADASTRAL MAP NO. BY 401 PLATTED ON ASSESSOR'S BOOK NO. BY Mickey 1-9-42 CHECKED BY H. M. KIMBALL CROSS REFERENCED BY L Willis 6 25 41 Recorded in Book 18468 Page 89 Official Records, May 22, 1941. Grantors: Barnie C. Ireland and Susie Ireland Grantee: <u>State of California</u> N ature of Conveyance: Highway Deed CSB-117-3 CSB-117-3 Date of Conveyance: October 5, 1940. Consideration: \$1.00 Granted for: Public Highway The Westerly 20 feet of Lot 487 of Somerset Acres, as per map recorded in Book 14, page 105 of M aps, records of said County; EXCEPTING THEREFROM the Description: Westerly 10 feet thereof, conveyed to the County of Los Angeles by deed recorded in Book 10023, page 120 of Official Records, records of said County. Accepted by State of California, March 20, 1941. Copied by Harmon June 9, 1941; compared by Stephens. #1067 BY Booth - 7- 11-41 PLATTED ON INDEX MAP NO. 33 PLATTED ON CADASTRAL MAP NO. BY PLATTED ON ASSESSOR'S BOOK N O. 401 ΒY Mickey 1-9-42 CROSS REFERENCED BY L. Willis 6.25-41 CHECKED BY H. M. KIMBALL Recorded in Book 18463 Page 92 Official Records, May 22, 1941. Grantors: <u>H. A. Corder and Katherine Corder</u> Grantee: <u>State of California</u> Nature of Conveyance: Highway Deed (SB September 23, 1940. (SB·117·4 Date of Conveyance: Consideration: \$1.00 Granted for: Public Highway The Easterly 20 feet of Lot 275 of Bell Flower Acres, as per map recorded in Book 16, page 136 Description: of Maps, records of said County; EXCEPTING THERE-FROM the Easterly 10 feet thereof, conveyed to the County of Los Angeles by deed recorded in Book 11370, page 345, of Official Records, records of said County. Accepted by State\_of California, March 20, 1941. Copied by Harmon June 9, 1941; compared by Stephens. #1068 33 BY Booth . 7. 14. 41 PLATTED ON INDEX BOOK NO. PLATTED ON CADASTRAL BOOK NO. ΒY PLATTED ON ASSESSOR'S BOOK NO. 40/ ΒY Mickey 1-9-42 H. M. KIMBALL CHECKED BY CROSS REFERENCED BY L.Willis G.25.41

159

Recorded in Book 18450 Page 146 Official Records, May 22, 1941. Grantors: M artin G. M cDonald and Guadalupe McDonald Grantee: <u>State of California</u> Nature of Conveyance: Highway Deed CSB-117-3 C.S.B-117-3 October 14, 1940. Date of Conveyance: \$1.00 Consideration: Public Highway The Easterly 20 feet of Lot 240 of Bell Flower Granted for: Description: Acres as per map recorded in Book 16, page 136 of Maps, records of said County; EXCEPTING THEREFROM the Easterly 10 feet thereof, conveyed to the County of Los Angeles by deed recorded in Book 11329, Page 359, of Official Records, records of said County. Accepted by State of California March 20, 1941. Copied by Harmon June 9, 1941; compared by Stephens. #1069 BY Booth - 7-11-41 PLATTED ON INDEX MAP NO. 33 PLATTED ON CADASTRAL MAP NO. BY Mickey 1-9-42 401 ΒY PLATTED ON ASSESSOR'S BOOK NO. CHECKED BY CROSS REFERENCED BY L.Willis 6.25-41 H. M. KIMOMI Recorded in Book 18422 Page 201 Official Records, May 22, 1941. Grantors: Harvey A. Lockhart and Esther Lockhart Grantee: <u>State of California</u> Nature of Conveyance: Highway Deed CSB-117-3 CSB-117-3 Date of Conveyance:September 13, 1940. Consideration: \$1.00 Public Highway The Easterly 20 feet of the Southerly 50 feet of Granted for: Description: Lot 181 of Bell FlowerAcres, as per map recorded in Book 16, page 136 of M aps, records of said County; EXCEPTING THEREFROM the Easter-ly 10 feet thereof, conveyed to the County of Los Angeles by deed recorded in Book 11477, page 62 of Official Records, records of said County. Accepted by State of California May 16, 1941. Copied by Harmon June 9, 1941; compared by Stephen s. **#1070** BY Booth . 1. 11-41 33 . PLATTED ON INDEX MAP NO. PLATTED ON CADASTRAL MAP NO. BY 401 BY Michey 1-9-42 PLATTED ON ASSESSOR'S BOOK NO. CHECKED BY M. M. KIMBALL CROSS REFERENCED BY L. Willis 6-25-41

Recorded in Book 18456 Page 116 Official Records, M ay 22, 1941. Grantor: Harriet A. Jones Grantee: <u>State of California</u> Nature of Conveyance: Highway Deed Date of Conveyance: August 29, 1940. Consideration: \$1.00 Granted for: <u>Public Highway</u> Description: The Easterly 20 feet of the Northerly 50 feet of the Southerly 100 feet of Lot 181 of Bell Flower Acres, as per map recorded in Book 16, Page 136 of M aps, records of said County; EXCEPTING THEREFROM the Easterly 10 feet thereof, conveyed to

the County of Los Angeles by deed recorded in Book 11422, page 226 of Official Records, records of said County. Accepted by State of California, March 20, 1941. Copied by Harmon June 9, 1941; compared by Stephens. #1071 -.33 BY Booth- 7-14.41 33 PLATTED ON INDEX MAP NO. PLATTED ON CADASTRAL MAP NO. BY 401 PLATTED ON ASSESSOR'S BOOK NO. BY Mickey 1-9-42 CHECKED BY H. M. KIMBALL CROSS REFERENCED BY L. WILL'S 71-91 Recorded in Book 18479 Page 16 Official Records, May 22, 1941. Grantors: Roy E. Moore and Irma B. Moore Grantee: <u>State of California</u> Nature of Conveyance: Highway Deed Date of Conveyance: August 21, 1940. C. S. B /17.3 Consideration: \$1.00 Granted for: <u>Public Highway</u> Description: The Easterly 20 feet of the Southerly 50 feet of the Northerly 155 feet of Lot 181 of Bell Flower Acres, as per map recorded in Book 16, page 136 of Maps, records of said County; EXCEPTING THEREFROM the Easterly 10 feet thereof, conveyed to the County of Los Angeles by deed recorded Feb. 26, 1932, in Book 11454, Page 56 of Official Becords, records of said County. of Official Records, records of said County. Accepted by State of California March 20, 1941. Copied by Harmon June 9, 1941; cpmpared by Stephens. #1072 33 BY Booth - 7-14.41 33 PLATTED ON INDEX MAP NO. PLATTED ON CADASTRAL MAP NO. BY PLATTED ON ASSESSOR'S BOOK NO. 401 ΒY Mickey 1-9-42 CROSS REFERENCED BY L. Willis 7-1-41 CHECKED BY S. M. KIMBALL Recorded in Book 18473 Page 57 Official\_Records, M ay 22, 1941. Louis Snyder, Ethyl Snyder, Irving Weisbart and Fan Grantors: Weisbart. State of California Grantee: Nature of Conveyance: Highway Deed Date of Conveyance: M ay 6, 1941. C.S.B.117.3 Consideration: \$1.00 Public Highway The Easterly 20 feet of the Southerly 200 feet of Lot 180 of Bell Flower Acres, as per map recorded Granted for: Description: in Book 16, Page 136 of M aps, records of said County. Accepted by State of California May 14, 1941. Copied by Harmon June 9, 1941; compared by Stephens. #1073 33 33 BY Booth - 7- 14 - 41 PLATTED ON INDEX MAP NO. BY PLATTED ON CADASTRAL MAP NO. BY Mickey 1-9-42 401 PLATTED ON ASSESSOR'S BOOK NO.

CHECKED BY N. M. KIMBALL CROSS REFERENCED BY L. Willis 7-1-4

162

11

Recorded in Book 18474 Page 43\_Official Records, May 22, 1941. John M. Bennett and Sarah Bennett Grantor: Grantee: <u>State of California</u> Nature of Conveyance: Highway Deed Date of Conveyance: <sup>O</sup>ctober 7, 1940. C.S.B.117-3 \$1.00 Consideration: High Burposes The Easterly 20 feet of the Northerly 55 feet of Lot 180 of Bell Flower Acres, as per map recorded Granted for: Description: in Book 16, page 136 of Maps, records of said County. Accepted by State of California, May 16, 1941. Copied by Harmon June 9, 1941; compared by Stephens. #1074. 33 BY Booth - 7-14-41 33 PLATTED ON INDEX MAP NO. PLATTED ON CADASTRAL MAP NO. BY 401 PLATTED ON ASSESSOR'S BOOK NO. BY Mickey 1-9-47. CROSS REFERENCED BY L. Willis 7.1-41 CHECKED BY H. M. KIMBALL Recorded in Book 18423 Page 241 Official Records, May 22, 1941. County of Los Angeles. Grantor: Charles Poblasco and Hedwig Poblasco Grantee: N ature of Conveyance: Grant Deed. Date of Conveyance: July 1, 1940. Consideration: \$400.00 Granted for: Lots 22 and 23, Block 6, Redondo Villa Tract N 0.5, Description: as shown on map recorded in Book 11, page 2 of M aps, records of the County of L os Angeles. SUBJECT TO: 1. Delinquent taxes for the year 1938; 2. All other taxes and assessments, if any; 3. All conditions, restrictions, reservations and rights of way of record, if any; Past and future special assessment 4. levies, if any, for Acquisition and Improvement District No. 28 of the County of Los Angeles, as said lot lies within said district. Copied by Harmon June 9, 1941; compared by Stephens. #1295. PLATTED ON INDEX MAP NO. 2505 BY L. Willis PLATTED ON CADASTRAL MAP NO. ΒY PLATTED ON ASSESSOR'S BOOK NO. BY CHECKED BY H. M. KIMBALL CROSS REFERENCED BY L. Willis 7-1-4/ Recorded in Book 18447 Page 34 Official Records, May 23, 1941. County of Los Angeles. Howard P. Blackwell and Elizabeth Blackwell Grantor: Grantee: Nature of Conveyance: Grant Deed Date of Conveyance: M ay 20, 1941. Consideration: \$1.00. Granted for: Description: That portion of the Southerly 10 feet of Lot E, Tract Number 180, as shown on map recorded in Book 13, page 198 of M aps, records of the County of Los Angeles, which lies between the northerly prolongations of the easterly and westerly lines

of Lot 72, said Tract. Copied by Harmon June 9, 1941; compared by Stephens. #718 70K PLATTED ON INDEX MAP NO. BY L. Willis PLATTED ON CADASTRAL MAP NO. 99B229 BY TOBIAS 12-5-41 PLATTED ON ASSESSOR'S BOOK NO. 333 OK BY Moore 1-13-42 CHECKED BY H. M. KIMBALL CROSS REFERENCED BY L. Willis 7-1-41

Recorded in Book 18415 Page 281 Official Records, May 23, 1941. Dwight F. Nicholson Whittier Union High School District of Los Angeles County. Grantor: Grantee: Nature of Conveyance: Grant Deed Date of Conveyance: April 23, 1941. Consideration: \$10.00 Granted for: Lot 6 of Tract No. 5193, as per map recorded in Book 58, Page 41 of Maps, in the office of the County Recorder of said County. Description:

SUBJECT to tax lien for the fiscal year of 1941-42, and conditions, restrictions, reservations and easements, if any, contained in deeds of record. Accepted by Board of Trustees of Whittier Union High School District of Los Angeles County, April 16, 1941.

Copied by Harmon June 9, 1941; compared by Stephens. #418.

3705 BY L. Willis PLATTED ON INDEX MAP NO. PLATTED ON CADASTRAL MAP NO. BY BY MOORE 1-13-42 PLATTED ON ASSESSOR'S BOOK NO. 345 CROSS REFERENCED B Y L Willis 7.7.4 CHECKED BY N. M. KIMBALL

Recorded in Book 18468 Page 107 Official Records, May 23, 1941. Grantors: Theodore T. Thompson and Mary B. Thompson County of Los Angeles Grantee: Nature of Conveyance: Road Deed Date of Conveyance: March 8, 1941 Consideration: Granted for: <u>Alley</u> Search N o. C. S. M ap N o. Road Dist. N o. 109. The northerly 15 feet of Lots 19, 20 and 21, of the Shultis Tract, as shown on map recorded in Book 13, page 170, of Maps, records of the County Description: of Los Angeles. To be known as ALLEY. Accepted by Board of Supervisors, May 13, 1941, Minute Book No. 268 Page --Form approved by: W. B. McKesson Description approved by: F. W. Haskell, April 4, 1941. Copied by Harmon June 9, 1941; compared by Stephens. #1085. 46 BY Hyde 7-25-41 PLATTED ON INDEX MAP NO. PLATTED ON CADASTRAL MAP NO. BY BY Atkins 2-2-42 PLATTED ON ASSESSOR'S BOOK NO.782 L.Willis 7.24-41 CHECKED BY M. M. KIMBALI CROSS REFERENCED BY

164

Recorded in Book 18476 Page 50 Official Records, May 23, 1941. Baldwin Park County Water District Grantor: Grantee: <u>County of Los Angeles</u> Nature of onveyance: Easement - Road Deed. Date of Conveyance: Feb. 14, 1941. Consideration: Alley Granted for: Search No. 98 - 2 C. S. Map No. Road Dist. No. 109 The northerly 15 feet of Lot 21 of the <sup>S</sup>hultis Tract, as shown on map recorded in Book 13, page 170, of Maps, records of the County of Los Angeles. Description: Also that portion of Lot 22, said tract, within the following described boundaries: Beginning at the Northwesterly corner of said last mentioned lot; thence southerly along the westerly line of said last mentioned lot a distance of 15 feet; thence easterly, parallel with the northerly line of said last mentioned lot a distance of 10.05 feet; thence northeasterly in a direct line 21.15 feet to the northeasterly corner of said last mentioned lot; thence westerly in a direct line to the point of beginning. Excepting therefrom that portion thereof within the easterly 2 feet of said Lot 22. To be known as ALLEY. Accepted by Board of Supervisors, May 13, 1941, Minute Book No. 268, Page --W. B. M cKesson Form approved by: Description approved by: F. W. Haskell, April 4, 1941. Copied by Harmon June 9, 1941; compared by Stephens. #1086. 46 BY Hyde 7-25-41 PLATTED ON INDEX M AP NO. PLATTED ON CADASTRAL MAP NO. ΒY BY Atkins 2-2-12 PLATTED ON ASSESSORS BOOK N 0. 782 CROSS REFERENCED BY 7.24.41 L. Willis CHECKED BY H. M. KIMBALL Recorded in Book 18403 Page 198 Official Records, May 23, 1941. Duane J. Shultis and Eugenia F. Shultis Grantor: County of Los Angeles Grantee: Nature of Conveyance: Road Deed Date of Conveyance: March 28, 1940. Consideration: Granted for: Alley  $S_{earch N}$  o. 98 - 3 C. S. Map N o. Road Dist. No. 109 That portion of the easterly 2 feet of Lot 22 Description: of the Shultis Tract, as shown on map recorded in Book 13, page 170, of Maps, records of the County of Los Angeles, which lies westerly of the following described line: Beginning at the northeasterly corner of said lot; thence southwesterly in a direct line to a point in the southerly line of the northerly 15 feet of said lot that is easterly thereon 10.05 feet from the westerly line of said lot. To be known as ALLEY. Accepted by Board of Supervisors, May 13, 1941. Minute Book No. 268, Page --Form approved by: W. B. McKesson Description approved by: F. W. Haskell, April 4, 1941.

Copied by Harmon June 9, 1941; compared by Stephens. #1087 46 BY Hyde 7-25-41 PLATTED ON INDEX MAP NO. BY PLATTED ON CADASTRAL MAP NO. BY Atkins 2-2-12 PLATTED ON ASSESSOR'S BOOK NO. 782 H. M. KIMBALL CROSS REFERENCED BY L Willis 7-24-41 CHECKED BY Recorded in Book 18406 Page 353 Official Records, May 23, 1941. Grantor: Charles Arthur Hurd County of Los Angeles Grantee: Nature of Conveyance: Road Deed C.S.8/68 March 20, 1941. Date of Conveyance: Consideration: Granted for: ELIZABETH LAKE-PINE CAN YON ROAD Search No. 7 - 1 C. S. Map No. 8168-1 Road Dist. No. 5. That portion of Lot 132, Tract No. 8546, as shown on map recorded in Book 105, pages 51 et seq., Description: of Maps, in the office of the Recorder of the County of Los Angeles, which lies southwesterly of the following described line: Beginning at a point in the southwesterly line of said lot that is North 57°20'30" W. thereon 49.33 feet from the angle point in said southwesterly line; thence S. 62°40'40" E. 146.71 feet to a point in said southwesterly line that is South 65°22'20" East thereon 97.66 feet from said angle point. To be known as ELIZABETH LAKE-PINE CANYON ROAD. Accepted by Board of Supe visors, May 13, 1941. Min ute Book #268 Page --Form approved by: W. B. McKesson Description approved by: F. S. Dodds, May 5, 1941. Copied by Harmon June 9, 1941; compared by Stephens. *#*1089 BY Green 3.24.42 72 PLATTED ON INDEX MAP NO. PLATTED ON CADASTRAL MAP NO. BY BY Strandwold 3-19-42 PLATTED ON ASSESSOR'S BOOK NO. 767 CROSS REFERENCED BY L. Willis 7.25.41 CHECKED BY N. M. KIMBALL Recorded in Book 18439 Page 178 Official Records, May 23, 1941. Grantor: Louise M. Ferguson Grantee: <u>County of Los Angeles</u> Nature of Conveyance: Road Deed Date of Conveyance: Feb. 4, 1941. CSB-1629 Consideration: COMPLETE AS TO SIGNATURES Granted for: <u>IMPERIAL HIGHWAY</u> Search No. 9 -5 C. S. Map No. Road Dist. No. 403 The southerly 20 feet of the northerly 50 feet of the east half of the east half of the northeast quarter of  $S_{e}$ ction 11, Township 3 South, Range 14 Description: West, S.B.M. To be known as IMPERIAL HIGHWAY. Accepted by Board of Supervisors May 13, 1941. Min. Book #268, Page --Form approved by: W. B. McKesson.

Description approved by: F. S. Dodds, May 5, 1941. Copied by Harmon June 9, 1941; compared by Stephens. #1090. 26 BY Hyde 12-2-41 PLATTED ON INDEX MAP NO. PLATTED ON CADASTRAL MAP NO. BY BY, Kein Ball 3-4-42 PLATTED ON ASSESSOR'S BOOK NO.770 CROSS REFERENCED BY L. Willis 7-25-41 Recorded in Book 18480 Page 55, Official Records, May 23, 1941. John Mertens Grantor: Grantee: <u>County of Los Angeles</u> Nature of Conveyance: Road Deed Date of Conveyance: Feb. 10, 1941. C5B-1629 Consideration: IMPERIAL HIGHWAY Granted for: Search No. 9 -4 C. S. Map No. Road Dist. No. 403 The Southerly 20 feet of the northerly 50 feet Description: of the West half of the east half of the northeast quarter of Section 11, Township 3 South, <sup>R</sup>ange 14 West S.B.M. To be known as Imperial <sup>H</sup>ighway. Accepted by <sup>B</sup>oard of Supervisors <sup>M</sup>ay 13, 1941. Minute Book No. 268, Page --Form approved by: W. B. McKesson Descritpion approved by: F. S. Dodds, M ay 5, 1941. Copied by Harmon June 9, 1941; compared by Stephens. #1091. 26 BY Hyde 12-2-41 PLATTED ON INDEX MAP NO. PLATTED ON CADASTRAL MAP NO. BY BY Kunball 3-4-42 PLATTED ON ASSESSOR'S BOOK NO.770 CHECKED BY H. M. KIMBALL CROSS REFERENCED BY L. Willis 7-25-41 Recorded in Book 18438 Page 174, Official Records, M ay 23, 1941. Nellie P. Smith; Florence Ruth Smith Gillingham; Thora A. Pursche Grantors: Grantee: <u>County of Los Angeles</u> Nature of onveyance: Road Deed Date of Conveyance: Feb. 17, 1941. CSB-1629 Consideration: IMPERIAL HIGHWAY Granted for: Search No. 9 -3 C. S. Map No. Road Dist. #403 The southerly 20 feet of the northerly 50 feet Description: of that portion of the northwest quarter of the northwest quarter of Section 11, Township 3 South, S.B.M., which lies easterly of the City of Range 14 West, S.B.M., which lies easterly Inglewood, as same existed on May 20, 1940. To be known as IMPERIAL HIGHWAY. Accepted by Board of Supervisors May 13, 1941. Minutes Book No. 268, Page --Form approved by W. B. M cKesson Description approved by F. S. Dodds, May 5, 1941. Copied by Harmon June 9, 1941; compared by Stephens. #1092.

166

PLATTED ON INDEX MAP NO. 25 BY Green 2.20.42 PLATTED ON CADASTRAL M AP NO. ΒY BY Kin ball 3-4-42 PLATTED ON ASSESSOR'S BOOK NO. 770 CROSS REFERENCED BY L. Willis 7-25-41 CHECKED BY A. M. KINBMI Recorded in Book 18415 Page 273 Official Records, May 23, 1941. Marie Lindsay Grantor: Housing Authority of the City of Los Angeles. Grantee: Nature of Conveyance: Warranty Deed. Date of Conveyance: May 19, 1941. Consideration: \$1850.00 Granted for: Lots 18 and 19 in Block "G" of Furlong Home Tract, in the City of Los Angèles, as per map recorded in Book 6 Page 116 of Maps in the office of the County Recorder of said County; Description: together with all improvements, hereditaments and appurtenances thereunto belonging, free and clear of all liens (except liens for current taxes and assessments), easements, restrictions, delinquent taxes and assessments, leases and encumbrances of any kind, existing or inchoate, and together with any and all right, title and interest of party of the first part in and to any streets or alleys adjoining or abutting upon said property. Accepted by Housing Authority May 21, 1941. Copied by Harmon June 9, 1941; compared by Stephens. #3. PLATTED ON INDEX MAP NO. 725 BY L.Willis PLATTED ON CADASTRAL MAP NO. 109B 2/3 BY PLATTED ON ASSESSOR'S BOOK NO. BY CHECKED BY CROSS REFERENCED BY L. Willis G-25-41 Recorded in Book 18416 Page 321 Official Records, May 24, 1941. Grantors: Alex Schmakoff and Anna Schmakoff Grantee: Housing Authority of the City of Los Angeles, California Nature of Conveyance: Warranty Deed Date of Conveyance: May 3, 1941. Consideration: \$1,000.00 Granted for: Lot 7 of Peck's Subdivision of Block 48 of San Description: Pedro, in the City of L os Angeles, County of Los Angeles, State of California, as per map recorded in Book 18, Page 31 of Miscellaneous Records in the office of the County Recorder of said County; together with all improvements, hereditaments and appurtenances thereunto belonging, free and clear of all liens (except liens for current taxes and assessments), easement (except an easement for street purposes over the Northerly 5 feet of said property, as condemned for the widening of First Street. by final decree E-47

167

of condemnation entered in Case No. 226,185, Superior Court; a certified copy thereof being recorded in Book 8175 Page 185 in the office of the County Recorder of Los Angeles County), restrictions, delinquent taxes and assessm ents, leases and encumbrances of any kind, existing or inchoate, and together with any and all right, title and interest of the First Parties in and to any streets or alleys adjoining or abutting upon said property. Accepted by Housing Authority May 15, 1941. Covied by Harmon June 10, 1941; compared by Stephens. #11 29 \*\* BY L.Willis PLATTFD ON INDEX MAP NO. PLATTED ON CADASTRAL MAP NO. BY BY Mickey 2-6-42 291 PLATTED ON ASSESSOR'S BOOK NO. CROSS REFERENCED BY L. Willis G-26-41 CHECKED BY H. M. KIME Recorded in Book 18477 Page 81 Official Records, May24, 1941. Los Angeles City School District of Los Angeles Grantor: County, by Board of Education of the City of Los Angeles. Los Angeles City High School District of Los Grantee: Angeles County. Nature of Conveyance: Corporation Grant Deed Date of Conveyance: M ay 22, 1941. Consideration: \$**10.0**0 102 Granted for: The Westerly 485 feet of Lot 2 of Tract No.11432, Description: as per map recorded in Book 224, Page 34 of Maps, Records of Los Angeles County. Accepted by Board of Education of Los Angeles City High School District, May 22, 1941. Copied by Harmon June 10, 1941; compared by Stephen s. #957 BY L. Willis PLATTED ON INDEX MAP NO. 52 94 PLATTED ON CADASTRAL MAP NO. BY BY Kimball 2-17-42 PLATTED ON ASSESSOR'S BOOK NO. 687 CHECKED BY Kimbal CPOSS REFERENCED BY L. Willis 6.26-41 Recorded in Book 18412 Page 281 Official Records, M ay 24, 1941. County of Los Angeles. Grantor: Grantee: ALEA MAR Nature of Conveyance: Grant Deeu Conveyance: May 20, 1941. Consideration: \$755.00 Granted for: The east 50 feet of Lots 23 and 25, Darracotts Description: Subdivision of the east 10.57 acres of Lot 38, Watts Subdivision of a part of the Rancho San Rafael, as shown on map recorded in Book 14, page 99, Miscellaneous Records, in the office of the Recorder of the County of Los Angeles. Subject to: Conditions, restrictions, reservations, 1. and rights of way of record, if any, General and special City and County taxes, 2. if any.

Copied by Harmon June 10, 1941; compared by Stephens. #1209 4100 PLATTED ON INDEX MAP NO. BY L. Willis PLATTED ON CADASTRAL MAP NO. BY BY Atkins 3-31-42 PLATTED ON ASSESSOR'S BOOK NO. /77 CROSS REFERENCED BY L. Willis 6.26.41 CHECKED BY H. M. MMBALL

Recorded in Book 18461 Page 121 Official Records, May 24, 1941. John Baima and Angelina Baima Grantors: State of California Grantee: Nature of Conveyance: Grant Deed Date of Conveyance: May 5, 1941. CSB-1657 Consideration: \$10.00 Granted for: Description:

That portion of Lot 7 of the Solano Tract, as per map recorded in Book 439, pages 11 and 12, of Deeds, in the office of the County Recorder of said County, described as follows:

Beginning at the Southwesterly corner of said Lot; thence Northerly along the Westerly line of said Lot to the Northwesterly corner thereof; thence Southeasterly in a direct line to a point on the Southerly line of said Lot, distant thereon, ll feet Easterly from said southwesterly corner; thence Westerly along said Southerly line, a distance of 11 feet to the point of beginning.

Accepted by State of California M ay 16, 1941. Copied by Harmon June 10, 1 41; compared by Stephens. #1284.

PLATTED ON INDEX MAP NO.

PLATTED ON CADASTRAL MAP NO.

ΒY

2 BY Hyde 1-27-42

BY Attins 12-26-11

PLATTED ON ASSESSOR'S BOOK NO. 40

CHECKED BY H. M. KIMBALI CROSS REFERENCED BY L. Willis 6-26-41

Recorded in Book 17133 Page 352 Official Records, Jan. 9, 1940. Grace M . Leinen Grantors: Enterprise School District Grantee: Nature of Conveyance: Grant Deed C.S. B-1942 Date of Conveyance: Nov. 30, 1939. Consideration: \$10.00 Granted for: The Westerly 379.69 feet of the North one-half of the South two acres of Lot 39, Gardena Heights Tract, in the County of Los Angeles, State of California, as per Map recorded in Book 11, Page 164 of Maps, in the office of the County Recorder of said County. Description: RESERVING therefrom an easement for water pipes over said land. Taxes for the fiscal year 1939-40 second install-SUBJECT TO: l.

ment.

2. Conditions, Restrictions, reservations, rights, rights of way and easements now of record, if any. Accepted by: Governing Board of Enterprise School District. 12/26/39. Copied by Harmon June 11, 1941; compared by Stephens. #258.

PLATTED ON INDEX MAP NO. 26 or-BY L. Willis PLATTED ON CADASTRAL MAP N O. BY 2120 BY Michey 108028 PLATTED ON ASSESSOR'S BOOK NO. 470 CHECKED BY H. M. KIMBALL CROSS REFERENCED BY L. Willis 6-26-41 E-47

Recorded in Book 18421 Page 270 Official Records, May 26, 1941. Grantor: Sarah E. Doherty Grantee: <u>Housing Authority of the City of Los Angeles.</u> Nature of Conveyance: Warranty Deed Date of Conveyance: M ay 5, 1941. Consideration: \$950.00 Granted for: Let 25 of Peck's Subdivision of Block 48 of San Description: Podro, in the City of L os Angeles, County of Los Angeles, State of California, as per map Recorded in Pook 18, Page 31 of Miscellaneous Records in the office of the County Recorder of said County, together with all improvements, hereditaments and appurtenances thereunto belonging, free and clear of all liens (except liens) for current taxes and assessments), easements (except an ease-ment over any portion of said lot within the lines of Second Street, as now established), restrictions, delinquent taxes and assessments, leases and encumbrances of any kind, existing or inchoate, and together with any and all right, title and interest of the First Party in and to any streets or

Accepted by Housing Authority, May 15, 1941. Copied by Harmon June 11, 1941; compared by Stephens. PLATTED ON INDEX MAP NO. 29 Stephens BY L. Willis

alleys adjoining or abutting upon said property.

PLATTED ON CADASTRAL MAP NO. PLATTED ON ASSESSORS BOOK NO.291

BY Mickey 2-6-42 BY Attems 1-15-42

#2.

Recorded in Book 18443 Page 187 Official Records, May 26, 1941 Grantor: Los Angeles County Flood Control District Grantee: <u>United States of America</u> Nature of Conveyance: Warranty Deed

Nature of Conveyance: Warranty Deed Date of Conveyance: April 8, 1941. CF.2080 Consideration : \$10,066.10 Granted for: Description: That certain parcel of land in Blo

Description: That certain parcel of land in Block 41 of the Maclay Rancho Fx Mission of San Fornando, as shown on a map recorded in Book 37. pages 5 to 1 6, inclusive, of Miscellaneous Pecords of Los Angeles County, described in a deed to Cecil V. Brink et ux., recorded in Book 14066, page 260, of Official Records of said county.

Excepting therefrom those portions thereof described in Parcel 1 of a deed to the City of Los Angeles, recorded in Book 15097, page 105, of Official Records of said county, and in a deed to James H. Doolittle et ux., recorded in Book 15217, page 134, of Official Records of said county; and that portion thereof within the following described boundaries:

Beginning at a point in the centerline of Kagel Canyon Street, 60 feet vide, formerly Tejunga Avenue, as shown on said map, distant N. 48°45'05" F. thereon 149.25 feet from the centerline of Gladstone Avenue, 60 feet wide, formerly Tenth Street, as shown on said map; thence S. 83°48'1 4" F. 181.37 feet; thence S. 26°28'27" W. 201.53 feet; thence S. 48°45'05" W. 85.00 feet to a point in said centerline of Gladstone Avenue, distant S. 41°21'55" E. thereon 210.00 feet from said centerline of Kagel Canyon Street; thence northwesterly along said centerline of Gladstone Avenue and northeasterly along said centerline of Kagel Canyon Street to the point of beginning; and also that portion thereof within a strip of land 200 feet wide, 100 feet on each side of the following described centerline:

Beginning at a point in the centerline of Fenton Avenue, 60 feet wide, formerly Eleventh Street, as shown on said map, distant thereon N. 41°19'25" W. 313.28 feet from the established centerline of Foothill Boulevard (formerly Osborne Avenue), 80 feet wide, said established centerline being a line parallel with and 50 feet southeasterly, measured at right angles, from the northwesterly line of Osborne Avenue, as same is shown on a map of Tract No. 8658, recorded in Book 114, pages 5 and 6, of Maps, records of said county; thence N. 83° 48' 14" W. 1533.81 feet, more or less, to a point in the centerline of said Kazel Canyon Street, as same is now established 60 feet wide along the southeasterly boundary line of Block 40 in said Maclay Bancho ex Mission of San Fernando, which point is N. 48°45'05" E. 235.0 feet, measured along said last mentioned centerline of Kagel Canyon Street, from an old 2-inch by 2-inch stake set for the intersection of said last mentioned centerline of Kagel Canyon Street with the centerline of said Gladstone Avenue, as same is now established 60 feet wide, along the southwesterly boundary line of said Block 40, said last mentioned point being also S. 48°45'05" W. 1035. 84 feet, more or less, measured along said centerline of Kagel Canyon Street, from a 1-inch pipe set for the intersection of said centerline of kagel Canyon Street with the centerline of said centerline of Kagel Canyon Street with the centerline of said centerline of kagel Canyon

The sidelines of the last above described strip of land 200 feet wide, are to be prolonged or shortened so as to terminate northwesterly in said last mentioned centerline of Kagel Canyon Street.

The area of the above described parcel of land, exclusive of the exceptions and exclusive of any portions thereof within public streets, is 6.58 acres of land, more or less. Except the waters of the Los Angeles River and its

branches owned by the City of Los Angeles.

SUBJECT to a permanent easement for slopes, for cuts, and/or fills as granted to the City of Los Angeles by deed dated March 4, 1937, and recorded in Book 15097, Page 105, of Official Records of said county.

ALSO SUBJECT to the right of C. E. Downs to operate a two-inch gas main as provided in an Interlocutory Judgment, entered July 31, 1931, in Book 1018, page 147, of Judgments, Records of said county.

TOGETHER with all and singular the tenements, hereditaments and appurtenances thereunto belonging, or in any wise appertaining, and the reversion and remainder and remainders, rents, issues and profits thereof.

BY

Copied by Harmon June 11, 1941; compared by Stephens. #978.

PLATTED ON INDEX MAP NO. 53 CF BY L. Willis

PLATTED ON CADASTRAL M AP NO.

PLATTED ON ASSESSOR'S BOOK NO. 285 BY  $\mathcal{GWA}$  2-20-42

CHECKED BY M. M. KIMBALL CROSS REFERENCED BY L. Willis 6-26-41

Plaintiff,

Recorded in Book 18461 Page 110 Official Records, M ay 26, 1941. THE HOUSING AUTHORITY OF THE COUNTY OF LOS ANGELES, a public Body, corporate and politic, No. 450-912

FINAL JUDGMENT

VS. MARTIN MEDINA, et al, Defendants. NOW, THEREFORE, IT IS ORDERED, ADJUDGED AND DECREED that the real property hereinabove referred to and described as Parcel N<sub>0</sub>. 123, in the complaint of the plaintiff on file herein and in the Interlocutory Judgm ent herein referred to, be and the same is hereby condemned as prayed, and the plaintiff THE HOUSING AUTHORITY OF THE COUNTY OF LOS ANGELES does take and acquire the fee title in and to said parcel of land, described in the complaint on file herein.

Said parcel of land is more particularly described as follows, to wit:

PARCEL NO. 123: (Lot 181) of Tract No. 4824, in the County of Los Angeles, State of California, by Order of Court 3-5-42 J.B/152-389 of Maps in the office of the County

Recorder. DATED this 15th day of M ay, 1941.

RHODES

JUDGE OF THE SUPERIOR COURT Copied by Harmon June 11, 1941; compared by Stephens. #1092 PLATTED ON INDEX MAP NO. 36 ° BY L. Willis PLATTED ON CADASTRAL MAP NO. ''ZG BZ37 BY Delancey 9-8-41 PLATTED ON ASSESSOR'S BOOK NO. BY CHECKED BY H. M. NEWGALL CROSS REFERENCED BY L. Willis 6-26-41

Recorded in Book 18426 Page 234 Official Records, May 27, 1941 Grantor: Bank of American National Trust and Savings Association.

Grantee: <u>State of California</u>

Nature of Conveyance: Quitclaim Deed (Corporation) Date of Conveyance: May 24, 1941. Consideration: \$1.00 Granted for:

Description: <u>PARCEL 1:</u> Those portions of Lots 13 and 15 of Baldy View Drive and of Arroyo Avenue, of Tract No. 10330 (shown on map thereof recorded in Book 161 at pages 22 to 31 inclusive, of Maps, in the office of the County Recorder of said Los Angeles County) bounded and described as follows: Beginning at the intersection of the easter-

ly line of said Lot 15 with the northerly line of State Freeway, 100 feet wide, described in Parcel 1 of deed to the State of California, recorded in Books 11401 and 11424 at pages 95 and 45 respectively, of Official Records, in the office of said County Recorder, which point of intersection is distant along the easterly line of said Tract No. 10330, S. 209 14'55"E., 1303.50 feet from a 4" x 4" concrete monum ent marking the northeasterly corner of Lot 14 of said Tract No. 10330; thence from said point of beginning, along the northerly and northeasterly line of said State Freeway, the following courses, curve and distances: Westerly from a tangent which bears N. 87° 12' 37" W., along a curve, concave Northerly, having a radius of 1450 feet; thence tangent to said curve, N.57° 33'05" W., 956.52 feet; thence tangent to said curve, N.57° 33'05" W., 956.52 feet; thence leaving said northerly line, Northerly and tangent to the last described course, along a curve, concave Easterly, having a radius of 32.80 feet, an arc distance of 71.11 feet to the point of tangency thereof with a line parallel with and distant 20.00 feet Northwesterly, measured at right angles, from that certain portion of the northwesterly line of said Lot 13 shown on map of said Tract No. 10330 as having a length of 685.00 feet; thence along said parallel line, N.66°39'25" E., 75.09 feet; thence Southerly and tangent to said parallel line, along a curve, concave Easterly, having a radius of 40.00 feet, through an angle of 128°35'58", an arc distance of 89.78 feet; thence tangent to said curve, S.61°56'33" E., 473.37 feet; thence S. 54°02'15" E., 335.00 feet; thence S. 58°19'05" E., 200.00 feet; thence Easterly and tangent to the last described course, along a curve, concave Northerly, having a radius of 1219.00 feet, through an angle of 28°14'53", an arc distance of 600.99 feet to a point in the easterly line of said Lot 15, distant thereon, N. 20°14'55" W., 52.78 feet of said Lot 15, distant thereon, N. 20°14'55" W., 52.78 feet from the said point of beginning; thence along said easterly line, S.20°14'55" E., 52.78 feet to the point of beginning. PARCEL 2:

That portion of Lot 12 of said Tract N o. 10330 and that vacated portion of Arroyo Avenue shown on said map, described as follows:

Beginning at a point in the southeasterly line of said lot, distant thereon S.66°39'25" W., 514.00 feet from the most easterly corner of said lot; thence along the northeasterly line of that portion of said Lot 12 described in deed to Walter S. Gates and wife, recorded in Book 15726 at page 316 of said Official Records, N.23°20'35" W., 229.01 feet to a point in the north line of said lot; thence along said north line, N. 89°19' 40" W., 342.35 feet; thence S. 59°28'29" F., 480.82 feet to a line parallel with and distant 20.00 feet southeasterly, measured at right angles, from the said southeasterly line of Lot 12; thence along said parallel line, N. 66°39'25" E., 29.20 feet to the intersection thereof with the Southeasterly prolongation of said northeasterly line so described in said last mentioned deed; thence along said prolonged line, N. 23°20'35" W., 20.00 feet to the point of beginning.

This quitclaim is made subject to all matters of record, and is limited by, and shall not exceed, the right, title and/or interest of the undersigned herein, in and to the real property herein described.

Accepted by State of California, May 26, 1941.

Copied by Harmon June 12, 1941; compared by Stephens. #1101

PLATTED ON INDEX MAP NO.

48 ° BY Green 11-23-42

PLATTED ON CADASTRAL MAP NO.

BY

385°\* BY Mickey 1-15-42 PLATTED ON ASSESSOR'S BOOK NO.

CHECKED BY H. M. KIMBALL CROSS REFERENCED BY Breese 1-12-44

Recorded in Book 18392 Page 363 Official Records, May 27, 1941. Grantors: Edward H. Walters, Esther C. Walters, Edna E. Andres. <u>State of California</u> Grantee: C. S. B. 596 Nature of Conveyance: Date of <sup>C</sup>onveyance: M Grant Deed May 12, 1941. C.S.B. 1786-3 Consideration: \$10.00 Freeway Granted for: Description:

That portion of Lot 8 in Block 27 of Phillips Tract (Shown on map thereof recorded in Book 9 at pages PARCEL 1: 3 and 4 of Miscellaneous Records, in the office of the County Recorder of said Los Angeles County) in-

cluded within a strip of land 57 feet wide, the south line of which is coincident with the north line of that certain portion of said Lot 8 described in deed to the State of California recorded in Book 12068 at page 175 of Official Records of said County (said north line being also the north line of

Arroyo Avenue, 100 feet wide, as shown on County Surveyor's Map No. B-596 on file in the office of the County Surveyor of said County). Also all right, title and interest in and to that portion of said Lot 8 described in said deed to the State of California. PARCEL 2:

A strip of land 150 feet wide, being the East 150 feet of said Lot 8. EXCEPTING THEREFROM that portion thereof lying south of the north line of the 57-foot strip of land described in Parcel 1 above.

PARCEL 3:

That portion of said Lot 8 described as follows: Beginning at the point of intersection of the west line of said East 150 feet of said lot with the north line of said 57-foot strip of land; thence Westerly along said north line, 45 feet; thence Northeasterly in a direct line to a point on said west line, distant northerly thereon, 45 feet from said point of intersection; thence Southerly along said west line, 45 feet to said point of intersection. Also for the consideration named above, the undersigned

hereby grant to the State of  $C_a$ lifornia the privilege and right to extend and maintain drainage structures, 1 to 1 excavation slopes and 1-1/2 to 1 embankment slopes upon said Lot 8, beyond the limits of the above described portions thereof, where required for the construction and maintenance of roadbeds occupying the whole of said portions; also the privilege and right to plant and maintain grass, plants and/or trees on said slopes for the protection and beautification of same.

This conveyance is made for the purposes of a freeway and adjacent service roads, and also for the consideration named above, the grantors hereby grant to the grantee all rights of ingress to or egress from Grantors' remaining property, to or from said freeway, provided, however, that such remaining property of the grantors shall abut upon and have access to said service roads which will be connected with said freeway only at such points as may be established by public authority. Accepted by State of California May 20, 1941. Copied by Harmon June 12, 1941; compared by Stephens. #1414.

PLATTED ON INDEX MAP NO. 47 47 BY EL Stimple 9-19-41 PLATTED ON CADASTRAL MAP NO. BY PLATTED ON ASSESSOR'S BOOK NO.415

BY Allins 1-29-12

CHECKED BY K. M. KIMBALI CROSS REFERENCED BY L. Willis 6-26-41

Recorded in Book 18476 Page 93 Official Records, May 27, 1941. Grantors: John W. Dotts and Lela M. Dotts State of California Conveyance: Grant Deed C.S.B-1786-3 Grantee: Nature of Conveyance: Grant Deed Date of Conveyance: May 14, 1941. \$10.00 Consideration: Freeway Granted for: Those portions of Lots 5 and 6 in Block 25 of Phillips Tract (shown on map thereof recorded in Book 9 at pages 3 and 4 of Miscellaneous Records Description: of said County) described in deed to Frank A. Robinson and wife, recorded in Book 14290 at page 222 of Official Records of said County, described as a

whole as follows:

Beginning at the intersection of the west line of

said portion of Lot 5 described in above mentioned deed with the north line of those certain portions of said lots described in deed from Robert P. Miller, et al, to the State of California, recorded in Book 11421 at page 126 of said Official Records (said north line being also the north line of Garvey Avenue, 100 feet wide, as shown on County Surveyor's Map No. B-596, on file in the office of the County Surveyor of said County); thence from said point of intersection, along said north line of Garvey Avenue, S.89°19'40" E., to a point distant thereon 539.72 feet from the intersection thereof with the east line of Barranca Street, 66 feet wide, described in deed to the County of Los Angeles and recorded in Book 766 at page 243 of Deeds, records of said County, said point being hereinafter referred to as "Point A"; thence continuing along said north line, S.89°19'40" E., to the east line of the west one-half of said Lot 6; thence Northerly along said east line to the intersection thereof with a line parallel with and distant 57 feet, measured at right angles, from said north line; thence along said north line, N. 89°19'40" W., to a line perpendicular to said north line and drawn through said "Point A"; thence tangent to said north line, along a curve, concave Northerly, having a radius of 779 feet, through an angle of 17°02'00", an arc distance of 231.59 feet; thence tangent to said curve, N.72° 17'40" W., 0.69 feet to the intersection thereof with the said west line of said portion of Lot 5 so described in said deed to Frank A. Robinson and wife; thence along said west line, S.11°12'50" E., 93.38 feet to the point of beginning.

ALSO for the consideration named above, the undersigned hereby grant to the State of California, the privilege and right to extend and maintain drainage structures, 1 to 1 excavation slopes and 1-1/2 to 1 embankment slopes, upon said portions of lots 5 and 6 so described in said deed to Frank A. Robinson and wife, beyond the limits of the above described portions thereof, where required for the construction and maintenance of roadbeds occupying the full width of same; also the privilege and right to plant and maintain grass, plants and/or trees on said slopes for the protection and beautification of same.

This conveyance is made for purposes of a freeway and adjacent outer highway and, for the considerations named above, the grantors hereby grant to the grantee all rights of ingress to or egress from the remaining portions of said lots to or from said freeway, provided, however, that such remaining portions of said lots shall abut upon and have access to said outer highway which will be connected with said freeway only at such points as may be established by public authority. Accepted by State of  $C_{a}$  lifornia May 19, 1941.

Copied by Harmon June 12, 1941; compared by Stephens. #1415

PLATTED ON INDEX MAP NO. 47 47 BY EL Stimple 9-1941

PLATTED ON CADASTRAL MAP NO.

BY

CROSS REFERENCED BY L.Willis G-26-41

PLATTED ON ASSESSOR'S BOOK NO.415

BY Atkins 1-29-12

CHECKED BY H. M. KIMBALL

Recorded in Book 18330 Page 264 Official Records, May 27, 1941. Grantor: Alvie T. Johnson CSB-117.3 Grantee: State of California CSB-117.3 Nature of Conveyance: Grant Deed Date of onveyance: September 14, 1940. Consideration: \$1.00

176

Public Highway Granted for: The Easterly 20 feet of the Northerly 50 feet of Description: the Southerly 150 feet of Lot 181 of Bell Flower

acres, as per map recorded in Book 16, page 136, of Maps, records of said County; EXCEPTING THERE-FROM the Easterly 10 feet thereof, conveyed to the County of Los Angeles by deed recorded Feb. 26, 1932 in Book 11350, page 369 of Official Records, records of said County.

It is mutually understood and agreed that in consideration of the donation of the above described land in the right-of-way area the State of California will, when improvements are constructed install standard curbs, a 24-inch standard gutter adjacent to said curb, and a standard concrete In the event that the State is not able to comply sidewalk. with the above and has not awarded a contract for the improve ment of Bellflower Boulevard as outlines above, before January 1, 1942, the State will vacate the above mentioned rightof-way area. Accepted by State\_of California, May 16, 1941. Copied by Harmon June 12, 1941; compared by Stephens. #1418 PLATTED ON INDEX MAP NO. 33 33 BY Booth . 7-14-41 PLATTED ON CADASTRAL MAP NO. BY PLATTED ON ASSESSOR'S BOOK NO. 40/ BY Michey 1-9-42 CROSS REFERENCED BY L. Willis 6-26-41

CHECKED BY H. M. KIMBALL

Recorded in Book 18403 Page 234 Official Records, May 27, 1941. Grantor: Helen G. Caplinger Grantee: <u>State of California</u> Nature of Conveyance: Highway Deed CSB-117-3 Date of Conveyance: August 26, 1940. Consideration: \$1.00 Public Highway Granted for: Description: The Easterly 20 feet of Lot 241 of Bell Flower Acres, as per map recorded in Book 16, page 136 of Maps, records of said County; EXCEPTING THEREFROM the Easterly 10 feet thereof, conveyed to the County of L os Angeles, by deed recorded in Book 11370, page 345 of Official Records, records of said County.

Accepted by State of California, March 20, 1941. Copied by Harmon June 12, 1 41; compared by Stephens. #1419. BY Booth . 7-11-41 33 33 PLATTED ON INDEX MAP NO. PLATTED ON CADASTRAL MAP NO. BY PLATTED ON ASSESSOR'S BOOK NO. 40/ BY Mickey 1-9-41 CROSS REFERENCED BY L. Willis 6.26-41 CHECKED BY H. M. KIMBALL

Recorded in Book 18405 Page 383 Official Records, May 27, 1941. George Star <u>State of <sup>C</sup>alifornia</u> Grantor: Grantee: C.5B 1514-4 Nature of Conveyance: Grant Deed Date of Conveyance: October 21, 1938

Consideration: \$10.00 Granted for:

Description: Lot 15 of Tract No. 4377, as per map recorded in Book 49, page 30 of Maps, in the office of the County Recorder of said County.

Accepted by State of California May 20, 1941. Copied by Harmon June 12, 1941; compared by Stephens. #1421

805 PLATTED ON INDEX MAP NO. BY L. Willis PLATTED ON CADASTRAL MAP NO. BY BY Kimball 2-24-'42 • 43 PLATTED ON ASSESSOR'S BOOK NO. CHECKED BY Kunball CROSS REFERENCED BY L. Willis 6. 26. 41

Recorded in Book 18484 Page 31, Official Records, May 27, 1941. Grantor: City of Los Angeles, The

State of California Grantee:

Nature of Conveyance: Easement Deed CSB-1514-2 Date of Conveyance: April 15, 1941.

Consideration: \$10.00

Description:

Granted for:

Highway Maintenance Station and Yard That portion of Lot "B" of Ralph Rogers Addition to Mineral Park Tract, as per map recorded in Book 7, page 46 of M aps, in the office of the County Recorder of Los Angeles County, State of California, described as follows:

Beginning at the most Easterly corner of said Lot "B"; thence S. 79°34' W., along a Southerly line of said lot, a distance of 174.60 feet; thence S. 10°26' E., along an Easterly line of said lot, a distance of 46.24 feet; thence S. 60°36'W., a distance of 148.40 feet; thence N. 14°24' W., a distance of 126.70 feet; thence N. 83°59' E., a distance of 150.13 feet; thence N. 79°34' E., a distance of 161.60 feet, more or less, to the Southwesterly line of Marmion Way; thence S.42°28' E., along said Southwesterly line to the point of beginning.

EXCEPTING THEREFROM that portion lying within the present improvement of the Arroyo Seco Channel.

SUBJECT, HOWEVER, to the condition subsequent that should said easement and right of way hereinabove described cease to be used as a Highway Maintenance Station and Yard for a continuous period of one year or more, all rights hereunder shall be forfeited, extinguished and terminated, and all in-terests and rights herein granted shall thereupon revest in grantor, its successors and assigns.

This grant is made upon the further express condi-tion that said easement and right of way will be continuously maintained by grantee as herein provided without expense to grantor.

Accepted by State of California May 26, 1941. Copied by Harmon June 21, 1941; compared by Stephens. #1422

8 90 PLATTED ON INDEX MAP NO. BY L.Willis PLATTED ON CADASTRAL MAP NO. BY 514 BY Kinhall 1-19-42 PLATTED ON ASSESSOR'S BOOK NO. CHECKED BY H. M. KIMBALL CROSS REFERENCED BY L. Willis 6.27.41

Recorded in Book 18406 Page 390 Official Records, May 28, 1941. Christ S. Capsalis Grantor: Housing Authority of the City of L os Angeles, Calif. Grantee: Nature of Conveyance: Warranty Deed Date of Conveyance: April 23, 1941. Consideration: \$800.00 Granted for: Lot 26 of Peck's Subdivision of <sup>B</sup>lock 48 of San Pedro, in the <sup>C</sup>ity of Los Angeles, as per map re-corded in Book 18 <sup>P</sup>age 31, <sup>M</sup>iscellaneous Records in the office of the County Recorder of said Description: County; together with all improvements, hereditaments, and apprutenances thereunto belonging, free and clear of all liens (except liens for current taxes and assessments), easements, restrictions, de-linguent taxes and assessments, leases and encumbrances of any kind any kind, existing or inchoate, and together with any and all right, title and interest of party of the first part in and to any streets or alleys adjoining or abutting upon said property. Accepted by Housing Authority of the City of Los Angeles, May 15, 1941. Copied by Harmon June 12, 1941; compared by Stephens. #2 PLATTED ON INDEX MAP NO. 29 . BY L.Willis PLATTED ON CADASTRAL MAP NO. BY PLATTED ON ASSESSOR'S BOOK NO. 29/ ΒΥ Mickey 2-6-42 CHECKED BY H. M. KIMBALL CROSS REFERENCED BY L. Willis 7-1-41 Recorded in Book 18424 Page 305 Official Records, May 28, 1941 Grantors: Andrea Casella, Elizabeth Abrate, and Matilda Casella. Grantee: Housing Authority of the City of Los Angeles.

Nature of Conveyance: Warranty Deed. Date of Conveyance: April 21, 1941. Consideration: \$4500.00 Granted for: Description: Lots 8 and 9 of Peck's Subdivision of Block 48

of San Pedro, in the City of Los Angeles, County of Los Angeles, State of California, as per map recorded in Book 18, Page 31, Miscellaneous Records in the office of the County Recorder of

said County.

Lots 29 and 30 in Peck's Subdivision of Block 58 of San Pedro, in the City of Los Angeles, County of Los Angeles, State of California, as per map recorded in Book 18, Page 31 of Miscellaneous Records in the office of the County Recorder of said County,

together with all improvements, hereditaments and appurtenances thereunto belonging, free and clear of all liens, (except liens for current taxes and assessments), easements (except an easement for street purposes over the North 5 feet of Lots 8,9 and 30, of said property, as condemned for the widening of First Street, by final decree of condemnation entered in Case No. 226185, Superior Court, a certified copy thereof being recorded in Book 8175 Page 185 in the office of the County Recorder of Los Angeles County), restrictions, delinquent taxes and assessments, leases and encumbrances of any kind, existing or inchoate, and together with any and all right, title and interest of the First Parties in and to any streets or alleys adjoining or abutting upon said property.

Aggented by Housing Authority of the City of Los Angeles, 15, 1941.

Copied by Harmon June 12, 1941; compared by Stephens. #4. PLATTED ON-INDEX MAP NO. 292 BY L. Willis PLATTED ON CADASTRAL MAP NO. BY PLATTED ON ASSESSOR'S BOOK NO. 29/ BY Mickey 2-6-42 CHECKED BY H. M. KIMBALL CROSS REFERENCED BY L. Willis 7-1-41

Recorded in Book 18440 Page 258 Official Records, May 28, 1941. Grantors: Frank C. Cotter and Florence C. Cotter Grantee: State of California Nature of Conveyance: Grant Deed C S E-1691 Date of Conveyance: M ay 14, 1941. Consideration: \$10.00 Sbt 1

Consideration: \$10.00 Granted for: Freeway

Description:

That portion of Lot 120 of Tract No. 2826, as per map recorded in Book 33, page 92 of Maps, in the office of the County Recorder of said County, described as follows:

Beginning at the Northeasterly corner of said Lot 120; thence Westerly along the Northerly line of said Lot to the Northwesterly corner of the Easterly 67.5 feet of said Lot; thence Southerly along the Westerly line of said Easterly 67.5 feet of said Lot, a distance of 61.00 feet; thence Easterly in a direct line to a point on the Easterly line of said Lot, distant thereon, 59.00 feet Southerly from said Northeasterly corner; thence Northerly along said Easterly line, a distance of 59.00 feet to the point of beginning.

This conveyance is made for purposes of a freeway and, for the considerations named above the grantors hereby grant to the grantee all rights of ingress to or egrees from grantors' remaining property, to or from said freeway. Accepted by State of California May 20, 1941. Copied by Harmon June 13, 1941; compared by Stephens. #1165

BY Dright 1-2-42

PLATTED ON INDEX MAP NO. 44 BY Green 1. 26.42 V PLATTED ON CADASTRAL MAP NO. /38 B 235 BY DeLoncey 10-6-41

PLATTED ON ASSESSOR'S BOOK NO. 375

CHECKED BY " M KIMBALL CROSS REFERENCED BY, LWIII's 7-1-41

Recorded in Book 18475 Page 99 Official Records, May 28, 1941. Grantors: Harvey H. Christian and Marie D. Christian Grantee: State of California Nature of Conveyance: Grant Deed Date of Conveyance: May 7, 1941. Consideration: \$10.00 Granted for: Description: Lot 28 in Block 10 of Ramona Park, as per map recorded in Book 11, page 114 of Maps, in the office of the County Recorder of said County. Subject to reservations, restrictions and easements of record.

Accepted by State of California May 20, 1941. Copied by Harmon June 13, 1941; compared by Stephens. #1166 PLATTED ON INDEX MAP NO. 44 44 BY Grace 1-28-42

ΒY PLATTED ON CADASTRAL MAP NO. 450 PLATTED ON ASSESSOR'S BOOK NO. BY Mickey 1-2-42 CROSS REFERENCED BY L. Willis 7.1.41

CHECKED BY N. M. KIMBALL

Recorded in Book 18475 Page 102 Official Records, May 28, 1941. Fred Marhofer and Bertha Marhofer Grantors: Grantee: <u>State of California</u> Nature of <u>Onveyance</u>: Grant Deed Date of <u>Onveyance</u>: M ay 12, 1941 CS **B-1690** Sht 3 Consideration: \$10.00 Granted for: Lots 31 and 32 in Block 10 of Ramona  $\ensuremath{\mathtt{Park}}$  as Description: Per map recorded in Book 11, page 114 of Maps, in the office of the County Recorder of said County. The real property herein conveyed being the same property conveyed to the grantors herein by deed recorded June 16, 1923 in Book 2211, page 395 of Official Records of said County. Subject to reservations, restrictions and easements of record. Accepted by State of California May 20, 1941. Copied by Harmon June 13, 1941; compared by Stephens. #1167 BY Green - 1-- 27- 42 44 PLATTED ON INDEX MAP NO. ВΥ PLATTED ON CADASTRAL MAP NO. BY Mickey 1-2-42 450 PLATTED ON ASSESSOR'S BOOK NO.

CEOSS REFERENCED BY L. Willis 7-1-41 CHECKED BY H. M. KIMBALL

Recorded in Book 18312 Page 175 Official Records, April 11, 1941. Grantors: Petroleum Trading Company, Ltd. The Metropolitan Water District of Southern Calif. Grantee: Nature of Conveyance: Grant Deed. .1408-15-3 Date of Conveyance: March 27, 1941. C.F. 2129 \$10.00 Consideration: Granted for: Description:

That portion of Lot 2 of Tract No. 3888, in the City and County of Los Angeles, State of Cali-fornia, as per map recorded in Book 132, Pages 55 to 58 inclusive of Maps, Records of said

County, described as follows: Beginning at the Northeasterly extremity of that certaincourse, having a bearing of N.56°14'31" E. and a length of 26 feet, as des-cribed under Parcel 2 in the easement as granted from the Bank of America to the City of Los Angeles and recorded in Book 10772, Page 211, Official Records of said County; thence N. 12°23'52" E., a distance of 88.99 feet; thence S. 77°36'08' East, a distance of 45.00 feet; thence S. 12°23'52" W., a dis-East, a distance of 45.00 feet; thence S. 12°23'52" W., a tance of 129.70 feet; thence S. 63°49'07" W., a distance of 3.17 feet; thence Northwesterly along a curve concave to the Southwest and having a radius of 157.65 feet, a distance of 20.84 feet to the point of beginning, a radial line at the beginning of said curve bears N. 63°49'07" E. Containing 0.114 acres, more or less. Subject to rights of way and easements of record.

Accepted by The Metropolitan Water District of So. Calif.. Copied by Harmon June 13, 1941; compared by Stephens. #126.

40 BY Fensler PLATTED ON INDEX MAP NO. PLATTED ON CADASTRAL MAP NO. BY PLATTED ON ASSESSOR'S BOOK NO. 526 BY MOOVE 1-21.42 CHECKED BY H. M. KIMBALL CROSS REFERENCED BY D. Fensler 2-2-42 Recorded in Book 18381 Page 319 Official Records, May 29, 1941. Hollywest Corporation Grantor: State of California Grantee: Nature of Conveyance: Grant Deed Date of Conveyance: April 22, 1941. C.S. B-1666-1. \$10.00 Consideration: Granted for: Freeway Lot 189 of Tract No. 8181, as per map recorded in Book 115, pages 34 and 35, of Maps, records of Description: Los Angeles County. This conveyance is made for purposes of a freeway. Accepted by State of California, May 2, 1941. Copied by Harmon June 13, 1941; compared by Stephens. #302. PLATTED ON INDEX MAP NO. 36 BY W. N. GREEN. 10. 30-41 PLATTED ON CADASTRAL MAP NO. 114823/ BY PLATTED ON ASSESSOR'S BOOK NO. 787 BY Mickey 1-13-42 CEOSS REFERENCED BY E. POGGIONE OCT 7 1941 CHECKED BY M. M. KIMBALL Recorded in Book 18454 Page 174 Official Records, May 28, 1941. Joseph P. Wasserburger, Trustee Grantor: United States of America F. H. A. Grantee: Nature of Conveyance: Grant Deed Date of Conveyance: M ay 14, 1941. \$2437.02 etc. Consideration: Granted for: Lot 15 in Block 84 of tract 2474 in the City of Description: Manhattan Beach, County of Los Angeles, State of California, as per map recorded in Book 24, Page 3 of Maps in the office of the County Recorder of said County. No acceptance. Copied by Harmon June 13, 1941; compared by Stephens. #1193. 25°K PLATTED ON INDEX MAP NO. BY L. Willis BY Mulford 10-22-43 72B 163 PLATTED ON CADASTRAL MAP NO. PLATTED ON ASSESSOR'S BOOK NO. BY CROSS REFERENCED BY L. Willis 7-1-42 CHECKED BY Recorded in Book 18459 Page 195 Official Records, May 29, 1941. THE HOUSING AUTHORITY OF THE COUNTY OF LOS ANGELES, a public body, corporate and politic,) No. 457-534 Plaintiff, FINAL JUDGMENT vs. Parcel No.111, (Lot 101). A. M. ALDAZ, et al., Defendants. NOW, THEREFORE, IT IS ORDERED, ADJUDGED AND DECREED:

181

That the real property hereinabove referred to and described as Parcel No. 111 (Lot 101) in the complaint of the plaintiff on file herein, and in

complaint of the plaintiff on file herein, and in the Interlocutory Judgment herein referred to, be and the same is hereby condemned as prayed, and the plaintiff, THE HOUSING AUTHORITY OF THE COUNTY OF LOS ANGELES, does take and acquire the fee title in and to said parcel of land described in the complaint on file herein.

Said parcel of land is more particularly described as follows to-wit:

Lot 101 of Tract No. 4824, in the County of Los Angeles, State of California, as per map recorded in Book 52 Page 74 of Maps, in the office of the County Recorder of said County.

DATED: this 26th day of May, 1941.

MYRON WESTOVER

JUDGE OF THE SUPERIOR COURT. Copied by Harmon June 13, 1941; compared by Stephens. #1703. PLATTED ON INDEX MAP NO. 36° BY L.Willis PLATTED ON CADASTRAL MAP. NO. 126 B 237 BY De Loncey 9-8-41 PLATTED ON ASSESSOR'S BOOK NO. BY CHECKED BY H. M. KHMBALL CROSS REFERENCED BY L.Willis 7.2-41

Recorded in Book 18438 Page 274 Official Records, Mune 2, 1941. The Puente Improvement Company COMPLETE AS TO SIGNATURES Grantor: Grantee: <u>County of Los Angeles</u> **COMPLE** Nature of Conveyance: Corporation Grant Deed Date of Conveyance: March 28, 1941. C. S. B. 1757 Consideration: Search Map~Puente Park (D) Granted for: Lot. 1, Block A, and those portions of Lots 2, Description: 16, and 17, said block, all in Tract No. 11273, as shown on map recorded in Book 201, pages 10 and 11, of Maps, in the office of the Recorder of the County of Los Angeles, which lie south-westerly of a line parallel with and 720 feet southwesterly, measured at right angles, from the southwesterly line of Temple Avenue (70 feet wide) as shown on said map. Subject to second half of taxes for 1940-1941. Accepted by Board of Supervisors, May 27, 1941. Minutes Book 268, Page --Copied by Harmon June 16, 1941; compared by Stephens. #1049. PLATTED ON INDEX MAP NO. 38 BY Booth - 12-29-41 PLATTED ON CADASTRAL M AP NO. BY BY Alkins 1-9-42 PLATTED ON ASSESSOR'S BOOK NO. 114 CROSS REFERENCED BY L. Willis 7-2-41 CHECKED BY H. M. KIMBALI Recorded in Book 18420 Page 340 Official Records, June 2, 1941. UNITED STATES OF AMERICA, ) No.1054-H Civil Plaintiff, FINAL JUDGMENT AND DECREE IN CONDEMNATION ν.

CERTAIN PARCELS OF LAND IN THE COUNTY OF LOS ANGELES, STATE OF CALIFORNIA, etc., et al., Defendants.

(As to Parcel No. 22, E.O. 1102) C.F. 2134

NOW, THEREFORE, IT IS HEREBY OFDERED, ADJUDGED AND DECREED THAT Parcel 22, E. O. 1102, more particularly described hereafter, situated in Los Angeles County, State of California, together with the improvements thereon, any, pertaining to the realty be and the same is hereby condemned to the use of the plaintiff. That the real property hereby condemned, together with the improvements thereon, if any, pertaining to the realty, is situated in the County of Los Angeles, State of California, and is more particularly described as follows: Lot 12 of Tract 5231, in the County of Los Angeles, State of California, as shown on map recorded in Book 101, page 71 of Maps, Records of Los Angeles County, California. This 8 day of January, 1941. DATED: H. A. HOLLZER United States District Judge Copied by Harmon June 16, 1941; compared by Stephens. #1130. PLATTED ON INDEX MAP NO. 55 2K BY L. Willis PLATTED ON CADASTRAL MAP NO. BY 566 PLATTED ON ASSESSOR'S BOOK NO. BV CHECKED BY CROSS REFERENCED BY L. Willis 7.2.41 Recorded in book 18511 Page 11 Official Records, June 2, 1941. UNITED STATES OF AMERICA, Plaintiff, C.F. 2134 No. 1054-H Civil vs. CERTAIN PARCELS OF LAND IN THE FINAL JUDGMENT AND DECREE COUNTY OF LOS ANGELES, etc., et al.,) IN CONDEMNATION Defendants. (As to Parcel 37, also known as E. O. No. 1117) NOW, THEREFORE, IT IS HEREBY ORDERED, ADJUDGED AND DE-NOW, THEREFORE, IT IS HEREBY ORDERED, ADJUDGED AND DE-CREED that Parcel 37, E. O. No. 1117, more particularly des-cribed hereinafter, situated in Los Angeles County, State of California, together with the improvements thereon, if any, pertaining to the realty, be and the same are hereby condemned to the use of the plaintiff. That the real property hereby condemned, together with the improvements thereon, if any, pertaining to the realty, is situated in the County of Los Angeles, State of California, and is more particularly described as follows: Lot 119 of Tract No. 5231. in the County of Los Lot 119 of Tract No. 5231, in the County of Los Angeles, State of California, as shown on a map recorded in Book 101, page 71, of Maps, Records of Los Angeles County, and that portion of the easterly 30 feet of Paso Robles Avenue, 60 feet wide, as shown on said map, adjacent to said Lot. Dated this 8th day of January, 1941. H. A. HOLLZER United States District Judge. Copied by Harmon June 16, 1941; compared by Stephens. #1131. BY L. Willis 55 or PLATTED ON INDEX MAP NO. PLATTED ON CADASTRAL MAP NO. BY 566 PLATTED ON ASSESSOR'S BOOK NO. BY CROSS REFERENCED BY L. Willis 7-2-41 CHECKED BY

183

Recorded in Book 18469 Page 168 Official Records, June 2, 1941. Grantor: Cowina Irrigating Company Grantee: <u>State of California</u> Nature of Conveyance: Quitclaim Deed (Corporation) Date of Conveyance: May 14, 1941. Consideration: \$1.00 Granted for:

Description: <u>PARCEL 1:</u> A strip of land 20 feet wide, being the West 20 feet of the East 50 feet of the North 1/2 of the Northeast 1/4 of the Southeast 1/ 4 of Section 10, Township 1 South, Range 10 West, S.B.B.&M. 0

10 West, S.B.B.&M. <u>PARCEL 2:</u> A strip of land 20 feet wide, being the East 20 feet of the West 50 feet of the North 1/2 of the Northwest 1/4 of the Southest 1/4 of S<sub>e</sub>ction 11, <sup>T</sup>ownship 1 South, Range 10 West, S. B. B. & M.

It is understood that the undersigned quitclaims only those portions of the above described parcels of land in which the undersigned has some right, title or interest.

Reserving to the grantor herein, its successors, and assigns, any and all rights to operate and maintain an existing subsurface water pipe line on the hereinabove described property, provided, however, that the maintenance of said pipe line shall conform to State requirements covering similar work.

Accepted by State of California, May 20, 1941.

Copied by Harmon June 18, 1941; compared by Stephens. #1338.

PLATTED ON INDEX MAP NO. 47 47 BY EL. Stimple 9.23.41

PLATTED ON CADASTRAL MAP NO.

BY

PLATTED ON ASSESSOR'S BOOK NO. 337 OK BY Kuiball 2-25-42

CHECKED BY H. M. KIMBALL

CROSS REFERENCED BY L. Willis - 7-2-41

Recorded in Book 18505 Page 14 Official Records, June 2, 1941. Grantor: The Texas Company Grantee: State of California

Grantee: <u>State of California</u> Nature of Conveyance: Quitclaim Deed (Corporation) Date of Conveyance: May 21, 1941. Consideration: \$1.00 Consideration: 51.00

Consideration: \$1.00 Granted for: Freeway Description: PARCEL 1: That portion of the Northeast 1/4 of the Southwest 1/4 of Section 21, Township 3 South, Range 11 West, S.B.B.&M ., in Rancho Los Coyotes, lying southwesterly of a line parallel with and distant Northeasterly 95 feet, measured at

right angles, from the center line of that portion of Firestone Boulevard, described in deed to the County of Los Angeles, recorded in Book 12824, page 245, of Official Records of said County.

PARCEL 2: That portion of Lot B of Tract No. 8130, as per map recorded in Book 160, pages 1 and 2, of Maps, records of Los Angeles County, described as follows:

Beginning at the intersection of the easterly line of said lot with the center line of Firestone Boulevard described in Parcel 1 hereinabove; thence Northwesterly along said center line to the intersection thereof with the westerly line of said lot; thence Northerly along said westerly line to the northwesterly corner of said lot; thence Easterly along the northerly line of said lot to the intersection thereof with a line parallel with and distant Northeasterly 95 feet, measured at right angles from said center line of Firestone Boulevard; thence Southeasterly along said parallel line to the intersection thereof with said easterly line of said lot; thence Southerly along said easterly line to the point of beginning.

This Quitclaim Deed is made for purposes of a freeway and adjacent outer highway and, for the considerations named above, the undersigned hereby guitclaims to the grantee all rights of ingress to or egress from the remaining property in which the undersigned has some right, title or interest, to or from said freeway, provided, however, that such remaining property shall abut upon and have access to said outer highway which will be connected with said freeway only at such points as may be established by public authority.

EXCEPTING and reserving to the undersigned herein, its successors or assigns, all oil, oil rights, minerals, mineral rights, natural gas, natural gas rights, and other hydrocarbons by whatsoever name known, that may be within or withunder the land herein described, without, however, the right ever to drill, dig or mine through the surface of said land therefor, or otherwise in such manner as to endanger the safety of the freeway, outer highways, ramps and other structures that may be constructed by the State of California on said land. Accepted by State of California, May 27, 1941. Copied by Harmon June 16, 1941; compared by Stephens. #1339.

PLATTED ON INDEX MAP NO. 34 or BY E. POGGIONE PLATTED ON CADASTRAL MAP NO. BY PLATTED ON ASSESSOR'S BOOK NO.3480K BY MOORE 1-20-42 CROSS REFERENCED BY E. POGGIONE NOV 12 1941 CHECKED BY H. M. KIMBADA

Recorded in Book 18461 Page 199 Official Records, June 2, 1941 Ben H. Brown, Administrator of the Estate of Jean Patterson Hill, deceased. (Court Order attached) Grantor: State of California Grantee: Nature of Conveyance: Gazarkana Quitclaim Deed April 2, 1941. Date of Conveyance: C.S.B-1666-1 Consideration: \$1,700.00 Granted for: Lots 170, 171 and 172, Tract 8181, Sheets 1 and 2, in the County of Los Angeles, State of Cali-Description:

fornia, as per map recorded in Book 115, pages 34 and 35 of Maps, R<sub>e</sub>cords of said County. SUBJECT TO current taxes, conditions, restrictions, reservations, easements, and rights of way of record. Accepted by State of California May 19, 1941.

Copied by Harmon June 16, 1941; compared by Stephens. #1340.

BY W.N. GREEN 10-30-41 36 PLATTED ON INDEX MAP NO.

PLATTED ON CADASTRAL MAP NO. 1148237 BY

BY Mickey 1- 13-42 PLATTED ON ASSESSOR'S BOOK NO. 787

H. M. KIMBALL CROSS REFERENCED BY E. POGGIONE OCT 8 1941 CHECKED BY

Recorded in Book 18450 Page 259 Official Records, June 3, 1941. Grantor: Lillian Ferrand Housing Authority of the City of Los Angeles. Grantee: Nature of Conveyance: Warranty Deed Date of Conveyance: May 27, 1941.

Consideration: \$1575.00 Granted for:

Description:

Lot 3 in Block "F" of the Furlong Home Tract, in the City of Los Angeles, as per map recorded in Book 6 Page 116 of Maps in the office of the County Recorder of said county.

ALSO the West half of Holmes Avenue adjoining said land on the East; together with all improvements, hereditaments and appurtenances thereunto belonging, free and clear of all liens (except liens for current taxes and assessments). easements, restrictions, delinquent taxes and assessments, leases and encumbrances of any kind, existing or inchoate, and together with any and all right, title and interest of party of the first part in and to any streets or alleys adjoining or abutting upon said property. Accepted by Housing Authority M ay 28, 1941.

Copied by Harmon June 18, 1941; compared by Stephens. #16

PLATTED ON- INDEX MAP NO.7 and the second secon

Recorded in Book 18417 Page 377 Official Records, June 3, 1941. Grantor: Lillian Ferrand Grantee: <u>Housing Authority of the City of Los Angeles</u> Nature of Conveyance: <u>Warranty Deed</u> Date of Conveyance: <u>May 27, 1941.</u> Consideration: \$4200.00 Granted for:

Description: Lots 12 and 13 in Block "F" of the Furlong Home Tract, in the City of Los Angeles, as per map recorded in Book 6 Page 116 of Maps in the office of the County Recorder of said County; together with all improvements, hereditaments and appurtenances thereunto belonging, free and clear of all liens (except liens for current taxes and assessments), easements (except an easement for street purposes over that portion of said property included within the lines of Holmes Avenue as dedicated on the map of said Furlong Home Tract, as per map recorded in Book 6, Page 116 of Maps in the office of the County Recorder of Los Angeles County), restrictions, delinquent taxes and assessments, leases and encumbrances of any kind, existing or inchoate, and together with any and all right, title and interest of party of the first part in and to any streets or alleys adjoining or abutting upon said property.

Accepted by Housing Authority May 28, 1941. Copied by Harmon June 18, 1941; compared by Stephens. #18.

PLATTED ON INDEX MAP NO. 7 BY L. Willis PLATTED ON CADASTRAL MAP NO. 108/82/3 BY PLATTED ON ASSESSOR'S BOOK NO. 26/ BY CHECKED BY CROSS REFERENCED BY L. Willis 7-3-4/

Recorded in Book 18330 Page 316 Official Records June 3, 1941. County of Los Angeles. <u>E. Robert Stallings</u> Grantor: Grantee: Nature of Conveyance: Grant Deed Date of Conveyance: April 8, 1941. Consideration: \$1300. Granted for: Lot 7, C. H. Rhodes South Lake Avenue Tract, Description: as shown on map recorded in Book 6, page 64, of Maps, records of the County of Los Argeles. Excepting therefrom the west 16 feet of said lot conveyed to the City of Pasadena for street purposes, by deed recorded June 10, 1907, in Deed Book 3042, Subject to: l. General and special City and County taxes and assessments, if any. 2. Conditions, restrictions, reser-and rights of way of record, if any. vations, and rights of way of record, it Copied by Harmon June 18, 1941; compared by Stephens. #839 8 05 BY L. Willis -PLATTED ON INDEX MAP NO. PLATTED ON CADASTRAL MAP NO. BY BXX PLATTED ON ASSESSOR'S BOOK NO. 51 CROSS REFERENCED BY 2. Willis 7. 3.4/ Recorded in Book 18377 Page 333 Official Records, June 4, 1941. Grantor: Arthur Coltzau Grantee: <u>Housing Authority of the City of Los Angeles</u> Nature of Conveyance: Warranty Deed Date of Conveyance: May 22, 1941. Consideration: \$1600.00 Granted for: Lot 15 in Block "B" of the Clement Tract, as Description: per map recorded in Book 17, page 41, Miscellaneous Becords in the office of the County Recorder of said County. Accepted by Housing Authority May 26, 1941. Copied by Harmon June 19, 1941: compared by Stephens. #3. 70K BY L.Willis PLATTED ON INDEX MAP NO. PLATTED ON CADASTRAL MAP NO. BY PLATTFD ON ASSESSOR'S BOOK NO. 13 BY P.W.Atkins 12-16-41 CPOSS REFERENCED BY L. Willis 7-3-41 CHECKED BY H. M. KIMBALL Recorded in Book 18411 Page 373 Official Records, June 4, 1941. Linda Scott Grantor: Grantee: <u>Housing Authority of the City of Los Angeles</u> Nature of Conveyance: Warranty Deed Nature of Conveyance: Warranty De Date of Conveyance: May 21, 1941. Consideration: \$1100.00 Granted for: Lot 5 of the Cummings First Street Tract, as Description: per map recorded in Book 60, Page 48, Miscellaneous Records in the office of the County Recorder of said County. E\_17

Accepted by Housing Authority May 23, 1941. Copied by Harmon June 19, 1941; compared by Stephens. #4. 79K BY L. Willis PLATTED ON INDEX MAP NO. PLATTED ON CADASTRAL MAP NO. BY PLATTED ON ASSESSOR'S BOOK NO. - 77 13 BY P.M. Altrico 12-16-11 CHECKED BY H. M. KIMBALL CROSS REFERENCED BY L. Willis 7.3.41 Recorded in Book 18424 Page 362 Official Records, June 4, 1941. Dora E. Heady Grantor: Housing Authority of the City of Los Angeles. Grantee: Nature of Conveyance: Warranty Deed Date of Conveyance: May 20, 1941. \$1500.00 Consideration: Granted for: Description: Lot 17 of H. J. Woolacott's First Street Tract, in the City of Los Angeles, County of Los Angeles, State of California, as per map recorded in Book 55 Page 17, Miscellaneous Records in the office of the County Recorder of said County. Accepted by Housing Authority, May 23, 1941. Copied by Harmon June 19, 1941; compared by Stephens. #8 PLATTED ON INDEX MAP NO. 725 BY L. Willis BY PLATTED ON CADASTRAL MAP NO. PLATTED ON ASSESSOR'S BOOK NO. 13 BY Freedows 12-X-V CHECKED BY H. M. KIMBALL CROSS REFERENCED BY L. Willis 7.3.41 Recorded in Book 18458 Page 201 Official Records, June 4, 1941. Juan Alvarado and Cruz Alvarado Grantor: Grantee: Housing Authority of the City of Los Angeles Nature of Conveyance: Warranty Deed. Date of Conveyance: May 17, 1941. Consideration: \$2500.00 Granted for: Lots 36 and 37 in Block "F" of the Furlong Home Description: Tract, as per map recorded in Book 6, Page 116 of Maps in the office of the County Recorder of said County. Accepted by Housing Authority M ay 23, 1941. Copied by Harmon June 19, 1941; compared by Stephens. #14. 70K BY L Willis -PLATTED ON INDEX MAP NO. 108 B 213 PLATTED ON CADASTRAL MAP NO. BY PLATTED ON ASSESSOR'S BOOK NO. BY CROSS REFERENCED BY L. Willis 7-3-41 CHECKED BY

Recorded in Book 18471 Page 198 Official Records, June 4, 1941. Grantor: Eddie Mae Mason Grantee: <u>State of California</u> Nature of Conveyance: Grant Deed CSB-1657 Date of Conveyance: May 13, 1941. Consideration: \$10.00 Granted for:

Description: Lot 11 of the Solano Tract, as per map recorded in Book 439, pages 11 and 12 of Deeds, in the office of the County Recorder of said County. Subject to reservations, restrictions and easements of record.

Accepted by State of California May 27, 1941. Copied by Harmon June 19, 1941; compared by Stephens. #1333.

PLATTED ON INDEX MAP NO.Z BY Hyde 1-27-42PLATTED ON CADASTRAL MAP NO.BYPLATTED ON ASSESSOR'S BOOK NO.40 BY Kimball 2-24-'42CHECKED BY KimballCROSS REFERENCED BY L. Willis 7-3-41

Recorded in Book 18477 Page 151 Official Records, June 4, 1941. LOS ANGELES COUNTY FLOOD CONTROL DISTRICT, a body politic and corporate, VS. No. 404395 FINAL JUDGMENT

WATSON LAND CO., a corporation, et al, Defendants,

NOW, THERFFORE, it is ORDERED, ADJUDGED AND DECREFD that a perpetual easement for flood control and water conservation purposes in, over and through the real property hereinabove referred to and described as Parcels Nos. 2, 4, 5, 306, 307, 310, 312, 313 and 321 in the complaint of the plaintiff on file herein and in the interlocutory judgments herein referred to, be an d the same is hereby condemned as prayed, and the plaintiff, Los Angeles County Flood Control District, shall and by this judgment does take and acquire a perpetual easement in, over and through said parcels of land for the uses and purposes set forth in said complaint on file herein, subject to all easements, rights and privileges, if any, set forth and described in said interlocutory judgments entered on the dates and in the judgment books in the office of the County Clerk of the County of Los Angeles, as follows, to wit: Interlocutory Judgment entered on February 23, 1937, in Book 958, page 308, of Judgments;

1937, in Book 958, page 308, of Judgments; Interlocutory Judgment entered on September 16, 1937, in Book 980, page 117, of Judgments; Interlocutory Judgment entered on September 17, 1937, in Book 983, Page 35, of Judgments; Interlocutory Judgment entered on December 2, 1937, in Book 986, page 131, of Judgments; Interlocutory Judgment entered on May 23, 1938, in Book 1004, page 1, of Judgments; Interlocutory Judgment entered on December 20, 1938, in Book 1020, page 117, of Judgments. Said parcels of land so condemned for public use are more particularly described as follows, to wit: (PARCEL NO. 2: That portion of Lot 7 in Block D of the Subdivision of a Part of the Rancho San Pedro, known as the "Dominguez Colony," as shown on a map recorded in

Book 1, pages 601 and 602, of Miscellaneous Records of Los Angeles County and in Book 32, pages 97 and

C.S. B- 1128 - 16, 17

a corporation, et al, ) FI Defendants. 190

98, of Miscellaneous Records of said County, within a strip of land 320 feet wide, 160 feet on each side of the following described centerline:

Beginning at a point in the easterly line of the westerly 40 feet of Alameda Street, 60 feet wide, as shown on County Surveyor's Map No. B-181, Sheet 2, on file in the office of the Surveyor of Los Angeles County distant S.7°29'45" E. thereon 541.76 feet from the westerly prolongation of the centerline of Artesia Street 33 feet wide as shown on County Surveyor's Map No. B-723 on file in the office of the Surveyor of Los Angeles County; thence S. 40°17'18" E. 263.13 feet to the beginning of a tangent curve concave to the southwest, having a radius of 674.50 feet; thence southeasterly along said curve 386.04 feet to the end of same, said end of curve being distant easterly 130 feet at a of curve being distant easterly 100 for a solution of the South-right angle from the easterly line of the South-ern Pacific Railroad Company's Right of Way 100 feet wide as shown on said County Surveyor's Map No. B-181, Sheet 2; thence S. 7°29'45"-E. tangent to said curve and parallel to said easterly line of Right of Way 649.69 feet to the beginning of a tangent curve, concave to the west, having a radius of 5956.48 feet; thence southerly along said last mentioned curve and parallel to said easterly line of Right of Way, 1630.30 feet to the end of same; thence S.8°11'10" W. tangent to said last-mentioned curve and parallel to said easterly line of Right of Way 803.86 feet to the beginning of a tangent curve, concave to the east, having a radius of 2000 feet, said beginning of last-mentioned curve being distant easterly 130 feet at a right angle from said easterly line of Right of Way; thence southerly along said last-mentioned curve 952.71 feet to the end of same, said end of curve being distant easterly 110 feet at a right angle from the easterly line of the Pacific Electric Railway Right of Way, 120 feet wide as shown on said County Surveyor's Map No. B-181, Sheet 2; thence S. 19°06' 25"E. tangent to said last-mentioned curve and parallel to said easterly line of the Pacific Electric Railway Right of Way 3459.45 feet to the begin-ning of a tangent curve concave to the northeast, having a radius of 8000 feet, said beginning of last-mentioned curve being distant easterly 110 feet at a right angle from said easterly line of the Pacific Electric Railway Right of Way; thence southeasterly along said last-mentioned curve 3514.90 feet to the end of same; thence S.44°16'50" E. tangent to said last-mentioned curve 537.06 feet to a point in the westerly line of the Los Angeles County Flood Control District's Right of Way as described in a deed recorded in Book 12749, page 301 of Official Records of said county, distant N .3°30'05" E. thereon, and along the southerly prolongation thereof 1054.88 feet from the centerline of Dominguez Street, 66 feet wide, as shown on County Surveyor's M ap No. B-181, Sheet 3, on file in the office of the Surveyor of Los Angeles County. Excepting therefrom that portion

thereof lying easterly of the westerly line of a strip of land 275 feet wide, the easterly line of said last-mentioned strip of land being said westerly line of the Los Angeles County Flood Control District's Pight of Way and the southerly prolongation thereof.

The area of the above described strip of land exclusive of the exception is 0.77 of an acre of land more or less. PARCEL NO. 4:

Those portions of Lots 3 and 4 in Block D. of the Subdivision of a Part of the Rancho San Pedro, known as the "Dominguez Colony," as shown on a map recorded in Book 1, pages 601 and 602, of Miscellaneous Records of Los Angeles County and in Book 32, pages 97 and 98, of Miscellaneous Records of said county, within a strip of land 320 feet wide, 160 feet on each side of the following described centerline:

Beginning at a point in the easterly line of the westerly 40 feet of Alameda Street, 60 feet wide, as shown on County Surveyor's Map No. B-181, Sheet 2, on file in the office of the Surveyor of Los Angeles County distant S.7º29'45"E. thereon 541.76 feet from the westerly prolongation of the centerline of Artesia Street 33 feet wide as shown on County Surveyor's Map No. B-723 on file in the office of the Surveyor of Los Angeles County; thence S.40°17'1 8"E 263.13 feet to the beginning of a tangent curve, concave to the southwest, having a radius of 674.50 feet; thence southeasterly along said curve 386.04 feet to the end of same, said end of curve being dis-tant easterly 130 feet at a right angle from the easterly line of the Southern Pacific Bailroad Company's Right of Way 100 feet wide as shown on said County Surveyor's Map No. B-181, Sheet 2; thence S. 7°29'45" E. tangent to said curve and parallel to said easterly line of Right of Way 649.69 feet to the beginning of a tangent curve, concave to the west, having a radius of 5956.48 feet; thence southerly along said last-mentioned curve and parallel to said easterly line of Right of Way, 1630.30 feet to the end of same; thence S.8°11'10" W. tangent to said last-mentioned curve and parallel to said easterly line of Right of Way 803.86 feet to the beginning of a tangent curve, concave to the east, having a radius of 2000 feet, said beginning of last-mentioned curve being dis-tant easterly 130 feet at a right angle from said easterly line of Right of Way; thence southerly along said last-mentioned curve 952.71 feet to the end of same, said end of curve being distant easterly 110 feet at a right angle from the easterly line of the Pacific Electric Railway Right of way, 120 feet wide, as shown on said County Surveyor's M ap No. B-181, Sheet 2; thence S.19°06'25" E. tangent to said last-mentioned curve and parallel to said easterly line of the Pacific Electric Railway Right of Way 3459.45 feet to the beginning of a tangent curve concave to the north-east, having a radius of 8000 feet, said beginning of last-mentioned curve being distant easterly 110 feet at a right angle from said easterly line of

E-47

19**2** 

the Pacific Electric Railway Right of Way; thence southeasterly along said last-mentioned curve 35.4.90 feet to the end of same; thence S. 44°16'50" E. tangent to said last-mentioned curve 537.06 feet to a point in the westerly line of the Los Angeles County Flood Control District's Right of Way as described in a deed recorded in Book 12749, page 301, of Official Records of said county, distant N. 3°30'05" E. thereon and along the southerly prolongation thereof 1054.83 feet from the centerline of Dominguez Street, 66 feet wide, as shown on County Surveyor's M aps No. B-181, Sheet 3, on file in the office of the Surveyor of Los Angeles County.

Excepting from the above-described strip of land 320 feet wide that portion thereof lying easterly of the westerly line of a strip of land 275 feet wide, the easterly line of said last-mentioned strip of land being said westerly line of the Los Angeles County Flood Control District's Right of Way and the northerly prolongation thereof.

The area of the above-described strip of land exclusive of the exception is 12.17 acres of land more or less. /PARCEL NO. 5:

Those portions of the Maria de Los Reyes Dominguez 348 Acre Allotment in the "River Tracts" of the Rancho San Pedro, as shown on a map known as Clerk's Filed M ap No. 145, filed in Case No. 3284 of the Superior Court of the State of California, in and for the County of Los Angeles and of the Guadalupe M. Dominguez 299.27 Acre Allotment in the "River Tracts" of the Bancho San Pedro, as shown on said Clerk's Filed Map No. 145 within a strip of land 380 feet wide, lying 150 feet easterly and 230 feet westerly of the following described line:

Beginning at a point in the easterly line of the westerly 40 feet of Alameda Street, 60 feet wide, as shown on County Surveyor's Map No. B-181, Sheet 2, on file in the office of the Surveyr of Los Angeles County distant S. s Man 7°29'45" E. thereon 541.76 feet from the westerly prolongation of the centerline of Artesia Street 33 feet wide as shown on County Surveyor' Map No. B-723 on file in the office of the Surveyor of Los Angeles County; thence S.40°17'18" E. 363.13 feet to the beginning of a tangent curve, concave to the southwest, having a radius of 674.50 feet; thence southe asterly along said curve 386.04 feet to the end of same, said end of curve being distant easterly 130 feet at a right angle from the easterly line of the Southern Pacific Railroad Company's Right of Way 100 feet wide as shown on said County Surveyor's Map No. B-181, Sheet 2; thence S. 7°29'45" E. tangent to said curve and parallel to said easte ly line of Right of Way 649.69 feet to the begin ning of a tangent curve concave to the west, having a radius of 5956.48 feet; thence southerly along said last-mentioned curve and narallel to said easterly line of Right of Way, 1630.30 feet to the end of same; thence S.8°11'10" W. tangent to said last-mentioned curve and parallel to said

easterly line of Right of Way 803.86 feet to the beginning of a tangent curve, concave to the east, having a radius of 2000 feet, said beginning of last-mentioned curve being distant easterly 130 feet at a right angle from said easterly line of Right of Way; thence southerly along said lastmentioned curve 952.71 feet to the end of same, said end of curve being distant easterly 110 feet at a right angle from the easterly line of the Pacific Electric Railway Right of May, 120 feet wide, as shown on said County Surveyor's M ap No. B-181, Sheet 2; thence S. 19°06'25"E. Tangent to said last-mentioned curve and parallel to said easterly line of the Pacific Electric Railway Right of Way 3459.45 feet to the beginning of a tangent curve concave to the northeast, having a radius of 8000 feet, said beginning of last-men-tioned curve being distant easterly 110 feet at a right angle from said easterly line of the Pacific Electric Railway Right of Way; thence Southeasterly along said last-mentioned curve 3514.90 feet to the end of same; thence S. 44° 16'50" E. tangent to said last-mentioned curve 537.06 feet to a point in the westerly line of the Los Angeles County Flood Control District's Right of Way as described in a deed recorded in Book 12749, page 301, of Official Records of said county, distant N. 3°30'05" E. thereon and along the southerly prolongation thereof 1054.88 feet from the centerline of Dominguez Street, 66 feet wide, as shown on County Surveyor's Man No.-B-181, Sheet 3, on file in the office of the Surveyor of Los Angeles County.

Excepting from the above described strip of land 380 feet wide, those portions thereof lying westerly of said easterly lines of the Pacific Electric Railway Right of Way and of the Southern Pacific Railroad Right of Way; the easterly 20 feet lying northerly of that certain radial line thru the northerly extremity of said above-mentioned curve concave to the east, having a radius of 2000 feet and a length of 952.71 feet.

The area of the above described strip of land exclusive of the exceptions is 29.24 acres of land more or less. PARCEL NO. 306:

That portion of that certain parcel of land in the Isias W. Hellman 716.03 Acre Allotment in the Bancho San Pedro as shown on a map known as Clerk's Filed Map No. 253, filed in Case No. 15697 in the Superior Court of Los Angeles County, as described in a de**e**d to the Southern California Edison Company, recorded in Book 10842, page 116, of Official Records of said county, within a strip of land 100 feet wide, 50 feeton each side of the following described centerline:

Beginning at a point in the easterly line of the westerly 40 feet of Alameda Street, 60 feet wide, as shown on County Surveyor's Map No. B-181, Sheet 2, on file in the office of the Surveyor of Los Angeles County distant S. 7°29'45" E. thereon 541.76 feet, from the westerly prolongation of the centerline of Artesia Street, 33 feet wide, as shown on County Surveyor's Map No. B-723 on file in the office of the Surveyor of Los Angeles

E\_47

County; thence N. 40°17'18" W. 2555.51 feet to the beginning of a tangent curve, concave to the north east, having a radius of 2000 feet; thence northwesterly along said curve 314.57 feet to the end of same; thence N. 31°16'36" W. Tangent to said curve 975.61 feet to a point in the southerly line of Tract No. 3789, as shown on a m>ap recorded in Book 41, page 28, of Maps, records of said county, distant S.87°57'11" W. thereon 299.03 feet from the southeasterly corner of Lot121 in said Tract No. 3789, containing 0.50 of an acre of land more or less.

The sidelines of the above described strip of land are to be prolonged or shortened so as to terminate northwesterly in said southerly line of Tract No. 3789. PARCEL NO. 307:

Those portions of the Isias W. Hellman 716.03 Acre Allotment in the Pancho San Pedro, as shown on a map known as Clerk's Filed Map No. 253, filed in Case No. 15697 in the Superior Court of Los Angeles County and of Lot XI of the Hellman Tract as shown on a map recorded in Book 2, pages 524 and 525, of Miscellaneous Records of Los Angeles County and in Book 32, pages 41 and 42, of Miscellaneous Records of said county, within a strip of land 100 feet wide, 50 feet on each side of the following described centerline:

Beginning at a point in the easterly line of the westerly 40 feet of Alameda Street, 60 feet wide, as shown on County Surveyor's Map No. B-181, Sheet 2, on file in the office of the Surveyor of Los Angeles County Distant S. 7°29'45" E. thereon 541.76 feet, from the westerly prolongation of the centerline of Artesia Street, 33 feet wide, as shown on County Surveyor's Map No. B-723 on file in the office of the Surveyor of Los Angeles County; thence N. 40°17'18"W.2555.51 feet to the beginning of a tangent curve, concave to the northeast, having a radius of 2000 feet; thence northwesterly along said curve 314.57 feet to the end of same; thence N.31°16'36" W. tangent to said curve 975.61 feet to a point in the southerly line of Tract No. 3789, as shown on a map recorded in Book 41, page 28, of Maps, records of said county, distant S. 87°57'11" W. thereon 299.03 feet from the southeasterly corner of Lot 121 in said Tract No. 3789.

Excepting from the above-described strip of land that portion thereof lying easterly of the westerly line of the Pacific Electric Railway Company Right of Way 120 feet wide as described in a deed recorded in Book 1550, page 56, of Deeds, records of said county, and that portion thereof within that certain parcel of land as described in a deed to the Southern California Edison Com pany, recorded in Book 10842, page 116, of Official Records of said county.

The area of the above described strip of land 100 feet wide exclusive of the exceptions is 0.93 of an acre of land more or less. PARCEL NO. 310:

Those portions of Tracts B and C and of the 76.10 Acre Allotment to Joseph B., Henry M., Maria Jesus, and Francisca Alexander, in said Rancho San Pedro, as shown on a map known as Clerk's Filed Map No.28

A-425

filed in case No. 1694 in the District Court of the 17th Judicial District of the State of California, in and for the County of Los Angeles; that portion of the Victoria D. de Carson 216.46 Acre Allotment in the "River Tracts" of the Hancho San Pedro, as shown on a map known as Clerk's Filed Map No. 145, filed in case No. 3284 in the Superior Court of Los Angeles County, and that portion of Lot VIII in the Hellman Tract, as shown on a map recorded in Book 2, pages 524 and 525, of Miscellaneous Records of said County and in Book 32, pages 41 and 42, of Miscellaneous Records of said county, within a strip of land 260 feet wide, 130 feet on each side of the following described centerline:

Beginning at a point in the easterly line of the westerly 40 feet of Alameda Street, 60 feet wide, as shown on County Surveyor's M ap No. B-181, Sheet 2, on file in the office of the Surveyor of Los Angeles County distant S. 7°29'45" E. thereon 541.76 feet from the westerly prolonga-tion of the centerline of Artesia Street 33 feet wide as shown on County Surveyor's Map No. B-723 on file in the office of the Surveyor of Los Angeles County; thence S. 40°17'18" E. 263.13 feet to the beginning of a tangent curve, concave to the southwest, having a radius of 674.50 feet; thence southeasterly along said curve 386.04 feet to the end of same, said end of curve being distant easterly 130 feet at a right angle from the easter-ly line of the Southern Pacific Railroad Company's Right of way 100 feet wide as shown on said County Surveyor's Map No. B-181, Sheet 2; thence S.7°29'45" E. tangent to said curve and parallel to said easterly line of Fight of Way 649.69 feet to the beginning of a tangent curve, concave to the west, having a radius of 5956.48 feet; thence southerly along said last-mentioned curve and parallel to said easterly line of Right of Way 1630.30 feet to the end of same; thence S.8°11'10" W. tangent to said last-mentioned curve and parallel to said easterly line of Right of Way 803.86 feet to the beginning of a tangent curve, concave to the east, having a radius of 2000 feet, said beginning of last-mentioned curve being distant easterly 130 feet at a right angle from said easterly line of Right of Way; thence southerly along said last-mentioned curve 952.71 feet to the end of same, said end of curve being distant easterly 110 feet at a right angle from the easterly line of the Pacific Electric Railway Right of Way, 120 feet wide, as shown on said County Surveyor's Map No. B-181, Sheet 2; thence S. 19°06'25" E. tangent to said last-mentioned curve and parallel to said easterly line of the Pacific Electric Railway Right of Way 3459.45 feet to the beginning of a tangent curve concave to the northeast, having a radius of 8000 feet, said beginning of last-men-tioned curve being distant easterly 110 feet at a right angle from said easterly line of the Pacific Electric Bailway Right of Way; thence southeasterly along said last-mentioned curve 3514.90 feet to the end of same; thence S. 44°16'50" E. tangent to said last-mentioned curve 537.06 feet

to a point in the westerly line of the Los Angeles County Flood Control District's Right of Way as described in a deed recorded in Book 12749, Page 301, of Official Records of said county, distant N. 3°30'95" E. thereon and along the southerly prolongation thereof 1054.88 feet from the centerline of Dominguez Street, 66 feet wide, as shown on County Surveyor's M an No. B-181, sheet 3, on file in the office of the Surveyor

of Los Angeles County. Excepting therefrom that portion thereof described in an easement to the Los Angeles County Flood Control District recorded in Book 11858, mage 161, of Official Becords of said county.

The area of the above described parcels of land exclusive of the exception is 13.15 acres of land more or less.

A - 403

J PARCET, NO. 312: That portion of the Susana Domingues 295.27 Acre Allotment in the "Piver Tracts" of the Rancho Sar Pedro, as shown on a map known as Clerk's Filed Man No. 145. filed in Case No. 3284 of the Sunerior Court of the State of California, in and for the County of Los Angoles, within a strip of land 300 feet wide, 150 feet on each side of the following described centerline:

Beginning at a point in the pastorly line of the vesterly 40 feet of Alameda Street. 60 fect wide, as shown on County Surveyor's Man No. B-181, Sheet 2, on file in the office of the Surveyor of Los Angelos County distant 8 7029145 E. thereor 541,76 feet from the westerly prolongs tion of the centerline of Artesia Street 33 feet wide as shown on County Surveyor's M ap No. B-72: on file in the office of the Surveyor of Los Angeles County; thence S. 40917'18" E. 263.13 feet to the beginning of a tangent curve, concave to the southwest, having a radius of 674.50 feet thence southeasterly along said curve 336. 04 feet to the end of same, said end of curve being distant easterly 130 feet at a right angle from the easterly line of the Southern Pacific Pail-road Company's Pight of Way 100 feet wide as shown on said County Surveyor's Map No. B-181, Sheet 2; thence S. 7° 29'45" F. tangent to said curve and parallel to said easterly line of Bight of Way 640 60 foot to the heginning of a Bight of Way 649.69 feet to the beginning of a tangent curve, concave to the west, having a radius of 5956.48 feet; thence southerly along said last-mentioned curve and parallel to said casterly line of Right of Way, 1630.30 feet to the end of same; thence S. 8°11'10" W. tangent to said last-mentioned curve and parallel to said easterly line of Pight of Way 803.86 feet to the beginning of a tangent curve, concave to the east, having a radius of 2000 feet, said beginning of last mentioned curve being distant easterly 130 feet at a right angle from said easterly line of Bight of way; thence southerly along said lastmentioned curve 952. 71 feet to the end of same, said end of curve being distant easterly 110 feet at a right angle from the easterly line of the Pacific Electric Railway Right of Way, 120 feet wide, as shown on said County Surveyor's M ap

No. B-181, Sheet P: thence S. 19°06'25" E. tangent to said last-mentioned curve and parallel to said easterly line of the Pacific Electric Railway Right of Way 3459.45 feet to the beginning of a tangent curve concave to the northeast, having a radius of 8000 feet, said beginning of last-mentioned curve being distant easterly 110 feet at a right angle from said easterly line of the Pacific Electric Bailway Fight of Way; thence southeasterly along said last mentioned curve 3514.90 feet to the end of same; thence S.44°16'50" E. tangent to said last-mentioned curve 537.06 feet to a point in the westerly line of the 40s Angeles County Flood Control District's Pight of Way as described in a deed recorded in Book 12749, page 301, of Official Pocords of said County, distant N. 3°30'05" E. thereon and along the southerly prolongation thereof 1054.28 feet from the centerline of Dominguez Street, 66 feet wide, as shown on County Surveyor's M ap No. B-181, Sheet 3, on file in the office of the Surveyr of Los Angeles County.

Excepting from the above-described strip of land 300 feet wide that portion thereof lying westerly of said Easterly line of the Pacific Electric Failway Company's Right of Way.

The area of the above-described strip of land exclusive of the exception is 17.36 acres of land more or less.

PAPCEL NO. 313:

Those portions of Lots 4, 6, and 7 in Block D of the Subdivision of a Part of the Rancho San Pedro, known as the "Dominguez Colony," as shown on a map recorded in Book 1, pages 601 and 602, of Miscellaneous Records of Los Angeles County and in Book 32, pages 97 and 98 of Miscellaneous Records of said county as described in deeds to the Southern California Edison Company, Ltd. recorded in Book 6677 page 279, of Official Records of said county, in Book 6713, page 245, of Official Records of said county, in Pook 9627, page 66, of Official Records of said county, in Book 11636, page 338, of Official Records of said county, in Book 11663, page 240, of Official Records of said County and in Book 11677, page 267, of Official Records of said county, within a strip of land 320 feet wide, 160 feet on each side of the following described centerline:

Beginning at a point in the easterly line of the westerly 40 feet of Alameda Street, 60 feet wide, as shown on County Surveyor's Map No. B-181, Sheet 2, on file in the office of the Surveyor of Los Angeles County distant S. 7°29'45"F. thereon 541.76 feet from the westerly prolongation of the centerline of Artesia Street 25 feet wide as shown on County Surveyor's M ap No. B-723 on file in the office of the Surveyor of Los Angeles County; thence S. 40°17'18" F. 263.13 feet to the beginning of a tangent curve, concave to the southwest, having a radius of 674.50 feet; thence southeasterly along said curve 386.04 feet to the end of same, said end of curve being distant easterly 130 feet at a right angle from the easterly line of the Southern Pacific Bailroad Company's Bight of Way 100 feet wide as shown on said County Surveyor's Man No.F-181, Sheet 2; thence S. 7°29'45" F. tangent to said curve

197

F-17

198

and narallel to said easterly line of Pight of Way 649.69 feet to the beginning of a tangent curve, concave to the west, having a radius of 5956.48 feet; thence southerly along said lastmentioned curve and parallel to said easterly line of Pight of Way, 1630.30 feet to the end of same; thence S. 8º11'10" W. tangent to said last-mentioned curve and parallel to said easterly line of Right of Way 803.86 feet to the beginning of a tangent curve, concave to the east, having a radius of 2000 feet, said begin-ning of last-mentioned curve being distant easterly 130 feet at a right angle from said caster-ly line of Bight of Way; thence southerly along said last-mentioned curve 952.71 fect to the ond of same, said ord of curve being distant easterly 110 feet at a right angle from the easterly line of the Pacific Flectric Railway Right of Way, 190 feet wide, as shown on said County Surveyor's Map No. B-191, Sheet 2; thence S. 19°06'25" F. tangent to said last-mentioned curve and narallel to said easterly line of the Pacific Electric Pailway Fight of Way 3459.45 feet to the beginning of a tangont curve concave to the northeast, having a radius of 8000 feet, said beginning of last-mentioned curve being distant easterly 110 feet at a right angle from said easterly line of the Pacific Electric Rail-way Right of Way; thence southeasterly along said last-mentioned curve 3514.90 feet to the end of same; thence S.44º16'50" E. tangent to said last-mentioned curve 537.06 feet to a point in the westerly line of the Los Angeles County Flood Control District's Pight of Way as described in a deed recorded in Book 12749, page 301, of Official Records of said county, distant N. 3930105" F. thereon and along the southerly prolongation thereof 1054.88 feet from the cen-terline of Dominguez Street, 66 feet wide, as shown on County Surveyor's Man No. B-181, Sheet 3 on file in the office of the Surveyor of Los Angeles County.

The sidelines of the above-described strip of land are to be prolonged or shortened so as to terminate southeasterly in said westerly line of the Los Angeles County Flood Control District's Right of Way and the southerly prolongation thereof.

Excepting that portion of said Block D as granted to the Watson Land Company by a deed recorded in Book 11763, page 20, of Official Records of said county and that portion of Lot D as granted to the Del Amo Estate Company by a deed recorded in Book 11682, page 252, of Official Records of said county.

The area of the above described strip of land exclusive of the exceptions is 2.73 acres of land, more or less.

PARCFL NO. 321: Those portions of those certain parcels of land in Lots XI, XII, XIII AND XIV of the Hellman Tract, as shown on a map recorded in Book 2, pages 524 and 525, of Miscellaneous Pecords of Los Angeles County and in Book 32, pages 41 and

42. of Miscellaneous Records of said county, as described in a decree to Clara Hellman Heller, et al., recorded in Book 2060, page 399, of Official Records of said county and described in a deed to Clara Hellman Heller, et al., re-corded in Book 7774, page 206, of Official Re-cords of said county, within a strip of land 200 feet wide, 100 feet on each side of the following described centerline:

Beginning at a point in the easterly line of the westerly 40 feet of Alameda Street, 60 feet wide, as shown on County Surveyor's Map No. B-181, Sheet 2, on file in the office of the Surveyor of Los Angeles County distant S.7°29'45" E. thereon 541.76 feet, from the westerly prolongation of the centerline of Artesia Street, 33 feet wide, as shown on County Surveyor's Map No. B-723 on file in the office of the Surveyor of Los Angeles County; thence N. 40°17'18" W. 2555.51 feet to the beginning of a tangent curve, concave to the northeast, having a radius of 2000 feet; thence northwesterly along said curve 314.57 feet to the end of same; thence N. 31º16'36" W. tangent to said curve 975.61 feet to a point in the southerly line of Tract No. 3789, as shown on a map recorded in Book 41, page 23, of Maps, records of said county, distant S. 87°57'11" W. thereon 299.03 feet from the southeasterly corner of Lot 121 in said Tract No. 3789.

Excepting from the above described strip, of land that portion thereof lying westerly of the easterly line of the Pacific Electric Railway Company Right of Way 120 feet vide as described in a deed recorded in Book 1550, page 56, of Deeds, records of said county, and those portions thereof as described in a deed to the Los Angeles County Flood Control District recorded in Book 10714, Page 266, of Official Records of said county.

The sidelines of the above described strip of land 200 feet wide are to be prolonged or shortened so as to terminate southeasterly in the westerly line of said Alameda Street.

The area of the above described strip of land 200 feet wide exclusive of the exceptions is 11.96 acres of land more or less. DATED this 23nd day of May, 1941. B. REY SCHAUER

Presiding Judge. Copied by Harmon June 19, 194; compared by Stephens. #1101

PLATTED	ON	INDEX	MAP	NO.	-	<b>26</b> 32 30	BY	Green. 4-6.42 Green. 2.27.42 Hyde 4-28-42	
PLATTED	ON	CADAST	TRAL	MAP N	10.		ΒΥ	/	
PLATTED	ON	ASSES	SORI	5 BOOM	NO.	403 421 425 426 -	BY	strandwold 3-13-'42 Kinbell 5-20-'42 4tK <i>in5-3-27-42</i> - Mickey 1-21-42	
CHECKED	BY	H. M. KIMBA	$ALL_{426}^{421}$ (	CROSS	REFFI	RENCED	BY	R.F. Steen 7.7.4	1

Recorded in Book 18493 Page 107 Official Records, June 5, 1941. Justin Wojtkiewicz Grantor: Housing Authority of the City of Los Angeles Grantee: Nature of Conveyance: Warranty Deed Date of Conveyance: May 22, 1941. Gensideration: \$3355.00

199

Description: Lot 6 in Block "A" of the Clement Tract, as per map recorded in Book 17, Page 41, Miscellaneous Records in the office of said County. Accepted by Housing Authority M ay 26, 1941. Copied by Harmon June 20, 1941; compared by Stephens. #3 7ºK BY L. Willis -PLATTED ON INDEX MAP NO. ΒY PLATTED ON CADASTRAL MAP NO. 13 BY PW Atkin [ 12-16-4] PLATTED ON ASSESSOR'S BOOK NO. CROSS REFERENCED BY L. Willis 7-3-41 CHECKED BY H. M. KIMBALL Recorded in Book 18472 Page 128 Official Records, June 5, 1941. Barbara Caroline Ralph Grantor: Grantee: Housing Authority of the City of Los Angeles Nature of Conveyance: Warranty Deed Date of Conveyance: May 23, 1941. Consideration: \$1500.00 Granted for: Lot 20 in Block "B" of Clement Tract, as per Description: map recorded in Book 17, Page 41, Miscellaneous Records in the office of the County Recorder of said County. Accepted by Housing Authority May 29, 1941. Copied by Harmon June 20, 1941; compared by Stephens. #4 705 BY L. Willis PLATTED ON INDEX MAP NO. PLATTED ON CADASTRAL MAP NO. BY 13 BY PW. Atkins 12-16-41 PLATTED ON ASSESSOR'S BOOK NO. CROSS REFERENCED BY L. Willis 7.3.41 CHECKED BY H. M. KIMBALL Recorded in Book 18519 Page 22 Official Records, June 5, 1941. Grantor: William M. Nelson and Lillie M. Nelson Grantee: <u>Housing Authority of the City of Los Angeles.</u> Nature of Conveyance: Warranty Deed Date of Conveyance: May 19, 1941. Consideration: \$700.00 Granted for: Description: Lot 15 of Peck's Subdivision of Block 48 of San Pedro, as per map recorded in Book 18, Page 31, Miscellaneous Records in the office of the County Recorder of said County. Accepted by Housing Authority May 23, 1941. Copied by Harmon June 20, 1941; compared by Stephens #24. 2905 By L. Willis Platted on Index Map No. PLATTED ON CADASTRAL MAP NO. BY BY Mickey 2-6-42 291 PLATTED ON ASSESSOR'S BOOK NO.

CROSS REFERENCED BY L. Willis 7-3-41

CHECKED BY

H. M. KIMBALL

Recorded in Book 18426 Page 319 Official Records, June 5, 1941. Grantors: Augustin Riego Perez and Elizabeth Perez Housing Authority of the City of Los Angeles Grantee: Nature of Conveyance: Warranty Deed Date of Conveyance: May 9, 1941. \$1250.00 Consideration: Granted for: Lot 27 of Peck's Subdivision of Block 48 of Description: San Pedro, in the City of Los Angeles, as per map recorded in Boo k 18 Page 31 of Miscellan eous Records in the office of the County Recorder of said County. Accepted by Housing Authority M ay 23, 1941. Copied by Harmon June 20, 1941; compared by Stephens #25. 2905 PLATTED ON INDEX MAP NO. BY L. Willis PLATTED ON CADASTPAL MAP NO. BY PLATTED ON ASSESSOR'S BOOK NO. 291 BY Mickey 2-6-42 CHECKED BY N. N. KIMBALL CROSS REFERENCED BY L. Will'IS 7.7.4/ Recorded in Book 18452 Page 279 Official Records, June 5, 1941. Grantors: Vincente Perez and Ceclia Perez Grantee: <u>Housing Authority of the City of Los Angeles</u> Nature of Conveyance: Warranty Deed Date of Conveyance: May 9, 1941. \$850.00 Consideration: Granted for: Lot 29 of Peck's Subdivision of Block 49 of Description: San Pedro, in the City of Los Angeles, as per map recorded in Book 26 Page 84 of Miscellaneous Records in the office of the County Recorder of said County. Accepted by Housing Authority M ay 23, 1941. Copied by Harmon June 20, 1941; compared by Stephesn #26 2900 BY L. Willis PLATTED ON INDEX MAP NO. PLATTED ON CADASTRAL MAP NO. BY PLATTED ON ASSESSOR'S BOOK NO. 291 BY Mickey 2-6-42 CROSS REFERENCED BY L. Willis 7.7.4 H. M. KIMBALL CHECKED BY Recorded in Book 18472 Page 127 Official Records, June 5, 1941. The Roman Catholic Archbishop of Los Angeles, a Grantor: Corporation Sole Grantee: <u>State of California</u> Nature of Conveyance: Grant Deed Date of Conveyance: May 21, 1941. C.S.B - 386-2 Consideration: **#10.00** Granted for: That portion of New Calvary Cemetery as shown on map recorded in Book 84, Pages 41 and 42, of Description: Miscellaneous Records in the office of the Recorder of Los Angeles County, described as follows: Beginning at the Southwest corner of said Cemetery, as shown on said map (said point of beginning being formerly the southwest corner of Lot 6 of H. W. Mills Subdivision of that portion of E-47

on map recorded in Book 22, Page 18, of Miscellaneous Records in the office of the Recorder of said County); thence Northerly along the westerly line of said New Calvary Cemetery, a distance of 18 feet; thence Southeasterly in a direct line to a point on the southerly line of said N ew Calvary Cemetery, distant thereon 16 feet easterly from the point of beginning; thence Westerly along said southerly line, 16 ft. to the point of beginning. Accepted by State\_of California, M ay 29, 1941. Copied by Harmon June 20, 1941; compared by Stephens. #1053 7 BY Hyde 11-7-41 PLATTED ON INDEX MAP NO. BY De Lancey 8-20-41 PLATTED ON CADASTRAL MAP NO. 120 8 233 BY Strandwold 5-20-42 PLATTED ON ASSESSOR'S BOOK NO. 304 CROSS REFERENCED BY L Willis 7.7-41 CHECKED BY Recorded in Book 18474 Page 191 Official Records, June 5, 1941. Grantor: County of Los Angeles Grantee: <u>Nellie Adams</u> Nature of Conveyance: Grant Deed Date of Conveyance: May 20, 1941. Consideration: \$1.00 Granted for: Description: That portion of the southerly 10 feet of Lot D, tract Number 180, as shown on map recorded in Book 13, page 198, of Maps, records of the County of Los Angeles, which lies between the northerly prolongations of the westerly line of Lot 336, said tract, and of the easterly line of Lot 337, said tract. Copied by Harmon June 20, 1941; compared by Stephens. #1188 3605 BY L. Willis PLATTED ON INDEX MAP NO. 998233BY Carrington 68-42 PLATTED ON CADASTRAL MAP NO. PLATTED ON ASSESSOR'S BOOK NO. 314 of BY Strandword 5-25-42 CHECKED BY CARL M. STRANDWOLD CROSS REFERENCED BY L. Willis 3-25-42 Recorded in Book 18508 Page 55 Official Records, June 5, 1941. John L. Jakowsky Grantor: C.S.B 1498-3 County of Los Angeles Grantee: Nature of Conveyance: Easement

the Rancho San Antonio known as the Gephard Tract, as shown

Date of Conveyance: April 22, 1941. Consideration:

Granted for: Alameda Street Search #24 - 4, Rd. Dist.409 Description: That portion of the San Antonio Rancho, as shown on map recorded in Book 1, page 389, of Patents, records of the County of Los Angeles, within the following described boundaries:

Beginning at the most easterly corner of the parcel of land shown as Lot A on Map in Book 13, page 44, of Record of Surveys, on file in the office of the Recorder of said county; thence North 10°28'30" West along the easterly line of said parcel a distance of 180 feet; °21'20" West to a line parallel with and 31 feet

ly line of said parcel a distance of 180 feet; thence N. 89°21'20" West to a line parallel with and 31 feet westerly, measured at right angles, from said easterly line;

thence S. 10°28'30" East along said parallel line 180 feet to the southerly line of said parcel; thence S. 89°21'20" East along said southerly line to the point of beginning. TO BE KNOWN AS ALAMEDA STREET. Form Approved by W. B. McKesson Approved as to Description: F. S. Dodds, May 19, 1941. Accepted by Board of Supervisors May 27, 1941, Min. Vol. 268 Page -Copied by Harmon June 20, 1941; compared by Stephens. #1554 26 BY Hyde 11-28-41 PLATTED ON INDEX MAP NO. 908217 BY F. TOBIAS 11-13-41 PLATTED ON CADASTRAL MAP NO. BY Atkins 1-22-42 PLATTED ON ASSESSOR'S BOOK NO.93 CROSS REFERENCED BY L. Willis 8-12-41 CHECKED BY H. M. KIMBALL Recorded in Book 18426 Page 318 Official Records, June 5, 1941. George W. Elkins and Anita Elkins County of Los Angeles Grantors: Grantee: Nature of Conveyance: Easement Date of Conveyance: April 12, 1941. Consideration: Granted for: <u>Alameda Street</u> Search No. 18 - 5 COMPLETE AS TO SIGNATURES m M B 242 -35-36 C. S. Map No. Road Dist. No. 114 Description: That portion of the Rancho Santa Gertrudes, as shown on map recorded in Book 1, pages 156, et seq., of Patents, in the office of the Recorder of the County of Los Angeles, within the followof the county of hos Angeles, within the formation ing described boundaries: Beginning at the intersection of the northeasterly boundary of Tract No. 2723, as shown on map recorded in Book 27, page 84, of Maps, in the office of said recorder, with the northwesterly line of Patton Road (formerly College Road No. 3) as described in dood recorded in Book 178, page 247, of Deeds, in the ofin deed recorded in Book 178, page 247, of Deeds, in the of-fice of said recorder; thence northwesterly along said north-easterly boundary to the southwesterly prolongation of the northwesterly-line of that certain parcel of land described in deed to Julia W. Butler recorded in Book 696, page 200, of said Deeds; thence northeasterly along said prolongation and said last mentioned northwesterly line to a line parallel with and 30 feet northeasterly, measured at right angles, from said northeasterly boundary; thence southeasterly along said parallel line to said northwesterly line of Patton Road; thence southewsterly in a direct line to the point of beginning. TO BE KNOWN AS ALAMEDA STREET. Accepted by Board of Supervisors May 27, 1941. Vol. Min. 268 Page --Form approved by: W. B. McKesson Description approved by: F. S. Dodds, May 21, 1941. Copied by Harmon June 20, 1941; compared by Stephens. #1555 BY EL.Stimple 7-17-41 PLATTED ON INDEX MAP NO. 33 PLATTED ON CADASTRAL MAP NO. 84 8-245 BY PLATTED ON ASSESSOR'S BOOK NO. 851 of BY Moore 1-21-42 CROSS REFERENCED BY L. Willis 7-17-4 CHECKED BY H. M. KIMBALL

203

204

Recorded in Book 18466 Page 212 Official Records, June 5, 1941 Grantor: William Mansfield Grantee: Conveyance: Easement -Nature of Conveyance: May 16, 1941. COMPLETE AS TO SIGNATURES Consideration: Granted for: <u>Sanitary Sewer</u> Search No. 10 - 1 C. S. M<sub>p</sub>a No. Road Dist. No. . 7 The southwesterly 6 feet of that certain parcel Description: of land in Lot B of the Rancho Santa Gertrudes Subdivided for the Santa Gertrudes Land Association, as shown on map recorded in Book 1, page 502, of Miscellaneous Records, in the office of the Recorder of the County of Los Angeles, conveyed to William M ansfield by deed recorded in Book 634, page 315, of Official Records, in the office of said Recorder. Accepted by Board of Supervisors May 27, 1941, Minutes, Vol. 268, Page -Form approved by W. B. McKesson Description approved by F. S. Dodds, May 21, 1941. Copied by Harmon June 20, 1941; compared by Stephens. #1556. 3 2 - 'SZ OK BY Haenke PLATTED ON INDEX MAP NO. PLATTED ON CADASTRAL MAP NO. 87 B237 BY OK BY Kineball 4-6-42 PLATTED ON ASSESSOR'S BOOK NO. 350 CHECKED BY H. M. KIMBALL CROSS REFERENCED BY Haenke 5.6.42 Recorded in Book 18435 Page 333 Official Records, June 5, 1941 THE PEOPLE OF THE STATE OF CALIFORNIA, On relation of the Department of Public C.F. 2139 Works of the State of California, No. 456028 Plaintiff, vs. FINAL ORDER OF JESSIE S. FARMER, et al., CONDEMNATION Defendants. IT IS HEREBY ORDERED, ADJUDGED, AND DECREED, that the following described parcels of land be and they are hereby condemned, in fee simple absolute, to become the property of the plaintiff for the uses and purposes set forth in said complaint, to-wit: as a site for a building for offices of the Department of Public Works of the State of California, said land being situated in the City of Los Angeles, County of Los Angeles, State of California, and particularly des-cribed as follows. cribed as follows: PARCEL 1 That portion of Lot 7 in Block 1 of Ord's Survey, in the City of Los Angeles, County of Los Angeles, State of California, as per map recorded in Book 53, page 66 et seq. of Miscellaneous Records of said County, described as follows:

Beginning at a point on the East line of Spring Street at the Southwest corner of Lot now or formerly owned by Peter Wilson, and being about 120 feet southerly from the Northwest corner of Block 1 of Ord's Survey of said city, as per map recorded in Book 53, page 66 of Miscellaneous Records of said Gounty, thence South 24-3/4° West along east line of Spring Street 60 feet, thence South 66° East by a line parallel to the southern boundary of said Peter Wilson's lot 148 3/4 feet, thence North 24° East 60 feet to the Southeast corner of Lot now or formerly of Peter Wilson, thence N. 66° W 148.3/4 feet along line of Peter Wilson's Lot to the point of beginning. Containing 8925 square feet.

PARCEL 2

That portion of Block 1 of Ord's Survey, in the <sup>C</sup>ity of Los Angeles, County of Los Angeles, State of California, as per map recorded in Book 53, page 66, et seq. of <sup>M</sup>iscellaneous Records of said County, described as follows:

Beginning at a point in the Easterly line of Spring Street, distant Southerly 60 feet from the Southwest corner of the lot now or formerly owned or claimed by Peter Wilson, said point of beginning being distant Southerly 180 feet more or less from the Northwest corner of said Block 1; thence Southerly along said Easterly line of Spring Street, 30 feet; thence Easterly parallel with the Southerly line of said Lot, now or formerly owned or claimed by Peter Wilson, 148.75 feet, more or less, to Center Place (now Harlem Place); thence Northerly along said <sup>C</sup>enter Place, 30 feet; thence Westerly 148.75 feet, more or less, to the point of beginning.

PARCEL 3

Containing 4463 square feet.

Those portions of Lots 6 and 7, in Block 1 of Ord's Survey, in the City of Los Angeles, County of Los Angeles, State of California, as per map recorded in Book 53, page 66 et seq. of Miscellaneous Records of said County, described as follows:

Beginning at the point of intersection of the Easterly line of Spring Street with the center line of a party wall referred to in an agreement between Miss L. J. Hammond and Doria Jones, dated December--1884, recorded in Book 137, page 256 of Deeds, Records of said County (said point of beginning being about 210 feet southerly from the South East corner of First and Spring Streets) thence Southerly along the Easterly line of Spring Street 40 feet more or less, to its intersection with the center line of the party wall referred to in an agreement between Miss L. J. Hammond and John F. Ponder, dated July 18th, 1883, recorded in Book 105, page 525 of Deed Records; thence Easterly along the center line of the party wall last referred to and the prolongation thereof 148 feet, more or less, to the Westerly line of Center Place (formerly Mott Alley) as established by deed from William N. Hutchinson to the City of Los Angeles, dated October 8th, 1879, recorded in Book 81, page 234 of said Deed Records; thence Northerly along said Westerly line of Center Place, 40 feet more or less to its intersection with the prolongation of the center line of the party wall first above referred to; thence Westerly 148 feet, more or less, to the place of beginning.

Containing 5920 square feet.

PARCEL 6

That portion of Block 1 of Ord's Survey, in the <sup>C</sup>ity of Los Angeles, County of Los Angeles, State of <sup>C</sup>alifornia, as per map recorded in Book 53, page 66 et seq. of <sup>M</sup>iscellaneous Records of said <sup>C</sup>ounty, described as follows:

Beginning at the Northwest corner of the land conveyed by. F. P. F. Temple to T. J. Baker by deed dated November 25, 1871, recorded in Book 18, Page 396 of Deeds, said point of beginning being a point in the West line of said Block 1 distant Northerly measured along said West line 120 feet from the Southwest corner of said Block; thence Northerly along the Westerly line of said Block, 45 feet to the Northwest corner of the land conveyed to

M ethodist Episcopal Church South, by deed recorded in Book 58, Page 293 of Deeds; thence Easterly along the Northerly line of the land so conveyed to said Church, 100 feet; thence Southerly parallel with the Westerly line of said Block and along the Easterly line of said land so conveyed to said Church, 15 feet; thence Easterly parallel with the Southerly line of said Block and along the Northerly line of the land so coneyed to said Church, 48.25 feet, more or less, to the Westerly line of a strip of land conveyed by William N. Hutchinson to the City of Los Angeles for an alleyway by deed dated October 8, 1879, recorded in Book 81, Page 234 of Deeds; thence southerly along said westerly lin e, 30 feet to the Northeast corner of said land so conveyed to said Baker, as aforesaid; thence Westerly along the Northerly line of said land so conveyed to said Baker, 148.25 feet, more or M ethodist Episcopal Church South, by deed recorded in Book 58, of said land so conveyed to said Baker, 148.25 feet, more or less, to the point of beginning.

Containing 5948 square feet. AND IT IS FURTHER ORDERED that a copy of this order and judgment be filed in the Office of the County Recorder of the County of Los Angeles, State of California, and thereupon the property hereinbefore described, and the title thereto, shall vest in the plaintiff, in fee simple absolute. DATED this 26th day of May, 1941.

B. REY SCHAUER Presiding Judge of the Superior Court. Copied by Harmon June 23, 1941; compared by Stephens. #1061 #1061. PLATTED ON: INDEX MAP NO. 3<u>ok</u> BY L. Willis PLATTED ON CADASTRAL MAP NO. BY PLATTED ON ASSESSOR'S BOOK NO. 22 Mickey 2-10-42 ΒY CROSS REFERENCED BY L. Willis 7-7-4 CHECKED BY

Recorded in Book 18470 Page 220 Official Records, June 6, 1941. Jean Baptiste Save, by Mrs. Lary Pujo, her attorney Grantor: in fact.

Grantee: <u>City of Los Angeles Housing Authority</u> Nature of Conveyance: Warranty Deed Date of Conveyance: June 3, 1941. Consideration: \$1500. Granted for: Description:

H. M. KIMBALL

Lots 5 and 6 of Janes' Subdivision of Block 47 of Town of San Pedro in the City of Los Angeles, County of Los Angeles, State of California, as per map recorded in Book 5, Page 591, of Miscel-laneous Records in the office of the County Re-

corder of said county, together with all improvements, hereditaments and appurtenances thereunto belonging, free and clear of all liens (except liens for current taxes and assessments), easements (except an easement for street purposes over the Southerly 5 feet of said property as condemned for the widening of First Street, by final decree of condemnation entered in Case  $N_{\odot}$ . 226185, Superior Court, a certified copy thereof being recorded in Book 8175 Page 185 in the office of the County Re-corder of Los Angeles County), restrictions, delinquent taxes and assessments, leases and encumbrances of any kind, existing or inchoate, and together with any and all right, title and interest of party of the first part in and to any streets or alleys adjoining or abutting upon said property. Accepted by Housing Authority of the City of Los Angeles, June 3, 1941. Copied by Harmon June 23, 1941; compared by Stephens. #1.

29er BY L. Willis PLATTED ON INDEX MAP NO. PLATTED ON CADASTRAL MAP NO. BY PLATTED ON ASSESSOR'S BOOK NO. 291. BY Mickey 2-6-42 ". M. KIMBALL CROSS REFERENCED BY L. WILLIS 7-7-41 CHECKED BY Recorded in Book 18433 Page 357 Official Records, June 6, 1941. Grantor: Lottie G. Sandstrom Housing Authority of the City of Los Angeles Grantee: Nature of Conveyance: Warranty Deed Date of Conveyance: March 24, 1941. Consideration: \$3000. Granted for: Description: Lot 5 of Peck's Subdivision of Block 49 of San Pedro, in the City of Los Angeles, as per map recorded in Book 26 Page 84 of Miscellaneous Records in the office of the County Recorder of said County. Accepted by Housing Authority of the City of Los Angelex, May 23, 1941. Copied by Harmon June 23, 1941; compared by Stephens. #2. 29 05 PLATTED ON INDEX MAP NO. BY L. Willis PLATTED ON CADASTRAL MAP NO. BY PLATTED ON ASSESSOR'S BOOK NO. 291 BY Mickey 2-6-42 H. M. KIMBALL CROSS REFERENCED BY L. Willis 7-7-4/ CHECKED BY Recorded in Book 18498 Page 76 Official Records, June 6, 1941. Grantors: Francisco de Leon and Maria R. de Leon Grantee: Housing Authority of the City of Los Angeles Nature of Conveyance: Warranty Deed Date of Conveyance: M ay 24, 1941. Consideration: \$4,000. Granted for: Lot 23 of the Myers Tract, as per map recorded in Book 11 Pages 65 to 87, inclusive, of Mis-Description: cellaneous Records in the office of the County  $R_ecorder$  of said County. Accepted by Housing Authority of the City of Los Angeles M ay 29, 1941. Copied by Harmon June 23, 1941; compared by Stephens. #3. 705 BY L. Willis PLATTED ON INDEX MAP NO. PLATTED ON CADASTRAL MAP NO. BY PLATTED ON ASSESSOR'S BOOK NO. ΒY CROSS REFERENCED BY L. Willis 7.7.4 CHECKED BY H. M. KIMBALL Recorded in Book 18491 Page 99, Official Records, June 6, 1941. Grantors: Clemence Save and Leona Melvin Grantee: <u>Housing Authority of the City of Los Angeles</u> Nature of Onveyance: <u>Warranty Deed</u> Date of Conveyance: <u>May 22. 1941</u>.

May 22, 1941.

E-47

208

Consideration: \$6,000. Granted for: Lot 22 in Block "B" of the Clement Tract, as per map recorded in Book 17, Page 41, Miscellaneous Records in the office of the County Recorder of Description: said County. Accepted by Housing Authority M ay 29, 1941. Copied by Harmon June 23, 1941; compared by Stephens. #4. 70% BY L. Willis PLATTED ON INDEX MAP NO. BY PLATTED ON CADASTRAL MAP NO. PLATTED ON ASSESSOR'S BOOK NO. ΒY CHECKED BY H. M. KIMBALL CROSS REFERENCED BY L. Willis 7-7-41 Recorded in Book 18468 Page 242 Official Records, June 6, 1941. Grantors: Ralph W. Evans, as Building and Loan Commissioner of the State of California, in charge of liquida-tion of The Mutual Building and Loan Association of Long Beach, By Rollin L. McNitt, Special Deputy. Grantee: Housing Authority of the City of Los Angeles. Nature of Conveyance: Warranty Deed. Date of Conveyance: April 24, 1941. \$350.00 Consideration: Granted for: Lot 17 of Janes' Subdivision of Block 47 of San Description: Pedro, in the City of Los Angeles, County of Los Angeles, State of California, as per map recorded in Book 5, Page 591 of Miscellaneous Records, in the office of the County Recorder of said County, together withall improvements, hereditaments and appurtenances thereunto belonging, free and clear of all lines (except liens for current taxes and assessments), easements (except an easement for street purposes over the Southerly 5 feet of said property as condemned for the widening of First Street, by final decree of condemnation entered in Case No. 226185, Superior Court; a certified copy thereof being recorded in Book 8175, page 185, in the office of the County Recorder of Los Angeles County), restrictions, delinguout taxes and assessments losses and ensumbrances of delinquent taxes and assessments, leases and encumbrances of any kind, existing or inchoate, and together with any and all right, title and interest of the first party in and to any streets or alleys adjoining or abutting upon said property. Accepted by Housing Authority May 15, 1941. Copied by Harmon June 23, 1941; compared by Stephens. #24. 29 25 BY L. Willis PLATTED ON INDEX MAP NO. PLATTED ON CADASTRAL MAP NO. BY 291 BY Mickey 2-6-42 PLATTED ON ASSESSOR'S BOOK NO. CROSS REFERENCED BY L. Willis 7-7-4 CHECKED BY H. M. KIMBALL Recorded in Book 18510 Page 61 Official Records, June 6, 1941. Esther Androff Grantor:

Grantor: Esther Androif Grantee: <u>Housing Authority of the City of Los Angeles</u> Nature of Conveyance: Warranty Deed Date of Conveyance: M ay 26, 1941. Consideration: \$1485.00 Granted for:

Description: Lot 18 of the Salt Lake Station Tract, in the City of Los Angeles, County of Los Angeles, State of California, as per map recorded in Book 7 Page 157 of Maps in the office of the County Recorder of said County.

Accepted by Housing Authority M ay 29, 1941. Copied by Harmon June 23, 1941; compared by Stephens. #25.

PLATTED ON INDEX M AP NO. 7° BY L. Willis PLATTED ON CADASTRAL MAP NO. BY PLATTED ON ASSESSOR'S BOOK NO. 13 BY PW. Atkins 12-16-21 CHECKED BY H. M. KIMBALL CROSS REFERENCED BY L. Willis 7-7-94

Recorded in Book 18459 Page 254 Official Records, June 6, 1941. Grantors: Albert John Scaramella and Ruby Gertude Scaram ella Grantee: Los Angèles City High School District of Los Angeles County. Nature of Conveyance: Grant Deed. Date of Conveyance: M ay 2, 1941. Consideration: \$10.00 Granted for:

Description: <u>PARCEL 1;</u> Lot 117 of Tract No. 1090, as per map recorded in Book 17, page 183 of Maps, in the office of the County Recorder of Said County. EXCEPT therefrom the northeasterly 45 feet thereof. <u>PARCEL 2:</u> The southeasterly 5 feet of Lot 116 of Tract No. 575, as per map recorded in Book 16, Page 189 of Maps, in the office of the County Recorder of said County.

BΥ

EXCEPT therefrom the northeasterly 45 feet thereof. FREE OF ENCUMBRANCE, EXCEPT: General and special taxes for the year 1941-42.

Accepted by Board of Education May 12, 1941.

Copied by Harmon June 23, 1 41; compared by Stephens. #533.

HATTED OF INDEX MAP NO. 41 CK BY L.Willis

PLATTED ON CADASTRAL MAP NO.

PLATTED ON ASSESSOR'S BOOK NO. 224 BY Juie ball 1-19- 42

CHECKED BY King Gall CROSS REFERENCED BY L. Willis 7-7-41

Recorded in Book 18427 Page 393, Official Records, June 6, 1941. THE HOUSING AUTHORITY OF THE COUNTY OF LOS ANGELES) a public body, corporate and politic, No. 450-587

vs. FRANK R. FIGUEROA, et al.,

Defendants. )

Plaintiff,

(<u>Parcel No.34</u>)

FINAL JUDGMENT

NOW, THEREFORE, IT IS ORDERED, ADJUDGED AND DECREED: That the real property hereinabove referred to and described as Parcel No. 34 in the complaint of the plaintiff on file herein, and in the interlocutory judgment herein referred to, be and the same is hereby condemned as prayed, and plaintiff, THE HOUSING AUTHORITY OF THE COUN TY OF LOS ANGELES, does take and acquire the fee title in and to said parcels of land described

210

in the complaint of the plaintiff on file herein. Said parcel of land is more particularly described as follows, to-wit: 34: PARCEL NO. Lot 201 of Tract No. 4824, in the County of Los Angeles, State of California, as per map recorded in Book 52 Page 74 of Maps, in the office of the County Recorder. DONE IN OPEN COURT, this 4 day of June, 1941. CHARLES E. HAAS Judge of the Superior Court. Copied by Harmon June 23, 1941; compared by Stephens. #1706. 36°K BY L. Willis -PLATTED ON INDEX MAP NO. PLATTED ON CADASTRAL MAP NO. 126 B 237 BY De Lancey 9-8-41 PLATTED ON ASSESSOR'S BOOK NO. BY CROSS REFERENCED BY L. Willis 77-41 CHECKED BY H. M. KIMBA'I Recorded in Book 18462 Page 243 Official Records, June 7, 194 Grantors: Julia L. Chamberlain, Lulu Anderson Springborn, Clarissa Foley, Maud Eastin, Ella Melody, Olive Darling, Elin Uddenberg Parker, As "Trustees of Peniel Missions", for the benefit of "PENIEL MISSIONARY SOCIETY", an unincorporated religious Grantee: Housing Authority of the City of L os Angeles Nature of Conveyance: Warranty Deed. Date of Conveyance: April 9, 1941. \$850.00 Consideration: Granted for: That part of Lot 4 of Peck's Subdivision of Block Description: 49, of Town of San Pedro, in the City of Los Angeles, as per map recorded in Book 26 Page 84 Miscellaneous Records in the office of the County Recorder of said County, described as follows: Beginning at the Southwest corner of said Lot; thence North along the West line thereof 35 feet; thence East parallel with the South line of said Lot, 25 feet; thence South parallel with the West line of said Lot, 35 feet to the South line of said Lot; thence West along said line 25 feet to the point of beginning; Accepted by Housing Authority May 15, 1941. Copied by Harmon June 24, 1941; compared by Stephens. #12 29er BY L. Willis PLATTED ON INDEX MAP NO. PLATTED ON CADASTRAL MAP NO. BY PLATTED ON ASSESSOR'S BOOK NO. 291 BY Mickey 2-6-42 CROSS REFERENCED BY L Willis 7-8-41 CHECKED BY H. M. KIMBALL Recorded in Book 18483 Page 169 Official Records June 7, 1941. Grantors: Jose Orozco and Mariana Orozco Grantee: <u>Housing Authority of the City of Los Angeles</u> Nature of Conveyance: Warranty Deed Date of Conveyance: M ay 22, 1941.

Consideration: \$2,000.00 Granted for:

Description: Lot 26 in Block "B" of the Clement Tract, as per map recorded in Book 17, Page 41, Miscellaneous Records in the office of the County Recorder of said County. Accepted by Housing Authority May 29, 1941. Copied by Harmon June 24, 1941; compared by Stephens. #15. 7 25 BY L. Willis <del>PLATTED ON</del> INDEX MAP NO. PLATTED ON CADASTRAL M AP NO. BY PLATTFD ON ASSESSOR'S BOOK NO. 13 BY PW Atkins 12-16-41 CROSS REFERENCED BY L. Willis 7-8-4/ CHECKED BY H. M. KIMBALL Recorded in Book 18505 Page 81 Official Records, June 7, 1941. Sadie M. Kegel and Frank G. Kegel Grantors: Grantee: <u>Housing Authority of the City of Los Angeles</u> Nature of Conveyance: Warranty Deed Date of Conveyance: May 23, 1941. \$2050.00 Consideration: Granted for: Description: Lot 71 of the Myers Tract, as per map recorded in Book 11, Page 87, Miscellaneous Records in the office of the County Recorder of said County. Accepted by Housing Authority M ay 29, 1941. Copied by Harmon June 24, 1941; compared by Stephens. #17. 7er BY L. Willis PLATTED ON INDEX MAP NO. PLATTED ON CADASTRAL MAP NO. BY PLATTED ON ASSESSOR'S BOOK NO. BY -CROSS REFERENCED BY L. Willis 7-8-9/ CHECKED BY H. M. KIMBALL Recorded in Book 18498 Page 98 Official Records, June 7, 1941. Grantors: Lottie C. Paules, Anne B. Jenkins, Cathy L. Watson. Grantee: <u>Hawthorne School District of Los Angeles County</u>. Nature of Conveyance: Grant Deed Date of Conveyance: March 14, 1941. Consideration: \$10.00 Granted for: South 1/2 of Lot 14, Block B, Tract No. 3044, as per map recorded in Book 29, Page 49 of Maps, Records of Los Angeles County. SUBJECT TO: Covenants, Conditions, Restrictions Description: and Taxes of Record. Accepted by School Board of the Hawthorne Elementary School District, March 27, 1941.. Copied by Harmon June 24, 1941; compared by Stephens. #468. 2500 BY L. Willis <del>PLATTED ON</del> INDEX MAP NO. PLATTED ON CADASTRAL MAP NO. BY Moore 1-6-42 PLATTED ON ASSESSOR'S BOOK NO. 48848 BY CHECKED BY M. M. KIMBALL CROSS REFERENCED BY L. Willis 7-8-41 E-47

212

Pecorded in Book 18483 Page 177 Official Records, June 7, 1941. Grantors: Royce H. Arnold and Alesia T. Arnold Grantee: <u>State of California</u> Nature of Conveyance: Grant Deed CS **B-1691** Date of Conveyance: M ay 19, 1941. Consideration: \$10.00 Sht 1 Granted for: Freeway A strip of land 19 feet wide, being the Southerly 19 feet of Lot 44 of Tract No. 2772, as per map recorded in Book 28, pages 77 and 78 of Maps, in the office of the County Recorder of said Description: County. EXCEPTING THEREFROM the West 50 feet thereof. This conveyance is made for purposes of a freeway, and, for the considerations named above, the grantors hereby grant to the grantee all rights of ingress to or egress from grantors' remaining property, to or from said freeway. Accepted by State of California June 2, 1941. Copied by Harmon June 24, 1941; compared by Stephens. #976 PLATTED ON INDEX MAP NO. BY Green. 1-26-42 **4**4 -PLATTED ON CADASTRAL MAP NO. /38 B 257 BY De Lancey 10-8-41 BY Might 1. - +-375 PLATTED ON ASSESSOR'S BOOK NO. CROSS REFERENCED BY L. Willis 7-15-91 CHECKED BY N. M. KIMBALL Recorded in Book 18436 Page 286 Official Records, June 7, 1941. Louisa <sup>H</sup>eredia Grantor: Grantee: <u>State of California</u> Nature of Conveyance: Grant Deed Date of Conveyance: May 22, 1941. C.S.B-1525-3 Consideration: \$10.00 Freeway Granted for: That portion of Lot 14 in Block 17 of De Soto Description: Heights, as per map recorded in Book 31, pages 71 and 72 of Miscellaneous Records of said County, included within the following described boundary lines: Beginning at the northwest corner of said Lot; thence Easterly along the northerly line of said Lot to the northeast corner of said Lot; thence Southerly along the easterly line of said Lot, a distance of 6.50 feet; thence Westerly in a direct line to a point in the westerly line of said Lot, distant thereon 17.00 feet southerly from said northwest corner; thence Northerly along said westerly line a dis-tance of 17.00 feet to the point of beginning. EXCEPTING THEREFROM that portion thereof included within the parcel of land conveyed to the State of California by deed recorded in Book 17166, page 17 of Official Records of said County. This conveyance is made for purposes of a freeway and adjacent outer highway and, for the considerations named above, the grantor hereby grants to the grantee all rights of ingress to or egress from grantor's remaining property, to or from said freeway, provided, however, that such remaining property of the grantor shall abut upon and have access to said outer highway which will be connected with said freeway only at such points as may be establised by public authority. Accepted by State of California May 29, 1941. Copied by Harmon June 24, 1941; compared by Stephens. #979.

PLATTED ON INDEX MAP NO.

PLATTED ON CADASTRAL MAP NO.

\$10.00

Freeway

7 BY Hyde 11-7-41 BY

8 BY Atkins 12-18-41

PLATTED ON ASSESSOR'S BOOK NO.

Consideration:

Granted for:

CROSS REFERENCED BY L. Willis 7-15-41 CHECKED BY M. M. KIMBALL

Recorded in Book 18426 Page 333 Official Records, June 7, 1941. Grantors: Biagio Serracino and Rose Serracino State of California Grantee: Nature of Conveyance: May 21, 1941. ......C.6.B-1525-3

Description: A strip of land 5 feet vide, being the Northerly 5 feet of Lots 10 and 11 in Block 17 of De Soto Heights, as per map recorded in Book 31, pages 71 and 72 of Miscellaneous Records of said County. PARCEL 1: Excepting therefrom that portion thereof conveyed to the State of California by deed recorded in Book 17181, page 285 of Official Records of said County.

PARCEL 2: That portion of Lot 13 in Block 17 of De Soto Heights, as per map recorded in Book 31, pages 71 and 72 of Miscellaneous Records of said County, described as foll ows:

Beginning at a point in the westerly line of said Lot 13 distant thereon 5 feet southerly from the northwest corner of said Lot; thereon b leet southerly from the northwest the northerly line of said Lot a distance of 13 feet; thence Westerly in a direct line to a point in said westerly line distant thereon 1.50 feet southerly from the point of beginning; thence Northerly along said westerly line, a distance of 1.50 feet to the point of beginning.

This conveyance is made for purposes of a freeway and adjacent outer highway and, for the considerations nam ed above, the grantors hereby grant to the grantee all rights of ingress to or egress from grantors' remaining property, to or from said freeway, provided, however, that such remaining property of the grantors shall abut upon and have access to said outer highway which will be connected with said freeway only at such points as may be established by public authority. Accepted by State of California May 29, 1941. Copied by Harmon June 24, 1941; compared by Stephens. #981

PLATTED ON INDEX MAP NO.

7 BY Hyde 11-7-41

ΒY

PLATTED ON CADASTRAL MAP NO.

PLATTED ON ASSESSOR'S BOOK NO. 8 BY A+kmis 12-18-41

CROSS REFERENCED BY L Willis 7-15-41 CHECKED BY M. M. KIMBALL

Recorded in Book 18498 Page 91 Official Records, June 7, 1941. Grantor: Income Syndicate, Incorporated C. C. 2132 Grantee: <u>State of California</u> Nature of Conveyance: Grant Deed (Corporation) Date of Conveyance: May 20, 1941. #3385.90 and the opening of Cypress Avenue, Consideration: adjoining our property.

Granted for:

È-47

Description: PARCEL 1:

Lots 10 and 33 in Block 4 of Amended Map of the Subdivision of the Eastern Portion of the Jeffries Tract, as per map recorded in Book 29, page 44 of Miscellaneous Records of said County.

EXCEPTING THEFEFROM, those portions thereof described as a whole as follows:

Beginning at the most Southerly corner of said Lot 33; thence N. 48°03'20" E., along the Southeasterly line of said Lot 33, a distance of 18.84 feet; thence N.0°29' 56" E., a distance of 13.50 feet to a point on the Southwesterly line of Cypress Avenue 110 feet wide, described in deed to the State of California recorded in Book 17656, page 386 of Official Records of said County; thence N. 47°03'28" W., along said Southwesterly line of Cypress Avenue, a distance of 225.52 feet; thence N. 89°30'24" W., a distance of 13.39 feet to a point on the Southwesterly line of said Lot 10, distant thereon, S. 42°25'20" E., 0.92 feet from the intersection thereof with the Southeasterly line of Figueroa Street (formerly Dayton Avenue), condemned in a certain action by the City of Los Angeles, a certified copy of the Final Decree therefor having been recorded in Book 13193, page 390, of Official Records of said County; thence S. 42°25'20" E., along the Southwesterly lines of said Lots 10 and 33, a distance of 243.62 feet to the point of beginning.

ALSO EXCEPTING from said Lot 10 that portion thereof described in deed to the Los Angeles Terminal Railway Company, recorded in Book 765, page 114 of Deeds, records of said County.

PARCEL 2: That portion of Lot 9 in Block 4 of Amended Map of the Subdivision of the Eastern Portion of the Jeffries Tract, as per map recorded in Book 29, page 44 of Miscellaneous Records of said County, described astfollows:

said County, described as follows: Beginning at the intersection of the Northeasterly line of said Lot 9 with the Southeasterly line of said Figueroa Street; thence S. 42°25'20" E., along said Northeasterly line of said Lot 9, a distance of 0.92 feet; thence N. 89°30'24" W., a distance of 1.37 feet to a point on said Southeasterly line of Figueroa Street, distant thereon, S. 48°02'40" W., 1.00 foot from said point of beginning; thence N. 48°02'40" E., along said Southeasterly line of Figueroa Street, a distance of 1.00 foot to said point of beginning. Accepted by the State of California June 2, 1941. Copied by Harmon June 24, 1941; compared by Stephens. #982.

PLATTED ON INDEX MAP NO.

8 BY Hyde 10-28-41

ΒΥ

CROSS REFERENCED BY L.Willis 7-15-41

PLATTED ON CADASTRAL MAP NO.

PLATTED ON ASSESSOR'S BOOK NO. 6/0

BY Atkins 3-17-42

CHECKED BY H. M. KIMBALL

E-47

Recorded in Book 18460 Page 256 Official Records, June 7, 1941. Grantors: Param ount Theaters, Inc., Grantee: <u>State of California</u> Nature of Conveyance: Quitclaim deed (corporation) Date of Conveyance: May 20, 1941. Consideration: \$1.00 Granted for:

Description: Same as E:47-213; Book 18498 Page 91 Official Records, June 7, 1941. Accepted by State of California June 2, 1941. Copied by Harmon June 24, 1941; compared by Stephens. #984. PLATTED ON INDEX MAP NO. BY PLATTED ON CADASTRAL MAP NO. BY PLATTED ON ASSESSOR'S BOOK NO.6/O CK BYAtkins 3-17-42 CHECKED BY H. M. KIMBALL CROSS REFERENCED BY L. Willis 7-15-41

Recorded in Book 18491 Page 105 Official Records, June 7, 1941. Grantors: Thomas M. Ingman and Katherene Irene Ingman Grantee: <u>StatesofsEalifornie</u> Housing Authority of the City of L.A. Nature of Conveyance: Warranty Deed Date of Conveyance: May 23, 1941. Consideration: \$1,100.00 Granted for: Description: Lot 18 of Peck's Subdivision of Block 49 of San

Description: Lot 18 of Peck's Subdivision of <sup>B</sup>lock 49 of San Pedro, in the City of Los Angeles, <sup>C</sup>ounty of Los Angeles, State of California, as per map recorded in Book 26, <sup>P</sup>age 84, <sup>M</sup>iscellaneous Records in the office of the County Recorder of said County, together with all improvements, hereditaments and appurtenances thereunto belonging, free and clear of all liens (except liens for current taxes and assessments), easements (except an easement for street purposes over the Southerly 10 feet of said land as condemned for the videning of Third Street, by final decree of condemnation entered in Case No. 229344, Superior Court, a certified copy (mereof being recorded in Book 11670, Page 222, Official Records), restrictions, delinquent taxes and assessments, leases and Sncumbrances of any kind, existing or inchoate, and together with any and all right, title and interest of party of the first part in and to any streets or alleys adjoining or abutting upon said property. Accepted by Housing Authority of the City of Los Angeles, <sup>M</sup>ay 29,

1941. Copied by Harmon June 24, 1941; compared by Stephens. #13.

BY

PLATTED ON: INDEX MAP NO. 29 0K BY L. Willis

PLATTED ON CADASTRAL MAP NO.

PLATTED ON ASSESSOR'S BOOK NO. 29/ BY Mickey 2-6-42

CHECKED BY N. M. KIMBALL CROSS REFERENCED BY L. Willis 7-15-41

Recorded in Book 18527 Page 13 Official Records, <sup>J</sup>une 9, 1941. Grantors: Luke Furlong and Bridie Furlong Grantee: <u>Housing Authority of the City of Los Angeles</u> Nature of Conveyance: Warranty Deed Date of Conveyance: May 23, 1941. Consideration: \$1300.00 Granted for: Lot 3 of Description: The Westerly 30 feet of Tract No. 1121, in the City of Los Angeles, as per map recorded in Book 17 Page 107 of Maps in the office of the County

Recorder of said County. Accepted by Housing Authority June 2, 1941.

215

E\_ 47

Copied by Harmon June 25, 1941; compared by Stephens. #1 7er BY L. Willis PLATTED ON INDEX MAP NO. PLATTED ON CADASTRAL MAP NO. /08 B 2/3 BY. DeLoncey 8-18-41 BY PLATTED ON ASSESSOF'S BOOK NO. 2.24 CROSS REFERENCED BY L. Willis 7-16-41 CHECKED BY Recorded in Book 18505 Page 93 Official Records, <sup>J</sup>une 9, 1941 Grantors: Aurelio Garcia, <sup>M</sup>argarita T. Garcia, Frank G. <sup>H</sup>ol-man and Sally M. <sup>H</sup>olman. Grantee: <u>Housing Authority of the City of Los Angeles</u> Nature of Conveyance: Warranty Deed 1941Nature of Conveyance: Marranty Dee Date of Conveyance: May 20, 1941. Consideration: \$3000.00 Granted for: Lot 13 of Salt Lake Station Tract, in the <sup>C</sup>ity of Los Angeles, <sup>C</sup>ounty of Los Angeles, State of California, as per map recorded in Book 7 Description: page 157 of Maps in the office of the County Recorder of said county. Accepted by Housing Authority May 23, 1941. Copied by Harmon June 25, 1941; compared by Stephens. #6 705 -PLATTED ON INDEX MAP NO. BY L. Willis PLATTED ON CADASTRAL MAP NO. BY 13 : BY PLATTED ON ASSESSOR'S BOOK NO. CHECKED BY H. M. KIMBALL CROSS PEFERENCED BY L. Willis 7-16-41 Recorded in Book 18519 Page 55 Official Records, June 9, 1941 Grantors: Frank Jemison and Jeannette Jemison Grantee: <u>County</u> Road Deea Nature of Conveyance: Road Deea Conveyance: March 30, 1940. County of Los Angeles Date of Conveyance: Consideration: <u>11 O Street East</u> Granted for: **COMPLETE AS TO SIGNATURES** Search No. 3 -5 C. S. Map No. Rd. Dist. No. 508 The easterly 30 feet of the southeast quarter of Section 16, Township 6 North, Range 10 West, S.B.M. Description: To be known as 110th Street East Accepted by Board of Supervisors, June 3, 1941, Minutes, Vol. 268, Page --Form Approved by W. B. McKesson Description Approved by F. W. Haskell, May 23, 1941. Copied by Harmon June 25, 1941; compared by Stephens. #984. 66 PLATTED ON INDEX MAP NO. BY Green . 3- 11.42 PLATTED ON CADASTRAL MAP NO. · BY PLATTED ON ASSESSOR'S BOOK NO. ВΥ CPOSS REFERENCED BY L. Willis 10-10-41 CHECKED BY N. M. KIMBALL

216

317 Recorded in Book 18518 Page 37 Official Pecords, June 9, 1941. Grantors: A. B. Terry and Lizzie M. Terry Grantee: <u>County of Los Angeles</u> Nature of Conveyance: Road Deed **COMPLETE AS TO SIGNATURE** COMPLETE AS TO SIGNATURES Date of Conveyance: Sept. 6, 1940. C.S. 8043 Consideration: Granted for: Lomita Boulevard Search No. 3 - 4 C. S. M ap No. Road Dist. No. 408 Description: The southwesterly 50 feet of Lot 30, Tract No. 47, as shown on map recorded in Book 12, page 181 of Maps, records of the County of Los Angeles. To be known as Lomita Boulevard. Accepted by Board of Supervisors June 3, 1941, Minutes Vol. 263 Page --Form approved by W. B. M ckesson Description Approved by: F. W. Haskell, October 1, 1940. Copied by Harmon June 25, 1941; compared by Stephens. #985. 28 BY Booth - 12-15-41 PLATTED ON INDEX MAP NO. . PLATTED ON CADASTRAL MAP NO. BY BY Attins 1-6-42 PLATTED ON ASSESSOR'S BOOK NO. 718 CROSS REFERENCED BY L. Willis 7-18-41 CHECKED BY H. M. KIMBALL Recorded in Book 18477 Page 203 Official Records, June 9, 1941. Grantor: Coy C. Griffin Grantee: <u>County of Los Angeles.</u> Nature of Conveyance: Road Deed Date of Conveyance: April 24, 1941. CSB 1498-2 Consideration : Alameda Street Granted for: Search No. 25-12 C. S. Map No. Road Dist. No. 409 The easterly 31 feet of Lots 4, 5, 6, and 7, Block H, Watts Park Tract, as shown on map recorded in Book 8, page 70, of Maps, records Description: of the County of Los Angeles. To be known as Alameda Street Accepted by Board of Supervisors June 3, 1941. Minutes Vol. 268, Page --Form approved by: W. B. McKesson Description approved by: F. W. Haskell, May 23, 1941. Copied by Harmon June 25, 1941; compared by Stephens. #986 PLATTED ON INDEX MAP NO. 26 BY Hyde 12-2-41 PLATTED ON CADASTRAL MAP NO. 87B2K ΒY F. TOBIAS 10-7-41 BY Mickey 1-5-42 390 PLATTED ON ASSESSOR'S BOOK NO. CHECKED BY H. M. KIMBALL CROSS REFERENCED BY L. Willis 7-16-41 Recorded in Book 18434, Page 381 Official Records, June 9, 1941. Grantors: Jacob Cohen and Fannie Cohen Grantee: County of Los Angeles E-47

Date of Conveyance: May 6, 1941. **COMPLETE AS TO SIGNATURES** Consideration: Alameda Street Granted for: C.5.B 1498-4 Search 23 - 39 C. S. Map No. B-479 Road Dist No. 201 That portion of fractional Section 27, Township 2 South, Range 13 West, S.B.M. which lies with-in the easterly 31 feet of Parcel 3 as shown on map in Book 17, page 50, of Record of Surveys on file in the office of the Recorder of the County Description: of Los Angeles. To be known as Alameda Street. Accepted by Board of Supervisors, June 3, 1941. Desc.Appr.F.W.Haskell Minutes Vol. 268, Page -- Form. Appr. by:W. B. M cKesson 5/22/41 Copied by Harmon June 25, 1941; compared by Stephens. #987 7 BY Hyde 11-12-41 PLATTED ON INDEX MAP NO. BY F. TOBIAS 11-27-41 PLATTED ON CADASTRAL MAP NO. 998217 PLATTED ON ASSESSOR'S BOOK NO. 83 BY Atkins 12-23-41 CROSS REFERENCED BY: L. Willis 8-8-41 CHECKED BY M. M. KIMBALL Recorded in Book 18522 Page 37, Official Records, June 9, 1941. Harry Hendrie Grantor: County of Los Angeles Grantee: Nature of Conveyance: Road Deed. Date of Conveyance: April 28, 1941. Consideration: COMPLETE AS TO SIGNATURES Granted for: <u>Avenue Q-8</u>. Search No. 6 - 4 C. S. Map No. Road Dist. #508 Description: The southerly 30 feet of the southeast quarter of the northwest quarter of Section 25, Township 6 North, Range 9 West, S.B.M. To be known as Avenue Q-8. Accepted by Board of Supervisors June 3, 1941.Form.Appr. W.B.M cKesson Minutes, Vol. 268, Page -- Desc.Appr. F.W.Haskell 5/22/41 Copied by Harmon June 25, 1941; compared by Stephens. #988. BY Green 3.20-42 PLATTED ON INDEX MAP NO. 67 PLATTED ON CADASTRAL MAP NO. BY PLATTED ON ASSESSOR'S BOOK NO. 121 BY Mickey 12-26-41 CPOSS REFERENCED BY CHECKED BY H. M. KIMBALL L. Willis 10.30-4 Recorded in Book 18492 Page 154 Official Records, June 9, 1941. Grantors: Charlotte S. Rinear and S. H. Rinear County of Los Angeles Grantee: Nature of Conveyance: Road Deed Date of Conveyance: April 28, 1941. Consideration: Granted for: 4th Street West

Seagch<sub>M</sub>No. 1 - 1 Road Dist. No. 5

Nature of conveyance: Road Deed

Description:

The price of the north half of the northeast quality of Section 2?, Township 7 North, Hange 12 Wett, S.B.B.& M, within a strip of land 60 feeturide lying 30 feet on each side of the westerly line of that certain parcel of land described in deed to George W. White, et ux,

recorded in Book 7454, Page 287, of Official Records, in the office of the Becorder of the County of Los Angeles. To be known as 4th Street West. Accepted by Board of Supervisors, June 3, 1941. Minutes, Vol. 268, Page --FormoApproved by W. B. McKesson Description Approved by F. W. Haskell, May 22, 1941. Copied by Harmon June 25, 1941; compared by Stephens. #989.

PLATTED ON INDEX MAP NO.70BYGreen. 3. 23. 42PLATTED ON CADASTRAL MAP NO.BYPLATTED ON ASSESSOR'S BOOK NO.72BYMickey 1- 22-42CHECKED BYN. M. MARGANCPOSS REFERENCED BYL. Willis 7-18-41

Recorded in Book 18472 Page 157 Official Records June 9, 1941. Grantors: Edward O. Smith and Lettie E. Smith Grantee: County of Los Angeles Nature of Conveyance: Road Deed Date of Conveyance: April 21, 1941. Consideration: Granted for: Clara Street Search No. 5 - 38 C. S. Map No. Road District #114 Description: The northerly 5 feet of the easterly 30 feet of the westerly 90 feet of Lot 8, Block E, Tract No. 1662, as shown on map recorded in Book 21, pages 10 and 11, of Maps, Records of the County of Los Angeles. To be known as Clara Street.

Accepted by Board of Supervisors, June 3, 1941, Min. Vol. 268 Page --Form approved by: W. B. McKesson Description approved by: F. W. Haskell, May 22, 1941. Copied by Harmon June 25, 1941; compared by Stephens. #990

PLATTED ON INDEX MAP NO.' 7 BY Hyde 11-12-41 PLATTED ON CADASTRAL MAP NO. E136-270 BY

PLATTED. ON ASSESSOR'S BOOK NO. 333 BY Moore 1-13-92

CHECKED BY H. M. KIMBALL CROSS REFERENCED BY L. Willis 10-10-41

Recorded in Book 18454 Page 267 Official Records, June 9, 1941. Grantors: Ernest P. Suberry and Mattie L. Sudberry Grantee: <u>County of Los Angeles</u> Nature of Conveyance: Road Deed C.S.B-1498-2 Date of Conveyance: April 9, 1941. Consideration Granted for: <u>E-47</u>

C. S. Map No. Road Dist. No. 409 The easterly 31 feet of Lots 3, 4, and 5, Block Description: T, watts Park Tract, as shown on map recorded in Book 8, page 70, of Maps, records of the County of Los Angeles. To be known as Alameda Street. Accepted by Board of Supervisors June 3, 1941. Minutes, Vol. 268, Page --Form approved by: W. B. M cKesson Description Approved by: F. W. Haskell, M ay 23, 1941. Copied by Harmon June 25, 1941; compared by Stephens. #991. PLATTED ON INDEX MAP NO. 26 26 BY Hyde 12-2-41 87B217 PLATTED ON CADASTRAL MAP NO. BY F. TOBIAS 10-7-41 39a BY Mickey 1-5-42 PLATTED ON ASSESSOR'S BOOK NO. N. M. KIMBALL CROSS REFERENCED BY , L. Willis 7-16-41 CHECKED BY Recorded in Book 18454, Page 267 Official Records, June 9, 194 Grantors: Raymond J. Burby and M. Odna Burby County of Los Angeles Grantee: Nature of Conveyance: Road Deed Date of Conveyance: April 25, 1941 C5B-1498-1 Consideration: <u>Alameda Street</u> Granted for: Search No. 26 - 6 C. S. Map No. Road Dist. No. 409 The easterly 31 feet of Lots 2 and 3, Block 2, Lynwood Park Tract, as shown on map recorded in Book 9, page 60, of Maps, records of the County of Los Angeles. Description: To be known as Alameda Street Form approved byW. B. McKesson Description Approved by: F. W. Haskell, May 23, 1941. Copied by Harmon June 25, 1941; compared by Stephens. #992 26 BY Hyde 12-1-41 PLATTED ON INDEX MAP NO. BY FTOBIAS 10-8-41 PLATTED ON CADASTRAL MAP NO. 81 BZ17 BY Atkins 2-3-42 PLATTED ON ASSESSOR'S BOOK NO. /72 CROSS REFERENCED BY L. Willis 7-17-41 CHECKED BY H. M. KIMBALL Recorded in Book 18490 <sup>P</sup>age 174 Official Records, <sup>J</sup>une 9, 1941. Grantors: Louis H. Jones, C. J. M. Jones, Charlotte J. M. Jones. Grantee: <u>County of Los Angeles</u> Nature of Conveyance: Road Deed Date of Conveyance: December 1, 1939. Consideration : Granted for: 110th Street East Search No. 3 - 4C. S. Map No. Road Dist. No. 508 The easterly 30 feet of the northeast guarter of Section 16, Township 6 North, Range 10 West, S.B.M. To be known as 110th Street East. Description:

Accepted by Board of Supervisors <sup>J</sup>une 3, 1941. Minutes, Vol. 268, <sup>Page</sup> --Form Approved by: W. B. M cKesson Description Approved by: F. W. Haskell, <sup>M</sup>ay 23, 1941. Copied by Harmon June 25, 1941; compared by Stevens. #993 PLATTED ON INDEX MAP NO. 66 BY Greco - 3- 11- 42 PLATTED ON CADAS TRAL MAP NO. ΒY PLATTED ON ASSESSOR'S BOOK NO. ΒY CROSS REFERENCED BY CHECKED BY H. M. KIMBALL L. Willis 10-10. 41 Recorded in Book 18470 Page 246 Official Records, June 9, 1941. Grantors: I. Meyers and Frances Meyers Grantee: <u>County of Los Angeles</u> Nature of Conveyance: Road Deed Date of Conveyance: April 17, 1941. Search No. 25 - 15 C. S. Map No. Road Dist COMPLETE AS TO SIGNATURES Road Dist. No. 409 The easterly 31 feet of Lots 1 and 2, Block L, Watts Park Tract, as shown on map recorded in Description: Book 8, page 70, of Maps, records of the County of Los Angeles. To be known as Alameda Street Accepted by Board of Supervisors June 3, 1941. Minutes, Vol. 268, Page --Form approved by: W. B. McKesson Description approved by: F. W. Haskell, May 23, 1941. Copied by Harmon June 25, 1941; compared by Stephens. #1007. 26 BY Hyde 12-1-41 PLATTED ON INDEX MAP NO. 87 B217 BY F. TOBIAS 10-7-41 PLATTED ON CADASTRAL MAP NO. 390 PLATTED ON ASSESSOR'S BOOK NO. BY Mickey 1-5-42 CROSS REFERENCED BY L. Willis 7-16-51 CHECKED BY N. M. KIMBALL Recorded in Book 18448, Page 289, Official Records, June 9, 1941. Naomi J. Becker, formerly known as Jennie Snavely, and Grantors: L. A. Becker Grantee: <u>County of Los Angeles</u> Nature of Conveyance: Road Deed COMPLETE AS TO SIGNATURES Date of Conveyance: April 16, 1941. Consideration: Granted for: <u>Alameda Street</u> Search No. 26 - 25 C. S. Map No. Road Dist. No. 409 The easterly 31 feet of Lot 1, Block 6, and the Easterly 31 feet of Lots 74 and 75, Block 7, all in Lynwood Park Tract as shown on map recorded Description: in Book 9, page 60, of Maps, records of the County of Los Angeles. To be known as Alameda Street. Accepted by Board of Supervisors, June 3, 1941. Minutes, Vol. 268, Page --E\_47

Form Approved by: W. B. McKesson Description Approved by: F. W. Haskell, May 23, 1941. Copied by Harmon, June 25, 1941; compared by Stephens. #995 PLATTED ON INDEX MAP NO. 26 BY Hyde 12-1-41 BY F. TOBIAS 10-8-41 PLATTED ON CADASTRAL MAP NO. 8/82/7 PLATTED ON ASSESSOR'S BOOK NO. /72 BY Atkins 2-3-42 CROSS REFERENCED BY L. Willis 7-17-41 CHECKED BY A. M. KIMBALL Recorded in Book 18524 Page 11 Official Records, June 9, 1941 Printha L. Brown Grantor: Grantee: <u>County of Los Angeles</u> Nature of Conveyance: Road Dee Nature of Conveyance: Road Deed Date of Conveyance: May 2, 1941. CSB-1498-1 Consideration: Granted for: Alameda Street COMPLETE AS TO SIGNATURES Search No. 26 - 7 C. S. Map No. Road Dist. No. 409 The easterly 31 feet of Lot 1, Block 2, Lynwood Park Tract, as shown on map recorded in Book 9, page 60, of Maps, records of the County of Los Angeles, and the easterly 31 feet of that por-tion of Lot 87, said block, which lies northerly of a line parallel with the northerly-line of said last mentioned lot, and passing through a point in the easterly line of said last mentioned lot that is southerly thereon 28,28 feet from Description: lot that is southerly thereon 28.28 feet from the northeasterly corner of said last mentioned lot. To be known as Alameda Street. Accepted by Board of Supervisors, June 3, 1941. Minutes, Vol. 268, Page --Form Approved by: W. B. M cKesson Description Approved by F. W. Haskell, May 23, 1941. Copied by Harmon, June 25, 1941; compared by Stephens. #996. 26 BY Hyde 12-1-41 PLATTED ON INDEX MAP NO. PLATTED ON CADASTRAL MAP NO. 818217 BY F. TOBIAS 10-8-41 BY Alkm 1 2-3-48 PLATTED ON ASSESSOR'S BOOK NO. /72 CROSS REFERENCED BY L. Willis 7.17.41 CHECKED BY H. M. KIMBALL Rerecorded in Book 18889 Page 202 Official Records, 11/6/41 Recorded in Book 18487 Page 165 Official Records, June 9, 1941. Grantors: Anna B. Hallisey, Vincent Michael Hallisey Grantee: <u>County of Los Angeles</u> Nature of Conveyance: Road Deed Date of <sup>C</sup>onveyance: April 23, 1941. Consideration: Granted for: <u>El Monte Avenue</u> CF 2032 Search No. 1 -C. S. Map No. 15 Road Dist. No. 103 The westerly 2 feet of the easterly 32 feet of Description: Lot 21 of the Western Two Thirds Rancho San Franciscuito, as shown on map recorded in Book 42, pages 93 and 94, Miscellaneous Records of the County of Los Angeles.

Excepting therefrom any portion thereof within the northerly 1239.81 feet of said lot. To be known as El Monte Avenue. Accepted by Board of Supervisors, June 3, 1941. - 11-4-41 Minutes, Vol. 268, Page --Form Approved by: W. B. McKesson Book 273, Pg -Description Approved by: F. W. Haskell, M ay 22, 1941. Copied by Harmon June 25, 1941; compared by Stephens. #997 PLATTED ON INDEX MAP NO. - 44 BY Green . 1-26.42 PLATTED ON CADASTRAL MAP NO. 1478273 BY PLATTED ON ASSESSOR'S BOOK NO. BY CROSS REFERENCED BY L. Willis 10-6-41 CHECKED BY H. M. KIMBALL Recorded in Book 18587, Page 14, Official Records, June 9, 1941. Anna Miller Grantor: Grantee: <u>County of Los Angeles</u> Nature of Conveyance: Road Deed Date of Conveyance: <u>May</u> 2, 1941. COMPLETE AS TO SIGNATURES Consideration: Alameda Street Granted for: CSB-1491-1 Search No. 26 - 21 C. S. Map No .. Road Dist. No. 409 The easterly 31 feet of Lot 80, Block 5, Lynwood Park Tract, as shown on map recorded in Book 9, Page 60, of Maps, records of the County of Los Description: Angeles. To be known as Alameda Street. Accepted by Board of Supervisors, June 3, 1941. Minutes, Vol. 268, Page --Form approved by: W. B. McKesson Description approved by: W. F. Haskell, May 23, 1941. Copied by Harmon June 25, 1941; compared by Stephens. #998. 26 BY Hyde 12-1-41 PLATTED ON INDEX MAP NO. BY F. TOBIAS 10-8-41 PLATTED ON CADASTRAL MAP NO. 8/82/7 BY Atkins 2-3-42 PLATTED ON ASSESSOR'S BOOK NO./72 CROSS REFERENCED BY L. Willis 7-17-41 CHECKED BY N. M. KIMBALL Recorded in Book 18428 Page 385 Official Records, June 9; 1941. Grantors: Clyde G. Washburn and Jessie Washburn Grantee: <u>County of Los Angeles</u> Nature of Conveyance: Road Deed Date of Conveyance: April 29, 1941. Consideration: Granted for: <u>Hicrest Road</u> Search No. 1 - 5 C. S. Map No. Road Dist. No. 108 That portion of that certain parcel of land in the northwest quarter of Section 25, Township 1 North, Description: Range 10 West, S.B.B.& M., described in deed to Clyde G. Washburn and Jessie Washburn recorded E-47

17

in Book 2401, page 293, of Official R<sub>e</sub>cords, in the office of the Recorder of the County of Los Angeles, which lies within a strip of land 20 feet wide, the southerly line of which is parallel with the southerly line of the north half of said northwest quarter and passes through a point in the westerly line of said section, distant northerly thereon 330 feet from said last mentioned southerly line. To be known as Hicrest Road Accepted by Board of Supervisors, June 3, 1941. Minutes, Vol. 268, Page --Form approved by: W. B. M cKesson Description approved by: F. W. Haskell, May 22, 1941. Copied by Harmon June 25, 1941; compared by Stephens. #999. PLATTED ON INDEX MAP NO. 47 BY Green 2.19.42 PLATTED ON CADASTRAL MAP NO. BY PLATTED ON ASSESSOR'S BOOK NO. 338- BY Mickey 1-27-42 H. M. KIMBALL CROSS REFERENCED BY L. Willis 10-10-41 CHECKED BY Recorded in Book 18504 Page 88, Official Records, June 9, 1941. Grantors: J. A. Adair, Janet M. Adair and Alice Thomson Beckwith Grantee: <u>County of Los Angeles</u> Nature of Conveyance: Road Deed Date of Conveyance: April 28, 1941. Consideration: Granted for: <u>Hicrest Road</u> Search No. 1 -6 C. S. Map No. Road Dist. No. 108 That portion of that certain parcel of land in Description: the northwest quarter of Section 25, Township 1 North, Range 10 West, S.B.B.& M., described in deed to J. A. Adair et ux recorded in Book 7087, page 151, of Deeds, in the office of the Recorder of the County of Los Angeles, which lies within a strip of land 20 feet wide, the southerly line of which is parallel with the southerly line of the north half of said northwest quarter and passes through a point in the westerly line of said section, distant north-erly thereon 330 feet from said last mentioned southerly line To be known as Hicrest Road. Accepted by Board of Supervisors, June 3, 1941. Minutes, Vol. 268, Page --Form approved by: W. B. McKesson Description approved by: F. W. Haskell, M ay 22, 1941. Copied by Harmon June 25, 1941; compared by Stephens. #1000 PLATTED ON INDEX MAP NO. 47 BY Green. 2-19.42 PLATTED ON CADASTRAL MAP NO. ΒY BY Mickey 1-27-42 338 PLATTED ON ASSESSOR'S BOOK NO. CHECKED BY ". M. KIMBALL CROSS REFERENCED BY 10-10-41 L. Willis

Recorded in Book 18458 Page 257 Official Records, June 9, 1941. Anna Miller and Eva E. Miller Grantors: Grantee: <u>County of Los Angeles</u> Nature of Conveyance: Road Deed <sup>M</sup>ay 2, 1941. Date of Conveyance: Consideration: COMPLETE AS TO SIGNATURES Granted for: <u>Alameda Street</u> C.58-1498-1 Search No. 26 -19 C. S. Map No. Road Dist. #409 Description: The easterly 31 feet of Lot 3, Block 5, Lynwood Park Tract, as shown on map recorded in Book 9, page 60, of Maps, records of the County of Los Angeles. To be known as Alameda Street. Accepted by Board of Supervisors, June 3, 1941. Minutes, Vol. 268, Page --Form approved by: W. B. M cKesson Description approved by F. W. Haskell, May 23, 1941. Copied by Harmon June 25, 1941; compared by Stephens. #1002. 26 BY Hyde 12-1-41 PLATTED ON INDEX MAP NO. PLATTED ON CADASTRAL MAP NO. 8/8 2/7 BΥ BY Allon 5 2-3-12 PLATTED ON ASSESSOR'S BOOK NO.172 CROSS REFERENCED BY L. Willis 7-17-41 CHECKED BY N. M. KIMBALL Recorded in Book 18448 Page 288 Official Records, June 9, 1941. Grantor: Paramount Pictures Inc. Grantee: <u>Gounty of Los Angeles</u> Nature of Conveyance: Road Deed COMPLETE AS TO SIGNATURES Date of Conveyance: April 24, 1941. Consideration: C5 B - 1541.3 Granted for: Mulholland Highway Search #4 - 6C.S.M ap No. 8824-6 Road Dist. No. 503 That portion of Lot 3, Tract No. 2804, as shown on map recorded in Book 33, page 95, of Maps, in the office of the Recorder of the County of Los Angeles, within a strip of land 80 feet wide, lying 40 feet on each side of the following des-Description: cribed center line: Beginning at a point in the easterly line of the Rancho Las Virgenes, as shown on County Surveyor Map No. 8824, Sheet 6, on file in the office of the Surveyor of said county; said point being South 5°52'00" West along said easterly line 1825.15 feet from the northerly line of Section 3, Township 1 South, Range 18 West, S.B.B. & M ., as shown on said last mentioned map; thence S 78°34'10" west 461.43 feet to the be-ginning of a curve concave to the southeast, tangent to said last mentioned course, and having a radius of 600 feet; thence southwesterly along said curve 361 20 feet. thence S 44°04'40" southwesterly along said curve 361.20 feet; thence S. 44°04'40# W. 294.60 feet to the beginning of a curve concave to the north-west, tangent to said last mentioned course, and having a radius of 1000 feet; thence southwesterly along said last men-tioned curve 272.20 feet; thence S. 59°40'25" W. 788.72 feet. The northerly line of above described strip of land shall be prolonged easterly to said easterly line of the Rancho Las Virgenes. Excepting from above described strip of land that portion thereof within cornell Road of record and excepting E-47

therefrom that portion thereof lying southerly of the southerly line of Parcel 1 as described in deed to Paramount Land Cprporation recorded in Book 6705, page 251, of Official Records, in the office of said recorder. To be known as Mulholland Highway. Accepted by Board of Supervisors, June 3, 1941. Minutes, Vol. 268, Page --Form approved by: W. B. M cK esson Description Approved by: F. W. Haskell, May 23, 1941. Copied by Harmon June 25, 1941; compared by Stephens. 1004 Hyde 3-16-42 . PLATTED ON INDEX MAP NO. 19 ВΥ PLATTED CADASTRAL M AP NO. BY BY Kineball 1-28-42 PLATTED ON ASSESSOR'S BOOK NO.800 CHECKED BY H. M. KIMBALL CROSS REFERENCED BY L. Wills 3.30.42 Recorded in Book 18525 Page 32 Official Records, June 10, 1941. Grantors: Rosendo Villanueva and Andrea F. Villanueva Housing Authority of the City of Los Angeles Grantee: Nature of Conveyance: Warranty Deed. Date of Conveyance: M ay 22, 1941. Consideration: \$2,750.00 Consideration: Granted for: Lot 47 of the Myers Tract, as per map recorded in Book 11, Page 87, Miscellaneous Records in Description: the office of the County Recorder of said County. Accepted by Housing Authority May 26, 1941. Copied by Harmon June 26, 1941; compared by Stephens. #1. 70× L. Willis BY PLATTED OF INDEX MAP NO.

PLATTED ON CADASTRAL MAP NO. BY PLATTED ON ASSESSOR'S BOOK NO. 13 BY PWAtkins 12-17-21 CHECKED BY H. M. KIMBALL CROSS REFERENCED BY L. Willig 8-5-41

Recorded in Book 18442 Page 200 Official Records June 10, 1941. Grantor: Palmdale Irrigation District Grantee: <u>Homer Adams and Stella May Adams</u> Nature of Conveyance: Grant Deed Date of Conveyance: May 1, 1941. Consideration: \$10.00 Granted for: Description: That portion of Section 25, Township 6 North,

Description: That portion of Section 25, Township 6 North, Pange 12 West, S.B.B.& M., which is included within the following described boundaries: Beginning at a point on the Southerly line of Avenue Q-8 Pearblossom Highway (formerly Palmdale Llano Road), 146.87 feet Westerly from the intersection of the Westerly line of 12th St. East, (formerly Buchanan St. and the Southerly line of Avenue Q-8 Pearblossom Highway, as said street and road are shown on Map of Tract No. 7682, recorded in Book 120, pages 74 and 75 of M aps, Records of Los Angeles County, thence Southerly parallel with the Westerly line of 12th St. E. 296.59 ft., thence Westerly parallel with the Southerly line of Ave. Q-8 Pearblossom Highway 146.86 ft., thence Northerly parallel with the Westerly line of 12th St. E. 296.59 ft., to the Southerly line of Ave. Q-8 Pearblossom Highway, thence Easterly along said Southerly line 146.86 ft. to the point of beginning. Copied by Harmon June 26, 1941; compared by Stephens. #195

PLATTED OFF INDEX MAP NO.65°BYL.WillisPLATTED ON CADASTRAL MAP NO.BYPLATTED ON ASSESSOR'S BOOK NO. 124BY Strandwold 12-26-41CHECKED BYH. M. KIMBALLCPOSS REFERENCED BYL.Willis 7-18-41

Recorded in Book 18450 Page 345 Official Records, June 11, 1941. Granter: Palmdale Irrigation District Granters: J. Craig Wilson and Edna K. Wil son

Nature of Conveyance: Grant Deed Date of Conveyance: March 21, 1941. Consideration: Granted for:

Description: That portion of Lot 5, Tract No. 7672 as per map recorded in Map Book 120, pages 72 and 73 of Los Angeles County, within the following described boundaries:

BY

Commending at a point on the South line of said Lot 5, Tract No. 7672, 521.4 ft. Westerly from the Southeast corner of said Lot 5, thence Westerly 133.2 ft. along the South line of said Lot 5, thence Northerly parallel with the East line of said Lot 5, 326.14 ft., thence Easterly parallel with the South line of said Lot 5, 133.2 ft., thence Southerly parallel with the East line of said Lot 5, 326.14 ft. to the point of beginning.

Copied by Harmon June 26, 1941; compared by Stephens. #669

PLATTED ON INDEX MAP NO. 65 of BY L. Willis

PLATTED ON CADASTRAL MAP NO.

PLATTED ON ASSESSOR'S BOOK NO. 124/ BY Strandwold 12-26-41

CHECKED BY H. M. KIMBALL CROSS REFERENCED BY L. Willis 7-18-4/

Recorded in Book 18490 Page 199 Official Records, June 11, 1941. Grantors: County of Los Angeles Smith R. Elston and Grace Elston Grantee: Nature of Conveyance: Grant Deed Date of Conveyance: April 23, 1941. \$550.00 Consideration: Granted for: Lot 31, Tract 5731, as shown on map recorded in Book 82, page 57 of Maps, records of the County Description: of Los Angeles. Taxes for the fiscal year 1940-41. Conditions, restrictions, reser-Subject to: l. 2. vations, and rights of way of record, if any.

Copied by Harmon June 26, 1941; compared by Stephens. #960.

46 05 BY L. Willis PLATTED ON INDEX MAP NO. PLATTED ON CADASTRAL MAP NO. BY 468 BY Mickey 1-21-42 PLATTED ON ASSESSOR'S BOOK NO. CROSS PEFERENCED BY L. Willis 7-18-4/ CHECKED BY H. M. KIMBALL

Recorded in Book 18522 Page 63 Official Records, June 11, 1941. THE HOUSING AUTHORITY OF THE COUNTY OF LOS ANGELES, a public NO. 450-605 body, corporate and politic, Plaintiff, FINAL JUDGMENT.

vs. JUNIOR MORTGAGE CORPORATION, a corporation, et al., (Parcel  $N_{\odot}$ .169), and consolidated actions:  $N_0.457-534$ , (Parcel N<sub>0</sub>. 113); N<sub>0</sub>. 450-912, (Parcel N<sub>0</sub>. 127), and (Parcel N<sub>0</sub>. 161 (Lot 24) N<sub>0</sub>. 451-520, (Parcel N<sub>0</sub>. 156); and N<sub>0</sub>. 450-604, (Parcel N<sub>0</sub>. 163), 24); Defendants.

NOW, THEREFORE, IT IS ORDERED, ADJUDGED AND DE-CREED:

That the real property hereinabove referred to and described as Parcels Nos. 113, 127, 156,161 (Lot 24), 162 and 169, in the complaints of plaintiff on file herein, and in the Interlocutory Judgment herein referred to, be and the same is hereby condemned as prayed, and plaintiff, THE HOUSING AUTHORITY OF THE COUNTY OF LOS ANGELES, does take and acquire the fee title in and to said parcels of land, described in the complaints of plaintiff on file herein.

Said parcels of land are more particularly described as follows to-wit:

PARCEL NO. OL C K

L NO. 113. Lot 98 of Tract No. 4924 in the County of 84 Los Angeles, State of California, as per map recorded in Book 52 Page 74 of Maps in the LE AT Office of the County Recorder of said County.

PARCEL NO. 127. Lot 85 of Tract No. 4824 in the County of Los Angeles, State of California, as per Map recorded in Book 52 Page 74 of Maps in the Office of the County Recorder of said County. PARCEL NO. 156.

Lot 30 of Tract No. 4824 in the County of Los Angeles, State of California, as per Map Recorded in Book 5? Page 74 of Maps in the Office of the County of Recorder of said County.

161 (Lot 24). PARCEL NO.

Lot 24 in Tract No. 4824 in the County of Los Angeles, State of California, as per Map recorded in Book 52 Page 74 of Maps in the Office of the County Recorder of said County.

PARCEL NO. 162. Lot 23 of Tract 4824 in the County of Los Angeles, State of California, as per Mar recorded in Book 52 Page 74 of Maps in the

Office of the County Recorder of said County. PARCEL NO. 169. Lot 17 of Tract 4824 in the County of Los Angeles, State of California, as per Map

recorded in Book 52 page 74 of Maps in the Office of the County Recorder of said County. DONE IN OPEN COURT, this 6th day of June, 1941. B. REY SCHAUER JUDGE OF THE SUPERIOR COURT. Copied by Harmon June 27, 1941; compared by Stephens. #1597 36<u>0K</u> BY L. Willis PLATTED ON INDEX MAP NO. BY De Lancey 9-8-41 PLATTED ON CADASTRAL MAP NO. /26 B 237 BY 1+1kin5 1-9-12 PLATTED ON ASSESSOR'S BOOK NO. 325 CROSS REFERENCED BY L. Willis 7-18-41 CHECKED BY H. M. KIMBALL Entered on Certificate No. E Y - 50023 March 26, 1941. Document No. 6270-J Houser - Whitney Company, Inc. C.S. 1549 Grantor: State of California Grantee: Nature of Conveyance: Highway Easement (Corporation) Date of Conveyance: Feb. 15, 1941. Consideration: \$1.00 Granted for: Public Highway Description: A strip of land 20 feet wide, being the East 20 feet of the West 50 feet of the Northwest 1/4 of the Southwest 1/4 of Section 11, Township 1 South, Range 10 West, S.B.B.& M. EXCEPTING THEREFROM the South 16.5 feet thereof. Accepted by State of California, Feb. 27, 1941. Copied by Harmon June 27, 1941; compared by Stephens. # 47 PLATTED ON INDEX MAP NO. 47 BY E.L. Stimple 9-23-41 BY PLATTED ON CADASTRAL MAP NO. 337 BY Kimball 2-25-42 PLATTED ON ASSESSOR'S BOOK NO. CHECKED BY H. M. KIMBALL CROSS REFERENCED BY L. Willis 7-18-41

Entered on Certificates P-8170 and X-212 - March 27, 1941. Document No. 6321-J Grantor: Haskel Fred Wiley and Lillian Sophia Wiley Grantee: <u>State of California</u> Nature of Conveyance: Grant Deed CSB-596 Date of Conveyance: Feb. 25, 1941. Consideration: **10.00** Granted for: <u>Freeway</u> Description: <u>PARCEL 1:</u> That portion of Lot 4 of Reichard Tract

That portion of Lot 4 of Reichard Tract (shown on map thereof recorded in Book 10 at page 121 of Maps, in the office of the County Recorder of said Los Angeles County) described as follows: Beginning at the southeast commer of said

Beginning at the southeast corner of said lot (the south line of said lot being parallel with and distant 20 feet northerly, measured at right angles, from the center line of Arroyo Avenue, 100 feet wide, as said center line is shown on County Surveyor's M ap No. B-596, on file in the office of the County Surveyor of said County); thence Northerly along the easterly line of said lot, to a line parallel with and distant 212 feet Northerly, measured at right angles, from said center line of Arroyo Avenue; thence along said parallel lin e, N.89°19'40" W., 50.08 feet; thence Westerly and tangent to said

E\_47

parallel line, along a curve, concave Southerly, having a radius of 271 feet, through an angle of 17°02'00", an arc distance of 80.56 feet; thence tangent to said curve, S. 73°38'20" W., 201.21 feet; thence Westerly and tangent to the last described course, along a curve, concave Northerly, having a radius of 779 feet, through an angle of 11°43'25", an arc distance of 159.40 feet to the westerly line of that certain portion of said Lot 4 described in Certificate of Title No. P-8170, filed in Register of Titles, in the office of the Registrar of Titles of said Los Angeles County; thence Southerly along said westerly line to a point in said south line of Lot 4; thence along said south line, S. 89°19'40" E., 470.83 feet to the point of beginning.

SUBJECT to an easement over the South 10 feet of said Lot 4 as acquired by the said County of Los Angeles in Final Decree rendered in Case No. 269877 of the Superior Cour of the State of California, in and for said County, a copy of which Decree is recorded in Book 10043 at page 297 of Official Records in the office of said Recorder.

SUBJECT to an easement over the North 20 feet of the South 30 feet of said Lot, as described in deed to the State of California, registered as Document  $N_0$ . 8035-B, on said Certificate of Title No. P-8170.

PARCEL 2: That portion of said Lot 4 described as follows:

Beginning at the intersection of the said easterly line of said lot with said line described in Parcel 1 above as being parallel with and distant 212 feet

Northerly, measured at right angles, from said center line of Arroyo Avenue; thence Westerly along said parallel line a distance of 15 feet; thence Northeasterly in a direct line to a point on said easterly line, distant Northerly thereon, 10 feet from said intersection; thence Southerly along said

easterly line, 10 feet to said intersection. Also for the consideration named above, the under-signed hereby grant to the State of California the privilege and right to extend and maintain drainage structures, 1 to 1 excavation slopes and 1-1/2 to 1 embankment slopes on the land of the undersigned, beyond the limits of the above des-cribed portions thereof, where required for the construction and maintenance of roadbeds occupying the whole of said portions; also the privilege and right to plant and maintain grass, plants, and/or trees on said dopes for the protection and beautification of same.

This conveyance is made for purposes of a freeway and adjacent service roads and, for the considerations named above, the grantors hereby grant to the grantee all rights of ingress to or egress from grantors' remaining property, to or from said freeway, provided, however, that such remaining property of the grantors shall abut upon and have access to said service roads which will be connected with said freeway only at such points as may be established by public authority.

Accepted by State of California March 3, 1941. Copied by Harmon June 27, 1941; compared by Stephens.

47 BY E.L. Stimple 9-19-41 PLATTED ON INDEX MAP NO. PLATTED ON CADASTRAL MAP NO. BY BY Atkins 1-30-12 PLATTED ON ASS ESSOR'S BOOK NO. 4/5 CROSS REFERENCED BY L. Willis 7-21-41 CHECKED BY H. M. KIMBALL

Recorded in Book 18377 Page 393 Official Records June 12, 1941 Grantor: Clearwater-Hynes County Water District Grantee: Joseph E. Fhy and Cornelia H. Fhy Nature of Conveyance: Grant Deed Date of Conveyance: Jebruary 14, 1941 \$1.00 Consideration: Granted for: The South 50 feet of the east 120 feet of the north 279 feet of Lot 3 in Block 10 of California Coopera-tive Colony Tract, in the County of Los Angeles, Description: State of California, as per map recorded in Book 21 Pages 15 and 16 of Miscellaneous Records of said County. Copied by Mc Cullough June 30, 1941; compared by Stephens. # 1414 320× BY L. Willis PLATTED ON INDEX MAP NO. PLATTED ON CADASTRAL MAP NO. BY PLATTED ON ASSESSOR'S BOOK NO. 120 BY Strandwold 1-20-42 CHECKED BY CROSS REFERENCED BY L Willis 7-21-41 H. M. KIMBALL Recorded in Book 18487 Page 206 Official Records June 12, 1941 Avery T. Reeves and Dorothy C. Reeves Grantor: State of California Grantee: C5 B117-3 Nature of Conveyance: Highway Deed Date of Canveyance: May 24, 1941 Consideration: \$1,00 Public Highway The Westerly 20 feet of Lot 463 of Somerset Acres, Granted for: Description: as per map recorded in Book 14, page 105, of Maps, records of said County; EXCEPTING THEREFROM the Westerly 10 feet thereof, conveyed to the County of Los Angeles by deed recorded in Book 11464, page 99 of Official Records, records of said County. Accepted by State of California June 3, 1941 Copied by Mc Cullough June 30, 1941; compared by Stephens. #1055 33 BY Dooth - 7.14-41 PLATTED ON INDEX MAP NO. BY PLATTED ON CADASTRAL MAP NO. 401 PLATTED ON ASSESSOR'S BOOK NO. BY Mickey 1-9-42 CROSS REFERENCED BY L. Willis 7-15-4/ H. M. KIMBALL CHECKED BY Recorded in Book 18492 Page 187 Official Records June 12, 1941 Grantor: Simeon T. Cozad, George P. Timmons and Mary Tenna Timmons State of California Grantee: Nature of Conveyance: Highway Deed Date of Conveyance: May 2, 1941 C 5 B 117-3 \$1.00 Consideration: Public Highway The Easterly 20 feet of the Northerly 55 feet of Lot Granted for: Description: 181 of Bell Fhower Acres, as per map recorded in Book 16, Page 136 of Maps, records of said County; EXCEPTING therefrom the Easterly 10 feet thereof, conveyed to the County of Los Angeles by deed recorded Feb. 26, 1932, in Book 11470, page 97 of Official Records, records of said County. Accepted by State of California June 3, 1941 Copied by Mc Cullough June 30, 1941; compared by Stephens. #1054 33 BY Booth 7-14-41 PLATTED ON INDEX MAP NO. PLATTED ON CADASTRAL MAP NO. BY BY Michey 1-9-42 401 PLATTED ON ASSESSOR'S BOOK NO. E-47 CROSS REFERENCED BY L. Willis 7-15-41 H. M. KIMBALL CHECKED BY

232 Recorded in Book 18489 Page 163 Official Records June 12, 1941 Grantor: Veterans' Welfare Board of the State of California, Henry Emmett Owen and Margaret C. Owen State of California Grantee: Nature of Conveyance: Highway Deed CSB-1283 Date of Conveyance: May 5, 1941 \$1.00 Consideration: Granted for: <u>Public Highway</u> Description: A strip of land 20 feet wide, being the Westerly 20 feet of Lot 3, in Block "H" of Michillinda, as per map reforded in Book 21, pages 14 and 15 of Maps, in the office of the Recorder of said Los Angeles County. Accepted by State of California June 3, 1941 Conjed by Mc Cullough June 30, 1941; compared by Stephens. # 1053 Copied by Mc Cullough June 30, 1941; compared by Stephens. # 1053 PLATTED ON INDEX MAP NO. Green . 1- 26-42 44 BY 159-8-265 BY H. Woodley 8-11-4/ PLATTED ON CADASTRAL MAP NO. BY HORNBROOK 1-9.42 PLATTED ON ASSESSOR'S BOOK NO. 768 CHECKED BY H. M. KIMBALL CROSS REFERENCED BY L. Willis 7-21-41 Recorded in Book 18461 Page 301 Official Records June 12, 1941 Grantor: Harold W. Redmond and Frances Lowe Redmond Grantee: <u>State of California</u> Nature of Conveyance: Grant Deed CSB - 1525-2 Date of Conveyance: May 23, 1941 \$10.00 Consideration: Freeway Lot 20 in Block 9 of Florence Terrace Tract as per map recorded in Book 30, page 19 of Miscellaneous Granted for: Description: Records of said County. This conveyance is made for purposes of a freeway. Accepted by State of California June 3, 1941 Copied by Mc Cullough June 30, 1941; compared by Stephens. # 1052 7 BY Hyde 11-10-41 PLATTED ON INDEX MAP NO. PLATTED ON CADASTRAL MAP NO. BY PLATTED ON ASSESSOR'S BOOK NO. 9 BY Atkins 12-19-11 CROSS REFERENCED BY L. Willis 7-21-41 CHECKED BY H. M. KIMBALL Recorded in Book 18478 Page 227 Official Records June 12, 1941 Monrovia Mutual Building and Loan Association Grantor: Grantee: <u>State of California</u> Nature of Conveyance: Grant Deed B-1690 CS Date of Conveyance: May 13, 1941 \$10.00 Sht 1 Consideration: Granted for: Freeway A strip of land 32 feet wide, being the Southeast-Description: erly 32 feet of Lot 1 of Granada Place, as per map recorded in Book 11, page 157, of Maps, in the office the County Recorder of said County. of t This conveyance is made for purposes of a freeway and adjacent outer highway and, for the considerations named above, the grantor hereby grants to the grantee all rights of ingress to or egress from grantor's remaining property, to or from said freeway, provided, however, that such remaining property of the grantor shall abut upon and have access to said outer highway which will be connected with said freeway only at such points as may be established by public authority. Accepted by State of California June 3, 1941 Copied by Mc Cullough June 30, 1941; compared by Stephens. #1051

8 BY Hyde 10-29-41 PLATTED ON INDEX MAP NO. BY PLATTED ON CADASTRAL MAP NO. BY Atkins 1-14-12 PLATTED ON ASSESSOR'S BOOK NO. 199 CROSS REFERENCED BY L. Willis 7-21-41 CHECKED BY H. M. KIMBALL Recorded in Book 18468 Page 298 Official Records June 12, 1941 Grantor: Emil W. Leander and Lillian I. Leander State of California Grantee: Nature of Conveyance: Grant Deed Date of Conveyance: May 24, 1941 C S B-1691 Sht 1 \$10.00 Consideration: Granted for: The West 50 feet of Lot 44 of Tract No. 2772, as per Description: map recorded in Book 28, pages 77 and 78 of Maps, in the office of the County Recorder of said County. Subject to reservations, restrictions and easements of record. Accepted by State of California June 3, 1941 Copied by Mc Cullough June 30, 1941; compared by Stephens. # 1050 44 PLATTED ON INDEX MAP NO. BY Green · 1-26.42 PLATTED ON CADASTRAL MAP NO. 138 B 257 BY DeLancey 10-8-41 BY Thight 1-2-42 PLATTED ON ASSESSOR'S BOOK NO. 375 CROSS REFERENCED BY L Willis 7-21,41 CHECKED BY H. M. KIMBALL Recorded in Book 18475 Page 274 Official Records June 13, 1941 Eugenie Dunn Grantor: <u>State of California</u> Grantee: Nature of Conveyance: Grant Deed Date of Conveyance: May 26, 1941 C.F. 2170 Consideration: \$10.00 Granted for: Description: All that real property conveyed in deed from Blanche F. Boland, now Blanche F. Jausaud, Marie V. Holmes, Felix P. Meysan, Zelia Sentous, Mathilde Gordon, Stella Legrand and Adeline Cordell to Eugenie Dunn recorded in Book 6716, Page 254 of Deeds, records of said County; said real property being a portion of Block Y of the Mount Pleasant Tract, as per map recorded in Book 3, page 89, and a portion of Block 63 of Hancock's Survey as per map recorded in Book 2, Pages 504 and 505, both of Miscellaneous Records in the office of the Recorder of said County and being more particularly described as follows: Beginning at apoint on the west dide of Pleasant Street at a Beginning at apoint on the west dide of Pleasant Street at a point S. 15° E., a distance of 100 feet from the Northeast corner of Lands of F. E. Lopez, said Northeast corner being also the southeast corner of Lot 20, in Block Y of said Mount Pleasant Tract; thence from this point S. 15° E., a distance of 50 feet to the Southeast of the F. E. Lopez Tract; thence S. 64° 20' W., a distance of 448.80 feet to the Zanja; thence along the Zanja N. 24° 50' W., a distance of 50 feet to a point; thence N. 64° 20' E., a distance of 460 feet to the point of beginning. Accepted by State of California June 7, 1941 Conied by Mc Cullough July 1. 1941: compared by Stephens. # 934 Copied by Mc Cullough July 1, 1941; compared by Stephens. # 934 7 BY Hyde 11-12-41 PLATTED ON INDEX MAP NO. PLATTED ON CADASTRAL MAP NO. BY BY PLATTED ON ASSESSOR'S BOOK NO. CHECKED BY H. M. KIMBALL CROSS REFERENCED BY L.Willis 3.30.42

233

Recorded in Book 18375 Page 368 Official Records June 13, 1941 Henry J. Schilling Grantor: County of Los Angeles Conveyance: Road Deed Grantee: Nature of Conveyance: Date of Conveyance: January 28, 1941 Consideration: Granted for: Alley Search No. 98 Parcel No. 5 C. S. Map No. Road Dist. 109 That portion of Lot 4, fractional Section 17, T.1 S., R.10 W., S.B.B.&.M., bounded southerly by the north-erly line of the Shultes Tract, as shown on map Description: recorded in Book 13, page 170, of Maps, in the office of the Recorder of the County of Los Angeles, easterly by the westerly line of Tract No. 2517, as shown on map recorded in Book 24, page 66, of said Maps, and northwesterly by a line parallel with and 15 feet northwesterly, measured at right angles, from the following described line: Beginning at a point in the northerly line of Lot 1, said Tract No. 2517, distant easterly thereon 14.73 feet from the north-westerly corner of said Lot 1; thence southwesterly in a direct line through the northeasterly corner of Lot 22 of said Shultis Tract, a distance of 40 feet. To be known as ALLEY. Accepted by Bd. of Sup. May 20, 1941 Min. Book 268 Page 241 Form approved by W. B. Mc Kesson Description approved by F. S. Dodds May 1, 1941 Copied by Mc Cullough July 1, 1941; compared by Stephens. # 1320 46 BY \_Booth 1-15-42 PLATTED ON INDEX MAP NO. BY PLATTED ON CADASTRAL MAP NO. par BY Atkins 2-2-42 PLATTED ON ASSESSOR'S BOOK NO. 782 CROSS REFERENCED BY L. Willis 3.31.42 CHECKED BY H. M. KIMBALL Recorded in Book 18461 Page 306 Official Records June 13, 1941 Grantor: John B. Johnson and Anne Johnson Grantee: <u>County of Los Angeles</u> Nature of Conveyance: Easement Deed C.5.8899 Date of Conveyance: February 5, 1941 Consideration: Granted for: <u>Carmelo Avenue</u> Search No. 1 -16 C. S. Map No. Road Dist. 509 Description: That portion of the Santa Anita Rancho, as shown on map recorded in Book 1, pages 97, and 98, of Patents, records of the County of Los Angeles, which lies within the westerly 25 feet of Parcel 30, as shown on map in Book 16, page 50, of Record of Surveys, on file in the office of the Recorder of said county. To be known as Carmelo Avenue. Form approved by W. B. Mc Kesson Description approved by F. S Dodds May 5, 1941 Accepted by Bd. of Sup. May 20, 1941 Min. Vol. 268 Page 241 Copied by Mc Cullough July 1, 1941; compared by Stephens. # 1321 BY Green. 1-26.42 44 PLATTED ON INDEX MAP NO. BY PLATTED ON CADASTRAL MAP NO. BY Kinbell 1-19-42 PLATTED ON ASSESSOR'S BOOK NO. 302 Kinball CHECKED BY CROSS REFERENCED BY L. Willis 10-10-41

Recorded in Book 18436 Page 343 Official Records June 13, 1941 Durward P. Lair and Ada C. Lair County of Los Angeles Grantor: Grantee: Nature of Conveyance: Road Deed Date of Conveyance: February 21, 1940 Consideration: C.S.888/. Granted for: Compton Avenue Search No. 8 - 48 C. S. Map No. Road Dist. The westerly 10 feet of Lot 21, Block A. Miramonte Park, as shown on map recorded in Book 9, page 37, of Maps, records of the County of Los Angeles. Description: To be known as Compton Avenue. Accepted by Bd. of Sup. May 20, 1941 Min. Vol 268 Page 241 Form approved by W. B. Mc Kesson Description approved by F. S. Dodds May 2, 1941 Copied by Mc Cullough July 1, 1941; compared by Stephens. # 1323 7 BY Hyde 11-12-41 PLATTED ON INDEX MAP NO. PLATTED ON CADASTRAL MAP NO. 105 B 209 BY De Lancey 8-12-41 PLATTED ON ASSESSOR'S BOOK NO. 317 BY Mickey 1-8-42 CROSS REFERENCED BY E. POGGIONE JAN 12 1942 CHECKED BY H. M. KIMBALL Recorded in Book 18494 Page 106 Official Records June 13, 1941 Arthur E. Schaler, Marie Fern Schaler, also known as Arthur E. Scholer and Marie Fern Scholer, Peter Van Grantor: Slooten and Mina J. Van Slooten. Grantee: <u>County of Los Angeles</u> COMPLE Nature of Conveyance: Road Deed COMPLETE AS TO SIGNATURES Date of Conveyance: February 14, 1940 Consideration: C.S.8881. Compton Avenue Granted for: Search No. 8 - 69 C. S. Map No. Road Dist. 2 Description: The easterly 10 feet of Lots 1 and 2, Block C, S. McCray's Orange Place, as shown on map recorded in Book 8, page 178, of Maps, records of the County of Los Angeles. To be known as COMPTON AVENUE. Accepted by Bd. of Sup. May 20, 1941; Min. Vol. 268 Page 241 Form approved by W. B. Mc Kesson Description approved by F. S. Dodds May 1, 1941 Copied by Mc Cullough July 1, 1941; compared by Stephens. # 1324 7 BY Hyde 11-12-41 PLATTED ON INDEX MAP NO. BY DeLancey 8-12-41 PLATTED ON CADASTRAL MAP NO. 105 B 209 PLATTED ON ASSESSOR'S BOOK NO. 317 BY MICKey 1-8-42. CROSS REFERENCED BY E. POGGIONE JAN 12 1942 H. M. KIMBALL CHECKED BY Recorded in Book 18457 Page 337 Official Records June 13, 1941 Emma Eischen Grantor: County of Los Angeles Conveyance: Road Deed Grantee: Nature of Conveyance: Date of Conveyance: April 2, 1941 Consideration: Granted for: Edison Street Search No. 2 - 2 **COMPLETE AS TO SIGNATURES** C. S. Map No. Road Dist. 116

235

That portion of the southeast quarter of Section 12, Description: T. 4 S., R.12 W., in the Rancho Los Coyotes, as shown on map recorded in Book 7425, pages 20 and 21 of Official Records in the office of the Recorder of the County of Los Angeles, which lies within the northerly 30 feet of Parcels 26,27, and 28, as shown on map in Book 15, page 43, of Record of Surveys, on file in the office of said Recorder. To be known as Edison Street. Accepted by Bd. of Sup. May 20, 1941; Min. Vol. 268 Page 242 Form approved by W. B. McKesson Description approved by F. S. Dodds May 2, 1941 Copied by Mc Cullough July 1, 1941; compared by Stephens. # 1325 31 BY Hyde 9-22-41 PLATTED ON INDEX MAP NO. PLATTED ON CADASTRAL MAP NO. BY Thight J-14-ch PLATTED ON ASSESSOR'S BOOK NO. 475CROSS REFERENCED BY L. Willis 10.10.41 CHECKED BY H. M. KIMBALL Recorded in Book 18548 Page 4 Official Records June 13, 1941 Odelia Hayes Kuchinar County of Los Angeles Conveyance: Road Deed Grantor: COMPLETE AS TO SIGNATURES Grantee: Nature of Conveyance: Date of Convenance: March 19, 1941 C.S.B-1541-3 Consideration: <u>Mulholland Highway</u> Granted for: Search No. 4 - 3 C. S. Map No. 3824 - 6 Road Dist. 503 Description: <u>PARCEL 1.</u> That portion of that certain parcel of land in Lot 3, Tract No. 2804, as shown on map recorded in Book 33, page 95, of Maps, in the office of the Recorder of the County of Los Angeles, described in deed to Odelia Hayes Kuchinar recorded in Book 12236, page 305, of Official Records, in the office of said recorder, within a strip of land 80 feet wide, lying 40 feet on each side of the following described center line: Beginning at the easterly terminus of the curve having a radius of 800 feet and a length of 310.09 feet in the center line of Mulholland Highway as described in deed recorded in Book 7737, page 115, of said Official Records; thence S. 75°35'15" E. along said center line 500.29 feet to the beginning of a curve concave to the southwest, tangent to said center line, and having a radius of 750 feet; thence southeasterly along said last mentioned curve 404.63 feet; thence S. 44°40'35" E. 131.43 feet to the beginning of a curve concave to the southwest, tangent to said last mentioned course, and having a radius of 2500 feet; thence southeasterly along said hast mentioned curve 455.97 feet; thence S. 34°13'35" E. 589.77 feet. Excepting therefrom that portion thereof lying westerly of the easterly line of above mentioned Mulholland Highway 1737-05 PARCEL 2. That portion of above mentioned certain parcel of land within the following described boundaries: Beginning at the intersection of the southwesterly line of above described Parcel 1 with above mentioned easterly line of Mulholland Highway; thence southeasterly along said southwesterly line to a line parallel with and 40 feet easterly, measured at right angles, from the northerly prolongation of the course in the center line of said Mulholland <sup>H</sup>ighway described in said last mentioned deed as having a bearing and length of "S.1°30'10" W. 290.21 ft."; thence southerly along said parallel line to said easterly line; thence northerly along said easterly line to the point of beginning. Above described Parcels 1 and 2 are to be known as Mulholland Highway.

Accepted by Bd. of Sup. May 20, 1941; Min. Vol. 268 Page 242 Form approved by W. B. Mc Kesson Description approved by F. S. Dodds May 5, 1941 Copied b y Mc Cullough July 1, 1941; compared by Stephens. # 1326 19 BY Hyde 3-12.42 PLATTED ON INDEX MAP NO. PLATTED ON CADASTRAL MAP NO. BY PLATTED ON ASSESSOR'S BOOK NO. BY CHECKED BY H. M. KIMBALL CROSS REFERENCED BY L. Willis 3-30-42 Recorded in Book 18490 Page 225 Official Records June 13, 1941 Earl R. Andrews and Catherine M. Andrews Grantor: County of Los Angeles Grantee: Nature of Conveyance: Road Deed Date of Conveyance: March 20, 1941 COMPLETE AS TO SIGNATURES Consideration: C.S.B-1541-3 Granted for: <u>Mulholland Highway</u> Search No. 4 - 8 C. S. Map No. 8824 - 6 Road Dist. 503 That portion of Lot 2, Section 3, T. 1 S., R 18 W., Description: S.B.B.& M., within a strip of hand 80 feet wide, lying 40 feet on each side of the following described center line: Beginning at a point in the easterly line of the Rancho Las Virgenes as shown on County Surveyor's Map No. 3824, Sheet 6, on file in the office of the Surveyor of the County of Los Angeles, said point being S.5°52'00" W. along said line 1825.15 feet from the northerly line of said section; thence N.78°34'10" E. 128.62 feet to the beginning of a curve concave to the south, tangent to said last mentioned course, and having a radius of 600 feet; thence easterly along said curve 391.91 feet to its point of tangency with the course having a bearing and length of N. 64°00'20" W. 353.15 feet in the center line of Mulholland Highway as described in Parcel 1 of a deed recorded in Book 17608, page 174, of Official Records, in the office of said recorder, said point being at the northwesterly terminus of said last mentioned course. The southerly line of above described strip of aland shall be prolonged westerly to said easterly rancho line. Excepting from above described strip of land that portion thereof within said Mulholland Highway. To be known as Mulholland Highway. Accepted by Bd. of Sup. May 20, 1941; Min. Vol. 268 Page 242 Form approved by W. B. Mc Kesson Description approved by F. S. Dodds May 5, 1941 Copied by Mc Cullough July 1, 1941; compared by Stephens. # 1327 19 BY Hyde 3-12-42 PLATTED ON INDEX MAP NO. BY PLATTED ON CADASTRAL MAP NO. BY Kimball 1-28-42 PLATTED ON ASSESSOR'S BOOK NO. 800 CHECKED BY Kenbald CROSS REFERENCED BY L.Willis 3.30 -42

Recorded in Book 18492 Page 199 Official Records June 13, 1941 Grantor: Nick Zanoda Grantee: <u>County of Los Angeles</u> Nature of Conveyance: Road Deed Date of Conveyance: March 31, 1941 Consideration: Granted for: <u>Miller Avenue</u> Search No. 3 - 1 C. S. Map No. Road Dist. 100 E-47

That portion of Lot 9, Tract No. 2190, as shown on map recorded in Book 22, page 119, of Maps, records Description: of the County of Los Angeles, which lies easterly of the following described line: Beginning at the most westerly corner of the northeasterly 30 feet of said lot; thence southeasterly in a direct line to the southwesterly corner of the easterly 30 feet of Lot 12, said tract. Excepting thereffor that portion thereof within said north-easterly 30 feet of Lot 9. Tp be known as Miller Avenue. Accepted by Bd. of Sup. May 20, 1941; Min. Vol. 268 Page 242 Form approved by W. B. Mc Kesson Description approved by F. S. Dodds May 5, 1941 Copied by Mc Cullough July 1, 1941; compared by Stephens. # 1328 7 BY Hyde 11-13-41 PLATTED ON INDEX MAP NO. PLATTED ON CADASTRAL MAP NO. 129 B 233 BY DeLancey 9-17-41 PLATTED ON ASSESSOR'S BOOK NO. BY CROSS REFERENCED BY L. Willis 10.10.41 CHECKED BY N. M. KIMEALL Recorded in Book 18452 Page 316 Official Records June 13, 1941 J. Ben White and Ida J. White Grantor: Grantee: <u>County of Los Angeles</u> Nature of Conveyance: Road Deed Date of Conveyance: March 27, 1941 Consideration: Granted for: Pacific Avenue Search No. 9 - 2 C. S. Map No. Road Dist. 410 That portion of Lot 101, Tract 7059, as shown on map recorded in Book 77, page 91, of Maps, in the office of the Recorder of the County of Los Angeles, Description: which lies easterly of the following described line: Beginning at a point in the westerly line of Pacific Avenue as shown on said map that is northerly thereon 50 feet from the southeasterly conner of said lot; thence southerly in a direct line to a point in the southerly line of said lot that is westerly thereon 10 feet from said corner. To be known as Pacific Avenue. Accepted by Bd. of Sup. May 20, 1941; Min. Vol. 268 Page 268 Form approved by W. B. Mc Kesson Description approved by F. S. Dodds May 6, 1941 Copied by Mc Cullough July 1, 1941; compared by Stephens. # 1329 32 BY Hyde 12-22-41 PLATTED ON INDEX MAP NO. PLATTED ON CADASTRAL MAP NO. BY By might PLATTED ON ASSESSOR'S BOOK NO. 734 CHECKED BY H. M. KINBALL CROSS REFERENCED BY L.Willis 10-10-41 Recorded in Book 18463 Page 317 Official Records June 13, 1941 Grantor: San Cayetano Land and Exploration Company Grantee:m <u>County of Los Angeles</u> Nature of Conveyance: Drainage Easement Grantor: March 25, 1941 Date of Conveyance: Consideration: Granted for: Drainage Purposes Search Storm Drain 357-2 Description: That portion of the easterly 14.87 acres of Lot 4 R. W. Poindexter's Subdivision, as shown on map recorded in Book 59, page 82, of Miscellancous Records, in the office of the Recorder of the County of Los Angeles, within a strip of land 5 feet wide lying 2.50 feet on each side of the following described center line: E-47

Beginning at apoint in a line parallel with and 50 feet southerly measured at right angles, from the northerly line of Section 12, T.3 S., R 14 W., S. B. B. & M., said point being N.89°56'00" E. along said parallel line 222.62 feet from the westerly line of said lot; thence S.25°12'15" W. 168.41 feet; thence S.5°06'30" E. 200.00 feet.

The southeasterly line of said strip of land shall be prolonged so as to terminate in said parallel line. Accepted by Bd. of Sup. May 20, 1941; Min. Vol. 268 Page 243 Form approved by W. B. McKesson

Description approved by F. S. Dodds May 2, 1941 Copied by Mc Cullough July 1, 1941; compared by Stephens. # 1330

26 ex BY L. Willis PLATTED ON INDEX MAP NO.

PLATTED ON CADASTRAL MAP NO.

PLATTED ON ASSESSOR'S BOOK NO. 443 BY

CROSS REFERENCED BY L. Willis 7-29-41 CHECKED BY H. M. KIMBALL

Recorded in Book 18518 Page 94 Official Records June 14, 1941 Grantor: Hortencia M. Romero and Hortense Romero Executrix of the Estate of Miguel F. Marquex deceased.

Grantee: <u>State of California</u> Nature of Conveyance: Grant Deed Date of Conveyance: May 27, 1941 \$10.00 Consideration: Granted for:

CSB 865-1 also E:47-240,241

Court Order attached

BY

Description: A portion of Allotment No. 4 to Bonifacio Marquez of the Rancho Boca de Santa Monica as shown on map filed in Case No. 2405 of the Seventeenth Judicial District Court of Los Angeles County, California, and also a portion of that certain 40-foot road or avenue adjoining the northwesterly line of said allotment, vacated April 29, 1912, by order of the Board of Supervisors of Los Angeles County, a copy of which order is filed in Road Book 13, page 276, in the office of said Board, which portions are more particularly described as follows:

Beginning at the point of intersection of the southwesterly prolongation of the northwesterly line of Lot 162 of Tract No. 1719 as shown on map recorded in Book 21, pages 162 and 163, of Maps, records of said Los Angeles County, with the northeasterly line of the parcel of land condemned for public highway purposes in Superior Court Case No. 110326 of the State of California, in and for the County of Los Angeles (a certified copy of the Final Judgment in said case is recorded in Book 7812, page 34, of Official Records, records of said Los Angeles County); thence from said point of beginning S.49°39'E., along said northeasterly line, 10.22 feet; thence Southeasterly, continuing along said northeasterly line, along a tangent curve concave northeasterly having easterly line, along a tangent curve concave northeasterly having a radius of 3770 feet, through an angle of 2°21'11", a distance of 154.83 feet to a point in the northwesterly line of <sup>C</sup>enter Street, 33 feet wide, as shown on said map of Tract No. 1719; thence N.54°00' E., along said northwesterly line, 21.71 feet to a point; thence Westerly, along a curve concave northerly having a radius of 15 feet and tangent to said northwesterly line, through an angle of 74°07'34", a distance of 19.41 feet to a point of compound curve which is distant 10 feet northeasterly, measured radially, from said curve having a radius of 3770 feet; thence radially, from said curve having a radius of 3770 feet; thence Northwesterly, along a tangent curve concave northeasterly having a radius of 3760 feet and concentric with said curve having a radius of 3770 feet, through an angle of 2°03'05", a distance of 134.62 feet to a point of compound curve; thence Northerly along a tangent curve concave easterly having a radius of 15 feet, through an angle of 103°46'51", a distance of 27.17 feet to the point of tangency of said curve with the said southwesterly prolongation of the northwesterly line of Lot 162 of Tract No. 1719; thence tangent to said curve, S53°57'30" W., along said E-47

southwesterly prolongation, 29.36 feet to the point of beginning. It is understood that each of the grantors grants only such interest as he has in and to the property above described and that this conveyance is subject to all matters of record.

Also, all the right, title, and interest of the grantor in and to that portion of said Allotment No. 4 to Bonifacio Marquez, and to that portion of said Allotment No. 4 to Donliacio Marquez, and in and to that portion of said vacated 40-foot road adjoining the northwesterly line of said allotment; all lying within the 70-foot strip of land described in Superior Court Case No. 110326, of the State of California, in and for the County of Los Angeles (a certified copy of the final order in said case is recorded in book 7812, page 34, of Official Records, of Los Angeles County.) Accepted by State of California June 13, 1941 Conjed by Mc Cullough July 2, 1941: compared by Stephens # 1965

Copied by Mc Cullough July 2, 1941; compared by Stephens. # 1265

PLATTED ON INDEX MAP NO.

58 BY ELStimple 9.10-41

` **.**)

PLATTED ON CADASTRAL MAP NO. BY

PLATTED ON ASSESSOR'S BOOK NO. 580 or BY Atkins 1-16-42

CROSS REFERENCED BY L. Willis 7-29-41 CHECKED BY H. M. KIMERLI

Recorded in Book 18504 Page 145 Official Records June 14, 1941 Leonard . Slert, Administrator of the Estate of Rosura de Slert, also known as Rosura Slert, also known as Grantor: Rosura Marquez de Slert, Deceased,

Grantee: <u>State of California</u> Nature of Conveyance: Grant Deed <u>Same description as E:47-239,OR</u>/85/8-94 Date of Conveyance: May 27, 1941 \$10.00 Court Order Attached Consideration:

Granted for:

Description: A portion of Allotment No. 4 to Bonifacio Marquez of the Rancho Boca de Santa Monica as shown on map filed in Case No. 2405 of the Seventeenth Judicial District Court of Los Angeles County, California, and also a portion of that certain 40-foot road or avenue adjoining the northwesterly line of said allotment, vacated April 29, 1912, by a order of the Board of Supervisors of Los Angeles County, a copy of whith order is filed in Road Book 13, page 276, in the office of said Board, which portions are more particularly described as follows:

Beginning at the point of intersection of the southwesterly prolongation of the northwesterly line of Lot 162 of Tract No. 1719, as shown on map recorded in Book 21, pages 162 and 163, of Maps, Records of said Los Angeles County, which with the north-easterly line of the parcel of land condemned for public highway purposes in Superior Court Case No. 110326 of the State of Calif-ornia, in and for the County of Los Angeles (a certified copy of the Final Judgment in said case is recorded in Book 7812, page 34, of Official Records, records of said Los Angeles County); thence from said point of beginning S.49°39' E. along said northeasterly from said point of beginning S.49°39' E., along said nor theasterly line, 10.22 feet; thence Southeasterly, continuing along said northeasterly line, along a tangent curve concave northeasterly having a radius of 3770 feet, through an angle of 2°21'11", a distance of 154.83 feet to a point in the northwesterly line of Center Street, 33 feet wide, as shown on said map of Tract No. 1719; thence N.54°00' E., along said northwesterly line, 21.71 feet to a point; thence Westerly, along a curve conceve northerly having a radius of 15 feet and tangent to said northwesterly line, through an angle of 74°07'34", a distance of 19.41 feet to a point of compound curve which is distant 10 feet northeasterly, measured radially, from said curve having a radius of 3770 feet; thence northwesterly, along a tangent curve concave northeasterly having a radius of 3760 feet and concantric with said curve having a radius of 3770 feet, through an angle of 2°03'05", a distance of 134.62 feet to a point of compound curve; thence Northerly along a tangent curve concave easterly having a radius of 15 feet, through an angle of 103°46'51", a distance of 27.17 feet to the E-47

point of tangenty of said curve with the said southwesterly prolongation of the northwesterly line of Lot 162 of Tract No. 1719; thence tangent to said curve, S.53°57'30" W., along said southwesterly prolongation, 29.36 feet to the point of beginning.

It is understood that each of the grantors grants only such

interest as he has in and to the property above described, and that this conveyance is subject to all matters of record. ALSO, all the right, title and interest of the grantor in and to that portion of said Allotment No. 4 to Bonifacio Marquez, and in and to that portion of said vacated 40-foot road adjoining the northwesterly line of said allotment; all lying within the 70-foot strip of land described in Superior Court Case No. 110326, of the State of California, in and for the County of Los Angeles (a certified copy of the Final Order in said case is recorded in Book 7812, page 34, of Official Records, of Los Angeles County). Accepted by State of California June 13, 1941 Copied by Mc Cullough July 2, 1941; com pared by Stephens. # 1264

58 BY E.L.Stimple 9-10-41

BΥ

PLATTED ON CADASTRAL MAP NO.

PLATTED ON INDEX MAP NO.

PLATTED ON ASSESSOR'S BOOK NO. 580 OK BY Attins 1-16-42

CHECKED BY H. M. KIMBALL CROSS REFERENCED BY L.Willis 729-4

Recorded in Book 18484 Page 153 Official Records June 14, 1941 Grantor: Bonifacio Marquez and Guillermo Marquez State of California Grantee: Nature of Conveyance: Grant Deed Same Description as E:47-239, 0R. 18518-94 Date of Conveyance: May 27 1941 Consideration: \$10.00 Granted for:

Description: A portion of Allotment No. 4 to Bonifacio Marquez of the Rancho Boca de Santa Monica as shown on map

filed in Case No. 2405 of the Seventeenth Jundicial District Court of Los Angeles County, California, and also a portion of that certain 40-foot road or avenue adjoining the northwesterly line of said allotment, vacated April 29, 1912, by order of the Board of Supervisors of Los Angeles County, a copy of which order if filed in Road Book 13, page 276, in the office of said Board,

which portions are more particularly described as follows: Beginning at the point of intersection of the southwesterly prolongation of the northwesterly line of Lot 162 of Tract No. 1719, as shown on map recorded in Book 21, pages 162 and 163, of Maps, records of said Los Angeles County, with the northeasterly line of the parcel of land condemned for public highway purposes in <sup>S</sup>uperior Court Case No. 110326 of the State of California, in and for the the parcel of land condemned for public highway purposes in Super-Court Case No. 110326 of the State of California, in and for the County of Los Angeles (a certified copy of the Final Judgment in said case is recorded in Book 7812, page 34 of Official Records, records of said Los Angeles County); thence from said point of beginning S.49°39' E., along said northeasterly line, 10.22 feet; thence Southeasterly, continuing along said northeasterly line, along a tangent curve concave northeasterly hawing a radius of 3770 feet, through an angle of 2°21'11", a distance of 154.83 feet to a point in the porthwesterly line of Center Street 33 feet to a point in the northwesterly line of Center Street, 33 feet wide, as shown on said map of Tract No. 1719; thence N.54° OO' E., along said northwesterly line, 21.71 feet to a point; thence Westerly, along a curve concave northerly having a radius of 15 feet and tangent to said northwesterly line, through an angle of 74°07'34", a distance of 19.41 feet to a point of compound curve which is distant 10 feet northeasterly, measured radially, from said curve having a radius of 3770 feet; thence Northwesterly, along a tangent curve concave northeasterly having a radius of 3760 feet and concentric with said curve having a radius of 3770 feet, through an angle of 2°03'05", a distance of 134.62 feet to a point of compound curve; thence Northerly along a tangent curve concave easterly having a radius of 15 feet, through an angle of 103°46'51", a distance of 27.17 feet to the point of tangency of said curve with the said southwesterly prolongation of the northwest-E-47

π

erly line of Lot 162 of Tract No. 1719; thence tangent to said curve, S.53°57'30" W., along said southwesterly prolongation, 29.36 feet to the point of beginning. It is understood that each of the grantors grants only such

interest as he has in and to the property above described, and that this conveyance is subject to all matters of reford.

ALSO all the right, title and interest of the grantor in and to that portion of said Allotment No. 4 to Bonifacio Marquez, and in and to that portion of said vacated 40-foot road adjoining the northwesterly line of said allotment; all lying within the 70-foot strip of land described in Superior Court Case No. 110326, of the State of California, in and for the County of Los Angeles (a certified copy of the Final Order in said case is recorded in Book 7812, page 34, of Official Records, of Los Angles County). Accepted by State of California June 13, 1941

Copied by Mc Cullough July 2, 1941; compared by Stephens. # 1263

PLATTED ON INDEX MAP NO. 58 BY ELStimple 9-10-41

PLATTED ON CADASTRAL MAP NO. RY BY Alkins 1-16-42 PLATTED ON ASSESSOR'S BOOK NO. 580 or CROSS REFERENCED BY L. Willis 7-30-41 CHECKED BY H. M. KIMBALL

Recorded in Book 18466 Page 309 Official Records June 14, 1941 Grantor: Eman G. Rory Grantee: <u>Housing Authority of the City of Los Angeles, California</u> Nature of Conveyance: Warranty Deed Date of Conveyance: June 5, 1941 \$1,650.00 Consideration: Granted for: Description:

Lot 90 of the Myers Tract, as per map recorded in Book 11, Page 87, Miscellaneous Records in the office of the County Recorder of said County. ALSO part of an unnumbered lot as shown on the map of said Tract, described as follows:

Beginning at the Southwest corner of said Lot 90 above referred to; running thence Southerly along the Westerly line of said Lot 90 produced Southerly, to the North line of Kearney Street; thence Easterly along said line to its intersection with the Easterly line of said lot 90 produced Southerly; thence Northerly along said Easterly line so produced to the Southeast corner of said Lot 90; thence Westerly along the Southerly line of said Lot, to

the point of beginning. Together with all improvements, hereditaments and appurtenances thereunto belonging, free and clear of all liens (except liens for current taxes and assessments), easements, restrictions, delinquent taxes and assessments, leases and encumbrances of any kind, existing or inchoate, and together with any and all right, title and interest of party of the first part in and to any streets or alleys adjoining or abutting upon said property.

Accepted by Housing Authority June 10, 1941 Copied by Mc Cullough July 2, 1941; compared by Stephens. # 1

70r BY L. Willis 7.30.41 PLATTED ON INDEX MEP NO. PLATTED ON CADASTRAL MAP NO. BY 13 BY PW. Atkins 12-17-41 PLATTED ON ASSESSOR'S BOOK NO. CROSS REFERENCED BY L. Willis 7.30-41

CHECKED BY N. M. KIMBALL

Recorded in Book 18472 Page 199 Official Records June 14, 1941 Grantor: George Eman Rory Grantee: <u>Housing Authority of the City of Los Angeles, California</u> Nature of Conveyance: Warranty Deed Date of Conveyance: June 5, 19**5**1 Consideration: \$2,500.00 Granted for: Lot 78 of the Myers Tract, as per map recorded in Description:

Book 11, Page 87, Miscellaneous Records in the office of the County Recorder of said County.

Together with all improvements, hereditaments and appurten-ances thereunto belonging, free and clear of all liens (except liens for current taxes and assessments), easements, restrictions, delinquent taxes and assessments, leases and encumbrances of any kind, existing or inchoate, and together with any and all right, title and interest of party of the first part in and to any streets or alleys adjoining or abutting upon said property. Accepted by Housing Authority June 10, 1941 Copied by Mc Cullough July 2, 1941; compared by Stephens. # 2

BY L. Willis 70K PLATTED ON: INDEX MAP NO. PLATTED ON CADASTRAL MAP NO. BY PLATTED ON ASSESSOR'S BOOK NO. 13 BY PW.Atkins 12-17-41 CROSS REFERENCED BY L. Willis 7.30-41 CHECKED BY H. M. KIMBALL

Recorded in Book 18462 Page 308 Official Records June 14, 1941 Grantor: Manuel Armenta and Carmen Armenta Housing Authority of the City of Los Angeles, California Grantee: Nature of Conveyance: Warranty Deed Date of Conveyance: June 2, 1941 Consideration: \$1,600.00 Granted for:

Lot 88 of Myers Tract, as per map recorded in Book Description: 11, Page 87, Miscellaneous Records in the office of the County Recorder of said County, and a strip of land lying between the Southeast and Northwest lines of said Lot 88, prolonged Southwesterly to the Northerly line of Kearney Street, together with all improvements, hereditaments and appur-tenances thereunto belonging, free and clear of all liens (except liens for current taxes and assessments), easements, restrictions, delinquent taxes and assessments, leases and encumbrances of any kind, existing or inchoate, and together with any and all right, title and interest of parties of the first part, or any of them, in and to any streets or alleys adjoining or abutting upon said property.

Accepted by Housing Authority June 5, 1941 Copied by Mc Cullough July 2, 1941; compared by Stephens. # 3

70K BY L. Willis -PLATTED ON INDEX MAP NO.

PLATTED ON CADASTRAL MAP NO.

PLATTED ON ASSESSOR'S BOOK NO. BY pw. Atkins 12-17-11 13

CHECKED BY H. M. KIMBALL CROSS REFERENCED BY L. Willis 7-30-41

Recorded in Book 18472 Page 206 Official Records June 14, 1941 EmanG. Rory Grantor: Housing Authority of the City of Los Angeles, California Grantee: Nature of Conveyance: Warranty Deed Date of Conveyance: June 5, 1941 Consideration: \$3,100.00 Granted for:

BY

Description:

E-47

J.

Lots 19 and 21 in Block "B" of the Clement Tract, as per map recorded in Book 17, Page 41, Miscellaneous Records in the office of the County Recorder of said Description: County.

Together with all improvements, hereditaments and appurten-ances thereunto belonging, free and clear of all liens (except liens for current taxes and assessments), easements, restrictions, delinquent taxes and assessments, leases and encumbrances of any kind, existing or inchoate, and together with any and all right, title and interest of party of the first part in and to any streets or alleys adjoining or abutting upon said property. Accepted by Housing Authority June 10, 1940 Copied by Mc Cullough July 2, 1941; compared by Stephens. # 4

705 -PLATTED ON INDEX MAP NO. BY L. Willis PLATTED ON CADAS TRAL MAP NO. BY 13 BY PW. Atkins 12-17-41 PLATTED ON ASSESSOR'S BOOK NO.

CHECKED BY H. M. KIMBALL CROSS REFERENCED BY L. Willis 7-30-41

Recorded in Book 18449 Page 356 Official Records, June 18, 1941. County of Los Angeles Grantor: Grantees: <u>Alton Glenn Miller and Helen D. Miller.</u> Nature of Conveyance: Grant Deed Date of Conveyance: June 10, 1941. Consideration: \$10.00 Granted for:

That portion of the 40 foot strip of land described in deed to the County of Los Angeles recorded in Book 130, page 4, of Deeds, in the office of the Recorder of said <sup>C</sup>ounty, which lies within the west half of Lot 4, Section 28, Township 1 North, <sup>R</sup>ange 10 West, Subdivision of the Rancho Azusa de <sup>D</sup>uarte,

as shown on map recorded in Book 6, pages 80 et seq. of Miscellaneous Records, in the office of said Recorder.

Excepting therefrom that portion thereof within the easterly 345 feet of said west half of Lot 4.

Also excepting therefrom that portion thereof within the parcel of land described in deed to said county for road purposes, recorded in Book 1365, page 19, of deeds in the office of said Recorder.

Copied by Harmon July 7, 1941; compared by Stephens. #1055.

47 05 BY L. Willis -PLATTED ON-INDEX MAP NO.

BY PLATTED ON CADASTRAL MAP NO.

102 of BY strandword 2 - 6- 42 PLATTED ON ASSESSOR'S BOOK NO.

H. M. NIMMALL CROSS REFERENCED BY L. WILLIS 7. 30-41 CHECKED BY

Recorded in Book 18551 Page 35 Official Records, June 18, 1941. John Henry Stunt Grantor: Grantee: <u>County of Los Angeles</u> Nature of Conveyance: Road Deed Date of Conveyance: January 30, 1941. Consideration: Granted for: Saddle Peak Road Search No. 3 - 6 COMPLETE AS TO SIGNATURES C. S. M ap No. B-/669 Road District No. 503

Description:

That portion of Section 10, Township 1, South, Range 17 West, S.B.B. & M. within a strip of land 60 feet wide, lying 30 feet on each side of the following described center line:

Beginning at a point in the westerly line of said section that is north 0°01'20" West thereon 674.94 feet from the southwesterly corner of said section, said point of beginning be-ing the beginning of a curve concave to the southeast and having a radius of 300 feet; a radial line of said curve to said begin-ning thereof bearing North 26°39'10" West; thence northeasterly along said curve 12.62 feet; thence North 65°45'30" East 131.47 feet to the beginning of a curve concave to the south, having a radius of 300 feet; thence easterly along said last mentioned curve 269.33 feet; thence South 62°48'10" East 107.62 feet to the beginning of a curve concave to the north, having a radius of 250 feet; thence easterly along said last mentioned curve 153.06 feet; thence North 82°07'10" East 137.83 feet to the beginning of a curve concave to the south, having a radius of 300 feet; thence easterly along said last mentioned curve 203.48 feet; thence South 59°01'10" East 148.89 feet to the beginning of a curve con-cave to the north, having a radius of 400 feet; thence easterly along said last mentioned curve 197180 feet; thence South 87°21'10" East 212.84 feet the beginning of a curve concave to the northwest, having a radius of 200 feet; thence northeasterly along said last mentioned curve 272.10 feet; thence North 14°41'50" East 105.90 feet to the beginning of a curve concave to the southeast, having a radius of 200 feet; thence northeasterly along said last mentioned curve 154.10 feet; thence North 58°50' 40" East 116.09 feet to the beginning of a curve concave to the northwest, having a radius of 150 feet; thence northeasterly along said last mentioned curve 162.59 feet; thence North 3°15' 40" West 76.19 feet to the beginning of a curve concave to theeast, having a radius of 200 feet; thence northerly along said last mentioned durve 169.37 feet; thence North 45°15'40" East 36.03 Feet to the beginning of a curve concave to the southeast, having a radius of 350 feet; thence northeasterly along said last mentioned curve 221.24 feet; thence N. 81°28'40"E. 87.01 feet to the beginning of a curve concave to the northwest, having a radius of 150 feet: thence northeasterly along said a radius of 150 feet; thence northeasterly along said last mentioned curve 88.18 feet; thence N. 47°47'40" E. 90.18 feet to the beginning of a curve concave to the southeast, having a radius of 150 feet; thence northeasterly along said last mentioned curve 74.38 feet; thence N. 76°12'20" E. 81.36 feet to the beginning of a curve concave to the northwest, having a radius of 150 feet; thence northeasterly along said last mentioned curve 140.83 feet; thence North 22°24'40" E. 85.22 feet to the beginning of a curve concave to the south, having a radius of 150 feet; thence easterly along said last mentioned curve 259.62 feet; thence S. 58°25'15" E. 353.17 feet to the beginning of a curve concave to the north, having a radius of 165 feet; thence easterly along said last mentioned curve 310.32 feet; thence N. 13°49'20" E. 184.55 feet to the beginning of a curve concave to the southwest, having a radius of 250 feet; thence northwesterly along said last mentioned curve 397.86 feet; thence North 77°21'40" West 288.53 feet to the beginning of a curve concave to the south, having a radius of 1000 feet; thence westerly along said last mentioned curve 679.88 feet; thence S. 63°41'05" W. 80.71 feet to the beginning of a curve concave to the northeast, having a radius of 300 feet; thence northwesterly along said last mentioned curve 748.16 feet; thence N. 26°34'20" E. 43.30 feet to the beginning of a curve concave to the west, having a radius of 600 feet; thence northerly along said last mentioned curve 756.05 feet; thence N. 45°37'30" W. 133.31 feet to the beginning of a curve concave to the northeast, having a radius of 500 feet; thence northwesterly along said last mentioned curve 315.71 feet; thence N. 9°26'50" W. 168.12 feet to the beginning of a curve concave

to the southwest, having a radius of 1000 feet; thence north-westerly along said last mentioned curve 258.65 feet; thence N. 24°16'00" W. 362.07 feet to the beginning of a curve concave to the southwest, having a radius of 300 feet; thence northwest-erly along said last mentioned curve 369.98 feet; thence S. 85 04'20" W. 858.18 feet to the beginning of a curve concave to the north, having a radius of 375. feet; thence westerly along said last mentioned curve 261.34 feet; thence N. 54°59'50" W. 229.31 feet to the beginning of a curve concave to the northeast, hav-ing a radius of 300 feet; thence northwesterly along said last mentioned curve 205.54 feet; thence North 15°44'30" West 447.29 feet to a point in the northerly line of Section 9, above men-tioned township and range, distant N. 89°51'25" W. thereon 441.13 feet from the northeasterly corner of said last mentioned section. All curves are tangent to the straight lines which they join. The curve in the southeasterly line of above described strip of land, at the beginning thereof, shall be extended southwester ly to above mentioned westerly line of Section 10. To be known as SADDLE PEAK ROAD. Accepted by Board of Supervisors of County of Los Angeles on June 10, 1941, Minute Book 269, Page --Copied by Harmon July 7, 1941; compared by Stephens. #1147. Form approved by: W. B. McKesson Description approved by F. W. Haskell, 5/28/41 59 BY Booth - 11- 5-41 PLATTED ON INDEX MAP NO. PLATTED ON CADASTRAL MAP NO. BY BY Strandwold 12-29-41 131 PLATTED ON ASSESSOR'S BOOK NO. CROSS REFERENCED BY Houston 10-16-41 CHECKED BY H. M. KIMBALL

Anton Weber Grantor: County of Los Angeles Grantee: Mature of Conveyance: Grant Deed Date of Conveyance: Feb. 3, 1941. Consideration: Granted for: <u>Highway purposes</u> SADDLE PEAK ROAD Search No. 3 - 7 COMPLETE AS TO SIGNATURES C. S. Map No. B-1669 Road Dist. #503 That portion of the south half of the southeast quarter of Section 9, Township 1 South,  $R_{ange}$  17 Description: West S.B.B. & M., within a strip of land 60 feet wide, lying 30 feet on each side of the following described center line: Beginning at a point distant N. 65°45'30" E. 22.50 feet from a point in the easterly line of said section, distant N. 0°01'20" W. thereon 675.23 feet from the south-easterly corner of said section; thence S.65°45'30" W. 10 feet to the beginning of a curve concave to the southeast, tangent to said last mentioned course, and having a radius of 300 feet; thence southwesterly along said curve 139.30 feet; thence S. 39°09'15" W. 433.00 feet to the beginning of a curve concave to the southeast, tangent to said last mentioned course, and having a radius of 300 feet; thence southwesterly along said last mentioned curve 93.62 feet; thence S. 21º16'25" W. 302.54 feet. To be known as Saddle Peak Road. Accepted by County of Los Angeles, Board of Supervisors, June 10, 1941, Minute Book No. 269, Page --

Recorded in Book 18523 Page 105 Official Records, June 18, 1941.

Form approved by: W. B. McKesson Description approved by F. W. Haskell, 5-28-41 Copied by Harmon July 7, 1941; compared by Stephens. #1148 PLATTED ON INDEX MAP NO. 59 BY Booth - 11-5-41 PLATTED ON CADASTRAL MAP NO. BY PLATTED ON ASSESSOR'S BOOK NO. BY Strandwold 12-29-41 131 CHECKED BY N. M. KIMBALL CROSS REFERENCED BY HOUSTON 10-16-41 Recorded in Book 18408, Page 53, Official Records, May 8, 1941. <u>A F F I D A V I T</u> STATE OF CALIFORNIA SS COUNTY OF LOS ANGELES Frank E. Wilmot, being duly sworn, deposes and says: That he is the registered civil engineer under whose supervision were made the surveys and the maps filed in book 50 at pages 36 and 37 of Record of Surveys, in the office of the County Recorder of Los Angeles County; That due to clerical errors in the preparation of said maps, Paxton Street and Laurel Canyon Boulevard were shown 80 feet wide, whereas they should have been shown 60 feet wide, ex-cept that Laurel Canyon Boulevard is 70 feet wide ( 40 feet on northeasterly side of the center line) from Filmore Street north-westerly to a point about midway between Weidner Street and Daventry Street; That the monuments shown on said maps along said streets were actually set as shown thereon, forty feet from the center lines of said streets. Copied by Harmon July 8, 1941; compared by Stephens. #1521 BY Green 10.17.41 PLATTED ON INDEX MAP NO. 53 · O.K. BY PLATTED ON CADASTRAL MAP NO. 552 and Thight 2 -19-4\_ PLATTED ON ASSESSOR'S BOOK NO. CHECKED BY H. M. KIMBALL CROSS REFERENCED BY L Willis 8-5-4/ Recorded in Book 18407 page 2, Official Records, April 25, 1941. Grantor: O. B. Gifford and Alice Gifford Grantee: <u>State of California</u> Nature of Conveyance: Quitclaim Deed GSB-1548 CSB - 1548 Date of Conveyance: Jan. 7, 1941. \$10.00 Consideration: Granted for: Lot 3 of Tract No. 7227, as per map recorded in Book 73, Page 14 of M aps, records of Los Angeles Description: County. Accepted by State of California, April 14, 1941. Copied by Harmon July 8, 1941; compared by Stephens. #1170. 40 BY Quran 12-3/-4%. PLATTED ON INDEX MAP NO. PLATTED ON CADASTRAL MAP NO. 182 BE184 BY 24. 6-19-42. 747 PLATTED ON ASSESSOR'S BOOK NO. BY Mickey 2-4-4-2 CROSS REFERENCED BY L. Willis 7.30-41 CHECKED BY

.

Entered on Certificate No. F C - 51040 April 10, 1941. Document No. 7041-J Grantors: Edward A. Pielemeier and Marion A. Pielemeier Grantee: State of California Nature of Conveyance: Highway Deed Date of Conveyance: January 30, 1941. Consideration: \$1.00 Granted for: Public Highway Description: That portion of the North 1/2 of the Southwest 1/4 of the Southwest 1/4 of the Southwest 1/4 of Fractional Section 2, Township 1 South, Range 10 West, S.B.B.& M., described in Certificate of Title No. FC-51040, filed in the office of the Registrar of Titles of said Los Angeles County, Included within a strip of land lying Westerly of a line parallel with and distant 50 feet Easterly, measured at right angles, from the West line of said Fractional Section 2. Accepted by State of California February 17, 1941. Copied by Harmon July 8, 1941; compared by Stephens. #

PLATTED ON INDEX MAP NO.4747 BY EL.Stimple 9.23.41PLATTED ON CADASTRAL MAP NO.BYPLATTED ON ASSESSOR'S BOOK NO. 335BY Mickey 1-16-42CHECKED BYH. M. NIMBALLCROSS REFERENCED BYL. Willis 7.30.41

Recorded in Book 18497 Page 217 <sup>O</sup>fficial Records, June 19, 1941. Grantors: Paul J. Eschardies, <sup>M</sup>adeleine Ternquist, <sup>L</sup>ouise Manet and Pierre Eschardies.

Grantee: Housing Authority of the City of Los Angeles Nature of Conveyance: Warranty Deed Date of Conveyance: May 22, 1941 Consideration: \$3,300. Granted for: Description: Lots 23 and 25 in Block "B" of the Clemer

tion: Lots 23 and 25 in Block "B" of the Clement Tract, as per map recorded in Book 17 Page 41 of Miscellaneous Records in the office of the County Recorder of said County; together with all im-

provements, hereditaments and appurtenances thereunto belonging, free and clear of all liens (except liens for current taxes and assessments), easements, restrictions, delinquent taxes and assessments, leases and encumbrances of any kind, existing or inchoate, and together with any and all right, title and interest of parties of the first part, or any of them, in and to any streets or alleys adjoining or abutting upon said property. Accepted by Housing Autherity une 11, 1941. Copied by Harmon July 8, 1941; compared by Stephens. #4

 PLATTED ON INDEX MAP NO.
 7° BY L. Willis

 PLATTED ON CADASTRAL MAP NO.
 BY

 PLATTED ON ASSESSOR'S BOOK NO.
 13

 BY 4Htins 12-18-41

 CHECKED BY N. M. KIMBALL
 CROSS REFERENCED BY L. Willis 7-30-41

Recorded in Book 18482 Page 286 Official Records, June 19, 1941. Grantor: Maria A. Karnauhoff Grantee: <u>Housing Authority of the City of Los Angeles</u> Nature of Conveyance: Warranty Deed. Date of Conveyance: June 6, 1941.

Consideration: \$3,000. Granted for: Description: Lot 55 of

Description: Lot 55 of the Myers Tract, in the City of Los Angeles, as per map recorded in Book 11 Page 87 of Miscellaneous Records in the office of the County Recorder of said County. Accepted by Housing Authority June 10, 1941.

Copied by Harmon July 83 1941; compared by Stephens #22

PLATTED ON INDEX MAP NO.7 \*\*\* BYBYPLATTED ON CADASTRAL MAP NO.BYPLATTED ON ASSESSOR'S BOOK NO./3 BY Atking 12-18-41

DATIED ON ADDEDDON'D DUOK NO. //S DIA/ (mj /2-/0-4/

CHECKED BY N. M. KIMBALL CROSS REFERENCED BY L. Willis 7-30-41

Recorded in Book 18513 Page 162 Official Records, June 19, 1941. Grantor: Marie Teckunoff Grantee: <u>Housing Authority of the City of Los Angeles.</u> Nature of Conveyance: Warranty Deed Date of Conveyance: June 6th, 1941. Consideration: \$2600. Granted for: Description: Lot 2 of H. J. Woollacott's First Street Tract, in the City of Los Angeles, as per map recorded in Book 55 Page 17 of Miscellaneous Records in the office of the County Recorder of said County. Accepted by Housing Authority June 10, 1941. Copied by Harmon July 8, 1941; compared by Stephens #23.

BY

PLATTED ON INDEX MAP NO. 70% BY L. Willis

PLATTED ON CADASTRAL MAP NO.

PLATTED ON ASSESSOR'S BOOK NO. 13 BY PWAtking 12-17-41

CHECKED BY H. M. KIMBALL CROSS REFERENCED BY L. Willis 7-30-4/

Recorded in Book 18515 <sup>P</sup>age 190 Official Records, June 19, 1941. Grantor: Pedro Reveles Grantee: <u>Housing Authority of the City of Los Angeles</u> Nature of Conveyance: Warranty Deed. Date of Conveyance: May 27, 1941. Consideration: \$2,700. Granted for: Description: Lot 10 in Block "B" of the Clement Tract, as per map recorded in book 17, Page 41, Miscellaneous Records in the office of the County Recorder of said County.

Accepted by Housing Authority June 3, 1941. Copied by Harmon July 8, 1941; compared by Stephens #115.

PLATTED ON INDEX MAP NO.7 and BYDescriptionPLATTED ON CADASTRAL MAP NO.BYPLATTED ON ASSESSOR'S BOOK NO.13BY PW.Atkins 12-1741CHECKED BYN. M. KIMBALLCROSS REFERENCED BYL. Willis 7-30-41

E\_47

Recorded in Book 18497 Page 206 Official Records, June 19, 1941. W, Clyde King and Leo ta M. King Grantors:

Grantee: <u>State of California</u> Nature of Conveyance: Road Deed - Highway Deed Date of Conveyance: May 7, 1941. CSB 596 Consideration: \$10.00 C.S.B-1786-3 Freeway Granted for:

PARCEL L:

Description: That portion of Lot 5 in Block 28 of Phillips Tract (shown on map thereof recorded in Book 9 at pages 3 and 4 of Miscellaneous Records of said County) included within a strip of land 57 feet wide, the southerly line of which is coincident with the north line of that portion of said lot described in deed to the State of California recorded in Book 12238 at page 26 of Official Records of said County (said north line being also the north line of Arroyo Avenue 100 feet wide, as shown on County Surveyor's Map No. B-596, on file in the office of the County Surveyor of said County).

ALSO, all right, title and interest in and to that portion of said Lot 5 so described in said deed to the State of California. PARCEL 2: That portion of said Lot 5 described as follows Beginning at the northwest corner of said 57-foot strip of land above described; thence Northerly along the west line of said Lot 5 to the northwest corner thereof; thence Easterly along the north line of said lot, a distance of 24 feet;

thence Southerly in a direct line to a point on the north line of said 57-foot strip of land, distant Easterly thereon, 72 feet from said point of beginning; thence Westerly along said north line, 72 feet to the point of beginning. ALSO for the consideration named above, the undersigned hereby grant to the State of California the privilege and right to extend and maintain drainage structures, 1 to 1 excavation slopes and 1-1/2 to 1 embankment slopes upon said Lot 5, beyong the limits of the above described portions thereof, where required for the construction and maintenance of roadbeds occupying the whole of said portions; also the privilege and right to plant and maintain grass, plants, and/or trees on said slopes for the protection and beautification of same.

This conveyance is made for purposes of a freeway and adjacent outer highway and, for the consideration named above, the grantors hereby grant to the grantee all rights of ingress to or egress from the remaining portion of said Lot 5, to or from said freeway, provided, however, that such remaining portion shall abut upon and have access to said outer.highway which will be connected with said freeway only at such points as may be established by public authority. Accepted by State of California June 17, 1941. Copied by Harmon July 9, 1941; compared by Stephens. #851.

41 47 BY EL. Stimple 9-19-41 PLATTED ON INDEX MAP NO. PLATTED ON CADASTRAL MAP NO. BY BY Atkins 1-30-42 PLATTED ON ASSESSOR'S BOOK NO. 415 CROSS REFERENCED BY L WILLS 7-31-41 H. M. KIMBALL CHECKED BY

Recorded in Book 18535 Page 102 Official Records, June 19, 1941. Rosa Friedman Grantor: State of California Grantee:

Nature of Conveyance: Grant Deed Date of Conveyance: June 6, 1941. C.F. 2166 Consideration: \$10.00 Granted for: Description: Lot 1 of Peck's Subdivision of Lots 25, 26, 27 and 28 in Block Y of Mount Pleasant Tract, as per map recorded in Book 30, page 94, of Miscellaneous Records, in the office of the Recorder of Los Angeles County Accepted by State of California, June 12, 1941. Copied by Harmon July 9, 1941; compared by Stephens. #1143. PLATTED ON INDEX MAP NO. 7 OKBY V.H.BROWN 2-2-42 PLATTED ON CADASTRAL MAP NO. BY PLATTED ON ASSESSOR'S BOOK NO. 13 BY Attins 12-18-41 CHECKED BY M. M. KIMBALL CROSS REFERENCED BY L. Willis 7-31-41 Recorded in Book 18540 Page 82 Official Records June 19, 1941. Grantors: Harry Marinos and Anna Marinos Grantee: State of California Nature of Conveyance: Grant Deed CS Date of Conveyance: June 5, 1941. CSB - 1548 Consideration: \$10.00 Granted for: Description: Lots 1 and 2 of Tract No. 5636 as per map recorded in Book 55, page 42 of M aps, records of Los Angeles County. Accepted by State of California June 12, 1941. Copied by Harmon July 9, 1941; compared by Stephens. #1144. 40 BY Querran 12-31-41. PLATTED ON INDEX MAP NO. 182 8/884 BY 74W 6-19-42 PLATTED ON CADASTRAL MAP NO. PLATTED ON ASSESSOR'S BOOK NO. BY Mickey 2-4-42 747 CHECKED BY N. M. KIMBALL CROSS REFERENCED BY L. Willis 7-31-41 Recorded in Book 18537 Page 78 Official Records June 19, 1941. Grantors: Elbert B. Johnson. State of California Granten: CS Nature of Conveyance: Grant Deed Date of Conveyance: M ay 27, 1941. **B-1690** Sht 3 Consideration: \$10.00 Granted for: Lot 37 of Tract No. 4376, as per map recorded in Book 48, pages 86 and 87 of Maps, in the office Description: of the County Recorder of said County. Subject to Beservations, restrictions and easements of record. Accepted by State of California June 9, 1941. Copied by Harmon July 9, 1941; compared by Stephens. #1145. 8 BY Hyde 10-29-41 PLATTED ON INDEX MAP NO. PLATTED ON CADASTRAL MAP NO. BY BY Atkins 1-16-42 PLATTED ON ASSESSOR'S BOOK NO. 149 CHECKED BY CROSS REFERENCED BY M. Breese 12-23-42 E-47 H. M. KIMBALL

Recorded in Book 18470 Page 349 Official Records, June 19, 1941 Grantors: Ben F. Hepner and Martha L. Hepner

Grantee: <u>State of California</u> Nature of Conveyance: Grant Deed Date of Conveyance: May 29, 1941. Consideration: \$10.00 Granted for: <u>Freeway</u> Description: That portion of the

That portion of the Easterly 329.45 feet (measured along the north line) of Lot 5 in Block 27 of Phillips Tract (shown on map thereof recorded in Book 9 at pages 3 and 4 of Miscellaneous Records in the office of the County Recorder of said Los Angeles County) described as follows:

C.S.B-1786-3

CSB - 596

Beginning at the point of intersection of the west line of the above described portion of said lot with the north line of that certain portion thereof described in deed to the State of California recorded in Book 12076 at page 191 of 0fficial Records of said County, which point of intersection is distant along said north line, S. 89°19'40"E., 306.19 feet from the west line of said lot (said north line being also the north line of Arroyo Avenue, 100 feet wide, as shown on County Surveyo or's Map No. B-596, on file in the office of the County Surveyo of said County); thence from said point of intersection, along said north line, S. 89°19'40"E., 329.46 feet to the east line of said lot; thence Northerly along said east line to a line parallel with and distant 107 feet, measured at right angles from the center line of said Arroyo Avenue; thence along said parallel line, N. 89°19'40" W., 93.02 feet; thence Westerly and tangent to the last described course, along a curve, concave North erly, having a radius of 779 feet, through an agle of 17°02', an arc distance of 231.59 feet; thence tangent to said curve; N. 72°17'40" W., 9.23 feet to said west line; thence Southerly along said west line, 93.60 feet to the point of beginning. ALSO all right, title and interest in and to that portion of said Lot 5 described in said deed to the State of California.

ALSO for the consideration named above, the undersigned hereby grant to the State of California the privilege and right to extend and maintain drainage structures, 1 to 1 excavation slopes and 1-1/2 to 1 embankment slopes on the land of the undersigned, beyond the limits of the above described portions thereof, where required for the construction and maintenance of roadbeds occupying the whole of said portions; also the privilege and right to plant and maintain grass, plants and/or trees on said slopes for the protection and beautification of same.

This conveyance is made for purposes of a freeway and adjacent service road, and, ALSO for the consideration named above, the grantors hereby grant to the grantee all rights of ingress to or egress from the grantor's remaining property, to or from said freeway, provided, however, that such remaining property of the grantors shall abut upon and have access to said service road which will be connected with said freeway only at such points as may be established by public authority. Accepted by State of California June 9, 1941. Copied by Harmon July 9, 1941; compared by Stephens. #1146

PLATTED ON INDEX MAP NO.4747 BY EL.Stimple 9-19-41PLATTED ON CADASTRAL MAP NO.BYPLATTED ON ASSESSOR'S BOOK NO. 415BY A tkins 1-30-42CHECKED BYH. M. KIMBALLCROSS REFERENCED BY L.Willis 7-31-41

Recorded in Book 18558 Page 30 Official Records June 19, 1941. Grantors:

Los Angeles City School District of Los Angeles County By Board of Education of the City of Los Angeles.

Grantee: <u>State of California</u> Nature of Conveyance: Grant Deed (Corporation) Date of Conveyance: May 15, 1941. CSB-1657 Consideration: \$10.00

Freeway Granted for: Description:

Lot 14 and the Southeasterly 10 feet of PARCEL 1: Lot 13 in Block 9 of Elysian Park Tract, as per map recorded in Book 4, page 86 of Maps, in the office of the County Recorder of said County; and <u>PARCEL 2:</u> Lot 14 in Block 6 of Elysian Park Tract, as per map recorded in Book 4, page 86 of Maps, in the office of the County Recorder of said County; EXCEPTING THEREFROM the Northwesterly 10 feet there-

of; TOGETHER with an easement for sidewalk purposes upon, over, and across the Southeasterly 8.3 feet of the North-westerly 10 feet of Lot 14 in Block 6 of said Elysian Park Tract, the grantor to reserve the right to maintain and repair any por-tion of the school building, or footings of said building, located within said easement.

In the event Grantee ceases to use the real property described under Parcels 1 and 2 above for public street purposes, or the easement referred to above for sidewalk purposes, then all rights of Grantee herein shall cease and the above-described property shall automatically revert thereby to Grantor free and clear of the estate hereby granted, and Grantor may reenter and retake full possession of said premises; it being an essential part of the consideration hereof that use by Grantee of said premises for public street and/or sidewalk purposes is a condition for the continuing of Grantee's estate hereunder.

The conveyance of the property described under Parcels 1 and 2 above is made for purposes of a freeway, and for the considerations named above, the undersigned grantor hereby grants exclusively to the State of California all rights of in-gress/8r egress from the remaining contiguous property of the grantor, to or from said freeway.

The grant of rights of ingress and egress hereby conveyed shall never be construed to authorize any entry by the grantee, its successors or assigns unto said remaining property. Accepted by State of California June 9, 1941. Copied by Harmon July 9, 1941; compared by Stephens. #1147

PLATTED ON INDEX MAP NO.

PLATTED ON CADASTRAL MAP NO.

ΒY

2 BY Hyde 1-27-42

PLATTED ON ASSESSOR'S BOOK NO.40

CHECKED BY M. M. KIMBALL

BY Atkins 12-26-41

CROSS REFERENCED BY L Willis 7-31-41

Recorded in Book 18484 Page 189 Official Records June 19, 1941. Grantors: Foster and Kleiser Company Grantee: <u>State of California</u> Nature of Conveyance: Quitclaim Deed (corporation) Date of Conveyance: June 2, 1941. *CF. 2155 Vill* C.F. 2155 \ J.B-1457 Consideration: \$1.00 Granted for: That portion of the Roman Catholic Cemetery as per Map recorded in Book 7, page 320, of Deeds, records of said County, described as follows: Description:

Beginning at the most Easterly corner of Lot 1 of the Cottage Home Tract, as per map recorded in Book 59, page 22 of Miscel-laneous Records of said County; thence Northeasterly along the Northwesterly line of North Broadway, a distance of 662.30 feet, more or less, to the Southwesterly line of Bishops Road (50 feet in width) shown on map of the Forrester Tract recorded in Book 78, page 30 of Miscellaneous Records of said County; thence Northwesterly along said Southwesterly line of Bishops Poed Northwesterly along said Southwesterly line of Bishops Road and the Northwesterly prolongation thereof, a distance of 812.53 feet, more or less, to the intersection thereof with the Southeasterly line of Elysian Park; thence Southwesterly along said Southeasterly line of Elysian Park, a distance of 617.87 feet, more or less, to the most  $N_{ortherly}$  corner of Lot 21 of the Cottage Home Tract above recited; thence South-easterly along the Northeasterly line of said Cottage Home Tract, a distance of 875.60 feet, more or less, to the point of beginning.

EXCEPTING THEREFROM that portion thereof lying Southeasterly of the Northwesterly line of Figueroa Street, 100 feet in width, condemned in a certain action by the City of Los Angeles, a certified copy of the final decree therefor being recorded in Book 13193, page 390, of Official Records of said County.

Accepted by State of California June 9, 1941.

Copied by Harmon July 9, 1941; compared by Stephens. #1148

PLATTED ON INDEX MAP NO.

PLATTED ON CADASTRAL MAP NO.

BY

Z BY Hyde 1-27-42

40 BY Atkins 12 -26-41

PLATTED ON ASSESSOR'S BOOK NO. #

CHECKED BY H. M. KIMBALL CROSS REFERENCED BY L. Willis 8-1-41

Recorded in Book 18533 Page 90 Official Records, June 19, 1941. Grantor: Harriet S. Meek Grantee: <u>State of California</u> Nature of onveyance: Grant deed Date of Conveyance: M ay 22, 1941. CSB - 1551-1

\$1.00 Consideration: Granted for: <u>Public Highway</u> Description: The Easterly 25 feet of Lot 2 of Tract No. 2400; as per map recorded in Book 25, Page 56 of Maps, R<sub>e</sub>cords of Said County; said 25 feet being measured at right angles from the Easterly line of said Lot. Accepted by State of California June 12, 1941. Copied by Harmon July 9, 1941; compared by Stephens. #1149

PLATTED ON INDEX MAP NO. BY GREEN 10.30.41 36

PLATTED ON CADASTRAL MAP NO.

PLATTED ON ASSESSOR'S BOOK NO.

BY BY

CROSS REFERENCED BY L.Willis 8-1-41 CHECKED BY H. M. KIMBALL

Recorded in Book 18519 Page 175 Official Records June 19, 1941. Grantors: George G. Greenawalt and N. Isabel Greenawalt State of California Grantee: Nature of Conveyance: Grant Deed Date of Conveyance: May 20, 1941. CS.B-1264

\$1.00 Consideration:

Public Highway Granted for: Description:

A strip of land 20 feet wide, being the Easterly 20 feet of Lots 6,7,8 and 9 of Tract No. 2277, as per map recorded in Book 31, page 56 of Maps, in the office of the County Recorder of said County

Accepted by State of California June 12, 1941. Copied by Harmon July 9, 1941; compared by Stephens. #1150.

44 PLATTED ON INDEX MAP NO. BY Green 1. 26-42

PLATTED ON CADASTRAL MAP NO. 138 B 265 BY De Loncey 10-16-41

BY Atkins 2-17-12 PLATTED ON ASSESSOR'S BOOK NO.823

CROSS REFERENCED BY L Willis 8-1-41 CHECKED BY N. M. KIMBAL

Recorded in Book 18546 Page 61 Official Records, June 19, 1941. McNally Ranch Company State of California Grantor:

Grantee: <u>State of California</u> Nature of Conveyance: Grant Deed (Corporation) C.S.B-1552-1. Date of Conveyance: May 23, 1941. Consideration: \$10.00

Freeway Granted for:

Description:

PARCEL 1: That portion of the West 1/2 of the Northwest 1/4 of Section 27, Township 3 South, Range 11 West, S.B.B.& M., in Rancho Los Coyotes, described as follows:

Beginning at the intersection of the easterly line of Westminster and Whittier Road, 60 feet wide (the center line of which road is the west line of said Section), (the center line of which road is the west line of said Section), with the northeasterly line of the 190-foot strip of land des-cribed in deed to the State of California recorded in Book 18167, page 396, of Official Records of Los Angelex County; thence along said easterly line N. 0°42'25" W.,534.45 feet; thence S. 36°06'20" E., 208.88 feet; thence Southeasterly along a tangent curve con-cave southwesterly and having a radius of 92 feet, through an angle of 35°23'55", an arc distance of 56.84 feet, to the point of tangency of said curve with a line parallel with and distant Easterly 138 feet. measured at right angles. from said easterly Easterly 138 feet, measured at right angles, from said easterly line of Westminster and Whittier Road; thence along said parallel line S. 0°42'25" E., 351.80 feet; thence S. 27°44'50" E., 86.06 feet to the intersection with said northeasterly line of the 190-foot strip of land; thence along said northeasterly line N. 57°08'05" W., 212.59 feet to the point of beginning. <u>PARCEL 2:</u> That portion of the West 1/2 of the Northwest 1/4 of said Section 27, described as

follows:

Beginning at the intersection of said easterly line of Westminster and Whittier Road with the Southwesterly line of said 190-foot strip of land; thence along said easterly line S. 0°42'25" E., 438.08 feet to the northeasterly line of the Southern Pacific Railroad Company's 100-foot right of way; thence along said northeasterly line S. 57°08'05" E., 7.20 feet; thence N. 0°42'25" W., 21.34 feet; thence Northeasterly along a tangent curve concave southeasterly and having a radius of 72 feet, through an angle of 78°44'53", an arc distance of 98.96 feet, to a point of Reverse Curve; thence Northeasterly along a curve concave north-westerly and having a radius of 92 feet, through an angle of 78°44'53", an arc distance of 126.45 feet, to the point of tangency with a line parallel with and distant Easterly 138 feet, measured at right angles, from said easterly line of said Westminster and Whittier Road; thence along said parallel line N. 0°42'25" W.,

91.33 feet; thence No. 60°19'45" E., 72.26 feet to the intersection with said southwesterly line of the 190-foot strip of land; thence along said southwesterly line N. 57°08'05" W., 241.50 feet to the point of beginning.

241.50 feet to the point of beginning. <u>PARCEL 3:</u> All right, title and interest in and to that portion of said Westminster and Whittier Road, lying Northeasterly of said northeasterly line of the Southern Pacific Railraod Company's 100-foot right of way and lying Southerly of a line drawn at right angles to the center line of said road and passing through the northerly terminus of that certain tangent course described in Parcel 1 hereinabove as having a bearing N. 0°42'25" W. and a length of 534.45 feet.

bearing N. 0°42'25" W. and a len gth of 534.45 feet. This conveyance is made for purposes of a freeway and adjacent outer highway and, for the considerations named above, the grantor hereby grants to the grantee all rights of ingress to or egress from grantor's remaining property, to or from said freeway, provided, however, that such remaining property of the grantor shall abut upon and have access to said outer highway which will be connected with said freeway only at such points as may be established by public authority.

EXCEPTING and reserving to the grantor herein, its successors or assigns, all oil, oil rights, minerals, mineral rights, natural gas, natural gas rights, and other hydrocarbons, by whatsoever name known, that may be within or withunder the land hereby conveyed, without, however, the right ever to drill, dig or mine through the surface of said land therefor, or otherwise in such manner as to endanger the safety of the freeway, outer highways, ramps and other structures that may be constructed by the State of California on said land. Accepted by State of California June 12, 1941. Copied by Harmon July 9, 1941; compared by Stephens. #1151

Platted ON INDEX MAP NO.3934BY GREEN 12-1-£:PLATTED ON CADASTRAL MAP NO.BYPLATTED ON ASSESSOR'S BOOK NO.348BY

CHECKED BY H. M. MARBALL CROSS REFERENCED BY E. POGGIONE NOV /2 1941

Recorded in Book 18490 Page 293 Official Records June 19, 1941 Wm. H. Hoegee Investment Co., a corporation. Grantor: Grantee: <u>County of Los Angeles</u> Nature of Conveyance: Road Deed Date of Conveyance: April 3, 1941. Consideration: Granted for: <u>Seville Avenue</u> Search No. 2 - 6 C.S.Map no. Road Dist. #113 A strip of land 5 feet wide, being the westerly 5 feet of Lot 317, Tract No. 2080, as shown on map recorded in Book 22, pages 162 and 163 of Maps, records of Los Angeles County. Description: To be known as Seville Avenue. Accepted by Board of Supervisors June 10, 1941, Min. Book 269 age Form Approved by W. B. McKesson Description Approved by F. W. Haskell, May 27, 1941. Copied by Harmon July 9, 1941; compared by Stephens. #1465. PLATTED ON INDEX MAP NO. 7 BY Hyde 11-12-41 102 B 217 BY L. Willis 12-18-41 PLATTED ON CADASTRAL MAP NO. PLATTED ON ASSESSOR'S BOOK NO. BY CHECKED BY CROSS REFERENCED BY L. Willis 10.16-41

Recorded in Book 18457 Page 399 Official Records June 19, 1941 Elmer H. Thompson and Louise K. Thompson City of Burbank Grantor: Grantee:

Nature of Conveyance: Road Deed Consideration: \$1.00

C.S. 8610

Vanowen Street Granted for:

Description:

That portion of the Northwest 1/4 of the Northeast 1/4 of Section 9 Township 1 North Range 14 West, S.B.B. and M., described as follows:

Beginning at the intersection of a line parallel to and distant 40 feet westerly, measured at right angles, from the centerline of Hollywood Way with the Southwesterly line of the Southern Pacific Railroad Right of Way (Coast Route 100 feet wide); thence Southerly along above mentional parallel line a distance of 80 feet; thence, Northwesterly to the intersection of a line parallel to and distant 60 feet Southwesterly, measured at right angles, from the South-westerly line of said Southern Pacific Railroad Right of Way, with the Northerly line of said Section 9; thence, Easterly along the Northerly line of said Section 9 to the Southwesterly line of said Southern Pacific Railroad Right of Way; thence, Southeasterly along the Southwesterly line of said Southern Pacific Railroad Right of Way to the point of beginning

Way to the point of beginning. Also, the external area of a curve having a radius of 25 feet, concave to the Southwest, tangent to said line parallel to and distant westerly 40 feet (measured at right angles) from the centerline of Hollywood Way and the above mentioned line bearing Northwesterly from said above mentioned point 50 feet from the South-westerly line of said Southern Pacific Railroad Right of Way. Said portion of land to be known as Vanowen Street.

Excepting and reserving to the Grantors a right-of-way for and the right to construct, maintain, repair and replace a railroad spur track through and across said property.

Accepted by the City of Burbank June 10, 1941 Copied by Floyd July 9, 1941; compared by Stephens. #1545

PLATTED ON INDEX MAP NO.

40 BY V.H. Brown 7-7-42

Inight 6-9-4

PLATTED ON CADASTRAL MAP NO. 1828-181

PLATTED ON ASSESSOR'S BOOK NO. 748 BY

CHECKED BY

CROSS REFERENCED BY D. Fensler 6-2-42

BY

Recorded in Book 18479 Page 224 Official Records June 19 1941 Antonio Moramarco Grantor: Grantee: Housing Authority of the City of Los Angeles, California Nature of Conveyance: Warranty Deed Date of Conveyance: May 22, 1941 Consideration: \$100,000.00 Granted for: Description:

PARCEL 1. Lot 53 of the Leonis Tract, in the City of Los Angeles, County of Los Angeles, State of Calif-ornia, as per map recorded in Book 524, Page 122 of Deeds.

<u>PARCEL 2.</u> Sub A. The Southerly 52 feet of Lot 1, measured along the Westerly line of said Lot 1, the Southerly 36 feet of Lot 2, Lot 3, Lot 15, and Lot 30 of the Myers Tract, in the City of Los Angeles, County of Los Angeles, State of California, as per map recorded in Book 11, Page 87, Miscellaneous Records in the office of the County Recorder of said County. <u>Sub B.</u> Lot 14 of the Myers Tract, in the City of Los Angeles, County of Los Angeles, State of California, as per map

recorded in Book 11, Page 87, Miscellaneous Records in the office of the County Recorder of said County, and that portion of Lot 21 of the Leonis Tract, in said City, County and State, as per map recorded in Book \$24, Pages 122 to 126 of Deeds, lying between

said Lot 14 and the West line of Utah Street and bounded Southerly by the Easterly prolongation of the Southerly line of said Lot 14.

<u>Sub C</u>. That portion of Lot 21 of the Leonis Tract, in the City of Los Angeles, County of Los Angeles, State of Calif-ornia, as per map recorded in Book 824, Pages 122 to 126 of Deeds, described as follows:

Beginning at the Southeasterly corner of Lot 15 of the Myers Tract, as per map recorded in Book 11, Page 87, Miscel-laneous Records in the office of the County Recorder of said County; thence Easterly along the prolongation of the Southerly line of said Lot 15 of said Myers Tract, 25.36 feet to the Westerly line of Utah Street; thence Northerly along the Westerly line of Utah Street to its intersection with the East line of Lot 14 of said Myers Tract; thence Southerly along the Easterly line of said Myers Tract to the point of beginning. EXCEPT that portion of said Lot 21, lying Northerly of the Easterly prolongation of the South line of said Lot 14.

<u>Sub D</u>. Those portions of Lot 22 of the Myers Tract, in the City of Los Angeles, County of Los Angeles, State of Calif-ornia, as per map recorded in Book 11, Page 87, Miscellaneous Records in the office of the County Recorder of said County, and of Lot 21 of the Leonis Tract, in said City, County and State, as per map recorded in Book \$24, Pages 122 to 126 of Deeds, described Those portions of Lot 22 of the Myers Tract, as follows:

Beginning at a point in the Northerly line of said Lot 22, distant Easterly 54.55 feet from the Northwest corner of said Lot 22; thence Easterly along the Northerly line of said Lot 22, and the Easterly prolongation thereof, 106.21 feet to the Westerly line of Utab Street Westerly line of Utah Street, as established by decree of condem-nation entered in Case No. 45655, Superior Court of said County; thence Southerly along the Westerly line of Utah Street, 41.11 feet to the Easterly prolongation of the Southerly line of said Lot 22; thence Westerly along the Southerly line of said Lot 22 and the Easterly prolongation thereof, 115.94 feet to a point in a line drawn at right angles to the Northerly line of said Lot 22 of the Myers Tract, from the point of beginning; thence Northerly along said line, 39.95 feet to the point of beginning. <u>Sub E</u>. That portion of Lot 21 of the Leonis Tract, in the City of Los Angeles, County of Los Angeles, State of Calif-ornia, as per map recorded in Book \$24, Pages 122 to 126 of Deeds. described as follows:

described as follows:

Beginning at the point of intersection of the West line of said Lot 21, with the Southerly line of Lot 22 of the Myers Tract, as per map recorded in Book 11, Page 87, Miscellaneous R<sub>e</sub>cords; thence Easterly along the prolongation of said Southerly line 40 feet more or less, to the Westerly line of Utah Street, as established by decree in Case No. 45655, Superior Court of said County, a copy of said decree being recorded in Book 2770, Page 152 of Deeds; thence Southerly along said Westerly line of Utah Street, 21 feet, more or less, to Northerly line of Lot 83 of said Leonis Tract; thence Westerly along said Northerly line 56.70 feet, more or less, to the Easterly line of said Myers Tract; thence Northerly along said Easterly line 40.17 feet, more

or less, to the point of beginning, together with all improvements, hereditaments and appurtenances thereunto belonging, free and clear of all liens (except liens for current taxes and assessments), easements (except an easement for street purposes over the following described portion of Parcel 1 herein described:

> Commencing at the Northeast corner of said Lot 83; thence Southwesterly along the Easterly line of said Lot 83, said last mentioned line being also the present Westerly line of Utah Street, 60 feet to the Southeast corner of said Lot 83; thence Southwesterly along said Lot 53, 5.30 feet to a point; thence Northeasterly in a direct line 57.40 feet to a point in the Northerly line of said Lot 83.

distant 56.70 feet Northeasterly from the Northwest corner of said Lot 83; thence Northeasterly along the Northerly line of Lot 83, 17.30 feet to the point of beginning, being that portion of Lot 83 lying between a direct line drawn from the Southeast corner of Lot 82 of the Leonis Tract to the most Northerly corner of Lot 1 of the Myers Tract, and the present Westerly line of Utah Street, as condemned for the widening and extending of Utah Street, by final decree of condemnation entered in Case No. 45655, Superior Court, recorded in Book 2770, Page 152 of Deeds;

and further except an easement for street purposes over Parcel 2, being those portions of Lot 1, Sub A, and Lot 14, Sub B, condemned for the widening of Utah Street by final decree entered in Case No. 46655, Superior Court, a certified copy thereof being recorded in Book 2770, Page 152 of Deeds), restrictions, delinquent taxes and assessments, leases and encumbrances of any kind, existing or inchoate, and together with any and all right, title and interest of party of the first part in and to any streets or alleys adjoining or abutting upon said property.

Said party of the first part for himself, his heirs, -----Accepted by Housing Authority May 29, 1941 Copied by Floyd July 9, 1941; compared by Stephens. #258

7 ºK BY L. Willis PLATTED ON INDEX MAP NO.

PLATTED ON CADASTRAL MAP NO.

13 BY PWAtking 12-17-41 PLATTED ON ASSESSOR'S BOOK NO.

CROSS REFERENCED BY L. Willis 8-2-41 CHECKED BY H. M. KIMBALL

Recorded in Book 18551 Page 51 Official Records, June 19, 1941. Grantors: Herbert A. McKim, Erika McKim, John D. Prince and

Harriet H. Prince. Grantors: <u>County of Los Angeles</u> Nature of Conveyance: Road Deed Date of Conveyance: May 9, 1941. Consideration:

Granted for: Valverde Place

Description:

That portion of the Rancho San Rafael, as shown on map filed in CaseNo. 1621 of the District Court of the 17th Judicial District of the State of California in and for the County of L os Angeles, within the following described boundaries: Beginning at the southwesterly corner of Lot 15,

CSB 725.8

BY

Beginning at the southwesterly corner of Lot 15, Block 19, of Sparr Heights, as shown on map recorded in Book 59, pages 34 et seq., of Maps, in the office of the Recorder of said County; thence westerly along the westerly prolongation of the southerly line of said lot a distance of 167.10 feet to the north-westerly corner of Parcel B as described in deed recorded in Book 13927, page 165 of Official Records, in the office of said recorder; thence southerly along the westerly line of said parcel to the westerly prolongation of the northerly line of for a lock 20. westerly prolongation of the northerly line of Lot 1, Block 20, said Sparr Heights; thence easterly in a direct line to the westerly corner of said last mentioned lot; thence northwesterly and north-erly along the boundary of said Sparr Heights to the point of beginning.

To be known as Valverde Place. Search No. 1 - 1 & 2 C. Sm M ap No.

Road Dist #502 Accepted by Board of Supervisors June 10, 1941, Min. Vol. 269 Page --

Form approved by W. B. McKesson Description approved by F. W. Haskell 5/26/41 Copied by Harmon July 9, 1941; compared by Stephens. #1460. 41 BY Hyde 8-13-41 PLATTED ON INDEX MAP NO. PLATTED ON CADASTRAL MAP NO. /868213 BY Drown 9-30-61 Mickey 1-8-42 PLATTED ON ASSESSOR'S BOOK NO. 306 ΒY H. M. KIMBALL CROSS REFERENCED BY L. Willis 10-9-41 CHECKED BY Recorded in Book 18544 Page 63 Official Records June 19, 1941 Grantors: Amel A. Anderson and Mary E. Anderson Grantee: <u>County of Los Angeles</u> Nature of Conveyance: Road Deed Date of Conveyance: January 13, 1941. CSB 460 Consideration: Granted for: Truro Avenue COMPLETE AS TO SIGNATURES Search No. 4 - 10 C. S. Map No. Road Dist No. 403 The westerly 25 feet of that portion of Lot 82, Tract No. 287, as shown on map recorded in Book 14, page 82, of Maps, records of the County of Los Angeles, which lies southerly of the northerly Description: To be known as Truro Avenue. Accepted by Board of Supervisors June 10, 1941, Min. Vol. 269 Page --Form approved by W. B. McKesson Description approved by F. W. Haskell, May 27, 1941. Copied by Harmon July 9, 1941; compared by Stephens. #1461 24 PLATTED ON INDEX MAP NO. BY Booth 8-26-41 PLATTED ON CADASTRAL MAP NO. BY BY Alkins 1-7-42 PLATTED ON ASSESSOR'S BOOK NO.98 BY L. Willis 10-15-41 H. M. RIMALL CROSS REFERENCED CHECKED BY Recorded in Book 18557 Page 31 Official Records, June 19, 1941. Lila Bartch Grantor: Grantee: <u>County of Los Angeles</u> Nature of Conveyance: Road Deed Road Deed CSB 460 Date of Conveyance: January 15, 1941. Consideratinn: Granted for TRURO AVENUE Search No. 4 - 14 C. S. Map No. Hoad Dist. #403 COMPLETE AS TO SIGNATURES The easterly 25 feet of the south half of Lot Description: 132, Tract No. 287, as shown on map recorded in book 14, page 82, of Maps, records of the County of Los Angeles. To be known as Truro\_Avenue. Accepted by Board of S Minutes Vol. 269 Page -Accepted by Board of Supervisors June 10, 1941, Form approved by W. B. McKesson

Description approved by F. W. Haskell, 5/27/41 Copied by Harmon July 9, 1941; compared by Stephens. #1462

PLATTED ON INDEX MAP NO. 24 BY Booth 8-26-41 PLATTED ON CADADTRAL MAP NO. BY 98 BY atkins 1-7- 42 PLATTED ON ASSESSOR'S BOOK NO. CHECKED BY H. M. MINBALL CROSS REFERENCED BY L. Willis 10-15-41 Recorded in Book 18557 Page 31 Official Records June 19, 1941. Grantors: William G. Carlson and Selma Carlson <u>County of Los Angeles</u> Grantee: Nature of Conveyance: Road Deed Date of Conveyance: December 17, 1940. CSB 460 Consideration: Granted for: <u>Truro Avenue</u> - 21 Search No. 4 -COMPLETE AS TO SIGNATURES C. S. Map No. Road Dist. No. 403 Description: The easterly 25 feet of Lot 137, Tract No. 287, as shown on map recorded in Book 14, page 82, of Maps, records of the County of Los Angeles. To be known as Truro Avenue. Accepted by Board of Supervisors June 10, 1941. Minutes, Vol. 269 Page --Form approved by W. B. McKesson Description approved by F. W. Haskell May 27, 1941. Copied by Harmon July 9, 1941; compared by Stephens. #1463 24 PLATTED ON INDEX MAP NO. BY Booth 8-26-41 PLATTED ON CADASTRAL MAP NO. BY 98 BY atkins 1-1-42 PLATTED ON ASSESSOR'S BOOK NO. CROSS REFERENCED BY L.Willis 10-15-41 CHECKED BY H. M. MIMBALL Recorded in Book 18490 Page 295 Official Records June 19, 1941. Grantors: Frank Bausano and Jean A. Bausano Grantee: County of Los Angeles Nature of Conveyance: Road Deed Date of Conveyance: Jan. 17, 1941. C53.460 Consideration: Granted for: <u>Truro Avenue</u> Search No. 4 - 22 C. S. Map No. Road Dist. #403 The easterly 25 feet of Lot 138, Tract No. 287, as Pescription: shown on map recorded in Book 14, page 82, of Maps, records of the Coun ty of Los Angeles. To be known as Truro Avenue. Accepted by Board of Supervisors June 10, 1941. Minutes, Vol. 269 Page --Form approved by W. B. McKesson Description approved by F. W. Haskell May 27, 1941. Copied by Harmon July 9, 1941; compared by Stephens. #1464. 24 BY Booth 8-26-41 FLATTED ON INDEX MAP NO. ΒY PLATTED ON CADASTRAL MAP NO. 98 BY atkins 1-7-42 PLATTED ON ASSESSOR'S BOOK NO. CROSS REFERENCED BY L.WIII'S 10-13-41 CHIECKED BY H. M. KIMBALL E-47

Recorded in Book 18459 Page 392 Official Records Jun e 19, 1941. Grantors: Herbert A. McKim and Erica D. McKim Grantee: <u>County of Los Angeles</u> Nature of Conveyance: Road Deed Date of Conveyance: March 21, 1941. Consideration: Granted for: <u>Roselawn Avenue</u> Search # 1 - 4 6. S. Map No. Road Dist. #502 The most easterly 25 feet of that certain parcel of land in the Rancho San Rafael, as shown on Description: map filed in Case No. 1621 of the District Court of the 17th Judicial District of the State of California, in and for the County of Los Angeles, described in Parcel B of a deed to Herbert A. McKim and wife, recorded in Book 13927, page 165 Official Records of said county. Excepting therefrom any portion thereof within Roselawn Avenue of records. To be known as Roselawn Avenue. Accepted by Board of Supervisors June 10, 1941. Minutes, Vol. 269 Page --Form approved by W. B. McKesson Description approved by F. S. Dodds, June 3, 1941. Copied by Harmon July 9, 1941; compared by Stephens. #1466. 41 BY Hyde 2-26-42 PLATTED ON INDEX MAP NO. PLATTED ON CADASTRAL MAP NO. 1868213 BY Drown 11-12-41 PLATTED ON ASSESSOR'S BOOK NO. BY Mickey 1-3-42 306 H. M. KHMBALL CROSS REFERENCED BY L. Willis 10-15-41 CHECKED BY Recorded in Book 18535 Page 104 Official Records, June 19, 1941. Grantors: Wilbur Marshall Lamb, Mrs. W. M. Lamb, Hazel M. Lamb. Grantee: County of Los Angeles Nature of Conveyance: Road Deed - Quitclaim Date of Conveyance: May 15, 1941 COMPLETE AS TO SIGNATURES Search No. 26 - 43 C. S. Map No. Road Dist W Consideration: Granted for: C.S.B-1498-1 Road Dist No. Description: The easterly 31 feet of Lot 4, Block 12, Lynwood Park Tract, as shown on map recorded in Book 9, page 60, of maps, records of the County of Los Angeles. To be known as Alameda Street. Accepted by Board of Supervisors June 10, 1941. Minutes, Vol. 269 - Page --Form approved by W. B. McKesson Description approved by F. W. Haskell May 27, 1941. Copied by Harmon July 9, 1941; compared by Stephens. #1467. 26 BY Hyde 12-1-41 PLATTED ON INDEX MAP NO. 785217 PLATTED ON CADASTRAL MAP NO. BΥ 758 BY Attins 1-7-12 PLATTED ON ASSESSOR'S BOOK NO.OK CROSS REFERENCED BYE. POGGIONE DEC 8 1941 CHECKED BY M. M. KIMBALL

Recorded in Book 18522 Page 148 Official Records, June 19, 1941. Grantors: C. Mazet and Augustine Mazet COMPLETE AS TO SIGNATURES Nature of Conveyance: Quitclaim Road Deed Date of Conveyance: May 13, 1941. C.S. B-1498-1 Consideration: Public road and highway purposes - Alameda Street Granted for: Search No. 26 - 31 C. S. Map No. Road Dist. No. 4 The easterly 31 feet of Lots 1, 2 and 3, Block 8, Lynwood Park Tract, as shown on map recorded in Book 9 page 60, of Maps, records of the County of Description: Los Angeles. Accepted by Board of Supervisors June 10, 1941. Minutes, Vol. 269, Page --Form approved by W. B. McKesson Description approved by F. W. Haskell, <sup>M</sup>ay 27, 1941. Copied by Harmon, July 10, 1941; compared by Stephens. #1468 PLATTED ON INDEX MAP NO. 26 BY Hyde 12-1-41 PLATTED ON CADASTRAL MAP NO. 818217 BY F. TOBIAS 10-8-41 BY Alkins 2-3-42 PLATTED ON ASSESSOR'S BOOK NO. 1720K CROSS REFERENCED BYE. POGGIONE DEC 8 1941 CHECKED BY H. M. KIMBALL Recorded in Book 18544 Page 63 <sup>O</sup>fficial Records, June 19, 1941. Grantors: C. Mazet, Casimer Mazet and Augustine Mazet Grantee: <u>County of Los Angeles</u> COMPLETE AS TO SIGNATURI Nature of Conveyance: Quitclaim Road Deed COMPLETE AS TO SIGNATURES Date of Conveyance: May 13, 1941. Search No. 26 - 30 C. S. Map No. Road Dist C.S. B-1498-1. Description: The easterly 31 feet of Lots 4 and 5, Block 8, Lynwood Park Tract, as shown on map recorded in Book 9 page 60, of Maps, records of the County of Los Angeles. To be known as Alameda Street Accepted by Board of Supervisors June 10, 1941. Minutes, Vol. 269, Page --Form approved by W. B. McKesson Description approved by F. W. Haskell, May 27, 1941. Copied by Harmon, July 10, 1941; compared by Stephens. #1469. 26 BY Hyde 12-1-41 PLATTED ON INDEX MAP NO. PLATTED ON CADASTRAL MAP NO. 8/82/7 BY F. TOBIAS 10-8-41 BY Attin ( 2-3-12 PLATTED ON ASSESSOR'S BOOK NO. 1720K CROSS REFERENCED BYF. POGGIONE DEC 3 1944 CHECKED BY H. M. KIMBALL Recorded in Book 18502 Page 208 Official Records, June 19, 1941. Grantors: Thomas E. Thompson and Mary L. Thompson Grantee: <u>County of Los Angeles</u> Nature of Conveyance: Road Deed Date of Conveyance: May 20, 1941. **COMPLETE AS TO SIGNATURES** Consideration: Granted for: <u>Alameda Street</u> CSB-1498-1

E-47

Search No. 26 - 24 C. S. Map No. Road Dist. No. 409 Description: The easterly 31 feet of Lots 2 to 5, inclusive, Block 6, Lynwood Park Tract, as shown on map re-corded in Book 9, Page 60, of Maps, records of the County of Los Angeles. To be known as Alameda Street. Accepted by Board of Supervisors, June 10, 1941. Minutes, Vol. 269, Page --Form approved by W. B. McKesson Description approved by F. W. Haskell May 27, 1941. Copied by Harmon July 10, 1941; compared by Stephens. #1470. 26 BY Hyde 12-1-41 PLATTED ON INDEX MAP NO. PLATTED ON CADASTRAL MAP NO. 8/ B2/7 BY F. TOBIAS 10-8-41 PLATTED ON ASSESSOR'S BOOK NO. /72 BY Attins 2-3-12 CROSS REFERENCED BY L. Willis 8-4-41. CHECKED BY H. M. KIMBALL Recorded in Book 18560 Page 18 Official Records, June 19, 1941. Grantors: Edward W. Murphy and Myrtle M. Murphy Grantee: <u>County of Los Angeles</u> Nature of Conveyance: Road Deed now in MB 247-12 Date of Conveyance: April 29, 1941. Consideration: Granted for: Florence Avenue Search No. 14 - 8 C. S. Map no. B-158-4 Road Dist. No. 114 Road Dist. No. 114 Description: That portion of those certain parcels of land in Lot 7 of the I. Heyman Tract, as shown on map recorded in Book 7, page 249 of Deeds, records of the County of Los Angeles, described in deeds to Edward W. Murphy et ux., recorded in Book 6709, page 192 of Deeds, records of said county, and in Book 4640, page 335, Official Records of said county, all within a strip of land 100 feet wide lying 50 feet on each side of the following described center line: line: Beginning at the intersection of the center line of the 100 foot strip of land described in deed for Florence Avenue recorded in Book 14952, page 316, Official Records of said county, with the center line of Perry Road as shown on map of Tract No. 11319, recorded in Book 203, pages 17 and 1 8, of Maps, records of said county; thence South 51°57'40" East along above mentioned center line of the 100 foot strip of land 923.08 feet; thence South 55°23'45" East 1810.13 feet to the center line of Florence Avenue (formerly Hunts Crossing Road) as shown on map of Tract No. 1290, recorded in Book 20, page 155, of Maps, records of said county. To be known as FLORENCE AVENUE. Reference is hereby made to County Surveyor's Map B-158, Sheet 4 on file in the office of the Surveyor of said county. Accepted by Board of Supervisors June 10, 1941. Minutes, Vol. 269 Page Form approved by W. B. McKesson Description approved by F. W. Haskell May 22, 1941. Copied by Harmon July 10, 1941; compared by Stephens. #1471.

PLATTED ON INDEX MAP NO. 36 BY W. N. GREEN 10.30-41 998241 ) 968241 ) BY F. TOBIAS 11-24-41 PLATTED ON CADASTRAL MAP NO. PLATTED ON ASSESSOR'S BOOK NO. 830 OK BY TRUPKE CROSS REFERENCED BY L. Willie 9-15-41 CHECKED BY H. M. KIMBALL Recorded in Book 18469 Page 344 Official Records, June 19, 1941. Grantor: Jessie L. Henderson Grantee: <u>County of Los Angeles</u> Nature of Conveyance: Road Deed Date of Conveyance: April 22, 1941. Consideration: Granted for: Linsley Street Search No. 1 - 1 C. S. Map No. Road Dist. #410 COMPLETE AS TO SIGNATURES Description: That portion of Lot 5, Range 8, of the Temple & Gibson Tract, as shown on map recorded in Book 2, pages 540 and 541, of Miscellaneous Records, in the office of the recorder of the County of Los Angeles, within the following described boundaries: Beginning at the northeasterly corner of Tract No. 7445, as shown on map recorded in Book 108, pages 8 and 9, of Maps, in the office of said recorder; thence easterly along the easterly prolongation of the northerly line of said last mentioned tract to the easterly line of said Lot 5; thence southerly along said easterly line to a line parallel with and 25 feet southerly, measured at right angles, from said easterly prolongation; thence westerly along said parallel line to the easterly line of said Tract No. 7445; thence northerly in a direct line to the point of beginning. To be known as LINSLEY STREET. Accepted by Board of Supervisors June 10, 1941. Minutes, Vol. 269, Page --Form approved by W. B. McKesson Description approved by F. W. Haskell May 23, 1941. Copied by Harmon July 10, 1941; compared by Stephens. #1472. 32 BY Hyde 12-22-41 PLATTED ON INDEX MAP NO. PLATTED ON CADASTRAL MAP NO. ΒY Bertricht 1.8-4 PLATTED ON ASSESSOR'S BOOK NO. 734 CROSS REFERENCED BY L. Willis 10-16-41 CHECKED BY H. M. KIMBALL Recorded in Book 18457 Page 397 Official Records, June 19, 1941. Grantors: Victor H. York, Ruby M. York, Whittier Riding Club, Victor H. York, (Pres.), Lon C. Hill, Secy. City of Whittier by Frank B. Chandler, Mayor and Duy N. Dixon, City Clerk. Grantee: <u>County of Los Angeles</u> Nature of Conveyance: Road Deed Date of Conveyance: May 8, 1941. Consideration: MULBERRY DRIVE Granted for: Search No. 1 - 27 C. S. Map No. Road Dist. #105 Description: The northeasterly 60 feet of Lot 4 of "A resurvey of Gunn & Hazzards Plat of the Cullen Tract", as shown E-47

on map recorded in Book 34, page 64, of Miscellaneous Records, in the office of the Recorder of the County of Los Angeles. To be known as MULBERRY DRIVE. Accepted by Board of Supervisors June 10, 1941. M inutes, Vol. 269, Page --Form approved by W. B. McK esson

Description approved by F. W. Haskell, May 23, 1941. Copied by Harmon July 10, 1941; compared by Stephens. #1473.

34 BY Booth- 4-30-42 PLATTED ON INDEX MAP N O.

PLATTED ON CADASTRAL MAP NO.

PLATTED ON ASSESSOR'S BOOK NO. BY Mickey 1-29-42 486

CHECKED BY H. M. KIMBALL CROSS REFERENCED BY L. Willis 3-31-42

Recorded in Book 18464 Page 200 Official Records, June 20, 1941. Grantors: Albert C. Raney and Ruby Larsh Raney The Metropolitan Water District of Southern California Grantee: Nature of Conveyance: Permanent Easement 1417-11-9 Date of Conveyance: June 9, 1941.

Consideration: \$10.00

BY

Consideration: #10.00 Granted for: <u>Pipe Line</u> Description: A strip of land 15 feet wide, being a part of the following described parcels of land: <u>PARCEL 1</u> - A portion of Lots 9 and 1, of Cohn's Partition of Lots 26, 27, 29 and 32 of the land shown on a map made by a decree of the Superior

Court in Case No. 20613, in the Rancho Paso de Bartolo, in the County of Los Angeles, State of California, as per map recorded in Book 60, pages 3 and 4 of Miscellaneous Records, described as follows: Beginning at a 2 inch pipe on the Southeasterly line of said Lot 9, distant 399.50 feet from a 2 inch pipe at the most Southerly corner of said Lot; thence N 50°41' W on a line parallel with the Northeasterly line of said Lot 9, 1280.11 feet to a 2 inch pipe in the river bed; thence North 48°04'20" Teet to a 2 inch pipe in the river bed; thence North 48°04'20" East, 205.44 feet to a 2 inch pipe; thence N. 87°58'20" E., 303.38 feet to a 2 inch pipe in the Easterly line of said Lot 1; thence South 27°30'40" West along the Easterly line of said Lot 1, 200.94 feet to a 2 inch pipe at the angle point in said Lot, being also the most Westerly corner of said Lot 9; thence S. 9°28'20" East along the Easterly line of said Lot 1, 14.52 feet to a point which is the most Westerly corner of land con-veyed by deed in Book 1238, page 122 of deeds; thence N. 80°35' 20" E., along the Northerly line of said land so conveyed 457.50 feet to a point in the Northerly line of said Lot 9, said feet to a point in the Northeasterly line of said Lot 9, said point being in the center of 40 foot roadway; thence S. 50°41 E. along the Northeasterly line of said Lot, the same being the center line of said roadway, 667.26 feet to the most Easterly corner of said Lot 9; thence S. 39°19' W. along the Southeasterly line of said Lot 9, 541.00 feet to the point of beginning.

PARCEL 2 - That portion of Lots 1 and 9 of Cohn's Subdivision as per map recorded in Book 60, page 4 of Miscellaneous Records, described as follows: Beginning at the most Southerly corner of Lot 9; thence N. 39°19' E., 229.50 feet to the true point of beginning; thence N. 50°41' W., 1407.67 feet; thence N. 63°22'20" E., 403.2 feet; thence S. 48;04'20" W., 205.44 feet; thence S. 50°41' E., 1280.11 feet to a point in the Southerly line of Lot 9; thence 403.20

S. 39°19'W., 170 feet to the point of beginning. Said 15-foot strip of land being further described as lying 7.5 feet on each side of the following described sur-vey line: Beginning at a point in the Northeasterly line of E-47 said Lot 1, said point being the intersection of said North-

easterly line with a line 7.5 feet Northwesterly measured at right angles, and parallel with the Northwesterly line of Lot 10 of said Cohn's Partition; thence South 27°07'25" W., parallel with said Northwesterly line, a distance of 1348.86 feet; thence S. 38°43'10" W., a distance of 454.13 feet; thence S. 47°18'30" W., a distance of 657.08 feet; thence S. 60°08'10" W., a distance of 918.54 feet, more or less, to a point in the Westerly line of Lot 2 of said Cohn's Partition, said point being distant 147.77 ft. Northerly, measured along said Westerly line from its inter-section thereof with the Northerly line of Lot 3 of Tract No. 3584, as per map recorded in Book 38, page 70 of M aps. Records of as per map recorded in Book 38, page 70 of M aps, Records of said County.

Containing 0.20 acres, more or less.

Subject to rights of way and easements of record. Accepted by The Metropolitan Water District of Southern California June 13, 1941. Copied by Harmon July 10, 1941; compared by Stephens. #135.

37 0K BY L. Willis PLATTED ON INDEX MAP NO.

PLATTED ON CADASTRAL MAP NO.

Description:

PLATTED ON ASSESSOR'S BOOK NO. 849 K Mickey 2-13-42

CROSS REFERENCED BY L. Willis 8-6-41 CHECKED BY H. M. KIMBALL

Recorded in Book 18442 Page 305 Official Records, June 21, 1941. Grantor: Burbank Unified School District of Los Angeles County. Benmar Hills Corporation, a corporation. Grantee: Nature of Conveyance: Quitclaim deed. Date of Conveyance: June 13, 1941. Consideration: Granted for: \$10.00

That portion of Lot 12 in Block 102 of Subdivision of Rancho Providencia and Scott Tract, as per map recorded in Book 43, Page 47 et seq., Miscellaneous Records, in the office of the County Recorder of

ΒY

Records, in the office of the County Recorder of said County, described as follows: Beginning at the most Northerly corner of Lot 1 in Block 4 of Tract Number 50%3, as per map recorded in Book 64, ages 3 and 4 of Maps, Records of said County; thence along the Northwesterly lines of Lots 1 to 7 both inclusive of said Block 4, South 41°17'30" West, 235.51 feet to the most Westerly corner of said Lot 7; thence along the Northeasterly line of Scott Road, 40 feet wide, as shown on the map of said Tract No. 5073, N. 23°04'25" W. 977.83 feet to the Southwesterly line of Glenoaks Boulevard (formerly Fourth Street) 70 feet wide, as shown on said last mentioned map; thence along said Southwesterly line, South 48°43'10" East, 648.77 feet to the Westerly line of North Avenue; thence along said Westerly line S 9°50'15" E. 299.02 feet to the point of beginning. Copied by Harmon July 10, 1941; compared by Stephens. #153.

Copied by Harmon July 10, 1941; compared by Stephens. #153.

40°K BY L. Willis -PLATTED-ON- INDEX MAP NO. 1828187 ak BY HW 6-26-42 PLATTED ON CADASTRAL MAP NO. 182 B 193 PLATTED ON ASSESSOR'S BOOK NO. 3070k BY Affins 1-21-42 H. M. KIMBALL CROSS REFERENCED BY L. Willis 8-6-41 CHECKED BY

Description:

Recorded in Book 18509 Page 224 Official Records, June 21, 1941. Grantor: Burbank Unified School District of Los Angeles County. Benmar Hills Corporation, a corporation Conveyance: Grant Deed - Corporation cion: \$10.00 Date of Conveyance June 13, 1941. Grantee: Nature of Conveyance:

Consideration: Granted for:

That portion of Lot 12 in Block 102 of <sup>S</sup>ubdivision of Rancho <sup>P</sup>rovidencia and Scott Tract, as per

of Rancho Frovidencia and Scott Tract, as per map recorded in Book 43, Page 47 et seq., Miscel-laneous Records, in the office of the County Recorder of said County, described as follows: <u>PARCEL 1:</u> Beginning at a point in the northerly line of said Lot 12, distant S. 48°43'20" E. 459.33 feet from the most northerly corner thereof; thence S. 48°43'20" E. along said northerly line 199.20 feet to a point; thence S. 9°51' E. 298.95 feet; thence S. 41°17'30" W. 240.29 feet, more or less, to a point in the westerly line of said lot, distant S. 23°04' 30" E. 988.67 feet, from the most northerly corner of said Lot: 30" E. 988.67 feet, from the most northerly corner of said Lot; thence N. 23°04'30" E. 988.67-feet, from the most northerly eerner of West 479.21 feet to a point; thence N. 41°17'30" E., 220.51 feet, more or less, to the point of beginning; EXCEPT the westerly 5 feet thereof included in road.

<u>PARCEL 2:</u> Beginning at the most northerly corner of said Lot 12; thence S. 48°43'20" E., along the northerly line of said Lot, 459.33 feet to a point; thence S. 41°17'30" W. 220.51 feet, more or less, to a point in the westerly line of said Lot, distant S. 23°04'30" E. 509.46 feet from the most northerly cor-ner of said lot; thence N. 23°04'30" W. 509.46 feet to the point of beginning EXCEPT the westerly 5 feet thereof included in EXCEPT the westerly 5 feet thereof included in of beginning. road.

SUBJECT TO: Taxes for the fiscal year 1941-42. Conditions, restrictions, reservations and rights of way of record. Copied by Harmon July 10, 1941; compared by Stephens. #154 40<u>or</u> BY L Willis PLATTED ON INDEX MAP NO. 182B187 PLATTED ON CADASTRAL MAP NO. 1828190 BY BY Atkins 1-21-42 PLATTED ON ASSESSOR'S BOOK NO. 307 CROSS REFERENCED BY L. Willis 8-6-41 CHECKED BY H. M. KIMBALL

Recorded in Book 18511 Page 240 Official Records, June 21, 1941. Grantors: Mark E. Hibbard and Anna G. Hibbard Grantee: <u>State of California</u> Nature of Conveyance: Grant Deed C S B-16 Date of Conveyance: June 6, 1941. Sht L B-1691 Sht L Consideration: \$10.00 Granted for: Description: Lot 49 of Tract No. @826, as per map recorded in Book 28, pages 47 and 48 of Maps, in the office of the County Recorder of said County. Subject to reservations, restrictions, and easements of record. Accepted by State of California June 16, 1941. Copied by Harmon July 10, 1941; compared by Stephens. #976. 44 PLATTED ON INDEX MAP NO. BY Green. 1. 26.42 PLATTED ON CADASTRAL MAP NO. /38 B 253 BY De Lancey 10-6-41 PLATTED ON ASSESSOR'S BOOK NO. BYChuft 1. v. Ar CROSS REFERENCED BY . D. Fensler 12.21-42 CHECKED BY 1. M. AMARKE

Recorded in Book 18511 Page 229 Official Records, June 21, 1941. Grantors: Joseph Horgan and Susie Horgan Grantee: <u>State of California</u> Nature of Conveyance: Grant Deed C S B-1690 Date of Conveyance: June 5, 1941. Consideration: \$10.00 Sht 3 Granted for: Lot 69 of Tract No. 4376, as per map recorded in Book 48, pages 86 and 87 of Maps, in the office of the County Recorder of said County. Description: Subject to reservations, restrictions and easements of record. Accepted by State of California June 16, 1941. Copied by Harmon July 10, 1941; compared by Stephens. #978 PLATTED ON INDEX MAP NO. 8 BY Hyde 10-29-41 PLATTED ON CADASTRAL MAP NO. BY BY Mickey 1-2-42 PLATTED ON ASSESSOR'S BOOK NO. 450 CHECKED BY H. M. KIMBALL C ROSS REFERENCED BY M.Breese 12-23-42 Recorded in Book 18558 Page 46 Official Records, June 21, 1941 Grantors: John F. Sims, Fannie Ge and Vida Hensley Grantee: <u>State of California</u> Nature of Conveyance: Highway Deed Fannie Gene Sims, Harold K. Hensley CSB-1283 Pate of Conveyance: May 26, 1941. \$1.00 Consideration: Public Highway A strip of land 20 feet wide, being the westerly 20 feet of Lot 1 in Block "J" of Michillinda, as Granted for: Description: per map recorded in Book 21, pages 14 and 15 of Maps in the office of the Recorder of said Los Angeles County. Accepted by State of California June 3, 1941. Copied by Harmon July 10, 1941; Compared by Stephens. #983 44 BY Green. 1. 26.42. PLATTED ON INDEX MAP NO. PLATTED ON CADASTRAL MAP NO. 159 B 265 BY PLATTED ON ASSESSOR'S BOOK NO. 768 BY HORNBROOK 1-9-42 CROSS REFERENCED BY L. Willis 8-6-41 CHECKED BY H. M. KIMBALL Recorded in Book 18483 Page 319 Official Records, June 21, 1941. The Texas Company Grantor: Grantee: <u>State of California</u> Nature of Conveyance: Quitclaim Date of Conveyance: June 9, 1941. Quitclaim deed (corporation) Consideration: \$1.00 C.S.B-1552-1, Freeway PARCEL 1: That portion of the West 1/2 of the Northwest 1/4 of Section 27 Township 3 South, Range 11 West, S.B.B. & M., in Rancho Los Coyotes, des-Granted for: Description: Beginning at the intersection of the easterly line df Westminster and Whittier Road, 60 feet wide ( the center line

jacent

outer

of which road is the west line of said Section), with the north easterly line of the 190-foot strip of land described in deed to the State of California recorded in Book 18167, page 396, of Official R<sub>e</sub>cords of Los Angeles County; thence along said easterly line N. 0°42'25" W., 534.45 feet; thence S. 36°06'20" E., 208.88 feet; thence Southeasterly along a tangent curve concave southwesterly and having a radius of 92 feet, through an angle of 35°23'55", an arc distance of 56.84 feet, to the point of tangency of said curve with a line parallel with and distant Easterly 138 feet, measured at right angles, from said easterly line of Westminster and Whittier Road; thence along said paral-lel line S. 0°42'25" E., 351.80 feet; thence S. 27°44'50" E., 86.06 feet to the intersection with said northeasterly line of 190-foot strip of land; thence along said northeasterly line N. 57°08'05# W., 212.59 feet to the point of beginning. PARCEL 2: That portion of the West 1/2 of the the.

Northwest 1/4 of said Section 27, described as follows: Beginning at the intersection of said easterly line of Westminster and Whittier Road with the Southwesterly line of said 190-foot strip of land; thence along said easterly line S. 0°42'25" E., 438.08 feet to the northeasterly line of the Southern Pacific Railroad Company's 100-foot right of way; thence along said northeasterly line S. 57°08'05" E., 7.20 feet; thence N. 0°42'25" W., 21.34 feet; thence Northeasterly along a tan-gent curve concave southeasterly and having a radius of 72 feet through an angle of 78°44'53", an arc distance of 98.96 feet, to a point of Reverse Curve; thence Northeasterly along a curve concave northwesterly and having a radius of 92 feet, through an angle of 78°44'53", an arc distance of 126.45 feet, to the point of tangency with a line parallel with and distant Easterly 138 feet, measured at right angles, from said easterly line of said Westminster and Whittier Road; thence along said parallel line N . 0°42'25" W., 91.33 feet; thence N. 60°19'45" E., 72.26 feet to the intersection with said southwesterly line of the 190-foot strip of land; thence along said southwesterly line N. 57°08'05" W., 241.50 feet to the point of beginning. PARCEL 3: All right, title and interest in and

highway , and to that portion of said Westminster and Whittier Road, lying Northeasterly of said northeasterly line of the Southern Paci-fic Railroad Company's 100-foot right of way and lying Southerl; of a line drawn at right angles to the center line of said road and passing through the northerly terminus of that certain tan-gent course described in Parcel 1 hereinabove as having a bearing N. 0°42'25" W., and a length of 534.45 feet.

This Quitclaim Deed is made for purposes of a freeway and, for the considerations named above, the undersighed hereby quitclaims to the grantee all rights of ingress to or egress from the remaining property in which the under-signed has some right, title or interst, to or from said free-way, provided, however, that such remaining property shall abut upon and have access to said outer highway which will be connected with said freeway only at such points as may be established by public authority.

EXCEPTING and reserving to the undersigned, its successors or assigns, all oil, oil rights, minerals, mineral rights, natureal gas, natural gas rights, and other hydrocar-bons, by whatsoever name known, that may be within or withunder the land hereby quitclaimed, without, however, the right ever to drill, dig or mine through the surface of said land therefor, or otherwise in such manner as to endanger the safety of the freeway, outer highways, ramps and other structures that may be constructed by the State of California on said land. Accepted by State of California June 16, 1941. Copied by Harmon July 10, 1941; compared by Stephens. #984.

271 PLATTED ON INDEX MAP NO. 34°K BY E. POGGIONE PLATTED ON CADASTRAL MAP NO. BY PLATTED ON ASSESSOR'S BOOK NO. 348 OK BYM00re 1-20-42 CROSS REFERENCED BYE, POGGIONE NOV 12 1941 CHECKED BY H. M. KIMBALL Recorded in Book 18559 Page 83 Official Records, June 21, 1941. Grantor: Antonio Frontino and Dolorata Frontino (A.k.a. Adolorata Frontino). Grantee: <u>State of California</u> Nature of Conveyance: Grant Grant Deed Date of Conveyance: April 28, 1941. CSB1657 CF2156 Consideration: \$10.00 Granted for: <u>Freeway</u> Description: Lot 44 of the Cottage Home Tract, as per map recorded in <sup>B</sup>ook 59, page 22 of Miscellaneous Records of said County. Subject to an easement for street purposes as described in the decree in Case No.256421 in the Superior Court, in and for the County of Los Angeles. This conveyance is made for the purpose of a freeway. Accepted by State of California May 5, 1941. Copied by Harmon July 12, 1941; Compared by Stephens. #979 2 BY Hyde 1-27-42 PLATTED ON INDEX MAP NO. PLATTED ON CADASTRAL MAP NO. BY PLATTED ON ASSESSOR'S BOOK NO. BY CROSS REFERENCED BY L willis 8.7.41 CHECKED BY M. M. KIMBALL Recorded in Book 18560 Page 39 Official Records, June 23, 1941. Grantor: Constance M. Penilla and Hortense M. Johnson. Grantee: <u>Housing Authority of the City of Los Angeles</u> Nature of Conveyance: Warranty Deed. Date of Conveyance: May 21, 1941. Consideration: \$3,000. Granted for: Lot 66 of the Leonis Tract, as per map recorded Description: in Book 824, Page 107, et seq. of Deeds, in the office of the County Recorder of said County. Accepted by Housing Authority May 29, 1941. Copied by Harmon July 11, 1941; compared by Stephens. #6 7 OK PLATTED ON INDEX MAP NO. BY PLATTED ON CADASTRAL MAP NO. BY PLATTED ON ASSESSOR'S BOOK NO. 13 BY PW. Atking 12-17-4 CROSS REFERENCED BY L Willis 8-7-41 CHECKED BY N. M. KIMBALL Recorded in Book 18557 Page 59 Official Records, June 23, 1941. Grantor: Constance M. Penilla and Hortense M. Johnson. Grantee: Housing Authority of the City of Los Angeles. E-47

Nature of Conveyance: Warranty Deed Date of Conveyance: May 21, 1941. Granted for: \$12,000. Lots 28, 30, 32, 34, 36, 38, 40, 41, 45, 46, 47 and 48 of the Leonis Tract, as per map recorded in Book 824, Pages 122 to 126 of Deeds in the Consideration: Description: office of the County Recorder of said County. Accepted by Housing Authority May 29, 1941. Copied by Harmon, July 11, 1941; compared by Stephens. #8. 7 OK PLATTED ON INDEX MAP NO. BY BY PLATTED ON CADASTRAL MAP NO. 13 BY PW: Atkins 12-17-11 PLATTED ON ASSESSOR'S BOOK NO. H. M. KIMBALL CROSS REFERENCED BY L. Willis 8-7-4/ CHECKED BY Recorded in Book 18554 Page 76 Official Records, June 23, 1941. Grantors: O. W. Hawley and Carol C. Austin, doing business as Universal Auto Parts CSB 1498-3 Grantee: <u>County of Los Angeles</u> Nature of Conveyance: Quitclaim Deed. Date of Conveyance: June 2, 1941. \$1.00 Consideration: ALAMEDA St. Search #23-46 Granted for: That portion of the San Antonio Rancho, as shown on map recorded in Book 1, Page 389, of Patents, Records of the County of Los Angeles, within the Description: following described boundaries: Beginning at the following described boundaries: Beginning at the intersection of the northerly line of Lot 30, Eberle Villa Tract, as shown on map recorded in Book 6, Page 134, of Maps, records of said County, with a line parallel with and 130 feet westerly, measured at right angles, from the east-erly line of the right of way of the Southern Pacific Railroad Company; thence northerly along said parallel line to a line parallel with and 10.2 feet southerly, measured at right angles, from the most easterly course in the southerly line of 88th Street as shown on map of Tract No. 10846, recorded in Book 188, Pages 33 and 34 of Maps, records of said County; thence westerly along said last-mentioned parallel line to a line parallel with 2 Ø line đ above mentioned along said last-mentioned parallel line to a line parallel with and 161 feet westerly measured at right angles, from above-mentioned easterly line of the right of way of the Southern Pacific Railroad Company; thence southerly along said last-men-tioned/northerly line; thence easterly in a direct line to the point of beginning. Accepted by Board of Supervisors June 17, 1941, Min. Vol. 269, Page -- Form appr. W. B. McKesson; Descr. appr.F.W.Haskell 6/9/41 Copied by Harmon July 11, 1941; compared by Stephens. #975 7 BY Hyde 11-12-41 PLATTED ON INDEX MAP NO. BY Woodley 4-9-42 PLATTED ON CADASTRAL MAP NO. 968217 PLATTED ON ASSESSOR'S BOOK NO. 358 and BY Sight 1.5-4-CROSS REFERENCED BY L. Willis 8-7-41 CHECKED BY H. M. KIMBALL

Recorded in Book 18486 Page 309 Official Records, June 23, 1941. Grantor: Wm. Roseveare C.S.B 1498-3 Grantee: The County of Los Angeles Nature of Conveyance: Quitclaim Deed Date of Conveyance: June 2, 1941. \$1.00 Consideration: A lameda St. Search #23-46 Granted for: Granted for: Description: That portion of the San Antonio Rancho, as shown on map recorded in Book 1, Page 389, of Patents, re-cords of the County of Los Angeles, within the following described boundaries: Beginning at the intersection of the northerly line of Lot 30, Eberle Villa Tract, as shown on map recorded in Book 6, Page 134, of Maps, records of said county, with a line parallel with and 130 feet westerly, measured at right angles, from the easterly line of the right of way of the Southern Pacific Railroad Com-pany; thence northerly along said parallel line to a line paral-lel with and 10.2 feet southerly, measured at right angles, from lel with and 10.2 feet southerly, measured at right angles, from the most easterly course in the southerly line of 88th Street as shown on map of Tract No. 10846, recorded in Book 188, Pages 33 and 34 of Maps, Records of said County; thence westerly along said last-mentioned parallel line to a line parallel with and 161 feet westerly, measured at right angles, from above-mentioned easterly line of the right of way of the Southern Pacific Rail-road Company; thence southerly along said last-mentioned parallel line to above-mentioned northerly line; thence easterly in a direct line to the point of beginning. Accepted by Board of Supervisors June 17, 1941. Form Appr.W.B.McKes-Minute Book No. 269, Page -- Desc.Appr. F.W.Haskell 6/9/41. Son Copied by Harmon July 11, 1941; compared by Stephens. #976. 7 BY Hyde 11-12-41 PLATTED ON INDEX MAP NO. PLATTED ON CADASTRAL MAP NO. 968217 BY Woodley 4-9-42 PLATTED ON ASSESSOR'S BOOK NO. 358 an BY might 1-5-42 CROSS REFERENCED BY L. Willis 8-7-41 CHECKED BY H. M. KIMBALL Recorded in Book 18507 Page 243 Official Records, June 23, 1941. Grantors: Nettie B. DeLay - Nettie B. DeLay, as Guardian of the Estate of Imo L. DeLay, also known as M.B.Guthrie, Incompetent. Grantee: <u>County of Los Angeles</u> Nature of Conveyance: Road Deed Date of <sup>C</sup>onveyance: April 14, 19 COMPLETE AS TO SIGNATURES April 14, 1941. Consideration: C.SB.1629 Granted for: Imperial Highway Search No. 17 - 48 C. S. Map No. Road Dist. #404 The northerly 20 feet of the westerly 40 feet of Lot 668, Tract No. 2603, as shown on map recorded in Book 26, page 64, of Maps, records of the County Description: of Los Angeles. To be known as Imperial Highway. Board of Supervisors June 17, 1941 Accepted by: Minutes Vol. 269, Page --Form approved by W. B. McKesson Description approved by F. S. Dodds, June 7, 1941. Copied by Harmon July 11, 1941; compared by Stephens. #979. E-47

25 BY E.L.Stimple 8-26-41 PLATTED ON INDEX MAP NO. PLATTED ON CADASTRAL MAP NO. BY BY MICKey 1-3-4-2 PLATTED ON ASSESSOR'S BOOK NO. 410 CROSS REFERENCED BY L Willis 8-7-41 CHECKED BY H. M. KIMBALL Recorded in Book 18478 Page 341 Official Records, June 23, 1941. Grantor: Grace A. Campbell Grantee: <u>County of Los Angeles</u> Nature of Conveyance: Road Deed Date of Conveyance: April 17, 1941. (CSB-1629 OOMPLETE AS TO SIGNATURES Road Dist. #4 Consideration: Granted for: <u>Imperial Highway</u> Search #17-42 C.S.M ap Description: The northerly 20 feet of Lot 664, Tract No. 2603, as shown on map recorded in Book 26, page 64, of Maps, records of the County of Los Angeles. To be known as Imperial Highway. Accepted by Board of Supervisors June 17, 1941. Form appr.W.B.McKesson Minutes, Vol. 269, Page -- Descr. appr. F.S.Dodds, 6/7/41 Copied by Harmon July 11, 1941; compared by Stephens. #980. PLATTED ON INDEX MAP NO. 25 ΒΥ PLATTED ON CADASTRAL MAP NO. ВΥ PLATTED ON ASSESSOR'S BOOK NO. 4/0 BY Mickey 1-9-42 H. M. KIMBALL CROSS REFERENCED BY L. Willis 8-7-41 CHECKED BY Recorded in Book 18571 <sup>P</sup>age 4 Official R<sub>e</sub>cords, June 23, 1941. Grantor: Saleem Thomas Grantee: <u>County of Los Angeles</u> Nature of <u>onveyance</u>: Road Deed Date of <u>Conveyance</u>: May 21, 1941. C.S.B 1629 COMPLETE AS TO SIGNATURES Consideration: Imperial Highway Granted for: Search No. 18, - 62 C. S. Map No. Road Dist. #403 The northerly 20 feet of Lot 169, Fairfax Park, as shown on map recorded in Book 20, pages 138 Description: and 139, of Maps, records of the County of Los Angeles. To be known as Imperial Highway. Accepted by Board of Supervisors June 17, 1941. Form appr.W.B.Mc<sup>K</sup>esson Minutes, Vol. 269 Page -- Descr.appr. F.S.Dodds, 6-7-41 Copied by Harmon July 11, 1941; compared by Stephens. #981. 25 BY EL Stimple 8.26-41 PLATTED ON INDEX MAP NO. PLATTED ON CADASTRAL MAP NO. ΒY 410 BY Mickey 1-9-42 PLATTED ON ASSESSOR'S BOOK NO. CROSS REFERENCED BY L Willis 8-7-4/ CHECKED BY H. M. KIMBALL

274

Recorded in Book 18548 Page 98 Official Records, June 23, 1941. Grantors: B. E. Gwartney and Isabel A. Gwartney County of Los Angeles Grantee: C.S.B/629 Nature of Conveyance: Road Deed Date of Conveyance: April 18, 1941. Consideration: COMPLETE AS TO SIGNATURES Imperial Highway Granted for: Search No. 18 -  $\overline{60}$ C. S. Map No. Road Dist. No. 4 The northerly 20 feet of Lot 121, Fairfax Park, as shown on map recorded in Book 20, Pages 138 and 139, of Maps, records of the County of Los Description: Angeles. To be known as Imperial Highway. Accepted by Board of Supervisors June 17, 1941, Min. Vol. 269 Page --Form approved by W. B. McKesson Description approved by F. S. Dodds, June 7, 1941. Copied by Harmon July 11, 1941; compared by Stephens. #982. 25 BY E.L. Stimple 8-26-41 PLATTED ON INDEX MAP NO. ΒY PLATTED ON CADASTRAL MAP NO. Mickey 1-9-42 410  $\mathbf{B}\mathbf{Y}$ PLATTED ON ASSESSOR'S BOOK NO. CROSS REFERENCED BY L. Willis 8.7-4/ CHECKED BY H. M. KIMBALL Recorded in Book 18506 Page 261 Official Records, June 23, 1941. Grantors: Los Angeles Mountain Park Company and Residential Land Corporation. Grantee: County of Los Angeles Nature of Conveyance: Easement Date of Conveyance: June 9, 1941. C.S.B-1393 marginal map Consideration: Granted for: <u>Water pipe line</u> Search #1 - 1,2,3. C. S. Map No. Road Dist. No. The easterly 5 feet of Lot 9, Block 18, of Castel-Description: Description: The easterly 5 feet of Lot 9, Block 18, of Castel lammare, as shown on map recorded in Book 113, page 3 et seq. of Maps, in the office of the Recorder of the County of Los Angeles, and the easterly 5 feet of that portion of the right of way granted State of California by deed recorded in Book 2379, page 67, Official Records of said County, abandoned by said State by declaration of abandonment recorded in Book 11250, page 359, Official Records of said County, lying between the bortherly side line of the right of way granted said State by hortherly side line of the right of way granted said State by deed recorded in Book 11209, page 58, Official Records of said County and the Promenade dedicated by the Castellamm are Tract recorded in Book 113, pages 3 to 8, inclusive, Map Records of said County and lying westerly of and adjacent to that portion of the westerly boundary of Lot 5 of Tract No. 10238, recorded in Book 206, pages 23 to 26, map Records of said County, having a bearing of N. 13°31'58" E. and a length of 10.71 feet, and the southerly prolongation of said course. Together with the right to enter upon and to pass and repass over and along said easement and right of way and to deposit tools, implements, and other materials thereon, by said Gounty of Los Angeles, its officers, agents, and employees, and by any contractor, his agents and employees, engaged by said Gounty, whenever and wherever necessary for the purposes above set forth.

275

E-47

i.fr

r pr

Accepted by Board of Supervisors June 17, 1941, Minute Book No. 269, Page --Form approved by W. B. McKesson Description approved by F. S. Doødds, June 12, 1941. Copied by Harmon July 14, 1941; compared by Stephens. #983. PLATTED ON INDEX MAP NO. ΒY BY PLATTED ON CADASTRAL MAP NO. BY Atkins 3-24-42 ON ASSESSOR'S BOOK NO. 270 PLATTED CROSS REFERENCED BY L. Willis 3.31.42 CHECKED BY H. M. KIMBALL Recorded in Book 18562 Page 37 Official Records, Grantors: Ralph E. Bishop and Eula M. Bishop. June 23, 1941. County of Los Angeles Grantees: Nature of Conveyance: Easement Date of Conveyance: May 5, 1941. COMPLETE AS TO SIGNATURES Consideration: Drainage Purposes for Storm Drain Granted for: Search No. 359 -C. S. Map No. Road Dist. #502 Description: The southeasterly 5 feet of Lots 6 and 8, Tract No. 8207, as shown on map recorded in Book 117, pages 49 and 50, of Maps, in the office of the Recorder of the County of Los Angeles. Accepted by Board of <sup>S</sup>upervisors June 17, 1941. Minutes, Vol. 269, Page --Form approved by W. B. McKesson Description approved by F. W. Haskell - 6/11/41 Copied by Harmon July 14, 1941; compared by Stephens. #984. 51 BY E.L.Stimple 9-16-41 PLATTED ON INDEX MAP NO. BY Drown 12-5-41 189 8 213 3 PLATTED ON CADASTRAL MAP NO. 1898 217 BY Atkins 1-21-42 PLATTED ON ASSESSOR'S BOOK NO. 453 ok CROSS REFERENCED BY L. Wills 3 31 42 CHECKED BY H. M. KIMBALL Recorded in Book 18462 Page 389 Official Records, June 23, 1941. A. G. Sharp Grantor: Grantee: <u>County of Los Angeles</u> Nature of Conveyance: Road Deed COMPLETE AS TO SIGNATURES Date of Conveyance: April 7, 1941. Consideration: CS R-131-5 <u>Crenshaw Bouleva</u>rd Granted for: Search No. 2 -C. S. Map No. 2 Road Dist. No. 404 A strip of land 10 feet wide, being the easterly 10 feet of Lot 224, Tract No. 993, as shown on map recorded in Book 20, page 178 of Maps, Records of Description: the County of Los Angeles. To be known as Crenshaw Boulevard. Accepted by Board of Supervisors June 17, 1941.Min.vol.269 Page --Form approved by W. B. McKesson Description approved by F. W. Haskell, June 11, 1941. Copied by Harmon July 14, 1941; compared by Stephens. #985.

277 25 PLATTED ON INDEX MAP NO. BY Green. 2. 24.42 PLATTED ON CADASTRAL MAP NO. BY 2-3-42 PLATTED ON ASSESSOR'S BOOK NO. 739 BY Strandwold CHECKED BY CROSS REFERENCED BY L. Willis 3.31-42 H. M. KIMBALL Recorded in Book 18495 Page 271 Official Records, June 23, 1941 Grantor: Charles F. A. Last Grantee: <u>County of Los Angeles</u> Nature of Conveyance: Road Deed **CS8928** Date of Conveyance: May 16, 1941. Consideration: Arrow Highway Granted for: COMPLETE AS TO SIGNATURES Search No. 1 - 5 C. S. Map No. 8928 Road Dist. No. 109 The northerly 25 feet of the west half of the north Description: half of the northeast quarter of the northwest quarter of Section 7, Township 1 South, Range 10 West, S.B.B.& M. To be known as Arrow Highway. Accepted by Board of Supervisors June 17, 1941. Minutes, Vol. 269, Page --Form approved by W. B. McKesson Description approved by F. W. Haskell, June 11, 1941. Copied by Harmon July 14, 1941; compared by Stephens. #986. 46 BY Booth- 1-15-42 PLATTED ON INDEX MAP NO. BY PLATTED ON CADASTRAL MAP NO. BY Mickey 1-21-42 PLATTED ON ASSESSOR'S BOOK NO. 468 CHECKED BY H. M. KIMBALL CROSS REFERENCED BY L. Willis 10-31-41 Recorded in Book 18553 Page 90 Official Records, June 23, 1941. Grantor: T. J. Ingels and Rose Ingels Grantee: <u>Gounty of Los Angeles</u> Nature of Conveyance: Road Deed Date of Conveyance: May 19, 1941. COMPLETE AS TO SIGNATURES CS 8928 Consideration: Arrow Highway. Granted for: Search No. 1 - 8 C. S. Map No. 8928 Road Dist. No. 109 Description: The northerly 25 feet of the west half of the east half of the northwest quarter of the northwest quarter of Section 7, Township 1 South, Range 10 West, S.B.B.& M. To be known as Arrow Highway. Accepted by Board of Supervisors June 17, 1941. Minutes Vol. 269, Page --Copied by Harmon July 14, 1941; compared by Stephens #987 Form approved by W. B. McKesson Description approved by F. W. Haskell, June 11, 1941. 46 BY Booth - 1-15-42 PLATTED ON INDEX MAP NO. BY PLATTED ON CADASTRAL MAP NO. BY Mickey 1-21-42 PLATTED ON ASSESSOR'S BOOK NOL 468 CHECKED BY IL M. KIMBALL CROSS REFERENCED BY L. Willis 10. 3/4/ 47

Recorded in Book 18462 Page 389 Official\_Records, June 23, 1941. Grantors: Robert E. Mitchell and Velma I. Mitchell. County of Los Angeles Conveyance: Road Deed Grantee! Nature of Conveyance: Date of Conveyance: May 31, 1940. COMPLETE AS TO SIGNATURES Consideration: C.S. B-136. Clark Avenue Granted for: Search No. 3 - 19 C. S. Map No. B-136 Road Dist. No. 114 Description: The westerly 10 feet of the southerly 46.25 feet of the northerly 185 feet of Lot 61, B<sub>e</sub>ll Flower Acres, Sheet Number One, as shown on map recorded in Book 16, page 136, of Maps, records of the County of Los Angeles. To be known as Clark Avenue. Accepted by Board of Supervisors June 17, 1941, Minutes, Vol. 269, Page -Form approved by W. B. McKesson Description approved by F. W. Haskell, June 11, 1941. Copied by Harmon July 14, 1941; compared by Stephens. #988. PLATTED ON INDEX MAP NO. 33 BY Green - 1. G- 42 PLATTED ON CADASTRAL MAP NO. BY Mickey 1-9-42 401 PLATTED ON ASSESSOR'S BOOK NO. BY CROSS REFERENCED BY E. POGGIONE DEC 4 1941 CHECKED BY H. M. KIMBALL Recorded in Book 18469 Page 380 Official Records, June 23, 1941. Grantors: Elias Munz and Gertrude Munz. Grantee: <u>County of Los Angeles</u> Nature of Conveyance: Road Dee Road Deed CSB-1280-1 Date of Conveyance: May 1, 1941. Consideration: COMPLETE AS TO SIGNATURES Granted f or: Elizabeth Lake - Willow Springs Road. Search No. 2 - 5C. S. Map No. B-1280-1 Road Dist. No. 508 Description: That portion of the southeast quarter of Section 17, Township 7 North, Range 14 West, S.B.M., within a strip of land 60 feet wide, lying 30 feet on each side of the following described center line: Description at the northeasterly terminus of the Beginning at the northeasterly terminus of the course having a bearing and length of "N. 47°45'20" E. 2009.14 feet" in the center line of Elizabeth Lake-Willow Springs Road as described in deed recorded in Book 13226, page 287, Official Records of the County of Los Angeles; thence S. 47°45'20" W. along said course, 1778.21 feet to the beginning of a curve concave to the southeast, tangent to said course, and having a radius of 1000 feet; thence southwesterly along said curve 468.72 feet; thence S. 20°54'00" W. 668.07 feet to the beginning of a curve concave to the east, tangent to said last mentioned course, and having a radius of 2000 feet; thence southerly along said last mentioned curve 689.50 feet; thence South 1°08'50" W. 600 feet. To be known as Elizabeth Lake - Willow Springs Road. Accepted by Board of Supervisors June 17, 1941. Minutes, Vol. 269, Page --Form approved by W. B. McKesson

Description approved by F. W. Haskell, June 11, 1941. Copied by Harmon July 14, 1941; compared by Stephens. #989

PLATTED ON INDEX MAP NO. 72 BY Green. 3.24.42 PLATTED ON CADASTRAL MAP NO. BY By Atkins 2-17-42 PLATTED ON ASSESSOR 'S BOOK NO. 352 .K N. M. KIMBALL CHECKED BY CROSS REFERENCED BY L.Wilks 10-23-41 Recorded in Book 18523 Page 188 Official Records, June 23, 1941. Grantor: Harvey M. Brown Grantee: <u>County of Los Angeles</u> Nature of Conveyance: Road Deed Date of Conveyance: May 26, 1941. Consideration: Granted for: <u>Burbank Avenue</u> Search No. 1 - 2 and 27 C. S. Map No. Road Dist. No. 116 That portion of the southwest quarter of the southeast quarter of Section 25, Township 3 South, Range 12 West, in the Rancho Los Coyotes, as shown on map recorded in Book 7425, pages 20 and 21 of Description: Official Records, in the office of the Recorder of the County of Los Angeles, within a strip of land 50 feet wide lying 25 feet on each side of the westerly line of the east half of the east $\frac{1}{2}$  of the R.half of said Southwest quarter. The westerly line of said strip of land shall be prolonged northerly to the north line of said southwest quarter. To be known as Burbank Avenue. Accepted by Board of Supervisors June 17, 1941. Minutes, Vol. 269, Page --Form approved by W. B. McKesson Description approved by F. W. Haskell, June 11, 1941. Copied by Harmon July 14, 1941; compared by Stephens. #990. 33 BY Booth 12-30-41 PLATTED ON INDEX MAP NO. PLATTED ON CADASTRAL MAP NO. BY BYAtkins 1-8-42 PLATTED ON ASSESSOR'S BOOK NO. //7 CHECKED BY H & KIMBALL CROSS REFERENCED BY L WILLIS 10.6.41 Recorded in Book 18571 Page 4, Official Records, June 23, 1941. Grantors: Paul D. Carver and Esther A. Carver Grantors: Paul D. Calvel de Grantee: <u>County of Los Angeles</u> Nature of Conveyance: Road Deed Date of Conveyance: May 26, 1941. Consideration: Granted for: Burbank Avenue Search No. 1 - 7 C. S. Map No. Road Dist. No. 116 That portion of the southwest quarter of the Description: southeast quarter of Section 25, Township 3 South, Range 12 West, in the Rancho Los Coyotes, as shown on map recorded in Book 7425, pages 20 and 21, of Official Records, in the office of the Recorder of the County of Los Angeles, within the following described boundaries: Beginning at a point in the westerly line of the east half of the east half of the east half of said southwest quarter, that is northerly thereon 694 feet from the southerly E\_47

line of said section; thence easterly, parallel with said south-erly line, to a line parallel with and 25 feet easterly, measur-ed at right angles, from said westerly line; thence northerly along said parallel line 100 feet; thence westerly, parallel with said southerly line, to said westerly line; thence south-erly in a direct line to the point of beginning. To be known as Burbank Avenue. Accepted by Board of Supervisors June 17, 1941.Min.Vol.269 Page --Form approved by W. B. McKesson Description approved by F. W. Haskell, June 11, 1941. Copied by Harmon July 14, 1941; compared by Stephens. #991. 33 BY Booth - 12 - 30 - 41 PLATTED ON INDEX M AP NO. PLATTED ON CADASTRAL MAP NO. BY BY-Attins 1-8-42 PLATTED ON ASSESSOR'S BOOK NO. //7 CROSS REFERENCED BY. L. Willis 10. 6-91 CHECKED BY H. M. KIMBAL Recorded in book 18494 Page 156 Official Records, June 23, 1941. Grantors: Norman P. Lewis and A. M. Lewis Grantee: <u>County of Los Angeles</u> Nature of Conveyance: Date of Conveyance: M Road Deed May 26, 1941. Consideration: Granted for: Burbank Avenue Search No. 1 - 9 C. S. Map No. Road Dist. No. 116 That portion of the southwest quarter of the southeast quarter of Section 25, Township 3, South, Range 12 West, in the Rancho Los Coyotes, Description: as shown on map recorded in Book 7425, pages 20 and 21, of Official Records, in the office of the Recorder of the County of Los Angeles, within the following described boundaries: Beginning at a point in the westerly line of the east half of the east half of the east half of said southwest quarter, that is northerly thereon 444 feet from the southerly line of said section; thence easterly, parallel with said southerly line, to a line parallel with and 25 feet easterly, measured at right angles, from said westerly line; thence northerly along said parallel line 100 feet; thence westerly, parallel with said southerly line, to said westerly line; thende southerly in a direct line to the point of beginning. To be known as Burbank Avenue. Accepted by Board of Supervisors June 17, 1941. Form approved by W. B. McKesson Description approved by F. W. Haskell, June 11, 1941. Copied by Harmon July 14, 1941; compared by Stephens. #992 33 BY Booth - 12-30-41 PLATTED ON INDEX MAP NO. PLATTED ON CADASTRAL MAP NO. ВΥ BY A Hins 1-8-42 PLATTED ON ASSESSOR'S BOOK NO. //7 CHECKED BY H. M. KIMBALL CROSS REFERENCED BY L. WILL'S 10-6-41

Recorded in Book 18515 Page 237 Official Records, June 23, 1941. Grantee: George L. Beckman Grantor: <u>County of Los Angeles</u> Nature of Conveyance: Road Deed Date of Conveyance: May 26, 1941. Consideration: Granted for: <u>Burbank Avenue</u> Search Ng. 1 - 11 C. S. Map No. Road Dist. No. 116 Description: That portion of the Southwest quarter of the southeast quarter of Section 25, Township 3 South, Range 12 West, in the Rancho Los Coyotes, as shown on Map recorded in Book 7425, pages 20 and 21 of <sup>O</sup>f-ficial Records, in the office of the <sup>R</sup>ecorder of the County of Los Angeles, within the following described boundaries: Beginning at a point in the westerly line of the east half of the east half of the east half of said southwest quarter, that is northerly thereon 240 feet from the southerly line of said section; thence easterly, parallel with said southerly line, to a line parallel with and 25 feet easterly, measured at right angles, from said westerly line; thence north-erly along saidparallel line 154 feet; thence westerly, parallel with said southerly line, to said westerly line; thence southerly in a direct line to the point of beginning. To be known as Burbank Avenue. Accepted by Board of Supervisors June 17, 1941. Minutes, Vol. 269, Page --Form approved by W. B. McKesson Description approved by F. w. Haskell, June 11, 1941. Copied by Harmon July 14, 1941; compared by Stephens. #993. 33 BY Booth - 12-30-41 PLATTED ON INDEX MAP NO. BY PLATTED ON CADASTRAL MAP NO. BY Atkins 1-8-42 PLATTED ON ASSESSOR'S BOOK NO. 117 CHECKED BY H. M. KHMBALL CROSS REFERENCED BY L. Willis 10-6-41 Recorded in Book 18495 Page 274, Official Records, June 23, 1941. Grantor: Minnie Douma Grantee: <u>County of Los Angeles</u> Nature of Conveyance: Road Deed. Date of Conveyance: May 26, 1941. Consideration: Granted for: <u>Burbank Avenue</u>. Search N o. 1 - 19 C. S. Map No. Road Dist. No. 116 That portion of the southwest quarter of the south-east quarter of Section 25, Township 3 South, **Pescription** : Range 12 West, in the Rancho Los Coyotes, as shown on map recorded in Book 7425, pages 20 and 21, of Official Records, in the office of the Recorder of the County of Official Records, in the office of the Recorder of the County of Los Angeles, within the following described boundaries: Beginning at a point in the easterly line of the West half of the east half of the east half of said southwest quarter, that is northerly thereon 744 feet from the southerly line of said section; thence westerly, parallel with said south-erly line, to a line parallel with and 25 feet westerly, measured at rightangles, from said easterly line; thence northerly along said parallel line 150 feet; thence easterly parallel with said southerly line to said easterly line; thence southerly in a direct line to the point of beginning. line to the point of beginning. E-47

To be known as Burbank Avenue. Accepted by Board of Supervisors, June 17, 1941. Minutes, Vol. 269, Page --Form approved by W. B. McKesson Description approved by F. W. Haskell, June 11, 1941. Copied by Harmon July 14, 1941; compared by Stephens. #994. 33 BY Booth- 12.30-41 PLATTED ON INDEX MAP NO. PLATTED ON CADASTRAL MAP NO. BY BY Atkins 1-8-42 PLATTED ON ASSESSOR'S BOOK NO. //7 L. Willis 10-6-41 CHECKED BY H. M. KIMBALI CROSS REFERENCED BY Recorded in Book No. 18553 Page 91 Official Records, June 23, 1941 Grantor: Ellen Hartsuiker Grantee: County of Los An Grantee: <u>County of Los Angeles</u> Nature of Conveyance: Road Deed Date of Conveyance: M ay26, 1941. Consideration: Burbank Avenue Granted for: Search N<sub>0</sub>. 1 - 28C. S. Map No. -Road Dist. No. 116 That portion of the southwest quarter of the south-east quarter of S<sub>e</sub>ction 25, Township 3 South, Range 12 West, in the Rancho Los Coyotes, as Description: Shown on map recorded in Book 7425, Pages 20 and 21, of Official Records, in the office of the Recorder of the County of Los Angeles, within the following described boundaries: Beginning at the southeasterly corner of the west half of the east half of the east half of said southwest quarter, thence northerly along the easterly line of said west half a distance of 150 feet; thence westerly, parallel with the southerly line of said section, to a line parallel with and 25 feet westerly, measured at right angles, from said easterly line; thence southerly along said parallel line to the said southerly line; thence easterly in a direct line to the point of beginning. Excepting therefrom the southerly 30 feet thereof. To be known as Burbank Avenue. Accepted by Board of Supervisors, June 17, 1941. Minutes, Vol. 269, Page Form approved by W. B. McKesson Description approved by F. W. Haskell, June 11, 1941. Copied by Harmon, July 14, 1941; compared by Stephens. #995 33 BY Pooth 12-30-41 PLATTED ON INDEX MAP NO. PLATTED ON CADASTRAL MAP NO. ΒY PLATTED ON ASSESSOR'S BOOK NO. //7 BY Atkins 1-8-42 H. M. KIMBALL CHECKED BY CROSS REFERENCED BY L. Willis 10-6-4/

Recorded in Book 18482 Page 313 Official Records, 6-23-41 Grantors: Bernice M. Siemon and Manning Siemon Grantee: <u>County of Los Angeles</u>

Nature of Conveyance: Road Deed Date of Conveyance: April 4, 1941. Consideration: Granted for: <u>Farjardo Street</u> Search N 0.1 - 2 C. S. M ap No. Road Dist. #110 That portion of that certain parcel of land in Lot 4 of Tract No. 4216, as shown on map recorded in  $B_{OOK}$ Description: 46, page 19 of Maps, records of the County of Los Angeles, described in deed to Bernice M. Siemon, recorded in Book 13941, page 242, Official Records of said county, within the followin g described boundaries: of land, being a point in the northerly line of the parcel of land described in deed to the Grazide Rancho Mutual Water Company, recorded in Book 10516, page 321; Official Records of said county; thence westerly along said northerly line, 15 feet; thence north-easterly in a direct line to a point in the westerly line of Bat-son Avenue, as described in deed recorded in Book 12396, page 82, Official Records of said county, which is northerly along said westerly line 15 feet from said northerly line; thence southerly in a direct line to the point of beginning. To be known as Farjardo Street. Accepted by Board of Supervisors June 17, 1941. Minutes Vol. 269, Page --Form approved by W. B. McKesson Description approved by F. W. Haskell, June 11, 1941. Copied by Harmon July 14, 1941; compared by Stephens. #997. 38 BY Booth- 12-29-41 PLATTED ON INDEX MAP NO. PLATTED ON CADASTRAL MAP NO. BY BY Atkins 3-11-42 PLATTED ON ASSESSOR'S BOOK NO. 343 CHECKED BY H. M. KIMBALL CROSS REFERENCED BY E. FOGGIONE NOV 26 1941 Recorded in Book 18442, Page 329 Official Records, June 23, 1941. Grantors: Dr. Walton Hubbard and Maude C. Hubbard Grantee: <u>County of Los Angeles</u> Nature of Conveyance: Road Deed Date of Conveyance: March 27, 1941. COMPLETE AS TO COMPLETE Consideration: Granted for: <u>Farjardo Street</u> Search No. 1 - 5 C. S. Map N<sub>O</sub>. Road Dist. #110. That portion of Lot 5 of Tract No. 4216, as shown on map recorded in Book 46, page 19 of Maps, records of Description: the County of Los Angeles, within the following described boundaries: Beginning at the intersection of the easterly line of Batson Avenue as described in deed recorded in Book 12396, page 82 Official Records of said county, with the northerly line of the parcel of land in said Lot 5 described in deed to the Grazide Rancho Mutual Water Company, recorded in Book 10516, page 321 Official Records of said county; thence easterly along said northerly line, 15 feet; thence northwesterly in a direct line to a point in said easterly line which is northerly thereon 15 feet from said northerly line; thence southerly in a direct line to the point of beginning. To be known as Farjardo Street. E-47

Accepted by Board of Supervisors, June 17, 1941. Minutes, Vol. 269, Page -Form approved by W. B. McKesson Description approved by F. W. Haskell, June 11, 1941. Copied by Harmon July 14, 1941; compared by Stephens. #998. 38 BY Booth 12-29-41 PLATTED ON INDEX MAP NO. BY PLATTED ON CADASTRAL MAP NO. BY Alkins 3-11-42 PLATTED ON ASSESSOR'S BOOK NO. 343 CROSS REFERENCED BY E, POGGIONE NOV 26 1941 CHECKED BY H. M. KIMBALL Recorded in Book 18538 Page 99 Official Records, June 23, 1941. John C. Dodrill and Leola Dodrill Grantors: County of Los Angeles Grantee: Nature of Conveyance: Road Deed. Date of Conveyance: April 22, 1941. Consideration: COMPLETE AS TO SIGNATURES Granted for: <u>Farjardo Street.</u> Search Ne. 1 -  $\overline{6}$ C. S. Map No. Road Dist. #110 That portion of Lot 5 of Tract No. 4216, as shown on map recorded in Book 46, page 19 of Maps, re-cords of the County of Los Angeles, within the following described boundaries: Description: Beginning at the intersection of the easterly lin e of Batson Avenue as described in deed recorded in Book 12396, page 82 Official records of said county with the southerly line of the parcel of land in said Lot 5, described in deed to the Grazide Rancho Mutual Water Company, recorded in Book 10516, page 321 Official Records of said county; thence easterly along said southerly line, 15 feet; thence southwesterly in a direct line to a point in said easterly line which is southerly thereon 15 feet from said southerly line; thence northerly in a direct line to the point of beginning. To be known as Farjardo Street. Accepted by Board of Supervisors, June 17, 1941. Minutes, Vol. 269, Page --Form approved by W. B. McKesson Description approved by F. W. Haskell, June 11, 1941. Copied by Harmon July 14, 1941; compared by Stephens. #999. BY Booth - 12. 29-41 38 PLATTED ON INDEX MAP NO. BY PLATTED ON CADASTRAL MAP NO. BY Attins 3-11-42 PLATTED ON ASSESSOR'S BOOK NO.343 CROSS REFERENCED BY E. POGGIONE SUV 26 194 CHECKED BY N. M. N.M. Recorded in Book 18554 Page 80 Official Records, June 23, 1941. Grantors: John H. Harley and Dora H. Linke Grantee: <u>County of Los Angeles</u> Nature of Conveyance: Road Deed C.S.& C.S.8960-2 Date of Conveyance: May 23, 1941. Consideration: COMPLETE AS TO SIGNATURES Granted for: <u>Western Avenue</u> Search No. 22-29 C. S. Map No. Road Dist. No. 408

Description:

That portion of the easterly 50 feet of Lot 4, Block 101, of Tract No. 2820, Sheet No. 2, as shown on map recorded in Book 30, page 21, of Maps, records of the County of Los Angeles, within a strip of land 80 feet wide lying 40 within a strip of land 80 feet wide, lying 40 feet on each side of the following described center line:

PLATTED

Beginning at the intersection of the center line of 259th Place as described in decree rendered in Case No. 340102 of the Superior Court of the State of California, in and for the County of Los Angeles, recorded in Book 11,645, page 99, Official Records of said county, with a line which is parallel With and 35 feet westerly, measured at right angles, from the westerly line of Lot 19, Block 84, Tract No. 2820, Sheet No. 1, as shown on map recorded in Book 30, page 20, of Maps, records of said county; thence South 0°10'05" West along said parallel line 79.44 feet to the beginning of a curve concave to the west, tangent to said last mentioned course and having a radius of 300 feet; thence southerly along said curve 206.36 feet; thence South 39°34'50" West 600 feet.

To be known as Western Avenue. Accepted by Board of Supervisors June 17, 1941. Min.Vol. 269 Page --Form approved by W. B. McKesson Description approved by F. W. Haskell, June 6, 1941. Copied by Harmon July 14, 1941; compared by Stephens. #1000.

28 BY Booth 12-15-41

PLATTED ON INDEX MAP NO.

BY ON CADASTRAL MAP NO.

BY MOORE 1-23-42 PLATTED ON ASSESSOR'S BOOK NO. 315

CROSS REFERENCED BY L. Willis 8.11-41 CHECKED BY H. M. KIMBALL

Recorded in Book 18474 Page 374 Official Records, June 23, 1941. Grantors: William F. Pierce and Mary A. Pierce. Grantee: <u>County of Los Angeles</u> Nature of Conveyance: Road Dee COMPLETE AS TO SIGNATURES Road Deed May 23, 1941. Date of Conveyance: Consideration: Search N<sub>0</sub>. 1 - 1 C. S. More C.S.89/8. C.F. 1583. C. S. Map No. 8918 Road Dist. #103 The northerly 60 feet of the southerly 380 feet of the westerly 119.35 feet of Lot 2, Block 8, of Rosemead, Description: Sheet 2, as shown on map recorded in Book 21, pages 114 and 115, of Maps, in the office of the Recorder of the County of Los Angeles. To be known as Deadalena Street. Accepted by Board of Supervisors June 17, 1941. M inutes Vol. 269, Page --Form approved by W. B. Mc<sup>K</sup>esson Description approved by F. W. Haskell, June 9, 1941. Copied by Harmon July 14, 1941; compared by Stephens. #1001. BY Green 1- 26.42 PLATTED ON INDEX MAP NO. 44 PLATTED ON CADASTRAL MAP NO. 138 B 265 BY De Lancey 10-16-41 BY Atkins 2-17-42 PLATTED ON ASSESSOR'S BOOK NO.843 DEC 29 1941 E- 47 CROSS REFERENCED BY E. POGGIONE CHECKED BY M. M. KIMBALL

Recorded in Book 18482 Page 322 Official Records, June 23, 1941. William F. Pierce and Mary A. Pierce Grantors: Grantee: <u>County of Los Angeles</u> Nature of Conveyance: Road Deed COMPLETE AS TO SIGNATURES Date of Conveyance: M ay 23, 1941. Consideration: Granted for: <u>Deadalena Street</u> Search No. 1 - 2 C. S. Map No. 8918 C.S.89/8 C.F. 1583 Road Dist. #103. That portion of Lot 2, Block 8, of Rosemead, Sheet 2, as shown on map recorded in Book 21, pages 114 and 115, of Maps, in the office of the Recorder of the County of Los Angeles, Description:

within the following described boundaries: Beginning at the intersection of the northerly line of the southerly 380 feet of said lot with the easterly line of the westerly 119.35 feet of said lot; thence easterly along said northerly line to a line parallel with the westerly line of said lot and passing through a point in the southerly line of said lot, distant westerly thereon 251.69 feet from the southeasterly corner of said lot; thence southerly along said parallel line 60 feet; thence westerly parallel with said southerly line to above mentioned easterly line; thence northerly in a direct line to the point of beginning. To be known as Deadalena Street.

Accepted by Hoard of Supervisors June 17, 1941, M inutes Vol. 269, Page --Form approved by W. B. McKesson

Description approved by F. W. Haskell, June 9, 1941. Copied by Harmon July 14, 1941; compared by Stephens. #1002.

PLATTED ON INDEX MAP NO. 44 BY Green 1- 27- 42

138 B.265 BY DeLancey 10-16-41 PLATTED ON CADASTRAL MAP NO.

PLATTED ON ASSESSOR'S BOOK NO.843

CHECKED BY K. M. KIMBARL

BY Atkins 2-17-42

CROSS REFERENCED BY E. POGGIONE DEC 29 1941

Recorded in Book 18445 Page 294, Official Records, June 23, 1941. Grantors: Hymon Prosin and Esther Prosin County of Los Angeles Grantee: Road Deed COMPLETE AS TO SIGNATURES Nature of Conveyance: M ay 23, 1941. Date of Conveyance: Considersation: Search No. 1 - 3 C.S.8918 C.F. 1583 C. S. Map No. 8918 Road Dist. #103 That portion of Lot 2, Block 8, of Rosemead, Sheet 2, as shwon on map recorded in Book 21, pages 114 and 115, of Maps, in the office of the Recorder of the County of Los Angeles, within Description: the following described boundaries:

Beginning at the intersection of the easterly line of said lot with the northerly line of the southerly 380 feet of said lot; thence westerly along said northerly line to a line parallel with the westerly line of said lot and passing through a point in the southerly line of said lot distant westerly thereon 251.69 feet from the southeasterly corner of said lot; thence southerly along said parallel line 60 feet; thence easterly parallel with said southerly line to above mentioned easterly line; thence northerly in a direct line to the point of beginning.

To be known as Deadalena Street Accepted by Board of Supervisors June 17, 1941. M inutes, Vol. 269, Page --Copied by Harmon July 14, 1941; compared by Stephen s #1003 Form approved by W. B. M cKesson Description approved by F. W. Hask ell June 9. 1941. PLATTED ON INDEX MAP NO. 44 BY Grean-1-27-42. PLATTED ON CADASTRAL MAP NO. 138 B 265 BY DeLancey 10-16-41 PLATTED ON ASSESSOR'S BOOK NO. 843 BY Attins 2-17-42 CROSS REFERENCED BY E. POGGIONE DEC 29 1941 CHECKED B Y H. M. KIMBATL Recorded in Book 18445 Page 297 Official Records, June 23, 1941. Grantor: Anna S. Hohanshelt County of Los Angeles Grantee: COMPLETE AS TO SIGNATURES Nature of Conveyance: Road Deed Date of Conveyance: M ay 23, 1941. Consideration: C.S.89/8 Granted for: <u>Deadalena Street</u> Search No. 1 - 4 C.F. 1583 C. S. Map No. 8918 Road Dist. #103 Description: That portion of Lot 3, Block 8, of Rosemead, Sheet 2, as shown on map recorded in Book 21, pages 114 and 115, of Maps, in the office of the Recorder of the County of Los Angeles, which lies within that certain parcel of land shown as parcel 6 on map attached to complaint filed in Case No. 257163 of the Superior Court of the State of California in and for the County of Los Angeles. To be known as Deadalena Street. Accepted by Board of Supervisors June 17, 1941. Minutes Vol. 200 Born Minutes Vol. 269, Page --Form approved by W. B. M cKesson Description approved by F. W. Haskell June 9, 1941. Copied by Harmon, July 14, 1941; compared by Stephens. #1004. 44 BY Green . 1- 26-42 PLATTED ON INDEX MAP NO. BY DeLancey 10-16-41 PLATTED ON CADASTRAL MAP NO. 138 B 265 BY A 1 Kins 2-17-12 PLATTED ON ASSESSOR'S BOOK NO.843 CROSS REFERENCED BY L POGGIONE JAN 5 1942 CHECKED BY H. M. KIMBALL Recorded in Book 18523 Page 189 Official Records, June 23, 1941. Grantors: Jacob Reid and Anna E. Reid Grantee: <u>County of Los Angeles</u> Nature of Conveyance: Road Deed Date of Conveyance: May 23, 1941. COMPLETE AS TO SIGNATURES C.S.8918 Consideration: C.F. 1583 Granted for: <u>Deadalena Street</u> Search No. 1 - 5 C. S. Map N<sub>O</sub>. 8918 Road Dist. #103 That portion of Lot 3, Block 8, of Rosemead, Sheet 2, as shown on map recorded in Book 21, pages 114 and 115, of Maps, in the office of the Recorder of the County of Los Angeles, which lies within that certain Description: E-47

parcel of land shown as Parcel 7 on map attached to complaint filed in Case No. 257163 of the Superior Court of the State of California in and for the County of Los Angeles. To be known as Deadalena Street. Accepted by Board of Supervisors, June 17, 1941. Minutes, Vol. 269, Page --Form approved by W. B. McKesson Description approved by F. W. Haskell, June 9, 1941. Copied by Harmon July 14, 1941; compared by Stephens. #1005. BY Green 1-27.42. PLATTED ON INDEX MAP NO. 44 PLATTED ON CADASTRAL MAP NO. 138 B 265 BY DeLancey 10-16-41 BY Atkins 2-17-42 PLATTED ON ASSESSOR'S BOOK NO. 843 CHECKED BY CROSS REFERENCED BY E. POGGIONE JAN 5 1942 H M KIMBA'T Recorded in Book 18481 Page 207 Official Records, June 23, 1941. Ida F. Somers Grantor: County of Los Angeles COMPLETE AS TO SIGNATURES Grantee: Nature of Conveyance: Date of Conveyance: Road Deed. May 23, 1941. Consideration: C.S.89/8. the Granted for: Deadalena Street C.F. 1583. Search No. 1 - 7 Court of C. S. Map No. 8918 Road Dist. #103 That portion of Lot 3, Block 8, of Rosemead, Sheet 2, as shown on map recorded in Book 21, pages 114 and 115, of Maps, in the office of the Re-Description: corder of the County of Los Angeles, which lies within that certain parcel of land shown as Parcel of 9 on map attached to complaint filed in Case No. 257163 of the State of California in and for the County of Los Angeles. To be known as Deadalena Street. Accepted by Board of Supervisors, June 17, 1941. Minutes, Vol. 269, Page --Form approved by W. B. McKesson Description approved by F. W. Haskell, June 9, 1941. Copied by Harmon July 14, 1941; compared by Stephens. #1006. PLATTED ON INDEX MAP N O. 44 BY Green 1-27-42 BY DeLoncey 10.16-41 PLATTED ON CADASTRAL MAP NO. 138 B 265 BY Atkins 2-17-42 PLATTED ON ASSESSOR'S BOOK NO.843 CROSS REFERENCED BY L. PUGGIONE JAN 5 1942 CHECKED BY H. M. KIMBALL Recorded in Book 18494 Page 160 Official Records, June 23, 1941. Grantor: Minnie E. Ross Grantor: <u>County of Los Angeles</u> Nature of Conveyance: Road Deed. Date of Conveyance: May 23, 1941. Consideration: C.S.89/8 Granted for: <u>Deadalena Street</u> Search No. 1 - 8 C.F. 1583 C. S. Map No. 8918 Road Dist. #103 That portion of Lot 3, Block 8, of Rosemead, Description: Sheet 2, as shown on map recorded in Book 21, pages 114 and 115, of Maps, in the office of the

Recorder of the County of Los Angeles, which lies within that certain parcel of land shown as Parcel 10 on Map attached to complaint filed in Case No. 257163 of the Superior Court of the State of California in and for the County of Los Angeles. To be known as Deadalena Street. Accepted by Board of Supervisors June 17, 1941. Minutes Vol. 269, Page --Form approved by W. B. Mc<sup>K</sup>esson Description approved by F. W. Haskell, June 9, 1941. Copied by Harmon July 14, 1941; Compared by Stephens. #1007. -44 PLATTED ON INDEX MAP NO. BY Green- 1- 29-42 PLATTED ON CADASTRAL MAR NO. 138 B 265 BY De Lancey 10-16-41 PLATTED ON ASSESSOR'S BOOK NO.843 BY Attains 2-17-42 CROSS REFERENCED BY E. POGGIONE JAN 5 1942 CHECKED BY H. M. KIMUAL Recorded in Book 18482 Page 314 Official Records, June 23, 1941. Mary Henlin Grantor: Grantee: <u>County of Los Angeles</u> Nature of Conveyance: Road Deed Date of Conveyance: May 26, 1941. C. 5**. 89/ 8** C. F. **/583** Consideration: Granted for: <u>Deadalena Street</u> Search No. 1 - 10 C. S. Map No. 8918 Road Dist. #103 That portion of Lot 4, Block 8, of Rosemead, Sheet 2, as shown on map recorded in Book 21, pages 114 and 115, of Maps, in the office of the Recorder of the County of Los Angeles, Description: which lies within that certain parcel of land shown as Parcel 11A on map attached to complaint filed in case No. 257163 of the Superior Court of the State of California in and for the County of Los Angeles. To be known as Deadalena Street. Accepted by Board of Supervisors, Min. Vol. 269, Page -- 6-17-41. Form approved by W. B. McKesson Description approved by F. W. Haskell, June 9, 1941. Copied by Harmon July 14, 1941; compared by Stephens. #1008. 44 BY Green. 1. 29.42 PLATTED ON INDEX MAP NO. BY DeLancey 10-16-41 PLATTED ON CADASTRAL MAP NO. 138 B 265 BY Att ins 2-17-42 PLATTED ON ASSESSOR'S BOOK NO.843 CROSS REFERENCED BY E. POGGIONE JAN 5 1942 CHECKED BY M. M. KIMBALL Recorded in Book 18517 Page 244 Official Records, June 23, 1941. Grantors: Moritz Henlin and Mary Henlin Grantee: <u>County of Los Angeles</u> Nature of Conveyance: Road Deed Date of Conveyance: M ay 26, 1941. C.S.89/8. Consideration: Granted for: <u>Deadalena Street</u> Search No. 1 - 11 C. S. Map No. 8918 C. F. 1583. E-47 Road Dist. #103

289

That portion of Lot 4, Block 8, of Rosemead, Description: Sheet 2, as shown on map recorded in Book 21, Sheet 2, as shown on map recorded in Dook 21, pages 114 and 115, of Maps, in the office of the Recorder of the County of Los Angeles, which lies within that certain parcel of land shown as Parcel 12 on map attached to complaint filed in Case No. 257163 of the Superior Court of the State of California in and for the County of Los Angeles. To be known as Deadalena Street. Accepted by Board of Supervisors June 17, 1941, Min.Vol.269 Page Form approved by W. B. McKesson Description approved by F. W. Haskell, June 9, 1941. Copied by Harmon July 14, 1941; compared by Stephens. *#*1009. 44 ŕ PLATTED ON INDEX MAP NO. BY Green 1-29-42 BY DeLoncey 10-16-41 PLATTED ON CADASTRAL MAP NO. 138 B 265 PLATTED ON ASSESSOR'S BOOK NO. 843 BY Atkins 2-17-42 CROSS REFERENCED BY E. POGGIONE JAN 5 1942 CHECKED BY H. M. KIMBALL Recorded in Book 18499 Page 263 Official Records, June 23, 1941. Grantors: Moritz Henlin and Mary Henlin County of Los Angeles Grantee: Nature of Conveyance: Road Deed Date of Conveyance: May 26, 1941. C.S. 89/8. Consideration: C.F. 1583 Granted for: <u>Deadalena Street</u> Search No. 1 - 9 C. S. M--C. S. Map No. 8918 Road Dist. #103 That portion of Lot 4, Block 8, of Rosemead, Sheet 2, as shown on map recorded in Book 21, pages 114 Description: and 115, of Maps, in the office of the Recorder of the County of Los Angeles, which lies within that certain parcel of land shown as Parcel 11 on map attached to complaint filed in Case No. 257163 of the Superior Court of the State of California in and for the County of Los Angeles. To be known as Deadalena Street. Accepted by Board of Supervisors June 17, 1941. Minutes Vol. 269, Page --Form approved by W. B. McKesson Description approved by F. W. Haskell, June 9, 1941. Copied by Harmon July 14, 1941; compared by Stephens. #1010. PLATTED ON INDEX MAP NO. 44 BY Green - 1- 29-42 PLATTED ON CADASTRAL MAP NO. /38 B 265 BY DeLancey 10-16-41 BY Athins 2-17-42 PLATTED ON ASSESSOR'S BOOK NO. 843 CROSS REFERENCED BY E. POGGIONE JAN CHECKED BY H. M. KINBALL 5 1942 Recorded in Book 18480 Page 131 Official Records, June 23, 1941 Grantors: Ida E. Weber Grantee: County of Los Angeles Nature of Conveyance: Road Deed Date of Conveyance: Feb. 20, 1941. C.S. 8894 Consideration: COMPLETE AS TO SIGNATURES Granted for: <u>Carmelo Avenue</u>

290

Search No. 1 - 4 C. S. Map No. Road District No. 5 That portion of the Santa Anita Rancho, as shown on map recorded in Book 1, pages 97 and 98, of Patents, records of the County of Los Angeles, which lies within the westerly 25 feet of Parcel Description: 21 as shown on map in Book 16, page 50, of Record of Surveys, on file in the office of the Recorder of said county. To be known as Carmelo Avenue. Accepted by Board of Supervisors June 17, 1941. M inutes, Vol. 269, Page --Form approved by W. B. McKesson Description approved by T. S. Dedda, June 10, 1041 Description approved by F. S. Dodds, June 10, 1941. Copied by Harmon July 14, 1941; compared by Stephens. #1011. PLATTED ON INDEX MAP NO. 44 BY Green 1- 29-42 PLATTED ON CADASTRAL MAP NO. BY PLATTED ON ASSESSOR'S BOOK NO. ΒY L. Willis 10-10-41 CHECKED BY CROSS REFERENCED BY Recorded in Book 18529 Page 191, Official Records, June 23, 1941. Alice B. Pedder, as Trustee under the Will of Wilmer Grantor: Wight Pedder, deceased. Grantee: <u>County of Los Angeles</u> Nature of onveyance: Road Deed. C.S. B-1498-3. Granted for: Alameda Street and 88th Street C.F. 2/73-/.Search No. 23/45 - 1/1C. S. Map No. Date of Conveyance: June 2, 1941. C. S. Map No. Road Dist. #201 That portion of the San Antonio Rancho, as shown on map recorded in Book 1, page 389, of Patents, in the office of the Recorder of the County of Los Description: Angeles, within the following described boundaries: Beginning at the most southeasterly corner of Tract No. 10846, as shown on map recorded in Book 188, pages 33 and 34, of Maps, in the office of said Recorder; thence easterly along the easterly prolongation of the southerly line of said tract to the westerly line of Alameda Street, 40 feet wide, from the southe, as shown on said last mentioned map; thence southerly along said westerly line to the easterly prolongation of the most southerly line of 88th Street as shown on said last mentioned map; thence westerly along said last mentioned prolongation to the easterly terminus of said most southerly line; thence northerly and easterly along the boundary of said 88th Street to the point of beginning. The easterly 31 feet of above described parcel of land shall be known as <sup>A</sup>lameda Street; and the remainder thereof shall be known as 88th Street. Accepted by Board of <sup>S</sup>upervisors, June 17, 1941. Minutes, Vol. 269, Page -Form approved by W. B. Mc<sup>C</sup>esson, Description approved by F. W. Haskell, June 9, 1941. Copied by Harmon July 14, 1941; compared by Stephens. #1013 PLATTED ON CADASTRAL MAP NO. 96 B 217 BY Woodley 4-9 BY Woodley 4-9-42 BY Singht 1- 5-44 PLATTED ON ASSESSOR'S BOOK NO. 358 DHECKED BY H. M. KIMBALL GROSS REFERENCED BY C. POGGIONE DEC 11 1941  $E_{-47}$ 

Recorded in Book 18543 Page 111 Official Records, June 23, 1941. Grantor: Madge E. Gassman Grantee: <u>County of Los Angeles</u> Nature of Conveyance: Road Deed Date of Conveyance: May 27, 1941. Consideration: Search No. 26 - 3 C. S. Mor CSB-1498-1 C. S. Map No. Road Dist. #409 The easterly 31 feet of Lots 3 and 4, Block 1, Description: Lynwood Park Tract, as shown on map recorded in Book 9, page 60, of Maps, records of the County of Los Angeles. To be known as Alameda Street. Accepted by Board of Supervisors, June 17, 1941. Minutes, Vol. 269, Page --Form approved by W. B. McKesson Description approved by F. W. Haskell, June 9, 1941. Copied by Harmon July 14, 1941; compared by Stephens. #1014. 26 BY Hyde 12-1-41 PLATTED ON INDEX MAP NO. PLATTED ON CADASTRAL MAP NO. 818217 BY F. TOBIAS 10-8-41 PLATTED ON ASSESSOR'S BOOK NO. 172 B¥ CROSS REFERENCED BY L Willis 8-12-41 CHECKED BY H. M. KIMBALL Recorded in Book 18499 Page 264 Official Records, June 23, 1941. Grantors: Edward King and Alice A. King Grantee: <u>County of Los Angeles</u> Nature of Onveyance: Road Deed. Date of Conveyance: April 22, 1941. Consideration: Search No. 26 - 44 C. S. Mon C.S. B · 1498-1 C. S. Map No. Road Dist. #409 The easterly 31 feet of Lots 1, 2, and 3, Block 12, Lynwood park Tract, as shown on map Description: recorded in Book 9, page 60, of Maps, records of the County of Los Angeles. To be known as Alameda Street. Accepted by the Board of Supervisors, June 17, 1941. Minutes, Vol. 269, Page --Form approved by W. B. McKesson Description approved by F. W. Haskell, June 9, 1941. Copied by Harmon July 14, 1941; compared by Stephens. #1015. 26 BY Hyde 12.1-41 PLATTED ON INDEX MAP NO. PLATTED ON CADASTRAL MAP NO. 738217 ΒY BY Attins 1-7-12 PLATTED ON ASSESSOR'S BOOK NO. 758 CHECKED BY H. M. KIMBALL CROSS REFERENCED BY L.WIIIIS 8-12-41 Recorded in Book 18529 Page 192 Official Records, June 23, 1941.

CSB 1498-2

**COMPLETE** AS TO SIGNATURES

Grantor:

Victor Barlow

Grantee: <u>County of Los Angeles</u> Nature of Conveyance: Road Deed. Date of Conveyance: M ay 20, 1941.

Consideration: Granted for: <u>Alameda Street</u> Search No. 25 - 1 C. S. Map No. Road Dist. #409 The easterly 31 feet of Lots 1, 2, 3, and 4, Block A, Description: Description: The easterly 31 feet of Lots 1, 2, 3, and 4, Block A, Watts Park Tract, as shown on map recorded in Book 8. page 70, of Maps, records of the County of L os Angeles. To be known as Alameda Street.
Accepted by Board of Supervisors June 17, 1941.
Minutes, Vol. 269, Page --Form approved by W. B. McKesson
Description approved by F. W. Haskell, June 6, 1941.
Copied by Harmon July 14, 1941; compared by Stephens. #1016 26 BY Hyde 12-2-41 PLATTED ON INDEX MAP NO. PLATTED ON CADASTRAL MAP NO. 878217 BY F. TOBIAS 10-9-41 PLATTED ON ASSESSOR'S BOOK NO. 93 BY Alkins 1-22-42 CROSS REFERENCED BY 2 Willis 8-12-41 CHECKED BY N. W. MURSALL Recorded in Book 18500 Page 255 Official Records, June 23, 1941. Grantors: Robert H. Barrett, by Elliott H. Barrett, <sup>H</sup>is Attorney-in-fact, and Ross Hamlyn. Grantee: <u>County of Los Angeles</u> CS.B /498.2 Grantee: <u>County of Los Angeles</u> Nature of Conveyance: Road Deed Date of Conveyance: M ay 20, 1941. Consideration: Granted for: <u>Alameda Street</u> Search No. 25, Parcel 20 COMPLETE AS TO SIGNATURES C. S. Map No. Road Dist. #409 The easterly 31 feet of Lot 9, Block L. Watts Description: Park Tract, as shown on map recorded in Book 8, Page 70, of Maps, records of the County of Los Angeles. To be known as Alameda Street. Accepted by Board of Supervisors June 17, 1941; Minutes Vol. 269, Page --Form approved by W. B. McKesson Description approved by F. W. Haskell, June 6, 1941. Copied by Harmon July 14, 1941; compared by Stephens. #1017. 26 BY Hyde 12-2-41 PLATTED ON INDEX MAP NO. PLATTED ON CADASTRAL MAP NO. 878217 BY F. TOBIAS 10-9-41 PLATTED ON ASSESSOR'S BOOK NO. 390 BY Mickey 1-5-42 CROSS REFERENCED BY L Willis 8-12-41 CHECKED BY H. M. KIMBALL Recorded in Book 18577 Page 4 <sup>O</sup>fficial Records, June 24, 1941. Grantors: William Trueman Fisher and Walter W. Gregg. Grantee: <u>State of California</u> Nature of Conveyance: Quitclaim Deed - Easement Date of Conveyance: Feb. 6, 1941. C.S.B · 1254-2 \$1.00 Consideration: Public Highway Purposes A strip of land 20 feet wide, being the East 20 feet of the North 82.5 feet of the South 165 feet of Lot 22 in Block 19 of California Cooperative Granted for: Description: E-47

Colony Tract, shown on map thereof recorded in Book 21 at pages 15 and 16 of Miscellaneous Records, in the office of the County Recorder of said County.

The above described 20-foot strip of land being the East 20 feet of Parcel N<sub>0</sub>. 103 shown on Licensed Surveyor's Map, filed in Book 13 at page 28 of Record of Surveys, in the office of said recorder.

Accepted by State of California June 19, 1941. Copied by Harmon July 15, 1941; compared by Stephens. #1059.

PLATTED ON INDEX MAP NO. 33 ° BY Green 1-6.42 PLATTED ON CADASTRAL MAP NO. BY PLATTED ON ASSESSOR'S BOOK NO. 351 BY Strandwords 1-28-42 CHECKED BY A. M. KIMBALL CROSS REFERENCED BY L. Willis 8-8-41

Recorded in Book 18491 Page 267 Official Records, June 24, 1941. LA CANADA IRRIGATION DISTRICT, ) a public corporation, No. 461352

Plaintiff,

vs. THE CALIFORNIA - WASHINGTON DEVELOPMENT COMPANY, a corporation; EDISON SECURITIES COMPANY, a corporation; et al.

Defendants

IT IS HEREBY ORDERED, ADJUDGED AND DECREED that the plaintiff is the owner and entitled to the possession of the real property hereinafter described, and that the said defendants, California - Washington Development Company, a corporation, and Edison Securities Company, a corporation, and each of them and those claiming under them or either of them have no right, title, estate, or interest whatsoever in and to the said real property hereinafter described, and the title of plaintiff in and to said real property is adjudged to be quieted against all claims and demands of the said defendants, or either or any of them, and the said defendants, and each of them and all persons claiming through or under them, are hereby enjoined, restrainéd and debarred from ever asserting any claim, right, title, or interest in or to said lands and premises or any part thereof adverse to the plaintiff, The said real property is described as follows:

That portion of Lot 8 on Dunham's Subdivision of Lot 17 of the Rancho La Canada, in the County of Los Angeles, State of California, as per map recorded in Book 43 Page 19 of Miscellaneous Records in the office of the County Recorder of said County, included within the following described boundaries: Beginning at the intersection of the Northerly

DECREE

QUIET TITLE

line of Michigan Avenue, now Foothill Boulevard, as shown on said map, with the Easterly line of that certain parcel of land described as "Parcel 43" in deed from Edison Securities Company to the Southern California Edison Company recorded in Book 1752, Page 266, Official Records, said point of beginning being 324.62 feet, more or less, Northwesterly measured along the Northerly line of Michigan Avenue, now Foothill Boulevard, from the East line of Lot 8 in said Dunham's Subdivision; thence Northeasterly along said Easterly line of said "Parcel 43" 285.67 feet to the West line of Tract No. 7809, as per map recorded in Book 85 Pages 95 and 96 of Maps; thence southerly along the West line of said Tract No. 7809, 325.10 feet, more or less, to the said Northerly line of Michigan Avenue, now Foothill Boulevard; thence Northwesterly along said Northerly line of Foothill Boulevard, 152.50 feet to the point of beginning. Dated this 19th day of June, 1941.

WILSON Judge of the Superior Court Judge of the Superior Court PLATTED ON INDEX MAP NO. 5/ By L. Willis PLATTED ON CADASTRAL MAP NO. 1868 224 BY Drown 11-14-41 PLATTED ON ASSESSOR'S BOOK NO. 777 BY Atking 1-28 AR CHECKED BY A A MARKAN CROSS REFERENCED BY L. Willis 8-11-44

Recorded in Book 18562 Page 63 Official Records, June 25, 1941. Grantors: Louis Petri and Evelyn Petri Grantee: <u>Housing Authority of the City of Los Angeles.</u> Nature of Conveyance: Warranty Deed. Date of Conveyance: June 14, 1941. Consideration: \$2750.00 Granted for: Description: Lot 19 in Block "X" of the Mount Pleasant Tract.

Lot 19 in Block "X" of the Mount Pleasant Tract, in the City of Los Angeles, as per map recorded in Book 3 Page 89 of Miscellaneous Records in the office of the County Recorder of said County. ALSO that portion of Pecan Street vacated by City of Los Angeles on July. 27, 1903 (Ordinance No. 8485, N.S.) adjoining/Pot 19 on the Southwest

which would be transferred by a conveyance of said Lot 19. Accepted by H<sub>o</sub>using Authority June 17, 1941. Copied by Harmon July 16, 1941; compared by Stephens #38

PLATTED ON INDEX MAP NO. 705 BY L Willis

PLATTED ON CADASTRAL MAP NO. BY

PLATTED ON ASSESSOR'S BOOK NO. 13 BY PWAtking 12-17-4

CHECKED BY H. M. KIMBALL CROSS REFERENCED BY L. Willis 8-11-41

Recorded in Book 18577 Page 19 Official Records, June 25, 1941. Grantors: John E. Novekoff and Annie Novekoff Grantee: <u>Housing Authority of the City of Los Angeles.</u> Nature of Conveyance: Warranty Deed Date of Conveyance: June 11, 1941. Consideration: \$2400.00 Consideration: \$2400.00 Granted for: Lot 4 of Tract No. 4734, in the <sup>C</sup>ity of Los Angeles, as per map recorded in Book 51 Page 26 of Maps in Description: the office of the County Recorder of said County. Accepted by Housing Authority June 17, 1941. Copied by Harmon July 16, 1941; compared by Stephens. #40. 7ºK L. Willis PLATTED ON INDEX MAP NO. BY PLATTED ON CADASTRAL MAP NO. ВΥ PLATTED ON ASSESSOR'S BOOK NO. 13 BY PW. Atkins 12-17-21 L. Willis 8-11-41 H. M. KIMBALL CROSS REFERENCED BY CHECKED BY

295

Recorded in Book 18514 Page 86 Official Records, June 25, 1941. Marius A. Besson Grantor: Grantee: <u>Housing Authority of the City of Los Angeles.</u> Nature of Conveyance: Warranty Deed. Date of Conveyance: June 12, 1941. Granted for: \$3500.00 Consideration: Description: Lot 87 of the Myers Tract, in the City of Los Angeles, County of Los Angeles, State of California, as per map recorded in Book 11 Page 87 of <sup>M</sup>iscellaneous Records in the office of the County Recorder of said County. Accepted by Housing Authority June 17, 1941. Copied by Harmon July 16, 1941; compared by Stephens. #41. 7 05 BY L. Willis -PLATTED ON INDEX MAP NO. PLATTED ON CADASTRAL MAP NO. BY 13 BY PW. Atkins 12-17-41 PLATTED ON ASSESSOR'S BOOK NO. OROSS REFERENCED BY L. Willis 8-11-41 CHECKED BY H. M. KIMBALL Recorded in Book 18530 Page 98 Official Records, June 25, 1941. Grantors: Albert C. Woehlert and Mae Woehlert Grantee: <u>Housing Authority of the City of Los Angeles.</u> Nature of Conveyance: Warranty Deed. Date of Conveyance: June 4, 1941. Consideration: \$2500.00 Granted for: Description: Lot 92 of Myers Tract, as per map recorded in Book 11, Page 87, Miscellaneous Records in the office of the County Recorder of said County. Dusing Authority June 9, 1941. Accepted by Housing Authority Copied by Harmon July 16, 1941; compared by Stephens. #42. 7 º 4 -PLATTED ON INDEX MAP NO. BY L. Willis PLATTED ON CADASTRAL MAP NO. ΒY PLATTED ON ASSESSOR'S BOOK NO. 13 BY PW. Atkins 12-17:41 CROSS REFERENCED BY L Willis 8-11-41 CHECKED BY H. M. KIMBALL Recorded in Book 18433 Page 355 Official Records, June 25, 1941. Grantors: Felipe Diaz and Felisa Diaz Grantee: <u>Housing Authority of the City of Los Angeles</u>. Nature of Conveyance: Warranty Deed. Date of Conveyance: June 13, 1941. \$1250.00 Consideration: Granted for: Lot 15 of the Salt Lake Station Tract, in the City of Los Angeles, as per map recorded in Book 7 Description: Page 157 of Maps in the office of the County Recorder of said County. Accepted by Housing Authority June 17, 1941. Copied by Harmon July 16, 1941; compared by Stephens. #43. 7 º5 BY L. Willis **PLATTED ON** INDEX MAP NO. PLATTED ON CADASTRAL MAP NO. BY PLATTED ON ASSESSOR'S BOOK NO. 13 BY PW: Atkins 12-17-21 CROSS REFERENCED BY L. Willis 8-11-41 CHECKED BY M. M. KIMBALL

Recorded in Book 18516 Page 279 Official Records, June 25, 1941. Grantors: Munia Kalish and Ethel Kalish Grantee: Housing Authority of the City of Los Angeles. Nature of Conveyance: Warranty Deed Date of Conveyance: June 13, 1941. \$3350.00 Consideration: Granted for: Lot 7 in Block"A" of the Clement Tract, in the City of Los Angeles, as pe map recorded in <sup>B</sup>ook 17 Page 41 of Miscellaneous <sup>R</sup>ecords in the office of the County Recorder of said <sup>C</sup>ounty. Description: Accepted by Housing Authority June 17, 1941. Copied by Harmon July 16, 1941; compared by Stephens. #44 70K BY L. Willis PLATTED ON INDEX MAP NO. PLATTED ON CADASTRAL MAP NO. RY PLATTED ON ASSESSOR'S BOOK NO. BY PW. Atkins 12-17-41 13

CHECKED BY H KIMBALL CROSS REFERENCED BY L Willis 8.11-41

Recorded in Book 18503 Page 273 Official Records, June 25, 1941. Grantor: Francesco Dilermo Grantee: <u>Housing Authority of the City of Los Angeles.</u> Nature of Conveyance: Warranty Deed. Date of Conveyance: June 12, 1941. Consideration: \$7500.00 Granted for: Description:: Lots 31 and 38 of Myer's Tract, in the City of Los Angeles, as per map recorded in Book 11 Page 87 of Miscellaneous Records in the office of the County Recorder of said County.

County Recorder of said County. Accepted by Housing Authority June 17, 1941. Copied by Harmon July 16, 1941; compared by Stephens. #45

PLATTED ON INDEX MAP NO. 7° BY L. Willie

PLATTED ON CADASTRAL MAP NO.

PLATTED ON ASSESSOR'S BOOK NO. 13 BY PWAtkins 12-17-1

BY

CHECKED BY M. M. KIMBALL ' CROSS REFERENCED BY L. Willis 8-11-41

Recorded in Book 18516 Page 286 Official Records, June 26, 1941. Grantors: Dan S. Busche and Lola Busche; Frank S. Gochenour and Jessie F. Gochenour. Grantee: Housing Authority of the City of Los Angeles Nature of Conveyance: Warranty Deed. Date of Conveyance: June 11, 1941. Consideration: \$32,500.00 Granted for: Description: Lots 42 and 43 of the Leonis Tract, in the City of Los Angeles, as per map recorded in Book 824 Pages 123 to 126 of Deeds in the office of the County Recorder of said County. Accepted by Housing Authority June 20, 1941. Copied by Harmon July 17, 1941; compared by Stephens. #17

7 05 L. Willis -PLATTED ON INDEX MAP NO. BY BY PLATTED ON CADASTRAL MAP NO. PLATTED ON ASSESSOR'S BOOK NO. 13 BY PW. Atkins 12-17-41 CROSS REFERENCED BY L. Willis 8-11-41 CHECKED BY N. M. KIMBALL Recorded in Book 18442 Page 375 Official Records, June 26, 1941 Gilbert Van Vranken and Rose Van Vranken. Grantors: Grantee: Housing Authority of the City of Los Angeles. Nature of Conveyance: Warranty Deed. Date of Conveyance: June 17, 1941. \$3700.00 Consideration: Granted for: Description: Lot 22 of the Salt Lake Station Tract, as per map recorded in Book 7 Page 157 of Maps in the office of the County Recorder of said County. Accepted by Housing Authority June 20, 1941. Copied by Harmon July 17, 1941; compared by Stephens. #18. BY L. Willis 70K -PLATTED ON INDEX MAP NO. PLATTED ON CADASTRAL MAP NO. BY 13 BY PWAtkins 12-17-1 PLATTED ON ASSESSOR'S BOOK NO. CROSS REFERENCED BY L. Willie 8-11-41 CHECKED BY H. M. KIMBALL Recorded in Book 18473 Page 379 Official Records, June 26, 1941. Grantors: Joseph M. Andary and Tala J. M. Andary. Grantee: Housing Authority of the City of Los Angeles. Nature of Conveyance: Warranty Deed. Date of Conveyance: June 20, 1941. \$2580.00 Consideration: Granted for: That portion of the Myers Tract, in the City of Los Angeles, as per map recorded in Book 11 Page 87 of Miscellaneous Records in the office of the Description: County Recorder of said County, bounded as follows: Beginning at a point in the Easterly line of Mis-sion Road, formerly Anderson Street, at the Southwest corner of Lot 99 of said Tract; thence South along the Easterly line of Mission Road, 61 feet, more or less, to the Southerly line of said Myers Tract; thence Easterly along said Southerly line of its intersection with the Easterly line of said Lot 99 produced Southerly; thence Northerly along said line as produced to the Southeast corner of said Lot 99; thence Westerly along the Southerly line of said Lot 99, 150 feet, more or less, to the place of beginning. EXCEPT therefrom so much of said land as lies within the limits of Kearney (formerly Shenandorph) Street lies within the limits of Kearney (formerly Shenandoah) Street. Accepted by Housing Authority June 23, 1941. Copied by Harmon July 17, 1941; compared by Stephens. #19 L.WILLIS 79K ΒY PLATTED ON INDEX MAP NO. PLATTED ON CADASTRAL MAP NO. BY

13 BY PW. Atkins 12-17-41

E-47

PLATTED ON ASSESSOR'S BOOK NO.

CHECKED BY M. M. KIMBALL CROSS REFERENCED BY L. Willis 8-11-41

Recorded in Book 18538 Page 131 Official Records, June 26, 1941. Grantors: John A. Volkoff, Anna E. Volkoff, Anna Volkoff. Grantee: <u>Housing Authority of the City of Los Angeles.</u> Nature of Conveyance: Warranty Deed. Date of Conveyance: June 17, 1941. Consideration: \$2400.00 Granted for: Lot 1 of H. J. Wodlacott's First Street Tract, in the City of Los Angeles, as per map recorded in Book 55 Page 17 of Miscellaneous Records in the office of the County Recorder of said County. **Pescription:** Accepted by Housing Authority June 20, 1941. Copied by Harmon July 17, 1941; compared by Stephens. #20 TOK BY L. Willis PLATTED ON INDEX MAP NO. PLATTED ON CADASTRAL MAP NO. ΒY 13 BY PW/Atting 12-17-11 PLATTED ON ASSESSOR'S BOOK NO. CROSS REFERENCED BY L. Willis 8-11-41 CHECKED BY K. M. KIMBALL Recorded in Book 18527 Page 206 Official Records, June 26, 1941. Grantor: Ruth A. Smith State of California Grantee: C.S.B 1254-1 Nature of Conveyance: Grant Deed Date of Conveyance: Feb. 6, 1941. Consideration: \$1.00 Granted for: <u>Public Highway</u> Description: A strip of land 20 feet wide, being the Easterly 20 feet of Lots 48 and 49 in Block F of Tract No. 6419 per map recorded in Book 70 at page 80 of Maps in the office of the Recorder of said Los Angeles County. Accepted by State of California June 19, 1941. Copied by Harmon July 17, 1941; compared by Stephens. #972. BY Green. 1. 6. 42 33 33 PLATTED ON INDEX MAP NO. BY PLATTED ON CADASTRAL MAP NO. PLATTED ON ASSESSOR'S BOOK NO. 387 BYKimbal 1-21-42 CROSS REFERENCED BY L. Willie 8-11-41 CHECKED BY H. M. KIMBALL Recorded in Book 18532 Page 100 Official Records, June 27, 1941. Grantors: Theodore W. Brown and Lydia M. Brown. Grantee: <u>Housing Authority of the City of Los Angeles</u>. Nature of Conveyance: Warranty Deed Date of Conveyance: June 19, 1941. Consideration: \$6325.00 Granted for: Lots 14, 15, 16, 30 and 31 in <sup>B</sup>lock "E" of <sup>F</sup>urlong Home Tract, in the <sup>C</sup>ity of Los Angeles, as per map recorded in <sup>B</sup>ook 6 Page 116 of <sup>M</sup>aps in the office Description: of the County Recorder of said County. Accepted by Housing Authority June 20, 1941. Copied by Harmon July 18, 1941; compared by Stephens. # 2 7 or ·L. Willis BY PLATTED ON INDEX MAP NO. BY DeLancey 8.18-41 PLATTED ON CADASTRAL MAP NO. 108 B 213 PLATTED ON ASSESSOR'S BOOK NO. 251 BY L. Willis 8-11-41 CHECKED BY CROSS REFERENCED BY E-47 E-47

Recorded in Book 18501 Page 210 Official Records, June 27, 1941 Grantor: Mamie James Grantee: Housing Authority of the City of Los Angeles. Nature of Conveyance: Warranty Deed Date of Conveyance: June 19, 1941. Consideration: \$4,000. Granted for: Lots 6 and 7 in Block "G" of Furlong Home Tract, in the City of Los Angeles, as per map recorded in Book 6 Page 116 of Maps in the office of the County Recorder of said County; ALSO the West Description: one-half of Holmes Avenue adjoining said land on the East. Accepted by Housing Authority June 20, 1941, Copied by Harmon July 18, 1941; compared by Stephens. #3. 7ex BY L. Willis PLATTED ON INDEX MAP NO. PLATTED ON CADASTRAL MAP NO. 108 8 213 BY DeLoncey 8-18-41 PLATTED ON ASSESSOR'S BOOK NO. BY CROSS REFERENCED BY L. Willis 8-11-41 CHECKED BY Recorded in Book 18563 Page 69 Official Records, June 27, 1941. Grantors: Constance M. Penilla and Hortense M. Johnson. Grantee: <u>Housing Authority of the City of Los Angeles.</u> Nature of Conveyance: Warranty Deed. Date of Conveyance: May 21, 1941. Consideration: \$1,200.00 Granted for: Lot 80 of the Myers Tract, as per map recorded in Description: Book 11, Pages 65 to 87, inclusive, of Miscellaneous Records in the office of the County Recorder of said County. Accepted by Housing Authority May 29, 1941. Copied by Harmon July 18, 1941; compared by Stephens. #4. PLATTED ON INDEX MAP NO. 700 BY L Willis BY PLATTED ON CADASTRAL MAP NO. 13 BY PW. Atkins 12-17-41 PLATTED ON ASSESSOR'S BOOK NO. K. M. KIMBALL CROSS REFERENCED BY L WILLIS 8-11-41 CHECKED BY Recorded in Book 18530 Page 117 Official Records, June 27, 1941 Grantor: Hannah Anderson Housing Authority of the City of Los Angeles Grantee: Nature of Conveyance: Warranty Deed. Date of Conveyance: June 16, 1941. Consideration: \$3600. Granted for: Lots 27 and 28 in Block "L" of the Furlong Home Tract, in the City of Los Angeles, as per map re-corded in Book 6 Page 116 of Maps in the office of the County Recorder of said County. Description: Accepted by Housing Authority June 20, 1941. Copied by Harmon July 18, 1941; compared by Stephens. #6. BY L. Willis 725 PLATTED ON INDEX MAP NO. BY De Loncey 8-18-41 108 B 2/3 PLATTED ON CADASTRAL MAP NO. PLATTED ON ASSESSOR'S BOOK NO. BY CHECKED BY CROSS REFERENCED BY L Willie 8-H-4/