Recorded in Book 34765, page 192, Official Records, Nov. 9, 1950 Grantor: Huntington Land and Improvement Company Grantor: Huntington Land and Improvement Compa Grantee: <u>State of California</u> Nature of Conveyance: Grant Deed (Corporation) Date of Conveyance: September 25, 1950 Consideration: C.S.B-1690-1 (Public Purposes) Lots 1, 2 and 3 of Tract No. 11889, as per map recorded in Book 230 at Pages 5 and 6, of Maps, in Granted for: Description: the office of the County Recorder of said County. Accepted by the State of California October 31, 1950 #3614 Copied by McWatters Dec. 29, 1950; Compared by Hostetler. BY DUTCH 5-7-51 8 PLATTED ON INDEX MAP NO. Ċ PLATTED ON CADASTRAL MAP NO. BY BY PLATTED ON ASSESSOR'S BOOK NO. 199-2 CROSS REFERENCED BY Donegan 3-2-51 CHECKED BY Recorded in Book 34765, page 176, Official Records, Nov. 9, 1950 Grantor: Joel B. Barbee and Gertrude R. Barbee, hus. & wife. State of California Grantee: Nature of Conveyance: Grant Deed Date of Conveyance: September 19, 1950 Consideration: Granted for: (Public Purposes) Description: Lot 18 of the Kenoak Tract, as shown on map recorded in Book 13, page 2, of Maps, in the office of the County Recorder of said County. Accepted by the State of California October 31, 1950 #3616 Copied by McWatters Dec. 29, 1950; Compared by Hostetler. PLATTED ON INDEX MAP NO. 49 49 BY Danvers 5-8-51 PLATTED ON CADASTRAL MAP NO. BY PLATTED ON ASSESSOR'S BOOK NO. 34 3-1 BY CHECKED BY CROSS REFERENCED BY Donegan 6-21-51 Recorded in Book 34768, page 135, Official Records, Nov. 9, 1950 Grantor: George E. Nolte and Ed Lee Nolte, hus. & wife. Grantee: State of California Nature of Conveyance: Grant Deed Date of Conveyance: October 20, 1950 Consideration: (Public Purposes) That portion of Lot 5 in Block "A" of Ganesha Park Tract, as shown on map recorded in Book 14, pages 75 and 75 of Maps, in the office of the County Recorder Granted for: Description: of said County, described as follows: Beginning at a point in the northwesterly line of said lot, distant Northeasterly thereon, 10 feet from the most westerly corner of said lot; thence Southeasterly along the northeasterly line of the land described in deed to William F. Johnson, et ux., recorded in Book 13145, page 244, of Official Records, in the office of said County

E-104

Recorder, approximately 87 feet to the northwesterly line of the land described in deed to Frank J. Robertson, recorded in Book 11696, page 38, of said Official Records, thence along said northwest line, North 48° 48' East approximately 44 feet to the east line of said Lot 5; thence Northerly along said east line, 105.13 feet to the most northerly corner of said lot thence Westerly along Huntington Boulevard, 90 feet to the point of beginning. Accepted by the State of California October 31, 1950.

#3615 Copied by McWatters Dec. 29, 1950; Comparred by Hostetler.

PLATTED ON INDEX MAP NO.4949 BY Danvers 5-8-51PLATTED ON CADASTRAL MAP NO.BYPLATTED ON ASSESSOR'S BOOK NO.340-2BY

CHECKED BY CROSS REFERENCED BY Donegan 6-21-51

Recorded in Book 34768, page 180, Official Records, Nov. 9, 1950 Grantor: Grover C. Wade and Georgia C. Wade, hus. and wife. Grantee: <u>State of California</u> Nature of Conveyance: Easement Date of Conveyance: September 8, 1950 B-1422-2 Consideration: Granted for: (<u>Highway Purposes</u>) Description: That portion of the W. 1/2 of the S. E. 1/4 of Sect

Granted for: (Highway Purposes) Description: That portion of the W. 1/2 of the S. E. 1/4 of Section 19 T. S N., R. 15 W., S. B.B. & M., included within a strip of land 100 feet wide, lying 50 feet on each side of the following described center line:

Beginning at a point on the Southerly line of said Section 19, distant thereon, S. 89° 19' 35" W., 291.16 feet from a standard County Surveyor's Monument marking the southeast corner of said Section 19, as shown on County Surveyor's Map No. B-1422, on file in the office of the County Surveyor of said County; said point being the center line of Lancaster Road, as shown on said Map No. B-1422; thence along said center line, the following courses, curves and distances; N. 85° 56' 50" W., a distance of 1908.70 feet; thence Westerly along a curve concave Northerly, tangent to last described course and having a radius of 1000 feet; thence tangent to said curve, N. 66° 56' 30" W., a distance of 117.41 feet; thence Westerly along a curve concave Southerly, tangent to last described course, and having a radius of 1200 feet; through an angle of 10° 20", an arc distance of 331.71 feet; thence tangent to said curve, N. 66° 56' 30" W., a distance of 117.41 feet; thence Westerly along a curve concave Southerly, tangent to last described course, and having a radius of 1200 feet; through an angle of 10° 22' 17", an arc distance of 28.72 feet to a point on the Westerly line of said S.E. 1/4 of Section 19, distant thereon, N. 0° 05' 50" W., 296.94 feet from a county surveyor's Monument marking the Southwest corner of said S.E. 1/4 of Section 19.

Accepted by the State of California October 31, 1950 #3617 Copied by McWatters Jan. 2, 1951; Compared by Hostetler.

PLATTED ON INDEX MAP NO.72BYPLATTED ON CADASTRAL MAP NO.BYPLATTED ON ASSESSOR'S BOOK NO.352BYCHECKED BYCHECKED BY

CHECKED BY

CROSS REFERENCED BY GARCIA 1-20-52

Recorded in Book 34768, page 162, Official Records, Nov. 9, 1950 Grantor: Jessie Irene Strawser, as guardian of the estate of Edward Carson Beall, a minor. Grantee: <u>State of California</u> Nature of Conveyance: Grant Deed (Individual) Consideration: C.S. B-1979 Sheet 1 (Public Purposes)-Lot 6 in Block "E" of Tract No. 10643, as shown on map Granted for: Description: recorded in Book 166, page 1 to 3 inclusive, of Maps, in the office of the County Recorder of said County. This deed is made pursuant to order of court confirming sale and authorizing conveyance of said property made in the matter of the Estate of said Minor, in Case No. LB P-21214, in the Superior Court of the State of California, in and for the County of Los Angeles, dated on October 4, 1950, to which reference is hereby made. Accepted by the State of California October 23, 1950. #3618 Copied by McWatters Jan. 2, 1950, Compared by Hostetler. о.к. 30 BY Donegan PLATTED ON INDEX MAP NO. PLATTED ON CADASTRAL MAP NO. BY PLATTED ON ASSESSOR'S BOOK NO. 732 BY CROSS REFERENCED BY Donegan 2-28-51 CHECKED BY Recorded in Book 34780, page 179, Official Records, Nov. 10, 1950 Grantor: Security-FirstNational Bank of Los Angeles, as Trustee with power to sell and convey under the trust created by the Will of Isaac Jacob Weinreich, deceased. Grantee: <u>State of California</u> Nature of Conveyance: Grant Deed Date of Conveyance: February 23, 1950 Consideration: Granted for: (<u>Accepted for public street purposes</u>) Description: The Easterly 50 feet of Lot 40 of the Hollywood Boulevard Tract, as per map recorded in Book 2, Page 83, of Maps, in the office of the County Recorder of said County. Accepted by State of California, Sept. 13, 1950. #3797 Copied by Hostetler, Jan. 4, 1951; compared by McWatters. 40 BY Donegan PLATTED ON INDEX MAP NO. BY PLATTED ON CADASTRAL MAP NO. PLATTED ON ASSESSOR'S BOOK NO. 235 BY CHECKED BY CROSS REFERENCED BY Donegan 2-28-51 Recorded in Book 34780, page 205, Official Records, Nov. 10, 1950 Grantors: Frank F. Rasche and Mary Viola Rasche, husband and wife Grantee: <u>State of California</u> Nature of Conveyance: Grant Deed Date of Conveyance: February 20, 1950 Consideration: Granted for: (Accepted for public purposes) Description: The Easterly 50 feet of Lot 40 of the Hollywood Boulevard Tract, as per map recorded in Book 2, Page 83, of Maps, in the office of the County Recorder of said County. Accepted by State of California, Sept. 13, 1950. #3798 Copied by Hostetler, Jan. 41, 1951; compared by McWatters. TLATTED ON CADASTRAL MAP NO. PLATTED ON CADASTRAL MAP NO. BY PLATTED ON ASSESSOR'S BOOK NO. 295 ΒY CROSS REFERENCED Donegan 2-28-51 E-104 CHECKED BY BY

Recorded in Book 34778, Page 178, Official Records, Nov. 10, 1950 Grantor: L. Hortense Lear, a single woman 2 Grantee: <u>State of California</u> Nature of Conveyance: Grant Deed E Date of Conveyance: Sept. 22, 1950 Consideration: Granted for: <u>(Accepted for public purposes</u>) Description: Lots 9 and 10 of Tract No.7020 as per map recorded in Book 75, Page 90, of Maps, im the office of the County Recorder of said County. EXCEPTING therefrom the north 38 feet and ALSO EXCEPTING the South 110 feet of said Lots 9 and 10. Accepted by State of California, Oct. 31, 1950. #3801 Copied by Hostetler, Jan. 4, 1951; compared by McWatters. BY DUTCH 5-7-51 8 PLATTED ON INDEX MAP NO. PLATTED ON CADASTRAL MAP NO. BY PLATTED ON ASSESSOR'S BOOK NO. 450-1 BY CHECKED BY CROSS REFERENCED BY Donegan 3-2-51 Recorded in Book 34778, page 197, Official Records, Nov. 10, 1950. Grantors: George B. Tewes, Alfred Whittaker, and James F. Raymond, as successor trustees to Elwin P.Norberg, Howard D. Taylor, and Osman H.Cady, as trustees of Los Angeles Commandery No. 9, Knights Templar, and their Successors in trust, a fraternal organization. Grantee: <u>State of California</u> Nature of Conveyance: Grant Deed Date of Conveyance: August 4, 1950 Consideration: Granted for: <u>(Accepted for public purposes)</u> Description: Lot "A" of Tract No.8370 as per map recorded in Book 87, Pages 31 and 32 of Maps, in the office of the County Recorder of said County. Accepted by State of California, Oct. 3, 1950. #3802 Copied by Hostetler, Jan. 4, 1951; compared by McWatters. PLATTED ON INDEX MAP NO. . 9 BY Donegan PLATTED ON CADASTRAL MAP NO. BY PLATTED ON ASSESSOR'S BOOK NO. BY 28 CHECKED BY CROSS REFERENCED BY Donegan 2-28-51 Recorded in Book 34778, Page 158, Official Records, Nov. 10, 1950 Grantors: Mayme L. Nettleship, also known as Mamie Nettleship, and Clement D. Nettleship, wife and husbana. Grantee: <u>State of California</u> Nature of Conveyance: Grant Deed Date of Conveyance: Sept. 14, 1950. Consideration: Granted for: (Accepted for public purposes) Description: The Westerly 36 feet of the Southerly 74.25 feet of Lot 14 of Merriam, Marsh and Gardner's Subdivision of a part of Lot 1 in Block 36 of Hancock's Survey, as per map recorded in Book 5, page 429, of Miscellaneous Records of said County. Acc't.by State of Calif., 10-17-50 #3804-Gopied by Hostetler, Jan.4, 1951; compared by MoWatters PLATTED ON INDEX MAP NO. PLATTED ON CADASTRAL MAP NO. FILMER ON ASSESSOR IS ROOK NO. 30 BY

4

-104 PLATTED ON ASSESSOR'S BOOK NO 30 BY CHECKED BY CROSS REFERENCED BY Donegan 2-28-51 Recorded in Book 34778, Page 161, Official Records, Nov. 10, 1950 Grantor: Evelyn L. Zimmerman, wife of Max B.Zimmerman Grantee: State of California Nature of Conveyance: Quitclaim Deed Date of Conveyance: October 12, 1950

Consideration:

Granted for: (Accepted for public purposes) Description: The westerly 36 feet of the southerly 74 1/4 feet of Lot 14 of Merriam, Marsh and Gardner's Subdivision of Accepted by State of California, Oct. 18, 1951; compared by McWatters.

O.K. 9 BY Donegan PLATTED ON INDEX MAP NO.

PLATTED ON CADASTRAL MAP NO. BY

PLATTED ON ASSESSOR'S BOOK NO. 30 BY

CHECKED BY CROSS REFERENCED BY Donegan 2-28-51

Recorded in Book 34790, page 38, Official Records, Nov. 13, 1950 Grantor: Biagio Cipriani and Elisa Cipriani, hus. & wife. State of California Grantee: Nature of Conveyance: Grant Deed Date of Conveyance: September 20, 1950 Consideration:

Granted for: (Accepted **for** public purposes) Description: That portion of Lot 4 of the 576.50 acre tract, known as W. R. Rowland Tract, as per map recorded in Book 42, page 45 of Miscellaneous Records, in the office of the

County Recorder of said County, described as follows: Beginning at a point in the center line of Arroyo Drive as shown on map in Case No. 269877, Superior Court of said County, distant N. 89° 19: 40" W., 446.32 feet from its intersection with the center line of Vincent Avenue, 66 feet wide, said point being in the southerly prolongation of the westerly line of the land described in deed to prolongation of the westerly line of the land described in deed to Phyllis Dolores Randall recorded August 10, 1940, am Instrument No. 585 in Book 17680 at Page 380 of Official Records, in the office of said County Recorder; thence along said prolongation and said westerly line, N. 40 24, 50" E., 118.06 feet to the northwesterly corner of the land described in the deed to the State of California, recorded April 9, 1943 as Instrument No. 766 in Book 19944 at Page 154 of said Official Records, being the TRUE POINT OF BEGINNING: thence continuing along said westerly line, N. 40 24, 50" E., 227.95 feet; thence S. 890 54, 10" E., 170.07 feet; thence S. 40 24, 50" W., 183.50 feet to the northerly line of the land described in said deed to the State of California; thence along said northerly line, S. 73° 38, 20" W., 77.50 feet to the beginning of a curve therein concave Northerly and having a radius of 779 feet; thence Westerly along said curve, through an angle of 7° 28, 36", an arc distance of 101.65 feet to the state of California October 23, 1950. #3298 Copied by McWatters Jan. 4, 1951; Compared by Hostetler.

47 BŶ 47 Fensler 4-30-51 PLATTED ON INDEX MAP NO.

PLATTED ON CADASTRAL MAP NO.

PLATTED ON ASSESSOR'S BOOK NO. 876

CHECKED BY

CROSS REFERENCED BY Donegan 3-7-51

BY

BY

3

Recorded in Book 34790, page 44, Official Records, Nov. 13, 1950 Grantor: Pauline M. Bangs, a married woman and Thomas E. Hurley, a single man, mother and son, as J/T. Grantee: <u>State of California</u> Nature of Conveyance: Grant Deed Date of Conveyance: June 16, 1950 Consideration: Granted for: (Accepted for Public Purposes) That portion of Lot 1 of Tract No. 3747, as shown on map recorded in Book 40, at page 95 of Maps in the Office of the County Recorder of said County descri-bed as follows: Description: A strip of land 10 feet wide, being the easterly 10 feet of the westerly 25 feet measured at right angles from the westerly line of said lot, of the southerly 60 feet, of the northerly 100 feet, front and rear, of said lot. Accepted by the state July 5th, 1950. #3300 Copied by McWatters Jan. 4, 1951; Compared by Hostetler. 44 44 BY Parsons 3/2/5 PLATTED ON INDEX MAP NO. BY PLATTED ON CADASTRAL MAP NO. ΒY 65 PLATTED ON ASSESSOR'S BOOK NO. CROSS REFERENCED BY Donegan 3-12-51 CHECKED BY Recorded in Book 34801, pge 75, Official Records, Nov. 14, 1950 Entered in Judgment Book 2211, page 356, November 10, 1950 STATE OF CALIFORNIA; acting by and through the State Public No. 563511 Works Board, Plaintiff FINAL ORDER AND DECREE OF vs. LLOYD CORPORATION, a corporation CONDEMNATION AS TO et al., PARCELS 2 and 3. Defendants.

IT IS NOW ORDERED; ADJUDGED AND DECREED that the fee simple title to Parcels 2 and 3, hereinafter described, for the public purpose described in the complaint of plaintiff heretofore filed in the above entitled proceeding, be and the same is finally condemned for the public use and purpose set forth in said complaint, and the plaintiff, the State of California, is hereby declared to be the sole owner of the real property hereinafter described:

That the public purpose for which the fee simple title as to said property hereinhefore referred to and hereinafter described is required is for use as a site for an office building of the Department of Motor Vehicles.

The property hereinabove referred to is all that certain real property, referred to in the complaint herein as Parcels 2 and 3, situate, lying and being in the City of Los Angeles, County of Los Angeles, State of California, particularly described as follows, to wit:

PARCEL 2: That portion of lots 15 and 20 of the Amended Map of the E. E. Thomas Home Tract, in the city of Los Angeles, county of Los Angeles, State of California, as per map recorded in book 59 page 75 of Miscellaneous Records, in the office of the county recorder of said county, described as follows: Beginning at a point in the east line of Hope Street, distant thereon 48.09 feet southerly of the southwest corner of lot 6 of the E.E. Thomas Home Tract No. 2, as per map recorded in book 9 page 121 of Maps, in the office of the county recorder of said county; thence easterly parallel with the south line of lot 14 of said first mentioned tract, 159.32 feet; thence southerly parallel with the west line of said lot 15, 16.68 feet, more or less, to the north line of the land conveyed to the Southern Pacific Railroad Company, by deed recorded in book 1312 page 132 of deed records; thence westerly along said north line to the most easterly corner of the lot conveyed to N. J. Witmer, by deed recorded in book 1899 page 266 of said Deed Records; thence westerly along the north line of said land conveyed to said Witmer to the easterly line of Hope Street; thence northerly along the easterly line of Hope Street; thence northerly along the easterly line of Hope Street; more or less, to the point of beginning. EXCEPT therefrom the northeast 16.68 feet thereof. PARCEL 3: The northeast 16.68 feet of that portion of lots 15 and 20 of the Amended Map of the E. E. Thomas Home Tract, in the City

PARCEL 3: The northeast 16.68 feet of that portion of lots 15 and 20 of the Amended Map of the E. E. Thomas Home Tract, in the City of Los Angeles, county of Los Angeles, State of California, as per map recorded in book 59 page 75 of Miscellaneous Records, in the office of the county recorder of said county, described as follows:

Beginning at a point in the east line of Hope Street distant thereon 45.09 feet southerly of the southwest corner of Lot 6 of the E. E. Thomas Home Tract No. 2, as per map recorded in book 9 page 121 of Maps, in the office of the county recorder of said county; thence easterly parallel with the south line of lot 14 of said first mentioned tract, 159.32 feet; thence southerly parallel with the west line of said lot 15, 16.68 feet more or less, to the north line of the land conveyed to the Southern Pacific Railroad Company, by deed recorded in book 1312 page 132 of Deed Records; thence westerly along said north line to the most easterly corner of the lot conveyed to N. J. Witmer, by deed recorded in book 1899 page 266 of said Deed Records; thence westerly along the north line of said land conveyed to said Witmer to the easterly line of Hope Street; thence northerly along the easterly line of Hope Street, 50.07 feet, more or less; to the point of beginning. Conditions not copied, pertains to Improvements, etc. IT IS FURTHER ORDERED; ADJUDGED AND DECREED that upon filing a copy of this final order of condemnation with the County Recorder of the County of Los Angeles, State of California, the fee simple title

County of Los Angeles, State of California, the fee simple title to the property hereinbefore **des**cribed shall vest in the State of California, plaintiff above named, its successors and assigns. Done this 8th. day of November, 1950.

-	C. L. KENCAID
#2706 Copied by McWatters Jan. 5	Judge of the Superior Court , 1951; Compared by Hostetler.
PLATTED ON INDEX MAP NO. 9	BY
PLATTED ON CADASTRAL MAP NO.	BY
PLATTED ON ASSESSOR'S BOOK NO.	33 BY
CHECKED BY CROSS RE	FERENCED BY Garcia 1-25-54

Recorded in Book 34501, page 80, Official Records, Nov. 14, 1950 Entered in Judgment Book 2211, page 61, November 9, 1950 THE STATE OF CALIFORNIA, acting

by and through Works Board,	the State Publ	ic }	NO. 565171
- ·	Plaintiff,		FINAL ORDER AND DECREE OF
FOUCE AMUSEMENT corporation, et		a)	<u>CONDEMNATION AS TO</u> PARCEL S PARCEL 9; partial
			F.M. 12013-1

IT IS NOW ORDERED; ADJUDGED AND DECREED that the fee simple title to Parcel No. 8 and Parcel No. 9, hereinafter described, for the public purpose described in the complaint of plaintiff heretofore filed in the above entitled proceeding, be and the same is finally condemned for the public use and purpose set forth in said complaint and the plaintiff, the State of California, is hereby declared to be the sole owner of the real property hereinafter described;

That the public purpose for which the fee simple title as to said property hereinbefore referred to and hereinafter described is required is for use as a site for the construction of a State office building in furtherance of the postwar building program. The property hereinabove referred to is all that certain real

The property hereinabove referred to is all that certain real property, referred to in the complaint herein as Parcel 8 and Parcel 9, situate, lying and being in the City of Los Angeles, Sounty of Los Angeles, State of California, particularly described as follows, to wit:

PARCEL 5: Subdivision 3 and that portion of Subdivision 1 of lot 4, in block 2 1/2 of Ord's Survey, in the city of Los Angeles, county of Los Angeles, State of California, as shown on the map made a part of and recorded with the agreement and deed in partition recorded in book 792 page 131 of Deeds, lying northeasterly of the center line of the northerly wall of the 3-story brick building erected in 1895, as said center line is described in the deed and agreement between University of Southern California and Flora Howes Farwell, recorded February 15, 1910 in book 4021 page 215 of Deeds.

agreement between University of Southern California and Flora Howes Farwell, recorded February 15, 1910 in book 4021 page 215 of Deeds. <u>PARCEL 9:</u> Subdivision 4 of lot 4 in block 2 1/2 of Ord's Survey, in the city of Los Angeles, county of Los Angeles, State of California, as shown on the map made a part of and recorded with the agreement and deed in partition recorded in book 792 page 131 of Deeds.

IT IS FURTHER ORDERED, ADJUDGED AND DECREED that the plaintiff shall take title to the above described real property subject to the first installment of city and county taxes for the year 1950-1951.

IT IS FURTHER ORDERED, ADJUDGED AND DECREED that upon filing a copy of this final order of condemnation with the County Recorder of the County of Los Angeles, State of California, the fee simple title to the property hereinbefore described shall vest in the State of California, plaintiff above named; its successors and assigns.

Done this 6th. day of November 1950.

-	C.L. KINCAID					
# 2707 Copied by McWatters Jan.	Judge of 5, 1951;	the Superior Court Compared by Hostetler.				
PLATTED ON INDEX MAP NO. 9		ВХ				
PLATTED ON CADASTRAL MAP NO.		BY				
PLATTED ON ASSESSOR'S BOOK NO.	22	Вұ				
CHECKED BY CROSS REF.	ERENCED	BY Garcia 1-15-54				

Recorded in Book 34816, page 292, Official Records, Nov. 15, 1950 Grantors: Burnett S. Miller and Susan L.Miller, dealing with our

separate property State of California Grantee:

Nature of Conveyance: Grant Deed Date of Conveyance: August 25, 1950 Consideration

Granted for: (Accepted for public purposes)

Description: Lot 15 of Tract No. 1992, as per map recorded in Book 21, Page 96, of Maps, in the office of the County Recorder of said County. EXCEPTING therefrom that portion described as follows: Beginning at the Southwest corner

of said Lot 15; thence East along the south line there-of 108 feet to the southeast corner of said lot; thence north along the easterly line of said lot, 25.85 feet; thence Westerly parallel with the south line of said lot to a point in the westerly line of said lot; thence Southwesterly along said westerly line to the point of beginning.

ALSO EXCEPTING from said lot, the northerly 15 feet thereof, measured at right angles to the northerly line of said lot. Accepted by State of California, Oct. 25, 1950. #4170 Copied by Hostetler, Jan. 15, 1951; compared by McWatters.

-PLATTED ON INDEX MAP NO.

PLATTED ON CADASTRAL MAP NO. BY

PLATTED ON ASSESSOR'S BOOK NO. - 930 BY

CHECKED BY

BY Donegan 2-28-51 CROSS REFERENCED

о.к. 40 ВҮ Donegan

Recorded in Book 34816, page 290, Official Records, Nov. 15, 1950 Grantors: A. Earl Allcock and Florence M. Allcock, husband & wife State of California Grantee: Nature of Conveyance: Grant Deed R - 2-4 Date of Conveyance: October 6, 1950

Consideration:

Granted for: (<u>Accepted for public purposes</u>) Description: <u>PARCEL 1:</u> Lot 31 of Tract No. 9423, as per map recorded in Book 133, Pages 30 to 33 inclusive of Maps, in the office of the County Recorder of said County.

Except the southwesterly 70 feet measured at right angles to the southwesterly line thereof. <u>PARCEL 2:</u> Lots 32 and 33 of Tract No. 9423, as per map recorded in Book 133, Pages 30 to 33 inclusive of Maps, in the office of the County Recorder of said County. Except the southwesterly 50 feet measured at right angles to the

southwesterly line thereof. Accepted by State of California, Oct. 31, 1950; compared by McWatters. #4171 Copied by Hostetler, Jan. 15, 1951; compared by McWatters.

PLATTED ON INDEX MAP NO. ΒY 62°K PLATTED ON CADASTRAL MAP NO. BY PLATTED ON ASSESSOR'S BOOK NO. 104 BY CHECKED BY CROSS REFERENCED BY Donegan 3-8-5/ 9

10 Recorded in Book 34816, Page 322, Official Records, Nov. 15, 1950 Grantors: Harry L. Killingsworth and Georgia B.Killingsworth, H.& W. Grantee: <u>State of California</u> Nature of Conveyance: Grant Deed B-1096-3 Date of Conveyance: Sept. 26, 1950 Consideration: Granted for: (Accepted for public purposes) Description: Lot 34 of Tract No. 4704 as per map recorded in Book 50 Page 45 of Maps in the office of the County Recorder of said County. Accepted by State of California, Nov. 1, 1950 #4172 Copied by Hostetler, Jan. 15, 1951; compared by McWatters. 8 8 PLATTED ON INDEX MAP NO. BY DUTCH 5-7-51 PLATTED ON CADASTRAL MAP NO. BY PLATTED ON ASSESSOR'S BOOK NO. 430-1 BY CROSS REFERENCED BY Donegan 3-7-51 CHECKED BY Recorded in Book 34816, page 318, Official Records, Nov. 15, 1950 Grantors: Cecil F.Hury and Prudence S. Hury, husband and wife Grantee: <u>State of California</u> Nature of Conveyance: Grant Deed Date of Conveyance: October 9, 1950 Consideration: 49 PLATTED ON INDEX MAP NO. 49 BY Danvers 5-8-51 PLATTED ON CADASTRAL MAP NO. BY PLATTED ON ASSESSOR'S BOOK NO. 340-2 BY CHECKED BY CROSS REFERENCED BY Donegan 6-21-51 Recorded in Book 34816, page 320, Official Records, Nov. 15, 1950 Grantor: Fay Colby, a single woman Grantee: <u>State of California</u> Nature of Conveyance: Grant Deed Date of Conveyance: October 5, 1950 Consideration: Granted for: (Accepted for public purposes) Description: Lot 3 in Block A of Ganesha Park Tract, as shown on map recorded in Book 14, pages 74 and 75, of Maps, in the office of the County Recorder of said County. Accepted by State of California, Nov. 1, 1950. #4175 Copied by Hostetler, Jan. 15, 1951; compared by McWatters. PLATTED ON INDEX MAP NO. 49 49 BY Danvers 5-8-51 PLATTED ON CABASTRAL MAP NO. BY PLATTED ON ASSESSOR'S BOOK NO. 346-2 BY CHECKED BY CROSS REFERENCED BY Donegan 6-21-51

Recorded in Book 34816, page 305, Official Records, Nov. 15, 1950 Grantors: Frank Gregory and Dorris Gregory, husband and wife Grantee: <u>State of California</u> Nature of Conveyance: Grant Deed Date of Conveyance: October 5, 1950 Consideration: Granted for: (Accepted for public purposes) Description: Lot 10 of the Kenoak Tract, as per map recorded in Book 13 at Page 2 of Maps, in the office of the County Recorder of said County. Accepted by State of California, Nov. 1, 1950 #4176 Copied by Hostetler, Jan. 15, 1951; compared by McWatters. 49 49 BY Danvers 5-8-51 PLATTED ON INDEX MAP NO. PLATTED ON CADASTRAL MAP NO. BY PLATTED ON ASSESSOR'S BOOK NO. 32000 BY CHECKED BY CROSS REFERENCED BY Donegan 6-21-51 Recorded in Book 34816, page 311, Official Records, Nov. 15, 1950 Grantors: Emma D. Whitlock, a widow, and Maryhelen Whitlock, a single State of California Grantee: woman. Nature of Conveyance: Grant Deed Date of Conveyance: Oct. 23, 1950 Consideration: Granted for: <u>(Accepted for public purposes</u>) Description: Lot 3 of A.N.Gibson Tract, as per map recorded in Book 66, page 65, of Miscellaneous Records, in the office of the County Recorder of said County. Accepted by State of California, Nov. 2, 1950. #4177 Copied by Hostetler, Jan. 15, 1951; compared by McWatters. 9 BY Donegan · · · PLATTED ON INDEX MAP NO. PLATTED ON CADASTRAL MAP NO. BY PLATTED ON ASSESSOR'S BOOK NO. BY 28 BY Donegan 2-28-51 CHECKED BY CROSS REFERENCED Recorded in Book 34816, page 309, Official Records, Nov. 15, 1950 Grantors: Emma D. Whitlock, a widow and Maryhelen Whitlock, a single Grantee: State of California woman. Nature of Conveyance: Grant Deed Date of Conveyance: Oct. 23, 1950 Consideration: (Accepted for public purposes) Granted for: Description: The easterly portion of Lot 6 of the A.N.Gibson Tract, as per map recorded in Book 66, page 65 of Miscellaneous Records, in the office of the County Recorder of said County, described as follows: Beginning at the most southerly corner of said lot; thence Northwesterly along the southerly line of said lot a distance of 60 feet; thence North-easterly at right angles to a point in the northerly line of said lot; thence Easterly along said northerly line to the northeasterly line of said lot; thence Southeasterly along said northeasterly line a distance of 50.13 feet to Golden Avenue; thence Southerly along said avenue a distance of 35 feet to the said point of beginning. Accepted by State of California, November 2, 1950. #4178 Copied by Hostetler, Jan. 15, 1951; compared by McWatters.

E-104

-PLATTED-ON-INDEX MAP NO.

PLATTED ON CADASTRAL MAP NO. BY 28 PLATTED ON ASSESSOR'S BOOK NO. BY Donegan 2-28-51 CHECKED BY CROSS REFERENCED ΒY Recorded in Book 34816, page 315, Official Records, Nov. 15, 1950 Grantors: John Saich and Antony Saich, single men Grantee: <u>State of California</u> Nature of Conveyance: Grant Deed R Labort Date of Conveyance: Sept. 19, 1950 Consideration: Granted for: Public highway Description: That portion of Lot 32 of East Laguna, as shown on map, marked "Exhibit A" attached to the decree of partition in Action No. B-81961 rendered in the Superior Court of the State of California, in and for the County of Los Angeles, a certified copy of which decree was record ed in Book 122, Page 162, et seq., of Official Records in the office of the County Recorder of said County, described as follows: Commencing at a point in the northwesterly line of Lot 33 of said East Laguna, distant thereon S. 27° 48' 27" W., 442.23 feet from the East Laguna, distant thereon S. 27° 40° 27° W., 442.25 rect from the most northerly corner of said Lot 33; thence Southeasterly, from a tangent which bears S. 68° 14' 01" E., along a curve concave South-westerly and having a radius of 1970 feet, through an angle of 14°37' 37", an arc distance of 502.92 feet to a point in the northwesterly line of said Lot 32, said last described point being the TRUE POINT OF BEGINNING for this description; thence Southeasterly along the southeasterly continuation of said curve, through an angle of 8°35' 32" an arc distance of 205 h7 feet to the northwesterly line of 37" , an arc distance of 295.47 feet to the northwesterly line of 37", an arc distance of 295.47 feet to the northwesterly line of the southeasterly 4.5 acres of said Lot 32; thence along said north-easterly line, N. 27° 48' 27" E., 12.16 feet to that certain curve described as being concave Southwesterly and having a radius of 2903 feet in deed to the State of California recorded July 31, 1943, in Book 20172, Page 206, of said Official Records; thence Northwest-erly along said curve having a radius of 2903 feet to said northwest-erly line of Lot 32; thence along said northwesterly line, S.27°48' 27" W., 27.69 feet to the True Point of Beginning. Conditions not conied Pertains to oil rights etc Conditions not copied. Pertains to oil rights, etc. Accepted by State of California, Oct. 13, 1950. #4182 Copied by Hostetler, Jan. 15, 1951; compared by McWatters. PLATTED ON INDEX MAP NO. 36 36BYDanvers 5-15-51 PLATTED ON CADASTRAL MAP NO. BY PLATTED ON ASSESSOR'S BOOK NO. 835-2 BY CROSS REFERENCED BY Donegan CHECKED BY 3-7-51 Recorded in Book 34816, page 303, Official Records, Nov. 15, 1950 Grantors: Joseph Rick and Myrtle Rick, husband and wife Grantee: <u>State of California</u> Nature of Conveyance: Grant Deed Date of Conveyance: Oct. 19, 1950 Consideration: Granted for: (Accepted for public purposes) Description: Lot 33 of Tract No. 9856, as shown on map recorded in Book 140, pages 24 and 25 of Maps, in the office of the County Recorder of said County. Accepted by State of California, Oct. 31, 1950. E-104

9 BY Donegan

#4183 Copied by Hostetler, Jan. 15, 1951; compared by McWatters 36 PLATTED ON INDEX MAP NO. 36BY Danvers 5-15-51 PLATTED ON CAPASTRAL MAP NO. BY PLATTED ON ASSESSOR'S BOOK NO. 350-1 BY CHECKED BY CROSS REFERENCED BY Donegan 3-28-51

Recorded in Book 34840, page 128, Official Records, Nov.17,1950 H&W Grantors: Paul Shapiro and Touby Shapiro, also known as Toby Shapiro/; Grantee: <u>State of California</u> (Al Stewart, Gizella Stewart, Hus.& Wife Nature of Conveyance: Grant Deed Date of Conveyance: August 25, 1950 Consideration:

Granted for: <u>(Accepted for public purposes</u>) Description: Lot 22 of Hollywood Park Place, as per map recorded in Book 7, Page 62, of Maps, in the office of the County Recorder of said County.

Accepted by State of California, Oct. 26, 1950 #3372 Copied by Hostetler, Jan. 16, 1951; compared by McWatters

0.K. 40 BY Donegan PLATTED ON INDEX MAP NO.

PLATTED ON CADASTRAL MAP NO. BY

PLATTED ON ASSESSOR'S BOOK NO. CONT BY

CROSS REFERENCED BY Donegan 2-28-51 CHECKED BY

Recorded in Book 34840, page 133, Official Records, Nov. 17, 1950 Grantors: Victor D. Weldon and Effiebell Weldon, husband & wife Grantee: State of California R-248-1 Nature of Conveyance: Grant Deed Date of Conveyance: October 10, 1950 Consideration:

Granted for: (<u>Accepted for public purposes</u>) Description: Lot 38 of Tract No. 9423, as per map recorded in Book 133, pages 30 to 33 inclusive of Maps, in the office of the County Recorder of said County.

Excepting therefrom the southwesterly 55 feet thereof. Conditions not copied. Pertains to oil and mineral rights etc. Accepted by State of California, November 1, 1950 #3373 Copied by Hostetler, Jan. 17, 1951; compared by ^McWatters.

G20K PLATTED ON INDEX MAP NO. BY

PLATTED ON CADASTRAL MAP NO. BY

PLATTED ON ASSESSOR'S BOOK NO. 104 ΒY

CHECKED BY

CROSS REFERENCED BY Donegan 3-8-51

Recorded in Book 34840, page 135, Official Records, Nov. 17, 1950 Grantor: William A. Hoare, a single man Grantee: <u>State of California</u> Nature of Conveyance: Grant Deed Date of Conveyance: October 10, 1950 Consideration:

Granted for: <u>(Accepted for public purposes)</u> Description: Lot 64 of Tract 9423, as per map recorded in Book 133, pages 30 to 33 inclusive of Maps, in the office of the County Recorder of said County. SUBJECT to an easement for a right of way for State highway purposes

over those portions of said Lot 64, included within a strip of land 100 feet wide and lying 50 feet on each side of the following des-cribed center line: Beginning at a point in the southeast line of said Tract No.9423, from which point a 2-inch iron pipe marking the most easterly corner of Lot 101 of said Tract No.9423, bears N.47°46' 30" E., 73.05 feet; thence from said point of beginning N.46°26'00" W., a distance of 155.93 feet; thence along a curve to the left having a radius of 1500.00 feet, through an angle of 26° 20' 00", a distance of 689.41 feet; thence N. 72° 46' 00" W., a distance of 263.16 feet; thence along a curve to the right having a radius of 1500.00 feet through an angle of 14° 26' 00", a distance of 377.86 feet; thence N. 58° 20' 00" W., a distance of 592.34 feet; thence along a curve to the right having a radius of 1500.00 feet through an angle of 11° 24' 00", a distance of 298.45 feet; thence N. 46° 56' 00" W., a distance of 91.43 feet; thence along a curve to the left having a radius of 1500.00 feet, through an angle of 8° 46' 08", a distance 100 feet wide and lying 50 feet on each side of the following des-"., a use tance of 91.43 feet; thence along a curve to the left having a radius of 1500.00 feet, through an angle of 8° 46' 08", a distance of 229.57 feet to a point in the north line of said Tract No.9423, which point bears S. 89° 53' 00" E., a distance of 1354.65 feet from a point marking the northwest corner of said Tract No. 9423, as granted to the State of California by deed recorded in Book 7372 page 104, of Official Records, in the office of said County Recorder. ALSO SUBJECT to the right of the State of California to extend excavation and embankment slopes upon the whole of said Lot 60 excavation and embankment slopes, upon the whole of said Lot 64, beyond the limits of the above described 100-foot strip of land. Conditions not copied. Pertains to oil,gas,mineral rights, etc. Accepted by State of California, Nov. 1, 1950. #3374 Copied by Hostetler, Jan. 16, 1951; compared by McWatters.

PLATTED ON INDEX MAP NO. 62	ВХ
PLATTED ON CADASTRAL MAP NO.	BY
PLATTED ON ASSESSOR'S BOOK NO. 16 4	BY
CHECKED BY CROSS REFERENCED	BY Donegan 3-8-5 /

Recorded in Book 34840, page 139, Official Records, Nov. 17, 1950 Grantor: Dora Hochman, a widow Grantee: <u>State of California</u> Nature of Conveyance: Grant Deed Date of Conveyance: October 5, 1950 Consideration: Granted for: <u>(Accepted for public purposes)</u> Description: The easterly 50 feet of Lot 1, of the Mallard Home Tract, as per map recorded in Book 1, Page 37 of Maps, in the office of the County Recorder of said County. Accepted by State of California, October 25, 1950 #3375 Copied by Hostetler, Jan. 16, 1951; compared by McWatters. 9 BY Donegan -PLATTED ON INDEX MAP NO. ΒY PLATTED ON CADASTRAL MAP NO. 2.8 BY PLATTED ON ASSESSOR'S BOOK NO. CROSS REFERENCED BY Donegan 2-28-51 CHECKED BY

Recorded in Book 34840, Page 141, Official Records, Nov. 17, 1950 Grantor: Ralph C. Bogart Grantee: <u>State of California</u> Nature of Conveyance: Quitclaim Deed Date of Conveyance: October 11, 1950 Consideration: Granted for: (Accepted for public purposes) Description: All right, title and interest in and to all that certain real property in the City of Los Angeles, Sounty of Los Angeles, State of California, described as: The easterly 50 feet of Lot 1 of the Mallard Home Tract, as per map recorded in Book 1, Page 37, of Maps, in the office of the County Recorder of said County. Accepted by State of California, October 25, 1950 #3376 Copied by Hostetler, Jan. 16, 1951; compared by McWatters O.K. 9 BY Donegan PLATTED ON INDEX MAP NO. PLATTED ON CADASTRAL MAP NO. BY PLATTED ON ASSESSOR'S BOOK NO. 25 BY CROSS REFERENCED BY Donegan 2-28-51 CHECKED BY Recorded in Book 34840, page 143, Official Records, Nov. 17, 1950 Grantors: Elizabeth G. Urguhart and Jack Urguhart, wife and husband State of California Grantee: Nature of Conveyance: Grant Deed Date of Conveyance: Sept. 22, 1950 Consideration: Granted for: (Accepted for public purposes) Description: Lot 27 of the Kenoak Tract, as shown on map recorded in Book 13, page 2, of Maps, in the office of the County Recorder of said County. Accepted by State of California, Oct. 31, 1950 #3377 Copied by Hostetler, Jan. 16, 1951; compared by McWatters 49 PLATTED ON INDEX MAP NO. 49 BY Danvers 5-8-51 PLATTED ON CADASTRAL MAP NO. BY PLATTED ON ASSESSOR'S BOOK NO. 340 1 ΒY CHECKED BY CROSS REFERENCED BY Donegan 6-21-51 Recorded in Book 34848, page 7, Official Records, Nov. 20, 1950 Grantor: Title Insurance and Trust Company, a corporation Grantee: <u>State of California</u> Nature of Conveyance: Grant Deed Date of Conveyance: May 5, 1950 Consideration: Granted for: Description: The Southeasterly 150 feet of Block 7 of the Wadsworth and Hollister Tract, city of Santa Monica, County of Los Angeles, recorded in Book 2, page 9 of Maps. The Northwesterly line of said Southeasterly 150 feet being parallel with the Southeasterly line of said Together with all right title and interest of Grantor in and Block. to any land lying oceanward of the property above described and above the mean high tide line of the Pacific Ocean and between the

E-104

projection oceanward of the side lines of said property. Accepted by Director of Finance of State of California, 11-10-50. #1543 Copied by Hostetler, Jan. 16, 1951; compared by McWatters.

PLATTED ON INDEX MAP NO. 2121 BY DUTCH 5-17-51 PLATTED ON CADASTRAL MAP NO. BY PLATTED ON ASSESSOR'S BOOK NO. 122 BY CHECKED BY CROSS REFERENCED BY Garcia

Recorded in Book 34853, Page 354, Official Records, Nov. 20, 1950 Grantors: Earl E. Swaney and Lorene W. Swaney, husband and wife Grantee: <u>State of California</u> Nature of Conveyance: Grant Deed Date of Conveyance: August 18, 1950 B-1666-1 Consideration: Public highway Granted for: That portion of Lot 91 of Tract No. 12751, as per map recorded in Book 244, Pages 20 and 21, of Maps, in the office of the Recorder of said County, described as follows: Beginning at the northeasterly terminus of that certain course in the southeasterly line of said Description:

lot, shown on said map as having a length of 19.68 feet; thence along said certain course, S. 27°46' 10" W., 6.61 feet; thence N. 6° 03' 35" W., 28.24 feet to a line parallel with and distant 9 feet Southwesterly, measured at right angles, from that certain course in the northeasterly line of said lot, shown on said map as having a length of 98.50 feet; thence along said parallel line, N. 39° 53' 18" W., 106.15 feet; thence S. 87° 56' 08" W., 20.85 feet to the northwesterly line of said lot; thence Northeasterly, East-erly and Southwesterly along the exterior boundary lines of said lot to the point of beginning.

Conditions not copied. Pertains to Oil, gas, mineral rights, etc. Accepted by State of California, October 25, 1950 #3960 Copied by Hostetler, Jan. 17, 1951; compared by McWatters.

PLATTED ON INDEX MAP NO. 35 36 BY Danvers 5-15-51

PLATTED ON CADASTRAL MAP NO.

BY

PLATTED ON ASSESSOR'S BOOK NO. 835-2 BY

CHECKED BY

CROSS REFERENCED BY

Donegan 4-4-51

1-25-54

Recorded in Book 34853, Page 328, Official Records, Nov. 20, 1950 Grantors: Frank J. Zukaitis and Margaret Genevieve Zukaitis, H&W. Grantee: <u>State of California</u> Nature of Conveyance: Grant Deed C-SB-/69/-/ Date of Conveyance: Sept. 8, 1950 Consideration: (Accepted for public purposes) Granted for: PARCEL 1: The westerly 62 feet of Lot 30 of Tract No. 2826, as shown on map recorded in Book 28, Pages 47 and Description: 48, of Maps, in the office of the County Recorder of said County. EXCEPT the Southerly 11.50 feet of the westerly 36 feet thereof. PARCEL 2: The Northerly 5.50 feet of the Easterly 26 feet of the Westerly 62 feet of Lot 29 of Tract 2826, as per map

recorded in Book 28 at Pages 47 and 48 of Maps, in the office of the Gounty Recorder of said County.

Accepted by State of California, Oct. 23, 1950 #3961 Copied by Hostetler, Jan. 17, 1951; compared by McWatters. 44 BY Parsons 5/2/51 -PLATTED ON INDEX MAP NO. 44 PLATTED ON CADASTRAL MAP NO. BY PLATTED ON ASSESSOR'S BOOK NO. 375 BY BY GEReid 10-3-51 CHECKED BY CROSS REFERENCED Redorded in Book 34869, page 380, Official Records Nov. 21, 1950 J. E. Haddock, LTD. Grantor: Grantee: <u>State of California</u> C Nature of Conveyance: Grant Deed CSB-190-2 Date of Conveyance: June 29, 1950 Consideration: Highway purposes Granted for: The Northerly 21 feet of the East 172.47 feet of Description: Lot 3 of Tract No. 901, as shown on map recorded in Book 16, pages 174 and 175, of maps, in the office of the County Recorder of said County. AND the Northerly 21 feet of the West 104.3 feet of the North 300 feet of Lot 4 of said Tract No. 901. Accepted by the State of California November 1, 1950 #3332 Copied by McWatters Jan. 16, 1951; Compared by Hostetler. 44 BY Parsons 5/2/5/ PLATTED ON INDEX MAP NO. _____ PLATTED ON CADASTRAL MAP NO. BY 765 PLATTED ON ASSESSOR'S BOOK NO. BY BY Garcia 1-26-54 CHECKED BY CROSS REFERENCED Recorded in Book 34869, page 390, Official Records, Nov. 21, 1950 Grantor: Gladys E. Walsh, a widow, Georgia W. Dwight, a widow and Victor D. Weldon and Effiebell Weldon, hus. & wife. Grantee: <u>State of California</u> Nature of Conveyance: Quitclaim Deed Date of Conveyance: October 6, 1950 Consideration: (Accepted for Public Purposes) All right, title and interest in and to Lot 75 of Tract No. 9423, as per map recorded in Book 133, Pages 30 to 33 inclusive of Maps, in the office of Granted for: Description: the County Recorder of said County. SUBJECT to the easement, privilege and right granted the State of California by deed recorded November 28, 1928 in Book 7372 of Official Records, at Page 104, in the office of said County Recorder. Accepted by the State of California October 31, 1950 #3333 Copied by McWatters Jan. 17, 1951; Compared by Hostetler PLATTED ON INDEX MAP NO. BY 620K PLATTED ON CADASTRAL MAP NO. BY PLATTED ON ASSESSOR'S BOOK NO. 104 BY CHECKED BY CROSS REFERENCED BY Donegan 3-8-51

E-104

Recorded in Book 34869, page 396, Official Records, Nov. 21, 1950 Grantor: Edward G. Ochs and Lora D. Ochs; husband and wife. Grantee: State of California Nature of Conveyance: Grant Deed Date of Conveyance: September 18, 1950

Consideration:

Description:

Granted for: (Accepted for Public Purposes)

Lot 75 of Tract No. 9423, as per map recorded in Book 133, Pages 30 to 33 inclusive of Maps, in the office of the County "ecorder of said County.

SUBJECT TO an easement for a right of way for State highway purposes over those portions of said Lot 75 included within a strip of land 100 feet wide and lying 50 feet on each side of the following described center line:

Beginning at a point in the southeast line of said Tract No. 9423, from which point a 2-inch iron pipe marking the most easterly corner of Lot 101 of said Tract No. 9423 bears N. 47° 46' 30" E. 73.05 feet; thence from said point of beginning, N. 46° 26' 00" W., a distance of 155.93 feet; thence along a curve to the left having a radius of 1500.00 feet; through an angle of 26° 20' 00", a distance of 689.41 feet; thence N. 72° 46' 00" W., a distance of 263.16 feet; thence along a curve to the right having a radius of 1500.00 feet, through an angle of 14° 26' 00", a distance of 377.86 feet; thence N. 58° 20' 80" W., a distance of 592.34 feet; thence along a curve to the right having a radius of 1500.00 feet through an angle of 11° 24' 00", a distance of 298.45 feet; thence N. 46° 56' 00" W., a distance of 91.43 feet; thence along a curve to the left having a radius of 1500.00 feet through an angle of 8° 46' 08", a distance of 229.57 feet to a point in the north line of said Tract No. 9423, which point bears S. 89° 53' 00" E., a distance of 1354.65 feet from a point marking the northwest corner of said Tract No. 9423, as granted to the State of California by deed recorded in Book 7372, Page 104, of Official Records, in the office of said County Recorder. ALSO SUBJECT to the privilege and right of the State of California to extend excavation and embankment slopes, upon the whole of said Lot 75, beyond the limits of the above described 100-foot strip of land.

Excepting and reserving to the grantors herein, their successors and assigns, all oil, oil rights, minerals, mineral rights, natural gas, natural gas rights, and other hydrocarbons, by whatsoever name known, that may be within or under the parcel of land hereinabove described, without, however, the right ever to drill, dig or mine through the surface of said land therefor, or otherwise develop same in such manner as to endanger the safety of any highway that may be constructed on the lands hereby conveyed. Accepted by the State of California October 31, 1950 #3334 Copied by McWatters, Jan. 17, 1951; Compared by Hostetler.

PLATTED ON INDEX MAP NO. 62	B Y
PLATTED ON CADASTRAL MAP NO.	ВΥ
PLATTED ON ASSESSOR'S BOOK NO. 104	BY ·
CHECKED BY CROSS REFERENCED	BY Donegan 3-8-51

Recorded in Book 34869, page 393, Official Records, Nov. 21, 1950 State of California, acting by and through its Director Grantor: of Public Works.

Grantee: J. C. Booth, Nature of Conveyance: J. C. Booth, a married man. Conveyance: Director's Deed - Grant Date of Conveyance: September 27, 1950 CF 2251 Consideration: Granted for:

Lot 15 in Block 20 of Erkenbrecher Syndicate Santa Description: Monica Tract, as per map recorded in Book 6, pages 26 and 27 of Maps, in the office of the County Re-corder of said County.

EXCEPTING THEREFROM that portion thereof described Beginning at the most westerly corner of said Lot 15; as follows: thence Northeasterly along the northwesterly corner of said lot 1), thence Northeasterly along the northwesterly line of said lot, a distance of 133.29 feet; thence Southerly along a curve, concave Westerly and having a radius of 935 feet, through an **angle** of 7° 13' 46", an arc distance of 117.98 feet to a point on the souther easterly line of said lot, distant thereon 26.56 feet Northeasterly from the most southerly corner thereof; thence Southwesterly along said southeasterly line, a distance of 26.56 feet to said most southerly corner; thence Northwesterly along the southwesterly line of said lot, a distance of 50 feet to the point of beginning. EXCEPTING AND RESERVING unto the State of California

any and all rights of ingress to or egress from the real property herein conveyed to or from freeway constructed upon lands lying Westerly of said real property; provided, however, that said real property shall abut upon and have access to an outer highway which will be connected with said freeway only at such points as may be established by public authority.

Subject to reservations, restrictions and easements of record. #3336 Copied by McWatters Jan. 17, 1951; Compared by Hostetler.

21 21 PLATTED ON INDEX MAP NO. BY DUTCH 5-17-51 PLATTED ON CADASTRAL MAP NO. BY PLATTED ON ASSESSOR'S BOOK NO. BY 329 CHECKED BY BY GARCIA 1-26-54 CROSS REFERENCED

Recorded in Book 34891, page 133, Official Records, Nov. 24, 1950 Grantor: William M. Burns and Jean Burns, husband and wife. Grantee: <u>State of California</u> Nature of Conveyance: Quitclaim Deed Date of Conveyance: November 17, 1950 Date of contend Consideration: Granted for: (Highway purposes) Description: That portion of Lot 10 of Tract No. 2501, as per map Description: That portion of Lot 10 of Tract No. 2501, as per map

recorded in Book 24 at page 30 of Maps, in the office follows:

Beginning at a point on the southwesterly line of said lot, distant thereon S. 34° 23' 45" E., 49.19 feet from the most westerly corner of said lot; thence along said southwesterly line, N. 34° 23' 45" W., a distance of 49.19 feet to the said most westerly corner; thence along the northwesterly line of said lot, N. 55° 36' 15" E., a distance of 40.00 feet to the most northerly corner of said lot; thence along the northeasterly line of said lot, S. 34° 23' 45" E., a distance of 50.58 feet; thence S. 57° 35' 40" W., a distance of 40.03 feet to the said point of beginning. said point of beginning.

Accepted by the State of California November 20, 1950 #2713 Copied by McWatters Jan. 18, 1951; Compared by Hostetler. PLATTED ON INDEX MAP NO. S BY 5-7-51 DUTCH PLATTED ON CADASTRAL MAP NO. BY PLATTED ON ASSESSOR'S BOOK NO. 103-2 BY CHECKED BY CROSS REFERENCED BY Donegan 5-10-51

Recorded in Book **34894**, page **280**, Official Records, Nov. 24, 1950 Grantor: John C. Tarr and Matilda N. Tarr, husband and wife. Grantee: <u>State of California</u> Nature of Conveyance: Grant Deed Date of Conveyance: October 16, 1950 Consideration: Granted for: Description: Lots 144, 145 and 146 of Tract No. 5024, as per map recorded in Book 53, pages 53 and 54, of Maps, records of said County. Accepted by the ^State of California November 2, 1950

Accepted by the State of California November 2, 1950 #3313 Copied by McWatters Jan. 18, 1951; Compared by Hostetler.

PLATTED O	N INDEX MAP NO	•	ВХ
PLATTED O	N CADASTRAL MA	P NO.	BY
PLATTED O	N ASSESSOR'S B	OOK NO.	BY
CHECKED B	Y C	ROSS REFERENCED	BY Garcia 1-29-54

Recorded in Book 34894, page 142, Official Records, Nov. 24, 1950 Grantor: Dominic Meaglia and Katie Meaglia, husband and wife. Grantee: State of California Nature of Conveyance: Grant Deed Date of Conveyance: October 16, 1950 Consideration: F.M. //666-/ Granted for: (Highway purposes)

That portion of Lot 1 of East Laguna, as shown on map marked "Exhibit A" attached to the Decree of Partition in Action No. B-81961 rendered in the Superior Court of the State of California, in and for the County of Los Angeles, a certified copy of which Decree was re-

corded in Book 122, page 162, et seq., of Official Records in the office of the County Recorder of said County, described as follows:

Beginning at a point in the southwesterly line of said Lot 1, distant thereon N. 39° 53' 18" W., 276.18 feet from the most southerly corner of said lot; thence N. 50° 06' 42" E., 20 feet; thence Northwesterly, from a tangent which bears N. 39° 53' 18" W., along a curve concave Southwesterly., and having a radius of 1550 feet, through an angle of 8° 40" 05", an arc distance of 234.49' to said southwesterly line of Lot 1; thence along said southwesterly line S. 39° 13' 29" E., 198.28 feet to an angle point; thence, continuing along said southwesterly line, S. 39° 53' 18" E., 35.33 feet to the point of beginning. Accepted by the State of California November 1, 1950 #3314 Copied by McWatters Jan. 18, 1951; Compared by Hostetler.

E0104

Description:

36BY Donvers 5-15-51 3 0 PLATTED ON INDEX MAP NO. PLATTED ON CADASTRAL MAP NO. BY PLATTED ON ASSESSOR'S BOOK NO. BY CHECKED BY CROSS REFERENCED BY Donegan 4-4-51

Recorded in Book 34894, page 242, Official Records, Nov. 24, 1950 Grantor: Dominic Meaglia and Katie Meaglia, husband and wife. State of California Grantee:

Nature of Conveyance: Grant Deed Date of Conveyance: October 16, 1950 Consideration:

Granted for: Description:

(Highway purposes) That portion of Lot 34 of East Laguna, as shown on map marked "Exhibit A" attached to the Decree of Partition

C.S. 8-16 421

Marked "Exhibit A" attached to the Decree of Partition in Action No. B-81961, rendered in the Superior Court of the State of California, in and-for the County of Los Angeles (a certified copy of which Decree was recorded in Book 122, page 162, et seq., of Official Records in the office of the County Recorder of said County, conveyed to Dominic Meaglia by deed recorded January 13, 1948, in Book 26184 page 32, of said Official Records, included within a strip of land 100 feet wide, being 50 feet on each side of the following described center line: line:

Commencing at the most southerly corner of Lot 1 of said East Laguna; thence along the southwesterly line thereof N. 39° 53' 18" W., 276.18 feet; thence S. 50° 06' 42" W., 30 feet to a point in the center line of Anaheim-Telegraph Road, 60 feet wide, as shown on said map of East Laguna, said last mentioned point being the TRUE POINT OF BEGINNING for this description; thence Northwesterly along a curve concave Southwesterly, targent to said center line and having a radius of 1500 feet, through an angle of 14° 19' 59", an arc distance of 375.24 feet; thence tangent N. 54°13' 17" W., 244.2 244.21 feet; thence Northwesterly along a curve concave Northeasterly, tangent to the last described course and having a radius of 1000 feet, through an angle of 14° 43' 00", an arc distance of 256.85 feet; thence tangent N. 39° 30' 17" W., 107.66 feet; thence Northwesterly along a curve concave Northeasterly, tangent to the last described course and having a radius of 1000 feet, an arc distance of 280 feet. The undersigned hereby grants to the State of California the privilege and right to construct and maintain slopes on the proper-

ty of the undersigned beyond the limits of the above described 100-foot strip of land, not to exceed a distance of 10 feet Northeasterly of the northeasterly line of said 100-foot strip of land. Accepted by the State of California November 6, 1950 #3315 Copied by McWatters Jan. 18, 1951; Compared by Hostetler.

PLATTED	CN	INDEX MAP NO.	26	. 36	BYDanvers	5-15-51
PLATTED	ON	CADASTRAL MAP	NO.		BY	
PLATTED	ON	ASSESSOR'S BOO	OK NO.	EE L	BY	
CHECKED	BY	CRO	OSS REFE	RENCED	BY <i>∙Donegan</i>	3-8-51

Recorded in Book 34894, page 304, Official Records, Nov. 24, 1950 Grantor: Elbert, Ltd., a corporation	
Grantee: <u>State of California</u> Nature of Conveyance: Grant Deed Date of Conveyance: October 25, 1950 Consideration:	
Granted for: (Highway Purposes) Description: The northwesterly 25 feet of Lot 12 of Tract No. 9962 as per map recorded in Book 157, pages 18 and 19, of Maps, in the office of the County Recorder of said County.	•
EXCEPTING THEREFROM one-twelfth interest in all minerals, oils, gas and hydrocarbon substances produced on on from said land, as reserved in deed from J. B. Leonis, Inc., recorded in Book 7263, Page 306, of Official Records, in the office of said County Recor- der. AND ALSO EXCEPTING AND RESERVING to the grantor herein, its successors or assigns, its remaining interest in all oil, oil rights, minerals, mineral rights, natural gas, natural gas rights,	•
and other hydrocarbons, by whatsoever name known, that may be with- in or under the parcel of land hereinabove described, without, how- ever, the right ever to drill, dig or mine through the surface of of saidlland therefor, or cotherwise in such manner as to endanger the safety of any highway that may be constructed on the lands hereby conveyed. Accepted by the State of California November 15, 1950)
#3316 Copied by McWatters Jan. 18, 1951; Compared by Hostetler.	
PLATTED ON INDEX MAP NO. 36 BY Danvers 5-15-51	•
PLATTED ON CADASTRAL MAP NO. BY	. •
PLATTED ON ASSESSOR'S BOOK NO. 787 BY	
CHECKED BY CROSS REFERENCED BY Donegan 4-19-51	
Recorded in Book 34894, page 276, Official Records, Nov. 24, 1950 Grantor: A. W. Foster, a widower Grantee: <u>State of California</u> Nature of Conveyance: Grant Deed	
Date of Conveyance: October 9, 1950 $CSB1786-1$ Consideration:	
Granted for: Description: That certain Parcel 21, as shown on Licensed Surveyor Map filed in Book 22 at Page 26, of Record of Súrveys	
in the office of the County Recorder of said County. EXCEPT therefrom that portion which lies Northwesterly of the center line of Garvey Avenue, as described in	y
deed to State of California, recorded in Book 11997 at Page 308, of Official Records, in the office of said County Recorder. SUBJECT TO an easement and incidents thereto for State Highway purposes, as conveyed to State of California by deed recorded in Book 11989 at Page 328, of said Official Records. Accepted by the State of California November 1, 1950 #2217 Conject by MeMatters Jap. 18 1967. Compared by Hastatley	
#3317 Copied by McWatters Jan. 18, 1951 ; Compared by Hostetler.	
PLATTED ON CADASTRAL MAP NO. BY	
PLATTED ON ASSESSOR'S BOOK NO. 782 BY	
CHECKED BY CROSS REFERENCED BY GARCIA 11-25-52	•

) / Recorded in Book 34894, page 278, Official Records, Nov. 24, 1950 Chas. L. Jackson and Eva B. Jackson, husband and wife. State of California Conveyance: Grant Deed Grantor: Grantee: Nature of Conveyance: Date of Conveyance: October 11, 1950 Consideration: Granted for:

Lot 1 in Block A of Ganesha Park Tract, as shown on map recorded in Book 14, pages 74 and 75 of Maps, in the office of the County Recorder of said County. Description: Accepted by the State of California November 10, 1950 #3318 Copied by McWatters Jan. 18, 1951; Compared by Hostetler.

PLATTED ON INDEX MAP NO. -49 BY Danvers 5-8-51 PLATTED ON CADASTRAL MAP NO. BY PLATTED ON ASSESSOR'S BOOK NO. 340-2 BY CHECKED BY CROSS REFERENCED BY Donegan 6-21-51

Recorded in Book 34894, page 282, Official Records, Nov. 24, 1950 Grantor: La Canada Industries Inc., a corporation State of California Grantee: Nature of Conveyance: Grant Deed Date of Conveyance: September 7, 1950 CSB 2401-1

Consideration: Granted for: Freeway

Description:

That portion of Section 4, T.3.N., R.16.W., S.B.B. & M., Described as follows:

Beginning at the intersection of northeasterly right of way line of the parcel of land described in deed

recorded February 20, 1929 in book 7302, page 374 of Official Records, with southeasterly line of the parcel of land con-veyed by Deed recorded October 22, 1936 in Book 14539, page 46 of Official Records, which intersection bears South 27° 50° 10" E. 623.64 feet from 6" x 6" State Highway concrete monument in said northeasterly right of way line distant North 62° 09' 50" East 50.00 feet from Engineer's center line station 269 plus 00.00 as said station is shown on sheet 2 of County Surveyors Map B-248, thence along said northeasterly line N. 27° 50' 10" West 30.00 feet; thence North 78° 51' 47" East 104.40 feet to said southeasterly line of property of La Canada Industries, Inc. thence along said southeasterly line south 62° 09' 50" West 100.00 feet to said point of beginning.

This conveyance is made for purpose of a freeway, and grantor thereby releases and relinquishes to grantee any and all abutter's rights of access, appurtenant to grantor's remaining property, described in said Deed in Book 14539, page 46, of Official Records, in and to said freeway over and across westerly 52.20 feet of dourse above described as having a length of 104.40 feet and over and across that portion of southwesterly line of said property of grantor extending northwesterly from northwesterly terminus of course above described as having a length of 30.00 feet to southeasterly line of the parcel of land conveyed by Deed recorded April 27, 1934 in Book 12692, page 236 of Official Records, and also over and across that portion of said last mentioned southwesterly line extending westerly from northwesterly line of last mentioned parcel of land to the northwesterly line of property of said grantor so conveyed by said Deed in Book 14539, page 46, of Official Records.

The grantor understands that present intent of the grantee is to construct and maintain a public highway on land thereby conveyed in fee and grants for itself, successors and assigns, waives any claims for any and all damages to grantor's remaining property contiguous to the property therein conveyed by reason of location, construction, landscaping or maintenance of said highway. It is further understood that existing state highway is

to be divided by the construction of a central dividing strip with openings therein to be designated by public authority, and grants, for itself, successors or assigns, thereby waives claim for damages to grantors remaining property contiguous to property thereby conveyed by reason of construction of said central dividing strip. The grantor further understands that present intention of the grantee is to construct and maintain a public highway on the lands thereby conveyed in fee and grants for itself, successors and assigns thereby waives any claims for any and all damages to grantor's remaining property contiguous to the property thereby conveyed by reason of location, construction, landscaping or maintenance of said highway.

Accepted by the State of California October 23, 1950 #3320 Copied by McWatters Jan. 18, 1951; Compared by Hostetler.

PLATTED ON INDEX MAP NO. 63 62	BY G. Hayes 10-19-51
PLATTED ON CADASTRAL MAP NO.	BY
PLATTED ON ASSESSOR'S BOOK NO. 104	BY
CHECKED BY CROSS REFERENCED	BY GARCIA 1-8-52

Recorded in Book 34894, page 270, Official Records, Nov. 24, 1950 Grantor: The Crummer Corporation Grantee: State of California Nature of Conveyance: Grant Deed Date of Conveyance: November 29, 1949 Consideration: Granted for: Description: That portion of the south half of Section 20, T.1.N

That portion of the south half of Section 20, T.l.N., R.17.W., S.B.^B. & M., ly ng Northerly of the centerline of the 100-foot State Highway right of way as described in deed to State of California recorded in

Book 14283, page 75 of Official Records in the office of the County Recorder of said County, included within a strip of land 160 feet wide being 80 feet wide on each side of the following described centerline:

the following described centerline: Beginning at a point **in** the east line of said Section 20, distant along said line, N. 0° 04' 31" E., 1062.73 feet from the southeast corner of said Section, said point being approximate Engineer's Station 123+48.05, (said Station and all stations hereinafter mentioned being the State Highways Engineer's Centerline Stations of this description); thence N. 67° 06' 26" W., a distance of 475.49 feet to Station 128+23.54 B.C.; thence Westerly along a curve concave Southerly and tangent to the last described course, having a radius of 2000 feet, through an angle of 22° 30' 00", an arc distance of 785.40 feet to Station 136+08.94 E.C.; thence tangent N. 89° 36' 26" W., a distance of 861.86 feet to Station 144+70.80 B.C.; thence Westerly along a curve concave Southerly and tangent to the last described course, having a radius of 2000 feet, through an angle of 13° 14' 00", an arc distance of 479.38 feet to Station 149+50.18 E. C.; thence tangent S. 76° 39' 34" W., a distance of 640.89 feet to station 155+91.07 B.C.; thence Westerly along a curve concave Northerly and tangent to the last described course, having a radius of 2000feet, through an angle of 30° 59' 00", an arc distance of 1081.52 feet to Station 166+72.59 E. C.; thence tangent N. 72° 21' 26" W., a distance of 310.85 feet to Station 169+83.44 B.C.; thence Westerly along a curve concave Southerly and tangent to the last described course, having a radius of 1500 feet, through an angle of 28° 48' 54", a arc distance of 754.37 feet to Station 177+37.81, being the approximate intersection of said centerline with the westerly line of said Section, said intersection being distant Northerly along said westerly line 1346.24 feet more or less from the southwest corner of said Section; thence continuing Southwesterly along said curve, through an angle of 40° 24' 06", an arc distance of 1057.72 feet to Equation Station 187+95.53 E. C. (Back) equals 188+05.55 P. 0. T. (Ahead); thence tangent S. 38° 25' 34" W., a distance of 1051.94 feet to Station 198+57.49, being a point in the south line of Section 19, of said Township and Range, distant along maid line, N. 89° 32' 01" E., 1093.83 feet from the South quarter corner of said Section 19.

The side lines of said 160-foot strip of land herein described shall be prolonged or shortened so as to terminate in the said east line of Section 20 at the point of beginning. <u>PARCEL 2:</u> That portion of said south half of Section 20, included within the following described boundaries.

Beginning at the intersection of the northerly line of the 160-foot strip of land hereinabove described with a line radial to the curve in the centerline of said strip at Station 130+61.15 thence N. 6° 27' 22" W., a distance of 54.05 feet; thence N. 74° 44' 26" W., a distance of 20.00 feet; thence S. 36° 58' 35" W., a distance of 32.42 feet to a point in a curve having a radius of 2100 feet and concentric to said centerline, (a radial line to said point bears N. 14° 39' 33" E.); thence Westerly along said curve through an angle of 14° 15' 59", an arc distance of 522.89 feet; thence along a line parallel with an distant northerly 100 feet, measured at right angles from the centerline of said 160-foot strip, N. 89° 36' 26" W., a distance of 691.06 feet; thence along a line having a bearing of S. 85° 51' 55" W., and a length of 336.04 feet to the point of tangency thereof with that certain curve having a radius of 2080 feet and a central angle of 13° 44' 00" in the northerly line of said 160-foot strip of land, said point of tangency being distant along said curve 334.20 feet Easterly from the Westerly terminus thereof; thence in a general easterly direction along said northerly line through the various courses, curves and distances therein to the point of beginning.

PARCEL 3: That portion of said south half of Section 20, included within the following described boundaries.

Beginning at the intersection of the curve in the northerly line of said 160-foot strip of land hereinabove described in Parcel 1, with the radial line passing through Engineer's Centerline Station 158+00; thence N. 84° 51' 34" W., a distance of 762.29 feet; thence N. 11° 44' 59" W., a distance of 41.01 feet; thence N. 73° 29' 29" W., a distance of 20.00feet; thence S. 45° 36' 59" W., a distance of 56.98 feet to Baid northerly line; thence N. 60° 26' 06" W., a distance of 439.21 feet; thence N. 82° 22' 54" W., a distance of 457.70 feet; thence S. 69° 09' 44" W., a distance of 544.15 feet to a point in a line radial to the curve in the centerline of said 160-foot strip of land at Engineer's Station 179+90.86, distant along said radial line N. 20° 50' 16" W., 20 feet from the northerly line of said 160-foot strip of land; thence along said radial line S. 20° 50' 16" E., 20.00 feet to said northerly line; thence in a general easterly direction along said northerly line through the various courses, curves and distances to the point of beginning. CONDITIONS NOT COPIED (Pertains to 011, gas, minerals etc.) SUBJECT to an easement 100-foot wide for highway purposes as granted to the State of Galifornia by deed recorded July 10, 1936 in Book

14283, page 75 of Official Records in the office of said County Recorder. The grantor understands that the present intention of the grantee is to construct and maintain a public highway on the lands hereby conveyed in fee and the grantor, for itself, its successors and assigns, hereby waives any claims for any and all damages to grantor's remaining property contiguous to the property hereby conveyed by reason of the location, construction, landscaping or maintenance of said highway.

It is further understood that the highway to be constructed on the above described parcels is to be divided by the construction of a central dividing strip with openings therein to be designated by public authority, and the grantor, for itself, its successors or assigns, hereby waives any claim for damages to grantor's rémaining property contiguous to the property hereby conveyed by reason of the construction of said central dividing strip.

This conveyance is made for the purposes of a freeway and the grantor hereby releases and relinquishes to the grantee any and all abutter's rights of access, appurtenant to grantor's remaining property in and to said freeway, EXCEPTING AND RESERVING, however, to the grantor, its successors or assigns, the right of access to the freeway over and across the following courses in the boundary lines of said freeway;

lines of said freeway; (a) That certain course in the northerly line of Parcel 2 hereinabove described as having a bearing of N. 74° 44' 26" W., and a length of 20.00 feet, which 20-foot reservation lies 10 feet on each side of a point in said northerly line approximately opposite Engineer's Station 130+90.

(b) That certain course in the northerly line of Parcel 3 hereinabove described as having a bearing of N. 73° 29' 29" W., and a length of 20.00 feet; which 20-foot reservation lies 10 feet on each side of a point approximately opposite Engineer's Station 166+33. (c) The Easterly 20 feet of the westerly 185.18 feet of that certain curve having a radius of 2080 feet and a central angle of 13° 44' 00" in the northerly line of Parcel 1 hereinabove described, which 20-foot reservation lies 10 feet on each side of a point approximately opposite Engineer's Station 147+75.

It is further understood that the undersigned grantor grants only those portions of the above described property which is included within lands owned by the undersigned. Accepted by the State of California February 2, 1950 #3321 Copied by McWatters Jan. 18, 1951; Compared by Hostetler.

PLATTED ON INDEX MAP NO.

59 BY Parsons 9-6-51

BY

PLATTED ON CADASTRAL MAP NO.

PLATTED ON ASSESSOR'S BOOK NO. 854 BY

CHECKED'BY

CROSS REFERENCED

BY RUNCO

Recorded in Book 34957, page 127, Official Records, Nov. 27, 1950 Grantor: Sabichi Company, a corporation Grantee: <u>State of California</u> Nature of Conveyance: Grant Deed Date of Conveyance: August 16, 1950 C.S.B-1823-3 Consideration: \$55,000.00 Granted for: Description: That portion of the Rancho La Ballona. in the City of

Description: That portion of the Rancho La Ballona, in the City of Santa Monica, described as follows: Beginning at the intersection of the southeasterly line of Bicknell Avenue (formerly Ocean Avenue) with the southwesterly line of Ocean Avenue (formerly Promenade), as per map recorded in book 3 page 86 of Miscellaneous Records of said county;

thence southeasterly along the southwesterly line of Ocean Avenue

South 41° East 180 feet; thence parallel with the southeasterly line of Bicknell Avenue, South 49° West to the line of Ordinary High Tide of the Pacific Ocean; thence northwesterly along said Ordinary High Tide line to the southeasterly line of Bicknell Avenue; thence along said southeasterly line, North 49° East 220 feet, more or less, to the point of beginning. EXCEPTING that portion of said Rancho conveyed to the City of Santa Monica, by deed recorded in book 3245 page 154 of Deeds, described as follows: "All that real property situated in the City of Santa Monica, described as follows: Commencing at a point in the southerly line of Bicknell Avenue distant 181 feet southwesterly from the southwest Bicknell Avenue distant 181 feet southwesterly from the southwest corner of Ocean Avenue and Bicknell Avenue; thence extending south 40° 50' East 180.15 feet; thence south 49° west parallel to Bicknell Avenue, 20.02 feet; thence north 40° 50' West 180.15 feet to the south-erly line of Bicknell Avenue, thence northeasterly along the southerly line of Bicknell Avenue 20.02 feet to the point of beginning. 21 PLATTED ON INDEX MAP NO. BY DUTCH 5-17-51 PLATTED ON CADASTRAL MAP NO. ΒY PLATTED ON ASSESSOR'S BOOK NO. ΒY CHECKED BY CROSS REFERENCED BY Garcia 2-2-54 Recorded in Book 34956, page 178, Official Records, Nov. 27, 1950 Grantor: Elsie F. Saunders, a married woman, dealing with my separate property Grantee: State of California Nature of Conveyance: Grant Deed Date of Conveyance; June 27, 1950 Consideration: Granted for: (Accepted for public purposes) Description: The Southeasterly 45 feet, measured along the Southerly line of Eighth Street, 80 feet wide, of that portion of Lot A of Tract No. 1161, as per map recorded in Book 17, page 121, of Maps, records of said County, lying Westerly of a straight line extending from a point in the Southwest line of said lot, distant Northwesterly 50 feet from the most Southerly corner of said lot, Northeasterly through a point in the Southerly line of Eighth Street, as widened to 80 feet, distant North-westerly along said Southerly line 62 feet from the Southeast line of said lot. Accepted by State of California, August 3, 1950 #3388 Copied by Hostetler, Jan. 23, 1951; compared by McWatters. 9 BY Donegan PLATTED ON INDEX MAP NO. Э PLATTED ON CADASTRAL MAP NO. BY PLATTED ON ASSESSOR'S BOOK NO. ΒY 26 BY Donegan 4-27-5/ CHECKED BY CROSS REFERENCED Recorded in Book 34956, page 174, Official Records, Nov. 27, 1950 Grantors: Nathan Tomkin and Mildred Tomkin, husband and wife Grantee: State of California Nature of Conveyance: Quitclaim Deed Date of Conveyance: July 24, 1950 Consideration: Granted for: (Accepted for public purposes) E-104

Description: All right, title and interest in and to all that certain real property in the City of Los Angeles, County of Los Angeles, State of California, described as: The Southeasterly 45 feet, measured along the Southerly line of Eighth Street, 80 feet wide, of that portion of Lot A of Tract No. 1161, as per map recorded in Book 17, page 121, of Maps, records of said County, lying Westerly of a straight line extending from a point in the Southwest line of said lot, distant Northwesterly 50 feet from the most Southerly corner of said lot, Northeasterly through a point in the Southerly line of Eighth Street, as widened to 80 feet distant Northwesterly along said Southerly

Northwesterly 50 feet from the most Southerly corner of said lot, Northeasterly through a point in the Southerly line of Eighth Street, as widened to 80 feet, distant Northwesterly along said Southerly line 62 feet from the Southeast line of said lot. Accepted by State of California, August 3, 1950. #3389 Copied by Hostetler, Jan. 23, 1951; compared by McWatters. PLATTED ON INDEX MAP NO. 9 BY Donegan PLATTED ON CADASTRAL MAP NO. BY

PLATTED ON ASSESSOR'S BOOK NO. 29 BY

PLATTED ON ASSESSOR'S BOOK NO. 2 BY

CHECKED BY CROSS REFERENCED BY Donegan 4-27-51

Recorded in Book 34956, page 182, Official Recorder, Nov. 27, 1950 Grantors: Elsie F. Saunders and Leslie R. Saunders, wife and husband Grantee: <u>State of California</u> Nature of Conveyance: Grant Deed Date of Conveyance: June 27, 1950

Consideration:

Granted for: (<u>Accepted for public purposes</u>)

Description: That portion of Lot A of Tract 1161, as per map recorded in Book 17, Page 121, of Maps, records of said County, lying Easterly of a straight line extending from a point in the southwest line of said lot, distant Northwesterly 50 feet from the most southerly corner of said lot

50 feet from the most southerly corner of said lot, Northeasterly through a point in the southwest line of Eighth Street as widened to 80 feet, distant Northwesterly along said southwest line 62 feet from the southeast line of said lot. Accepted by State of California August 3 1950

Accepted by State of California, August 3, 1950. #3390 Copied by Hostetler, Jan. 23, 1951; compared by McWatters.

PLATTED ON INDEX MAP NO. 9 BY Donegan

PLATTED ON CADASTRAL MAP NO. BY

PLATTED ON ASSESSOR'S BOOK NO. 28 BY

CHECKED BY CROSS REFERENCED BY Donegan 4-27-51

Recorded in Book 34956, page 164, Official Records, Nov. 27, 1950 Grantor: Parker Engineering Company, a limited partnership Grantee: <u>State of California</u> Nature of Conveyance: Grant Deed Date of Conveyance: August 31, 1950 Consideration: Granted for: <u>Freeway</u> Description: That portion of Lot 33 of East Laguna, as shown on map marked "Exhibit A" attached to the decree of partition in Action No. B-81961 rendered in the Superior Court of the State of California, in and for the County of

Los Angeles, a certified copy of which decree was

recorded in Book 122, page 162 et seq., of Official Records in the office of the County Recorder of said County, described as follows:

Commencing at a point in northwesterly line of said Lot 33, distant thereon S. 27° 48' 27" W., 442.23 feet from the most northerly corner of said Lot 33; thence Southeasterly, from a tangent which bears S. 68° 14' 01" E., along a curve concave Southwesterly, and having a radius of 1970 feet, through an angle of 10° 02' 02", an arc distance of 344.99 feet to a point in the northwesterly line of the parcel of land conveyed to Parker Engineering Company by deed recorded July 29, 1948, in Book 27839, Page 145 of said Official Records; said last described point being the TRUE POINT OF BEGINNING FOR this description; thence Southeasterly along the southeasterly continuation of said curve, through an angle of 4° 25' 02", an arc distance of 151.88 feet to the southeasterly line of said parcel of land; thence along said southeasterly line, N. 27° 48' 27" E., 28.16 feet to that certain curve described as being concave Southwesterly and having a radius of 2903 feet in deed to the State of California recorded December 10, 1941, in Book 18920, page 380, of said Official Records; thence Northwesterly along said curve having a radius of 2903 feet to said northwesterly line of the parcel of land so conveyed to Parker Engineering Company; thence along said northwesterly line, S. 27° 48' 27" W., 41.63 feet to the True Point of Beginning.

Conditions not copied, pertaining to oil etc. This conveyance is made for the purposes of a freeway and adjacent outer highway.

Accepted by State of California, Oct. 3, 1950. #3391 Copied by Hostetler, Jan. 23, 1951; compared by McWatters.

PLATTED ON INDEX MAP NO. 36 BY Danvers 5-15-51

PLATTED ON CADASTRAL MAP NO.

PLATTED ON ASSESSOR'S BOOK NO. 835-2 BY

CHECKED BY

CROSS REFERENCED BY Donegan 3-8-51

BY

Recorded in Book 35318, page 235, Official Records, Jan. 15, 1951 Grantor: Pacific Electric Railway Company, a California corporation Grantee: <u>State of California</u> F.M. 11666-2 Nature of Conveyance: Easement

Date of Conveyance: August 7, 1950

Consideration: Par. 12 (For map see Page 31) Granted for: Highway and slope embankment

Description: <u>PARCEL 1</u>: That portion of the 300-foot strip of land in the Rancho San Antonio, described in deed to Pacific Electric Railway Company recorded in Book 1814, page 7, of Deeds, in the office of the Recorder of said County, described as follows: Beginning at the most westerly corner of the triangular parcel of land described in deed to the County of Los Angeles recorded July 3, 1925, in Book 4479, page 73 of Official Records, in the office of the Recorder of said County; thence along the southwesterly line of said triangular parcel of land South 41° 07' 00" East 124.61 feet; thence nor thwesterly along a curve concave southwesterly, tangent to said southwesterly line and having a radius of 1970 feet, through an angle of 7°14'20", an arc distance of 248.90 feet to the point of tangency thereof with the northwesterly prolongation of the northeasterly line of said triangular parcel of land; thence along said prolongation South 48° 21' 20" East 124.61 feet to the point of beginning.

The above described parcel of land is shown on plat C.E.K. 2582 hereto attached and made a part hereof. And first party hereby also grants to second party (subject to the conditions hereinafter contained) the right to construct and maintain a slope embankment upon and across that certain parcel of land situate in the County of Los Angeles, State of California, and lying within the railroad right of way of first party, and described as follows, to-wit:

E-104

Stope (See Rage 2)

30

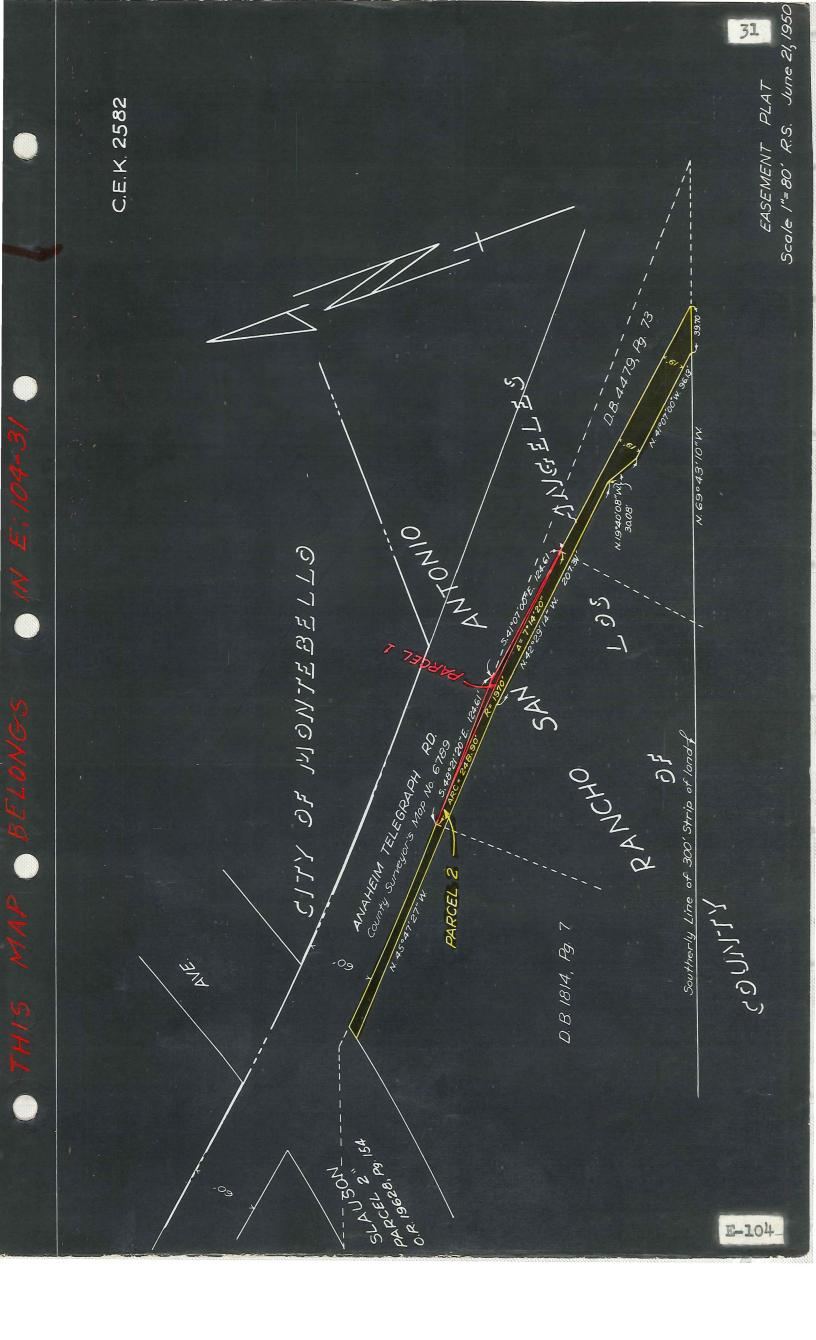
PARCEL 2: That portion of the 300-foot strip of land in the Rancho San Antonio, described in deed to Pacific Electric Railway Company Company recorded in Book 1814, page 7, of Deeds, in the office of the Recorder of said County, described as follows: Beginning at the intersection of the southerly line of said 300 foot strip of land with the southwesterly line of the triangular parcel of land described in deed to the County of Los Angeles recorded July 3, 1925, in Book 4479, page 73, of Official Records, in the office of the Recorder of said County; thence along said southerly line, North 69° 43' 10" West 39.70 feet to a line parallel with and distant 19.00 feet southwesterly, measured at right angles, from the southwesterly line of said triangular parcel of land; thence along said parallel line North 41° 07' 00" West 96.13 feet; thence North 19° 40' 08" West 30.08 feet; thence North 42° 29' 14" West 207.31 feet; thence North 45° 47' 27" West to the southerly line of that portion of Slauson Avenue described in Parcel 2 of deed to the County of Los Angeles recorded October 22, 1942, in Book 19628, page 154, of Official Records in the office of the Recorder of said County; thence easterly along said lastmentioned southerly line to the southwesterly line of Anaheim Telegraph Road, 60 feet wide, as shown on County Surveyor's Map No. 6789, on file in the office of the Surveyor of said County; thence southeasterly along soid southwesterly line to the southwesterly surveyor's thence southeasterly along said southwesterly line to the northwest-erly terminus of that certain curve described in Parcel 1 hereinabove; thence southeasterly along said certain curve to the southeasterly terminus thereof; thence along the above mentioned southwesterly line of said triangular parcel of land South 41° 07' 00" East to the point of beginning.

The above described parcel of land is shown on plat C.E.K.2582 hereto attached and made a part hereof. It being understood that if at any time the party of the first part,

its successors or assigns shall place its property at the grade of the street as now established, then in that event the slope embank-ment easement herein contained shall at once terminate and be of no further force and effect. Other conditions not copied.

This instrument is subject to all valid and existing contracts; leases, liens or encumbrances which may affect the said property, and the word grant as used herein shall not be construed as a covenant against the existence of any thereof. Accepted by State of California, Dec. 4, 1950. #3096 Copied by Hostetler, Jan. 24, 1951; compared by McWatters.

PLATTED ON I	NDEX MAP NO. \odot	36 BY Danvers	5 5-15-51
PLATTED ON C	ADASTRAL MAP NO.	ВҮ	
PLATTED ON A	SSESSOR'S BOOK NO.	BY BY	
CHECKED BY	CROSS REFE	RENCED BY Donegan	3-28-51



Recorded in Book 34981, page 5, Official Records, Nov. 29, 1950 Grantor: Seafood Tavern, a corporation Grantee: State of California Nature of Conveyance: Grant Deed C.S. B-190-2 Date of Conveyance: June 13, 1950 Consideration: Granted for: Public highway The Northerly 21 feet of the Easterly 163.42 feet of Description: Lot 5 of Tract No.901, as shown on map recorded in Book

County Recorder of said County. SUBJECT to an easement over the Easterly 22.50 feet thereof as condemnedby Final Decree in Condemnation entered in Case No.312504, of the Superior Court of the State of California, in and for said County; a certified copy of said Decree being recorded in Book 12614, Page 3 of Official Records, in the office of said Recorder. Accepted by State of California, Sept. 18, 1950. #3229 Copied by Hostetler, Jan. 25, 1951; compared by McWatters.

16, Pages 174 and 175 of Maps, in the office of the

PLATTED ON INDEX MAP NO. 44 BY PLATTED ON CADASTRAL MAP NO. BY PLATTED ON ASSESSOR'S BOOK NO. BY

CHECKED BY CROSS REFERENCED BY GARCIA 1-26-54

Recorded in Book 34981, page 8, Official Records, Nov. 29, 1950 Grantor: State of California, acting by and through its Director of Public Works Grantee: Leonard Burstein, a single man

Nature of Conveyance: Grant Deed Date of Conveyance: Sept. 27, 1950 Consideration: Granted for:

Description: That portion of Lot 51 of Tract No.2058, as per map recorded in Book 21, Page 157 of Maps, in the office of the County Recorder of said County, described as follows: Beginning at a point in the westerly line of said Lot 51, S.0°04'41" E., a distance of 15.05 feet from the northwesterly corner of said lot; thence Easterly along a curve

concave Southerly, having a radius of 992 feet, from a tangent which bears S. 80° 05' 08" E., through an angle of 1°37'05" and an arc distance of 28.01 feet to a point of compound curve; thence South-easterly along a curve concave Southwesterly, having a radius of 11.48 feet, through an angle of 78° 04' 42" and an arc distance of 15.65 feet; thence tangent S. 0° 23' 21" E., to a point in the south-erly line of said lot, distant Fasterly, thereon 37 56 feet from the erly line of said lot, distant Easterly thereon 37.56 feet from the southwesterly corner thereof; thence Westerly along said southerly line, a distance of 37.56 feet to said southwesterly corner; thence N. 0° 04' 41" W., along the westerly line of said lot, a distance of 164.95 feet to the point of beginning.

SUBJECT to restrictions, reservations and easements of record. AND BE IT FURTHER KNOWN: FIRST, the Director of Public Works has hereto-fore found and determined and does hereby find and determine, that the said lands were acquired for State highway purposes and are no longer necessary, and are not now being used for highway uses or purposes; SECOND, that this conveyance is executed pursuant to the authority, vested in the Director of Public Works by law, & by Sts. & Hwys Code. #3231 Copied by Hostetler, Jan. 25, 1951; compared by McWatters.

PLATTED	ON.	INDEX MAP	NO.	40	40	BY	Donegan	7
PLATTED	ON	CADASTRAL	MAP	NO.		BY		
PLATTED	ON	ASSESSOR '	S B00	K NO.	295	BY		
CHECKED	BY		CROSS	REFER	ENCED	BY	Donegan	4-27-51

Recorded in Book 34970, page 37, Official Records, Nov. 28, 1950 Grantor: Clara J. Chappell, a widow Grantee: State of California Nature of Conveyance: Grant Deed 1/ - 2 Date of Conveyance: October 27, 1950 Consideration: (Accepted for public purposes) The west 130 feet of Lot 92 of the resubdivision of Lots 20, 25 to 30, 39 to 50 and 82 to 93, inclusive, of Hollywood Park Place, as per map recorded in Granted for; Description: Book 11, Page 90, of Maps, in the office of the County Recorder of said County. Accepted by the State of California November 15, 1950 #3582 Copied by McWatters Jan. 25, 1951; Compared by Hostetler. 40 BY Donegan PLATTED ON INDEX MAP NO. PLATTED ON CADASTRAL MAP NO. BY PLATTED ON ASSESSOR'S BOOK NO. 900 BY CHECKED BY CROSS REFERENCED BY Donegan 4-27-51 Recorded in Book 34970, page 27, Official Records, Nov. 28, 1950 Grantor: F. Hazel Hyde, a widow State of California Grantee: Nature of Conveyance: Grant Deed Date of Conveyance: October 18, 1950 Consideration: (Accepted for public purposes) Granted for: The northerly 48 feet of Lot 11 in Block 6 of Ramona Description: Park, as per map recorded in Book 11 at Pages 114 and 115 of Maps, in the office of the County Recorder of said County. Accepted by the State of California November 2, 1950 #3583 Copied by McWatters Jan. 25, 1951; Compared by Hostetler. <u>____</u>___ 8 BY DUTCH 5-7-51 PLATTED ON INDEX MAP NO. PLATTED ON CADASTRAL MAP NO. BY PLATTED ON ASSESSORS BOOK NO. 45 BY BY Donegan 5-10-51 CHECKED BY CROSS REFERENCED Recorded in Book 34970, page 20, Official Records, Nov. 28, 1950 Grantor: Walter H. Young and Thelma R. Young, husband & wife. State of California Grantee: Nature of Conveyance: Grant Deed Date of Conveyance: October 17, 1950 Consideration: (Accepted for public purposes) Granted for: Lot 214 and the easterly 20 feet of Lot 213, of Tract Description: No. 6129, as per map recorded in Book 63, at Page 77, of Maps, in the office of the County Recorder of said County. EXCEPT those portions thereof lying Northerly of the Southerly line of the land described in deed to State of California, recorded in Book 18338, at Page 93, of Official Records, in the office of said County Recorder. E-104-

Accepted by the State of California November 10, 1950, #3584 Copied by McWatters Jan. 25, 1951; Compared by Hostetler.

PLATTED ON INDEX MAP NO.8BYDUTCH-5-7-5/PLATTED ON CADASTRAL MAP NO.BYPLATTED ON ASSESSOR'S BOOK NO.BYCHECKED BYCROSS REFERENCEDBYDonegan 5-/0-5/

Recorded in Book 34970, page 245, Official Records, Nov. 28, 1950 Grantor: Higgins Brick & Tile Company Grantee: State of California Nature of Conveyance: Grant Deed CF2054 Date of Conveyance: September 27, 1950 Consideration: Granted for: Freeway Description: That portion of Lot L of Grider and Hamilton's Floral Park. as per map recorded in Book 10 at Page 13 of

Park, as per map recorded in Book 10 at Page 13 of Maps, in the office of the County Recorder of said County, described as follows: Beginning at the intersection of the westerly line of said lot with

Beginning at the intersection of the westerly line of said lot with the southerly line of the land described in deed to State of California recorded in Book 15759 at Page 270 of Official Records, in the office of said County Recorder; thence along said southerly line, S. 79° 55′ 05″ E., a distance of 258.02 feet to the TRUE POINT OF BEGINNING; thence leaving said southerly line, from a tangent that bears S. 77° 28′ 55″ E., Basterly along a curve concave Southerly and having a radius of 1989.00 feet through an angle of 5° 50′ 55″, an arc distance of 203.03 feet; thence tangent to said curve, S. 71° 38′ 00″ E., a distance of 428.25 feet to the beginning of a curve, concave Northerly, tangent to last described course, and having a radius of 1011.00 feet; thence Easterly along said curve, through an angle of 2° 26′ 51″, an arc distance of 43.19 feet to a point on that certain curve in said southerly line that is concave Northerly and has a radius of 800.00 feet, said point is distant along said last mentioned curve, an arc distance of 21.64 feet from the westerly terminus thereof; thence along said southerly line of the land described in said deed, the following courses: Westerly along said curve concave Northerly and having a radius of 800.00 feet, from a tangent that bears N. 67° 43′ 44″ 40″, through an angle of 1° 32′ 59″, an arc distance of 21.64 feet; thence tangent to said curve, N. 66° 10′ 45″ W., a distance of 172.86 feet to the beginning of a curve, concave Southerly, tangent to last described course and having a radius of 14°0.00 feet; thence Westerly along said curve, through an angle of 13° 44″ 20″, an arc distance of 335.00 feet; thence tangent for embankment slopes, excavation slopes and drainage structures for highway purposes, ucon, over and across that portion of Lot L of Grider and Hamilton's Floral Park, as per map recorded in Book 10 at Page 13 of Maps, in the office of the Courty ReCorder of said County, described as follows: Beginning at the easterly corner of the land described in deed

thence S. 88° 14' 14" E., a distance of 221.74 feet; thence S. 54° 21' 50" E., a distance of 99.07 feet; thence S. 85° 45' 32" E., a distance of 282.10 feet to a point on the southerly line of the land described in deed to State of California, recorded in Book 15759 at Page 270 of Official Records, in the office of said County Recorder, said point being on a curve, concave Northerly, having a radius of 800.00 feet, and distant thereon 131.72 feet Westerly from the easterly terminus thereof; thence Westerly along said curve, tangent to last described course, through an angle of 18° 01' 48", an arc distance of 251.74 feet to the most easterly corner of the hereinabove described Parcel 1; thence along the southerly lines of said Parcel 1, the following courses: Westerly, from a tangent that bears N. 740 04' 51" W., along a curve concave Northerly and having a radius of 1011.00 feet, through an angle of 2° 26' 51", an arc distance of 43.19 feet; thence tangent N. 71° 38' 00" W., a distance of 428.25 feet to the point of tangency thereof with a curve, concave Southerly and having a radius of 1989.00 feet; thence Westerly along said curve, through an angle of 5° 50' 55", an arc distance of 203.03 feet to the most westerly corner of said Parcel 1, said corner being a point on the southerly line of the land described in said deed to State of California, recorded in Book 15759 at Page 270 of said Official Records, said point is distant along said southerly line, S. 79° 55' 05" E., 73.02 feet from the said point of beginning; thence along said southerly line, N. 79° 55' 05" W., 73.02 feet to the said point of beginning. The Conveyance of Parcel 1 herein is made for the purpose of a Freeway and adjacent outer highway. The above conveyances are subject to reservations, easements, rights of way and restrictions of record. Other Conditions not copied. Accepted by the State of California November 1, 1950 #3585 Copied by McWatters Jan. 25, 1951; Compared by Hostetler. PLATTED ON INDEX MAP NO. 36 BY Danvers 5-15-51

PLATTED ON CADASTRAL MAP NO. BY

PLATTED ON ASSESSOR'S BOOK NO. 980 BY

CHECKED BY

Recorded in Book 34970, page 257, Official Records, Nov. 28, 1950 Grantor: Kiyoshi Kawamura, a single man, who acquire title as George Kiyoshi Kawamura.

Grantee: State of California

Nature of Conveyance: Grant Deed

Date of Conveyance: September 22, 1950 CSB 1664

CROSS REFERENCED

Consideration:

Granted for: Freeway

Description: That portion of Lot 8 of Masters' Subdivision as shown on map recorded in Book 10, page 73 of Miscellaneous Records, in the office of the County Recorder of said County, described as follows:

BY Garcia 1-29-54

said County, described as follows: Beginning at a point in the east line of said Lot 8 distant Northerly 27.93 feet from the southeast corner of said Lot 8; thence Southerly along said east line 27.93 feet to said southeast corner; thence Westerly along the southerly line of said Lot 8 to the southwest corner of said Lot 8; thence Northerly along the westerly line of said Lot 8 a distance of 11.07 feet; thence Easterly in a direct line to the point of beginning.

This conveyance is made for the purpose of a freeway and the grantor

and to said freeway.

PLATTED ON INDEX MAP NO.

PLATTED ON CADASTRAL MAP NO. BY PLATTED ON ASSESSOR'S BOOK NO. 52 ΒY CHECKED BY BY Garcia 2-1-54 CROSS REFERENCED Recorded in Book 34970, page 260, Official Records, Nov. 28, 1950 Mador Manufacturing Company, a partnership. Grantor: Grantee: <u>State of California</u> Nature of Conveyance: Grant Deed C. S.B. 1102 Date of Conveyance: April 14, 1950 Consideration: Granted for: Highway purposes Description: The Westerly 52 feet of the South Half of Lot 88 of Tract No. 621, as per map recorded in Book 15, Pages 182 and 183, of Maps, in the office of the Recorder of said County. SUBJECT TO an easement for State Highway purposes over the Westerly 20 feet thereof. The grantor understands that the present intention of the grantee is to construct and maintain a public high-way on the lands hereby conveyed in fee. It is further understood that the highway to be constructed on the above described parcel is to be divided by the construction of a central dividing strip with openings therein to be designated by public authority, and the grantor, for itself, its successors or assigns, hereby waives any claim for damages to grantor's remaining property contiguous to the property hereby conveyed by reason of the construction of said central dividing strip. Accepted by the State of California October 3, 1950 #3587 Copied by McWatters Jan. 25, 1951; Compared by Hostetler. PLATTED ON INDEX MAP NO. 3.7 37BY Danvers 4-30-51 PLATTED ON CADASTRAL MAP NO. BY PLATTED ON ASSESSOR'S BOOK NO. 819 BY CHECKED BY CROSS REFERENCED BY 2-1-54 Recorded in Book 34991, page 410, Official Records, Nov. 30, 1950 Grantor: Frank J. Hollenback and Madiena K. Hollenback, hus. & wife Grantee: State of California Nature of Conveyance: Grant Deed Date of Conveyance: November 16, 1950 C5B-1121 Consideration: (Accepted for Public purposes) Those portions of Lots 2, 3 and 4 of Tract No. 3348, as shown on map recorded in Book 34 at page 47 of Maps, Granted for: Description: in the office of the County Recorder of said County, included within a strip of land 10.00 feet wide the westerly line of which is coincident with the easterly line of land described in Parcel No. 1 of deed to the State of Califor-E-104

hereby releases and relinquishes to the grantee any and all **abutter** is rights of access, appurtenant to grantor's remaining property, in

8 BY Parsons 7-26-51

#3586 Copied by McWatters Jan. 25, 1951; Compared by Hostetler.

Accepted by the State of California November 1, 1950

nia, recorded May 18, 1936 in Book 14083 at page 350 of Official Records, in the office of said County Recorder and with that por-tion of the easterly line of the parcel of land described as being a curve, concave Westerly, having a radius of 6040.00 feet in deed to said State recorded May 18, 1936 in Book 14118 at page 224 of said Official Records. Said strip to extend Northerly from the southerly line of said Lot 4 to the easterly line of said Lot 3 and 2. <u>PARCEL 2: That portion of said Lot 4 described as follows:</u> Beginning at a point on the southerly line of said Lot 4

Beginning at a point on the southerly line of said Lot 4, distant 17.00 feet Easterly from the intersection of the easterly line of the 10-foot strip of land described hereinabove with the southerly line of said Lot 4; thence Westerly along said southerly line a distance of 17.00 feet; thence Northerly along said easterly line a distance of 17.00 feet; thence Southeasterly in a direct line to the said point of beginning line to the said point of beginning.

EXCEPTING from Parcels 1 and 2 above those portions thereof descri-bed in Parcel No. 2 of said deed to the State of California recorded in Book 14083 at page 350.

The purpose of this deed is to clarify the description contained in the deed from Frank J. Hollenback and Madiena K. Hollenback, husband and wife, to the State of California, recorded July 17, 1950, in book 33697 at page 190 of said Official Records. Accepted by the State of California November 20, 1950 #3386 Copied by McWatterw Jan. 26, 1951; Compared by Hostetler.

4440 BY Parsons 5/2/51 PLATTED ON INDEX MAP NO.

PLATTED ON CADASTRAL MAP NO. BY

PLATTED ON ASSESSOR'S BOOK NO. 430 BY

CHECKED BY

CROSS REFERENCED BY Garcia 2-1-54

Recorded in Book 34991, page 406, Nov. 30, 1950, Official Records Grantor: Frank J. Hollenback and Madiena K. Hollenback, hus. & wfe. Grantee: <u>State of California</u> Nature of Conveyance: Grant Deed Date of Conveyance: November 16, 1950 C.S.B-1121 Considefation: Public Highway Granted for:

Description:

Parcel 1: Those portions of Lot 4 and the southerly one-half of Lot 3 of Tract No. 3348, as shown on map recorded in Book 34 at page 47 of Maps, in the office of the County Recorder of said County included within a strip of land 10.00 feet wide the easterly line of

which is coincident with the westerly line of the pardel of land described in Parcel No. 1 of deed to the State of California, recorded May 18, 1936, in Book 14083 at page 350 of Official Records, in the office of said County Recorder, said strip to extend Northerly from the southerly line of said Lot 4 to the northerly line of said southerly one-half of Lot 3. <u>Parcel 2:</u> That portion of said Lot 4 described as follows: <u>Beginning</u> at a point on the southerly line of said Lot 4.

Beginning at a point on the southerly line of said Lot 4, distant 17.00 feet Westerly from the intersection of the westerly line of the 10-foot strip of land described hereinabove withthe southerly line of said Lot 4; thence Easterly along said southerly line a distance of 17.00 feet; thence Northerly along said westerly line a distance of 17.00 feet; thence Southwesterly in a direct line to the said point of beginning.

EXCEPTING from Parcel 1 above that portion thereof described in Parcel No. 3 of said deed to the State of California.

The purpose of this deed is to clarify the description contained in the deed from Frank J. Hollenback and Madiena K. Hollenback, husband and wife to the State of California, recorded July 17, 1950 in Book 33697 at page 193 of said Official Records. Accepted by the State of California November 20, 1950 #3387 Copied by McWatters Jan. 26, 1951; Compared by Hostetler.

BY

BY

Garcia 1-29-54

44 44 BY Parsons 5/2/51 -PLATTED ON INDEX MAP NO.

CROSS REFERENCED

PLATTED ON CADASTRAL MAP NO.

PLATTED ON ASSESSOR'S BOOK NO. 430 BY

CHECKED BY

Description:

Recorded in Book 34991, page 402, Official Records, Nov. 30, 1950 Grantor: Benjamin A. Opsahl and Beatrice J. Opsahl, hus. & wife. Grantee: State of California Nature of Conveyance: Grant Deed C.S. B-1979 Sheet 1 Date of Conveyance: October 25, 1950 Consideration: Granted for:

Public Highway (Freeway) That portion of Lot 6 in Block 3 of the Subdivision of Block 1 to 24 inclusive, of the Inner Harbor Tract, as shown on map recorded in Book 10, page 178, of Maps, in the office of the County Recorder of said County, described as follows:

Beginning at the intersection of a line parallel with and distant Southerly 20.00 feet, measured at right angles, from the northerly line of said lot, with the westerly line of said lot; thence East-erly, along said parallel line, to the easterly line of said lot; thence Southerly, along said easterly line, 6.25 feet; thence Wester ly in a direct line to said point of beginning. This conveyance is made for the purposes of a freeway and the granters hereby releases and relinquich to the grantee any and all

grantors hereby release and relinquish to the grantee any and all abutter's rights of access, appurtenant to grantors' remaining property, in and to said freeway, over and acrosssthe above descri-bed direct line.

Accepted by the State of California November 13, 1950 #3388 Copied by McWatters Jan. 26, 1951; Compared by Hostetler.

30 BY Donegan_ PLATTED ON INDEX MAP NO.

PLATTED ON CADASTRAL MAP NO. BY

158 PLATTED ON ASSESSORB BOOK NO. BY

CHECKED BY

CROSS REFERENCED BY Donegan 4-30-50

Recorded in Book 34991, page 394, Official Records, Nov. 30, 1950 Grantor: John M. Elwood and Blanche Elwood, husband and wife. U. 5.8' 16ⁿ⁰ Grantee: <u>State of California</u> Nature of Conveyance: Grant Deed Date of Conveyance: September 7, 1950 Consideration: Freeway and adjacent outer Highway That portion of Lot 14 of Tract No. 2501, as per map Granted for: Description:

recorded in book 24 at page 30, of Maps, in the office of the County Recorder of said County, described as follows:

Beginning at a point on the northwesterly line of said lot, distant southwesterly thereon an arc distance of 45.46 feet from the most northerly corner of said lot; thence Northeasterly from a tangent that bears N. 30° 50' 23" E., along said northwesterly line, said line being a curve, concave Southeasterly and having a radius of 175.00 feet, through an angle of 14° 53' 00", an arc distance of 45.46 feet to said most northerly corner; thence along the northeasterly line of said lot, S. 34° 24' 20" E., a distance of 15.00 feet, thence 5. 57° 35' 40" W., a distance of 43.32 feet to the said point of beginning.

This conveyance is made for the purpose of a freeway and adjacent outer highway, and the grantors hereby release and relinquish to the grantee any and all abutter's rights, including access rights, appurtenant to grantors' remaining property, in and to said freeway, provided, however, that such remaining property shall abut upon and have access to said outer highway which will be connected to the freeway only at such points as may be established by public authority. Accepted by the State of California October 23, 1950. #3389 Copied by McWatters Jan. 26, 1951; Compared by Hostetler.

PLATTED ON INDEX MAP NO. & 8 BY 5-7-51 OUTCH-

PLATTED ON CADASTRAL MAP NO. BY

PLATTED ON ASSESSOR'S BOOK NO. 199-2 BY

CHECKED BY CROSS REFERENCED BY Donegan 5-10-51

Recorded in Book 34991, page 398, Official Records, Nov. 30, 1950 Grantor: Thelma McQueen, a single woman and Mary Watson, a widow, daughter and mother. Grantee: <u>State of California</u> Nature of Conveyance: Grant Deed

Date of Conveyance: September 9, 1950

Consteration:

Granted for: Description: Lots 22 and 23 of Tract No. 2591, as per map-recorded in Book 25, page 64, of Maps, in the office of the County Recorder of said County.

Accepted by the State of California November 10, 1950 #3390 Copied by McWatters Jan. 26, 1951; Compared by Hostetler.

PLATTED ON INDEX MAP NO. 40 BY Donegan

PLATTED ON CADASTRAL MAP NO. BY

PLATTED ON ASSESSOR'S BOOK NO. 575 BY

CHECKED BY CROSS REFERENCED BY Donegan 4-27-5/

Recorded in Book 35012, page 205, Official Records, Dec. 4, 1950 Grantor: Hal Roach Studios, Inc. a corporation Grantee: <u>State of California</u> Nature of Conveyance: Grant Deed 1 *R.S. 13-27* Date of Conveyance: June 7, 1950 Consideration: Granted for: \$26,400

Description: All that portion of the Rancho San Vicente Y Santa Monica, in the City of Santa Monica, described as follows:

Beginning at a point in the southwesterly line of that certain 20 foot strip of land conveyed to the City of Santa Monica, for foad purposes by deed recorded in Book 4530 page 152 of Deeds, records of said County, distant thereon South 47° 15' East 1420 feet from its intersection with the north-

on South 47° 15' East 1420 feet from its intersection with the northwesterly line of the land conveyed by the Santa Monica Land Company to J. B. Lankershim and John W. Mitchell, by deed recorded in Book 4741 page 183 of Deeds, records of said County;) thence south 47° 15' East, continuing along said southwesterly line 80 feet; thence south 45° 15' West 191.16 feet, more or less, to the mean high tide line of the Pacific Ocean; thence northwesterly along said mean high tide line, 71.69 feet, more or less, to a point which bears south 42° 45' West, from the point of beginning; thence north 42° 45' E., along said line so bearing, 188.63 feet, more or less, to the **point** of beginning.

Said property is further described as being a portion of Parcel 100 as shown upon a Licensed Surveyor's Map of the Palisades Beach Extension, recorded in Book 13 page 27, Records of Surveys, filed in the office of the County Recorder. Accepted by the State of California, August 29, 1950

#1349 Copied by McWatters Jan. 26, 1951; Compared by Hostetler.

PLATTED ON INDEX MAP NO. 2 21 BY DUTCH 5-17-51

PLATTD ON CADASTRAL MAP NO.

PLATTED ON ASSESSOR'S BOOK NO. 96 BY

CHECKED BY CROSS REFERENCED

BY Garcia 2-2-54

BY

Recorded in Book 35015, page 162, Official Records, Dec. 4, 1950 Grantor: Ziegler Steel Servife Co. a partnership. Grantee: <u>State of California</u> Nature of Conveyance: Grant Deed Date of Conveyance: August 23, 1950 Consideration: Granted for: <u>Highway purposes</u> Description: That portion of Lot 33 of East Laguna, as shown on map marked "Exhibit A" attached to the decree or partition in Action No. B-81961 rendered in the Superior Court of the State of California, in and for the

County of Los Angeles, a certified copy of which decree was recorded in Book 122, page 162 et seq., of Official Records in the office of the County Recorder of said County, described as follows:

Commencing at a point in the northwesterly line of said Lot 33, distant thereon S. 27° 48' 27" W., 442.23 feet from the most northerly corner of said Lot 33; thence Southeasterly, from a tangent which bears S. 68° 14' 01" E., along a curve concave southwesterly and having a radius of 1970 feet, through an angle of 6° 10' 16", an arc distance of 212.18 feet to a point in the northwesterly line of the parcel of land conveyed to Ziegler Steel Service Co. by deed recorded November 2, 1946, in Book 23714, page 423, of said Official Records; said last described point being the True Point of Beginning for this description; thence Southeasterly along the southeasterly continuation of said curve, through an angle of 3° 51' 46", an arc distance of 132.81 feet to the southeasterly line of said parcel of land; thence along said southeasterly line N. 27° 48' 27" E. 41.63 feet to that certain curve described as being concave Southwesterly and having a radius of 2903 feet in deed to the State of California recorded December 10, 1941, in Book 18920, page 380, of said Official Records; thence Northwesterly along said curve having a radius of 2903 feet to said northwesterly line of the parcel of land so conveyed to Ziegler Steel Service Co.; thence along said northwesterly line, S. 27° 48' 27" W., 56.33 feet to the True Point of Beginning.

BY

Other Conditions not copied.

Accepted by the State of California September 26, 1950 #3277 Copied by McWatters Jan. 26, 1951; Compard by Hostetler.

PLATTED ON INDEX MAP NO. 36 36BY Danvers 5-15-51

PLATTED ON CADASTRAL MAP NO.

PLATTED ON ASSESSOR'S BOOK NO. 800 BY

CHECKED BY CROSS REFERENCED BY Donegan 3-9-51

Recorded in Book 35015, page 166, Official Records, Dec. 4, 1950 Grantor: Lillie J. Crisman, a widow, and Byron C. Crisman, a single man.

Grantee: State of California

Nature of Conveyance: Grant Deed C.S. B-1979 Sheet 1 Date of Conveyance: October 21, 1950 Consideration:

Granted for: Freeway

Description:

That portion of Lot 10 in Block D of Tract No. 5728, as shown on map recorded in Book 68, page 10, of Maps, in the office of the County Recorder of the said County. described as follows:

said County, described as follows: Beginning at a point in the northerly line of said lot, distant 15.66 feet Westerly from the northeasterly corner of said lot; thence Easterly, along said northerly line, 15.66 feet to said northeasterly corner; thence Southerly, along the easterly line of said lot, a distance of 40.00 feet to the southeasterly corner of said lot; thence Westerly, along the southerly line of said lot, a distance of 24.35 feet; thence Northerly, in a direct line, to said point of beginning.

beginning. This conveyance is made for the purposes of a freeway and the grantors hereby release and relinquish to the grantee any and all abutter's rights of access, appurtenant to grantors' remaining property, in and to said freeway, over and across said direct line. Accepted by the State of California November 13, 1950 #3278 Copied by McWatters Jan. 26, 1951; Compared by Hostetler.

PLATTED	ON	INDEX MAP NO. 30	0.н . Э ВҮ	Donegan	•
PLATTED	ON	CADASTRAL MAP NC.	BY		
PLATTED	ON	ASSESSOR'S BOOK NO. 200 2	BY		
CHECKED	ΒY	- CROSS REFERENCED	ΞY	Donegan	4-30-50

E-104 _

42 Recorded in Book 35005, page 154, Official Records, Dec. 1, 1950 Grantor: Preston Sturges, dealing with my separate property Grantee: <u>State of California</u> Nature of Conveyance: Grant Deed 11 -Date of Conveyance: October 2, 1950 Consideration: Granted for: (Accepted for public purposes) Description: Lots 1 and 2 of Tract No. 1992, as per map recorded in Book 21, Page 96, of Maps, in the office of the County Recorder of said County. Accepted by State of California, Nov. 24, 1950. #3443 Copied by Hostetler, Jan. 29, 1951; compared by McWatters. ó.r. 40 BY Donegan PLATTED ON INDEX MAP NO. PLATTED ON CADASTRAL MAP NO. ΒY PLATTED ON ASSESSOR'S BOOK NO. ΒY CROSS REFERENCED BY Donegan 4-27-51 CHECKED BY Recorded in Book 35005, page 152, Official Records, Dec. 1, 1950 Grantor: Preston Sturges, dealing with my separate property Grantee: State of California Nature of Conveyance: Grant Deed 4-2-Date of Conveyance: October 2, 1950 Consideration Granted for: (<u>Accepted for public purposes</u>) Description: Lots 4, 5 and 6, of Tract No. 1992, as per map recorded Description: Lots 4, 5 and 6, of Tract No. 1992, as per map reco in Book 21, Page 96, of Maps, in the office of the County Recorder of said County. Accepted by State of California, November 24, 1950. #3445 Copied by Hostetler, Jan. 29, 1951; compared by McWatters. O.K. PLATTED ON INDEX MAP NO. **40** BY Donegan PLATTED ON CADASTRAL MAP NO. BY PLATTED ON ASSESSOR'S BOOK NO. 900 BY CHECKED BY CROSS REFERENCED ΒY Donegan '4-27-51 Recorded in Book 35023, page 209, Official Records, Dec. 5, 1950 Entered in Judgment Book 2212, page 386, Nov. 15, 1950 THE PEOPLE OF THE STATE OF CALIFORNIA, acting by and through the Department of No.568023 FINAL ORDER OF CONDEMNATION Public Works, Plaintiff. vs. GERTRUDE R. POOLE, et al., (parcel 3) Defendants. NOW, THEREFORE, IT IS HEREBY ORDERED, ADJUDGED AND DECREED that the following described parcel of real property be, and it is hereby, condemned in fee to become the property of plaintiff for the user and purposes set forth in said complaint, to-wit, for freeway purposes and for the purposes specified in Section 104.1 of the Streets and Highways Code, the said real property being situate in the County of Los Angeles, State of California, and more particul-arly described as follows:

arly described as follows: <u>PARCEL 3:</u> A fee simple estate for freeway purposes and for the purposes specified in Section 104.1 of the Streets and Highways Code in and to Lots 14, 15 and 16, in Block 8 of Tract No. 4301, in the County of Los Angeles, as per map recorded in Book 50, pages 98 and

of Maps in the office of the County Recorder of said County. 99 Conditions not copied. Pertains to oil fights, etc. SUBJECT to an easement for street purposes over the southerly 45 feet of said Lots 14 and 15, as condemned by Final Decree in Condemnation, Superior Court Case No. 225624, a certified copy of which decree is is recorded in Book 7482, page 189, of Official Records of said County. Containing 9730 square feet, in addition to that portion included within said street easement. It is hereby found and determined by this Commission that a part of the above described parcel of land is required for State highway purposes and that the remainder will be left in such shape or con-dition as to be of little value to its owner and to give rise to claims or litigation concerning severance or other damage if the whole parcel be not taken, for which reason this Commission has determined that the public interest and necessity require the acquisition of the whole of said parcel. Other conditions not copied. AND IT IS FURTHER ORDERED that a copy of this Order be filed in the office of the County Recorder of the County of Los Angeles, State of California, and thereupon the real property as hereinbefore described, together with any and all improvements thereon pertaining to the realty, and the title thereto, shall vest in plaintiff in fee. DATED Nov. 14, 1950. C. L. KINCAID, Judge of the Superior DATED Nov. 14, 1950. Court. #2814 Copied by Hostetler, Jan. 29, 1951; compared by McWatters. PLATTED ON INDEX MAP NO. 7 BY

PLATTED ON CADASTRAL MAP NO.

PLATTED ON ASSESSOR'S BOOK NO. 304 BY

CHECKED BY

CROSS REFERENCED BY Garcia 2-10-54

BY

Recorded in Book 35026, page 339, Official Records, Dec. 5, 1950 Grantors: Laura H. Thompson, a married woman, dealing with my separate property, and Patrick W. Thompson, her husband Grantee: <u>State of California</u> Nature of Conveyance: Grant Deed Date of Conveyance: August 18, 1950 Consideration: Granted for: <u>(Accepted for public purposes)</u> Description: Those portions of Lots 20 and 21 of Tract No.1992, as per map recorded in Book 21, Page 96, of Maps, in the office of the County Recorder of said County, described as follows: Beginning at the northwest corner of said Lot 20; thence Easterly along the north line of said Lot 20, a distance of 96.35 feet to a point distant Westerly 50.00 feet from the northeast corner of said Lot 20; thence Southerly parallel with the east lines of said Lots 20 and 21, a distance of 75.03 feet to the northeast corner of the land conveyed to Alice Hennessy by deed recorded in Book 6936, Page 206, of Deeds, in the office of said Recorder; thence Westerly along the north line of said land of Hennessy and parallel with the south line of Lot 22 of said Tract No. 1992 to the westerly line of said Lot 21; thence Northerly along the easterly line of Franklin Circle, 30.00 feet wide, as shown on said map, to the said point of beginning. Accepted by State of California, Oct. 26, 1950. #3908 Copied by Hostetler, Jan. 30, 1951; compared by McWatters. PLATTED ON INDEX MAP NO. 40 BY Donegon PLATTED ON CADASTRAL MAP NO. ВΥ PLATTED ON ASSESSOR'S BOOK NO. 904 BY CHECKED BY CROSS REFERENCED BY Donegan 4-27-51

Recorded in Book 35026, page 402, Official Records, Dec. 5, 1950 Grantors: Fred Deebank and Grace Marie Deebank, his wife Grantee: <u>State of California</u> Nature of Conveyance: Grant Deed 1. - 2-Date of Conveyance: October 24, 1950 Consideration Granted for: (Accepted for public purposes) Description: The Easterly 20 feet of Lot 17 of Hollywood Park Place, as per map recorded in Book 7, Page 62, of Maps, in the office of the County Recorder of said County. Accepted by State of California, Nov. 15, 1950 #3909 Copied by Hostetler, Jan. 30, 1951; compared by McWatters. 40 BY Donegan PLATTED ON INDEX MAP NO. - PLATTED ON CADASTRAL MAP NO. BY 900 PLATTED ON ASSESSOR'S BOOK NO. BY CROSS REFERENCED CHECKED BY BΥ Donegan 4-27-51 Recorded in Book 35026, page 349, Official Records, Dec. 5, 1950 Grantors: Frederick W. Friday and Amanda Friday, husband and wife State of California Grantee: Nature of Conveyance: Grant Deed Date of Conveyance: Sept. 19, 1950 Consideration: Granted for: (<u>Accepted for public purposes</u>) Description: Lot 24 and the northerly 82 feet of Lot 25 of Tract No. 2591, as per map recorded in Book 25, Page 64, of Maps, in the office of the County Recorder of said County. Accepted by State of California, Nov. 15, 1950. #3910 Copied by Hostetler, Jan. 30, 1951; compared by McWatters. 40 BY Donegan PLATTED ONINDEX MAP NO. PLATTED ON CADASTRAL MAP NO. BY PLATTED ON ASSESSOR'S BOOK NO. 572 BY CHECKED BY CROSS REFERENCED BY Donegan 4-27-5/ Recorded in Book 35026, page 332, Official Records, Dec. 5, Grantors: Roy D. Ellis and Effie Lee Ellis, husband and wife 1950 <u>State of California</u> Grantee: Nature of Conveyance: Grant Deed C.S.B. 2010-6 Date of Conveyance: Sept. 29, 1950 Consideration: Granted for: <u>Public highway</u> Description: That portion of the East half of the East half of the Northwest quarter of the Northwest quarter of the North-west quarter of Section 25, T.5 N., R.17W., S.B.B.& M., as described in deed from the State of California to William E. Gulley and Leora M. Gulley, husband and wife, and recorded in Book 31955, page 146 of Official Records in the office of the County Recorder of said County, described as follows: Beginning at a point in the north line of said Section 25, distant thereon N. 89° 56' 16" E., 549.11 feet from Los Angeles County Surveyors Monument marking the northwest corner of said Section, said point being the intersection of said north line with the Northwesterly prolongation of that certain course described in said deed

as having a bearing of S. 31° 43' 00" E., and a length of 125.47 feet; thence along said prolonged course and along said course, S. 31° 43' 00" E., 149.61 feet to the True Point of Beginning of this description; thence along said course, S.31° 43' 00" E.,69.36 feet to the east line of the property so conveyed by said deed; thence along said east line, N. 0° 59' 09" W., 80.69 feet; thence S. 58° 17' 00" W., 41.23 feet to said True Point of Beginning. Conditions not copied. Pertains to oil rights etc. Accepted by State of California, Nov. 10, 1950. #3911 Copied by Hostetler, Jan. 30, 1951; compared by McWatters. 17 BY BURNS 5-2/-5/ PLATTED ON INDEX MAP NO. 17 .PLATTED ON CADASTRAL MAP NO. BY PLATTED ON ASSESSOR'S BOOK NO. 282 BY

CHECKED BY

CROSS REFERENCED BY Runco 7-6-51

Recorded in Book 35026, page 335, Official Records, Dec. 5, 1950 Grantors: J. Warren Freyermuth and Doris Freyermuth; hus. & wife Grantee: <u>State of California</u> Nature of Conveyance; Grant Deed Date of Conveyance: Oct. 9, 1950 Consideration:

Consideration: Granted for: (Accepted for public purposes) Description: That portion of Lot 4 in B,ock "A" of Ganesha Park Tract, as per map recorded in Book 14 at Pages 74 and 75 of Maps, in the office of the County Recorder of said County, described as follows: Beginning at the northeasterly corner of said lot; thence along the easterly line of said lot, S. 1° 30' 00" E., 121.42 feet; thence S. 55° 11' 10" W., 37.20 feet along a line, which if extended, will intersect the westerly line of said lot at a point distant Northerly along said westerly line, 105.13 feet from the southwest-erly corner of said lot; thence N. 6° 16' 05" W., 114.14 feet to a point in the Northerly line of said lot, said point being 49.88 feet Northeasterly thereon from the northwesterly corner of said lot; thence Northeasterly along said northerly line, 49.89 feet to the said point of beginning. to the said point of beginning. Accepted by State of California, Nov. 1, 1950.

#3912 Copied by Hostetler, Jan. 30, 1951; compared by McWatters.

BY

PLATTED ON INDEX MAP NO. 49BY Danvers 5-8-51 AS

PLATTED ON CADASTRAL MAP NO.

PLATTED ON ASSESSOR'S BOOK NO. 340 BY

CHECKED BY CROSS REFERENCED BY Donegan 6-21-51

Recorded in Book 35026, page 337, Official Records, Dec. 5, 1950 Grantor: Marilu Quensel, a married woman, dealing with her sole and seperate property Grantee: State of California Nature of Conveyance: Grant Deed C.S. B-1979 Sheet 1 Date of Conveyance: October 25, 1950 Consideration: Granted for: <u>(Accepted for public purposes</u>) Description: Lots 14 and 15 in Block D of Tract No. 5728 as shown on map recorded in Book 68, page 10 of Maps, in the office of the County Recorder of said County. Accepted by State of California, Nov. 24, 1950. #3913 Copied by Hostetler, Jan. 30, 1951; compared by McWatters. E-104

46 0.K. 30 BY Donegan 30 PLATTED ON INDEX MAP NO. PLATTED ON CADASTRAL MAP NO. ΒY 38 C Z PLATTED ON ASSESSOR'S BOOK NO. BY -27-51 CHECKED BY CROSS REFERENCED BY Donegan Recorded in Book 35039, page 248, December 6, 1950 Grantor: Herbert C. Parker and Blanche M. Parker, husband and wife. Crantee: <u>State of California</u> Nature of Conveyance: Grant Deed C.S.B. 2010-6 Date of Conveyance: September 11, 1950 Consideration: Granted for: Public Highway-Freeway That portion of the S. 1/2 of the S. 1/2 of the N. 1/2 of the S.E. 1/4 of the N. W. 1/4 and the N. 1/2 of the N. 1/2 of the S. 1/2 of the S. 1/2 of the S. 1/4 of the N. W. 1/4Description: of Section 25, Township 5 N., Range 17 W., S. B. B. and M., included within a strip of land 220 feet wide lying 80 feet Northeasterly and 140 feet Southwesterly of the following described line: Beginning at a point in the north line of the southwest quarter of said Section 25, distant thereon S. 89° 49' 38" W., 583.19 feet from a 2" iron pipe with a brass cap set at the center of said Section 25; thence N. 31° 43' 00" W., 3121.85 feet to a point in the north line of Section 25 distant thereon N. 89° 56' 16" E., 455.13 feet from a Los Angeles County monument marking the northwest corner of said Section 25 of said Section 25. CONDITIONS NOT COPIED. Accepted by the State of California November 16, 1950 #3313 Copied by McWatters Jan. 30; 1951; Compared by Hostetler. PLATTED ON INDEX MAP NO. Γ 17 BY Burns 5-21-51 PLATTED ON CADASTRAL MAP NO. BY PLATTED ON ASSESSOR'S BOOK NO. 382 BY BY Runco 7-6-51 CHECKED BY CROSS REFERENCED Recorded in Book 35058, page 388, Official Records, Dec. 8, 1950 Grantor: Fannie May Scoville, a widow. State of California Grantee: Nature of Conveyance: Grant Deed Date of Conveyance: October 17, 1950 C.S.B-1139 Consideration: Granted for: Description: The westerly 27 feet of Lot 1 and all of Lot 2, 3, 4, 11 and 12, and that portion of lot Marked "Mrs. Foote" as shown on map of Mrs. J. H. Hood's Tract, as per map recorded in Book 9, page 9, of Miscellaneous Records, in the office of the County Recorder of said County, lying Westerly of a line extending from the northeasterly corner of said Lot 2 to a point in the southerly line of Lot 15 of said tract, distant Westerly thereon 160.34 feet from the southeasterly corner of said Lot 15.

PARCEL 2. That portion of Colorado Street, vacated by Ordinance No. 1749 of the said City of Pasadena, described as follows:

Beginning at a point marked by a 2-inch Iron Pipe set in the south boundary line of Lot 4 of Mrs. J. H. Hood's Tract, as per map recorded in Book 9, page 9, of Miscellaneous Records, in the office of the County Recorder of said County, said point being distant 4 feet Easterly of the southwesterly corner of said Lot 4 and at the present northeast corner of Grand Avenue and Colorado Street; thence N. 89° 30' 15" E., along the north line of Colorado Street, 464.21 feet to a point; thence Southwesterly on a curve concave to the Northwest, having a long chord bearing S. 54° 20' 18 concave to the Northwest, having a long chord bearing S. 54° 20' 18" W., and a radius of 40 feet, a distance of 42.10 feet to a point; W., and a radius of 40 feet, a distance of 42.10 feet to a point, thence S. 84° 29' 30" W., 327.76 feet to a point; thence Westerly on a curve to the right, tangent to the last mentioned course, having a delta of 24° 16' 40" and a radius of 179 feet, a distance of 75.85 feet to a point; thence compounding on a curve to the right having a delta of 70° 41' 50" and a radius of 45 feet, a distance of 55.53 feet to the point of beginning.

EXCEPT that portion of said land lying East of the Southerly prolongation of the east line of the west 27 feet of Lot 1 of Mrs. J. H. Hood's Tract, as per map recorded in Book 9, page 9 of said Miscellaneous Records.

Accepted by the State of California November 15, 1950 #3305 Copied by McWatters Jan. 31, 1951; Compared by Hostetler.

BY DUTCH 5-7-51 8 PLATTED ON INDEX MAP NO.

PLATTED ON CADASTRAL MAP NO. BY

PLATTED ON ASSESSOR'S BOCK NO. 52 BY

CHECKED BY CROSS REFERENCED BY Garcia . 2-11-54

Recorded in Book 35058, page 402, Official Records, Dec. 8, 1950 Harry McKenzie Ralphs, a single man, James Lloyd Ralphs and Edna L. Ralphs, husband and wife, Mary M. Ralphs, also Grantor: known as Mary Melvina Ralphs, a widow, Florence Irva Smith, also known as Florence Irva Ralphs, a married woman dealing as her separate property, Marion Lauretta Ernenwein, also known as Marion Lauretta Ralphs, an unmarried woman, Clarence Leroy Ralphs and Mabel I. Ralphs, husband and wife, John Glen Ralphs and Barbara J. Ralphs, husband and

(John Glen Ralphs is also known as John Glenn Ralphs) wife. State of California Grantee: Nature of Conveyance: Easement

Date of Conveyance: June 30, 1950 C.S.B-2018-18 C.S. B-2389 Consideration:

Consideration: Granted for: <u>Highway purposes</u> - Cuail Lake School Road Description: That portion of the N. W. 1/4 of the S. W. 1/4 of Section 12, T. 8 N., R. 19 W., S.B.B. & M., included with a strip of land 60 feet wide lying 30 feet on each side of the following described center line: Commencing at a point in the west line of said Section 12 distant S. 1° 23' 05" W., 210.59 feet from a one-inch iron pipe marking the west 1/4 corner of said Section 12; thence S. 81° 41' 26" E., a distance of 971.30 feet; thence S. 28° 18' 34" W., a distance of 148.99 feet to the True Point of Beginning of this description; thence S. 28° 18' 34" W., a distance of 643.49 feet to the point of tangency thereof with a curve, concave Northwesterly, having a of tangency thereof with a curve, concave Northwesterly, having a radius of 50.00 feet; thence Southwesterly along said curve an arc

distance of 55.04 feet to the point of tangency thereof with a line parallel with and distant 30.00 feet Northerly, measured at right angles, from the northerly line of that certain parcel of land des-cribed in deed to Quail Lake School District of Los Angeles County, recorded in Book 15659, ePige 1280 of Official Records, in the office of the County Recorder of Said County: thence along said last men-tioned parallel line (S. 88° 36' 05" (E.), a distance of 560.78 feet to the west line of said Section 12. To be known as Quail Lake School Road. Action EXCEPT that portion included within Quail Lake School, Road, 40.00 feet wide, as described in deed to said County recorded in Bock 15629 at page 126 of said Official Records. ALSO EXCEPT that portion included within Fort Tejon Road as des-cribed in deed to said County, recorded in Bock (1417) at page (165) cribed in deed to said County, recorded in Book (1417) at page (165 ₽ G of Deeds, in the office of said Recorder. Accepted by the State of California August 10, 1950 -p:2-2947 'ecorded #3306 Copied by McWatters Jan. 31, 1951; Compared by Hostetler. PLATTED ON INDEX MAP NO. BY Burns 5-21-51 17 PLATTED ON CADASTRAL MAP NO. BY tnq PLATTED ON ASSESSOR'S BOOK NO. BY should CHECKED BY CROSS REFERENCED BY Garcia 2-11-54 рe Recorded in Book 35058, page 426, Official Records, Dec. 8, 1950 Grantor: Harry McKenzie Ralphs, a single man, James Lloyd Ralphs and Edna L. Ralphs, husband and wife, Mary M. Ralphs, a widow, Florence Irva Smith, also known as Florence Irva ў Ю -See E:21-287 Ralphs, a married woman dealing as her separate property, Marion Lauretta Ernenwein, also known as Marion Lauretta Ralphs, an unmarried woman, Clarence Leroy Ralphs and Mabel I. Ralphs, husband and wife, John Glen Ralphs and Barbara J. Ralphs, husband and wife. (John Glen Ralphs, also known as John Glenn Ralphs) State of California Grantee: Nature of Conveyance: Grant Deed . Date of Conveyance: June 30, 1950 (and F.M. 12010-18 Consideration: 20 Granted for: Freeway That portion of the North 1/2 of the S.W. 1/4 of Section 12, T. 8 N., R. 19 W., S.B.B. & M., included within the following described boundaries: Beginning at a point in the west line of said Section 12, distant thereon S. 1° 23' 05" W., 119.93 feet from a 1 inch iron pipe marking the West 1/4 corner of said Section 12: thence [®] Description: (1) S. 81° 41' 26" E., a distance of 809.23 feet; thence (2) N. 56° 30' 11" E., a distance of 165.01 feet; thence (3) N. 8° 18' 34" E., to the southerly line of that certain parcel of land described in deed to James Lloyd Ralphs recorded in Book 15640, page 23 of Official Records, in the office of the County Recorder of said County; thence (4) Easterly along said southerly line to a line parallel with and distant 100.00 feet Easterly, measured at right angles, from that course above-described as having a bearing of N. 8° 18' 34" E; thence (5) Along said parallel line S. 8° 18' 34" W., to a point which is distant S. 81° 41' 26" E., 100.00 feet from the northeasterly ex-tremity of that certain course hereinabove described as having a

bearing of N. 56° 30' 11" E., and a length of 165.01 feet; thence (6) S. 49° 49' 52" E., a distance of 208.40 feet to the Easterly prolongation of course (1) herein; thence (7) Along said prolonged course S. 81° 41' 26" E., a distance of 1100.00 feet; thence (8) N. 8° 18' 34" E., to the southerly line of the 100-foot State highway right of way shown on County Surveyor's Map No. B-593 on file in the office of the Surveyor of said County; thence (9) Along said southerly line S. 70° 16' 48" E., a distance of 400.00 feet; thence (10) S. 8° 18' 34" W., a distance of 237.41 feet; thence (11) N. 78° 57' 37" W., a distance of 92.20 feet; thence (12) N. 63° 15' 20" W., a distance of 316.23 feet to a line parallel with and distant 180.00 feet Southerly, measured at right angles, from that certain course hereinabove described as having a bearing of S. 81° 41' 26" E., and a length of 1100.00 feet; thence (13) Along said parallel line N. 81° 41' 26" W., a distance of 1307.83 (15) Along Sale parallel feet; thence (14) S. 63° 18' 34" W., a distance of 32.77 feet; thence (15) S. 28° 18' 34" W., a distance of 33.21 feet; thence (16) N. 81° 41' 26" W., a distance of 63.85 feet to a line parallel with and distant 60.00 feet Northwesterly, measured at right angles, from the course above described as having a bearing of S. 28° 18' 34" W., and a length of 33.21 feet; thence (17) Along said last mentioned parallel line N. 28° 18' 34" E., a distance of 33.21 feet; thence (18) N. 26° 41' 26" W., a distance of 22.94 feet to a line parallel (18) N. 26° 41' 26" W., a distance of 22.94 feet to a line parallel with, distant 180.00 feet Southerly, measured at right angles, from that certain course above described as having a bearing of S. 81° 41' 26" E., and a length of 809.23 feet; thence (19) Along said last mentioned parallel line N. 81° 41' 26" W., a distance of 875.69 feet to said west line of Section 12; thence (20) Along said west line, N. 1° 23' 35" E., a distance of 181.32 feet to the said point of beginning. EXCEPT that portion included within Fort Tejon Road as described in deed to the Gounty of Los Angeles recorded in Book 1417 at page 165 of Deeds, in the office of Said County Recorder. SUBJECT to an easement for public road purposes over that portion included within Quail Lake School Road, 40.00 feet wide, as described in deed to said County recorded in Book 15629 at page 126 of said Official Records. This Conveyance is made for the purpose of a freeway and the grantors This Conveyance is made for the purpose of a freeway and the grantors hereby release and relinquish to the grantee any and all abutter's rights of access, appurtenant to grantors' remaining property, in and Other Conditions Not copied. to said freeway. Accepted by the State of California August 10, 1950 #3307 Copied by McWatters Jan. 31, 1951; Compared by Hostetler. 17 BY BURNS 5-21-51 PLATTED ON INDEX MAP NO. PLATTED ON CADASTRAL MAF NO. BY PLATTED ON ASSESSOR'S BOCK NC. 122 BY BY Ehnes CHECKED BY CROSS REFERENCED 4-26-55

E-104

49

50 Recorded in Book 35065, page 239, Official Records, Dec. 11, 1950 Grantors: The Times-Mirror Company, a corporation, and Chandis Securities Company, a corporation, formerly Southwest Land Company, a corporation. Grantee: <u>State of California</u> Nature of Conveyance: Grant Deed C.S. B-1823-3 Date of Conveyance: May 12, 1950 2-.9 M. B. Consideration: \$24,000.00 Granted for: Description: The northwesterly 150 feet of the southeasterly 300 feet of Block 7 of the Wadsworth and Hollister Tract, in the City of Santa Monica, as per map recorded in Book 2, pages 9 and 10 of Maps, in the office of the County Recorder of said County. TOGETHER with all right, title and interest of grantors in and to any land lying oceanward of the property above described, and above the mean high tide line of the Pacific Ocean and between the projection oceanward of the side lines of said property. SUBJECT to right of way of record. Accepted by State of California, August 28, 1950. #1231 copied by Hostetler, Jan. 31, 1951; compared by McWatters. 21 PLATTED ON INDEX MAP NO. 21 BY DUTCH 5-17-51 PLATTED ON CADASTRAL MAP NO. BY PLATTED ON ASSESSOR'S BOOK NO. 128 BY CHECKED BY CROSS REFERENCED BY Ehnes A-26-55 Recorded in Book 35070, page 196, Official Records, Dec. 11, 1950 Grantor: Adeline L. Harvey, a single woman Grantee: <u>State of California</u> Nature of Conveyance: Grant Deed Date of Conveyance: November 9, 1950 Consideration: Granted for: (<u>Accepted for public purposes</u>) Description: Lot 18 of Tract No. 9389, as shown on map recorded in Book 149, pages 64 and 65, of Maps, in the office of the County Recorder of said County. Conditions not copied. Pertains to oil rights, etc. Accepted by State of California, Nov. 24, 1950 #3469 Copied by Hostetler, Jan. 31, 1951; compared by McWatters. PLATTED ON INDEX MAP NO. 36 BY Danvers 5-15-51 36 PLATTED ON CADASTRAL MAP NO. BY PLATTED ON ASSESSOR'S BOOK NO. 39200 BY CROSS REFERENCED BY Donegan CHECKED BY 3-28-51 Recorded in Book 35070, page 184, Official Records, Dec. 11, 1950 Grantors: Charles K. Baltz and Willy M. H. Baltz, both single men Grantee: <u>State of California</u> Nature of Conveyance: Grant Deed Date of Conveyance: Nov. 2, 1950 Consideration: Granted for: Freeway Description: That portion of Lot 40 of Tract No. 4704, as per map recorded in Book 50 at Page 45 of Maps, in the office of the County Recorder of said County, described as follows: Beginning at the southeasterly corner of said lot; thence west-erly along the southerly line of said lot to the southwesterly cor-ner thereof; thence along the westerly line of said lot, N.0°25'00" W., a distance of 52.10 feet; thence along a line bearing S. 86° 12' 20" E., a distance of 36.49 feet, more or less, to the point of tangency thereof with a curve, concave Northwesterly, having a radius of 15.00 feet; thence Northeasterly along said curve, through an angle of 94° 12' 40", an arc distance of 24.66 feet to the point of tangency thereof with the easterly line of said lot; thence along said easterly line, S. 0° 25' 00" E., 64.03 feet, more or less, to the said point of beginning. EXCEPTING therefrom that portion of said lot 40 conveyed to State EXCEPTING therefrom that portion of said Lot 40 conveyed to State of California by deed recorded in Book 17026 at Page 279 of Official Records, in the office of said County Recorder. This conveyance is made for the purposes of a freeway. Other conditions not copied. Accepted by State of California, November 24, 1950. #3470 Copied by Hostetler, Jan. 31, 1951; compared by McWatters. BY 5-7-51 OUTCH 8 PLATTED ON INDEX MAP NO. PLATTED ON CADASTRAL MAP NO. BY

PLATTED ON ASSESSOR'S BOOK NO. BY

CROSS REFERENCED BY Donegan 5-24-5/ CHECKED BY

Recorded in Book 34931, page 117, Official Records, Dec. 12, 1950 Entered in Judgment Book 2220, page 111, December 7, 1950

THE STATE OF CALIFORNIA, acting by and through the State Public Works Board,

FOUCE AMUSEMENT ENTERPRISES, a

vs.

Plaintiff,

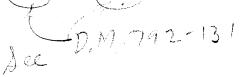
FINAL	No. 5 ORDER	65171 AND D	ECREE
OF COI	DEMNA	TION A	s TO
PARCE	<u> </u>	M. 120	013

corporation, et al., Defendants, IT IS NOW ORDERED, ADJUDGED AND DECREED that the fee simple title to Parcel 7, hereinafter described, for the public purpose described in the complaint of plaintiff heretofore filed in the above-entitled proceeding, be and the same is finally condemned for the public use and purpose set forth in said complaint, and

the plaintiff, the State of California, is hereby declared to be the sole owner of the real property hereinafter described; That the public purpose for which the fee simple title as to said property hereinbefore referred to and hereinafter described is required is for use as a site for the construction of a State office building in furtherance of the postwar building program.

The property hereinabove referred to is all that certain real property, referred to in the complaint herein as Parcel 7, situate, lying and being in the City of Los Angeles, County of Los Angeles, State of California, particularly described as follows to wit:

That portion of lot 4 in block 2 1/2 of Ord's Survey, in the city of Los Angeles, county of Los Angeles, state of California, as per map recorded in Book 53 pages 66 et seq., Miscellaneous Records, designated "Portion of lot belonging to L.N. Breed" on the map made a part of and recorded with the agreement and deed in partition recorded in book 792 page 131 of deeds.



IT IS FURTHER ORDERED, ADJUDGED AND DECREED that:
Upon nomination by Lillian May Moore, the life tenant of the real property concerned in this final order, Mervyn J. O'Neill, of San Francisco, and E. B. Surville, of Los Angeles, are hereby designated Trustees and, upon their filing a bond according to law in the sum of \$72,000.00, if given by a surety company authorized by law to furnish such bond, the afore-mentioned 72,000.00 shall be delivered to said Mervyn J. O'Neill and E. B. de Surville, in trust, and they shall administer the trust in accordance with the following:
(a) The Trustees shall invest and reinvest the trust property in accordance with the powers and limitations contained in Civil Code Section 2261, including any changes and modifications that may from time to time be enacted pertaining to that section.
(b) Out of the income derived by the Trustees from the trust estate, the Trustees shall first pay all the necessary costs and expenses of administering and protecting this trust. The remainder of the income, hereinafter called net income, shall be distributed as herein provided.

(c) The Trustees shall pay the net income to Lillian May Moore in convenient installments not more frequently than monthly, and at least semi-annually the Trustees shall render to Lillian May Moore statements of account showing the condition of the trust estate.
(d) Upon the death of Lillian May Moore, the trust hereby granted shall terminate and the Trustees, after deducting their expenses, shall thereupon transfer, pay over, deliver and convey said trust estate, with all its accumulations and all undistributed net income, to the heirs of Lillian May Moore, as such heirs may be determined by the intestate laws of the State of California then in effect, and in proportions that shall also be in accordance with such laws.
2. Upon receipt by the Clerk of a document signed by Mervyn J.
ONNeill andE. B. de Surville, as Trustees, making William P. Gray, of the firm of Gray, Binkley & Pfaelzer, their egent for the purpose of receiving from the Clerk of the Gourt the aforementioned \$\frac{272,000.00}{272,000.00}, the Clerk of the Sourt the aforementioned \$\frac{272,000.00}{272,000.00}, the Clerk of the Sourt shall make the payment of said money to the Trustees through the said agent.
IT IS FURTHER ORDERED, ADJUDGED AND DECREED that the costs and expenses of this action incurred by the defendants Josephine Moore Dillman, Lillian May Moore, Lillian Dillman Amark, Dean Dillman, Jr.; Corinne Dillman, Bradford Dillman and Judith Lynn Amark, all three under the age of twenty-one years, by Dean Dillman, both under the age of twenty-one years, by Dean Dillman, their guardian ad litem; and Moore Moran and Michaela Moran, both under the age of twenty-one years, by Dean Dillman, both under the said agent.
IT IS FURTHER ORDERED, ADJUDGED AND DECREED that upon filing a copy of this final order of condemantion with the County Recorder of the County of Los Angeles, State of California, the fee simple title to the property hereinbefore described shall vest in the State of California, plaintiff abo

Done in open court this 6 day of December, 1950. C. L. KINCAID

4-26-55

		of the Superior Court
#3218 Copi	ed by McWatters Feb. 5, 1951;	Compared by Hostetler.
PLATTED ON	INDEX MAP NO.	BY
PLATTED ON	CADASTRAL MAP NO.	ВТ
PLATTED ON	ASSESSOR'S BOOK NO. 22	BY
CHECKED BY	CROSS REFERENCED	BY Ebnes

Recorded in Book 35070, page 188, Official Records, Dec. 11, 1950 Grantors: Vern Ferguson and Letha J. Ferguson, husband and wife Grantee: State of California Nature of Conveyance: Grant Deed Date of Conveyance: Sept. 21, 1950 F.M. 12010-6 Consideration: Granted for: Freeway Description: Freeway Description: That portion of the East 2-1/2 acres of the S. 1/2 of the W. 1/2 of the E. 1/2 of the N.W. 1/4 of the N.W. 1/4 of Section 25; T. 5 N., R. 17 W., S.B.B.& M., and of the E. 1/2 of the S.E. 1/4 of the N.W. 1/4 of the N.W. 1/4 of said Section 25, lying Northeasterly of a line (and its prolongations) which is parallel with and distant Southwesterly 140 feet, measured at right angles from the following described line: Beginning at a point in the south line of the N.W. described line: Beginning at a point in the south line of the N.W. 1/4 of said Section 25, distant thereon S 89° 49' 38" W., 583.19 feet from a 2" iron pipe with a brass cap set at the center of said Section 25; thence N. 31° 43' 00" W., 3121.85 feet to a point in the north line of said Section 25, distant thereon N. 89° 56' 16"E., described line: 455.13 feet from a standard Los Angeles County Survey Monument marking the northwest corner of said Section 25. EXCEPTING the east 66 feet of said E. 1/2 of the S.E. 1/4 of the N.W. 1/4 of the N.W. 1/4 of Section 25. ALSO EXCEPTING from said E 1/2 of the S.E. 1/4 of the N.W. 1/4 of the N.W. 1/4 of Section 25, that portion thereof lying Northeasterly of the center line of the 20 foot right of way of the Southern California Gas Company as recited in deed recorded in Book 14991, page 153 of Official Records of said County. This conveyance is made for the purpose of a freeway. Conditions not copied. Accepted by State of California, Nov. 16, 1950. #3471 Copied by Hostetler, Feb. 7, 1951; compared by McWatters. BY Burns 5-21-51 PLATTED ON INDEX MAP NO. 17 17 PLATTED ON CADASTRAL MAP NO. BY PLATTED ON ASSESSOR'S BOOK NO. BY CHECKED BY CROSS REFERENCED BY Ehnes 4-26-55 Recorded in Book 35070, page 194, Official Records, Dec. 11, 1950 Grantors: George W. Conrad and Madge S. Conrad, husband and wife State of California Grantee: Nature of Conveyance: Grant Deed F.M. 10248-1 Date of Conveyance: Oct. 5, 1950 F. M. 12401-3 Consideration: Granted for: (Accepted for public purposes) Description: Lots 24 and 25 of Tract No. 9423, as per map recorded in Book 133, pages 30 to 33 inclusive of Maps, in the office of the County Recorder of said County. Conditions not copied. Pertains to oil rights, etc. Accepted by State of California, Nov. 24, 1950. #3472 Copied by Hostetler, Feb. 7, 1951; compared by McWatters. 62 OK PLATTED ON INDEX MAP NO. BY PLATTED ON CADASTRAL MAP NO. BY PLATTED ON ASSESSOR'S BOOK NO. 102 BY CHECKED BY CROSS REFERENCED BY Donegan 3-8-51

E-104

53

Grantor:

Grantee:

Date of Conveyance: October 11, 1950 Consideration: Public Highway Granted for: That portion of Lot 343 of Tract No. 8115, as per map recorded in Book 88 at Pages 49 and 50 of Maps, in the Description: office of the County Recorder of said County, described as follows: Beginning at a point on the westerly line of said lot, distant 18.94 feet Northerly from the southwesterly corner of said lot; thence Southeasterly along a curve concave Northeasterly, tangent to said westerly line at said point of beginning and having a radius of 15.00 feet, through an angle of 119° 11° 03°, an arc distance of 31.20 feet to a point of reverse curve; thence Northeasterly along a curve concave Southeasterly and having a radius of 1047.00 feet, through an angle of 2° 01' 45", an arc distance of 37.08 feet to a point on the easterly line of said lot, distant 23.25 feet Northerly from the southeasterly corner of said lot; thence Southerly along said easter-ly line, 23.25 feet to said southeasterly conner; thence Westerly a along the southerly line of said lot a distance of 55.00 feet to said southwesterly corner; thence Northerly along said westerly line, 18.94 feet to the said point of beginning. This conveyance is made for the purpose of a freeway and adjacent outer highway, and the grantors hereby release and relinquish to the grantee any and all abutter's rights, including access rights, appurtenant to grantors' remaining property, in and to said freeway, provided, however, that such remaining property shall abut upon and have access to said outer highway which will be connected to the freeway only at such points as may be established by public authority. Accepted by the State of California November 24, 1950 #3679 Copied by McWatters Feb. 7, 1951; Compared by Hostetler. BY 5-7-51 DUTCH G 8 PLATTED ON INDEX MAP NO. PLATTED ON CADASTRAL MAP NO. BY PLATTED ON ASSESSOR'S BOOK NO. BY 449-2 CHECKED BY CROSS REFERENCED BY Donegan 6-11-51 Recorded in Book 34934, page 14, Official Records, Dec. 12, 1950 Grantor: Ruth List Wright, a married woman who acquired title as Ruth E. List, a single woman. Grantee: <u>State of California</u> Nature of Conveyance: Grant Deed Date of Conveyance: November 20, 1950 Consideration: Granted for: <u>Public highway purpeses</u> Description: That portion of Lot 10 in Block 105 of the Bellevue Terrace Tract, as per map recorded in Book 1, page 462, and in Book 2, page 585, of Miscellaneous Records, and of Lot 10 in Block 16 of the Subdivision of Lots 500, 501, 502 and 503 of the Reservoir Lands, as per map recorded in Book 42, page 409, of Deeds; all in the office of the County Recorder of said County, described as a whole as follows:

Recorded in Book 34934, page 4, Official Records, Dec. 12, 1950

State of California

Nature of Conveyance: Grant Deed

Charles G. Olson and Esther L. Olson, husband and wife.

the County Recorder of said County, described as a whole as follows:

Beginning at the most northerly corner of said Lot 10 in said Block 16; thence S. 52° Ol' 19" E. along the northeasterly line of said Lot 10 in said Block 16 to the most easterly corner thereof; thence Southwesterly along the southeasterly lines of said Lot 10 a dis-tance of 19.00 feet; thence N. 52° Ol' 19" W., parallel with said Northeasterly line a distance of 141.34 feet; thence Northwesterly along a curve, tangent to said last described course, concave to the Southwest and having a radius of 268 00 feet through an angle the Southwest and having a radius of 268.00 feet, through an angle of 5° 03' 54", an arc distance of 23.69 feet to a point in the northwesterly line of said Lot 10 in said Block 16, distant 20.05 feet Southwesterly from said most northerly corner of said Lot 10 in said Block 16; thence Northeasterly along said northwesterly line a distance of 20.05 feet to said point of beginning. Accepted by the State of California December 6, 1950 #3680 Copied by McWatters Feb. 7, 1951; Compared by Hostetler. 9 BY Donegan 9 PLATTED ON INDEX MAP NO. PLATTED ON CADASTRAL MAP NO. BY PLATTED ON ASSESSOR'S BOOK NO. 246 BY BY Donegan 4-27-51 CHECKED BY CROSS REFERENCED Recorded in Book 34934, page 8, Official Records, Dec. 12, 1950 Grantor: Horace S. Shaw and Jeanetta O. Shaw, husband and wife. Grantee: State of California Nature of Conveyance: Grant Deed Date of Conveyance: September 11, 1950 C.S. B-1979 Sheet 1 Consideration: Granted for: Lot 21 in Tract No. 7111 as shown on map recorded in Book 81, pages 87 and 88, of Maps, in the office of Description: the County Recorder of said County. Accepted by the State of California October 3, 1950 #3681 Copied by McWatters Feb. 7, 1951; Compared by Hostetler. 30 BY Donegan 30 . PLATTED ON INDEX MAP NO. PLATTED ON CADASTRAL MAP NO. BY PLATTED ON ASSESSOR'S BOOK NO. 380-Z BY CROSS REFERENCED BY Donegan 4-27-51 CHECKED BY Recorded in Book 34934, page 26, Official Records, Dec. 12, 1950 Grantor: Clark W. Hamilton and Mary D. Hamilton, husband and wife. Grantee: <u>State of California</u> Nature of Conveyance: Grant Deed Date of Conveyance: October 31, 1950 C.S. B-1979 Sneet 1 Consideration: Freeway Granted for: That portion of Lot 11 in Block D of Tract No. 5728 Description: as shown on map recorded in Book 68, page 10 of Maps, in the office of the County Recorder of said County, described as follows: Beginning at a point in the northerly line of said lot, distant Westerly thereon, 24.35 feet from the northeasterly corner of said lot; thence Easterly, along said northerly line, 24.35 feet to said northeasterly corner; thence Southerly along the easterly line of said lot; a distance of 40.00 feet to the southeasterly corner of said lot; thence Westerly along the southerly line of said E-104

55

lot, a distance of 33.05 feet; thence Northerly in a direct line to said point of beginning. This conveyance is made for the purposes of a freeway and the grantors hereby release and relinquish to the grantee any and all abutter's rights of access, appurtenant to grantor's remaining property, in and to said freeway, over and across said direct line. Accepted by the State of California November 24, 1950 #3682 Copied by McWatters Feb. 7, 1951; Compared by Hostetler. 30 BY 30 Donegan PLATTED ON INDEX MAP NO. BY PLATTED ON CADASTRAL MAP NO. PLATTED ON ASSESSOR'S BOOK NO. 390-2- BY Donegan 4-27-51 CROSS REFERENCED BY CHECKED BY Recorded in Book 34934, page 116, Official Records, Dec. 12, 1950 Theodore Rosenson and Celly G. Rosenson, husband and wife Grantor: and Robert Rosenson and Ann Rosenson, husband and wife. State of California Grantee: Nature of Conveyance: Easement (Highway) Date of Conveyance: August 17, 1950 B-1435-5 . C.S. Consideration: Granted for: Public Highway That portion of Lot 2 of Gunn & Hazzard's Plat of the Description: Cullen Tract, being a part of the Colima Tract of the Santa Gertnudes Grant, as per map recorded in Book 5, page 406, and in Book 34, page 64 of Miscellaneous Records of said County, particularly described as follows: Beginning at a point in the Northwesterly line of said Lot 2, dis-Beginning at a point in the Northwesterly line of said Lot 2, dis-tant thereon North 40° 33' 55" East, 252.59 feet from the most West-erly corner thereof; thence South 49° 49' 40" East, 20.00 feet; to the true point of beginning of this description; thence South 49° 49' 40" East, 30.00 feet; thence parallel with said Northwesterly line, South 40° 33' 55" West, 195.24 feet; thence North 49° 52' 58" West, 30.00 feet; thence parallel with said Northwesterly line, North 40° 33' 55" East, 195.27 feet to the true point of beginning. SUBJECT to all conditions, covenants, easements and rights of way of record. Accepted by the State of California November 29th, 1950 #3683 Copied by McWatters Feb. 7, 1951; Compared by Hostetler. 34 BY BURNS 6-8-51 PLATTED ON INDEX MAP NO. PLATTED ON CADASTRAL MAP NO. BY تە ئۇچى تەركى ت PLATTED ON ASSESSOR'S BOOK NO. BY CHECKED BY CROSS REFERENCED BY Ehnes 4-29-55

Recorded in Book 35086, page 240, Official Records, Dec. 14, 1950 Grantors: Wilbur George and Nora George, husband and wife Grantee: <u>State of California</u> Nature of Conveyance: Grant Deed Date of Conveyance: Sept. 14, 1950 C.S.B. 2022-2 Consideration:

Granted for: Freeway

Description: That

7.

That portion of the S.E 1/4 of Section 21, T. 1 N., R. 17 W., S.B.B.& M., described as follows: Beginning at the intersection of the southerly line of the 160 foot strip of land described in deed to the

State of California, recorded in Book 23891, Page 415 of Official Records, in the office of the County Recorder of said County, with the westerly line of said S. E. 1/4 of Section 21; thence Easterly along said southerly line a distance of 187.17 feet to the easterly line of that certain parcel of land described in deed to Wilbur George et ux, recorded in Book 30306, page 203 of said Official Records; thence along said easterly line, S.0°27'08" W., a distance of 51.14 feet; thence S. 84° 14' 33" W., a distance of 187.95 feet to said westerly line; thence along said westerly line, N. 0° 25' 58" E., a distance of 57.98 feet to the point of beginning.

 N. 0° 25' 58" E., a distance of 57.98 feet to the point of beginning. EXCEPT that portion thereof, conveyed to the State of California
 by deed recorded in Book 14302 page 296 of said Official Records.
 Conditions not copied.
 Accepted by State of California Nov. 22, 1950

Accepted by State of California, Nov. 22, 1950. #3335 Copied by Hostetler, Feb. 8, 1951; compared by McWatters.

PLATTED ON INDEX MAP NO.60 by G. Hoyes 9-11-51PLATTED ON CADASTRAL MAP NO.ByPLATTED ON ASSESSOR'S BOOK NO.ByCHECKED BYCROSS REFERENCEDBY GARCIA10-10-52

Recorded in Book 35086, page 244, Official Records, Dec. 14, 1950 Grantor: Viola E. Middach, a married woman Grantee: State of California Nature of Conveyance: Quitclaim Deed Date of Conveyance: October 20, 1950 Consideration: Granted for: Freeway Description: That portion of the S.E. 1/4 of Section 21, T. 1 N.,R.

Description. That portion of the S.E. 1/4 of section 21, 1. N.N. 17 W., S.B.B.& M., described as follows: Beginning at the intersection of the southerly line of the 160 foot strip of land described in deed to the State of California, recorded in Book 23891, Page 415 of Official Records in the office of the County Recorder of said County, with the westerly line of said S.E. 1/4 of Section 21; thence Easterly along said southerly line a distance of 187.17 feet to the easterly line of that certain parcel of land described in deed to Wilbur George, et ux, recorded in Book 30306, page 203 of said Official Records; thence along said easterly line, S. 0° 27' 08" W., a distance of 51.14 feet; thence S. 84° 14' 33" W., a distance of 187.95feet to said westerly line; thence along said westerly line, N. 0°25'58" E., a distance of 57.98 feet to the point of beginning. EXCEPT that portion thereof, conveyed to the State of California by deed recorded in Book 14302, page 296 of said Official Records. Conditions not copied. Accepted by State of California, Nov. 22, 1950. #3336 Copied by Hostetler, Feb. 8, 1951; compared by McWatters. PLATTED ON INDEX MAP NO. PLATTED ON CADASTRAL MAP NO. PLATTED ON ASSESSOR'S BOOK NO. PLATTED ON ASSESSOR'S BOOK NO. BY

CHECKED BY	CROSS REFERENCED	BY GARCIA	10 - 10 - 52

E-104

57

Recorded in Book 35086, page 304, Official Records, Dec. 14, 1950 Grantor: Transmix Corporation Grantee: <u>State of California</u> Nature of Conveyance: Grant Deed Date of Conveyance: July 17, 1950 C.S.B-190-2 Consideration: Granted for: <u>(Accepted for public purposes</u>) Description: The Northerly 21 feet of the west half of Lot 2 of Tract 901, as shown on map recorded in Book 16, Pages 174 and 175 of Maps, in the office of the County Recorder of said County. Accepted by State of California, Nov. 28, 1950. #3337 Copied by Hostetler, Feb. 8, 1951; compared by McWatters. 4.4 44 BY Parsons \$/2/51 PLATTED ON INDEX MAP NO. PLATTED ON CADASTRAL MAP NO. ΒY PLATTED ON ASSESSOR'S BOOK NO. 768 BY CHECKED BY CROSS REFERENCED BY Garcia 1-28-54 Recorded in Book 35086, page 298, Official Records, Dec. 14, 1950 Grantors: Frank Kiefer and Floy Kiefer, husband and wife State of California Grantee: Nature of Conveyance: Grant Deed Date of Conveyance: Oct. 31, 1950 Consideration: Granted for: Freeway That portion of Lot 138 of Tract No. 4704, as per map recorded in Book 50, at page 45, of Maps, in the office of the County Recorder of said County, described Description: as follows: Beginning at a point on the westerly line of said lot, distant thereon 34.87 feet Northerly from the southwesterly corner of said lot; thence Southerly along said westerly line, 34.87 feet to said southwesterly corner; thence Easterly along the southerly line of said lot to the southeasterly corner thereof; thence Northerly along the easterly line of said lot, a distance of 32.44 feet; thence Westerly along a curve concave Northerly and having a radius of 1174 feet to the said point of beginning. EXCEPT that portion thereof included within the southerly 31 feet of said lot beginning. EXCEPT t 31 feet of said lot. This conveyance is made for the purposes of a freeway. Conditions not copied. Accepted by State of California, Nov. 28, 1950 #3338 Copied by Hostetler, Feb. 8, 1951; compared by McWatters. BY 5-7-51 OUTCH PLATTED ON INDEX MAP NO. 8 PLATTED ON CADASTRAL MAP NO. BY PLATTED ON ASSESSOR'S BOOK NO. 4 3600 BY CHECKED BY CROSS REFERENCED 5-25-50 BY Donegan

Recorded in Book 35107, page 186, Official Records, Dec. 18, 1950 Entered in Judgment Book 2221, page 20, Dec. 11, 1950 THE PEOPLE OF THE STATE OF CALIFORNIA,) acting by and through the department) No. 561587 _of public works, Plaintiff, Parcel 25 VS.

Defendants

FINAL ORDER OF CONDEMNATION

f

F.M. 11291

NOW, THEREFORE, IT IS HEREBY ORDERED, ADJUDGED AND DECREED that the following described parcel of real property be, and it is hereby, condemned in fee to become the property of plaintiff for the uses and purposes set forth in said complaint, to wit, for a freeway, the said real property being situate in the County of Los Angeles, State of California, and more particularly described as follows:

<u>PARCEL 25</u>: A right of way in fee for freeway purposes in and to Lot 75 and 76 of Tract No. 6144, in the County of Los Angeles, as per map recorded in Book 66, pages 29 and 32, inclusive, of Maps, in the office of the County Recorder of said County.

EXCEPTING THEREFROM those portions thereof described as a whole as follows: Beginning at the northwesterly corner of said Lot 75; thence easterly along the northerly lines of said Lots 75 and 76 to the northeasterly corner of said Lot 76; thence southerly along the easterly line of said Lot 76, a distance of 62.43 feet; thence westerly in a direct line to a point on the westerly line of said Lot 75, distant thereon 62.32 feet southerly from said point of

beginning; thence northerly along said westerly line of said Lot 75, a distance of 62.32 feet to said point of beginning. SUBJECT to an easement for highway purposes over the southerly portions of said lots described in deed to the State of California recorded in Book 12432 at Page 146 of Official Records of said County.

Containing 4,520 square feet, in addition to that portion thereof included within said highway easement.

Conditions not copied. Dated: December 8, 1950.

i

ALOIS SCHELBERT, et al.,

Dated: Decen	nber 8, 195	0.	<u> C. L. K</u>		<u> </u>	
#2681 Copied	i by Hostet	ler, Feb.	Judge of 8, 1951;	the Super compared	ior Court by McWatters	з.
PLATTED ON I	INDEX MAP N	0.	7 _{BY}	Danvers	9-11-51	
PLATTED ON (CADASTRAL M	AP NO.	BY			
PLATTED ON A	ASSESSOR'S	BOOK NO.	433 BY	•		
CHECKED BY		CROSS REF	ERENCED BY	Ehnes		
				6-2-55		

Recorded in Book 35106, page 300, Official Records, Dec. 18, 1950 Grantor: Mauricia Berecochea,, a widow F.M. 20022 Grantee: <u>State of California</u> Nature of Conveyance: Grant Deed F. M. 12013-2 Date of Conveyance: October 30, 1950 M M 145 Consideration: Granted for: (Accepted for public purposes) Description: That portion of the City Lands of Los Angeles described

as follows: Beginning at a point in the south line of Aliso Street, 96 feet wide, as established by the City Engineer of said City, and as the same existed July 1, 1929, in the east face of a 2 story brick building, said point being distant S. 81° 07' 35" E., along said south line of Aliso Street, 244.79 feet from the east line of Alameda Street, 80 feet wide; as established by said City Engineer, and as it existed July 1, 1929; thence from said point of beginning, along the east face of said building, S. 9° 04' 55" W., 62.98 feet to the southeast face of said building. as follows: Beginning at a point in the south line of

corner of said building; thence S. 9°16'00" W., 138.54 feet to the

59

intersection of the west face of an old fence with the north line of Commercial Street, 50 feet wide, as established by said City Engineer, and as the same existed July 1, 1929; thence along said north line, N. 80° 55' 00" W., 53.03 feet to the east face of an old fence; thence along said east face, N. 3° 17' 30" E., 61.67 feet to an iron bar in the east prolongation of the east portion of the southerly line of Tract No. 171, as per map recorded in Book 15, page 74, of Maps, in the office of the County Recorder of said County; thence along said prolongation N. 80° 55' 00" W., 21.85 feet to the southeast corner of said Tract No. 171; thence along the east line of said tract; N. 10' 17' 00" E., 40.30 feet to the northeast corner of said tract; S. 79° 58' 00" E., 1.75 feet to the northerly line of said tract, S. 79° 58' 00" E., 1.75 feet to in Decree Quieting Title in Case No. 67144 of the Superior Court, in and for said County, a certified copy of said decree being recorded on December 28, 1909, in Book 4008, Page 107, of Deeds, in the office of said county Recorder; thence Northerly, along the westerly line of the land described in said exception "Second" to a line parallel with said south line of Aliso Street and distant 68.00 feet Southerly, measured at right angles therefrom; thence along said parallel line, S. 81° 07' 35" E., to a line drawn at right angles to said south line of Aliso Street through a point in said south line of Alameda Street; thence along said line so drawn at right angles, N. 8° 52' 25" E., 68.00 feet to said south line of Alise Street; thence along said south line, S. 81° 07' 35" E., 42.20 feet to the point of beginning. ALSO all right, title and interest in and to an easement over the east 5 feet of the land adjoining the above described parcel on the West, as provided for in the Decree of Distribution of the Estate of Charles Sarraute, deceased, a certified copy of which is recorded in B₀ok 963, page 124 of Deeds, in the office of said County Recorder. Accepted by State of Calif

PLATTED ON CADASTRAL MAP NO.BYPLATTED ON ASSESSOR'S BOOK NO.BYCHECKED BYCROSS REFERENCEDBYEhnes

Recorded in Book 35106, page 355, Official Records, Dec. 18, 1950 Grantors: Alan G. Orsborn and Dorothy C. Orsborn, husband and wife Grantee: <u>State of California</u> Nature of Conveyance: Grant Deed Date of Conveyance: November 30, 1950 Consideration: Granted for: <u>(Accepted for public purposes)</u> Description: That portion of Lot 4 in Block A of the Ganesha Park

Tract, as per map recorded in Book 14 at pages 74 and 75 of Maps, in the office of the County Recorder of said County, described as follows: Beginning at the southwesterly corner of said lot; thence along the westerly line of said lot, N. 11° 15' 05" W., a distance of 105.13 feet; thence N. 55° 11' 10" E., a distance of 74.40 feet to a point in the easterly line of said lot, distant Southerly thereon 121.42 feet from the northeasterly corner of said lot; thence S. 1° 30'00" E., a distance of 121.42 feet to the southeasterly corner of said

5-2-55

E., a distance of 121.42 feet to the southeasterly corner of said lot; thence S. 61° 03' 0," W., along the southerly line of said lot, a distance of 50 feet to said point of beginning.

61 Accepted by State of California, Dec. 6, 1950. #2808 Copied by Hostetler, Feb. 9, 1951; compared by McWatters. 19 PLATTED ON INDEX MAP NO. 49 BY Danvers 5-8-51 PLATTED ON CADASTRAL MAP NO. BY PLATTED ON ASSESSOR'S BOOK NO. 340-2 BY CROSS REFERENCED BY Donegan 6-21-51 CHECKED BY Recorded in Book 35106, page 312, Official Records, Dec. 18, 1950 Grantors: Clinton Robert Douglas and Dorothy Douglas, hus. & wife. State of California Grantee: Nature of Conveyance: Grant Deed Date of Conveyance: November 17, 1950 M.M. 176 Consideration: Granted for: <u>(Accepted for public purposes)</u> Description: Lot 11 of Tract No. 8377 as per map recorded in Book 103 at page 30 of Maps, in the office of the County Recorder of said County. Accepted by State of California, Dec. 4, 1950. #2809 Copied by Hostetler, Feb. 9, 1951; compared by McWatters. PLATTED ON INDEX MAP NO. 21 BY PLATTED ON CADASTRAL MAP NO. BY PLATTED ON ASSESSOR'S BOOK NO. 274 ΒY Ehnes CHECKED BY CROSS REFERENCED BY 6-15-55 Recorded in Book 35106, page 310, Official Records, Dec. 18, 1950 Grantors: Phillip E. Todd and Stella M. Todd, husband & wife State of California Grantee: Nature of Conveyance: Grant Deed Date of Conveyance: October 31, 1950 C.S. B-1979 Sheet 1 Consideration: Freeway Granted for: Description: That portion of Lot 8 in Block D of Tract No. 5728, as shown on map recorded in Book 68, page 10 of Maps, in the office of the County Recorder of said County, described as follows: Beginning at a point in the easterly line of said lot distant Northerly, 32.00 feet from the southeasterly corner of said lot; thence Southerly along said easterly line of said southeast corner; thence Westerly along the southerly line of said lot, a distance of 6.96 feet; thence Northerly in a direct line to said point of beginning.

This conveyance is made for the purposes of a freeway. Accepted by State of California, Nov. 24, 1950. #2810 Copied by Hostetler, Feb. 9, 1951; compared by McWatters.

30 BY Donegan 30 PLATTED ON INDEX MAP NO.

PLATTED ON CADASTRAL MAP NO.

PLATTED ON ASSESSOR'S BOOK NO. 390-Z BY

CHECKED BY

CROSS REFERENCED BY Donegan 4-27-51

BY

Recorded in Book 35106, Page 352, Official Records, Dec. 18, 1950 Grantors: Clinton E. Stevenson and Erma H. Stevenson, hus. & wife Grantee: State of California State of California Grantee: Nature of Conveyance: Grant Deed Date of Conveyance: December 1, 1950 M.M. 132 Consideration: Granted for: (Accepted for public purposes) Description: Lot 62 of Tract No. 1090, as shown on map recorded in Book 17, Page 183 of Maps, in the office of the County Recorder of said County. Accepted by State of California, Dec. 14, 1950 #2811 Copied by Hostetler, Feb. 9, 1951; compared by McWatters. PLATTED ON INDEX MAP NO. 4 BY PLATTED ON CADASTRAL MAP NO. BY PLATTED ON ASSESSOR'S BOOK NO. 224 BY CHECKED BY CROSS REFERENCED BY Ehnes 4-29-55 Recorded in Book 35096, page 298, Official Records, Dec. 15, 1950 Grantor: Roy Thomas Palmer and Wilma Jean Palmer, husband & Wife. Grantee: <u>State of California</u> Nature of Conveyance: Grant Deed Date of Conveyance: October 20, 1950 Consideration: (Accepted for Public Purposes) Granted for: Lot 1 of Tract No. 15568 as shown on map recorded in Book 348, pages 17 and 18 of Maps, in the office of Description: the County Recorder of said County. Accepted by the State of California November 24, 1950 #3384 Copied by McWatters Feb. 9, 1951; Compared by Hostetler. 36 36 BY Danvers 5-15-51 BLATTED ON INDEX MAP NO. PLATTED ON CADASTRAL MAP NO. BY PLATTED ON ASSESSOR'S BOOK NO. BY 350-1 CHECKED BY BY Donegan 4-4-51 CROSS REFERENCED Recorded in Book 35096, page 300, Official Records, Dec. 15, 1950 Grantor: Ida V. Kelly, a married woman, dealing with my separate property. Grantee: State of California Nature of Conveyance: Grant C.S. B-1979 Sheet 1 Grant Deed Date of Conveyance: October 31, 1950 Consideration: (Accepted for Public Purposes) Granted for: Lot 87 and the north half of Lot 88 of Tract No. 8492 Description: as shown on map recorded in Book 115, pages 29 and 30 of maps, in the office of the County Recorder of said County. Accepted by the State of California November 24, 1950. #3385 Copied by McWatters Feb. 9, 1951; Compared by Hostetler.

O.K. 30 30 PLATTED ON INDEX MAP NO. BY Donegan PLATTED ON CADASTRAL MAP NO. BY PLATTED ON ASSESSOR'S BOOK NO. 732 BY Donegan 4-30-51 CHECKED BY CROSS REFERENCED BY Recorded in Book 35096, page 304, Official Records, Dec. 15, 1950 Grantor: Christ Albert, a married man, dealing with my separate Property. State of California Conveyance: Grant Deed C.S.B.442-2 Grantee: Nature of Conveyance: Date of Conveyance: May 17, 1950 Consideration: Granted For: Public Highway The southerly 20 feet of Lot 23 in Block 28 of Redondo Villa Tract No. 2, as per map recorded in Book 10 at Page 101 of Maps, in the office of the County Recorder Description: of said County. It is understood that the highway to be constructed on the above described parcel is to be divided by the construction of a central dividing strip with openings therein to be designated by public authority, and the grantor, for himself, his successors or assigns, hereby waives any claim for damages to grantor's remaining property contiguous to the property hereby conveyed by reason of the construction of said central dividing strip. Accepted by the State of California September 9, 1950 #3386 Copied by McWatters Feb. 9, 1951; Compared by Hostetler. 25 25 BY DUTCH 7-11-51 PLATTED ON INDEX MAP NO. PLATTED ON CADASTRAL MAP NO. BY PLATTED ON ASSESSOR'S BOOK NO. 14 8 2 BY CROSS REFERENCED BY GARCIA 10-17-52 CHECKED BY Recorded in Book 35117, page 366, Official Records, Dec. 19, 1950 Grantor: State of California, acting by and through its Director of Public Works. Grantee: <u>San Fernando Valley Development Corporation</u> Nature of Conveyance: Director's Deed Date of Conveyance: November 22, 1950 F. M. 12023-2 Consideration: Granted for: Description: Those portions of Lots 8, 9, 10 and 11 in Block "L" of the Boruff Tract, as per map recorded in Book 18, Page 171 of Maps, in the office of the County Recorder of said County, described as a whole as IOLLOWS. Beginning at the most Easterly corner of said Lot 8; Montheasterly lines of said Lots 8 described as a whole as follows: thence Northwesterly along the Northeasterly lines of said Lots 8, 9, thence Northwesterly along the Northeasterly lines of said Lots 0, 9, 10 and 11, a distance of 210 feet to the most Northerly corner of said Lot 11; thence along the Northwesterly line of said Lot 11, S. 48° 46' 1 " W., a distance of 15.10 feet; thence S. 41° 14' 04"E., in a direct line, a distance of 210 feet to a point on the Southeast-erly line of said Lot 8, distant thereon S. 48° 46' 11" W., 45.13 feet from said most Easterly corner; thence N. 48° 46' 11" E., a distance of 15.13 feet to said point of beginning. TOGETHER WITH all right, title and interest in and to that portion of

E-104

63

of the southwesterly half ot Truman Street, (formerly Reynolds Street) adjoining the above described portions of said lots. SUBJECT TO reservationa, restrictions and easements of record. AND BE IT FURTHER KNOWN: FIRST, the Director of Public Works has heretofore found and determined and does hereby find and determine, that the said lands were acquired for State highway purposes and are no longer necessary, and are not now being used for highway uses or purposes; SECOND, that this conveyance is executed pursuant to the authority, vested in the Director of Public Works by law and, in particular, by the Streets and Highways Code. #2937 Copied by Hostetler, Feb. 13, 1951; compared by McWatters. 5)3 PLATTED ON INDEX MAP NO. BY PLATTED ON CADASTRAL MAP NO. BY PLATTED ON ASSESSOR'S BOOK NO. 4 22 BY CHECKED BY CROSS REFERENCED BY Ehnes 6-15-55 Recorded in Book 35118, page 274, Official Records, Dec. 19, 1950 Grantors: Anthony E. Olsen and Annette S. Olsen, husband & wife Grantee: <u>State of California</u> Nature of Conveyance: Grant Deed Date of Conveyance: Nov. 17, 1950 Consideration: (Accepted for public purposes) Lot 222 of Tract No. 5304, as shown on map recorded in Book 56, at Page 53 of Maps, in the office of the County Granted for: Description: Recorder of said County. EXCEPT therefrom the southerly 32 feet thereof. Accepted by State of California, Dec. 11, 1950. #2938 Copied by Hostetler, Feb. 13, 1951; compared by ^McWatters. 44 BY Parsons 5/2/51 PLATTED ON INDEX MAP NO. PLATTED ON CADASTRAL MAP NO. BΥ PLATTED ON ASSESSOR'S BOOK NO. 45000 BY CHECKED BY CROSS REFERENCED BY Doneagn 5-10-51 Recorded in Book 35118, page 227, Official Records, Dec. 19, 1950 Grantor: Jean A. Oelke, a widow Grantee: <u>State of California</u> Nature of Conveyance: Grant Deed F.M. 12037-1 Date of Conveyance: October 4, 1950 Consideration: Granted for: (Accepted for public purposes) Description: Lot 20 of the Kenoak Tract, as shown on map recorded in Book 13, page 2, of Maps, in the office of the County Recorder of said County. Accepted by State of California, Oct. 31, 1950. #2939 Copied by Hostetler, Feb. 13, 1951; compared by ^McWatters. - 40 PLATTED ON INDEX MAP NO. 49 BY Danvers 5-8-51 PLATTED ON CADASTRAL MAP NO. BY PLATTED ON ASSESSOR'S BOOK NO. BY CHECKED BY Donegan 6-21-51 CROSS REFERENCED BY

,

64

Recorded in Book 35118, page 231, Official Records, Dec. 19, 1950 Grantor: Thayer & Sale, a co-partnership composed of Richard K. Thayer and Roy G. Sale Grantee: State of California Nature of Conveyance: Easement C.S.B-831-4 Date of Conveyance: November 10, 1950 Consideration: Granted for: <u>Public highway</u> Description: A strip of land 20 feet wide, being the Southerly 20 feet of the Northerly 50 feet of the N.W. 1/4 of Section 13, Township 7 North, Range 13 West, S.B.B.& M. Accepted by State of California, Dec. 11; 1950. #2940 Copied by Hostetler, Feb. 13, 1951; compared by McWatters. 6-11-51 71 BY Danvers PLATTED ON INDEX MAP NO. PLATTED ON CADASTRAL MAP NO. BY PLATTED ON ASSESSOR'S BOOK NO. 862 BY Checked by CROSS REFERENCED BY Ehnes 6-21-55 Recorded in Book 35118, Page 266, Official Records, Dec. 19, 1950 Grantors: Lillie L. Brown, a widow, and Mary Helen Brown, a single woman, mother and daughter. Grantee: State of California Nature of Conveyance: Grant Deed Date of Conveyance: Nov. 14, 1950 F.M. 11552-1 Consideration: Public highway Granted for: Description: That portion of the Southeast Quarter of the southeast quarter of Section 21, Township 3 South, Range 11 West, in the Rancho Los Coyotes described as follows: Beginning at the southwest corner of said portion of Section 21, being in the center line of Center Street 60 feet wide, as shown on County Surveyors Map No. B-1552, Sheet 1, on file in the office of the County Surveyors Map No. D-1992, Sheet 1 thence along said center line, N. 89° 25' 30" E., 232.00 feet; thence N. 0° 34' 30" W., 50.00 feet to a line parallel with and distant 50.00 feet Northerly, measured at right angles, from said center line; thence along said parallel line, S. 89° 25' 30" W., 217.00 feet; thence N. 44° 40' 48" W., 20.89 feet to the westerly line of said portion of Section 21: thence along said westerly line line of said portion of Section 21; thence along said westerly S. 0° 09' 40" E., 65.00 feet to said point of beginning. EXCEPTING THEREFROM, the southerly 30.00 feet thereof. Accepted by State of California, Nov. 29, 1950. #2941 Copied by Hostetler, Feb. 13, 1951; compared by ^McWatters. 34 PLATTED ON INDEX MAP NO. BY Burns 6-8-51 PLATTED ON CADASTRAL MAP NO. BY PLATTED ON A SSESSOR'S BOOK NO. 152 BY CHECKED BY CROSS REFERENCED BY Ehnes 6-15-55

E-104

65

Recorded in Book 35128, page 143, Official Records, Dec. 20, 1950 Grantor: Harry W. Fishler, who acquired titlea as a single man, and Rose Z. Fishler, husband and wife. Grantee: <u>State of California</u> Nature of Conveyance: Grant Deed Date of Conveyance: November 6, 1950 Consideration: Granted for: Freeway That portion of the northwesterly 40 feet of Lot 1 in Description: Block 13 of Subdivision of Lots 500, 501, 502, 503 of the Reservoir Lands, commonly known as the Woolen Mill Tract, as per map recorded in Book 42, page 409, of Deeds, in the office of the County Recorder of said County, described as follows: Beginning at the most westerly corner of said Lot 1; thence Northeasterly along the northwesterly line of said lot a dis-tance of 5.0 feet; thence Southeasterly in a direct line to a point in the southwesterly line of said lot, distant Southeasterly thereon 25.0 feet from said most westerly corner; thence Northwesterly along said southwesterly line, 25.0 feet to the said point of beginning. This conveyance is made for the purposes of a freeway and the grantors hereby release and relinquish to the grantee any and all vehicular rights of access, appurtenant to grantors' remaining property in and to said freeway, over and across the line above described as "Southeasterly in a direct line." Accepted by the State of California November 29, 1950. #2947 Copied by McWatters Feb. 14, 1951; Compared by Hostetler. BY Donegan 9 PLATTED ON INDEX MAP NO. PLATTED ON CADASTRAL MAP NO. BY PLATTED ON ASSESSOR'S BOOK NO. BY 1 4-27-51 BY Donegan CROSS REFERENCED CHECKED BY Recorded in Book 35128, page 162, Official Records, Dec. 20, 1950 Grantor: Huntington Land and Improvement Company State of California Grantee: Nature of Conveyance: Grant Deed Date of Conveyance: November 10, 1950 Granted for: <u>Pedestrian Overcrossing</u> Description: The northeasterly 30 feet of the northwesterly 20 feet of Lot 20, and the northwesterly 42 feet of Lot 21, all of Tract No. 11889, as per map recorded in Book 230 at pages 5 and 6 of Maps, in the office of the County Recorder of said County. The grantor understands that the present intention of the grantee is to construct and maintain a pedestrian overcrossing on the land herein conveyed, and the grantor, for itself, its successors and assigns, hereby waives any claims for any and all damages to grantor is remaining property contiguous to said land, by reason of the location, construction or maintenance of said overcrossing. Accepted by the State of California November 30, 1950 #2948 Copied by McWatters Feb. 14, 1951; Compared by Hostetler. BY DUTCH 5-7-51 3 8 PLATTED ON INDEX MAP NO. PLATTED ON CADASTRAL MAP NO. ΒY 193-2 PLATTED ON ASSESSOR'S BOOK NO. BY CHECKED BY G.E. Reid 10.29.51 CROSS REFERENCED BY

Recorded in Book 35128, page 177, Official Records, Dec. 20, 1950 Grantor: Brethren Hillcrest Homes, Inc. State of California Grantee: Nature of Conveyance: Grant Deed Date of Conveyance: September 27, 1950 Consideration: C.S.B-1690-3 Granted for: The South 110 feet of Lots 9 and 10 of Tract No. 7020, as per map recorded in Book 75, Page 90, of Maps, in the office of the County Recorder of said County. Description: Accepted by the State of California November 28, 1950 #2949 Copied by McWatters Feb. 14, 1951; Compared by Hostetler.

PLATTED ON INDEX MAP NO. 8 BY , DUTCH 5-7-51 PLATTED ON CADASTRAL MAP NO. BY PLATTED ON ASSESSOR'S BOOK NO. BY 4

CHECKED BY CROSS REFERENCED BY G.E. Reid 10-23-51

Recorded in Book 35128, page 146, Official Records, Dec. 20, 1950 Grantor: Mortimer Dick Darling and Shirley C. Darling, husband & Wife. Grantee: <u>State of California</u> Nature of Conveyance: Grant Deed

Date of Conveyance: November 8, 1950

Consideration: Freeway

Granted for: Description:

That portion of Lot 61 efdTract No. 9423, as per map recorded in Book 133, pages 30 to 33 inclusive of Maps, in the office of the County Recorder of said County described as follows:

Beginning at a point on the northeasterly line of said Lot 61, distant 40.00 feet from the most easterly corner of said lot; thence

- 1) Southeasterly along said northeasterly line 40.00 feet to said most easterly corner; thence
- 2) Southwesterly along the southeasterly line of said lot to the most southerly corner of said lot; thence 3) Northerly in a direct line to the said point of beginning.

This conveyance is made for the purposes of a freeway and the grantors hereby release and relinquish to the grantee any and all abutter's rights of access, appurtenant to grantor's remaining property, in and to said freeway, over and across course 3) hereinabove, and over and across the northeasterly and the northwesterly lines of said Lot 61.

The grantors understand that the present intention of the grantee is to construct and maintain a public highway on the lands herein conveyed in fee and the grantors, for themselves, their successors and assigns, hereby waive any claims for any and all damages to grantors' remaining property contiguous to the property herein convey-ed by reason of the location, construction, landscaping or maintenance of said highway.

Other Conditions not copied Accepted by the State of California November 29, 1950 #2950 Copied by McWatters Feb. 14, 1951; Compared by Hostetler.

62 62 BY G. Hayes 10 - 8-51 PLATTED ON INDEX MAP NO.

CROSS REFERENCED

PLATTED ON CADASTRAL MAP NO.

PLATTED ON ASSESSOR'S BOOK NO. . BY 104

CHECKED BY

BY Donegan 3-8-51

BΥ

Recorded in Book 35157, page 158, Official Records, Dec. 26, 1950 Minnie Stoetzner, a widow Grantor: State of California Grantee: Nature of Conveyance: Grant Deed Date of Conveyance: September 22, 1950 Consideration: Granted for: Lot 19 of Hollywood Park Place, as per map recorded in Description: Book 7, page 62, of Maps, in the Office of the County Recorder of said County. Accepted by the State of California November 10, 1950 #2048 Copied by McWatters Feb. 15, 1951; Compared by Hostetler. 40 BY Donegan PLATTED ON INDEX MAP NO. · BY PLATTED ON CADASTRAL MAP NO. ΒY PLATTED ON ASSESSOR'S BOOK NO. 900 BY Donegan CHECKED BY CROSS REFERENCED 4-27-51 Recorded in Book 35157, page 154, Official Records, Dec. 26, 1950 Grantor: Frederic H. Cordner and Mary H. Cordner, husband & wife. State of California Grantee: Nature of Conveyance: Grant Deed Date of Conveyance: November 28, 1950 Consideration: Granted for: Lot 90 of Tract No. 7022, as per map recorded in Book Description: 75 at Page 87 of Maps, in the office of the County Recorder of said County. Accepted by the State of California December 13, 1950 #2049 Copied by McWatters Feb. 15, 1951; Compared by Hostetler. PLATTED ON INDEX MAP NO. 44 BY Painsons 5/2/51 PLATTED ON CADASTRAL MAP NO. ΒY 457-3 PLATTED ON ASSESSOR'S BOOK NO. ΒY Donegan 5-10-51 CHECKED BY CROSS REFERENCED BY Recorded in Book 35157, page 158, Official Records, Dec. 26, 1950 Grantor: Minnie Stoetzner, a widow Grantee: State of California Nature of Conveyance: Grant Grant Deed Date of Conveyance September 22, 1950 Consideration: Granted for: Lot 19 of Hollywood Park Place, as per map recorded in Book A Page 64 Of Maps, in the Office of the County Recorder of said county Description: Accepted by the State of California November 10, 1950 #2048 Copied by McWatter Feb. 15, 1951; Compared by Hostetler. PLATTED ON INDEX MAP NO. BY. PLATTED ON CADASTRAL MAP NO. BY PLATGED ON ASSESSOR'S BOOK NO. BY CHECKED BY CROSS REFERENCED BY

Recorded in Book 35157, page 163, Official Records, Dec. 26, 1950 Scott A. Troxel and Abbie L. Troxel, husband and Wife. State of California Grantor: Grantee: Nature of Conveyance: Easement Date of Conveyance: October 31, 1950 Consideration: Granted for: Underground Conduit The westerly 2 feet of Lot 91, of Tract No. 5024, as shown on map recorded in Book 53, pages 53 and 54 of Maps, in the office of the County Recorder of said Description: County. The grantors herein, for themselves, their successors and assigns, hereby waive any claim against the State of California or its authorized agents, for any and all damages to grantors' remaining property, contiguous to the easement herein conveyed, by reason of the location, construction and maintenance of said underground conduit. Accepted by the State of California November 16, 1950 #2050 Copied by McWatters Feb 15, 1951; Compared by Hostetler. 36 PLATTED ON INDEX MAP NO. BY PLATTED ON CADASTRAL MAP NO. BY PLATTED ON ASBESSOR'S BOOK NO. 7222 BY CHECKED BY CROSS REFERENCED BY Recorded in Book 35158, page 63, Official Records, Dec. 26, 1950 Grantor: Donald G. Buck and Madonna M. Buck, husband and wife. State of California Grantee: Nature of Consideration: Grant Deed F.M. 11979 - 5 Pate of Consideration: November 16, 1950 2. Consideration: Granted for: Description: Lot 84 of Tract No. 7717 as shown on map recorded in Book 164, pages 27 to 31 inclusive, of Maps, in the office of the County Recorder of said County. Accepted by the State of California November 30, 1950 #2051 Copied by McWatters Feb. 15, 1951; Compared by Hostetler. Description: 32 32 BY J. 5. 50/lance 5-9-51 PLATTED ON INDEX MAP NO. PLATTED ON CADASTRAL MAP NO. BY 425 PLATTED ON ASSESSOR'S BOOK NO. BY CHECKED BY CROSS REFERENCED BY Ehnes 6-15-55 Recorded in Book 35158, page 51, Official Records, Dec. 26, 1950 Grantor: Claude E. Carey and Geraldine F. Carey, husband & wife. State of California: Grantee: Nature of Conveyance: Grant Deed F.M. 11979-5 Date of Conveyance: October 26, 1950 Consideration: Granted for: Description:

E-104

69

Lots 10 and 11 in Block 7 of Tract No. 8078 as shown on map recorded in Book 109, pages 70 and 71 of Maps, in the office of the County Recorder of said County. Accepted by the State of California December 5, 1950 #2052 Copied by McWatters Feb. 15, 1951; Compared by Hostetler.

-PLATTED ON	INDEX MAP NO.	32 BY J.	5.50/lance 5-9-51
PLATTED ON	CADASTRAL MAP NO.	BY	
PLATTED ON	ASSESSOR'S BOOK NO. 422	BY	•
CHECKED BY	CROSS REFERENCED		Ehnes 6-15-55

70

Recorded in Book 35134, page 272, Official Records, Dec. 21, 1950 Entered: in Judgment Book 2221, page 312, Dec. 13, 1950 THE PEOPLE OF THE STATE OF CALIFORNIA) acting by and through the Department) NO. 50 of Public Works, NO. 568023 Plaintiff (Parcel 10) FINAL ORDER OF CONDEMNATION vs. GERTRUDE R. POOLE, et al. Defendants.

M.M. 127

NOW, THEREFORE, IT IS HEREBY ORDERED, ADJUDGED AND DECREED that the following described parcel of real property be, and it is hereby, condemned in fee to become the property of plaintiff for the uses and purposes set forth in said complaint, to-wit, for freeway purposes and for the purposes specified in Section 104.1 of the Streets and Highways Code, the said real property being situate in the County of Los Angeles, State of California, and more particularly

described as follows: PARCEL 10 A fee simple estate for freeway purposes and for the purposes specified in Section 104.1 of the Streets and Highways Code in and to Lots 6 and 7 of Tract No. 5100, in the County of Los Angeles, as per map recorded in Book 53, pages 90 and 91, of Maps, in the office of the County recorder of said County. EXCEPTING therefrom all oil, oil rights, minerals, mineral rights, natural gas, natural gas rights, and other hydrocarbons by

whatsoever name known, that may be within or under the parcel of land hereinabove described, without, however, the right ever to drill, dig or mine therefor, through the surface of said parcel of ' land.

Subject to easements for streets purposes over those portions thereof as condemned by final decrees of condemnation, Superior Court Cases Nos. 255252, 256220 and 229954, certified copied of said final decrees being recorded respectively in Book 786 page 255, Book 9994 page 255, and Book 9983 page 296, all of Official Records of said County. Containing 5772 square feet in addition to that portion included within said street easements.

AND IT IS FURTHER ORDERED that a copy of this Order be filed in the office of the County Recorder of the County of Los Angeles, State of California, and thereupon the real property as hereinbefore described, together with any and all improvements thereon pertaining to the realty, and the title thereto, shall vest in plaintiff in fee. Dated: Dec. 12, 1950

	G. L. KINCAID
	Judge of the Superior Court
#2497 Copied by McWatters Feb.	15, 1951; Compared by Hostetler.
PLATTED ON INDEX MAP NO.	BY BY
PLATTED ON CADASTRAL MAP NO.	BY
PLATTED ON ASSESSOR'S BOOK NO.	428 BY
CHECKED BY CROSS REF	ERENCED BY Ehnes
E-104	6-15-55

Recorded in Book 35136, page 257, Official Records, Dec. 21, 1950 R. D. Oliver, and Ellen Egbert Oliver, husband and wife. Grantor: Grantee: <u>State of California</u> Nature of Conveyance: Grant Deed C.S. B-1251-3 Date of Conveyance: October 26, 1950 M.M. 145 Consideration: Granted for: (<u>Accepted for public purposes</u>) F.M. 20022 Description: Lot 10 of the Hill Street Bank Tract, as per map recorded in Book 10 at page 141 of Maps, in the office of the County Recorder of said County. Accepted by the State of California November 30, 1950 #3239 Copied by McWatters Feb. 15, 1951; Compared by Hostetler. PLATTED ON INDEX MAP NO. BY PLATTED ON CADASTRAL MAP NO. BY PLATTED ON ASSESSOR'S BOOK NO. BY 19 CHECKED BY CROSS REFERENCED BY Ehnes 5-2-55

Recorded in Book 35136, page 260, Official Records, Dec. 21, 1950 Grantor: Hastings Ranch Village Grantee: <u>State of California</u> Nature of Conveyance: Grant Deed C.S.B-190-2-3

Date of Conveyance: July 27, 1950 Consideration:

Granted for: Public Highway

Description:

1

That portion of Santa Anita Rancho shown on map thereof recorded in Book 1 at pages 97 and 98 of Patents, in the office of the County Recorder of said County, described as follows:

Beginning at the intersection of the center line of Michillinda Avenue formerly Sierra Madre Avenue, 60 feet wide, as shown on map of Tract No. 9562 recorded in Book 144, pages 57 to 59 inclusive, of Maps, in the office of said Recorder, with a line parallel with and distant 50 feet southerly, measured at right angles from the northerly line of Foothill Boulevard 65 feet wide, as shown on said map of Tract No. 9562; thence S. 88° 58' 45" W., along said parallel line to the Northeasterly corner of Tract No. 901 as shown on map recorded in Book 16, pages 174 and 175 of Maps, in the office of the Recorder and along said parallel line a portion of which line is also the northerly line of said Tract No. 901, a total distance of 4431.79 feet; thence S. 88° 56' 25" W., a distance of 17.84 feet to the intersection with the prolonged center line of Sierra Madre Villa Avenue, as said center line is shown on County Surveyor's Map No. B-541-1, on file in the office of the 'ounty Surveyor's Map No. B-541-1, on file in the office of the 'ounty Surveyor's Map No. B-541-1, on file in the office of the 'ounty Surveyor's Map No. B-541-1, on file in the office of the 'ounty Surveyor's Map No. B-541-2, on file in the office of the 'ounty Surveyor's Map No. B-541-1, on file in the office of the 'ounty Surveyor's Map No. B-541-1, on file in the office of the 'ounty Surveyor's Map No. B-541-2, on file in the office of the 'ounty Surveyor's Map No. B-541-1, on file in the office of the 'ounty Surveyor's Map No. B-541-1, on file in the office of the 'ounty Surveyor's Map No. B-541-1, on file in the office of the 'ounty Surveyor's Map No. B-541-2, on file in the office of the 'ounty Surveyor's Map No. B-541-1, on file in the office of the 'ounty Surveyor's Map No. B-541-1, on file in the office of the 'ounty Surveyor's Map No. B-541-1, on file in the office of the 'ounty Surveyor's Map No. B-541-1, on file in the office of the 'ounty Surveyor's file of '1.49 feet to a line parallel with and distant 71.00 feet Northerly, measured at righ

The undersigned hereby grants to the State of California the privilege and right to extend and maintain 1 1/2 to 1 excavation slopes on the land of the undersigned, beyond the limits of the above described parcel of land, where required for the construction and maintenance of a 92-foot width of roadbed, the center line of which is coincident with the center line of Foothill Boulevard, as

shown on County Surveyor's Maps No. B-190, Sheets 2 and 3, provided, however, that such slopes shall not be extended more than 10.00 feet Northerly, measured at right angles from the northerly line of the parcel of land herein conveyed. Accepted by the State of California December 5, 1950

#3240 Copied by McWatters Feb. 15, 1951; Compared by Hostetler.

PLATTE D ON INDEX MAP NO. 44 BY Parsons 5/2/51

PLATTED ON CADASTRAL MAP NO. BY

PLATTED ON ASSESSOR'S BOOK NO. 752 . BY

CHECKED BY

72

CROSS REFERENCED BY .Garcia 1-27-54

Recorded in Book 35136, page 264, Official Records, Dec. 21, 1950 Grantor: Comet Theatre Enterprises, Inc. Grantee: <u>State of California</u> Nature of Conveyance: Quitclaim Deed Date of Conveyance: October 4, 1950 Consideration: Granted for: <u>Public Highway</u> Description: All right, title and interest in and to **a**ll that real

All right, title and interest in and to all that real property in the City of Pasadena, County of Los Angeles, State of California, described as: That portion of Santa Anita Rancho shown on map thereof recorded in Book 1 at pages 97 and 98 of Patents, in the office of the County ^Recorder of said County, described as follows:

Beginning at the intersection of the center line of Michillinda Avenue formerly Sierra Madre Avenue, 60 feet wide, as shown on map of Tract No. 9562 recorded in Book 144, pages 57 to 59 inclusive of Maps, in the office of said Recorder, with a line parallel with and distant 50 feet Southerly, measured at right angles, from the northerly line of Foothill Boulevard 65 feet wide, as shown on said map of Tract No. 9562, thence S. 88° 58' 45" W., along said parallel line to the Northeasterly cornerof Tract No. 901 as shown on map recorded in Book 16, pages 174 and 175 of Maps, in the office of said Recorder and along said parallel line a portion of which line is also the northerly line of said Tract No. 901, a total distance of 4431.79 feet; thence S. 88° 56' 25" W., a distance of 17.84 feet to the intersection with the prolonged center line of Sierra Madre Villa Avenue, as said center line is shown on County Surveyor's Map No. B-541-1, on file in the office of the County Surveyor of said County; thence along said prolonged center line, and center line of said Sierra Madre Villa Avenue, N. 5° 41'00" E., a distance of 71.49 feet to a line parallel with and distant 71.00 feet Northerly, measured at right angles, from that certain course hereinabove described as having a bearing of S. 88° 58' 45" W., and a length of 4431.79 feet; thence along said parallel line N. 88° 58' 45" E., a distance of 4441.52 feet to the said center line of Michillinda Avenue; thence along said center line S. 0° 49' 35" E., a distance of 71.00 feet' to the point of beginning. The undersigned hereby consents to the construction

The undersigned hereby consents to the construction and maintenance by the State of California of 1-1/2 to 1 excavation slopes on the land in which the undersigned is interested, which lies beyond the limits of the above described parcel of land, where required for the construction and maintenance of a 92-foot width of roadbed, the center line of which is coincident with the center line of Foothill Boulevard, as shown on County Surveyor's Map No. B-190, Sheets 2 and 3, provided, however, that such slopes

shall not be extended more than 10.00 feet Northerly, measured at right angles, from the northerly line of the parcel of land herein conveyed.

Accepted by the State of California December 5, 1950 #3241 Copied by McWatters Feb. 15, 1951; Compared by Hostetler.

44 44 BY Parsons 5/2/51 PLATTED ON INDEX MAP NO. PLATTED ON CADASTRAL MAP NO. BY PLATTED ON ASSESSOR'S BOOK NO. 750 BY CHECKED BY CROSS REFERENCED ΒY Ehnes

6-21-55

CS.B-1121

Recorded in Book 35136, page 268, Official Records, Dec. 21, 1950 Grantor: Elizabeth H. Hon, a widow State of California Grantee:

Nature of Conveyance: Grant Deed Date of Conveyance: June 16, 1950 Consideration:

Granted for: <u>Public Highway</u> Description: That portion of the North one-half of Lot 59 of Sunny Slope Vineyard Subdivision No. 1, as shown on map recor-Slope Vineyard Subdivision No. 1, as shown on map recor-ded in Book 10 at Page 112 of Maps, in the office of the County Recorder of said County, described as follows: Beginning at the southeasterly corner of the mid portion of Lot 59; thence along the easterly line of said lot, N. 14° 14' 45" W., 89.98 feet; thence Southerly in a direct line to a point on the southerly line of said North one-half of Lot 59, distant thereon S. 75° 44' 15" W., 36.20 feet from said point of beginning; thence along said southerly line, N. 75° 44' 15" E., 36.20 feet to the south of beginning. said point of beginning.

SUBJECT to the rights of the public in and to that portion of said lot, included within Rosemead Boulevard, as condemned by final decree of condemnation entered in Case No. 405043 in the Super-ior Court of the State of California in and for the County of Los Angeles, a certified copy thereof being recorded in Book 14915 at Page 23 of Official Records in the office of said County Recorder. Accepted by the State of California August 3, 1950 #3242 Copied by McWatters Feb. 15, 1951; Compared by Hostetler.

44 BY Parsons 5/2/51 1. PLATTED ON INDEX MAP NO.

PLATTED ON CADASTRAL MAP NO.

PLATTED ON ASSESSOR'S BOOK NO. 430

CHECKED BY

CROSS REFERENCED

BY Runco 8-16-51

BY

BY

Recorded in Book 35167, page 405, Official Records, Dec. 27, 1950 Grantors: Robert G.Nicklas and Irene I.Nicklas, husband and wife Grantee: <u>State of California</u> Nature of Conveyance: Grant Deed Date of Conveyance: November 9, 1950 F.M. 12401-2 Consideration: Granted for: (accepted for public purposes) Description: All that portion of the west half of the southwest quarter of the northwest quarter of Section 14, that lies Northerly of the northerly line of the State Highway, 100 feet wide, as described in deed to the State of California, recorded in B_0 ok 7134, Page 260, of

74 Official Records in the office of the County Recorder of said County in Section 14, T. 3 N., R. 16 W., S.B.B.&⁴ M., according to the official plat of the survey of said land on file in the Bureau of Land Management. Condition not copied. Pertains to oil, mineral rights, etc. Accepted by State of California, Nov. 28, 1950. #3762 Copied by Hostetler, Feb. 19, 1951; compared by McWatters. PLATTED ON INDEX MAP NO. G2CA BY PLATTED ON CADASTRAL MAP NO. BY PLATTED ON ASSESSOR'S BOOK NO. 104 BY CHECKED BY CROSS REFERENCED BY Ehnes 4-26-55 Recorded in Book 35167, page 408, Official Records, Dec. 27, 1950 Grantor: Millie C. Parker, a single woman Grantee: <u>State of California</u> Nature of Conveyance: Grant Deed Date of Conveyance: September 30, 1950 Consideration: C.S.B. 2010-6 Granted for: (Accepted for public purposes) Description: The north half of the west half of the east half of the northwest quarter of the northwest quarter of Section 25, T. 5 N., R. 17 W., S.B.B.& M. Subject to an easement for street purposes over the northerly 20 feet as granted to the County of Los Angeles by deed recorded in Book 1780, Page 6 of Official Records in the office of the County Recorder of said County. Conditions not copied. Pertains to oil rights, etc. Accepted by State of California, November 16, 1950. #3763 Copied by Hostetler, Feb. 20, 1951; compared by McWatters. 17 BY BUrns 5-21-51 PLATTED ON INDEX MAP NO. PLATTED ON CADASTRAL MAP NO. BY PLATTED ON ASSESSOR'S BOOK NO. \Im 52 BY CHECKED BY CROSS REFERENCED BY RUNCO 7-6-51 Recorded in Book 35167, page 411, Official Records, Dec. 27, 1950 Grantor: Coila Woodworth, a widow Grantee: <u>State of California</u> Nature of Conveyance: Grant Deed C.S.B-1690-1 Date of Conveyance: September 29, 1950 Consideration: Granted for: Public highway PARCEL 1: That portion of Lot 123 of Tract No 11889, Description: as per map recorded in Book 230 at Pages 5 and 6 of Maps, in the office of the County Recorder of said County, described as follows: Beginning at the most northerly corner of said lot; thence along the northwesterly line of said lot, S. 57° 35' 40" W., a distance of 74.71 feet to the point of tangency thereof with a curve, concave Easterly, having a radius of 50.00 feet, and being a westerly line of said lot; thence Southwesterly along said curve, through an angle of 60° 39' 34", an arc distance of 52.94 feet to a point on a curve, concave Southeasterly, having a radius of 195.00 feet; thence Northeasterly along said last mentioned curve, from a tangent which bears N. 36° 08' 58" E., through an angle of 3° 05' 58", an arc distance of 10.55 feet to a point on a curve, concave Easterly,

having a radius of 42.26 feet, and being an easterly line of said lot; thence Northeasterly along said last mentioned curve, from a tangent which bears N. 17° 32' 22" E., through an angle of 40°03'18" an arc distance of 29.54 feet; thence along the southeasterly line of said lot, N. 57° 35' 40" E., a distance of 81.19 feet to the most easterly corner of said lot; thence along the northeasterly line of said lot, N. 32° 24' 20" W., a distance of 12.00 feet to the said point of beginning.

That portion of Lot 124 of said Tract No.11889, PARCEL 2: That portion of Lot 124 of said Tract No.11889, described as follows: Beginning at a point on the northwesterly line of said lot, distant S. 57° 35' 40" W., 47.01 feet from the most northerly corner of said lot; thence along said northwesterly line, S. 57° 35' 40" W., a distance of 34.18 feet to the point of tangency thereof with a curve, concave Easterly, having a radius of 42.26 feet, and being a westerly line of said lot; thence Southwesterly along said curve, through an angle of 40° 03' 18", an arc distance of 29.54 feet to a point on a curve, concave Southeasterly, having a radius of 195.00 feet; thence Northeasterly along said last mentioned curve, from a tangent which bears N. 39° 14' 56" E., through an angle of 18° 20' 44", an arc distance of 62.44 feet to the point of tangency thereof with said northwesterly line at the said point of beginning. PARCEL 2: said point of beginning.

Accepted by State of California, November 16, 1950. #3764 Copied by Hostetler, Feb. 20, 1951; compared by McWatters.

BY 5-7-51 DUTCH-8 PLATTED ON INDEX MAP NO. 8 PLATTED ON CADASTRAL MAP NO. BY PLATTED ON ASSESSOR'S BOOK NO. 199-2 BY 10-29-**5**1 BY G.E.Reid CHECKED BY CROSS REFERENCED

Recorded in Book 35167, page 415, Official Records, Dec. 27, 1950 Grantor: Miller Oil Products, Inc., State of California

Grantee:

Nature of Conveyance: Quitclaim Deed C.S. B-1690-1 October 19, 1950 Date of Conveyance: Consideration: Granted for:

Public highway Description: <u>PARCEL 1</u>: That portion of Lot 123 of Tract No.11889, as per map recorded in Book 230 at Pages 5 and 6 of Maps, in the office of the County Recorder of said County, described as follows: Beginning at the most

northerly corner of said lot; thence along the north-westerly line of said lot, S. 57° 35' 40" W., a distance of 74.71 feet to the point of tangency thereof with a curve, concave Easterly, having a radius of 50.00 feet, and being a westerly line of said having a radius of 50.00 feet, and being a westerly line of said lot; thence Southwesterly along said curve, through an angle of 60° 39' 34", an arc distance of 52.94 feet to a point on a curve, concave Southeasterly, having a radius of 195.00 feet; thence Northeasterly along said last mentionedccurve, from a tangent which bears N. 36° 08' 58" E., through an angle of 3° 05' 58", an arc distance of 10.55 feet to a point on a curve, concave Easterly, having a radius of 42.26 feet, and being an easterly line of said lot; thence Northeasterly along said last mentioned curve, from a tangent which bears N. 17° 32' 22" E., through an angle of 40°03'18", an arc distance of 29.54 feet; thence along the southeasterly line of said lot, N. 57° 35' 40" E., a distance of 81.19 feet to the most easterly corner of said lot; thence along the northeasterly line of said lot, N. 32° 24' 20" W., a distance of 12.00 feet to the said point of beginning. <u>PARCEL 2:</u> That portion of Lot 124 of said Tract No.11889, described as follows: Beginning at a point on the northwesterly

described as follows: Beginning at a point on the northwesterly

75

line of said lot, distant S. 57° 35' 40" W., 47.01 feet from the most northerly corner of said lot; thence along said northwester line, S. 57° 35' 40" W., a distance of 34.18 feet to the point of tangency thereof with a curve, concave Easterly, having a radius of 42.26 feet, and being a westerly line of said lot; thence thence along said northwesterly Southwesterly along said curve, through an angle of 40° 03' 18", an arc distance of 29.54 feet to a point on a curve, concave Southeasterly, having a radius of 195.00 feet; thence Northeasterly along said last mentioned curve, from a tangent which bears N. 39° 14' 56" E., through an angle of 18° 20' 44", an arc distance of 62.44 feet to the point of tangency thereof with said northwesterly line at the said point of beginning. Accepted by State of California, Nov. 16, 1950. #3765 Copied by Hostetler, Feb. 20, 1951; compared by McWatters. BY 5-7-51 OUTCH 23 8 PLATTED ON INDEX MAP NO. PLATTED ON CADASTRAL MAP NO. BY PLATTED ON ASSESSOR'S BOOK NO. 199-2 BY BY G.E. Reid 10-29-51 CHECKED BY CROSS REFERENCED Recorded in Book 35167, Page 424, Official Records, Dec. 27, 1950 Grantor: Anna S. Webb, a widow Grantee: <u>State of California</u> Nature of Conveyance: Grant Deed Date of Conveyance: October 30, 1950 Consideration: Granted for: <u>(Accepted for public purposes</u>) Description: Lot 17 of the Florida Tract, as per map recorded in Book 42, pages 7 and 8, of Miscellaneous Records of said County. Accepted by State of California, November 30, 1950. #3766 Copied by Hostetler, Feb. 20, 1951; compared by McWatters. 9 BY Donegan 9 PLATTED ON INDEX MAP NO. PLATTED ON CADASTRAL MAP NO. BY PLATTED ON ASSESSOR'S BOOK NO. 28 BY 4-27-51 CHECKED BY CROSS REFERENCED BY Donegan Recorded in Book 35167, Page 420, Official Records, Dec. 27, 1950 Grantors: Dollie McKenzie, a widow; Ethel Young, a married woman, and Lorena Knowles, a married woman, mother and daughters. Grantee: <u>State of California</u> Nature of Conveyance: Grant Deed Date of Conveyance: October 31, 1950 C.S. B-1979 Sheet 2 Consideration: Granted for: <u>(Accepted for public purposes)</u> Description: Lot 68 of Tract No. 8492, as shown on map recorded in Book 115, pages 29 and 30 of Maps, in the office of the County Recorder of said County. Accepted by State of California, November 24, 1950. #3767 Copied by Hostetler, Feb. 20, 1951; compared by McWatters. 0. H. PLATTED ON INDEX MAP NO. 30 BY Donegan PLATTED ON CADASTRAL MAP NO. BY PLATTED ON ASSESSOR'S BOOK NO. 732 BY CHECKED BY CROSS REFERENCED BY Donegan 4-30-51

Recorded in Book 35179, Page 201, Official Records, Dec. 28, 1950 Entered in Judgment Book 2225, page 101, Dec. 26, 1950. THE STATE OF CALIFORNIA, acting

by and through the State Public Works Board. Plaintiff,

Defendants.

VS. JESSE E. HATHAWAY, et al.

No. 576983

FINAL ORDER AND DECREE

OF CONDEMNATION

IT IS NOW ORDERED, ADJUDGED AND DECREED that the fee simple title to said real property, hereinafter described, for the public purpose described in the complaint of plaintiff heretofore filed in the above-entitled proceeding, be and the same is finally con-demned for the public use and purpose set forth in said complaint,

and the plaintiff, the State of California, is hereby declared to be the sole owner of the real property bereinafter described; That the public purpose for which the fee simple title as to said property hereinbefore referred to and hereinafter described is required is for use as site for the Southern California Reception Center and Clinic of the California Youth Authority in further-

ance of the postwar building program. The property hereinabove referred to is all that certain raal property referred to in the complaint, situate, lying and being in the County of Los Angeles, State of California, particularly des-

cribed as follows, to wit: The north 100 feet of the west 1130 feet of the south half of The north 100 feet of the west 1130 feet of the south half of southwest quarter of northwest quarter of section 17, Township 3 South, Range 11 West, San Bernardino meridian, in the Rancho Los

South, Range II West, San Bernardino meridian, in the Rancho Los Coyotes, County of Los Angeles, State of California. EXCEPT the west 30 feet as "reserved" for roads, railroads and ditches in the deed from Alfred Robinson, trustee, recorded in book 21 page 165 of Deeds, records of said county, all reservations in which deed together with like reservations in other deeds executed by said The Stearns Ranchos Company or by Alfred Robinson, trustee, its predecessor in interest), not theretofore released or conveyed, were quitclaimed to the County of Los Angeles by The Stearns Ranchos

Company, a corporation, by deed dated May 17, 1918, recorded in Book 6678 page 217 of Deeds, records of said county. ALSO EXCEPT the interest in any portion of said land as may be included in the 60 foot strip of land conveyed to the County of Los Angeles by deed recorded in book 6283 page 341 of Deeds. IT IS FURTHER ORDERED, ADJUDGED AND DECREED that the plaintiff shall take title to the real property hereinshove described subject

shall take title to the real property hereinabove described subject to city and county taxes for the fiscal year 1950-51. IT IS FURTHER ORDERED, ADJUDGED AND DECREED that upon filing

a copy of this final order of condemnation with the County Recorder of the County of Los Angeles, State of California, the fee simple title to the property hereinbefore described shall vest in the State of California, plaintiff above named, its successors and assigns.

IT IS HEREBY FURTHER ORDERED, ADJUDGED AND DECREED that the County Clerk and County Auditor shall cause warrants to be drawn upon the Treasurer of the County of Los Angeles, payable to the persons hereinafter named and in the amounts specified: And the Treasurer is directed to pay the same. Done this 22 day of December, 1950. C. L. KINCAID, Judge of the Superior Court

#2148 Copied by Hostetler, Feb. 21, 1951; compared by McWatters.

PLATTED ON INDEX MAP NO. BY PLATTED ON CADASTRAL MAP NO. BY PLATTED ON ASSESSOR'S BOOK NO. BY CHECKED BY CROSS REFERENCED BY

Recorded in Book 35179, page 201, Official Records, Dec. 28, 1950 Entered in Judgment Book 2225, page 101, Dec. 22, 1950 THE STATE OF CALIFORNIA, acting by and through the State Public No. 576983 Works Board, Plaintiff,

FINAL ORDER AND DECREE OF CONDEMNATION

NO REF.

IT IS NOW ORDERED, ADJUDGED AND DECREED that the fee simple title to said real property, hereinafter described, for the public purpose described in the complaint of plaintiff heretofore filed in the above-entitled proceeding, be and the same is finally condemned for the public use and purpose set forth in said complaint, and the plaintiff, the State of California, is hereby declared to be the sole owner of the real property hereinafter described;

That the public purpose for which the fee simple title as to said property hereinbefore referred to and hereinafter described is required is for use as site for the Southern California Reception Center and Clinic of the California Youth Authority in furtherance of the postwar building program.

The property hereinabove referred to is all that certain real property referred to in the complaint, situate, lying and being in the County of Los Angeles, State of California, particularly des-cribed as follows, to wit: The north 100 feet of the west 1130 feet of the south half of

southwest quarter of northwest quarter of section 17, Township 3 South, Range 11 West, San Bernardino meridian, in the Rancho Los

Coyotes, County of Los Angeles, State of California. EXCEPT the west 30 feet as "reserved " for roads, railroads and ditches in the deed from Alfred Robinson, trustee, recorded in book 21 page 165 of Deeds, records of said county, all reserva-tions in which deed (together with like reservations in other deeds executed by said The Stearns Ranchos Company or by Alfred Robinson, trustee, its predecessor in interest), not theretofore released or conveyed, were quitclaimed to the County of Los Angeles by The

Stearns Ranchos Company, a corporation, by deed dated May 17, 1918, recorded in Book 6678 page 217 of Deeds, records of said county. ALSO EXCEPT the interest in any portion of said land as may be included in the 60 foot strip of lands conveyed to the County of Los Angeles by deed recorded in book 6283 page 341 of Deeds. IT IS FURTHER ORDERED, ADJUDGED AND DECREED that the plaintiff

shall take title to the real property hereinabove described subject

to city and county taxes for the fiscal year 1950-51. IT IS FURTHER- ORDERED, ADJUDGED AND DECREED that upon filing a copy of this final order of condemnation with the County Recorder of the County of Los Angeles, State of California, the fee simple title to the property hereinbefore described shall vest in the State of California, plaintiff above named, its successors and assigns. Done this 22 day of December, 1950.

#2148 Copied by Hoster	Judge	Kincaid, e of the Superior Court compared by McWatters.
PLATTED ON INDEX MAP	NO. BY	
PLATTED ON CADASTRAL N	MAP NO. BY	
PLATTED ON ASSESSOR'S	BOOK NO. BY	
CHECKED BY	CROSS REFERENCED BY	Ehnes

E-104

78

vs.

JESSE E. HATHAWAY, et al., Defendants

Recorded in Book 34822, page 113, Official Records, Nov. 16, 1950 Grantor: State of California Grantee: <u>Southern Pacific Railroad Company</u> Nature of Conveyance: Grant Deed

Ref. M.B. 22-86 Date of Conveyance: October 3, 1950 Consideration:

Granted for: <u>Right of way for railroad purposes</u> Description: A strip of land situate, lying and being in the County of Los Angeles, State of California, described as

follows: Being all that certain portion of Lot 2 of Citrus Grove Heights Tract, as per map recorded in Book 22, pages 86 and 87 of Maps, in the Office of the Recorder of said County, more particularly described as follows:

BEGINNING at a point in the southerly line of said Lot 2, distant South 65° 49' 15" East, thereon 254.53 feet, from the southwesterly corner of said Lot 2; said point of beginning being the southeasterly corner of that certain parcel of land (250 feet in width) of the Los Angeles County Flood Control District described in deed recorded in Book 13318, page 140 of Official records, in the Office of said Recorder; thence North 13°20'30" East, along the easterly line of the land of said Flood Control District, a distance of 1211.74 feet to a point that is distant South 13° 20' 30" West, 766.21 feet, measured along the easterly line of the Flood Control District's land, from the northerly line of aforesaid Lot 2; thence North 16° 32' 30" East 54.75 feet to the beginning of a tangent curve, concave southeasterly, having a radius of 1482.47 feet; thence northeasterly, along said curved line through an angle of 27° 18' 52" an arc distance of 706.73 feet to a point in the southwesterly line of that certain parcel of land as described in deed to the Los Angeles and Salt Lake Railroad Company recorded in Book 6396, page 250 of Deeds, in the Office of said Recorder; thence southeasterly, along last described southwesterly line, along a curve, concave southwesterly, having a radius of 319.26 feet, a radial line from last mentioned point bears South 43° 08' 56" West, through an angle of 9° 11' 05", an arc distance of 51.18 feet, to the most southerly corner of aforesaid parcel of land as described thence South 17° 13' 45" West, in Book 6396, page 250 of Deeds; in Book 6396, page 250 of Deeds; thence South 17° 13' 45" West, along the easterly boundary of aforesaid Lot 2, a distance of 100.12 feet to an angle point in said easterly boundary; thence South 29° 14' 45" West, along said easterly boundary, a distance of 586.74 feet to an angle point therein; thence South 3° 31' 45" West, and continuing along said easterly boundary, a distance of 113.48 feet to the point of intersection with a line that is parallel with and distant easterly 350 feet, at right angles from the westerly line of aforesaid Lot 2; thence South 13° 20' 30" West, along said parallel line a distance of 1150.66 feet to a point in the aforesaid southerly line of Lot 2; thence North 65° 49' 15" West, along said southerly line of Lot 2, a distance of 101.82 feet to the point of beginning, containing an area of 4.49 acres, more or less. Reserving unto first party and its assigns the following: 1. & 2. - Not copied. (Pertains to water rights.) 1. & 2. - Not copied. (Pertains to water rights.)

3. - Not copied. (Pertains to power lines).

4. The right to construct, maintain and use a roadway upon the following described real property:

An irregular-shaped parcel of land situate in the County of Los Angeles, State of California, being all that certain portion of Lot 2 of Citrus Grove Heights Tract, as per map recorded in Book 22, pages 86 and 87 of Maps, in the office of the Recorder of said County, described as follows:

Beginning at a point in the easterly line of that certain easement to the Los Angeles County Flood Control District recorded in Book 13318, page 140, of Official Records in the office of said Recorder, said point being distant South 13° 20' 30" West, 766.21 feet along said easterly easement line from its intersection with the northerly line of said Lot 2; thence North 16° 32' 30" East, leaving said easement line, 54.75 feet to the beginning of a tangent

curve, concave southeasterly, having a radius of 1482.47 feet; thence Northeasterly, along said curve through an angle of 7°10'47", an arc distance of 185.77 feet to a point in a line that is parallel with and distant southeasterly 25.00 feet, at right angles, from aforesaid easterly easement line; thence South 13° 20' 30" West, along said parallel line a distance of 510.76 feet to the beginning of a tangent curve, concave northeasterly, having a radius of 15.00 feet; thence Southerly, along last said curve through an angle of 90° 00', an arc distance of 23.56 feet to a point; thence South 76° 39' 30" East, tangent to last described curve at last mentioned point, a distance of 60.00 feet to a point in a line that is parallel with and distant southeasterly 100.00 feet, at right angles, from aforesaid easterly easement line; thence South 13° 20' 30" West, along last said parallel line a distance of 25.00 feet to a point: along last said parallel line, a distance of 25.00 feet to a point; thence North 76°39'30" West, 100.00 feet to a point in aforesaid easterly easement line; thence North 13° 20' 30" East, 311.75 feet to the point of beginning.

The above described right of way for railroad purposes is hereinafter referred to as "Railroad Right of Way", and the above

described reservation No. 4 of the right to construct, maintain and described reservation No. 4 of the right to construct, maintain and described reservation No. 4 of the right to construct, maintain and described reservation No. 4 of the right to construct, maintain and upon completion of the construction of second party's railroad upon said Railroad Right of Way, second party agrees to construct a private roadway crossing at grade upon said Roadway Easement Area and to bear the expense thereof. First party agrees to abandon the use of the existing readway located upon said Bailroad Bight of Way use of the existing roadway located upon said Railroad Right of Way upon completion of said private roadway crossing. Other conditions not copied.

#1264 Copied by Hostetler, Feb. 21, 1951; compared by McWatters.

PLATTED ON INDEX MAP NO. 37 BY Danvers 4-30-51 PLATTED ON CADASTRAL MAP NO. BY PLATTED ON ASSESSOR'S BOOK NO. 349 BY CHECKED BY CROSS REFERENCED BY Ehnes

6-15-55

Recorded in Book 35184, page 217, Official Records, Dec. 28, 1950 Grantors: Clarence E. Stafford and Charlotte J.Stafford, Hus.& wife Grantee: <u>State of California</u> Nature of Conveyance: Grant Deed C.S.B-1690-1 Date of Conveyance: October 5, 1950 Consideration: Granted for:

Public highway strip of land, 2 feet wide, being the southeasterly Description: A strip of land, 2 feet of Lot 116 of Tract No. 6199, as per map recorded in Book 72 at Pages 20 to 24 inclusive, of Maps,

in the office of the County Recorder of said County. Accepted by State of California, November 16, 1950. #3112 Copied by Hostetler, Feb. 21, 1951; compared by McWatters. PLATTED ON INDEX MAP NO. Ç 8 BY 5-7-51 DUTCH PLATTED ON CADASTRAL MAP NO. BY PLATTED ON ASSESSOR'S BOOK NO. 199-2 BY

> CROSS REFERENCED BY G.E. REID 10.30.51

CHECKED BY

Recorded in Book 35204, page 309, Official Records, Jan 2, 1951 Grantor: Bert Coleman Watson and Mildred Watson, husband & wife. Grantee: <u>State of California</u> Nature of Conveyance: Grand Deed Date of Conveyance: November 18, 1950 C.S. B-1979 Sheet 2 Consideration: Granted for: Lot 52 of Tract No. 12494, as shown on map recorded in Book 260, pages 18 to 22, inclusive, of Maps, in the office of the County ^Recorder of said County. Description: Accepted by the State of California December 4, 1950 #2014 Copied by McWatters Feb. 21, 1951; Compared by Hostetler. **30** BY PLATTED ON INDEX MAP NO. Donegan PLATTED ON CADASTRAL MAP NC. BY PLATTED ON ASSESSOR'S BOOK NO. 894 BY CHECKED BY CROSS REFERENCED ЗY Donegan 4-30-51 Recorded in Book 35294, page 319, Official Records, Jan. 2, 1951 Grantor: William M. Robertson, a married man, and Anna Edwards Robertson, his wife. Grantee: State of California Nature of Conveyance: Grant Deed Date of Conveyance: November 21, 1950 M. M. 132 Consideration: Granted for: Lot 30 of Tract No. 575 as shown on map recorded in Book 16, page 189 of Maps, in the office of the County Recorder of said County. Description: Accepted by the State of California December 13, 1950 #2015 Copied by McWatters Feb. 21, 1951; Compared by Hostetler. PLATTED ON INDEX MAP NO. BY PLATTED ON CADASTRAL MAP NO. BY PLATTED ON ASSESSOR'S BOOK NO. 224 BY CHECKED BY CROSS REFERENCED BY Ehnes 4-29-55 Recorded in Book 35204, page 323, Official Records, Jan. 2, 1951 Grantor: I. Hale Clippinger and Ruth A. Clippinger, his wife. Grantee: <u>State of California</u> Nature of Conveyance: Grant Deed Date of Conveyance: September 28, 1950 C.F. 1382 Consideration: Granted for: (accepted for public purposes) Description: Lot 1 of Tract No. 3850, as per map recorded in Book 72, page 1, of Maps, in the office of the County Recorder of said County; EXCEPTING THEREFROM that portion of said Lot 1 lying northerly and northwesterly of the following described line:

E-104

Beginning at the intersection of the easterly line of said Lot 1 with a line parallel with and distant 35 feet Southerly from the northerly line of said Lot 1; thence Westerly along said parallel line to a point distant 16.25 feet, more or less, Easterly from the westerly line of said Lot 1, said point being the beginning of a tangent curve, concave to the Southeast, having a radius of 15 feet, said curve being also tangent to the Westerly line of said Lot 1; thence Southwesterly along said curve 24.75 feet, more or less, to said westerly line of Lot 1.

Accepted by the State of California December 11, 1950 #2016 Copied by McWatters Feb. 21, 1951; Compared by Hostetler.

PLATTED ON INDEX MAP NO.4/BYPLATTED ON CADASTRAL MAP NO.BYPLATTED ON ASSESSOR'S BOOK NO.7.9.4BYCROSS REFERENCEDBYBY

Ehnes 6-15-55

Recorded in Book 35204, page 338, Official Records, Jan.2, 1951 Grantor: Floyd J. Hussin and Jean H. Hussin, husband and wife. Grantee: <u>State of California</u> Nature of Conveyance: Grant Deed

Nature of Conveyance: Grant Deed Date of Conveyance: November 29, 1950 Consideration:

Granted for: <u>(Accepted for Public Purposes)</u> Description: Lots 16 and 17 in Block 1 of Ra

Lots 16 and 17 in Block 1 of Ramona Park, as per map Recorded in Book 11, page 114 of Maps, in the office of the County Recorder of said County.

EXCEPTING therefrom that portion thereof described as follows: Beginning at the northwesterly corner of said Lot 16; thence Easterly along the northerly lines of said lots to the northeasterly corner of said Lot 17; thence Southerly along the easterly line of said Lot 17 to a line parallel with and distant 32 feet Southerly, measured at right angles, from said northerly lines of said lots; thence Westerly along said parallel line a distance of 66.18 feet; thence Southwesterly along a curve concave Southeasterly, tangent to said parallel line and having a radius of 15 feet; through an angle of 89° 45' 25", an arc distance of 23.50 feet to a point on the westerly line of said Lot 16, distant thereon 46.94 feet Southerly from said northwesterly corner of said Lot 16; thence northerly along said westerly line a distance of 46.94 feet to the point of beginning. Accepted by the State of California December 13, 1950 #2017 Copied by McWatters Feb. 21, 1951; Compared by Hostetler.

	QIV		D1 -			
PLATTED	ON	CADASTRAL MAP NO.	BY	:	:	
PLATTED	ON	ASSESSOR'S BOOK NO. 4-50-1	BY	·	•	
CHECKED	BY	CROSS REFERENCED	BY C	E. REID	10-23-51	

Recorded in Book 35197, page 373, Official Records, Dec. 29, 1950 Grantor: State of California, acting by and through its Director of Public Works,

Grantees: Donald E. Meek and Orvallea D. Meek, husband & wife as J/T. Nature of Conveyance: Directors Deed - Grant Date of Conveyance: November 22, 1950 F.M. 11675 - 2 Consideration: Granted for:

Description: That portion of Lot 10 of Tract No. 1574, as per map recorded in Book 18, Pages 190 and 191, of Maps, in the office of the County Recorder of said County, described as follows:

Beginning at the most Westerly corner of said Lot 10; thence Northeasterly, along the northwesterly line of said lot, to a point distant thereon 34.00 feet Southwesterly from the most Northerly corner thereof; thence Southeasterly, in a direct line to a point on the southeasterly line of said lot, distant thereonf 53.00 feet southwesterly from the most Easterly corner thereof; thence Southwesterly, along said southeasterly line to the most Southerly corner of said lot; thence Northwesterly along the southwesterly line of said lot, a distance of 40.00 feet to the point of beginning. EXCEPTING AND RESERVING unto the State of California

any and all rights of ingress to or egress from that portion of the land herein conveyed over and across the northeasterly line thereof.

It is the purpose of the foregoing exception and reser-vation to provide that no easement of accessshall attach or be appurtenant to the property hereby conveyed, by reason of the fact

that same abuts upon a public highway. SUBJECT to restrictions, reservations and easements of record. AND BE IT FURTHER KNOWN: FIRST, the Director pf Public Works has heretofore found and determined and does hereby find and determine, that the said lands were acquired for State highway purposes and are no longer necessary, and are not now being used for highway uses or purposes: SECOND, that this conveyance is executed pursuant to the authority, vested in the Director of Public Works by law, and, in particular, by the Streets and Highways Code.

#3822 Copied by Hostetler, Feb. 26, 1951; compared by McWatters.

PLATTED ON INDEX MAP NO. BY PLATTED ON CADASTRAL MAP NO. ΒY PLATTED ON ASSESSOR'S BOOK NO. 28 BY CHECKED BY CROSS REFERENCED BY Ehnes

Recorded in Book 35184, page 222, Official Records, Dec. 28, 1950 Grantors: Walter C. Davenport and Elva L. Davenport, hus. & wife Grantee: State of California Nature of Conveyance: Grant Deed F.M. 12037-1 Date of Conveyance: October 31, 1950 Consideration:

6-14-55

Granted for: (Accepted for public purposes) Description: Lot 7 of the Kenoak Tract, as per map recorded in Book 13 at Page 2 of Maps, in the office of the County Accepted by State of California, Dec. 4, 1950. #3113 Copied by Hostetler, Feb. 26, 1951; compared by McWatters.

BY

Ehnes

6-15-55

CROSS REFERENCED BY

49BY Danvers 5-8-51 PLATTED ON INDEX MAP NO. 40

PLATTED ON CADASTRAL MAP NO.

PLATTED ON ASSESSOR 'S BOOK NO. 340-1 BY

CHECKED BY

83

Recorded in Book 35184, page 244, Official Records, Dec. 28, 1950 Grantors: Vaughan G. Bates, a married man, who acquired title as a single man, and Helen M. Bates, his wife. Grantee: <u>State of California</u> Nature of Conveyance: Grant Deed Date of Conveyance: November 7, 1950 Consideration: Granted for: (Accepted for public purposes) Description: Lot 51 of Tract No. 9856 as shown on map recorded in Book 140, pages 24 and 25, of Maps, in the office of the County Recorder of said County. Accepted by State of California, November 29, 1950 #3114 Copied by Hostetler, Feb. 26, 1951; compared by McWatters. 36 36 BY Danvers 5-15-51 -PLATTED ON INDEX MAP NO. PLATTED ON CADASTRAL MAP NO. BY PLATTED ON ASSESSOR'S BOOK NO. 35% BY CHECKED BY CROSS REFERENCED BY Donegan 4-4-51 Recorded in Book 35184, page 230, Official Records, Dec. 28, 1950 Grantor: Virginia L. Hill, an unmarried woman Grantee: <u>State of California</u> Nature of Conveyance: Grant Deed Date of Conveyance: November 8, 1950C.S. B-1979 Sheet 1 Consideration: Granted for: Freeway Granted for: <u>Freeway</u> Description: That portion of Lot 9 in Block D of Tract No. 5728, as shown on map recorded in Book 68, page 10, of Maps, in the office of the County Recorder of said County. Beginning at a point in the southerly line of said lot, distant Westerly, 15.66 feet from the southeast corner of said lot; thence Easterly along said southerly line, 15.66 feet to said southeast corner; thence Northerly, along the easterly line of said lot, a distance of 40.00 feet to northeast corner of said lot; thence Westerly, along the northerly line of said lot, a dist-ance of 6.96 feet; thence Southerly in a direct line to said point of beginning. of beginning. This conveyance is made for the purposes of a freeway. Accepted by State of California, December 12, 1950. #3115 Copied by Hostetler, Feb. 26, 1951; compared by McWatters. 30 BY Donegan 30 PLATTED ON INDEX MAP NO. PLATTED ON CADASTRAL MAP NO. BY PLATTED ON ASSESSOR'S BOOK NO. SACE BY CROSS REFERENCED BY Donegan 4 -27-5/ CHECKED BY Recorded in Book 35184, page 239, Official Records, Dec. 28, 1950 G rantors: Laurence Raya, who acquired title as Lawerence Raya and Cilia Raya, husband and wife. State of California Grantee: Nature of Conveyance: Grant Deed C. S. B-191-11 Date of Conveyance: November 27, 1950 Consideration: Granted for: Public highway Description: A strip of land 10.00 feet wide, being the northerly 10.00 feet of the Easterly 25.00 feet of Lot 27 of Tract No. 10034, as per map recorded in Book 146, pages 51 to 57, of Maps, in the office of the County Recorder of said County. E-104

Accepted by State of California, Dec. 11, 1950. #3116 Copied by Hostetler, Feb. 26, 1951; compared by McWatters. 33 36 BY Danvers 5-15-51 PLATTED ON INDEX MAP NO. BY PLATTED ON CADASTRAL MAP NO. PLATTED ON ASSESSOR'S BOOK NO. 7 202 BY CROSS REFERENCED BY Donegan 5-24-51 CHECKED BY Recorded in Book 35229, page 360, Official Records, Jan. 4, 1951 Grantors: Harry W. Hathaway, a single man, Mattie Stephens, a widow, and Dwight M. Green and Mabel H. Green, husband & wife State of California Grantee: Nature of Conveyance: Grant Deed .F.M. 12401-3 Date of Conveyance: October 23, 1950 Consideration: (Accepted for public purposes) Granted for: Lot 67 of Tract No. 6216, as per map recorded in Book 109, pages 47 to 50 inclusive of Maps, in the office of the County Recorder of said County. Excepting therefrom the southwesterly 43 feet measured Description: at right angles to the southwest line of Lot 67. Conditions not copied.(Pertains to oil rights, etc.) Accepted by State of California, November 24, 1950. #3314 Copied by Hostetler, Feb. 26, 1951; compared by McWatters. < κ 62 PLATTED ON INDEX MAP NO. BY PLATTED ON CADASTRAL MAP NO. ΒY PLATTED ON ASSESSOR'S BOOK NO. 104 BY CHECKED BY CROSS REFERENCED BY Ehnes 4-26-55 Recorded in Book 35229, page 362, Official Records, Jan. 4, 1951 Grantors: G. E. Kinsey and Mattie B. Kinsey, husband and wife Grantee: <u>State of California</u> Nature of Conveyance: Grant Deed Date of Conveyance: June 23, 1950 Consideration: C.S.B. 2010-15 Freeway Granted for: PARCEL 1: That portion of Government Lot 4 in Section 4, T. 7 N., R. 18 W., S.B.B.& M., and of Government Lot 1 in Section 33, T. 8 N., R. 18 W., S.B.B.& M., and of the N.W.1/4 of the S.W.1/4 of said Section 33, included within a 160 foot strip of land, being 80 feet Description: wide on each side of the following described center line: Beginning at a point of the East-West 1/4 Section line of Section 9, T.7 N., R. 18 W., S.B.B.& M., distant thereon N.88°24'27" E.,1263.69 feet from County Surveyor's Monument marking the West 1/4 corner of said Section, said point being designated herein as Engineer's Station 230+60.40, (said station and all stations hereinafter mentioned being the Engineer's Center Line Stations of this description); thence N.3°29'34" W., a distance of 3525.27 feet to Station 265+85.67 B.C.; thence Northerly and tangent to the last described course, along a curve, concave Easterly, having a radius of 10,030 feet, through an angle of 12°04'10", an arc distance of 2112.84 feet to Equation Station 286+98.51 E .C. equals Station 286+92.19 P.O.T.; thence tangent N.8°34'36" E., a distance of 2963.86 feet to a point in the East-West 1/4 Section line of Section 33, T.8 N.,R.18W., S.B.B.& M., distant thereon S.89°38'16"W.,1241.80 feet from a

E-104

County Surveyor's Monument marking the center of said Section 33; said point being herein designated as Station 316+56.05.

The easterly and westerly lines of said 160-foot strip of land shall be prolonged and/or shortened at the northerly terminus so as to terminate in said East-West 1/4 Section line of Section 33.

PARCEL 2: Also that portion of said Government Lot 4 described as follows: Beginning at the intersection of the southerly line of said Lot 4 with the westerly line of the hereinabove described

of said Lot 4 with the westerly line of the hereinabove described 160-foot strip of land; thence along said southerly line S.88°27'35" W., a distance of 50 feet; thence N. 1° 32' 25" W., a distance of 15 feet; thence N. 73° 20' 54" E., a distance of 56.31 feet to said westerly line; thence Southerly along said westerly line an arc distance of 30 feet to the said point of beginning. <u>PARCEL 3:</u> That portion of the N. W. 1/4 of the S.W. 1/4 of said Section 33 described as follows: Beginning at the intersection of the westerly line of the hereinabove described 160 foot strip of land with a line at right angles to Station 315+40 of said 160 foot strip of land; thence N. 59° 37' 19" W., a distance of 53.85 feet; thence N. 8° 34' 36" E., a distance of 20.00 feet; thence N.76[#] 46' 31" E., a distance of 53.85 feet to said westerly line; thence Southerly along said westerly line a distance of 60;00 feet to the said point of beginning. said point of beginning.

The above described 160 foot strip of land being subject to an easement for State highway purposes upon that portion included within the 100 foot strip of land granted the State of California by deed recorded May 20, 1931, in Book 10821, page 336 of Official Records, in the office of the County Recorder of said County. Conditions not copied.

Accepted by State of California, September 18, 1950. #3315 Copied by Hostetler, Feb. 26, 1951; compared by McWatters.

72 17 BY BULFIS 5-21-51 PLATTED ON INDEX MAP NO.

PLATTED ON CADASTRAL MAP NO.

PLATTED ON ASSESSOR'S BOOK NO. 122 BY · · ~ _ _

CHECKED BY

CROSS REFERENCED BY Runco 11-20-51

F.M. 12010-14

BY

Recorded in Book 35229, page 371, Official Records, Jan. 4, 1951 Grantors: William N. Bush, an unmarried man, Jean M.Crabtree and Herbert C. Crabtree, husband and wife

Grantee: <u>State of California</u> Nature of Conveyance: Q uitclaim Deed Date of Conveyance: July 27, 1950 Consideration: Granted for: Freeway

Description: All right, title and interest in and to all that cer-tain real property in the County of Los Angeles, State of California, described as: That portion of the southerly 16.00 feet of Government Lot 4 in Section 4, T. 7 N., R.18 W., S.B.B.& M., described as follows: Beginning at a point in the southerly line of said lot distant N.89° 27' 35" E., 1057.38 feet from a County Surveyor's

lot distant N.89° 27' 35" E., 1057.38 reet from a County Surveyor's Monument marking the West 1/4 corner of said Section 4; thence along said southerly line, S. 88° 27' 35" W., 156.39 feet; thence N. 1° 32' 25" W., 15.00 feet; thence N. 73° 20' 54" E., to the northerly line of said southerly 16.00 feet of said lot; thence along said northerly line, N. 88° 27' 35" E., to the easterly line of the State highway right of way as described in deed to the State of California recorded May 20, 1931, in Book 10821, Page 336 of Official Records, in the office of the County Recorder of said County; thence Southerly along said easterly line to the southerly line of said Lot 4; thence Westerly along said southerly line to the said point of beginning the said point of beginning. This Quitclaim Deed is made for the purposes of a freeway. Conditions not copied.

Accepted by State of California, Sept. 18, 1950. #3316 Copied by Hostetler, Feb. 26, 1951; compared by McWatters. 73 -PLATTED ON INDEX MAP NO. 17 BY BURNS 5-21-51 PLATTED ON CADASTRAL MAP NO. BY PLATTED ON ASSESSOR'S BOOK NO. 122 BY CHECKED BY CROSS REFERENCED BY Ehnes 6-16-55 Recorded in Book 35229, page 369, Official Records, Jan. 4, 1951 Grantors: Morris E. Ullery and Mary J.Ullery, husband and wife Grantee: State of California Nature of Conveyance: Grant Deed C.S.B-1690-2 Date of Conveyance: November 24, 1950 Consideration: Granted for: (<u>Accepted for public purposes</u>) Description: Lot 66 of Tract No. 6112, as per map recorded in Book 95 at Page 90 of Maps, in the office of the County Recorder of said County. EXCEPT therefrom that portion thereof conveyed to State of California by deed recorded in Book 18368, at page 70 of Official Records, in the office of said County Recorder. Accepted by State of California, December 13, 1950. #3317 Copied by Hostetler, Feb. 26, 1951; compared by ^McWatters. S PLATTED ON INDEX MAP NO. 8 BY DUTCH 5-7-51 PLATTED ON CADASTRAL MAP NO. BY PLATTED ON ASSESSOR'S BOOK NO. 2000 BY CROSS REFERENCED BY G.E. Reid 10-29.51 CHECKED BY Recorded in Book 35229, page 367, Official Records, Jan. 4, 1951 Grantor: Hazel E. Alderson, a widow Grantee: State of California Nature of Conveyance: Grant Deed Date of Conveyance: October 31, 1950 Consideration: Granted for: <u>(Accepted for public purposes)</u> Description: Lot 5 in Block Q of Ganesha Park Tract, as shown on map recorded in Book 14, pages 74 and 75 of Maps, in the office of the County Recorder of said County. Accepted by State of California, December 15, 1950. #3318 Copied by Hostetler, Feb. 26, 1951; compared by McWatters. 4-9 49 BY Danvers 5-8-51 PLATTED ON INDEX MAP NO. PLATTED ON CADASTRAL MAP NO. BY PLATTED ON ASSESSOR'S BOOK NO. BY CROSS REFERENCED BY Donegan 6-21-51 CHECKED BY

١

88 Recorded in Book 35229, page 383, Official Records, Jan. 4, Grantors: Jess J. Morgan and Ruth C.Morgan, husband and wife 1951 Grantee: <u>State of California</u> Nature of Conveyance: Grant Deed Date of Conveyance: September 28, 1950 Consideration: Granted for: <u>(Accepted for public purposes)</u> Description: Lot 8 and the westerly 20 feet (measured along the southerly line) of Lot 9, in Block A of Ganesha Park Tract, as shown on map recorded in Book 14, pages 74 and 75, of Maps, in the office of the County Recorder of said County. Accepted by State of California, Nov. 24, 1950. #3319 Copied by Hostetler, Feb. 26, 1951; compared by McWatters. 49 PLATTED ON INDEX MAP NO. 49 BY Donvers 5-8-51 PLATTED ON CADASTRAL MAP NO. BY PLATTED ON ASSESSOR'S BOOK NO. 340-2 BY CHECKED BY CROSS REFERENCED BY Donegan 6-21-51 Recorded in Book 35253, page 30, Official Records, Jan. 8, 1951 Grantor: Myrtle W. Ritter, a single woman State of California Grantee: Nature of Conveyance: Grant Deed Date of Conveyance: November 30, 1950 Consideration: Granted for: That portion of Lct 29 of Tract No. 10034, as per map Description: recorded in Book 146, pages 51 to 57, of Maps, in the office of the County Recorder of said County, lying Northerly of a line parallel with and distant 10.00 feet Southerly, measured at right angles, from that as having a length of 40.00 feet. Accepted by the State of California December 18, 1950 #3421 Copied by McWatters Feb. 28, 1951; Compared by Hostetler. 5-15-51 36 36 BY Danvers PLATTED ON INDEX MAP NO. PLATTED ON CADASTRAL MAP NO. BY PLATTED ON ASSESSOR'S BOOK NO. 7/6-2 BY CHECKED BY CROSS REFERENCED BY Donegan 5-24-51 Recorded in Book 35253, page 42, Official Records, Jan. 8, 1951 Grantor: A. B. Chapman Estate, a corporation State of California Grantee: Nature of Conveyance: Quitclaim Deed Date of Conveyance: December 15, 1950 C.S.B. 1121 Consideration: Fublic Highway PARCEL 1: The easterly 10 feet of the westerly 25 Granted for: Description: feet of Lot 25 of Tract No. 3747, as shown on map recorded in Book 40 at page 95, of Maps, in the office of the County Recorder of Said County, EXCEPTING

.

therefrom the southerly 110 feet and the northerly 100 feet thereof. <u>PARCEL 2:</u> A strip of land 10 feet wide, being the easterly 10 feet of the westerly 25 feet, of the southerly 170.71 feet of Lot 1 of said Tract No. 3747.

PARCEL 3: That portion of said Lot 1, described as follows: Beginning at the point of intersection of the southerly line of said lot with the easterly line of the 10-foot strip of land described in Parcel 2 above; thence Northerly along said easterly line a distance of 17.00 feet; thence Southeasterly in a direct line to a point in the southerly line of said lot, distant 17.00 feet Easterly from the said point of beginning; thence Westerly along said southerly line a distance of 17.00 feet to the point of beginning. PARCEL 4: That portion of Lot 1 of said Tract No. 3747 described as follows: A strip of land 10 feet wide being the easterly 10

PARCEL 4: That portion of Lot 1 of said Tract No. 3747 described as follows: A strip of land 10 feet wide, being the easterly 10 feet of the westerly 25 feet measured at right angles from the westerly line of said Lot 1, of the northerly 100 feet, front and rear, of said Lot 1.

PARCEL 5: That portion of the northerly 15.4 feet of Lot 27 (measured along easterly line) and that portion of the southerly 69.6 feet of Lot 28 (measured along easterly line) of Tract No. 4850, as per map recorded in Book 52 at pages 11 and 12 of Maps, in the office of said County Recorder, included within a strip of land 10.00 feet wide, lying Westerly of and measured at right angles from the westerly line of Rosemead Boulevard as conveyed to the State of California by deed recorded June 10, 1936 in Book 14172 at Page 200 of Official Records, in the office of said County Recorder.

by deed recorded June 10, 1936 in Book 14172 at Page 200 of Official Records, in the office of said County Recorder. <u>PARCEL 6</u>: A strip of land 10 feet wide, being the westerly 10 feet of the easterly 20 feet of Lot 30 of said Tract No. 4850. EXCEPT the southerly 40 feet of said lot.

PARCEL 7: That portion of said Lot 30 described as follows: Beginning at the northwesterly corner of the 10-foot strip of land described in Parcel 6 above; thence along the westerly line of said Parcel 6, S. 0° 18' 00" W., 17.00 feet; thence Northwesterly in a direct line to a point in the northerly line of said lot, distant thereon S. 75° 44' 30" W., 17.00 feet from the point of beginning; thence along said northerly line, N. 75° 44' 30" E., 17.00 feet to the said point of beginning.

EXCEPTING from the Parcels 6 and 7 above a triangular portion described as follows:

Beginning at the northeasterly corner of the land described in Parcel 6 above; thence along the easterly line of said Parcel 6, S. 0° 18' 00" W., 15.00 feet; thence Northwesterly in a direct line to a point in the northerly line of said lot, distant thereon S. 75° 44' 30" W., 15.00 feet from the point of beginning of this exception; thence along said northerly line, N. 75° 44' 30" E., 15.00 feet to the point of beginning. <u>PARCEL 8:</u> That portion of Lot 53 of said Tract No. 4850, described as follows: Beginning at a point on the southerly line of said lot distant S. 75° 44' 30" W., 37.66 feet from the southeasterly corner of said lot; thence along said southerly line N. 75° 44' 30" E. 12.33 feet to a point, said point being the southwesterly corner

źÜ

PARCEL 8: That portion of Lot 53 of said Tract No. 4850, described as follows: Beginning at a point on the southerly line of said lot distant S. 75° 44' 30" W., 37.66 feet from the southeasterly corner of said lot; thence along said southerly line N. 75° 44' 30" E. 12.33 feet to a point, said point being the southwesterly corner of Parcel 2 of those certain parcels of land conveyed to the State of California, by deed recorded June 23, 1936 in Book-14162 at page 355 of Official Records, in the office of said County Recorder; thence along the northwesterly line of Said Parcel No. 2 to the intersection thereof with the westerly line of Parcel No. 1 of said parcels so conveyed to the State of California; thence along maid last mentioned westerly line N. 0° 18' 00" E., 106.25 feet to a line which is parallel with and distant 121.25 feet Northerly, measured along the easterly line of said lot, from the southerly line of said lot; thence along said parallel line S. \$5° 44' 30" W., 10.33 feet to a line parallel with and distant 50.00 feet westerly, measured at right angles, from the center line of said Rosemead Blvd. as shown on County Surveyor's map no. B-1121, on file in the office of the County Surveyor of said County; thence along last mentioned parallel line, S. 0° 18' 00" W.,

E-104_

104.25 feet to a point distant thereon N. 0° 18' 00" E., 17.00 feet from the boutherly line of said lot; thence Southwesterly in a direct line to said point of beginning.

<u>PARCEL 10</u>: That portion of Lot 4 of said Tract No. 4850, described as follows: Beginning at a point on the easterly line of said lot, distant S. 0° 18' 00" W., 23.00 feet from the northeasterly corner of said lot, said point being the southerly corner of that certain parcel of land described in Parcel No. 1 of deed to the State of California, recorded June 10, 1936 in Book 14195 at page 140 of said Official Records; thence along the easterly line of said lot; S. 0° 18' 00" W., 112.13 feet to the southerly line of said lot; thence along said southerly line, S. 75° 444^{-1} 30" W., 4.01 feet to a line parallel with and distant 50.00 feet westerly, measured at right angles, from the center line of said parallel line, N. 2° 47' 45" W., 116.46 feet to a point distant S. 2° 47^{-1} 45" E., 17.00 feet, measured along said parallel line, from the northerly line of said lot; that Northwesterly, in a direct line to a point on said northerly line, distant S. 75° 44' 30" W., 28.45 feet from said northeasterly corner of said lot; thence along said northerly line, N. 75° 44' 30" E., 15.18 feet to the intersection thereof with the southwesterly line of the land described in Parcel No. 2 of said deed to the State of California; thence Southeasterly along said southwesterly line to a point distant N: 2° 47' 45" E., 10.72 feet to-the said point of beginning; thence S. 2° 47' 45" E., 10.72 feet

PARCEL'11: That portion of the south half of Lot 3 of said Tract No. 4850, described as follows:

Beginning at the northeasterly corner of the south half of said lot; thence along the easterly line of said lot, S. 0° 18' 00" W., 5.14 feet to the intersection thereof with a line parallel with and distant 50.00 feet Westerly, measured at right angles, from the center line of said Rosemead Blvd., as described in Parcel 8 above; thence along said parallel line, N. 2° 47' 45" W., 5.08 feet to the northerly line of the south half of said lot; thence along said northerly line, N. 75° 44' 30" E., 0.28 feet, more or less, to said point of beginning.

PARCEL 12: That portion of the north half of Lot 3 of said Tract No. 4850, described as follows: Beginning at the northeasterly corner of said lot; thence along the easterly line of said lot, S. 0° 18' 30" W. 67.56 feet to the south line of the north half of said lot; thence along said suth line, S. 75°44'30" W., 0.28 feet to a line parallel with and distant 50.00 feet westerly, measured at right angles, from the center line of said Rosemead Blvd., as described in parcel 8 above; thence along said parallel line, N. 2° 47' 45" W., 66.72 feet to a point on the north line of said lot, distant S. 75° 44' 30" W., 4.01 feet from the point of beginning; thence along said north line, N. 75° 44' 30" E., 4.01 feet to the said point of beginning.

E-104-

It is understood that the present intention of the State of California is to construct and maintain a public highway. Accepted by the State of California December 21, 1950. #3422 Copied by McWatters Feb. 28, 1951; Compared by Hostetler. PLATTED ON INDEX MAP NO. 44 44 BY Parsons 5/2/5-1 PLATTED ON GADASTRAL MAP NO. BY PLATTED ON ASSESSOR'S BOOK NO. 6 5 ΒY CHECKED BY CROSS REFERENCED BY RUNCO 7-26-51 Recorded in Book 35253, page 67, Official Records, Jan. 8, 1951 Grantor: Mary G. Ballard Tointon, a widow Grantee: <u>State of California</u> Nature of Conveyance: Grant Deed M. M. 132 Date of Conveyance: November 28, 1950 Consideration: Granted for: (Accepted for Public Purposes) Description: Lot 63 of Tract No. 1090, as shown on map recorded in Book 17, page 183 of Maps, in the office of the County Recorder of said County. Accepted by the State of California December 13, 1950 #3425 Copied by McWatters Feb. 28, 1951; Compared by Hostetler. 4 PLATTED ON INDEX MAP NO. BY PLATTED ON CADASTRAL MAP NO. RY PLATTED ON ASSESSOR'S BOOK NO. 224 BY CHECKED BY CROSS REFERENCED BY Ehnes 4-29-55 Recorded in Book 35253, page 95, Official Records, Jan. 8, 1951 Grantor: C. O. Bliss and Mary F. Bliss, husband and wife. State of California Grantee: Nature of Conveyance: Grant Deed Date of Conveyance: December 6, 1950 Consideration: (Accepted for public purposes) Lot 82 of Tract No. 7022, as per map recorded in Book 75 at page 87 of Maps, in the office of the County Recorder of said County. Granted for: Description: EXCEPT therefrom the northerly 32 feet thereof. Accepted by the State of California December 20, 1950 #3426 Copied by McWatters Feb. 28, 1951; Compared by Hostetler. PLATTED ON INDEX MAP NO. 44 BY Pansons 5/2/5/ PLATTED ON CADASTRAL MAP NO. BY PLATTED ON ASSESSOR'S BCOK NO. 4800 BY BY Donegan 5-10-51 CHECKED BY CROSS REFERENCED

E-104

Recorded in Book 35253, page 106, Official Records, Jan. 8, 1951 Grantor: Walter C. Brenner and Delphine D. Brenner, husband & wife State of California Grantee: Nature of Conveyance: Grant Deed Date of Conveyance: November 29, 1950 Consideration: (Accepted for Public Purposes) Lot 93 of Tract No. 7022, as per map recorded in Book Granted for: Description: 75 at Page 87 of Maps, in the office of the County Recorder of said County. Accepted by the State of California December 18, 1950 #3427 Copied by McWatters Feb. 28, 1951; Compared by Hostetler. PLATTED ON INDEX MAP NO. 44 BY Parsons 5/2/51 24 BY PLATTED ON CADASTRAL MAP NO. PLATTED ON ASSESSOR'S BOOK NO. 450-3 BY BY Donegan CROSS REFERENCED 5-10-51 CHECKED BY Recorded in Book 35253, page 108, Official Records, Jan. 8, 1951 Grantor: J. Joseph Arostegui, a married man who acquired title to the hereinafter described property while a single man. C. - E- 1640 1+3 State of California Grantee: Nature of Conveyance: Grant Deed Date of Conveyance: October 6, 1950 Consideration: (<u>Accepted for Public Purposes</u>) Lot 48 of Tract No. 7731, as per map recorded in Book 102 at Pages 30 and 31 of Maps, in the office of the Granted for: Description: County Recorder of said County. Accepted by the State of California December 15, 1950 #3428 Copied by McWatters Feb. 28, 1951; Compared by Hostetler. 8 8 BY DUTCH 5-7-51 PLATTED ON INDEX MAP NO. PLATTED ON CADASTRAL MAP NO. BY PLATTED ON ASSESSOR'S BOOK NO. BY 199-22 Donegan 5-10-51 CHECKED BY CROSS REFERENCED BY Recorded in Book 35253, page 110, Official Records, Jan. 8, 1951 Frantor: J. Joseph Arostegui, a married man who acquired title to Grantor: the hereinafter described property while a single man. د ۲۰۹۵ - ۱۰۶ ۶۰^{B - ۱}۰۹۵ Grantee: <u>State of California</u> Nature of Conveyance: Grant Deed Date of Conveyance: October 6, 1950 Consideration: (Accepted for Public Purposes) Lots 46 and 47 of Tract No. 77 Granted for: Lots 46 and 47 of Tract No. 7731, as per map recorded in Book 102 at Pages 30 and 31 of Maps, in the office Description: of the County Recorder of said County. Accepted by the State of California December 15, 1950 #3429 Copied by McWatters Feb. 28, 1951; Compared by Hostetler. PLATTED ON INDEX MAP NO. 8 8 BY DUTCH- 5-7-51 PLATTED ON CADASTRAL MAP NO. BY PLATTED ON ASSESSOR'S BOOK NO. 192 2 BY CHECKED BY E-104 5-10-51 BY Donegan CROSS REFERENCED

Recorded in Book 35253, page 128, Official Records, Jan. 8, 1951 Grantor: G. E. Kinsey and Mattie B. Kinsey, husband and wife. Grantee: <u>State of California</u>

Nature of Conveyance: Grant Deed Date of Conveyance: June 23, 1950 Consideration:

Granted for: Public Highway

That portion of the W. 1/2 of the W. 1/2 of Section 21, T. 8 N., R. 18 W., S. B. B. & M., as described in a deed to the grantors herein, recorded September 26, 1946,

in Book 23690. at page 342, of Official Records, in the office of the

Description:

County Recorder of said County; and of the E. 1/2 of the S. W. 1/4 of said Section 21, included within a strip of land 160 feet wide, being 80 feet on each side of the following described center line:

Beginning at a point in the East-West 1/4 Section line of Section 28, of said Township and Range, distant thereon N. 89° 34' 04" W., 758.75 feet from a County Surveyor's Monument marking the center of said Section 28, said point being designated herein as Engineer's Station 371+52.08, (said station and all stations hereinafter mentioned being the Engineer's Centerline Stations of this description); thence N. 0° 09' 16" E., a distance of 1593.73 feet to Station 387+45.81 B.C.; thence Northerly along a curve concave Westerly and tangent to the last mentioned curve, having a radius of 4479 feet, through an angle of 25° 00' 00", an arc distance of 1954.33 feet to an equation at Station 407+00.14 E. C. equals Station 406+99.99 P. O. T.; thence tangent N. 24° 50' 44" W., a distance of 1282.99 feet to Station 419+82.98 B. C.; thence Northwesterly along a curve concave Southwesterly and tangent to the last described course having a radius of 10,030 feet, through an angle of 23° 35' 54", an arc distance of 4131.06 feet to a point in the north line of Section 20, of said Township and Range, distant thereon, N. 89° 55' 29" W., a distance of 1511.28 feet from a 1 inch by 2 inch wooden hub marking the northeast corner of said Section 20, said point being designated herein as Station 461+14.04 P. O. C.

PARCEL 2: That portion of said E. 1/2 of the S. W. 1/4 of said Section 21 described as follows:

Beginning at the intersection of the easterly line of that certain strip of land 160 feet wide hereinabove described in Parcel 1 with a line normal to Engineer's Centerline Station 408+70 of said 160-foot strip of land; thence N.43° 21' 11" E., a distance of 53.85 feet; thence N. 24° 50' 44" W., a distance of 20.00 feet; thence S. 86° 57' 21" W., a distance of 53.85 feet to said easterly line; thence Southerly along said easterly line, a distance of 60.00 feet to the point of beginning. CONDITIONS NOT COPIED

SUBJECT to easements for State Highway purposes upon those portions of said Section 21 granted the State of California by deeds recorded in Books 10843 and 11118 of Official Records at pages 282 and 104, respectively, in the office of the County Recorder of said County. OTHER CONDITIONS NOT COPIED.

Accepted by the State of California October 17, 1950 #3430 Copied by McWatters Feb. 28, 1951; Compared by Hostetler.

PLATTED ON INDEX MAP NO. 73 17.	BY Burns 5-21-51
PLATTED ON CADASTRAL MAP NO.	BY
PLATTED ON ASSESSOR'S BOOK NO. 122	BY
CHECKED BY CROSS REFERENCED	BY RUNCO 11-23-50

C.S.B. 2010-16

C.S.B. 2010-16

9.4

CHECKED BY

Recorded in Book 35253, page 112, Official Records, Jan. 8, 1951 Susan L. Miller, a single woman State of California Grantor: Grantee: Nature of Conveyance: Grant Deed 1----Date of Conveyance: August 25, 1950 Consideration: Granted for: (Accepted for Public Purposes) Description: Lot 7 of Tract No. 1992, as per map recorded in Book 21, page 96 of Maps, in the office of the County Re-corder of said County. Accepted by the State of California December 18, 1950 #3431 Copied by McWatters Feb. 28, 1951; Compared by Hostetler. 40BY Donegan PLATTED ON INDEX MAP NO. PLATTED ON CADASTRAL MAP NO. BY PLATTED ON ASSESSOR'S BOOK NO. BY 900 BY Donegan 4-27-5/ CHECKED BY CROSS REFERENCED 1. Recorded in Book 35248, page 434, Official Records, Jan. 8, 1951 Grantor: Clarence E. Stafford and Charlotte J. Stafford, hus. & wife Grantee: <u>State of California</u> Nature of Conveyance: Grant Deed Date of Conveyance: September 15, 1950 C.S.B-1690-1 Consideration: Granted for: Public Highway Description: PARCEL 1: A strip of land, 2 feet wide, being the southeasterly 2 feet of Lots 112, 113, 114 and 115 of Tract No. 6199, as per map recorded in Book 72 at Pages 20 to 24 inclusive, of Maps, in the office of the County Recorder of said County. PARCEL 2: That portion of said Lot 112, described as follows: Beginning at a point on the easterly line of said lot, distant 13.92 feet Northerly from the most easterly corner of said lot; thence Southerly along said easterly line, 11.86 feet to the intersection thereof with a line parallel with and distant 2.00 feet Northwesterly, measured at right angles, from the southeasterly line of said lot; thence Southwesterly along said parallel line, 11.86 ft. to the point of tangency thereof with a curve, conwave Westerly, having a radius of 15.00 feet; thence Northerly along said curve, through an angle of 76° 40' 05", an arc distance of 20.07 feet to the point of tangency thereof with said easterly line at the said the point of tangency thereof with said easterly line at the said point of beginning. PARCEL 3: A strip of land, 2 feet wide, being the south-easterly 2 feet of Lots 117, 118, 119 and 120 of said Tract No. 6199. PARCEL 4: That portion of said Lot 120, described as Beginning at a point on the westerly line of said lot, follows: distant Northerly thereon 21.03 feet from the most southerly corner of said lot; thence Southerly along said westerly line 18.97 feet to the intersection thereof with a line parallel with and distant 2.00 feet northwesterly, measured at right angles, from the southeasterly line of said lot; thence Northeasterly along said parallel line, 18.97 feet to the point of tangency thereof with a curve, concave Northerly, having a radius of 15.00 feet; thence Westerly along said curve, through an angle of 103° 20' 45", an arc distance of 27.06 feet to the point of tangency thereof with said westerly line at the said point of beginning. Accepted by the State of California November 16, 1950 #3432 Copied by McWatters Feb. 28, 1951; Compared by Hostetler. 8 BY 5-7-51 DUTCH PLATTED ON INDEX MAP NO. BY PLATTED ON CADASTRAL MAP NO. PLATTED ON ASSESSOR'S BOOK NO. 190 BY CROSS REFERENCED

BY G.E. REID 10.30.51

Recorded in Book 35248, page 438, Official Records, Jan. 8, 1951 Grantor: Mauricia Berecochea, a widow Grantee: <u>State of California</u> *F.M. 20022*

Nature of Conveyance: Quitclaim Deed Date of Conveyance: December 28, 1950 Consideration: Granted for:

Description:

All right, title and **interest** in and to all that certain real property in the City of Los Angeles, County of Los Angeles, State of California, described as: A parcel of land described as follows:

F.M. 12013-2

M. M. 145

Beginning at the northwest corner of the land shown on map of the property of the estates of Marle M. P. Pernot and Barre Minors, recorded in Book 99, Page 75 of Miscellaneous Records, in the office of the County Recorder of said County, said northwest corner being a point in the southerly line of Aliso Street, 96 feet wide, distant S. 81° 08' E., thereon 104.79 feet, more or less, from the intersection of said southerly line with the easterly line of Alameda Street, 80 feet wide, as said streets are established by the City Engineer of said City; thence S. 8° 49' W., 44.80 feet; thence S. 84° 28' E., 6.08 feet, more or less, to the northeast corner of the land described in Exception "First" in description in Decree Quieting Title in Case No. 67144 of the Superior Court, in and for said County, a certified copy of said decree being recorded on December 28, 1909 in Book 4008, page 107 of Deeds, in the office of the County Recorder; thence, along the easterly line of the land described in said Exception of Lot "A" of Tract No. 171, as per map recorded in Book 15, page 74 of Maps, in the office of said County Recorder; thence, along said northerly line, S. 79° 58' E., 43.47 feet, more or less, to the northerly line, S. 79° 58' E., 43.27 feet, more or less, to the northerly line, S. 79° 58' E., 43.27 feet, more or less, to the northeast corner of said Lot "A"; thence along the easterly prolongation of said northerly line, S. 79° 58' E., 1.75 feet to the southwest corner of the land described in Exception "Second" in said Decree Quieting Title; thence northerly along the westerly line of the land described in said Exception "Becond" to a line parallel with said south line of Aliso Street and distant 68 feet Southerly, measured at right angles therefrom; thence Easterly, along said parallel line, to the easterly boundary of the land shown on said map recorded in Book 99, page 75 of Miscellaneous Records; thence Northerly along the various courses and distances of said easterly boundary to said southerly line of A

PLATTED	ON	INDEX MAP NO. 9	BY	
PLATTED	ON	CADASTRAL MAP NO.	BY	
PLATTED	ON	ASSESSOR'S BOOK NO. 15	ВУ	
CHECKED	BY	CROSS REFERENCED	BY	Ehnes 5-2-55

96 Recorded in Book 35242, page 160, Official Records, Jan. 5, 1951 Grantors: Harrison J. Rubelman and Gertrude E.Rubelman, hus. & wife State of California Grantee: 6.5.13-171-11 Nature of Conveyance: Grant Deed Date of Conveyance: November 24, 1950 Consideration: Granted for: <u>Public highway</u> Description: A strip of land 10.00 feet wide, being the northerly 10.00 feet of Lot 31 of Tract No.10034, as per map recorded in Book 146, pages 51 to 57, of Maps, innthe office of the County Recorder of said County. EXCEPTING therefrom the easterly 25.00 feet. Accepted by State of California, Dec. 11, 1950. #3178 Copied by Hostetler, March 1, 1951; compared by McWatters. 36 36 BY Danvers 10-8-51 P LATTED ON INDEX MAP NO. PLATTED ON CADASTRAL MAP NO. BY PLATTED ON ASSESSOR'S BOOK NO. 7/5-2 BY CHECKED BY CROSS REFERENCED BY Donegan 5-24-5/ Recorded in Book 35242, page 302, Official Records, Jan. 5, 1951 Grantor: Paul Thibon, as guardian of the Estate of Bertha Thibon, etc. an incompetent person. Grantee: State of California Nature of Conveyance: Guardian's Deed C.S.B-1690-3 Date of Conveyance: September 25, 1950 Consideration: \$7,000.00 Granted for: (Accepted for public purposes) Description: All right, title, interest and estate of said Bertha Thibon, an incompetent person, in and to the real property in the City of A lhambra, County of Los Angeles, State of California, described as follows: Lot 2, Block 9 of Ramona Park as per map recorded in Book 11, Page 114 of Maps, Records of Los Angeles County. Subject to taxes for the fiscal year 1950-51. Subject also to reservation for water, conditions, restrictions, easements and /or rights of way of record. reservations, easements and /or rights of way of record. Accepted by State of California, Nov. 15, 1950. #3179 Copied by Hostetler, March 1, 1951; compared by McWatters. 44 BY Danvers 10-29-51 PLATTED ON INDEX MAP NO. AA PLATTED ON CADASTRAL MAP NO. ΒY PLATTED ON ASSESSOR'S BOOK NO. 450-1 BY 10-23-51 BY GEReid CHECKED BY CROSS REFERENCED Recorded in Book 35242, page 206, Official Records, Jan. 5, 1951 Grantor: The Pacific Telephone and Telegraph Company Grantee: State of California Nature of Conveyance: Quitclaim Deed Date of Conveyance: October 2, 1950 F.M. 11675 2#3 Consideration: Freeway All of Lots 37, 38 and 41 to 54 inclusive, of Young and Adams Sunrise Heights, as shown on Map recorded in Book 9, at page 137, of Maps, in the office of Granted for: Description: the County Recorder of said County; also All of Lots 410 to 425 inclusive, and the Southerly

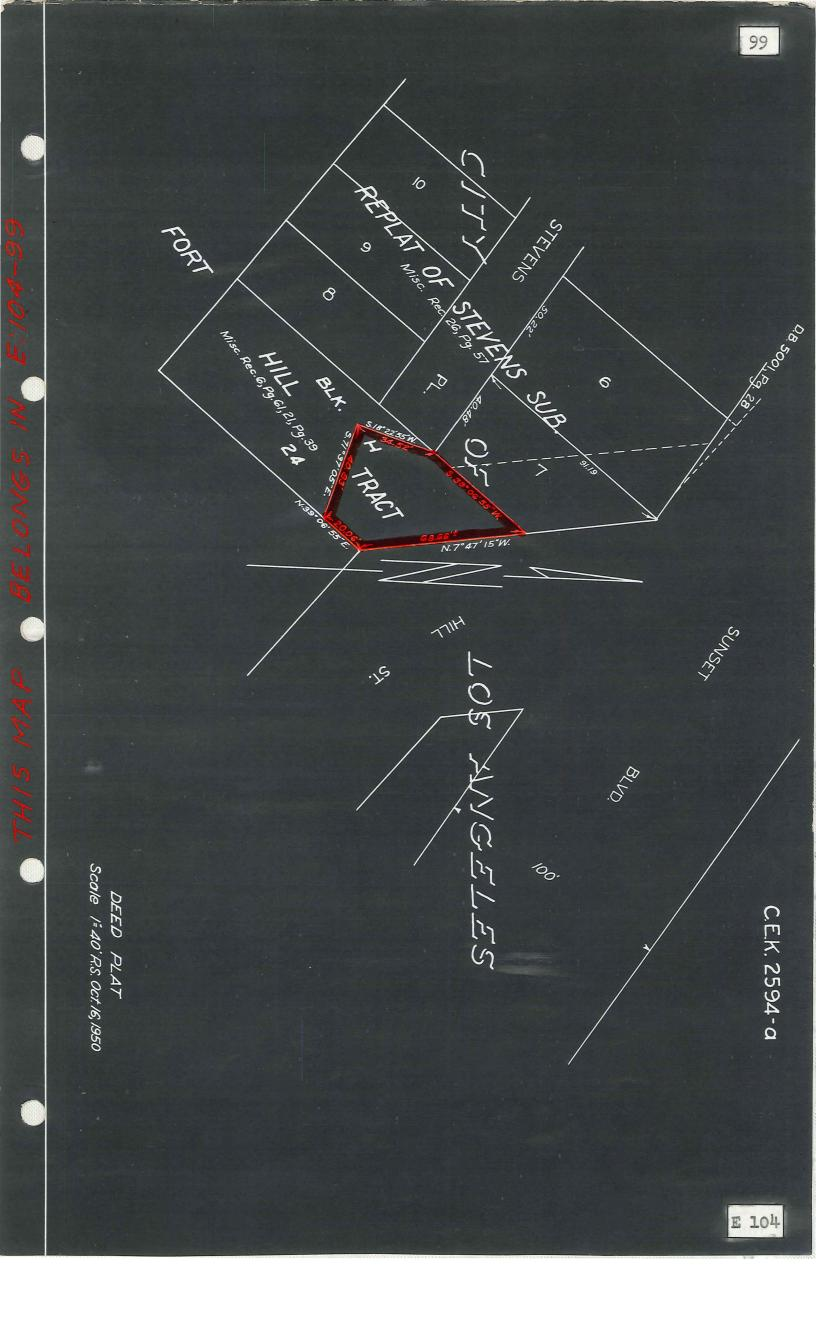
43 feet of Lots 408 and 409 of Tract No. 941 as shown on map recorded in Book 16, at pages 194 and 195 of said Maps; also All of Lots 54, 56, 58, 60, 61 and 62 of Tract No. 5053, as shown on map recorded in Book 53, at page 56, of said Maps; also All of Lots 3,5,7,9,11,13 and 15 in Block 1 of Panorama Tract, as shown on map recorded in Book 6, at page 167, of said Maps, excepting therefrom the east 5 feet of the south 20 feet of said Lot 15. This Guitelaim deed is made for the purposes of a freeway This Quitclaim deed is made for the purposes of a freeway. Conditions not copied. Accepted by State of California, December 22, 1950. #3180 Copied by Hostetler, March 1, 1951; compared by McWatters. PLATTED ON INDEX MAP NO. 7 BY PLATTED ON CADASTRAL MAP NO. ВΥ PLATTED ON ASSESSOR'S BOOK NO. 14 ΒY CHECKED BY CROSS REFERENCED BY Ehnes 6-14-55 Recorded in Book 35253, page 69, Official Records, Jan. 8, 1951 Grantor: Peter Schaefer and Elizabeth Schaefer, husband and wife. State of California Grantee: Nature of Conveyance: Grant Deed Date of Conveyance: December 4, 1950 M.M. 133 Consideration: (Accepted for public Purposes) Lot 6 of Tract No. 575, as shown on map recorded in Book 16, page 189, of Maps, in the office of the County Recorder of said County. Granted for: Description: Accepted by the State of California December 20, 1950 #3423 Copied by McWatters Feb. 28, 1951; Compared by Hostetler. 41 BY DUTCH 3-3-52 PLATTED ON INDEX MAP NO. 41 PLATTED ON CADASTRAL MAP NO, BY PLATTED ON ASSESSOR'S BOOK NO. 224 BY . CHECKED BY CROSS REFERENCED ΒY Fhnes 6-16-55 Recorded in Book 35253, page 104, Official Records, Jan. 8, 1951 Grantor: C. B. Lang and M. Gertrude Lang, husband and wife. State of California Grantee: Nature of Conveyance: Grant Deed Date of Conveyance: November 24, 1950 M. M. 132 Consideration: (Accepted for Public Purposes) Lot 39 of Tract No. 575, as shown on map recorded in Book 16, page 189 of Maps, in the office of the County Recorder of said County. Granted for: Description: Accepted by the State of California December 15, 1950 #3424 Copied by McWatters Feb. 28, 1951; Compared by Hostetler. 41 BY DUTCH 3-3-52 PLATTED ON INDEX MAP NO. 4) PLATTED ON CADASTRAL MAP NO. BY PLATTED ON ASSESSOR'S BOOK NO. 224 BY BŸ Ehnes CHECKED BY CROSS REFERENCED 6-16-55

5.

.

E-104

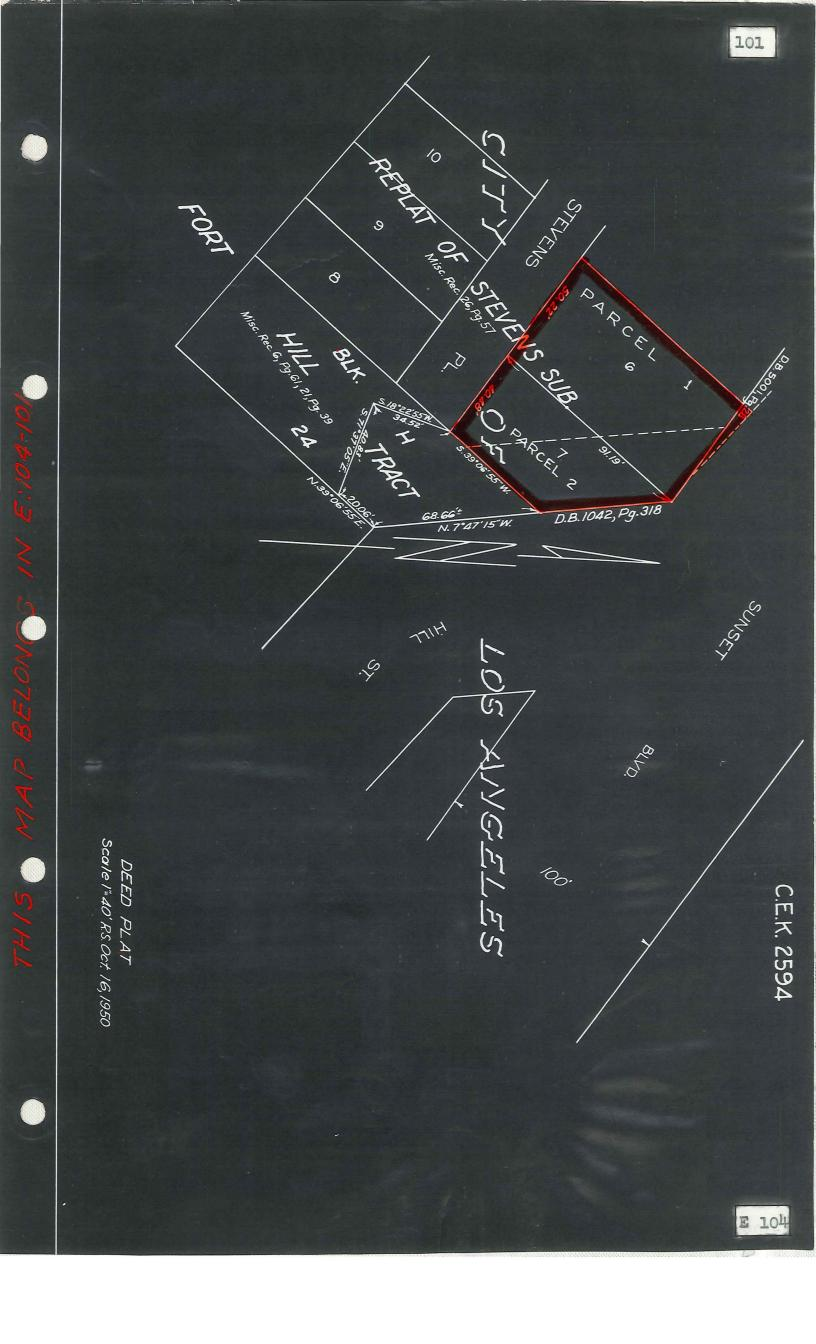
98 Recorded in Book 35551, page 285, Official Records, Feb. 13, 1951 Grantor: Pacific Electric Railway Company, a California corporation Grantee: <u>State of California</u> Nature of Conveyance: Quitclaim Deed F.M. 12013-1 M.M. 145 Date of Conveyance: December 14, 1950 (SEE MAP ON PAGE 99) Consideration: F.M. 20022 Granted for: (Accepted for public purposes) Description: That portion of Lot 24 in Block "H" of the Fort Hill Tract, as per map recorded in Book 6 at Page 61, and in Book 21 at Page 39, both of Miscellaneous Records, in the office of the County Recorder of said County, described as follows: Beginning at the most southerly corner of Lot 7 of the Replat of Stevens Subdivision, as per map recorded in Book 26 at Page 57 of said Miscellaneous Records; thence South 18°22'55" West 34.52 feet; thence South 71° 37' 05" East 40.83 feet to the southeasterly line of said Lot 24; thence along said southeast-erly line, North 39° 06' 55" East 20.06 feet to the southwesterly line of Hill Street; thence along said southwesterly line of Hill Street North 7° 47' 15" West 68.66 feet, more or less, to the westerly line of said Lot 24; thence South 39° 06' 55" West along said west-erly line of Lot 24 to the point of beginning. The above described parcel of land is shown colored RED on Plat C.E.K.2594-a hereto attached and made a part hereof. The above described land hereby conveyed is not necessary or useful in the performance of the duties of said Pacific Electric Railway Company to the public. Dated this 14th day of December, 1950. Accepted by State of California, January 2, 1951. # 3306 Copied by Hostetler, March 1, 1951; compared by McWatters. PLATTED ON INDEX MAP NO. BY PLATTED ON ASSESSOR'S BOOK NO. 1.9 BY CHECKED BY CROSS REFERENCED ΒY Ehnes 5-2-55 Recorded in Book 35551, page 289, Official Records, Feb. 13, 1951 Grantor: Pacific Electric Land Company Grantee: <u>State of California</u> Nature of Conveyance: Corporation Grant Deed F. M. 120.13-1 MM Date of Conveyance: December 14, 1950 (SEE MAP ON PAGE 99) Consideration: F. M. 20022 Granted for: (<u>Accepted for public purposes</u>) Description: That portion of Lot 24 in Block "H" of the Fort Hill Trace, as per map recorded in Book 6 at Page 61, and in Book 21 at Page 39, both of Miscellaneous Records, in the office of the County Recorder of said County, described as follows: Beginning at the most southerly corner of Lot 7 of the Replat of Stevens Subdivision, as per map recorded in Book 26 at Page 57 of said Miscellaneous Records; thence South 18°22'55" West 34.52 feet; thence South 71°37'05" East 40.83 feet to the southeasterly line of said Lot 24; thence along said southeasterly line, North 39°06 55"East 20.06 feet to the southwesterly line of Hill Street; thence along said southwesterly line of Hill Street, North 7°47'15"West 68.66 feet, more or less, to the westerly line of said Lot 24; thence South 39°06'55" West along said westerly line of Lot 24 to the point of Beginning. The above described parcel of land is shown colored RED on plat C.E.K. 2594-a hereto attached and made a part hereof. SUBJECT to easements, restrictions, reservations, conditions and covenants of record. Accepted by State of California, January 2, 1951. #3307 Copied by Hostetler, March 1, 1951; compared by McWatters. PLATTED ON INDEX MAP NO. ΒY PLATTED ON ASSESSOR'S BOOK NO. ۱9 BY CHECKED BY CROSS REFERENCED ΒY Ehnes 5-2-55



Recorded in Book 35551, page 293, Official Records, Feb. 13, 1951 Grantor: Pacific Electric Land Company, a corporation Grantee: State of California Nature of Conveyance: Corporation Grant Deed F.M. 20022 Date of Conveyance: December 14, 1950 (SEE MAP ON PAGE 101) Consideration: F.M. 12013-1 Granted for: (Accepted for public purposes) Description: PARCEL 1: Lot 6 of the Replat of Stevens Subdivision of Lots 17 to 23 inclusive, in Block "H" of the Fort Hill Tract, as per map recorded in Book 26 at Page 57 of Miscellaneous Records, in the office of the County Recorder of said County. Subject to that certain easement for street purposes as described in the Final Judgment had in Case No. 59586 in the Superior Court of the State of California in and for the County of Los Angeles, a certified copy thereof being recorded in Book 5001, Page 28 of Deeds in the office of said County Recorder. PARCEL 2: Lot 7 of said Replat of Stevens Subdivision. EXCEPTING from said Lot 7 any portion thereof lying within the boundaries of that certain real property conveyed to the City of Los Angeles for Hill Street by deed recorded in Book 1042, page 318 of Deeds, in the office of said County Recorder. The above described parcels of land are shown colored RED on plat C.E.K. 2594 hereto attached and made a part hereof. SUBJECT to easements, restrictions, reservations, conditions and covenants of record. Accepted by State of California, Jan. 2, 1951 #3308 Copied by Hostetler, March 6, 1951; compared by McWatters. PLATTED ON INDEX MAP NO. BY PLATTED ON CADASTRAL MAP NO. BY PLATTED ON ASSESSOR'S BOOK NO. BY CHECKED BY CROSS REFERENCED BY Ehnes 5-2-55 Recorded in Book 35551, page 297, Official Records, Feb. 13, 1951 Grantor: Pacific Electric Railway Company, a California corporation Grantee: State of California F.M. 20022 Nature of Conveyance: Quitclaim Deed (SEE MAP ON PAGE 101) Date of Conveyance: December 14, 1950 F.M. 12013-1 Consideration: Granted for: (Accepted for public purposes) <u>1.11.115</u> Description: <u>PARCEL 1</u>: Lot 6 of the Replat of Stevens Subdivision of Lots 17 to 23 inclusive, in Block "H" of the Fort Hill Tract, as per map recorded in Book 26 at Page 57 of Miscellaneous Records, in the office of the County Recorder of said County. Subject to that certain easement for street purposes as described in the Final Judgment had in Case No. 59586 in the Superior Court of the State of California in and for the County of Los Angeles, a certified copy thereof being recorded in Book 5001, Page 28 of Deeds in the office of said County Recorder. PARCEL 2: Lot 7 of said Replat of Stevens Subdivision. EXCEPTING from said Lot 7 any portion thereof lying within the boundaries of that certain real property conveyed to the City of Los Angeles for Hill Street by deed recorded in Book 1042, Page 318 of Deeds in the office of said County Recorder. The above described parcels of land are shown colored Red on Plat C.E.K. 2594 hereto attached and made a part hereof. The above described land hereby conveyed is not necessary or useful in the performance the duties of said Pacific Electric Railway Company to the public. of Accepted by State of California, January 2, 1951. #3309 Copied by Hostetler, March 6, 1951; compared by McWatters. PLATTED ON INDEX MAP NO. BY PLATTED ON CADASTRAL MAP NO. BY PLATTED ON ASSESSOR'S BOOK NO. BY CHECKED BY CROSS REFERENCED BY Ehnes

5-2-55

100



102 Recorded in Book 35302, page 423, Official Records, Jan. 12, 1951 Grantor: Pearl B. Knudsen, a married woman, who acquired title as Pearl B. Stonier. Grantee: State of California Nature of Conveyance: Grant Deed Date of Conveyance: October 21, 1950 Consideration: Granted for: Freeway Description: That portion of Lot 1 of Grider and Hamilton's Grant Place, as per map recorded in Book 6, Page 32, of Maps, in the office of the County Recorder of said County, described as follows: Beginning at the northwesterly corner of said Lot 1; thence Easterly along the northerly line of said lot, a distance of 6.0 feet; thence Southerly in a direct line to a point in the southerly line of said lot, distant Easterly thereon 20.0 feet from the southwesterly corner of said lot; thence Westerly along said southerly line, 20.0 feet to said southwesterly corner; thence Northerly along the westerly line of said lot to the said point of beginning. This conveyance is made for the purposes of a freeway. Accepted by State of California, Dec. 21, 1950. #3752 Copied by Hostetler, March 7, 1951; compared by McWatters. 40 BY Donegan PLATTED ON INDEX MAP NO. PLATTED ON CADASTRAL MAP NO. BY 295 PLATTED ON ASSESSOR'S BOOK NO. BY CHECKED BY CROSS REFERENCED BY Donegan 4-27-51 Recorded in Book 35302, page 425, Official Records, Jan. 12, 1951 Grantors: Jack Straw and Dorothy B. Straw, husband and wife Grantee: State of California Nature of Conveyance: Quitclaim Deed Date of Conveyance: October 25, 1950 Consideration: Granted for: Freeway Description: That portion of Lot 1 of Grider and Hamilton's Grant Place, as per map recorded in Book 6, Page 32, of Maps, in the office of the County Recorder of said County, described as follows: Beginning at the northwesterly corner of said Lot 1; thence Easterly along the northerly line of said lot, a distance of 6.0 feet; thence Southerly in a direct line to a point in the southerly line of said lot, distant Easterly thereon 20.0 feet from the southwesterly corner of said lot; thence Westerly along said southerly line, 20.0 feet to said southwesterly corner; thence Northerly along the westerly line of said lot to the said point of beginning. This quitclaim deed is made for the purposes of a freeway. Accepted by State of California, Dec. 21, 1950. #3755 Copied by Hostetler, March 7, 1951; compared by McWatters. 40 BY Donegan PLATTED ON INDEX MAP NO. PLATTED ON CADASTRAL MAP NO. BY PLATTED ON ASSESSOR'S BOOK NO. 295 BY CHECKED BY CROSS REFERENCED BY Donegan 4-27-51

Recorded in Book 35279, page 164, Official Records, Jan. 10, 1951 Rudolph L. Lindgren and Cecelia T. Lindgren, husband and Grantor: wife and Dorothy Lindgren Davis, an unmarried woman. State of California Grantee: Nature of Conveyance: Grant Deed 6.5 8-191-1 Date of Conveyance: November 28, 1950 Consideration: Granted for: (<u>Accepted for Public Purposes</u>) Description: A strip of land 10.00 feet wide, being the northerly Description: 10.00 feet of Lot 39 of Tract No. 10034, as per map recorded in Book 146, pages 51 to 57, of Maps, in the office of the County Recorder of said County. Accepted by the State of California December 18, 1950 #3120 Copied by McWatters March 2, 1951; Compared by Hostetler. 36 36 BY Danvers 10-8-51 PLATTED ON INDEX MAP NO. PLATTED ON CADASTRAL MAP NO. BY PLATTED ON ASSESSOR'S BOOK NO. 715-2 BY CHECKED BY CROSS REFERENCED BY Donegan 5-24-51 Recorded in Book 35279, page 162, Official Records, Jan. 10, 1951 Grantor: Arthur L. Campbell and Hazel C. Campbell, husband & wife. <u>State of California</u> Conveyance: Grant Deed Grantee: C. S. S-Nature of Conveyance: Grant Deed Date of Conveyance: November 30, 1950 Consideration: Public Highway Granted for: A strip of land 10.00 feet wide, being the northerly 10.00 feet of the easterly 25.00 feet of Lot 40 of Tract Description: No. 10034, as per map recorded in Book 146, pages 51 to 57, of Maps, in the office of the County Recorder of said County. Accepted by the State of California December 18, 1950 #3121 Copied by McWatters March 2, 1951; Compared by Hostetler. 36BY Danvers 10-8-51 25 PLATTED ON INDEX MAP NO. PLATTED ON CADASTRAL MAP NO. BY PLATTED ON ASSESSOR'S BOOK NO. 715-2 ΒY BY Donegan 5-24-51 CHECKED BY CROSS REFERENCED Recorded in Book 35279, page 168, Official Records, Jan. 10, 1951 Grantor: Mike Vucetich and Elinka Vucentich, husband and wife. Grantee: <u>State of California</u> Nature of Conveyance: Grant Deed C.S. B- 191-11 Date of Conveyance: November 28, 1950 Consideration: Public Highway Granted for: A strip of land 10.00 feet wide, being the northerly 10.00 feet of the westerly 25.00 feet of Lot 41 of Description: Tract No. 10034, as per map recorded in Book 146, pages 51 to **57** of Maps, in the office of the County Recorder of said County. Accepted by the State of California December 19, 1950 #3122 Copied by McWatters March 6, 1951; Compared by Hostetler.

E-104

104 36 36BY Danvers 10-8-51 PLATTED ON INDEX MAP NO. PLATTED ON CADASTRAL MAP NO. ΒY PLATTED ON ASSESSOR'S BOOK NO. 715-2 BY CHECKED BY CROSS REFERENCED BY Donegan 5-24-51 Recorded in Book 35279, page 190, Official Records, Jan. 10, 1951 Grantor: George Kolster and Sadie Kolster, husband and wife. and Russell G. Kolster, their son. Grantee: <u>State of California</u> Nature of Conveyance: Grant Deed M.M. 132 Date of Conveyance: December 4, 1950 Consideration: (Accepted for Public Furposes) Lot 29 of Tract No. 575, as shown on map recorded in Book 16, page 189, of Maps, in the office of the County Granted for: Description: Recorder of said County. Accepted by the State of California December 20, 1950 #3123 Copied by McWatters March 6, 1951; Compared by Hostetler. PLATTED ON INDEX MAP NO. 4/ BY DUTCH- 3-3-52 41 PLATTED ON GADASTRAL MAP NO: BY PLATTED ON ASSESSOR'S BOOK NO. 224 BY CHECKED BY CROSS REFERENCED BY Ehnes 4-29-55 Recorded in Book 35279, page 172, Official Records, Jan. 10, 1951 Grantor: Guiseppi Lombardo and Maria Lombardo, husband and wife. State of California Grantee: Nature of Conveyance: Grant Deed Date of Conveyance: December 1, 1950 M.M.132 Consideration: Granted for: (<u>Accepted for Public Purposes</u>) Description: Lot 38 of Tract No. 1090, as shown on map recorded in Book 17, page 183 of Maps, in the office of the County Recorder of said County. Accepted by the State of California December 19, 1950 #3124 Copied by McWatters March 6, 1951; Compared by Hostetler. BY DUTCH 3-3-52 41 PLATTED ON INDEX MAP NO. 21 PLATTED ON CADASTRAL MAP NO. BY PLATTED ON ASSESSOR'S BOOK NO. ' 224 BY BY CHECKED BY CROSS REFERENCED Ehnes 4-55

.

Recorded in Book 35279, page 155, Official Records, Jan. 10, 1951 Grantor: George H. Pratt and Clara M. Pratt, husband and wife. Grantee: <u>The State of California</u> Nature of Conveyance: Grant Deed (MM. 137) Date of Conveyance: November 29, 1950 Consideration: Granted for: <u>Public Highway</u> Description: The northerly 30 feet of the southerly 50 feet of the E. 1/2 of the N. W. 1/4 of Section 28, T. 6 N., R. 11 W. S. B. B. & M., according to the official plat of the survey of said land on file in the Bureau of Land Management. Accepted by the State of California December 19, 1950 #3125 Copied by McWatters March 6, 1951; Compared by Hostetler. 65 BY PARSONIS 3/21/52 شرکۍ ۲۰۰۰ منځ ۲۰ PLATTED ON INDEX MAP NO. PLATTED ON CADASTRAL MAP NO. BY PLATTED ON ASSESSOR'S BOOK NO. BY 173 CHECKED BY CROSS REFERENCED BY IWAMOTO 1-31-55. Recorded in Book 35276, page 426, Official Records, Jan. 10, 1951 Otis W. Campbell and Delia E. Campbell, husband and wife. Grantor: State of California Grantee: Nature of Conveyance: Grant Deed Date of Conveyance: November 30, 1950 Consideration: Granted for: (Accepted for Public Purposes) Those portions of Lots 3 and 4 of Tract No. 7278, as per map recorded in Book 73, at pages 15 and 16 of Maps, in the office of the County Recorder of said County, Description: described as follows: Beginning at a point on the northerly line of said Lot 4, distant Easterly 80 feet from the northwesterly corner of said Lot 4, thence Southerly and parallel with the westerly line of said Lot 4 a distance of 160 feet to a line parallel with the northerly line of said Lots 3 and 4; thence Easterly along said last mentioned parallel line a distance of 60 feet to a line parallel with the westerly line of said Lot 4; thence Northerly along said last mentioned parallel line a distance of 160 feet, more or less, to the northerly line of said Lot 3; thence Westerly along the northerly line of said Lots 3 and 4 a distance of 60 feet, more or less, to said point of beginning. Accepted by the State of California December 21, 1950 #3126 Copied by McWatters March 6, 1951; Compared by Hostetler. .DUTCH 2-20-52 49 BY PLATTED ON INDEX MAP NO. 49 PLATTED ON CADASTRAL MAP NO. BY PLATTED ON ASSESSOR'S BOOK NO. 340-1 . BY CROSS REFERENCED BY Donegan 6-22-51 CHECKED BY Recorded in Book 35276, page 386, Official Records, Jan. 10, 1951 Grantor: Alice H. Borge, a married woman, and C. W. Borge, a married

man, her husband.

E-104

Grantee: <u>State of California</u> Nature of Conveyance: Grant Deed Date of Conveyances; November 25, 1950 Consideration: (Accepted For Public Purposes) Granted for: That portion of Lot 4 in Block "A" of Ganesha Park Tract, as per map recorded in Book 14 at pages 74 and 75 of Maps, in the office of the County Recorder of said County, described as follows: Description: Beginning at a point in the westerly line of said lot, distant there on N. 11º 15' 05" W., 105.13 feet from the southwesterly corner of said lot; thence along a line (which if extended will intersect the easterly line of said lot at a distance Southerly along said easter-ly line, 121.42 feet from the northeasterly corner of said lot) N. 55° 11° 10" E., a distance of 37.20 feet, to a point distant along said extended line, S. 55° 11' 10" W., 37.20 feet from said easterly line; thence N. 6° 16' 05" W., 114.14 feet to a point in the norther-ly line of said lot, distant Northeasterly thereon 49.88 feet from the northwesterly corner of said lot; thence Southwesterly along the northwesterly corner of said lot; thence Southwesterly along said northerly line, 49.88 feet to said northwesterly corner; thence Southerly along said westerly line, 105.13 feet to the said point of beginning. Accepted by the State of California December 28, 1950 #3127 Copied by McWatters March 6, 1951; Compared by Hostetler. 49 BY DUTCH 2-20-52 PLATTED ON INDEX MAP NO. 49 PLATTED ON CADASTRAL MAP NO. BY PLATTED ON ASSESSOR'S BOOK NO. 340-2 BY CROSS REFERENCED CHECKED BY BY Donegan 6-22-51 Recorded in Book 35276, page 392, Official Records, Jan. 10, 1951 Clarence H. Hamer and Roxie E. Hamer, husband & wife. State of California Grantor: Grantee: Nature of Conveyance: Grant Deed Date of Conveyance: October 31, 1950 Consideration: Granted for: (Accepted for Public Purposes) Description: Lot 3 in Block Q of Ganesha Park Tract, as shown on map recorded in Book 14, pages 74 and 75, of Maps, in the office of the County Recorder of said County. Accepted by the State of California December 11, 1950 #2128 Gented by MeMetters Merch 6, 1951; Compared by Hostetler. #3128 Copied by McWatters March 6, 1951; Compared by Hostetler. 49 BY DUTCH 2-20-52 PLATTED ON INDEX MAP NO. 49 PLATTED ON CADASTRAL MAP NO. BY 340-2 PLATTED ON ASSESSOR'S BOOK NO. BY CHECKED BY CROSS REFERENCED BY Donegan 6-22-51

Recorded in Book 35276, page 410, Official Records, Jan. 10, 1951 Frederick J. Junginger and Rose Junginger, hus. & wife. Grantor: State of California Grantee:

Nature of Conveyance: Grant Deed Date of Conveyance: October 30, 1950 Consideration:

C.S.B. 1690-3

Granted for: Pescription:

(<u>Accepted for Highway Purposes</u>) Lots 43 and 44 of Tract No. 4704, as per map recorded in Book 50, page 45 of Maps, in the office of the County Recorder of said County. EXCEPT from said Lots these portions described as follows:

Beginning at the southwesterly corner of said Lot 43, thence Northerly along the westerly line of said Lot 43, to the northwesterly corner thereof; thence Easterly along the northerly line of said lots to the northeasterly corner of said Lot 44; thence South 0° 25' 05" East along the easterly line of said Lot 44, a distance of 60.10 feet; thence South 84° 35' 40" West a distance of 16.04 feet; thence Southwesterly along a curve concave Southeasterly, tangent to Last described line and having a curve concave Southeasterly, tangent to last described line and having a radius of 40 feet, through an angle of 85° 00' 45", an arc distance of 59.35 feet, to a line parallel with and distant 180 feet Easterly, measured at right angles from the center line of Atlantic Boulevard (60 feet wide), shown as Wilson Avenue on Map of said tract; thence South 0° 25' 05" East along said parallel line, a distance of 38.96 feet to the southerly line of said lot 43; thence Westerly along said coutborly line of said lot 43; thence Westerly along said southerly line, a distance of 47.50 feet,

more or less, to the point of beginning. <u>PARCEL 2:</u> Lot 45 of Tradt No. 4704, as per map recorded in Book 50, Page 45 of Maps, in the office of the County Recorder of said County.

EXCEPT therefrom that portion thereof described as follows: Beginning at the northwesterly corner of said lot; thence Easterly along the northerly line of said lot to the northeasterly corner there-of; thence Southerly along the easterly line of said lot a distance of 56.07 feet to the southerly line of land described in deed recorded in Book 18338, Page 93 of Official Records in the office of the County Recorder of said County; thence Westerly along said southerly line to a point on the westerly line of said lot, distant thereon 60.10 feet Southerly from said northwesterly corner; thence Northerly along said westerly line, a distance of 60.10 feet to the point of beginning. Accepted by the State of California December 13, 1950 #3129 Copied by McWatters March 6, 1951; Compared by Hostetler.

PLATTED	ON	INDEX MAP NO. 8	BY DILLON, 2-15-52
PLATTED	ON	CADASTRAL MAP NO.	ВΥ
PLATTED	ON	ASSESSOR'S BOOK NO. 250-1	ВХ
CHECKED	BY	CROSS REFERENCED	BY RUNCO 7-25-51

Recorded in Book 35276, page 390, Official Records, Jan. 10, 1951 Grantor: Alfred L. Davis and Cordelia E. Davis, his wife. State of California Grantee: Nature of Conveyance: Grant Deed F.M. 11690-3 Date of Conveyance: December 18, 1950 Consideration: (Accepted for Public Purposes) Lot 74 of Tract No. 4376 as per map recorded in Book 48 Pages 86 and 87 of Maps in the office of the County Granted for: Pescription:

Recorder of said County.

Accepted by the State of California December 28, 1950 #3130 Copied by McWatters March 6, 1951; Compared by Hostetler.

BY DILLON 2-15-52 · 8 PLATTED ON INDEX MAP NC. G PLATTED ON CADASTRAL MAP NO. BY PLATTED ON ASSESSOR'S BOOK NO. 45.11 BBY CHECKED BY CROSS REFERENCED BY Ehnes

Recorded in Book 35276, page 380, Official Records, Jan. 10, 1951 Grantor: Grover C. Sheets, a single man, and Frances K. Nece, also known as Frances Katherene Nebe, a widow.

Grantee: State of California Nature of Conveyance: Grant Deed Date of Conveyance: September 20, 1950 Consideration:

Granted for:

Description:

<u>Public Highway - Freeway</u> <u>PARCEL 1:</u> Those portions of the N. 1/2 of the S. 1/2 of the S. 1/2 of the S. 1/2 of the S. E. 1/4 of the N.W. 1/4 and those portions of the S. 1/2 of the N. 1/2 of the S. 1/2 of the S.E. 1/4 of the N.W. 1/4 of Section 25, T. 5 N., R. 17 W., S.B.^B. & M., included within:

6-16-55

C.SB. 2010-6

A strip of land 220 feet wide lying 80 feet Northeasterly and 140 feet Southwesterly of the following described line:

Beginning at a point in the south line of the northwest quarter of said Section 25, distant thereon S. 89° 49° 38" W., 583.19 feet from a 2" iron pipe with a brass cap set at the center of said Section 25; thence N. 31° 43' 30" W., 3121.85 feet to a point in the north line of Section 25, distant thereon, N. 89° 56' 16" E., 455.13 feet from a standard Los Angeles County Survey Monument mark-

ing the northwest corner of said Section 25. <u>PARCEL 2</u>: Beginning at the intersection of the southwesterly line of the above described 220-foot strip of land with the south line of the said N. 1/2 of the S. 1/2 of the S. 1/2 of the S.E. 1/4 of the N.W. 1/4 of said Section 25; thence along said southwesterly line, N. 31° 43' 00" W., 31.33 feet; thence S. 15° 24' 45" W.; E 27.67 feet to a point in said south line, distant thereon, S. 89° **49°** 38" W., 9.12 feet from the point of beginning; thence along said south line, N. 89° 49' 38" E., 9.12 feet to the said point of beginning. beginning.

This conveyance is made for the purpose of a freeway and an adjacent outer highway to be constructed on the westerly side of said freeway, and the grantors hereby release and relinquish to the grantee any and all abutter's rights, including access rights, appurtenant to grantors' remaining property, in and to said freeway, provided, however, that that portion of said remaining property on the west shall abut upon and have access to said outer highway which will be connected to the freeway only at such points as may be established by public authority.

CONDITIONS NOT COPIED

Accepted by the State of California December 5, 1950 #3131 Copied by McWatters March 6, 1951; Compared by Hostetler.

17BY Sollance- 3-24-52 PLATTED ON INDEX MAP NO. PLATTED ON CADASTRAL MAP NO. BY PLATTED ON ASSESSOR'S BOOK NO. 382 BY BY RUNCO 4-11-52 CHECKED BY CROSS REFERENCED

Recorded in Book 35276, page 388, Official Records, Jan. 10, 1951 Lita S. Kirkland, a married woman, who acquired title as, Lita S. Dartt, an unmarried woman, and David Kirkland, Grantor: her husband. Grantee: State of California Nature of Conveyance: Grant Deed Date of Conveyance: December 8, 1950 Consideration: (Accepted for Public Purposes) Lot 17 of Tract No. 1992, as per map recorded in Book 21, Page 96, of Maps, in the office of the County Granted for: Description: Recorder of said County. Accepted by the State of California December 21, 1950 #3132 Copied by McWatters March 6, 1951; Compared by Hostetler. 40 BY Donegan PLATTED ON INDEX MAP NO. PLATTED ON CADASTRAL MAP NO. BY PLATTED ON ASSESSOR'S BOOK NO. 900 BY CHECKED BY CROSS REFERENCED BY Donegan 4-27-51 Recorded in Book 35302, page 427, Official Records, Jan. 12, 1951 Grantor: General Petroleum Corporation Grantee: State of California Nature of Conveyance: Quitclaim Deed Date of Conveyance: December 20, 1950 11 Consideration: Granted for: Freeway Description: That portion of Lot 1 of Grider and Hamilton's Grant Place, as per map recorded in Book 6, Page 32, of Maps, in the office of the County Recorder of said County described as follows: corner of said Lot 1; Beginning at the northwesterly corner of said Lot 1; thence Easterly along the north-erly line of said lot, a distance of 6.0 feet; thence Southerly in a direct line to a point in the southerly line of said lot, distant Easterly thereon 20.0 feet from the southwesterly corner of said lot; thence Westerly along said southerly line, 20.0 feet to said south-westerly corner; thence Northerly along the westerly line of said lot to the said point of beginning. This quitclaim deed is made for the purposes of a freeway. Accepted by State of California, Dec. 27, 1950. #3756 Copied by Hostetler, March 7, 1951; compared by McWatters. 0.15. 40 BY. Donegon PLATTED ON INDEX MAP NO. PLATTED ON CADASTRAL MAP NO. BY 295 PLATTED ON ASSESSOR'S BOOK NO. BY CHECKED BY BY Donegan 4-27-51 CROSS REFERENCED

E-104

Recorded in Book 35306, page 143, Official Records, Jan. 12, 1951 Grantor: John E. Haddock, Administrator of the Estate of Dorcas E. Haddock, deceased Grantee: <u>State of California</u> Nature of Conveyance: Grant Deed Date of Conveyance: October 17, 1950 CSB-190-2 Consideration: Granted for: Public highway Description: The Northerly 21 feet of the Easterly 86 feet of the Westerly 172 feet of Lot 3 of Tract No. 901, as shown on map recorded in Book 16, Pages 174 and 175 of Maps, in the office of the County Recorder of said County. This conveyance is executed pursuant to an order confirming sale issued in the matter of the Estate of Dorcas E.Haddock, deceased, Case No. 260992, Superior Court, Los Angeles County, a certified copy of which order is attached hereto and filed for record concurrently herewith. Accepted by the State of Los Angeles, November 29, 1950. #3757 Copied by Hostetler, March 7, 1951; compared by McWatters. 44 BY Danvers 10-25-51 PLATTED ON INDEX MAP NO. Li ha PLATTED ON CADASTRAL MAP NO. BY PLATTED ON ASSESSOR'S BOOK NO. 768 ΒY CHECKED BY CROSS REFERENCED BY Garcia 1-28-54 Recorded in Book 35302, page 434, Official Records, Jan. 12, 1951 Grantors: Victor U. Nardulli and Lillian M.Nardulli, husband & wife Grantee: State of California Nature of Conveyance: Grant Deed Date of Conveyance: October 31, 1950 C. S. B- 2037-/ Consideration: Granted for: Description: PARCEL 1: Those portions of Lots 5 and 6 in Block "A" of the Ganesha Park Tract, as per map recorded in Book 14 at Pages 74 and 75 of Maps, in the office of the County Recorder of said County, described as follows: Beginning at the most westerly corner of said Lot 5; thence S. 40° 42' 20" E., 86.04 feet to a point; thence S. 48° 48' 00" W., 50 feet to a point; thence N. 40° 20" 00" W., 79.34 feet to a point on the southeasterly line of Huntington Boulevard as

to a point on the southeasterly line of Huntington $B_{o}ulevard$ as shown on said map; thence Northeasterly along said southeasterly line of Huntington B ulevard, an arc distance of 50 feet to the

line of Huntington B ulevard, an arc unstance of joint of beginning. <u>PARCEL 2:</u> That portion of Lot 5 in B,ock "A" of the Ganesha Park Tract, as per map recorded in Book 14 at Pages 74 and 75 of Maps, in the office of the County Recorder of said County, described as follows: Beginning at the most westerly corner of said Lot 5; thence S. 40° 42' 20" E., 86.04 feet to a point; thence N. 48° 48' 00" E., 4 feet; thence Northwesterly to a point in the northwesterly line of said Lot 5, distant thereon 10 feet Northeast-erly line of said Lot 5, distant thereon 10 feet Northeasterly from the point of beginning; thence Southwesterly along the northwesterly thence Southwesterly along the northwesterly line of said lot to the point of beginning. Accepted by State of California, Nov. 28, 1950

#3758 Copied by Hostetler, March 7, 1951; compared by McWatters.

BY DUTCH 2-20-52 49 PLATTED ON INDEX MAP NO. 4-9

PLATTED ON CADASTRAL MAP NO.

PLATTED ON ASSESSOR'S BOOK NO. 340-2

CHECKED BY

CROSS REFERENCED BY Donegan 6-22-5/

BY

BY

Recorded in Book 35302, Page 439, Official Records, Jan. 12, 1951 Grantors: Rosario Marino and Angelina C.Marino, husband and wife State of California Grantee: CSB-19/-11 Nature of Conveyance: Grant Deed Date of Conveyance: November 29, 1950 Consideration: Granted for: <u>Public highway</u> Description: A strip of land 10.00 feet wide, being the northerly 10.00 feet of the easterly 25.00 feet of Lot 31 of Tract No. 10034, as per map recorded in Book 146, pages 51 to 57, of Maps, in the office of the County Recorder of said County. Accepted by State of California, December 21, 1950. #3759 Copied by Hostetler, March 7, 1951; compared by McWatters. 36 BY Danvers 10-8-51 PLATTED ON INDEX MAP NO. 36 PLATTED ON CADASTRAL MAP NO. BY PLATTED ON ASSESSOR'S BOOK NO. 715-2 BY BY Donegan 5-24-51 CHECKED BY CROSS REFERENCED Recorded in Book 35306, page 173, Official Records, Jan. 12, 1951 Grantors: Jewell Rawles Doughton, who acquired title as Jewel Rawles, and John F. Doughton, wife and husband. Grantee: <u>State of California</u> Nature of Conveyance: Grant Deed es B - 191-11 Date of Conveyance: December 4, 1950. Consideration: Granted for: Public highway Description: A strip of land 10.00 feet wide, being the northerly 10.00 feet of the easterly 25.00 feet of Lot 25 of Tract No. 10034, as per map recorded in Book 146, pages 51 to 57, inclusive, of Maps, in the office of the County Recorder of said County. Accepted by State of California, December 13, 1950. #3760 Copied by Hostetler, March 7, 1951; compared by McWatters. 36 BY Danvers 10-8-51 PLATTED ON INDEX MAP NO. ЭС PLATTED ON CADASTRAL MAP NO. BY PLATTED ON ASSESSOR'S BOOK NO. 715-2 BY CHECKED BY CROSS REFERENCED BY Donegan 5-24-51 Recorded in Book 35329, page 353, Official Records, Jan. 16, 1951 Grantors: Dominic B. Rampone and Lucille M. Rampone, hus.& wife State of California Grantee: Nature of Conveyance: Grant Deed M. M. 133 Date of Conveyance: December 14, 1950 Consideration Granted for: (Accepted for public purposes) Description: Lot 164 of Washington Park, as shown on map recorded in Book 11, Pages 74 and 75 of Maps, in the office of the County Recorder of said County. Accepted by State of California, December 28, 1950. #3709 Copied by Hostetler, March 7, 1951; compared by McWatters. PLATTED ON INDEX MAP NO. 4/ BY DUTCH 3-3-52 41 PLATTED ON CADASTRAL MAP NO. BY PLATTED ON ASSESSOR'S BOOK NO. 224 BY CHECKED BY CROSS REFERENCED ΒY Ehnes E-104 4-27-55

112 Recorded in Book 35329, page 355, Official Records, Jan. 16, 19 Grantors: Thomas Wiemann and Lillian Wiemann, husband and wife 1951 State of California Grantee: Nature of Conveyance: Grant Deed Date of Conveyance: December 15, 1950 Consideration: M. M. 133 Granted for: (Accepted for public purposes) Description: Lot 162 of Washington Park, as shown on map recorded in Book 11 Pages 74 and 75 of Maps, in the office of the County Recorder of said County. Accepted by State of California, December 28, 1950. #3710 Copied by Hostetler, March 7, 1951; compared by McWatters. BY DUTCH- 3-3-52 41 . 41 PLATTED ON INDEX MAP NO. PLATTED ON CADASTRAL MAP NO. BY. 224 PLATTED ON ASSESSOR'S BOOK NO. BY CHECKED BY CROSS REFERENCED BY Ehnes 4-27-55 Recorded in Book 35329, page 357, ^Official Records, Jan. 16, 1951 Grantors: Oliver N.Lyman and Ada Mae Lyman, husband and wife Grantee: <u>State of California</u> Nature of Conveyance: Grant Deed Date of Conveyance: November 28, 1950 Consideration: M.M. 132 Granted for: (Accepted for public purposes) Description: Lot 61 of Tract No. 1090, as shown on map recorded in Book 17, Page 183 of Maps, in the office of the County Recorder of said County. Accepted by State of California, December 20, 1950. #3711 Copied by Hostetler, March 7, 1951; compared by McWatters. BY DUTCH 3-3-52 41 41 PLATTED ON INDEX MAP NO. PLATTED ON CADASTRAL MAP NO. BY PLATTED ON ASSESSOR'S BOOK NO. 224 BY CHECKED BY CROSS REFERENCED BY Ehnes 4-29-55 Recorded in Book 35329, page 359, Official Records, Jan. 16, 1951 Grantors: Chester F. Haskins and Edith D.Haskins, husband & wife State of California Grantee: Nature of Conveyance: Grant Deed C.S.B. 1690-3 Date of Conveyance: December 2, 1950 Consideration: Granted for: (<u>Accepted for public purposes</u>) Description: Lot 91 of Tract No. 7022, as per map recorded in Book 75 at Page 87 of Maps, in the office of the County Recorder of said County. Accepted by State of California, December 21, 1950. #3712 Copied by Hostetler, March 7, 1951; compared by McWatters. 44 BY Danvers 10-24-51 PLATTED ON INDEX MAP NO. PLATTED ON CADASTRAL MAP NO. BY PLATTED ON ASSESSOR'S BOOK NO. 450-3 ΒY CHECKED BY CROSS REFERENCED BY Runco 7-25-51

Recorded in Book 35329, page 386, Official Records, Jan. 16, 1951 Grantor: J. Joseph Arostegui, a married man who acquired title to the hereinafter described property while a single man. Grantee: <u>State of California</u> Nature of Conveyance: Grant Deed Date of Conveyance: October 6, 1950 C.S.B-1690-1 Consideration: Granted for: Freeway Description: That portion of Lot 4 of Tract No. 7731, as per map recorded in Book 102 at Pages 30 and 31, of Maps, in the office of the County Recorder of said County, described as follows: Beginning at a point on the northwesterly line of said lot, distant 10 feet Northeasterly from the most westerly corner of said lot; thence Southwesterly along said northwesterly line, 10 feet to said most westerly corner; thence Southeasterly along the southwesterly line of said lot, a distance of 10 feet; thence Northerly, in a direct line, to the said point of beginning point of beginning. This conveyance is made for the purposes of a freeway and adjacent outer highway. Other conditions not copied. Accepted by State of California, Dec. 22, 1950. #3713 Copied by Hostetler, March 7, 1951; compared by McWatters. BY Dillon 2-15-52 PLATTED ON INDEX MAP NO. . 8 8 PLATTED ON CADASTRAL MAP NO. BY PLATTED ON ASSESSOR'S BOOK NO. 199-2 BY CHECKED BY CROSS REFERENCED BY G.E. Reid 10.29-51

Recorded in Book 35329, page 392, Official Records, Jan. 16, 1951 Grantors: Fredrick Brinton Edwards, who acquired title as Frederick Brinton Edwards, and Vivian Marchal Edwards, hus. & wife

Grantee: <u>State of California</u>

Nature of Conveyance: Grant Deed

Date of Conveyance: August 17, 1950

Consideration:

Granted for: <u>Freeway</u> Description: That po

That portion of the N.W. 1/4 of the S.E.1/4 of Section 25, T. 1 N., R.18 W., S.B.B.& M., described as follows: Beginning at a point on the east line of said northwest quarter, distant S. 0° 14' 49" W., 326.20 feet from the northeast corner of said northwest quarter. said

the northeast corner of said northwest quarter, said point being the point of intersection of said east line with the center line of the State Highway, as described in the deed to the State of California recorded December 10, 1929 in Book 9593 at page 147 of Official Records, in the office of the County Recorder of said County; thence Westerly along said center line 1350.01 feet to a point on the west line of said northwest quarter, distant S. 0° 21' 35"W., 524.85 feet from the center of said section; thence along said west line N. 0° 21' 35" E., 360.09 feet; thence S. 62° 57' 55" E., 427.46 feet; thence N. 82° 04' 23" E., 95.41 feet; thence N.17°30'35" E., 56.08 feet; N. 86° 43' 34" E., 20.00 feet; thence S. 25° 58' 39" E., 51.56 feet; thence N. 82° 04' 23" E., 791.79 feet to a point on said east line of said northwest quarter, distant N. 0° 14' 49" E., 108.00 feet from the said point of beginning; thence S. 0° 14' 49" W., 108.00 feet to the said point of beginning. EXCEPTING therefrom that portion thereof included within the land

EXCEPTING thereform that portion thereof included within the land conveyed to Liberty School District by deed recorded in Book 1091 at page 236 of Deeds, in the office of said County Recorder. SUBJECT to the easement for highway purposes conveyed to the State of California by said first mentioned deed. Conditions not copied.

Accepted by State of California, December 18, 1950. # 3714 Copied by Hostetler, March 7, 1951; compared by McWatters.

PLA	TTED ON INDEX MAP	NO. 19 1	> BY Farsons 1/31/52
PLA	TTED ON CADASTRAL	MAP NO.	ВΥ
PLA	TTED ON ASSESSOR'S	5 BOOK NO. 176	ВХ
CHE	CKED BY	CROSS REFERENCED	BY RUNCO 6-28-51
-			
Grai	ntors: Jack L. Mat	ther and Jewell P.Ma	al Records, Jan. 16, 1951 ther, husband and wife
Nati		Quitclaim DeedC.S.	B. 442-2
Con	e of Conveyance: S sideration:		
Gra Des	nted for: <u>Public</u> cription: The sout	therly 20 feet of Lo	ots 23 to 27 inclusive, in
	recorded	l in Book ll at Page	Tract "B", as per map as 110 and 111, of Maps, in
	epted by State of	California, August	
			; compared by McWatters.
PLA	TTED ON INDEX MAP	NO. 25 25	5 BY DILLON 1-15-52
PLA	TTED ON CADASTRAL	MAP NO.	ВҲ
PLA	TTED ON ASSESSOR'S	5 BOOK NO. 142-1	ВУ
CHE	CKED BY	CROSS REFERENCED	BY GARCIA 10-16-52
Rec	orded in Book 3532	29. page 379. Offic:	al Records. Jan. 16, 1951
Gra	ntors: Robert J.Ma Mather's Nu	ther, doing busines	al Records, Jan. 16, 1951 as as Mather's Nursery, rship, composed of Robt. J.
Gra	Mather and ntee: State of Ca	Jack L. Mather, surv	viving partners.
Nati	ure of Conveyance:		142-2
Con	sideration: nted for: <u>Public</u>		
	cription: The sout	therly 20 feet of Lo	ts 23, 26 and 27 in Block
	Book 11	at Pages 110 and 11	"B", as per map recorded in 11 of Maps, in the office
Acc #27	epted by State of	County Recorder of a California, August	3, 1950.
	-	• • •	l; compared by McWatters.
	TTED ON INDEX MAP	- 2.5	5 BY DILLON 1-15-52
	TTED ON CADASTRAL	•	ВХ
		5 BOOK NO. 148-1	•
CHE	CKED BY	CROSS REFERENCED	BY <i>GARCIA 10-16-52</i>

Recorded in Book 35329, page 388, Official Records, Jan. 16, 1951 Grantor: Robert J. Mather, a widower Grantee: <u>State of California</u> Nature of Conveyance: Grant Deed Date of Conveyance: June 29, 1950 CSB 442-2 Consideration: Granted for: <u>Public highway</u> Description: The southerly 20 feet of Lots 24 and 25 in Block 112 of Redondo Villa Tract B, as per map recorded in Book 11 at Pages 110 and 111 of Maps, in the office of the County Recorder of said County. Accepted by State of California, August 3, 1950. #3717 Copied by Hostetler, March 7, 1951; compared by McWatters. 25 BY DILLON 1-15-52 PLATTED ON INDEX MAP NO. 25 PLATTED ON CADASTRAL MAP NO. BY PLATTED ON ASSESSOR'S BOOK NO. 148-1 BY CHECKED BY CROSS REFERENCED BY GARCIA 10-16-52 Recorded in Book 35329, page 390, Official Records, Jan. 16, 1951 Grantors: Emmett R. Ferris, and Lola Ferris, husband and wife Grantee: <u>State of California</u> Nature of Conveyance: Grant Deed Date of Conveyance: December 16, 1950 M. M. 133 Consideration: Granted for: <u>(Accepted for public purposes</u>) Description: Lot 148 of Washington Park, as shown on map recorded in Book 11, Pages 74 and 75 of Maps, in the office of of the County Recorder of said County. Accepted by State of California, December 28, 1950. #3718 Contod by Hestetlon March 7, 1951; compared by Mawatters Copied by Hostetler, March 7, 1951; compared by McWatters. #3718 PLATTED ON INDEX MAP NO. 41 BY DUTCH 3-3-52 41 PLATTED ON CADASTRAL MAP NO. BY PLATTED ON ASSESSOR'S BOOK NO. 224 BY CHECKED BY CROSS REFERENCED ΒY Ehnes A-27-55 Recorded in Book 35315, page 296, Official Records, Jan. 15, 1951 Grantor: Robert R. Steach, Jr., and Marietta Steach, hus. & wife. State of California Grantee: Nature of Conveyance: Grant Deed Date of Conveyance: October 31, 1950 Consideration: Granted for: Lot 11 of Tract No. 9856, as shown on map recorded in Description: Book 140, pages 24 and 25, of Maps, in the office of the County Recorder of said County. Accepted by the State of California Nov. 15, 1951 #3097 Copied by McWatters March 9, 1951; Compared by Hostetler. 36 36 BY Sollonce 1-25-52 PLATTED ON INDEX MAP NO. PLATTED ON CADASTRAL MAP NO. BY PLATTED ON ASSESSOR'S BOOK NO. 350 -1 BY Donegan 4-4-51 CHECKED BY CROSS REFERENCED BY E-104

Recorded in Book 35315, page 189, Official Records, Jan. 15, 1951 Grantor: Victor. D. Weldon and Effibell Weldon, husband & wife, Gladys E. Walsh, a widow and Georgia W. Brown and Henry Brown, wife and husband. Grantee: <u>State of California</u> Nature of Conveyance: Grant Deed Date of Conveyance: December 8, 1950 C.S.B. 240-1-3 Consideration: Granted for: (Public Highway) Description: Those portions of Lots 2, 3, 4, 5 and 6, all in Tract No. 9423, as per map recorded in Book 133, pages 30 to 33 of Maps, in the office of the County Recorder of said County, lying Southwesterly of a line extending from the southeast corner of said Lot 2 to the most westerly corner of said Lot 6. CONDITIONS NOT COPIED. Accepted by the State of California December 20, 1950 #3098 Copied by McWatters March 9, 1951; Compared by Hostetler. 62 BY PARSONS 3/24/52 PLATTED ON INDEX MAP NO. PLATTED ON CADASTRAL MAP NO. BY PLATTED ON ASSESSOR'S BOOK NO. 104 BY CHECKED BY CROSS REFERENCED BY Garcia 1-20-63 Recorded in Book 35315, page 169, Official Records, Jan. 15, 1951 Grantor: C. M. Fallas and Pearl B. Fallas, husband and wife. State of California Grantee: Nature of Conveyance: Grant Deed Date of Conveyance: October 31, 1950 M. M. 148 Consideration: (Accepted for public purposes) Lot 153 of "Pioneer Investment and Trust Company's Windermere Park," as per map recorded in Book 10, Granted for: Description: Page 170, of Maps, in the office of the County Recorder of said County. Accepted by the State of California December 28, 1950 #3099 Copied by McWatters March 9, 1951; Compared by Hostetler. PLATTED ON INDEX MAP NO. BY \mathcal{Q} PLATTED ON CADASTRAL MAP NO. BY PLATTED ON ASSESSOR'S BOOK NO. ΒY 215 Ehnes CHECKED BY CROSS REFERENCED BY 5-2-55 Recorded in Book 35316, page 253, Official Records, Jan. 15, 1951 Grantor: State of California, acting by and through its Director of Public Works. Grantee: <u>Almas House Moving, Inc</u>. Nature of Conveyance: Director's Deed C.F. 2013 Date of Conveyance: December 21, 1950 Consideration: Granted for: Description: Those portions of Lots 90 and 91 of Tract No. 7942,

as per map recorded in Book 92, pages 52 and 53, of Maps, in the office of the County Recorder of said County, described as a whole as follows:

Beginning at the most Westerly corner of said Lot 91; thence Northeasterly, along the northwesterly lines of said Lots 91 and 90, a distance of 110 feet to the most Northerly corner of said Lot 90; thence Southeasterly, along the northeasterly line of said Lot 90, a distance of 29.47 feet to a point on a curve concave Westerly and having a radius of 1940 feet, said curve being concentric with, and distant 20.00 feet Westerly, measured radially, from the westerly line of those portions of said Lots 90 and 91, as conveyed to the State of California, by deed recorded in Book 14002, Page 5, of Official Records in the office of the County Recorder of said County; thence Southerly along said concentric curve having said radius of 1940 feet, through an angle of 3° 19' 19", an arc distance of 112.48 feet to a point on the southwesterly line of said Lot 91, distant thereon 53.92 feet, more or less, Southeasterly from the most Westerly corner thereof; thence Northwesterly along said southwesterly line, a distance of 53.92 feet more or less to the point of beginning. EXCEPTING THEREFROM the Northwesterly one foot thereof.

SUBJECT TO restriction, reservations and easements of record. AND BE IT FURTHER KNOWN: FIRST, the Director of Public Works has heretofore found and determined and does hereby find and determine, that the said lands were acquired for State highway purposes and are no longer necessary, and are not now being used for highway uses or purposes;

SECOND, that this conveyance is executed pursuant to the authority, vested in the Director of Public Works by Law and, in ar, by the Streets and Highways Code. WITNESS THE hand of the Director of Public Works, and the particular,

seal of the Department of Public Works of the State of California this 21st. day of December, 1950.

STATE OF CALIFORNIA

C. H. PURCELL C. H. PURCELL

Director of Public Works

#3128 Copied by McWatters March 9, 1951; Compared by Hostetler. 36 BY Sollance 1-25-52 PLATTED ON INDEX MAP NO. 36

CROSS REFERENCED

By

BY

BY

PLATTED ON CADASTRAL MAP NO.

7.97PLATTED ON ASSESSOR'S BOOK NO. BY

CHECKED BY

6-16-55

Ehnes

Recorded in Book 35351, page 319, Official Records, Jan. 18, 1951 Grantor: Randall B. Pycha and Laura M. Pycha, hus. & wife. Grantee: <u>State of California</u> Nature of Conveyance: Grant Deed Date of Conveyance: November 27, 1950. Consideration: Granted for: Highway purposes A strip of land 10.00 feet wide, being the northerly 10.00 feet of Lot 35 and the northerly 10.00 feet of the easterly 25.00 feet of Lot 36 of Tract No. 10034, as per Description: map recorded in Book 146, pages 51 to 57, of Maps, in the office of the County Recorder of said County. EXCEPTING THEREFROM the northerly 10.00 feet of the easterly 25.00 feet of said Lot 35. Accepted by the State of California December 22, 1950 #3230 Copied by McWatters March 9, 1951; Compared by Hostetler.

PLATTED ON INDEX MAP NO. 36 36BY Danvers 10-8-51 PLATTED ON CADASTRAL MAP NO. BY 715-2 PLATTED ON ASSESSOR'S BOOK NO. BY CHECKED BY CROSS REFERENCED BY Donegan 5-24-51 Recorded in Book 35353, page 184, Official Records, Jan. 18, 1951 Grantor: Domenico Pene and Margaret M. Pene, husband and wife. Grantee: <u>State of California</u>. Nature of Conveyance: Grant Deed Date of Conveyance: December 14, 1950 M.M. 133 Consideration: (Public Purposes) Granted for: Lot 143 of Washington Park, as shown on map recorded in Book 11, Pages 74 and 75 of Maps, in the office of the County Recorder of Said County. Description: Accepted by the State of California December 28, 1950 #3231 Copied by McWatters March 9, 1951; Compared by Hostetler. BY DUTCH 3-3-52 41 PLATTED ON INDEX MAP NO. 41 PLATTED ON CADASTRAL MAP NO. BY PLATTER ON ASSESSOR'S BOOK NO. BY CHECKED BY BY CROSS REFERENCED Ehnes 4-27-55 Recorded in Book 35353, page 176, Official Records, Jan. 18, 1951 Grantor: Gerald McMahon and Cora McMahon, husband and wife. State of California Grantee: Nature of Conveyance: Grant Deed Date of Conveyance: December 8, 1950 Consideration: Granted for: (<u>Public Purposes</u>) Description: Lot 4 in Block 1 of Ramona Park, as per map recorded in Book 11 at Pages 114 and 115 of Maps, in the office of the County Recorder of said County. Accepted by the State of California December 29th. 1950 #3232 Copied by McWatters March 9, 1951; Compared by Hostetler. BY DILLON 2-15-52 8 PLATTED ON INDEX MAP NO. PLATTED ON CADASTRAL MAP NO. BY 450-PLATTED ON ASSESSOR'S BOOK NO. BY CHECKED BY CROSS REFERENCED BY Donegan 5-24-51 Recorded in Book 35351, page 321, Official Records, Jan. 18, 1951 Grantor: Lillian E. Koch, a widow State of California Conveyance: Grant Deed Grantee: Nature of Conveyance: Date of Conveyance: December 4, 1950 Consideration: Granted for: (Accepted for public purposes)

Description: Lots 6 and 7 in Block 1 of Ramona Park, as per map recorded in Book 11 at Pages 114 and 115 of Maps, in the office of the County Recorder of Said County. Accepted by the State of California December 22, 1950 #3233 Conjed by McWattons Monch 9, 1961; Compand by McWattons #3233 Copied by McWatters March 9, 1951; Compared by Hostetler. DILLON 2-15-52 8 2.3. PLATTED ON INDEX MAP NO. BY PLATTED ON CADASTRAL MAP NO. BY PLATTED ON ASSESSOR'S BOOK NO. 450 BY CHECKED BY CROSS REFERENCED BY Donegan 5-24-5/ Recorded in Book 35351, page 371, Official Records, Jan. 18, 1951 Grantor: Robert G. Owens and Beverly J. Owens, husband & wife. State of California Grantee: Nature of Conveyance: Grant Deed Date of Conveyance: December 11, 1950 Consideration Granted for: (Accepted for Public Purposes) Lot 18 in Block 1 of Ramona Park, as per map recorded in Book 11 at pages 114 and 115 of Maps, in the office Description: of the County Recorder of said County. EXCEPT therefrom the northerly 32 feet thereof. ACCEPTED by the State of California December 28, 1950 #3234 Copied by McWatters March 9, 1951; Compared by Hostetler. BY DILLON 2-15-52 8 E. PLATTED ON INDEX MAP NO. PLATTED ON CADASTRAL MAP NO. ΒY PLATTED ON ASSESSOR'S BOOK NO. 450 BY CHECKED BY CROSS REFERENCED BY Donegan 5-24-5/ Recorded in Book 35351, page 327, Official Records, Jan. 18, 1951 Grantor: Louis E. Hansen and Marian H. Hansen, also known as Marion H. Hansen, husband and wife. Grantee: State of California Nature of Conveyance: Grant Deed Date of Conveyance: November 28, 1950 Consideration: Freeway Granted for: Description: Those portions of Lots 1 and 2 in Block 8 of Ramona Park, as per map recorded in Book 11, page 114 of Maps, in the office of the County Recorder of said County, described as a whole as follows: Beginning at the Southwesterly corner of said Lot 1; thence Easterly along the Southerly lines of said Lots 1 and 2 to the Southeasterly corner of said Lot 2, thence Northerly along the Easterly line of said Lot 2 to a line penallel with and distant 22 fact Northerly said Lot 2 to a line parallel with and distant 32 feet Northerly, measured at right angles, from said Southerly lines; thence Westerly along said parallel line, a distantce of 64.93 feet; thence North-westerly along a curve concave Northeasterly, tangent to said parallel line and having a radius of 15 feet, through an angle of 90° 15' 40", an arc distance of 23.63 feet to a point on the Westerly line of said Lot 1, distant thereon, 4707 feet Northerly, from said Southwesterly E-104

corner of Lot 1; thence Southerly along said Westerly line of Lot 1, a distance of 4707 feet to the point of beginning.

This conveyance is made for the purposes of a freeway and adjacent outer highway, and the grantors hereby release and relinquish to the grantee any and all abutter's rights, including access rights, appurtenant to grantors' remaining property, in and to said freeway, provided, however, that such remaining property shall abut upon and have access to said outer highway which will be connected to the freeway only at such points as may be established by public authority. Accepted by the State of California December 29, 1950

#3235 Copied by McWatters March 9, 1951; Compared by Hostetler.

PLATTED ON INDEX MAP NO.44BY Danvers 10-24-51PLATTED ON CADASTRAL MAP NO.BYPLATTED ON ASSESSOR'S BOOK NO.A SBY

CHECKED BY CROSS REFERENCED

BY Donegan 5-24-51

Recorded in Book 35351, page 323, Official Records, Jan. 18, 1951 Grantor: Marie Norma Tennent, a single woman Grantee: <u>State of California</u> Nature of Conveyance: Grant Deed Date of Conveyance: November 14, 1950 C.S.B-1690-2 Consideration:

Granted for: <u>Public Highway</u> Description That portion of Lot 138 of Tract No. 6129, as per map recorded in Book 63 at page 77, of Maps, in the office of the County Recorder of said County, described as follows:

Beginning at the intersection of the westerly line of said lot with a line parallel with and distant 32.00 feet Northerly, measured at right angles, from the southerly line of said lot; thence Easterly along said parallel line, 1.16 feet to the TRUE POINT OF BEGINNING, said POINT being the beginning of a curve, concave Northerly, tangent to said parallel line and having a radius of 1174.00 feet, thence Easterly along said curve, an arc distance of 48.38 feet to a point on the Easterly line of said lot, distant thereon 33.00 feet Northerly from the southeasterly corner of said lot; thence Southerly along said easterly line, 1.00 foot to the intersection thereof with said parallelTine; thence Westerly along said parallel line to the said TRUE FOINT OF BEGINNING.

This conveyance is made for the purposes of a freeway and adjacent outer highway, and the grantor hereby releases and relinquishes to the grantee any and all abutter's rights, including access rights, appurtenant to grantor's remaining property, in and to said freeway, provided, however, that such remaining property shall abut upon and have access to said outer highway which will be connected to the freeway only at such points as may be established by public authority.

Accepted by the State of California December 21st., 1950 #3236 Copied by McWatters March 9, 1951; Compared by Hostetler.

PLATTED ON INDEX MAP NO.	8 8	BY DILLON 2-15-52	
PLATTED ON CADASTRAL MAP NO.		BY	
PLATTED ON ASSESSOR'S EOOK NO.	4.2 - 2	BY	
CHECKED BY CROSS REFER	RENCED	BY G.E. Reid 10.	29.51

Recorded in Book 35351, page 313, Official Records, Jan. 18, 1951 Grantor: Burton Farrot Montgomery and Cristine Bendine Montgomery, husband and wife.

Grantee: State of California

Nature of Conveyance: Grant Deed

Date of Conveyance: November 30, 1950 CSB 2401-2 Consideration:

Granted for: Public Highway

Description:

That portion of the Northwest quarter of the Northeast quarter of Section 15, T. 3 N., R. 16 W., S.B.M., according to official plat of the survey of said land on file in the Bureau of Land Management, described as follows:

Beginning at a point on the southerly line of that certain 100-foot strip of land conveyed to the State of California by deed recorded in Book 8239, page 67, of Official Records, in the office of the County Recorder of said County, distant along said southerly line, 756.03 feet Westerly from the intersection thereof with the easterly line of said Northwest quarter of the Northeast quarter; thence

(1) Westerly along said southerly line of State Highway, 498.76 feet to the most westerly corner of that certain parcel of land described in the deed to Burton Parrott Montgomery and Cristine Bendine Montgomery., husband and wife, 377 of said Official Records; thence a husband and wife, recorded in Book 17541, page

(2) along the westerly line of said land of Montgomery
 S. 10° 22¹ 35" E., 32.64 feet to a curve concave Northerly and having a radius of 2078.00 feet; thence

(3) Easterly along said curve from a tangent bearing S. 69° 40' 36" E., through an angle of 1° 28! 44", an arc distance of

53.64 feet; thence (4) S. 18° 50' 40" W., 15.00 feet to a curve concave Norther (4) S. 18° 50' 40" W., 15.00 feet to a curve concave Norther ly, having a radius of 2093.00 feet concentric with said last mentioned curve and distant normally 15.00 feet Southerly therefrom; thence

(5) Easterly along said curve from a tangent bearing S. 71° 09' 20" E., through an angle of 1° 54' 58", an arc distance of 70.00 feet; thence

radially from said last mentioned curve, N. 16° 55' 42" (6)15.00 feet to a point on aforementioned curve having a radius of Е., 2078.00 feet, thence

(7) Easterly along said last mentioned curve, from a tangent bearing S. 73° 04' 18" E., through an angle of 2° 37' 10", an arc distance of 95.00 feet to the beginning of a curve concave Southerly and having a radius of 274.00 feet; thence

(8) Easterly along said curve from a tangent bearing S. 75° 41' 28" E., through an angle of 12° 46' 25", an arc distance of 61.09 feet; thence

(9) tangent to said last mentioned curve, S. 62° 55' 03" E., 127.50 feet to the point of tangency with a curve concave Northwesterly and having a radius of 66.00 feet; thence

(10) Northeasterly along said curve, through an angle of 109° 59' 59", an arc distance of 126.71 feet; thence (11) tangent to said last mentioned curve, N. 7° 04' 58" E.,

9.59 feet to the said point of beginning.

This conveyance is made for the purposes of a freeway and adjacent outer highway, and the grantors hereby release and relinquish to the grantee any and all abutter's rights, including access rights, appurtement to grantors' remaining property in and to said freeway, over and across the hereinabove described course number (11); the northeasterly 40.41 feet of course number (10), herein; and that portion of the southerly line of said State Highway extending from the northerly terminus of said course number (11) to a point on said southerly line distant 417.42 feet, Westerly, from the intersection thereof with said easterly line of the Northwest quarter of the Northeast quarter of Section 15; provided, however, that such remaining property shall abut upon and have access to said outer

grantee is to construct and maintain a public highway on the lands hereby conveyed in fee and the grantors, for themselves, their successors and assigns, hereby waive any claims for any and all damages to grantors' remaining property contiguous to the property hereby conveyed by reason of the location, construction, landscaping or maintenance of said highway. Excepting and reserving to ghe grantors herein, their successors and assigns, all oil, oil rights, minerals, etc. Other condition Other conditi ons not copied. Accepted by the State of California January 2, 1951 #3237 Copied by McWatters Manch 9, 1951; Compared by Hostetler. 62 BY PARSONS 3/24/52 PLATTED ON INDEX MAP NO. BY PLATTED ON CADASTRAL MAP NO. PLATTED ON ASSESSOR'S BOOK NO. BY 104 CHECKED BY CROSS REFERENCED BY Garcia 1-9-53 Recorded in Book 35351, page 308, Official Records, Jan. 18, 1951 Grantor: Cecil S. Blinn and Mildred S. Blinn, hus. & wife, and Joseph W. Aidlin and Mary Aidlin, hus. & wife. Grantee: <u>State of California</u> Nature of Conveyance: Quitclaim Deed C.S.B. 248-1 Date of Conveyance: December 11, 1950 Consideration: Granted for: (accepted for public purposes) Does remise and quitclaim to the State of California all right, title and interest in and to that certain real property in the County of Los Angeles, State of California, described as: That portion of the north-Description: west quarter of the northwest quarter of Section 14, T. 3 N., R. 16 W., S.B.B. & M., according to the official plat of the survey of said land on file in the Bureau of Land Management, lying Southwesterly of the Golden State Highway, as now constructed CONDITIONS NOT COPIED (pertains to Oil, etc.) and in use. Accepted by the State of California December 28th., 1950 #3238 Copied by McWatters March 9, 1951; Compared by Hostetler. 62 BY PARSONS 3/24/52 PLATTED ON INDEX MAP NO. BY PLATTED ON CADASTRAL MAP NO. PLATTED ON ASSESSOR'S BOOK NO. BY 104 BY Runco 7-31-51 CHECKED BY CROSS REFERENCED Recorded inBook 35351, page 318, Official Records, Jan. 18, 1951 Grantor: Maude C. Willmon, a widow, and Carl R. Willmon, a married man, as his separate property, State of California Grantee: C.S.B 248-1 Nature of Conveyance: Grant Deed . Date of Conveyance: November 28, 1950 Consideration: Granted for: (Accepted for public purposes) Description:

highway which will be connected to the freeway only at such points as may be established by public authority.

The grantors understand that the present intention of the

That portion of the northwest quarterof the northwest quarter of Section 14, T. 3 N., R. 16 W., S. B. B. & M., according to the official plat of the survey of said land on file in the Bureau of Land Management, lying Southwesterly

-of the Golden State Highway, as now constructed and in use, Excepting and reserving to the grantors herein, their successors and assigns, all oil, etc. Other Conditions not copied. Accepted by the State of California December 28, 1950

#3239 Copled by McWatters March 9, 1951; Compared by Hostetler.

PLATTED	ON	INDEX MAP NO. 62	BY Parsons 3/24/52/-
PLATTED	ON	CADASTRAL MAP NO.	BY
PLATTED	ON	ASSESSOR'S BOOK NO. 102	BY
CHECKED	BY	CROSS REFERENCED	BY Runco 7-30-51

Recorded in Book 35351, page 303, Official Records, Jan. 18, 1951 Grantor: Norbert R. Nettleship and Althea White Nettleship, also known as M. Althea White Nettleship, husband & wife.

Grantee: <u>State of California</u> Nature of Conveyance: Grant Deed Date of Conveyance: August 26, 1950 Consideration:

Granted for: <u>Freeway</u> Description: <u>PARCEL</u>

PARCEL 1. That portion of the N.W. 1/4 of the S.E. 1/4 and of the N.E. 1/4 of the S.W. 1/4 of Section 25, T. 1. N., R. 18 W., S.B.B. & M., included within a strip of land 160-feet wide being 80 feet wide on each side of the following described centerline:

For corrected recording of

this deed see E:104-296.

O.R.35947-142.

Beginning at a point in the east line of said Section 25, distant N. 0°05'41" E., 160-61 feet from the East quarter corner of said Section 25; thence S. 68°27'34" W., a distance of 998.14 feet to Engineer's Station 253+81.38 B.C., (said Station and all stations hereinafter mentioned being State Highway Engineer's Centerline Stations of this description); thence Westerly along a curve, concave Northerly, tangent to the last described course, having a radius of 3000 feet, through an angle of 7° 42' 27", an arc distance of 403.56 feet to Station 257+84.94 a point approximately in the easterly line of said N.W. 1/4 of the S.E. 1/4, distant Scutherly along said easterly line 334.54 feet, more or less, from the N.E. corner of said N.W. 1/4 of the S.E. 1/4; thence continuing Westerly along said curve, through an angle of 10°33'33", an arc distance of 552.88 feet to Station 263+37.82 E.C.; thence tangent S. 86°43'34" W., a distance of 907,03 feet to Station 272+44.85 B.C.; thence Westerly along a curve, concave Southerly, tangent to the last described course having a radius of 6000 feet, through an angle of 6°31'00", an arc distance of 682.42 feet to Station 279+27.27 E.C.:thence tangent S. 80°12'34" W., a distance of 505.69 feet to Station 284+32.96 a point approximately in the westerly line of said N.E. 1/4 of the S.W. 1/4 distant Southerly along said westerly line 655 feet, more or less, from the N.W. corner of said N.E. 1/4 of the S.W. 1/4; thence continuing S. 80°12'34" W., a distance of 466.75 feet to Station 288+99.71 E.C.; thence Westerly along a curve, concave Northerly, tangent to last described course, having a radius of 1800 feet, through an angle of 17°51'33", an arc distance of 561.06 feet to Station 294+60.77 P.0.C. a point in the southeasterly line of the Rancho Las Virgenes, distant along said southeasterly line of the Rancho Las Virgenes, distant along said southeasterly line of the Rancho Las Virgenes, distant along said southeasterly line of the Rancho Las Virgenes, distant along said southeast

EXCEPTING that portion of said N.W. 1/4 of the S.E. 1/4 lying Northerly of the centerline of Ventura Boulevard, 100 feet wide, as described in deed to the State of California, recorded December 10, 1929 in Book 9593 at page 147 of Official Records, in the off-ice of the County Recorder of said County.

PARCEL 2: That portion of said N.W. 1/4 of the S.E. 1/4and of said N.E. 1/4 of the S.W. 1/4 and that portion of Government

Lot 3 of said Section 25, described as follows: Beginning at the intersection of the southerly line of the 160-foot strip of land hereinabove described in Parcel 1 with the 160-foot strip of land hereinabove described in Parcel 1 with the easterly line of said N.W. 1/4 of the S.E. 1/4; thence Southerly along said easterly line a distance of 28.74 feet; thence along a line S. 79°38'10" W., a distance of 604.47 feet to the point of tan-gency thereof with a 2050-foot radius curve in the southerly line of said Ventura Boulevard; thence Westerly along said curve, through an angle of 15°27'25" an ard distance of 553.04 feet to the westerly terminus thereof; thence tangent N. 84°54'25" S., a distance of 182.76 feet; thence leaving said southerly line S. 58°34'09" W., a distance of 147.26 feet; thence S. 82°31'35" W., a distance of 363.96 feet; thence N. 79°21'22" W., a distance of 312.23 feet to a point in a 1950 foot radius curve in said southerly line; thence Westerly along said curve through an angle of 7°28'21", an arc length of 254.31 to the westerly terminus thereof; thence tangent S. 66°02'05" W., a distance of 238.80 feet; thence Westerly along the southerly line of the curve described in said deed to the State of California as having a radius of 2000 feet and a length of of California as having a radius of 2000 feet and a length of 2159.55 feet, through an angle of 2°30'44", an arc distance of 89.97 feet to the easterly line of State Highway, 60-feet wide as described in deed to the State of California recorded in Bock 5826, Page 320 of Deeds, in the office of said Recorder; thence leaving said southerly line N. 24043'53" W., a distance of 100.17 feet to the northerly line of said curve; thence N. 9047'26" W., a distance of 33.98 feet to the said southerly line of said 160-foot strip of land; thence in a general Easterly direction along said southerly line through the various courses, curves and distances therein to the point of beginning.

EXCEPTING THEREFROM that portion of Government Lot 3 lying Northerly of the center line of Ventura Boulevard 100-feet wide as described in said first above mentioned deed.

PARCEL 3: That portion of said N.E. 1/4 of the S.W. 1/4 included within the following described boundaries: Beginning at the intersection of the east line of said N.E. 1/4 of the S.W. 1/4 with the northerly line of the hereinabove described 160-foot strip of land; thence along said east line N. 0°21'35" E., a distance of 226.44 feet; thence S. 51°19'45" W., a distance of 273.20 feet thence S. 81°09'19" W., a distance of 1249.22 feet; thence S. 9° 47'26" E., a distance of 56.62 feet to said northerly line; thence Easterly along said northerly line to the point of beginning.

EXCEPTING from the above described parcels the interest in and to those portions conveyed to the County of Los Angeles by deed

recorded in Book 6235, page 140 of said Deeds. **SUBJECT** to easements for highway purposes upon those por-tions of Parcels 1 and 2 above as granted to the State of California by said aforementioned deeds.

The grantors understand that the present intention of the grantee is to construct and maintain a public highway on the lands hereby conveyed in fee and the grantors, for themselves, their successors and assigns, hereby waive any claims for any and all dam ages to grantors' remaining property contiguous to the property hereby conveyed by reason of the location, construction, landscaping, or maintenance of said highway. OTHER CONDITIONS NOT COPIED. Accepted by the State of California December 22, 1950 #3240 Copied by MCWatters March 9, 1951; Compared by Hostetler. PLATTED ON INDEX MAP NOL BY PLATTED ON CADASTRAL MAP NO. ΒY OK Donegan 5-11-51 PLATTED ON ASSESSOR'S BOOK NO. 170 BY CROSS REFERENCED

BY

E-104

CHECKED BY

Recorded in Book 35341, page 398, Official Records, Jan. 17, 1951 Grantors: R.E.Woodburn and Opal G.Woodburn, husband and wife Grantee: <u>State of California</u> Nature of Conveyance: Grant Deed Date of Conveyance: October 31, 1950 Consideration: Granted for: Freeway Description: That portion of Lot 59 of Tract No. 10033 as shown on map recorded in Book 149, pages 62 and 63 of Maps, in the office of the County Recorder of said County, des-cribed as follows: Beginning at a one and one-half inch iron pipe marking the most westerly corner of Tract No. 9856, as shown on map recorded in Book 140, pages 24 and 25, of said Maps; thence along the northwesterly line of said Tract No.9856, N. 53° 25' 25" E., 375.68 feet; thence S. 49° 08' 25" E., to a point in the southwesterly line of said Tract No. 10033, said point being the TRUE POINT OF BEGINNING of this description; thence continuing S. 49° 08' 25" E., 25.87 feet to the southeasterly line of said Lot 59; thence along said southeasterly line, S. 53° 20' 35" W., 11.91 feet to the most southerly corner of said Lot 59; thence along the southwesterly line of said Lot 59, N. 36° 39' 25" W., 26.03 feet to said True Point of Beginning. This conveyance is made for the purposes of a freeway. Conditions not copied. Accepted by State of California, Nov. 29, 1950. #3096 Copied by Hostetler, March 13, 1951; compared by McWatters. 36 BY So//ance 1-25-52 PLATTED ON INDEX MAP NO. 36 PLATTED ON CADASTRAL MAP NO. BY PLATTED ON ASSESSOR'S BOOK NO. 35001 BY CHECKED BY BY Donegan 4-4-51 CROSS REFERENCED Recorded in Book 35341, page 402, Official Records, Jan. 17, 1951 Grantors: Vincent J. Anderson and Dorothy E. Anderson, hus. & wife Grantee: <u>State of California</u> Nature of Conveyance: Grant Deed Date of Conveyance: December 19, 1950 M.M. 133 Consideration: Granted for: (Accepted for public purposes) Description: Lot 76 of Washington Park, as shown on map recorded in Book 11, Pages 74 and 75 of Maps, in the office of the County Recorder of said County. Accepted by State of California, Jan. 8, 1951. #3097 Copied by Hostetler, March 13, 1951; compared by ^McWatters. 4/ BY OUTCH 3-3-52 4 i PLATTED ON INDEX MAP NO. PLATTED ON CADASTRAL MAP NO. BY 224 PLATTED ON ASSESSOR'S BOOK NO. BY CHECKED BY CROSS REFERENCED Ehnes BY 4-27-55 Recorded in Book 35341, page 394, Official Records, Jan. 17, 1951 Grantors: James Counsell and Yvonne S. Counsell, husband and wife Grantee: <u>State of California</u> Nature of Conveyance: Grant Deed M.M. 133 Date of Conveyance: December 15, 1950 Consideration: Granted for: (Accepted for public purposes) E-104

126 Description: Lot 146 of Washington Park, as shown on map recorded in Book 11, Pages 74 and 75 of Maps, in the office of the County Recorder of said County. Accepted by State of California, December 28, 1950. #3098 Copied by Hostetler, March 13, 1951; compared by McWatters. 41 4/ BY DUTCH 3-3-52 PLATTED ON INDEX MAP NO. BY PLATTED ON CADASTRAL MAP NO. PLATTED ON ASSESSOR'S BOOK NO. 224 BY CROSS REFERENCED ΒY Ehnes CHECKED BY 4-27-55 Recorded in Book 35341, page 406, Official Records, Jan. 17, 1951 Grantors: Jacob R. Grunder and Bertha Grunder, husband and wife Grantee: <u>State of California</u> Nature of Conveyance: Grant Deed C.S.B. 1690-3 Date of Conveyance: December 11, 1950 Consideration: Granted for: Freeway Description: That portion of Lots 13 and 14 in Block 6 of Ramona Park as per map recorded in Book 11 at Page 114 of Maps, in the office of the County Recorder of said County, des-cribed as follows: Beginning at a point on the northerly line of the southerly 40 feet of said Lot 13, distant thereon 31.56 feet Easterly from the westerly line of said Lot 13; thence Westerly along said northerly line, 31.56 feet to said westerly line; thence Northerly along the westerly line of said Lots 13 and 14 to the northwesterly corner of said Lot 14; thence Southerly along a curve concave Easterly and having a radius of 140 feet, an arc distance of 68.49 feet to the said point of beginning. This conveyance is made for the purposes of a freeway. Conditions not copied. Accepted by State of California, Dec. 28, 1950. #3099 Copied by Hostetler, March 13, 1951; compared by McWatters. 8 BY DILLON 2.15-52 PLATTED ON INDEX MAP NO. PLATTED ON CADASTRAL MAP NO. BY PLATTED ON ASSESSOR'S BOOK NO. - 2 K 2 m BY CHECKED BY BY RUNCO 1-25-51 CROSS REFERENCED Recorded in Book 35365, page 116, Official Records Jan. 19, 1951 Grantors: James A' Edwards and Isabel M. Edwards, husband and wife State of California Grantee: Nature of Conveyance: Grant Deed M. M. 133 Date of Conveyance: December 12, 1950 Consideration: Granted for: <u>(Accepted for public purposes)</u> Description: Lot 161 of Washington Park, as shown on map recorded in Book 11, Pages 74 and 75 of Maps, in the office of the County Recorder of said County. Accepted by State of California, December 28, 1950 #3359 Copied by Hostetler, March 13, 1951; compared by McWatters. PLATTED ON INDEX MAP NO. 4/ BY DUTCH- 3-3-52 4 PLATTED ON CADASTRAL MAP NO. BY PLATTED ON ASSESSOR'S BOOK NO. 24 ΒY CHECKED BY CROSS REFERENCED BY Ehnes

4-27-55

Recorded in Book 35365, page 31, Official Records, Jan. 19, 1951 Grantors: Catherine J. Price, who acquired title as Catherine Jane Mackey and Billy Jackson Price, wife and husband State of California Grantee: Nature of Conveyance: Grant Deed Date of Conveyance: December 14, 1950 M.M. 132 Consideration: Granted for: (Accepted for public purposes) Description: Lot 60 of Tract No. 1090, as shown on map recorded in Book 17, Page 183 of Maps, in the office of the County Recorder of said County. Accepted by State of California, Dec. 28, 1950. #3360 Copied by Hostetler, March 13, 1951; compared by McWatters. PLATTED ON INDEX MAP NO. BY -1 PLATTED ON CADASTRAL MAP NO. BY PLATTED ON ASSESSOR'S BOOK NO. ΒY 224 CHECKED BY CROSS REFERENCED BY Ehnes 4-29-55 Recorded in Book 35365 Page 23, Official Records, Jan. 19, 1951 Grantor: Myrtle L.Schott, a married woman, who acquired title as Myrtle L.Bashore, a widow Grantee: <u>State of California</u> Nature of Conveyance: Grant Deed Date of Conveyance: December 12, 1950 Consideration: Freeway Granted for: Description: Lot 4 in Brock 6 of Ramona Park, as shown on map record-ed in Book 11 at Page 114 of Maps, in the office of the County Recorder of said County. EXCEPT the southerly 32 feet of said lot. This conveyance is made for the purposes of a freeway. Conditions not copied. Accepted by State of ^Galifornia, Dec. 29, 1950. #3361 Copied by Hostetler, March 13, 1951; compared by ^McWatters. BY DILLON 2-15-52 24 8 PLATTED ON INDEX MAP NO. PLATTED ON CADASTRAL MAP NO. BY PLATTED ON ASSESSOR'S BOOK NO. 450^{-1} BY CHECKED BY CROSS REFERENCED BY Donegan 5-24-51 Recorded in Book 35365, page 46, Official Records, Jan. 19, 1951 Grantor: Jesse M. Martin, a widower Grantee: <u>State of California</u> Nature of Conveyance: Grant Deed Date of Conveyance: November 16, 1950 Consideration: Granted for: Freeway Description: That portion of Lot 39 of Tract No. 4704, as per map recorded in Book 50 at page 45 of Maps, in the office of the County Recorder of said County, described as follows: Beginning at a point on the westerly line of said lot, distant thereon 56.12 feet Northerly from the southwesterly corner of said lot; thence Southerly along said westerly line of 56 12 foot to said southwesterly said westerly line, a distance of 56.12 feet to said southwesterly corner; thence Easterly along the southerly line of said lot to the E-104

EXCEPTING therefrom that portion of said Lot 39 conveyed to State of California by deed recorded in Book 17026 at Page 279 of Official Records, in the office of said County Recorder. This conveyance is made for the purposes of a freeway. Conditions not copied. Accepted by State of California, December 21, 1950. #3362 Copied by Hostetler, March 13, 1951; compared by McWatters. BY DILLON 2-15-52 8 PLATTED ON INDEX MAP NO. PLATTED ON CADASTRAL MAP NO. BY 45 BY PLATTED ON ASSESSOR'S BOOK NO. CROSS REFERENCED BY Donegan 5-24-5/ CHECKED BY Recorded in Book 35365, page 58, ^Ufficial Records, Jan. 19, 1951 Grantors: Cecil S. Blinn and Mildred S. Blinn, husband and wife Joseph W. Aidlin and Mary Aidlin, husband and wife State of California Grantee: Nature of Conveyance: Quitclaim Deed C.S.B.248-1 Date of Conveyance: December 11, 1950 Consideration: Granted for: Freeway Those portions of the Southeast quarter of the Northwest Description: quarter, the Northeast quarter of the Southwest quarter, and the West half of the West half of the southeast quarter, all of Section 14, T.3 N., R.16 W., S.B.M., according to the official plat of the survey of said land on file in the Bureau of land Management, described as follows: Beginning at a point on the east line of said Section 14, distant N. 0° 22' 50" E., 968.19 feet from a Los Angeles County Sur-veyor's monument marking the southeast corner of said Section; said point being on a curve concave Southwesterly and having a radius of 1400.00 feet; thence Northwesterly along said curve, from a tangent bearing N. 52° 48' 42" W., through an angle of 11° 24' 54" an arc distance of 278.92 feet; thence S. 25° 46' 24" W., 210.00 feet; thence N. 88° 58' 27" W., 405.14 feet; thence N. 50° 24' 30" W., 499.77 feet; thence N. 78° 43' 0," W. to a point in the east line of said West half of the West half of the Southeast quarter, said said West half of the West half of the Southeast Quarter, said point being the TRUE POINT OF BEGINNING of this description; thence N. 78° 43' 0," W. to a point distant N. 78° 43' 00" W., 930.00 feet from the northwesterly terminus of that certain course hereinabove described as having a bearing of N. 50° 24' 30" W., and a length of 499.77 feet; thence S. 65° 46' 15" W., 55.26 feet; thence N.82°45' 38" W., 181.48 feet; thence N. 20° 32' 21" W., 80.80 feet to a point in the southwesterly line of that certain 100-foot strip of land described in deed to the State of California recorded in Book 7104, page 311, of Official Records, in the office of the County Recorder of said County: said point being on a curve concave Northerly and of said County; said point being on a curve concave Northerly and having a radius of 6050.00 feet; thence Westerly along said curve, from a tangent bearing N.74° 35' 43" W., through an angle of 3°54'23" an arc distance of 412.49 feet to the point of tangency thereof with a curve concave Northeasterly and having a radius of 1050.00 feet; thence Northwesterly along said curve, from a tangent bearing N. 70° 41' 20" W., through an angle of 56° 42' 00", an arc d N. , an arc distance of 1039.08 feet; thence tangent to said last mentioned curve, N.13° 59' 20" W., 546.20 feet to the point of tangency with a curve concave Southwesterly and having a radius of 950.00 feet; thence Northwesterly along said curve, through an angle of 19° 48' 58", an arc distance of 328.56 feet; thence S. 80° 51' 29" W., 73.68 feet; thence N. 44° 24 ' 03" W., 344.07 feet; thence N. 69° 57' 02" W., 122.85 feet to a E-104

southeasterly corner thereof; thence Northerly along the easterly line of said lot, a distance of 52.10 feet; thence Westerly in a direct line to the said point of beginning.

point in the west line of said Southeast quarter of the Northwest Quarter, distant S. 1° 59' 51" E.,427.15 feet from the northwest corner thereof; thence N. 1°59'51" W., along said west line, to the center line of aforementioned 100-foot strip of land; thence in a general Southeasterly direction along the various courses of said center line of said 100-foot strip of land to the intersection there-of with said east line of the West half of the West half of the Southeast quarter; thence Southerly along said east line to the True POINT OF BEGINNING. This Q uitclaim is made for the purposes of a freeway and the undersigned hereby release and relinquish to the grantee any and all abutter's rights of access, appurtenant to the remaining property in which the undersigned have some right, title or interest, in and to said freeway, EXCEPTING and reserving, however, unto the undersigned their successors or assigns the right of access to the freeway over and across the following described lines: (1) the southeasterly 20.00 feet of the northwesterly 62.24 feet of that certain curved line hereinabove described as having an arc length of 412.49 feet. (2) the northwesterly 20.00 feet of the southeasterly 281.83 feet of that certain curved line hereinabove described as having an arc length of 1039.08 feet. EXCEPT that portion of said Section 14 included within said 100-foot strip of land described in said deed to the State of California. Other conditions not copied. Accepted by State of California, Dec. 29, 1950. #3363 Copied by Hostetler, March 13, 1951; compared by McWatters. 62 BY PARSONS 3/24/52 PLATTED ON INDEX MAP NO. PLATTED ON CADASTRAL MAP NO. BY PLATTED ON ASSESSOR'S BOOK NO. BY CHECKED BY CROSS REFERENCED BY RUNCO 7-31-51 Recorded in Book 35365, page 137, Official Records, Jan. 19, 1951 Grantors: Maude C. Willmon, a widow, and Carl R.Willmon, a married man, as his separate property Grantee: State of California Nature of Conveyance: Grant Deed CSB248-1 Date of Conveyance: November 28, 1950 Consideration: Granted for: Freeway Description: Those portions of the Southeast quarter of the Northwest Quarter, the Northeast quarter of the Southeast quarter of the Northwest quarter, the Northeast quarter of the Southwest quarter, and the West half of the West half of the Southeast quarter, all of Section 14, T.3 N., R.16 W., S.B.M. according to the official plat of the survey of said land on file in the Bureau of Land Management, described as follows: Beginning at a point on the east line of said Section 14, distant N. 0° 22' 50" E., 968.19 feet from a Los Angeles County Surveyor's monument marking the southeast corner of said Section; said point being on a curve conceve Southwesterly and having a radius of 1400.00 being on a curve concave Southwesterly and having a radius of 1400.00 feet; thence Northwesterly along said curve, from a tangent bearing N.52° 48' 42" W., through an angle of 11° 24' 54" an arc distance of 278.92 feet; thence S. 25° 46' 24" W., 210.00 feet; thence N. 88° 58' 27" W., 405.14 feet; thence N. 50° 24' 30" W., 499.77 feet; thence N. 78° 43' 00" W., to a point in the east line of said west half of the Southeast Quarter, said point being the TRUE POINT OF BEGINNING of this description; thence N. 78° 43' 00" W. to a point distant N. 78° 43' 00" W., 930.00 feet from the northwesterly terminus of that certain course hereinabove described as having a bearing of N. 50°24'30" W., and a length of 499.77 feet; thence S.65°46'15" W., 55.26 feet; thence N.82°45' 38" W.,181.48 feet; thence N.20°32'21"W.,

foot strip of land described in deed to the State of California Recorded in Book 7104, page 311, of Official Records; in the office of the County Recorder of said County; said point being on a curve concave Northerly and having a radius of 6050.00 feet; thence Westerly along said curve, from a tangent bearing N.74° 35' 43" W., through an angle of 3° 54' 23", an arc distance of 412.49 feet to the point of tangency thereof with a curve concave Northeasterly and having a radius of 1050.00 feet; thence Northwesterly along said curve, from a tangent bearing N.70°41'20" W., through an angle of 56° 42' 00", an arc distance of 1039.08 feet; thence tangent to said last mentioned curve, N. 13° 59' 20" W., 546.20 feet to the point of tangency with a curve concave Southwesterly and having a radius of 950.00 feet; thence Northwesterly along said curve, through an angle of 19° 48' 58", an arc distance of 328.56 feet; thence S. 80° 51' 29" W., 73.68 feet; thence N.44° 24' 03" W., 344.07 feet; thence N.69° 57' 02" W., 122.85 feet to a point in the west line of said Southeast quanter of the Northwest quanter distant S 1950'51" said Southeast quarter of the Northwest quarter, distant S.1°59'51" E., 427.15 feet from the northwest corner thereof; thence N.1°59' 51" W., along said west line, to the center line of aforementioned 100-foot strip of land; thence in a general Southeasterly direction along the various courses of said center line of said 100-foot strip of land to the intersection thereof with said east line of the West half of the West half of the Southwest Quarter; thence Southerly along said east line to the TRUE POINT OF BEGINNING. This conveyance is made for the purposes of a freeway and the grantors hereby release and relinquish to the grantee any and all abutter's rights of access, appurtenant to grantors' remaining property, in and to said freeway, EXCEPTING and reserving, however, unto grantors, their successors assigns the right of access to the freeway over and across the following described lines: (1) the easterly 20.00 feet of the westerly 62.24 feet of that certain curved line hereinabove described as having an arc length of 412.49 feet. (2) the northwesterly 20.00 feet of the southeasterly 281.83 feet of that certain curved line hereinabove described as having an arc length of 1039.08 feet. EXCEPT that portion of said Section 14 included within said 100-foot strip of land described in said deed to the State of California. Other conditions not copied. Accepted by State of California, December 29, 1950. #3364 Copied by Hostetler, March 13, 1951; compared by McWatters. 62 BY PARSONS 3/24/52 PLATTED ON INDEX MAP NO. PLATTED ON CADASTRAL MAP NO. BY 104 PLATTED ON ASSESSOR'S BOOK NO. BY BY RUNCO 7-31-51 CHECKED BY CROSS REFERENCED Recorded in Book 35365 page 210, Official Records, Jan. 19, 1951 Grantor: Harry H. Holland also known as H.H.Holland, dealing as my separate property Grantee: <u>State of California</u> Nature of Conveyance: Grant Deed C.S. B-2010-19 Date of Conveyance: December 28, 1950 Consideration: Granted for: Freeway Description: <u>PARCEL 1:</u> That portion of the N.E. 1/4 of Section 10, and that portion of the E. 1/2, the E. 1/2 of the S.W. 1/4 of the N.W 1/4 and the S. 1/2 of the N.W. 1/4 of Section 3, all in T. 8 N., R. 19 W., S.B.B.& M., described as follows: Beginning at the intersection of the northeasterly line of the State highway right of way 100 feet wide as described in deed recorded November 7, 1932 in Book 11933, E-104

80.80 feet to a point in the southwesterly line of that certain 100-

Page 20 of Official Records in the office of the County Recorder of said County, with the easterly line of said Section 10, said inter-section being distant N. 0° 36' 45" E., 821.75 feet from a brass section being distant N. 0° 36' 45" E., 821.75 feet from a brass cap in concrete set by the County Surveyor, marking the east 1/4 corner of said Section 10; thence along said northeasterly line, N. 65° 18' 05" W., a distance of 66.98 feet; thence N.18°49'31" W., a distance of 236.35 feet; thence N. 77° 54' 22" W., a distance of 158.16 feet; thence N. 36° 39' 40" W., a distance of 920.52 feet; thence N. 8° 20' 20" E., a distance of 14.14 feet; thence N.36°39'40" W., a distance of 20.00 feet; thence N. 81° 39' 40" W., a distance of 14.14 feet; thence N. 36° 39' 40" W., a distance of 536.84 feet; thence N. 44° 20' 38" W., a distance of 702.27 feet; thence N.85° 41'16" W., a distance of 138.68 feet; to the northeasterly line of the 100 foot State highway right of way described in deed to the State of California, recorded December 3, 1932 in Book 11852, Page 367 of said Official Records; thence along said northeasterly line, N. 43° 07' 40" W., a distance of 96.32 feet; thence leaving said N. 43° 07' 40" W., a distance of 96.32 feet; thence leaving said northeasterly line, N. 25° 04' 15" E., a distance of 53.85 feet; thence N. 43° 07' 40" W., a distance of 20.00 feet; thence S.68°40' 25" W., a distance of 53.85 feet to said northeasterly line; thence N. 43° 07' 40" W., a distance of 259.85 feet; thence N.45°00'44" W., a distance of 1986.45 feet; thence N. 26° 23' 20" W., a distance of 451 65 feet to a point in the easterly line of said State highway 451.65 feet to a point in the easterly line of said State highway right of way; thence along said easterly line, N. 16° 25' 53" W., a distance of 557.18 feet; thence leaving said easterly line, N.51° 46' 02" E., a distance of 53.85 feet; thence N. 16° 25' 53" W., a distance of 20.00 feet; thence N. 84° 37' 48" W., a distance of 53.85 feet to said easterly line; thence along said easterly line, N. 16° 25' 53' W., a distance of 126.87 feet to the southerly terminus of that certain curve, concave Easterly, in the easterly line of said 100 foot State highway right of way, the center line of which is described in said last mentioned deed as having a radius of 1500 feet and a length of 1496.84 feet; thence Northerly along said curve, an arc distance of 1025.45 feet to the northerly line of said S. 1/2 of the N.W. 1/4 of Section 3; thence along said northerly line, N. 89° 29' 30" W., a distance of 175.45 feet to the intersection thereof with a curve, concave Easterly, having a radius of 1615 feet and being concentric with the center line of radius of 1615 feet and being concentric with the center line of said State highway right of way; thence Southerly along said con-centric curve, from a tangent which bears S. 22° 39' 02" W., through an angle of 45° 27' 40", an arc distance of 1281.42 feet; thence S. 16° 25' 53" E., a distance of 579.12 feet; thence S. 7° 22'39"E., a distance of 209.43 feet; thence S. 19° 09' 31" E., a distance of 278.64 feet; thence S. 38° 10' 54" E., a distance of 642.12 feet; thence S. 65° 58' 18" E., a distance of 205.48 feet to the south, westerly line of said State highway right of way; thence along said southwesterly line, S.36° 58' 00" E., a distance of 46.81 feet to the northerly terminus of that certain curve concave Northeast-erly, in the southwesterly line of said 100 foot right of way, the erly, in the southwesterly line of said 100 foot right of way, the center line of which is described in said last mentioned deed as having a radius of 1500 feet and a length of 609.99 feet; thence Southeasterly along said curve, an arc distance of 519.96 feet; thence S. 41° 18' 27" E., a distance of 897.82 feet; thence S. 44° 35' 53" E., a distance of 550.57 feet; thence S.47°12'02" E., a distance of 350.00 feet; thence S. 72° 11' 37" E., a distance of 304.28 feet to the intersection with that certain curve, concave Southwasterly in the southwasterly line of said State highway Southwesterly, in the southwesterly line of said State highway right of way, the center line of which is described in said last mentioned deed as having a radius of 2000 feet and a length of 598.07 feet; thence Southeasterly along said curve, from a tangent which bears S. 37° 23' 29" E., through an angle of 6°59'53", an arc distance of 238.17 feet; thence S. 38° 35' 52" W., a distance of 53.64 feet; thence S. 29° 30' 43" E., a distance of 20.00 feet; thence N. 82° 22' 42" E., a distance of 53.64 feet to said last mentioned curve in said southwesterly line; thence Southeasterly along said curve from a tengent which bears S 28° 37' 50" F along said curve, from a tangent which bears S. 28° 37' 50" E., through an angle of 1° 47' 17", an arc distance of 60.85 feet;

131

thence tangent, S. 26° 50' 33" E., a distance of 237.79 feet to the point of tangency thereof with a curve having a radius of 1550 feet; thence Southeasterly along said curve through an angle of 16° 57' 33" an arc distance of 458.79 feet; thence S. 20° 44' 16" E., a distance of 181.84 feet; thence S. 49° 41' 35" E., a distance of 542.34 feet; thence S.65°35'39" E., a distance of 188.63 feet to the easterly line of said Section 10; thence Northerly along said easterly line a distance of 289.96 feet to the point of beginning.

EXCEPTING THEREFROM that portion included within the parcel of land conveyed to Roy N.Curtis, an unmarried man, by deed recorded October 17, 1946 in Book 23774, page 294, of said Official Records, ALSO EXCEPTING therefrom any portion of said land granted to

the State of ^California by deed recorded in Book 11898, page 3, of said Official Records.

Subject to an easement for State highway purposes described in deed recorded in Book 5886, page 27, of Deeds, in the office of said County Recorder; and reservations contained in Abandonment of Right of Way recorded July 26, 1934, in Book 12770, Page 384, of said Official Records.

ALSO subject to easements over those portions included within a 100 foot strip of land as delineated upon County Surveyor's Map no B-593, on file in the office of the County Surveyor of said County. <u>PARCEL 2:</u> That portion of the E. 1/2 of the S.W. 1/4, the N.W.1/4 of S.W.1/4, and the S.W.1/4 of the N.W.1/4 of Section 3,

T.8 N., R.19W., S.B.B.& M., described as follows:

Beginning at the intersection of the north line of said S.W.1/4 of the N.W.1/4 of Section 3 with the above described 1615 foot radius curve concave Easterly, concentric with and distant 115.00 feet Westerly, measured normally, from the center line of said State highway right of way 100 feet wide; thence Southerly along said curve from a tangent which bears S. 22° 39' 02" W., through an angle of 45° 27' 40", an arc distance of 1281.42 feet; thence S.16° 25' 53"E., a distance of 579.12 feet; thence S. 7° 22' 39" E., a distance of 209.43 feet; thence N.19° 09' 31" W., a distance of 360.31 feet; thence N. 41° 26' 54" W., a distance of 165.53 feet; thence N.10°10' 35"W., a distance of 458.91 feet to the intersection thereof with a 1675-foot radius curve, concave Easterly, concentric with and distant 175.00 feet Westerly, measured normally, from said center line; thence Northerly along said curve, from a tangent which bears N. 16° 25' 53" W., through an angle of 38° 14'-57", an arc distance of 1118.19 feet to said north line; thence along said north line, S. 89° 29' 30" E., a distance of 64.58 feet to the said point of beginning.

This conveyance is made for the purposes of a freeway and the grantor hereby releases and relinquishes to the grantee any and all abutter's rights of access, appurtenant to grantor's remaining property contiguous to the parcel of land hereinabove described in Parcel 1, in and to said freeway, EXCEPTING and RESERVING' however, to the grantor, his successors or assigns, the right of access to the freeway over and across those certain courses hereinabove described in Parcel 1 as having bearings and lengths as follows in the same order as above: N.36° 39' 40" W., 20.00 feet; N.43°07'40" W., 20.00 feet; N. 16° 25' 53" W., 20.00 feet; S. 29° 30' 43" E., 20.00 feet, said access reservation lies 10.00 feet on each side of a point approximately opposite Engineer's Center Line Stations, 695+80, 710+31, 744+55 and 696+40, respectively of the Department of Public Works 1950 Survey of State Road VII-LA-4-D.

AND EXCEPTING AND RESERVING, however, to the grantor, his successors or assigns, the right of access to the freeway over and across the Northerly 20.04 feet of that certain course hereinabove described in Parcel 1 as having a bearing of S. 19° 09' 31" E., and a length of 278.64 feet, said access reservation being 10.00 feet on each side of a point approximately opposite Engineer's Center Line Station 736+00 of the Department of Public Works 1950 Survey of State Road VII-LA-4-D.

The purpose of this document is to correct inaccurracies in that certain deed from Harry H.Holland to the State of California, recorded July 18, 1950, in Book 33714 at page 301 of Official Records in the office of said County Recorder. Accepted by State of California, January 2, 1951. #3365 Copied by Hostetler, March 13, 1951; compared by McWatters. PLATTED ON INDEX MAP NO. PLATTED ON CADASTRAL MAP NO. PLATTED ON ASSESSOR'S BOOK NO. (22 BY CHECKED BY CROSS REFERENCED BY CW BROWN 9-13-54

Recorded in Book 35365, page 218, Official Records, Jan. 19, 1951 Grantor: August Rewert, a single man Grantor: <u>State of California</u> Nature of Conveyance: Grant Deed F.M. 20022

Date of Conveyance: November 21, 1950 Consideration: Granted for: (Accepted for public purposes)

Description: A parcel of land described as follows: Beginning at a point in the south lime of Sunset Boulevard (formerly Bellevue Avenue) distant N.56° 05' 15" W.,364.8 feet from the intersection of said south line of Sunset

B ulevard with the westerly line of Hill Street (formerly Castelar Street) as said lines were located February 18,1904, said point of beginning being also the most northerly corner of the land conveyed to Gertrude Trook by deed recorded in Book 2731 at Page 273 of Deeds, in the office of the County Recorder of said County; thence N. 56° 05' 15" W., along said south line of Sunset Boulevard, 40 feet to the most easterly corner of the land described in the deed to Mrs. Eliza Gilman, recorded in Book 2213 at Page 226 of Deeds, in the office of said County Recorder; thence S. 33° 54' 45" W., to the present north line of Hill Street, said north line being the south line of that portion of Hill Street vacated by Los Angeles City Ordinance No. 12649 N.S.; thence Easterly along said present north line of Hill Street to the most westerly corner of the land described in the deed to Gertrude Trook, recorded in Book 3132 at Page 149 of Deeds, in the office of said County Recorder; thence N. 33° 54' 45" E. along the land of Trook to the point of beginning. Accepted by State of California, December 29, 1950. #3366 Copied by Hostetler, March 13, 1951; compared by McWatters.

PLATTED ON INDEX MAP NO.

PLATTED ON CADASTRAL MAP NO.

PLATTED ON ASSESSOR'S BOOK NO.

CHECKED BY

CROSS REFERENCED

BY *Ehnes* 5-2-55

ΒY

BY

BY

Recorded in Book 35376, page 146, Official Records, Jan. 22, 1951 Grantor: John B. Carrion and Natalie C. Carrion, husband & wife. Grantee: <u>State of California</u> Nature of Conveyance: Grant Deed Date of Conveyance: April 14, 1950 Consideration: Granted for: <u>Public Highway</u>

That portion of Lot 1 in Block 3 of Tract No. 4510, as per map recorded in Book 49 at Pages 27 and 28 of Maps, in the office of the County Recorder of said County, Description: described as follows:

Beginning at a point on the easterly line of said lot, distant thereon S. 0° 04' 32" E., 1.27 feet from the northeasterly corner of said lot; thence along said easterly line N. 0° 04' 32" W., 1.27 feet to the said northeasterly corner; thence along the northerly line of said lot, S. 88° 31' 00" W., 55.08 feet; thence N. 89° 50' 00" E., 55.07 feet to the said point of beginning. Conditions Not Copied.

This conveyance is made for the purpose of a freeway. other ions not copied. The grantors hereby release and relinquish conditions not copied. to the grantee any and all abutter's rights of access, appurtenant to grantors' remaining property in and to said freeway, over and across the following described lines:

Beginning at the above mentioned point of beginning; thence S. 89° 50' 00" W., 55.07 feet to a point on the northerly line of said lot; distant thereon S. 88° 31' 00" W., 55.08 feet from the said northeasterly corner of said lot; thence along the northerly line of said lot and the westerly prolongation thereof, S. 88° 31' 00" W., to the westerly line of Gage Avenue (60 feet wide). Accepted by the State of California December 4, 1950 #3059 Copied by McWatters March 13, 1951; Compared by Hostetler.

PLATTED ON	INDEX MAP NO.	BY
PLATTED ON	CADASTRAL MAP NO.	BY
PLATTED ON	ASSESSOR'S BOOK NO.	BY BY
CHECKED BY	CROSS REFERENCED	BY Ehnes 6-14-55

Recorded in Book 35376, page 196, Official Records, Jan. 22, 1951 Grantor: George R. Douglass and Stella M. Douglass, hus. & wife. Grantee: <u>State of California</u> Nature of Conveyance: Grant Deed C.S.B-1690-3 Date of Conveyance: December 8, 1950 Consideration: Granted for:

(Accepted for Public Purposes) Lot 19 in Block 1 of Ramona Park, as per map recorded in Book 11 at Pages 114 and 115 of Maps, in the office of the County Recorder of said County. Description:

Accepted by the State of California December 29, 1950 #3060 Copied by McWatters March 13, 1951; Compared by Hostetler.

BY G.E.R. 8 PLATTED ON INDEX MAP NO. PLATTED ON CADASTRAL MAP NO. BY PLATTED ON ASSESSOR'S BOOK NO. BY 10-23-51 BY G.E. Reid CHECKED BY CROSS REFERENCED

Recorded in Book 35376, page 192, Official Records, Jan. 22, 1951 Grantor: Earl B. Whiteside and Jennie L. Whiteside, hus. & wife. Grantee: <u>State of California</u> Nature of Conveyance: Grant Deed Date of Conveyance: November 30, 1950 C.S.B. 1690-3 Consideration: Granted for: Lots 9, 10 and the southerly 2 feet of Lot 11, all in Block 6 of Ramona Park, as per map recorded in Book 11 at pages 114 and 115 of Maps, in the office of the County Recorder of said County. Description: Accepted by the State of California December 21, 1950 #3061 Copied by McWatters March 13, 1951; Compared by Hostetler. BY G.E.R. PLATTED ON INDEX MAP NO. 8 PLATTED ON CADASTRAL MAP NO. BY PLATTED ON ASSESSOR'S BOOK NO. 1990 BY CHECKED BY CROSS REFERENCED BY RUNCO 7.25-51

Ľ

1

्र

. <

,¥

Recorded in Book 35376, page 190, Official Records, Jan. 22, 1951 Grantor: Edward L. Brebis and Gussie Lee Brebis, husband & wife. Grantee: <u>State of California</u> Nature of Conveyance: Grant Deed Date of Conveyance: December 7, 1950 Consideration: Granted for: <u>(Accepted for Public Purposes)</u> Description: Lot 223 of Tract No. 5304, as shown on map recorded in

ed for: <u>(Accepted for Public Purposes)</u> iption: Lot 223 of Tract No. 5304, as shown on map recorded in Book 56 at Page 53 of Maps, in the office of the County Recorder of said County.

EXCEPT therefrom the southerly 32 feet thereof. Accepted by the State of California December 20, 1950 #3062 Copied by McWatters March 13, 1951; Compared by Hostetler.

PLATTED ON INDEX MAP NO. 44	BY Danvers 10-24-51
PLATTED ON CADASTRAL MAP NO.	BY
PLATTED ON ASSESSOR'S BOOK NO.	50-3 BX
CHECKED BY CROSS REFERENCED	BY G.E. Reid 10.23.51

Recorded in Book 35376, page 277, Official Records, Jan. 22, 1951 Grantor: Louis A. Brown, Jr. and Betty W. Brown, husband & wife. Grantee: <u>State of California</u> Nature of Conveyance: Grant Deed Date of Conveyance: December 12, 1950 Donsideration: Granted for: <u>Public Highway</u> Description: Parcel 1. That portion of the west 4 acres of the nor

Parcel 1. That portion of the west 4 acres of the north 15 acres of the northwest quarter of the southwest quarter of Section 30, T. 6 N., R. 11 W., S.B.B. & M., according to the official plat of the survey of said land on file in the Bureau of Land-Management, described as follows:

Beginning at a point in the west line of said Section 30, distant along said line S. 1º 02' 30" E., 89.83 feet from the north-west corner of the southwest quarter of said section, said point being the southwest corner of that certain parcel of land described being the southwest corner of that certain parcel of land described in deed to the County of Los Angeles recorded in Book 397, Page 352 of Official Records, in the office of the Recorder of said County; thence along said west line of section, S. 1° 02' 30" E., 90.77 feet; thence N. 88° 57' 30" E., 30.00 feet to the easterly line of the west 30.00 feet of said 4 acres; thence N. 39° 34' 28" E., 30.36 feet to a curve, concave to the North, having a radius of 2020.00 feet; thence Easterly along said curve from a tangent bearing N. 79° 54' 05" E., through an angle of 5° 25' 20", an arc distance of 191.16 feet to point of reverse curve; thence Easterly along a curve, concave to the South, having a radius of 1980 feet, from a tangent bearing N. 74° 28' 45" E., to the intersection of said curve with the easterly line of said west 4 acres; thence Northerly along said easterly line to the southerly line of said certain parcel of land, so described in deed to the County of Los Angeles; thence Westerly along said south-erly line to the point of beginning. <u>PARCEL 2.</u> That portion of said west 4 acres of the north 15 acres of the northwest quarter of the southwest quarter of Section

15 acres of the northwest quarter of the southwest quarter of Section 30 described as follows:

Beginning at the northwesterly corner of that certain parcel of land described in deed to the County of Los Angeles recorded in Book 397, page 352 of Official Records, in the office of said Recor-der, said corner being in the west line of said west 4 acres, distant S. 1° 02' 30" E., 45.38 feet from the northwest corner of the south-west quarter of said Section 30; thence along said west line N. 1° 02' 30" W., 30.94 feet; thence N. 88° 57' 30" E., 30.00 feet to a line parallel with and distant 30.00 feet Easterly, measured at right angles, from said west line; thence S. 58° 53' 13" E., to the norther ly line of said certain parcel of land so conveyed to said County; thence Westerly along said northerly line to the point of beginning.

thence Westerly along said northerly line to the point of beginning. SUBJECT TO the rights of the public in and to those portions of the above described Parcels 1 and 2 included within the west 30.00 feet of said Section 30.

The grantor understands that the present intention of the grantee is to construct and maintain a public highway. Accepted by the State of California January 2, 1951

#3063 Copied by McWatters March 14, 1951; Compared by Hostetler.

PLATTED ON INDEX MAP NO.

65 BY FARSONS 3/21/52

BY

PLATTED ON CADASTRAL MAP NO.

PLATTED ON ASSESSOR'S BOOK NO. BY

CHECKED BY

CROSS REFERENCED

8-12-52 BY G.E.Reid

Recorded in Book 35376, page 186, Official Records, Jan. 22, 1951 Grantor: Edna E. Crawford, an unmarried woman. Grantee: <u>State of California</u> Nature of Conveyance: Grant Deed (MM. 138) Date of Conveyance: November 29, 1950 Consideration: Granted for: Public Highway The westerly 30 feet of the easterly 50 feet of E. 1/2 of the S.W. 1/4 of the S.E. 1/4 of Section 28, T. 6 N., R. 11 W., S.B.B. & M., according to the official plat of the survey of said land on file in the Bureau of Description: / Land Management. Accepted by the State of California December 20, 1950

#3064 Copied by McWatters March 14, 1951; Compared by Hostetler.

 PLATTED ON INDEX MAP NO.
 65 BY PARSONS 3/21/52

 PLATTED ON CADASTRAL MAP NO.
 BY

 PLATTED ON ASSESSOR'S BOOK NO. 173
 BY

 ØHECKED BN
 CROSS REFERENCED
 BY IWAMOTO 1-31-55.

1

Recorded in Book 35376, page 182, Official Records, Jan. 22, 1951 Grantor: Herbert C. Hebsacker and Martha C. Hebsacker, Hus. & wife. State of California Grantee: Nature of Conveyance: Grant Deed Date of Conveyance: December 9, 1950 M. M. 133 Consideration: (Accepted for Public Purposes) Lot 160 of Washington Park, as shown on map recorded in Book 11, Pages 74 and 75, of Maps, in the office of Granted for: Description: the County Recorder of said County. Accepted by the State of California December 21, 1950 #3065 Copied by McWatters March 15, 1951; Compared by Hostetler. 4/ BY DUTCH 3-3-52 PLATTED ON INDEX MAP NO. 41 PLATTED ON CADASTRAL MAP NO. BY PLATTED ON ASSESSOR'S BOOK NO. ワンイ BY CHECKED BY CROSS REFERENCED BY Ehnes 4-27-55

Recorded in Book 35376, page 178, Official Records, Jan. 22, 1951 Grantor: Frank E. Baer and Lillian M. Baer, husband and wife. State of California Grantee: Nature of Conveyance: Grant Deed Date of Conveyance: December 2, 1950 M. M. 133 Consideration: Granted for: (Accepted for Public Purposes) Description: Lot 31 of Tract No. 575, as shown on map recorded in Book 16, page 189 of Maps, in the office of the County Recorder of said County. Accepted by the State of California December 28th., 1950 #3066 Copied by McWatters March 14, 1951; Compared by Hostetler. 41 BY DUTCH 3-3-52 FLATTED ON INDEX MAP NO. PLATTED ON CADASTRAL MAP NO. BY PLATTED ON ASSESSOR'S BOOK NO. or the second BY . CHECKED BY CROSS REFERENCED BY Ehnes

3-29-55

Recorded in Book 35376, page 174, Official Records, Jan. 22, 1951 Grantor: Angelo Joseph Del Monte and Pearl H. Del Monte, hus. & wife Grantee: State of California Nature of Conveyance: Grant Deed Date of Conveyance: December 12, 1950 Consideration: Granted for: (Accepted for Public Purposes)

137

138 Lot 163 of Washington Park, as shown on map recorded in Book 11, Pages 74, and 75 of maps, in the office Description: of the County Recorder of said County. Accepted by the State of California December 22, 1950 #3067 Copied by McWatters March 14, 1951; Compared by Hostetler. 41 BY DUTCH 3-3-52 41 PLATTED ON INDEX MAP NO. BY PLATTED ON CADASTRAL MAP NO. PLATTED ON ASSESSOR'S BOOK NO. 724 BY CHECKED BY CROSS REFERENCED BY Ehnes 4-27-55 Recorded in Book 35388, page 257, Official Records, Jan. 23, 1951 Grantors: Carl Graf and Lena Graf, husband and wife Grantee: <u>State of California</u> Nature of Conveyance: Grant Deed F.M. 12013-2 Date of Conveyance: November 13, 1950 MM 145 Consideration: F.M. 20022 Granted for: (Accepted for public purposes) Description: Lot 20 in Brock "H" of Subdivision of the Aliso Tract, as shown on map recorded in Book 4, at Pages 12 and 13, of Miscellaneous Records, in the office of the County Recorder of said County. Accepted by State of California, December 22, 1950. #3548 Copied by Hostetler, March 13, 1951; compared by McWatters. PLATTED ON INDEX MAP NO. BY PLATTED ON CADASTRAL MAP NO. BY PLATTED ON ASSESSOR'S BOOK NO. 1-BY CHECKED BY CROSS REFERENCED ΒY Ehnes 5-2-55 Recorded in Book 35388, page 254, Official Records, Jan. 23, 1951 Grantors: Daniel J. Michael and Virginia C.Michael, husband & wife Grantee: <u>State of California</u> Nature of Conveyance: Grant Deed Date of Conveyance: November 9, 1950 CSB.2401-2 Consideration: Granted for: Freeway That portion of the Northeast quarter of the Northwest Description: quarter, and that portion of the Northwest quarter of the Northeast quarter, both of Section 15, T. 3 N., R. 16 W., S.B.M., according to the official plat of the survey of said land on file in the Bureau of Land Management, described as follows: Beginning at the intersection of the northerly line of said Section 15, and the southwesterly line of State Road VII-LA-4-F, locally known as Weldon Canyon Cutoff, as conveyed to the State of California by deed recorded in Book 8239, conveyed to the State of California by deed recorded in BOOK 0239, page 67, of Official Records, in the office of the County Recorder of said County; thence along said southwesterly line, S.50°39'35"E., 645.95 feet to the most northerly corner of that certain parcel of land conveyed to Daniel J. Michael and Virginia C .Michael, husband and wife, by deed recorded March 28, 1941, in Book 18277, page 291 of said Official Records, said point, marked by a 6 inch by 6 inch concrete monument, being the point of tangency thereof with a curve, in the general southwesterly line of said State Road, concave Northerly and having a radius of 2050.00 feet, and also being the TRUE

POINT OF BEGINNING of this description; thence Southeasterly along said curve through an angle of 18° 33' 04", an arc distance of 663.74 feet; thence S. 10° 22' 35" E., 32.64 feet to a curve having a radius of 2078.00 feet concentric with said 2050-foot radius curve and distant normally 28.00 feet Southwesterly therefrom; thence Northwesterly along said 2078-foot radius curve, from a tangent bearing N. 69° 40' 36" W., through an angle of 19°01'01", an arc distance of 689.70 feet; thence tangent to last mentioned curve, N. 50° 39' 35" W., 11.04 feet to a point in the northwesterly line of said portion of Section 15 conveyed to Daniel J.Michael and wife; thence along said northwesterly line, N. 60° 51' 45" E., 30.10 feet to the said True Point of Beginning. Conditions not copied. Accepted by State of California January 8 1951

Accepted by State of California, January 8, 1951. #3549 Copied by Hostetler, March 14, 1951; compared by McWatters.

BY

PLATTED ON INDEX MAP NO. 62 BY PARSONS 3/24/52

PLATTED ON CADASTRAL MAP NO.

PLATTED ON ASSESSOR'S BOOK NO. 164 BY

CHECKED BY

CROSS REFERENCED BY GARCIA 1-9-53

Recorded in Book 35388, page 259, Official Records, Jan. 23, 1951 Grantor: Charles H. Randall, a widower Grantee: <u>State of California</u> Nature of Conveyance: Quitclaim Deed CSB 2401-2 Date of Conveyance: December 11, 1950 Consideration: Granted for: Freeway

Description: That portion of the Northeast quarter of the Northwest quarter, and that portion of the Northwest quarter of the Northeast quarter of Section 15, T.3 N., R.16W., S.B.M., according to the official plat of the survey of

said land on file in the Bureau of Land Management described as follows: Beginning at the intersection of the northerly line of said Section 15, and the southwesterly line of State Road VII-LA-H-F, locally known as Weldon Canyon Cutoff, as conveyed to the State of California by deed recorded in Book 8239, Page 67, of Official Records, in the office of the County Recorder of said County; thence along said southwesterly line, S.50° 39' 35" E., 645.95 feet to the most northerly corner of that certain parcel of land conveyed to Daniel J. Michael and Virginia C.Michael, husband and wife, by deed recorded March 28, 1941, in Book 18277, page 291 of said Official Records, said point, marked by a 6 inch by 6 inch concrete monument being the point of tangency thereof with a curve in the general southwesterly line of said State Road, concave Northerly and having a radius of 2050.00 feet, and also being the TRUE POINT OF BEGINNING of this description; thence Southeasterly along said curve through an angle of 18° 3' 04", an arc distance of 663.74 feet; thence S. 10° 22' 35" E., 32.64 feet to a curve having a radius of 2078.00 feet concentric with said 2050-foot radius curve and distant normally 28.00 feet southwesterly therefrom; thence Northwesterly along said 2078-foot radius curve, from a tangent bearing N. 69° 40' 36" W, through an angle of 19°01'01", an arc distance of 689.70 feet; thence tangent to last mentioned curve, N. 50° 39' 35" W., 11.04 feet to a point in the northwesterly line of said portion of Section 15 conveyed to Daniel J.Michael and wife; thence along said northwesterly line, N.60°51'45" E., 30.10 feet to the said True Point of Beginning. Conditions not copied. Accepted by State of California, Jan. 8, 1951

#3550 Copied by Hostetler, March 14, 1951; compared by McWatters.

140	
PLATTED ON INDEX MAP NO. 62 62	BY PARSONS 3/2 4/52
PLATTED ON CADASTRAL MAP NO.	ВҰ
PLATTED ON ASSESSOR'S BOOK NO. 104	ВҮ
CHECKED BY CROSS REFERENCED	BY Garcia 1-9-53
Recorded in Book 35387, page 282, ^O fficia Grantors: Theodore H.Weber and Alma H.Web Grantee: <u>State of California</u> Nature of Conveyance: Grant Deed	ber, husband and wife
Date of Conveyance: December 11, 1950 Consideration:	C.5.B. 1690-3
Granted for: <u>(Accepted for public purpos</u> Description: Lot 73 of Tract No. 5795, as Book 61 at Page 90, of Maps, County Recorder of said Cour Accepted by State of California, December #3551 Copied by Hostetler, March 14, 1951	s shown on map recorded in , in the office of the nty. r 28, 1950.
PLATTED ON INDEX MAP NO.	4 BY Danvers 10-24-51
PLATTED ON CADASTRAL MAP NO.	BY
PLATTED ON ASSESSOR'S BOOK NO. 450-3	ВҮ
CHECKED BY CROSS REFERENCED	BY Runco 7-25-51
Recorded in Book 35388, Page 416, Officia Grantors: Chester M.Wilson and Levenia Wi Grantee: <u>State of California</u> Nature of Conveyance: Grant Deed Date of Conveyance: November 30, 1950 Consideration:	al Records, Jan. 23, 1951. ilson, husband and wife
Granted for: <u>(Accepted for public purpos</u> Description: Lot 6 of the Kenoak Tract, 13 at Page 2 of Maps, in th Recorder of said County. Accepted by State of California, January #3552 Copied by Hostetler, March 14, 1951	as per map recorded in Book he office of the County 8, 1951.
PLATTED ON INDEX MAP NO. $4 \odot$ 49	BY DUTCH- 2-20-52
PLATTED ON CADASTRAL MAP NO.	BY
PLATTED ON ASSESSOR'S BOOK NO. 340	BY
CHECKED BY CROSS REFERENCED	BY Donegan 6-22-51
-	
Recorded in Book 35387, page 289, Officia Grantors: Joe Ramirez and Sophia Ramirez, Robert V. Fresquez and Theresa Grantee: <u>State of California</u> Nature of Conveyance: Grant Deed Date of Conveyance: December 12, 1950 Consideration: Granted for; <u>Public highway</u>	, husband and wife and V.Fresquez, husband and wife C.S.B-191-11
Description: A strip of land 10.00 feet w 10.00 feet of Lot 19 and the	vide, being the northerly e northerly 10.00 feet of

the easterly 25.00 feet of Lot 20, of Tract No. 10034, as per map recorded in Book 146, pages 51 to 57, of Maps, in the office of the County Recorder of said County.

SUBJECT to an easement over the northerly 10.00 feet of the easterly 25.00 feet of said Lot 20 as reserved by the City of Montebello in deed recorded in Book 24221, Page 148 of Official Records, in the office of said Recorder. Accepted by State of California, Dec. 28, 1950. #3553 Copied by Hostetler, March 14, 1951; compared by McWatters.

36 PLATTED ON INDEX MAP NO. 36BY Danvers 10-8-51

PLATTED ON CADASTRAL MAP NO.

715-2 PLATTED ON ASSESSOR'S BOOK NO. BY

CHECKED BY

CROSS REFERENCED

BY

BY Donegan 5-24-51

Recorded in Book 35387; page 446, Official Records , Jan.23,1951 Grantors: D.R.Van Derhoof and Myrtle K.Van Derhoof, husband & wife State of California Grantee: Nature of Conveyance: Grant Deed C. S. B - 19/-11 December 10, 1950 Date of Conveyance: Consideration: Granted for: <u>Public highway</u> Description: That portion of Lot 16 of Tract No.10034, as per map

recorded in Book 146, pages 51 to 57 of Maps, in the office of the County Recorder of said County, lying Northerly of a line parallel with and distant 10.00 feet Southerly, measured at right angles, from that certain course in the northerly line of said lot shown on said map as having a length of 40 feet.

Accepted by State of California, December 28, 1950. #3554 Copied by Hostetler, March 14, 1951; compared by ^McWatters.

36 BY Danvers 10-8-51 36 PLATTED ON INDEX MAP NO.

PLATTED ON CADASTRAL MAP NO.

PLATTED ON ASSESSOR'S BOOK NO. 715-2 BY

CHECKED BY

CROSS REFERENCED BY

ΒY

Donegan 5-24-51

Recorded in Book 35409, page 427, Official Records, Jan. 25, 1951 Entered in Judgment Book 2232, page 344, January 19, 1951 THE STATE OF CALIFORNIA, acting)

by and through the State Public)	NO. 580653
Works Board,	FINAL ORDER AND DECREE
Plaintiff	OF CONDEMNATION
vs. FOUCE AMUSEMENT ENTERPRISES, a corporation, et al., Defendants	F.M. 12013-1

IT IS NOW ORDERED, ADJUDGED AND DECREED that the fee simple title to said real property, hereinafter described, for the public purpose described in the complaint of plaintiff heretofore filed in the above-entitled proceeding, be and the same is finally con-demned for the public use and purpose set forth in said complaint,

and the plaintiff, the State of California, is hereby declared to be the sole owner of the real property hereinafter described.

That the public purpose for which the fee simple title as to said property hereinbefore referred to and hereinafter described is required is for use as a site for a State Building.

The property hereinabove referred to is all that certain real property, referred to in the complaint herein, situate, lying and being in the City of Los Angeles, County of Los Angeles, State of California, particularly described as follows, to wit. "That certain parcel of land, in the city of Los Angeles, county

of Los Angeles, State of California, being in the block bounded by First Street, Second Street, Broadway and Hill Street, usually called block 2-1/2, Ord's Survey, described as follows:

Beginning at a point on the westerly line of Broadway distant North 37° 49! East 181.75 feet from the intersection of said westerly North 37° 49! East 181.75 feet from the intersection of said westerly line of Broadway with the northerly line of Second Street; thence North 51° 28' West 167.07 feet; thence South 37° 47' West 62.15 feet; thence North 52° 47' West 165.45 feet to the easterly line of Hill Street at a point distant North 38° 11' East 118 feet from the north-east corner of Second and Hill Streets; thence North 38° 11' East, along the easterly line of Hill Street, 124.96 feet; thence South 52° 31' East 163.47 feet; thence South 51° 47' East 169.06 feet to the westerly line of Broadway; thence South 37° 49' West, along said westerly line 62.95 feet to the point of beginning, and being lots "A" and "B" as shown on map of John A. Mason's Subdivision of Part of block 2-1/2 of Ord's Survey, recorded in book 1 page 100 of Maps, less that portion, if any, of Lot 5 of the original block 2-1/2 of Ord's Survey, (so-called), which may overlap or encroach upon the southerly side of the westerly 60 feet of said Lot "B", not to exceed southerly side of the westerly 60 feet of said Lot "B", not to exceed in any event, 2 feet in width by 60 feet in depth. ALSO EXCEPT that portion of said land lying northwesterly of

٢

a line, described as follows: Commencing at the most northerly corner of the hereinbefore described land; thence South 52° 31' East, along the northeasterly line of said land, 65.80 feet, more or less, to the intersection thereof, with the northwesterly face of the north-westerly brick wall of the 3 story portion of a brick building occupy-ing a portion of the hereinbefore described land (or the northeaster-ly prolongation of said northwesterly face) said intersection being the true point of beginning; thence southwesterly, along said north-westerly face and the northwesterly face of the northwesterly wall of the one story portion of said building, and the southwesterly prolongation thereof, to the southwesterly line of the hereinbefore described land, at a point distant South 52° 47' East thereon, 66.55 feet, more or less, from the southeasterly line of Hill Street.

Subject to: Second installment of general and special County and City taxes for the fiscal year 1950-1951.

Conditions not copied.

IT IS FURTHER ORDERED, ADJUDGED AND DECREED that upon filing a copy of this final order of condemnation with the County Recorder of the County of Los Angeles, State of California, the fee simple title to the property hereinabove described shall vest in the State of California, plaintiff above named, its successors and assigns. Done this 18th. day of Jan. 1951.

				furney	
#2529 Co pie	d by McWatters	March 15,	Judge of 1 1951; Cor	the Sup pared	erior Court by Hostetler.
PLATTED ON	INDEX MAP NO.	9	B	Č i	
PLATTED ON	CADASTRAL MAP	NO.	B	٢	•
PLATTED ON	ASSESSOR'S BOOM	K NO. 22	B	Ľ	
CHECKED BY	CROSS	REFERENCE	D BY	Ehne.	5
				5-2-3	55

Recorded in Book 35408, page 444, Official Records, Jan. 25, 1951 State of California, acting by and through its Director of Grantor: Public Works,

Mabel R. Engols, a widow Grantee: Nature of Conveyance: Nature of Conveyance: Director's Deed Date of Conveyance: December 21, 1950 Consideration:

Granted for: Description:

That portion of Lot 1 of Tract No. 5970, as per map recorded in Book 63, Page 94, of Maps, in the office of the County Recorder of said County, described as follows:

Beginning at a point in the Easterly line of said Lot 1, distant beginning at a point in the Easterly line of Salt Lot 1, distant thereon, 7.00 feet Southerly from the most Northerly corner thereof; thence S. 89° 51' 20" W., in a direct line, a distance of 18.74 feet, more or less to a point in the Northwesterly line of said lot, distant thereon, S. 69° 22' 20" W., 20.00 feet from said most Northerly corner; thence N. 69° 22' 20" E., along said Northwesterly line, a distance of 8.57 feet to a line parallel with and distant 3.00 feet Northerly, measured at right angles, from the course above described as having a bearing of S. 89° 51' 20" W., and a length of 18.74 feet, thence N. 89° 51' 20" E., along said parallel line, a distance of 10.71 feet, more or less, to a point on said Easterly line of Lot 1, distant thereon, 4.00 feet Southerly from said most Northerly corner; thence Southerly, along said Easterly line, a distance of 3.00 feet to the point of beginning.

EXCEPTING AND RESERVING unto the State of California any and all rights of ingress to or egress from that portion of the land herein conveyed over and across the northerly and easterly lines thereof.

It is the purpose of the foregoing exception and reservation to provide that no easement of access shall attach or be appurtenant to the property hereby conveyed, by reason of the fact that same abuts upon a public highway.

Subject to: restrictions, reservations and easements of record.

RIRST, the Director of Public Works has heretofore found and determined and does hereby find and determine, that the said lands were acquired for State highway purposes and are no longer necessary and are not now being used for highway uses or purposes. #3220 Copied by McWatters March 15, 1951; Compared by Hostetler.

PLATTED ON	INDEX MAP NO.	7 47	BY	DILLON	1-21-52
PLATTED ON	CADASTRAL MAP NO.	• · •	BY	•	
PLATTED ON	ASSESSOR'S BOOK NO.	106-2	BY		. .
CHECKED BY	CROSS REF	ERENCED	BY	Ehnes 6-16-55	-

Recorded in Book 35408, page 426, Official Records, Jan. 25, 1951 Grantor: Richard C. Hathaway, and Gertrude W. Hathaway, hus. & wife. Grantee: State of California Nature of Conveyance: Grant Deed Date of Conveyance: November 27, 1950 Consideration: Granted for: That portion of Lot 29 of Kenoak Tract, as per map Description: recorded in Book 13 at Page 2 of Maps, in the office of

the County Recorder of said County, and that portion of Rancho San Jose, included within the following described boundary lines:

Beginning at a point in the northwesterly line of said Lot 29, distant thereon N. 57° 08' 00" E., 6.49 feet from the most westerly corner of

143

F.M. 11651

said lot; thence S. 1° 51' 00" E., 92.65 feet to the point of tan-gency thereof with a curve concave Northeasterly and having a radius of 30 feet; thence Southeasterly along said curve, an arc distance of 60.57 feet to a point in the southeasterly line of said lot, distant thereon N. 62° 28' 00" E., 21.49 feet from the most southerly corner of said lot; thence along said southeasterly line, N. 62° 28' 00" E., 38.51 feet to the most easterly corner of said lot; thence along the northeasterly line of said lot, N. 14° 56' 00" W., 134.87 feet to the most northerly corner of said lot; thence along said northwester-ly line of said lot, S. 57° 08' 00" W., 55.05 feet to the said point of beginning. Accepted by the State of California Jan. 10, 1951 Accepted by the State of California Jan. 10, 1951 #3209 Copied by McWatters March 15, 1951; Compared by Hostetler. BY DUTCH- 2-20-52 -9 49 PLATTED ON INDEX MAP NO: PLATTED ON CADASTRAL MAP NO. BY 340-1 PLATTED ON ASSESSOR'S BOOK NO. BY CHECKED BY CROSS REFERENCED BY Donegan 6-22-51 Recorded in Book 35408, page 430, Official Records, Jan. 25, 1951 Charles J. Burroughs and Alberta Burroughs, hus. & wife. Grantor: State of California Grantee: Nature of Conveyance: Quitclaim Deed Date of Conveyance: November 27, 1950 Consideration: Granted for: That portion of Lot 29 of Kenoak Tract, as per map recorded in Book 13 at Page 2 of Maps, in the office of the County Recorder of said County, and that portion of Rancho San Jose included within the following des-Description: of Rancho San Jose included within the following des-cribed boundary lines: Beginning at a point in the northwesterly line of said Lot 29, distant thereon N. 57° 08' 00" E., 6.49 feet from the most westerly corner of said lot; thence S. 1° 51' 00" E., 92.65 feet to the point of tan-gency thereof with a curve concave Northeasterly and having a radius of 30 feet; thence Southeasterly along said curve, an arc distance, of 60.57 feet to a point in the southeasterly line of said lot, dis-tant thereon N. 62° 28' 00" E., 21.49 feet from the most southerly corner of said lot; thence along said southeasterly line, N. 62° 28' 00" E., 38.51 feet to the most easterly corner of said lot; 28' 00" E., 38.51 feet to the most easterly corner of said lot; thence along the northeasterly line of said lot, N. 14° 56' 00" W., 134.87 feet to the most northerly corner of said lot; thence along said northwesterly line of said lot, S. 57° 08' 00" W., 55.05 feet to the said point of beginning. Accepted by the State of California January 10, 1951 #3210 Copied by McWatters March 15, 1951; Compared by Hostetler. BY DUTCH 2-20-52 PLATTED ON INDEX MAP NO. 49 49 PLATTED ON CADASTRAL MAP NO. BY PLATTED ON ASSESSOR'S BOOK NO. BY 220 CHECKED BY CROSS REFERENCED BY Donegan 6-22-51

Recorded in Book 35408, page 436, Official Records, Jan. 25, 1951 Grantor: John Madigan and Merle Gladys Madigan, husband & wife. Grantee: <u>State of California</u> Nature of Conveyance: Grant Deed M. M. 133 Date of Conveyance: December 19, 1950 Consideration: Granted for: (ACCepted for Public Purposes) Description: Lot 113 of Washington Park, as shown on map recorded in Book 11, Pages 74 and 75 of Maps, in the office of the County Recorder of said County. Accepted by the State of California January 9, 1950 #3212 Copied by McWatters March 15, 1951; Compared by Hostetler PLATTED ON INDEX MAP NO. 41 41 BY DUTCH 3-3-52 PLATTED ON CADASTRAL MAP NO. BY 224 PLATTED ON ASSESSOR'S BOOK NO. BY CHECKED BY CROSS REFERENCED BY Ehnes 4-27-55 Recorded in Book 35408, page 438, Official Records, Jan. 25, 1951 Grantor: John Mahan, Sr. and Judith G. Mahan, husband and wife. Grantee: <u>State of California</u> Nature of Conveyance: Grant Deed Date of Conveyance: December 12, 1950 . M.M. 133 Consideration: Granted for: (Accepted for Public Purposes) Description: Lot 147 of Washington Park, as shown on map recorded in Book 11, Pages 74 and 75 of Maps in the office of the County Recorder of said County. Accepted by the State of California December 28, 1950 #3211 Copied by McWatters March 15, 1951; Compared by Hostetler. 41 PLATTED ON INDEX MAP NO. BY DUTCH 3-3-52 41 PLATTED ON CADASTRAL MAP NO. BY 224 PLATTED ON ASSESSOR'S BOOK NO. BY CHECKED BY CROSS REFERENCED BY Ehnes 4-27-55 Recorded in Book 35408, page 434, Official Records, Jan. 25, 1951 Grantor: Phillip E. Todd and Stella M. Todd, husband and wife. State of California Grantee: Nature of Conveyance: Grant Deed Date of Conveyance: January 20, 1951 C.S. B-1979 Sheet 1 Consideration: Public Highway Granted for: That portion of Lot 8 in Block D of Tract No. 5728, as shown on map recorded in Book 68, Page 10, of Maps, Description: in the office of the County Recorder of said County, described as follows: Beginning at a point in the easterly line of said lot distant Northerly, 32.00 feet from the southeasterly corner of said lot; thence Southerly along said easterly line to said southeasterly corner; thence Westerly along the southerly line of said lot, a distance of 6.96 feet thence Northerly in a direct line to said Point of Beginning.

E-104

146

This conveyance is made for the purposes of a freeway and the grantors hereby release and relinquish to ghe grantee any and all abutter's rights of access, appurtenant to grantors' remaining property in and to said freeway, over and across the above described direct line and over and across the northerly 8.00 feet of the easterly line of said lot. The purpose of this deed is to correct an error in that certain deed to the State of California from the grantors herein, re-corded December 18, 1950, as Document No. 2810, in the office of said County Recorder. Accepted by the State of California January 22, 1951; #3213 Copied by McWatters March 15, 1951; Compared by Hostetler. 30[°] BY *Donegan* PLATTED ON INDEX MAP NO. PLATTED ON CADASTRAL MAP NO. BY PLATTED ON ASSESSOR'S BOOK NO. 390 - 2 BY CHECKED BY CROSS REFERENCED BY Donegan 4-30-51 Recorded in Book 35410, page 352, Official Records, Jan. 25, 1951 Grantor: Mary E. Cates and D. S. De Van, as survivor trustees for Mary E. Cates, widow and Edna Bicknell Bagg, widown, under Declaration of Trust recorded Feb. 16, 1945 in Book 21674 of Official Records at page 250, in the office of the County Recorder of Los Angeles County, Stateof Calif. and Amendments thereof. State of California 6.5, 8-191-11 Grantee: Nature of Conveyance: Grant Deed Date of Conveyance: December 19, 1950 Consideration: Granted for: <u>Highway Purposes</u> Description: A strip of land 10.00 feet wide, being the northerly 10.00 feet of the easterly 25.00 feet of Lot 11 of Tract No. 10034, as per map recorded in Book 146, pages 51 to 57, of Maps, in the office of the County Recorder of said County. Accepted by the State of California January 9, 1951 #3214 Copied By McWatters March 15, 1951; Compared by Hostetler. 36 BY Danvers 10-8-51 PLATTED ON INDEX MAP NO. 26 PLATTED ON CADASTRAL MAP NO. BY 715 PLATTED ON ASSESSOR'S BOOK NO. BY CHECKED BY CROSS REFERENCED BY Donegan 5-24-5/ ٩ Recorded in Book 35410, page 354, Official Records, Jan. 25, 1951 Grantor: John F. Metz and Verna Metz, husband and wife. Grantee: <u>State of California</u> Nature of Conveyance: Grant Deed 0.5.8-191-11 Date of Conveyance: December 26, 1950 Consideration: Granted for: Public Highway

Description: A strip of land 10.00 feet wide, being the northerly 10.00 feet of Lot 8 of Tract No. 10034, as per map re-corded in Book 146, pages 51 to 57, of Maps, in the office of the County Recorder of said County. EXCEPTING therefrom the easterly 25.00 feet. Accepted by the State of California January 10, 1951 #3215 Copied by McWatters March 15, 1951; Compared by Hostetler. 36 BY Danvers 10-8-51 PLATTED ON INDEX MAP NO. PLATTED ON CADASTRAL MAP NO. BY PLATTED ON ASSESSOR'S BOOK NO. 715-2 BY CHECKED BY CROSS REFERENCED BY Donegan 5-24-51 Recorded in Book 35410, page 358, Official Records, Jan. 25, 1951 Grantor: Marie Heinecke, a widow Grantee: <u>State of California</u> Nature of Conveyance: Grant Deed Date of Conveyance: December 22, 1950 C.S. B-191-11 Consideration: Granted for: Public Highway A strip of land 10.00 feet wide, being the northerly 10.00 feet of Lot 6 of Tract No. 10034, as per map Description: recorded in Book 146, pages 51 to 57, of Maps, in the office of the County Recorder of said County. EXCEPTING therefrom the easterly 25.00 feet. Accepted by the State of California January 10, 1951 #3216 Copied by Mc/watters March 15, 1951; Compared by Hostetler. 36 BY Danvers 10-8-51 PLATTED ON INDEX MAP NO. PLATTED ON CADASTRAL MAP NO. BY PLATTED ON ASSESSOR'S BOOK NO. 715-Z BY CHECKED BY BY Donegan 5-24-5/ CROSS REFERENCED Recorded in Book 35410, page 360, Official Records, Jan. 25, 1951 Grantor: Leslie H. Bentson and Pearl M. Bentson, hus. & wife. Grantee: <u>State of California</u> Grantee: <u>State of California</u> Nature of Conveyance: Grant Deed C. S. 8-191-11 Date of Conveyance: December 20, 1950 Consideration: Public Highway Granted for: Description: Public Highway Description: A strip of land 10.00 feet wide, being the northerly 10.00 feet of Lot 4 of Tract No. 10034, as per map recorded in Book 146, pages 51 to 57, of Maps, in the office of the County Recorder of said County. Accepted by the State of California January 9, 1951 #3217 Copied by McWatters March 15, 1951; Compared by Hostetler. 36 BY Danvers 10-8-51 PLATTED ON INDEX MAP NO. PLATTED ON CADASTRAL MAP NO. BY PLATTED ON ASSESSOR'S BOOK NO. 715-2 BY BY Donegan 5-24-51 CHECKED BY CROSS REFERENCED

E-104

148 Recorded in Book 35397, Page 437, Official Records, Jan. 24, 1951 Grantors: Victor D. Weldon and Effiebell Weldon, husband and wife, Gladys E.Walsh, a widow, and Georgia W.Brown and Henry Brown, wife and husband. Grantee: <u>State of California</u> Nature of Conveyance: Grant Deed Date of Conveyance: December 8, 1950 C.S.B. 2401-3 Consideration: Freeway Granted for: Granted for: Freeway Description: All of Lots 46, 47, 48 and 49, and the northeasterly 20.00 feet of Lot 50, of Tract No. 9423, as per map recorded in Book 133 pages 30 to 33 inclusive, of Maps, in the office of the County Recorder of said County. Subject to an easement for State Highway purposes and the right to extend excavation and embankment slopes as granted to the State of California by dood necended in Book 7372 page 104 of Official Records California by deed recorded in Book 7372 page 104 of Official Records in the office of said County Recorder. This conveyance is made for the purposes of a freeway. Conditions not copied. Accepted by State of California, January 8, 1951. #3011 Copied by Hostetler, March 16, 1951; compared by McWatters. 62 BY PARSONS 3/24/52 PLATTED ON INDEX MAP NO. PLATTED ON CADASTRAL MAP NO. BY PLATTED ON ASSESSOR'S BOOK NO. BY 1 < 4CHECKED BY CROSS REFERENCED BY Garcia 1-20-53 Recorded in Book 35397, Page 444, Official Records, Jan. 24, 1951 Grantors: Victor D. Weldon and Effiebell Weldon, husband and wife, Gladys E.Walsh, a widow and Georgia W. Brown and Henry Brown, wife and husband. State of California Grantee: Nature of Conveyance: Grant Deed Date of Conveyance: December 8, 1950 CS.B. 2401-3 Consideration: Granted for: (<u>Accepted for public purposes</u>) Description: The Southwesterly 55 feet of Lot 38 and all of Lots 39, 40, 42, 44, 45 and 63 of Tract No.9423, as per map recorded in Book 133, Pages 30 to 33 inclusive of Maps, in the office of the County Recorder of said County] SUBJECT to an easement for a right of way for State highway purposes over those portions of said lots included within a strip of land 100-feet wide and lying 50 feet on each side of the following described center line: Beginning at a point in the southeast line of said Tract No.9423, from which point a 2-inch iron pipe marking the most easterly corner of Lot 101 of said Tract No.9423, bears N.47 46'30" E., 73.05 feet; thence from said point of beginning, N.46° 26' 00" W., a distance of 155.93 feet; thence along a curve to the left, having a radius of 1500.00 feet, through an angle of 26° 20' 00", a distance of 689.41 feet; thence N. 72° 46' 00" W., a distance of 263.16 feet: thence along a curve to the right having a radius of a distance of 509.41 feet; thence N. 72° 40° 00" W., a distance of 263.16 feet; thence along a curve to the right having a radius of 1500.00 feet, through an angle of 14° 26' 00", a distance of 377.86 feet; thence N. 58° 20' 00" W., a distance of 592.34 feet; thence along a curve to the right having a radius of 1500.00 feet through an angle of 11° 24' 00", a distance of 298.45 feet; thence N.46°56' 00" W., a distance of 91.43 feet; thence along a curve to the left having a radius of 1500.00 feet through an angle of 8° 46' 08", a distance of 229.57 feet to a point in the north line of said Tract No. 9423, which point bears S. 89° 53' 00" E., a distance of 1354.65 feet from a point marking the northwest corner of said Tract No.9423. feet from a point marking the northwest corner of said Tract No.9423, as granted to the State of California by deed recorded in Book 7372, Page 104 of Official Records, in the office of said County Recorder.

ALSO SUBJECT to the privilege and right of the State of California to extend excavation and embankment slopes beyond the limits of the said 100 foot strip of land.

Conditions not copied. Accepted by State of California, December 20, 1950. #3012 Copied by Hostetler, March 16, 1951; compared by McWatters.

PLATTED ON IN	NDEX MAP NO. 62	BY Parsons 3/24/52
PLATTED ON CA	ADASTRAL MAP NO.	ВУ
PLATTED ON AS	SSESSOR'S BOOK NO. 104	ВҮ
CHECKED BY	CROSS REFERENCED	BY GARCIA 1-20-52

Recorded in Book 35397, Page 441, Official Records, Jan. 24, 1951 Grantors: Victor D. Weldon and Effiebell Weldon, husband and wife, Gladys E.Walsh, a widow; and Georgia W. Brown and Henry Brown, wife and husband.

<u>State of California</u> Grantee:

Nature of Conveyance: Grant Deed

Date of 'Conveyance: December 8, 1950 C.S.B. 2401-3 Consideration:

Granted for: <u>Freeway</u> Description: All of Lots 26, 27, 28, 29 85 and 86 of Tract No.9423, as per map recorded in Book 133, pages 30 to 33, incas per map recorded in book 133, pages 30 to 33, inc-lusive, of Maps, in the office of the County Recorder of said County, and that portion of Lot 87, of said Tract described as follows: Beginning at a point on the northerly line of said Lot 87, distant N.89° 50' 35" W., 595.17 feet from the southwesterly line of Weldon Drive, 50 feet wide, as shown on said map; thence along the boundaries of said Lot 87, through the following counts. the following courses:

(1) S. 89° 50' 35" E., 595.17 feet to said southwesterly line

of Weldon Drive, (2) S. 63° 54' 15" E., 57.72 feet to the corner common to said

Lots 87 and 26, and (3) S. 28° 17' 55" W., 334.97 feet to the southwesterly corner of said Lot 85; thence N. 56° 37' 00" W. 584.05 feet to said point of beginning.

Subject to an easement for State Highway purposes and the right and privilege to extend excavation and embankment slopes as granted to the State by deed recorded in Book 7372, page 104, of Official Records, in the office of the County Recorder of said County. This conveyance is made for the purposes of a freeway. Gonditions not copied.

Accepted by State of California, Jan. 8, 1951.

3013 Copied by Hostetler, March 16, 1951; compared by McWatters.

62 BY PARSONS 3/24/52 PLATTED ON INDEX MAP NO. PLATTED ON CADASTRAL MAP NO. BY PLATTED ON ASSESSOR'S BOOK NO. ΒY 10 G CHECKED BY CROSS REFERENCED BY Garcia 1-19-53

149

Recorded in Book 35399, page 396, Official Records, Jan. 24, 1951 Grantors: Dean E.Brewer and Beverly Eileen Brewer, husband and wife Grantee: <u>State of California</u> Nature of Conveyance: Grant Deed Date of Conveyance: November 9, 1950 CSB 2401-2 Consideration: Granted for: (<u>Accepted for public purposes</u>) Description: That portion of the southwest quarter of the northwest quarter of Section 14, T.3 N., R. 16W., S.B.B.& M., according to the official plat of the survey of said land on file in the Bureau of Land Management, described as follows: Beginning at the northwest corner of said southwest quarter of the north west quarter; thence S. 0°28'20" E., along the west line thereof, 300 feet; thence S. 87° 46' 00" E., 393.43 feet; thence N. 35° 50' 40" E., 200 feet to a point in the southwesterly line of the State Highway, 100 feet wide, as described in deed to the State of California, recorded in Book 7134 page 260 of Official Records, in the office of the County Recorder of said County, a radial line of the curve in said southwesterly line bears N.21° 37' 54" E., from said last mentioned point; thence Northwesterly along said southwesterly line, on a curve concave to the Northeast, having a radius of 1550 feet, a distance of 333.11 feet to the north line of said southwest quarter of the northwest quarter; thence S. 89° 31' 40" W., along said north line, 218.60 feet to the point of beginning beginning. Conditions not copied. Accepted by State of California, January 2, 1951. #3014 Copied by Hostetler, March 16, 1951; compared by ^McWatters. 62 BY PARSONS \$24/52 PLATTED ON INDEX MAP NO. PLATTED ON CADASTRAL MAP NO. BY PLATTED ON ASSESSOR'S BOOK NO. BY 104 CHECKED BY CROSS REFERENCED BY Garcia 1-9-53 Recorded in Book 35399, page 321, Official Records, Jan. 24, 1951 Grantors: William F. Donohue and Helen M.Donohue, husband and wife Grantee: <u>State of California</u> Nature of Conveyance: Grant Deed Date of Conveyance: December 12, 1950 CSB 2401-2 Consideration: Granted for: <u>Highway</u> Description: That portion of the Northwest quarter of the Northeast quarter of Section 15, T.3 N.,R.16W.,S.B.B.& M.,accord-ing to the official plat of the survey of said land on file in the Bureau of Land Management, described as follows: Beginning at a point on the easterly line of said Northwest quarter of the Northeast quarter of Section 15, distant 442.00 feet Northerly along said line from a 3" iron pipe marking the southeasterly corner of said Northwest quarter of the marking the southeasterly corner of said Northwest Quarter of the Northeast Quarter, said point being the point of intersection of said easterly line with the southerly line of that certain parcel of land conveyed to the State of California by deed recorded July 6, 1929 in Book 8239, page 67, Official Records, in the office of the County Recorder of said County; thence from said point of beginning, West-erly along said southerly line a distance of 417.42 feet to a line parallel with said easterly line; thence Southerly along said par-allel line to a line parallel with and distant 208.71 feet Southerly, measured at right angles, from said southerly line of the parcel of land so conveyed to the State of California; thence Easterly along said last mentioned parallel line to said easterly line; thence Northerly along said easterly line to said point of beginning. Northerly along said easterly line to said point of beginning. Conditions not copied.

Said land is subject to the privilege and right to extend drainage

structures and and excavation and embankment slopes beyond the limits of State Highway where required for construction and main-tenance of said Highway, as granted by the hereinabove mentioned deed to the State of California.

Accepted by State of California, January 10, 1951. #3015 Copied by Hostetler, March 16, 1951; compared by McWatters.

62 BY PARSONS 3/24/-2 PLATTED ON INDEX MAP NO. PLATTED ON CADASTRAL MAP NO. ΒY PLATTED ON ASSESSOR'S BOOK NO. 104 BY

CROSS REFERENCED BY Garcia 1-9-53 CHECKED BY

Recorded in Book 35399, page 342, Official Records, Jan. 24, 1951 Grantors: William Everhard and Ellanor J. Everhard, husband & wife Grantee: <u>State of California</u> Nature of Conveyance: Grant Deed M. M. 136 Date of Conveyance: December 13, 1950 C.S.B-1804 Consideration: Granted for: Public highway

Description: That portion of the south 14 acres of Government Lot 2 in the Northwest 1/4 of Section 30, T.6 N., R.11W., S.B.B.& M., according to the official plat of the survey of said land on file in the Bureau of Land Management,

described as follows: Beginning at a point in the north line of that certain parcel of land described in deed to the County of Los Angeles recorded in Book 330 at page 243 of Official Records in the office of the County Recorder of said County, distant N.0°36'05" W.,20.00 feet from a point in the south line of said Lot 2 which is distant along said south line N.89°23'55"E.,395.52 feet from the southwest corner of said lot, said point of beginning being the beginning of a curve, concave Southerly having a radius being the beginning of a curve, concave Southerly having a radius of 2080.00 feet, said curve being tangent at the easterly end there-of to a line parallel with and distant 50.00 feet Northerly, measured at right angles, from said south line of Lot 2; thence Easterly along said curve from a tangent bearing N.79° 39' 20" E., through an angle of 9° 44' 35", an arc distance of 353.70 feet to point of tangency with said parallel line; thence along said parallel line, N. 89° 23' 55" E., to the east line of said Lot 2; thence Southerly along said east line, 30.00 feet to the north line, or the East-erly prolongation of said north line, of said certain parcel of land so described; thence Westerly along said north line to the point of beginning. point of beginning.

Accepted by State of California, Jan. 9, 1951. #3016 Copied by Hostetler, March 16, 1951; compared by McWatters.

)_

65 BY PARSONS 3/21/52 PLATTED ON INDEX MAP NO.

PLATTED ON CADASTRAL MAP NO. BY PLATTED ON ASSESSOR'S BOOK NO. 124-1' BY CROSS REFERENCED BY G.E. Reid 8-12-52 CHECKED BY

E-104

152 Recorded in Book 35399, page 363, Official Records, Jan. 24, 1951 Grantors: Wade H.Overton, a single man and Gwyn L.Sauerwein, a married woman, who acquired title as Gwyn L.Overton, a single woman C. S. 8- 191-11 State of California Grantee: Nature of Conveyance: Grant Deed Date of Conveyance: December 12, 1950 Consideration: Granted for: <u>Public highway</u> Description: A strip of land 10.00 feet wide, being the northerly Description: A strip of land 10.00 feet wide, being the northerly 10.00 feet of Lot 20 of Tract No. 10034, as per map recorded in Book 146, pages 51 to 57, of Maps, in the office of the County Recorder of said County. EXCEPTING therefrom the easterly 25.00 feet. Accepted by State of California, Dec. 28, 1950. #3017 Copied by Hostetler, March 16, 1951; compared by McWatters. 36 PLATTED ON INDEX MAP NO. 36 BY Danvers 10-8-51 PLATTED ON CADASTRAL MAP NO. BY 715-2 PLATTED ON ASSESSOR'S BOOK NO. BY CHECKED BY CROSS REFERENCED BY Donegan 5-24-51 Recorded in Book 35423, page 234, Official Records, Jan. 26, 1951 Granter: W. T. Fagen and C. O. Fagen, husband and wife. Grantee: State of California Nature of Conveyance: Grant Deed Date of Conveyance: December 8, 1950 F.M. 12037-1 Consideration: (Accepted for Public Purposes) Those portions of Lots 16 and 17 of the Kenoak Tract, as per map recorded in Book 13 at Page 2 of Maps, in the office of the County Recorder of said County, Granted for: Description: described as follows: Beginning at a point in the southeasterly line of said Lot 16, distant N. 57°08'00" E., 6.49 feet from the southwesterly corner of said Lot 16; thence N. 1°51'00" W., 115.23 feet to the beginning of a curve concave Southeasterly and having a radius of 60.00 feet; thence Northeasterly along said curve to the intersection thereof with the easterly line of the Westerly 4.00 feet of said Lot 17; thence Southerly along said easterly line to the southeasterly line of acid Lot 17; thence slows the southeasterly line of said Lot 17; thence along the southeasterly lines of said Lots 17 and 16, S. 57°08'00" W., to the said point of beginning. Accepted by the State of California December 28, 1950 #3510 Copied by McWatters March 15, 1951; Compared by Hostetler. 49 BY OUTCH 2-20-52 49 PLATTED ON INDEX MAP NO. PLATTED ON CADASTRAL MAP NO. BY PLATTED ON ASSESSOR'S BOOK NO. 340-1 BY Donegan 6-22-51 CHECKED BY CROSS REFERENCED BY

}

E-104 E-104 Recorded in Book 35423, page 241, Official Records, Jan. 26, 1951 Chester E. Hurd and Mary I. Hurd, husband and wife. State of California Grantor: Grantee: Nature of Conveyance: Grant Deed Date of Conveyance: December 5, 1950 C.S.B-1690-3 Consideration: Granted For: (Accepted for Public Purposes) Description: Lot 81 of Tract No. 7022, as per map recorded in Book 75 at Page 87 of Maps, in the office of the County Recorder of said County. EXCEPT therefrom the northerly 32 feet thereof. Accepted by the State of California December 21, 1950

#3511 Copied by McWatters March 16, 1951; Compared by Hostetler. PLATTED ON INDEX MAP NO. 44 BY Danvers 10-24-51 PLATTED ON CADASTRAL MAP NO. BY PLATTED ON ASSESSOR'S BOOK NO. 450-3 BY

CHECKED BY

<u>)</u>

÷

1

·Į -

1 -

ŕ

Ť

1

ι, (

CROSS REFERENCED

BY G.E. Reid 10-23-51

Recorded in Book 35423, page 236, Official Records, Jan. 26, 1951 Grantor: Jewel A. Bostick and Emma B. Bostick, hus. & wife. Grantee: <u>State of California</u> Nature of Conveyance: Grant Deed (MM. 137)

Date of Conveyance: December 15, 1950 Consideration:

Granted for: Public Highway

PARCEL 1. That portion of Lot 8 of Section 29 as per map showing a portion of Palmdale Colony Lands, T. 6 N., R. 11 W., S.^B.M., recorded in Book 11, Pages Description:

6 N., R. 11 W., S.^D.M., recorded in Book 11, Pages 11 and 12 of Miscellaneous Records, in the office of the County Recorder of said County, described as follows: Beginning at the southeast corner of said Lot 8; thence along the easterly line of said lot, N. 0°50'20" W., 63.54 feet; thence S. 40917'49' W., 30.13 feet to a curve, concave Northerly, having a radius of 1920.00 feet and being tangent at the westerly end thereof to a line parallel with and distant Northerly 20.00 feet, measured at right angles, from the south line of said Lot 8; thence Westerly along said curve from a tangent bearing S. 81°43'09" W., through an angle of 8°23'01", an arc distance of 280.94 feet to point of tangency thereof with said parallel line; thence along said parallel line N. 89°53'50" W., 1033 feet, more or less, to the westerly line of said Lot 8; thence W., 1033 feet, more or less, to the westerly line of said Lot 8; thence southerly along said westerly line 20.00 feet to the southwest corner of said lot; thence along the south line of Lot 8, S. 89°53'50" E.,

to the point of beginning. <u>PARCEL 2.</u> Those portions of Lots 9 and 10 of said Section 29 as per map showing a portion of Palmdale Colony Lands, Participant of said described as follows: Beginning at the northeast corner of said Lot 9; thence along the easterly line of said lot, S. 0°50'20" E., a distance of 20.00 feet; thence N. 45°45'54" W., 28.29 feet to a curve, concave Northerly, having a radius of 2020.00 feet and being tangent at the westerly end thereof to a line parallel with and dis-tant 20.00 feet Southerly, measured at right angles, from the north line of said Lots 9 and 10; thence Westerly along said curve, from a tangent bearing S. 82°05'38" W., through an angle of 8°00'32", an arc distance of 282.36 feet to said point of tangency with said para-llel line; thence along said parallel line N. 89°53'50" W., to the Westerly line of said Lot 10: thence Northerly along said Westerly westerly line of said Lot 10; thence Northerly along said Westerly line, 20.00 feet to the northwest corner of said Lot 10; thence along the north line of Lots 10 and 9, S. 89°53'50" E., to the point of beginning.

154 Subject to an easement for public road and highway purposes over that portion of above described Parcel 1, described in deed to the County of Los Angeles, recorded in Book 1325, Page 226 of Official Records, in the office of said Recorder. Accepted by the State of California January 16, 1951 #3512 Copied by McWatters March 16, 1951; Compared by Hostetler. PLATTED ON INDEX MAP NO. 65 BY PARSONS 3/21/52 PLATTED ON CADASTRAL MAP NO. BY PLATTED ON ASSESSOR'S BOOK NO. 173 BY CHECKED BY BY IWAMOTO 1-31-55. CROSS REFERENCED Recorded in Book 35423, page 243, Official Records, Jan. 26, 1951 Grantor: Joe B. Flager and Jane Flager, husband and wife. Grantee: <u>State of California</u> Nature of Conveyance: Grant Deed Date of Conveyance: December 1, 1950 M. M. 133 Consideration: Granted for: (<u>Accepted for Public Purposes</u>) Description: Lot 27 of Tract No. 575, as shown on map recorded in Book 16, page 189 of Maps, in the office of the County Recorder of said County. Accepted by the State of California December 18, 1950 #3513 Copied by McWatters March 16, 1951; Compared by Hostetler. BY DUTCH 3-3-52 41 PLATTED ON INDEX MAP NO. PLATTED ON CADASTRAL MAP NO. BY PLATTED ON ASSESSOR'S BOOK NO. 224. BY · CHECKED BY CROSS REFERENCED ΒY Ehnes 6-16-55 Recorded in Book 35423, page 245, Official Records, Jan. 26, 1951 Grantor: Bertha C. Samson, a widow Grantee: State of California Nature of Conveyance: Grant Deed Date of Conveyance: December 19, 1950 Consideration Granted For: <u>Public Highway</u> Description: A strip of land 10.00 feet wide, being thenortherly 10.00 feet of Lot 38 of Tract No. 10034, as per map recorded in Book 146, pages 51 to 57 of Maps, in the office of the County Recorder of said County. EXCEPTING therefrom the easterly 25.00 feet. Accepted by the State of California January 8, 1951 #3514 Copied by McWatters March 16, 1951; Compared by Hostetler. 36 BY Danvers 10-8-51 - PLATTED ON INDEX MAP NO. 36 PLATTED ON CADASTRAL MAP NO. BY 715-2 PLATTED ON ASSESSOR'S BOOK NO. BY CROSS REFERENCED CHECKED BY BY Donegan 5-24-51

Recorded in Book 35423, page 249, Official Records, Jan. 26, 1951 Marie A. Grossmann, married woman as her separate property. State of California Grantor: Grantee: C.S.B- 191-11 Nature of Conveyance: Grant Deed December 12, 1950 Date of Conveyanc: Consideration: Granted for: <u>Public Highway</u> Description: A strip of land 10.00 feet wide, being the northerly 10.00 feet of Lot 24 of Tract No. 10034, as per map recorded in Book 146, pages 51 to 57, of Maps, in the office of the County Recorder of said County. Accepted by the State of California December 28, 1950 #3515 Copied by McWatters March 26, 1951; Compared by Hostetler. 36 BY Danvers 10-8-51 PLATTED ON INDEX MAP NO. PLATTED ON CADASTRAL MAP NO. BY PLATTED ON ASSESSOR'S BOOK NO. 715-2 BY CHECKED BY CROSS REFERENCED BY Donegan 5-24-51 Recorded in Book 35423, page 253, Official Records, Jan. 26, 1951 Grantor: Joseph Jacubowitz and Eva Jacubowitz, husband and wife. Grantee: <u>State of California</u> Nature of Conveyance: Grant Deed Date of Conveyance: December 7, 1950 C. S. B - 19 1-11 Consideration: Public Highway A strip of land 10.00 feet wide, being the northerly 10.00 feet of Lot 21 of Tract No. 10034, as per map Granted for: Description: recorded in Book 146, pages 51 to 57, of Maps, in the office of the County Recorder of said County. Accepted by the State of California January 10, 1951 #3516 Copied by McWatters March 16, 1951; Compared by Hostetler. 36 BY Danvers 10-8-51 PLATEED ON INDEX MAP NO. ЗĆ PLATTED ON CADASTRAL MAP NO. BY PLATTED ON ASSESSOR'S BOOK NO. 715-2 BY BY Donegan 5-24-51 CHECKED BY CROSS REFERENCED Recorded in Book 35432, page 324, Official Records, Jan. 29, 1951 Grantor: Bella Silver, a single woman. State of California C. S. B- 19/-11 Grantee: Nature of Conveyance: Grant Deed Date of Conveyance: December 18, 1950 Consideration: Granted For: Public Highway A strip of land 10.00 feet wide, being the northerly 10.00 feet of the easterly 25.00 feet of Lot 14 of Tract No. 10034, as per map recorded in Book 146, pages 51 to 57, of Maps, in the office of the County Recorder of said County. Description: Accepted by the State of California January 8, 1951 #3308 Copied by Schwartz March 19, 1951; Compared by Hostetler.

E-104

156 30 36 BY Danvers 10-8-51 PLATTED ON INDEX MAP NO. PLATTED ON CADASTRAL MAP NO. ΒY PLATTED ON ASSESSOR'S BOOK NO. 715-2 BY Donegan 5-24-51 CHECKED BY CROSS REFERENCED BY Recorded in Book 35432, page 326, Official Records, Jan. 29, 1951 Grantor: Albert J. Sobraske and Marie Sobraske, husband and wife. Grantee: <u>State of California</u> Nature of Conveyance: Grant Deed C. S. 8-191-11 Date of Conveyance: December 22, 1950 Consideration: Public Highway Purposes A strip of land 10.00 feet wide, being the northerly Granted For: Description: 10.00 feet of Lot 14 of Tract No. 10034, as per map recorded in Book 146, pages 51 to 57, of Maps, in the office of the County Recorder of said County. EXCEPTING therefrom the easterly 25.00 feet. Accepted by the State of California January 10, 1951 #3309 Copied by Schwartz March 19, 1951; Compared by Hostetler. 36 BY Danvers 10-8-51 PLATTED ON INDEX MAP NO. 3:= 1 PLATTED ON CADASTRAL MAP NO. BY PLATTED ON ASSESSOR'S BOOK NO. 715-2 BY CHECKED BY CROSS REFERENCED BY Donegan 5-24-51 Recorded in Book 35431, page 439, Offical Records, Jan. 29, 1951 Grantor: Carrie Roberts, a widow Grantee: State of California Nature of Conveyance: Quitclaim Deed Date of Conveyance: November 16, 1950 C.S. B-1668-2 Consideration: This quitclaim deed is made for the purposes of a Granted For: freeway. Conditions not copied. That portion of Lot 50 of Tract No. 9856 as shown on map recorded in Book 140, pages 24 and 25 of Maps, in the office of the County Recorder of said County, described as follows: Beginning at a one and one-half Description: in iron pipe marking the most westerly corner of said Tract No.9856; thence along the northwesterly line of said Tract No. 9856, N. 53° 25' 25" E., 375.68 feet; thence S. 49° 08' 25" E., 84.89 feet to a point in the southwesterly line of said Lot 50, said point being the TRUE POINT OF BEGINNING of this description; thence continuing S. 49 • 08' 25" E., 58.86 feet to the southeasterly line of said Lot 50; thence along said southeasterly line, S. 59 • 20' 35" W., 12.72 feet to the most southerly corner of said Lot 50; thence along the southwesterly line of said Lot 50, N. 36° 39' 25" W., 57.47 feet to said True Point of Beginning. Conditions not copied. Accepted by the State of California December 5, 1950 #3310 Copied by Schwartz March 19, 1951; Compared by Hostetler. 36 BY Parsons 4/22/52 PLATTED ON INDEX MAP NO. PLATTED ON CADASTRAL MAP NO. BY 350-1 BY PLATTED ON ASSESSOR'S BOOK NO. CHECKED, BY CROSS REFERENCED BY REID 9-10-52

Recorded in Book 35432, page 333, Official Records, Jan. 29, 1951 Grantor: John R. Flores, also known as John Flores; and Josephine Flores, also known as Josephine Villalorros Flores, husband and wife.

Grantee: State of California

Nature of Conveyance: Grant Deed

Date of Conveyance: November 16,1950 Consideration: Granted For: <u>Public Highway Purposes</u>

Granted For: Description:

That portion of Lot 50 of Tract No. 9856 as shown on map recorded in Book 140, pages 24 and 25 of Maps, in the office of the County Recorder of said County, described as follows:

Beginning at a one and one-half inch iron pipe marking the most westerly corner of said Tract No. 9856; thence along the northwesterly line of said Tract No. 9856, N. 53° 25' 25" E., 375.68 feet; thence S. 49° 08' 25" E., 84.89 feet to a point in the southwesterly line of said Lot 50, said point being the TRUE POINT OF BEGINNING of this description; thence continuing S. 49° 08' 25" E., 58.86 feet to the southeasterly line of said Lot 50; thence along said southeasterly line, S. 53° 20' 35" W., 12.72 feet to the most southerly corner of said Lot 50; thence along the southwesterly line of said Lot 50, N. 36° 39' 25" W., 57.47 feet to said True Point of Beginning.

This conveyance is made for the purposes of a freeway and the grantors hereby release and relinquish to the grantee any and all abutter's rights of access, appurtenant to grantors' remaining property, in and to said freeway, over and across that certain course described above as having a bearing of S. $49 \circ 08' 25"$ E., and a length of 58.86 feet. The grantors understand that the present intention of the grantee is to construct and maintain a public highway on the lands hereby conveyed in fee and the grantors, for themselves, their successors and assigns, hereby waive claims for any and all damages to grantors' remaining property contiguous to the property hereby conveyed by reason of the location, construction, landscaping or maintenance of said highway.

Accepted by the State of California December 5, 1950 #3311 Copied by Schwartz March 19, 1951; Compared by Hostetler.

PLATTED ON INDEX MAP NO.36 BY Parsons 4/22/52PLATTED ON CADASTRAL MAP NO.BYPLATTED ON ASSESSOR'S BOOK NO. 2560-7BYCHECKED BYCROSS REFERENCEDBYRecorded in Book 35431, page 437, Official Records, Jan. 29, 1951Grantor:Elmer E. Cain and Ruth E. Cain, husband and wife.Grantee:State of CaliforniaNature of Conveyance:Great December 28, 1950Granted For:(Accepted for Public Purposes)Description:Lot 12 of Washington Park, as shown on map recorded in Book 11, Pages 74 and 75 of Maps, in the office of the County Recorder of said County.Accepted by the State of California January 16, 1951#3312 Copied by Schwartz March 19, 1951; Compared by Hostetler.PLATTED ON CADASTRAL MAP NO.4/ By DUTCH- 3-3-52PLATTED ON CADASTRAL MAP NO.BYPLATTED ON ASSESSOR'S BOOK NO. 2.2.4BYCHECKED BYCROSS REFERENCEDBYCHOSS REFERENCEDBYEhnes 4-27-55E-104				,		_		- 	
 PLATTED ON ASSESSOR'S BOOK NO. 356-/ BY CHECKED BY CROSS REFERENCED BY REID 9-10-52 Recorded in Book 35431, page 437, Official Records, Jan. 29, 1951 Grantor: Elmer E. Cain and Ruth E. Cain, husband and wife. Grantee: State of California Nature of Conveyance: Grant Deed M.M. 133 Date of Conveyance: December 28, 1950 Granted For: (Accepted for Public Purposes) Description: Lot 12 of Washington Park, as shown on map recorded in Book 11, Pages 74 and 75 of Maps, in the office of the County Recorder of said County. Accepted by the State of California January 16, 1951 #3312 Copied by Schwartz March 19, 1951; Compared by Hostetler. PLATTED ON INDEX MAP NO. 4/ By DUTCH- 3-3-52 PLATTED ON CADASTRAL MAP NO. BY PLATTED ON ASSESSOR'S BOOK NO. 224 BY CHECKED BY CROSS REFERENCED BY Ethnes 4-27-55 		PLATTED ON	INDEX MAP NO	•	36	BY Pa	rsons	¢/22/52	
CHECKED BY CROSS REFERENCED BY REID 9-10-52 Recorded in Book 35431, page 437, Official Records, Jan. 29, 1951 Grantor: Elmer E. Cain and Ruth E. Cain, husband and wife. Grantee: State of California Nature of Conveyance: Grant Deed M.M. 133 Date of Conveyance: December 28, 1950 Granted For: (Accepted for Public Purposes) Description: Lot 12 of Washington Park, as shown on map recorded in Book 11, Pages 74 and 75 of Maps, in the office of the County Recorder of said County. Accepted by the State of California January 16, 1951 #3312 Copied by Schwartz March 19, 1951; Compared by Hostetler. PLATTED ON INDEX MAP NO. PLATTED ON CADASTRAL MAP NO. PLATTED ON ASSESSOR'S BOOK NO. 224 BY CHECKED BY CROSS REFERENCED BY Ethnes 4-27-55		PLATTED ON	CADASTRAL MA	P NO.		BY			
Recorded in Book 35431, page 437, Official Records, Jan. 29, 1951 Grantor: Elmer E. Cain and Ruth E. Cain, husband and wife. Grantee: State of California Nature of Conveyance: Grant Deed <i>M.M. 133</i> Date of Conveyance: December 28, 1950 Granted For: (Accepted for Public Purposes) Description: Lot 12 of Washington Park, as shown on map recorded in Book 11, Pages 74 and 75 of Maps, in the office of the County Recorder of said County. Accepted by the State of California January 16, 1951 #3312 Copied by Schwartz March 19, 1951; Compared by Hostetler. PLATTED ON INDEX MAP NO. <i>41</i> AJ By <i>DUTCH- 3-3-52</i> PLATTED ON CADASTRAL MAP NO. BY PLATTED ON ASSESSOR'S BOOK NO. 224 BY CHECKED BY CROSS REFERENCED BY <i>Ethnes</i> <i>4-27-55</i>		PLATTED ON .	ASSESSOR'S B	00K NO. 350	-/	BY			
Grantor: Elmer E. Cain and Ruth E. Cain, husband and wife. Grantee: <u>State of California</u> Nature of Conveyance: Grant Deed <i>M.M. 133</i> Date of Conveyance: December 28, 1950 Granted For: (<u>Accepted for Public Purposes</u>) Description: Lot 12 of Washington Park, as shown on map recorded in Book 11, Pages 74 and 75 of Maps, in the office of the County Recorder of said County. Accepted by the State of California January 16, 1951 #3312 Copied by Schwartz March 19, 1951; Compared by Hostetler. PLATTED ON INDEX MAP NO. PLATTED ON CADASTRAL MAP NO. PLATTED ON ASSESSOR'S BOOK NO. 224 BY CHECKED BY CROSS REFERENCED BY <i>Ethnes</i> <i>A-27-55</i>	`	CHECKED BY	CROS	S REFERENCED		Β Υ	REID	9-10-52	
Grantor: Elmer E. Cain and Ruth E. Cain, husband and wife. Grantee: <u>State of California</u> Nature of Conveyance: Grant Deed <i>M.M. 133</i> Date of Conveyance: December 28, 1950 Granted For: (<u>Accepted for Public Purposes</u>) Description: Lot 12 of Washington Park, as shown on map recorded in Book 11, Pages 74 and 75 of Maps, in the office of the County Recorder of said County. Accepted by the State of California January 16, 1951 #3312 Copied by Schwartz March 19, 1951; Compared by Hostetler. PLATTED ON INDEX MAP NO. PLATTED ON CADASTRAL MAP NO. PLATTED ON ASSESSOR'S BOOK NO. 224 BY CHECKED BY CROSS REFERENCED BY <i>Ethnes</i> <i>A-27-55</i>			• . •.	· · · · ·			·		• _
PLATTED ON CADASTRAL MAP NO.BYPLATTED ON ASSESSOR'S BOOK NO.2.2.4BYCHECKED BYCROSS REFERENCEDBYEhnes4-27-55		Grantor: E Grantee: <u>S</u> Nature of C Date of Con Granted For Description Accepted by #3312 Copie	<pre>lmer E. Cain tate of Cali onveyance: veyance: De (Accepted : Lot 12 of Book 11, County Re the State o d by Schwart</pre>	and Ruth E. C fornia Grant Deed cember 28, 195 for Public Pur Washington Pa Pages 74 and 7 corder of said f California J z March 19, 19	Sain, pose pose irk, 75 of Cou Fanua 51;	hus as s Map nty. ry 1 Comp	band a M. hown o s, in 6, 195 ared b	nd wife. <i>M. 133</i> n map reco the office l y Hostetle	orded in of the er.
PLATTED ON ASSESSOR'S BOOK NO. 224 BY CHECKED BY CROSS REFERENCED BY Ethnes 4-27-55		· · ·							
CHECKED BY CROSS REFERENCED BY Ethnes 4-27-55									
							I		
		CHECKED BY	CROS	S REFERENCED		BY	-	-	
		E-104				-	2	- 7	and and a state

C. S. B- 1666-2

158

Recorded in Book 35432, page 328, Official Records, Jan. 29, 1951 Grantor: Stephen W. Key, and Eva E. Key, nusband and wife. State of California Grantee: Nature of Conveyance: Grant Deed Date of Conveyance: December 20, 1950 M.M. 133 Granted For: (<u>Public Purposes - Accepted For</u>) Description: Lot 10 of Tract No. 575, as shown on map recorded in Book 10, Page 189 of Maps, in the office of the County Recorder of said County. Accepted by the State of California January 9, 1951 #3313 Copied by Schwartz March 19, 1951; Compared by Hostetler. 4/ BY OUTCH 3-3-52 2 PLATTED ON INDEX MAP NO. PLATTED ON CADASTRAL MAP NO. BY PLATTED ON ASSESSOR'S BOOK NO. BY 2 7 2 CHECKED BY CROSS REFERENCED BY Ehnes 6-16-55 Recorded in Book 35432, page 330, Official Records, Jan. 29, 1951 Effie C. Prickett, a widow. State of California Grantor: Grantee: (MM. 138) Nature of Conveyance: Grant Deed M. M. 137 Date of Conveyance: December 11, 1950 Consideration: Granted For: Public Highway That portion of the E. 1/2 of the N.W. 1/4 of the S.E. 1/4 of Section 28, T. 6 N., R. 11 W., S.B.B. & Description: M., according to the official plat of the survey of said land on file in the Bureau of Land Management, contained within the following described boundaries; Beginning at a point in the north line of said N.W. 1/4 of the S.E. 1/4, distant N. 88° 49' 50" W., 967.73 feet from the northeast corner of said N.W. 1/4; thence S. 1° 10' 10" W., 50.00 feet to a line parallel with and 50 feet Southerly, measured at right angles, from said north line; thence Southeasterly along a curve, concave to the Southwest, having a radius of 950.00 feet and being tangent to the Southwest, having a radius of 950.00 feet and being tangent to said parallel line, being also tangent, at the Southerly terminus thereof, to a line parallel with and distant 50.00 feet Westerly, measured at right angles, from the east line of said N.W. 1/4, through an angle of 88° 07' 15", an arc distance of 1461.10 feet to point of tangency with last mentioned parallel line; thence along said line, S. 0° 42' 35" E., to the south line of said N.W. 1/4 of the S.E. 1/4; thence Easterly along said south line 50.00 feet to the southeast corner of said N.W. 1/4; thence along the east line of said N.W. 1/4 of the S.E. 1/4, N. 0° 42' 35" W., 827.13 feet to a point which is distant Southerly along said line 457.11 feet from the northeast corner of said N.W. 1/4 of S.E. 457.11 feet from the northeast corner of said N.W. 1/4 of S.E. 1/4; thence S. 89° 17' 25" W., 82.53 feet to a curve, concave to the Southwest, having a radius of 1050.00 feet and being concentric the Southwest, having a radius of 1050.00 feet and being concentric with above described curve having a radius of 950.00 feet; thence Northwesterly along said concentric curve, from a tangent bearing N. 29° 45' 29" W., through an angle of 25° 46' 59", an arc distance of 472.48 feet; thence N. 1° 10' 10" E., 121.79 feet to said north line of the N.W. 1/4 of the S.E. 1/4; thence along said north line, N. 88° 49' 50" W., 575,55 feet to the point of beginning. Sup: to the right of pub.in/and to those por thereof deeded to Co. of Accepted by the State of California January 10, 1951. #3314 Copied by Schwartz March 19, 1951; Compared by Hostetler. PLATTED ON INDEX MAP NO. 65 BY PARSONS 3/21/52 PLATTED ON CADASTRAL MAP NO. ΒY PLATTED ON ASSESSOR'S BOOK NO. BY 173 CHECKED BY CROSS REFERENCED BY IWAMOTO 1-31-55.

Recorded in Book 35431, page 442, Official Records, Jan. 29, 1951 Grantor: Amos N. Metcalf and Florence J. Metcalf, husband wife. Grantee: <u>State of California</u> Nature of Conveyance: Grant Deed C.S. B-1690-3 Date of Conveyance: December 15, 1950 Consideration: (Accepted for Public Purposes) The northerly 45 feet of Lots 1 and 2 in Block 6 of Grantea For: Description: Ramona Park, as per map recorded in Book 11 at Pages 114 and 115, of Maps, in the office of the County Recorder of said County. Accepted by the State of California January 8, 1951. #3315 Copied by Schwartz March 19, 1951; Compared by Hostetler. 8 BY G.E.R. PLATTED ON INDEX MAP NO. PLATTED ON CADASTRAL MAP NO. BY PLATTED ON ASSESSOR'S BOOK NO. A 50-1 BY CHECKED BY CROSS REFERENCED BY G.E.REID 10-23-5! Recorded in Book 35432, page 337, Official Records, Jan. 29, 1951 Grantor: Henry A. Nichols and May H. Nichols Grantee: <u>State of California</u> Nature of Conveyance: Quitclaim Deed F.M. 12037-1 Date of Conveyance: December 15, 1950 Consideration: Granted For: (Accepted for Public Purposes) Lots 25 and 26 of Tract N. 12934, as per map recorded in Book 246, at pages 22 and 23, of Maps in the office Description: of the County Recorder of said County. Accepted by the State of California January 24, 1951. #3316 Copied by Schwartz March 19, 1951; Compared by Hostetler. A= 49 BY DUTCH 2-20-52 PLATTED ON INDEX MAP NO. PLATTED ON CADASTRAL MAP NO. BY PLATTED ON ASSESSOR'S BOOK NO. BY CROSS REFERENCED BY Donegan 6-22-51 CHECKED BY Recorded in Book 35431, page 444, Official Records, Jan. 29, 1951 Grantor: John Martin Corrington and Evelyn Rosemarie Corrington; h.& W. Grantee: <u>State of California</u> Nature of Conveyance: Grant Deed Date of Conveyance: November 27, 1950 F.M. 12037-1 Consideration: (<u>Accepted for Public Purposes</u>) Lot 25 of Tract No. 12934, as per map recorded in Book 246, at pages 22 and 23, of Maps in the office of the Granted For: Description: County Recorder of said County Accepted by the State of California January 10, 1951 #3317 Copied by Schwartz March 19, 1951; Compared by Hostetler. 49 BY DUTCH 2-20-52 1 C PLATTED ON INDEX MAP NO. PLATTED ON CADASTRAL MAP NO. BY PLATTED ON ASSESSOR'S BOOK NO. 340-1 BY CROSS REFERENCED BY Donegan 6-22-51 CHECKED BY

E-104

1.

160

Recorded in Book 35431, page 447, Official Records, Jan. 29, 1951 Grantor: Victor D. Weldon and Effiebell Weldon, husband and wife, Gladys E. Walsh, a widow, and Georgia W. Brown and Henry Brown, wife and husband

Grantee: <u>State of California</u> Nature of Conveyance: Grant Deed

Date of Conveyance: December 8, 1950 C.S.B. 2401-3

Consideration:

Description:

Granted For:

(<u>Accepted for Public Purposes</u>) The northeasterly 15 feet of Lot 72 and all of Lots 34, 35, 36, 73 and 74, all in Tract No. 9423, as per map recorded in Book 133, pages 30 to 33, inclusive of Maps, in the office of the County Recorder of said County.

Subject to an easement for easement for right of way for State highway purposes over those portions of said Lots 34, 35, 36, 73 and 74 included within a strip of land 100 feet wide and lying 50 feet on each side of the following described center line: Beginning at a point in the southeast line of said Tract No. 9423, from which point a 2-inch iron pipe marking the most easterly corner of Lot 101 of said Tract No. 9423, bears N. 47° 46' 30" E., 73.05 feet; thence from said point of beginning, N. 46° 26' 00" W., (3.05 feet; thence from said point of beginning, N. 40, 20, 00, W., a distance of 155.93 feet; thence along a curve to the left having a radius of 1500.00 feet, through an angle of 26, 20, 00, a distance of 689.41 feet; thence N. 72, 46, 00, W., a distance of 263.16 feet; thence along a curve to the right having a radius of 1500.00 feet; through an angle of 14, 26, 00, a distance of 377.86 feet; thence N. 58, 20, 00, W., a distance of 592.34 feet; thence along a curve to the right having a radius of 1500.00 feet through an angle of 11° 24' 00", a distance of 298.45 feet; thence N. 46° 56' 00" W., a distance of 91.43 feet; thence along a curve to the left, having a radius of 1500.00 feet, through an angle of 8° 46' 08", a distance of 229.57 feet to a point in the north line of said Tract No. 9423., which point bears S. 89° 53' 00" E., a distance of 1354.65 feet from a point marking the northwest corner of said Tract No. 9423., as granted to the State of California, by deed recorded in Book 7372, page 104, of Official Records, in the office of said County Recorder. ALSO SUBJECT to the right of the State of California to extend ex-

cavation and embankment slopes upon said lots, beyond the limits of the said 100-foot strip of land, as granted by said deed to the State of California. Conditions not copied. State of California. Conditions not copied. Accepted by State of California, January 10, 1951.

BY

#3318 Copied by Schwartz March 19, 1951; Compared by Hostetler.

PLATTED ON INDEX MAP NO. 62 BY PARSONS 3/24/52

PLATTED ON CADASTRAL MAP NO.

104 BY PLATTED ON ASSESSOR'S BOOK NO.

CHECKED BY

CROSS REFERENCED

BY Garcia 1-20-53

5.0

Recorded in Book 35423, page 257, Official Records, Jan. 26, 1951 Grantor: Gust A. Roumeliotis, a widower C. S. C. 181-11 Grantee: <u>State of California</u> Nature of Conveyance: Grant Deed Date of Conveyance: December 29, 1950 Consideration: Granted for: Public highway Description: A strip of land 10.00 feet wide, being the northerly 10.00 feet of Lot 3 of Tract No. 10034, as per map recorded in Book 146, pages 51 to 57 of Maps, in the office of the County Recorder of said County.

Accepted by the State of California, January 10, 1950 #3517 Copied by McWatters March 20, 1951; compared by Hostetler.

36BY Danvers 10-8-51 36 PLATTED ON INDEX MAP NO. PLATTED ON CADASTRAL MAP NO. BY PLATTED ON ASSESSOR'S BOOK NO. 715-2 BY BY Donegan 5-24-51 CHECKED BY CROSS REFERENCED

Recorded in Book 35442, page 289, Official Records, Jan. 30 1951 Entered in Judgment Book 2233, page 291, Jan. 23, 1951 THE STATE OF CALIFORNIA, acting by and through the State Public No. 548173 Plaintiff, Works Board, FINAL ORDER AND DECREE vs CHARLES H. HODGDEN and KATHERINE SCHIERHOLZ HODGDEN, formerly OF CONDEMNATION AS TO

Katherine Schierholz, his wife, M.R. 4-352 PARCEL 5. et al. Defendants. IT IS NOW ORDERED, ADJUDGED AND DECREED that the fee simple

title to Parcel 5, hereinafter described, for the public purpose described in the complaint of plaintiff heretofore filed in the above-entitled proceeding, be and the same is finally condemned for the public use and purpose set forth in said complaint, and the plaintiff, the State of California, is hereby declared to be the sole owner of the real property hereinafter described; That the public purpose for which the fee simple title as to said property hereinbefore referred to and hereinafter described is

required, is for use as a site for the construction of parking facilities for the Sixth District Agricultural Association.

The property hereinabove referred to is all that certain real property, referred to in the complaint herein as Parcel 5, situate, lying and being in the City of Los Angeles, County of Los Angeles, State of California, particularly described as follows, to wit: The south one-half of Lot 84 in the City of Los Angeles, County

of Los Angeles, State of California, as shown on map of "Southern District Agricultural Park and adjoining Lots" recorded in book 4 page 352, Miscellaneous Records in the office of the County Recorder of said County.

IT IS FURTHER ORDERED, ADJUDGED AND DECREED that upon filing a copy of this final order of condemnation with the County Recorder of the County of Los Angeles, State of California, the fee simple title to the property hereinbefore described shall vest in the State of California, plaintiff above named, its successors and assigns. Conditions not copied.

Done this 22 day of January, 1951.

	W. Tur	ney Fo	X		
	Judge of	f the	Superio	r Court	
#2561 Copied by Hostetler, March	h 21, 195	1; con	mpared h	y_McWatte:	rs.
#2561 Copied by Hostetler, March PLATTED ON INDEX MAP NO.	2	4 BY	Gesler · 2.2	21-52	
PLATTED ON CADASTRAL MAP NO.			TARSODS 5	-10-32	
CADASTRAL MAP NO.		BY			
PLATTED ON ASSESSOR'S BOOK NO.	941	BY			
			- •		E-104
CHECKED BY CROSS REFER	ENCED	BY	Ehnes	5-25-55	7.104

161

162 Recorded in Book 35444, page 389, Official Records, Jan. 30 1951 Grantors: Fred K. Fisher and Marvel G. Fisher, husband and wife Grantee: <u>State of California</u> Nature of Conveyance: Grant Deed C.S.B-1690-3 Date of Conveyance: December 14, 1950 Consideration: Granted for: (Accepted for public purposes) Description: Lot 83 of Tract No. 7022, as per map recorded in Book 75 at Page 87 of Maps, in the office of the County Recorder of said County. EXCEPT that portion of said lot described as follows: Beginning at the northeasterly corner of said lot; thence Westerly along the northerly line of said lot to the northwesterly corner thereof; thence Southerly along the westerly line of said lot to a line parallel with and distant 32 feet Southerly, measured at right angles, from said northerly line; thence Easterly along said parallel line, a distance of 43.49 feet; thence Southeasterly along a curve concave Southwesterly tangent to last described course and having a radius of 15 feet, through an angle of 90° 16' 05", an arc distance of 23.63 feet to the point of tangency thereof with the easterly line of said lot, distant thereon 47.07 feet Southerly from said northeasterly corner; thence Northerly along said easterly line, 47.07 feet to the said point of beginning. Accepted by State of California, January 16, 1951. #3433 Copied by Hostetler, March 21, 1951; compared by McWatters. 1 PLATTED ON INDEX MAP NO. 44 BY Danvers 10.24.51 PLATTED ON CADASTRAL MAP NO. BY PLATTED ON ASSESSOR'S BOOK NO. BY 450-3 CHECKED BY CROSS REFERENCED BY G.E. REID 10-23-51 Recorded in Book 35444, page 395, Official Records, Jan. 30, 1951 Grantor: Caterina Caresio, a widow Grantee: <u>State of California</u> Nature of Conveyance: Grant Deed M.M. 133 Date of Conveyance: January 5, 1951 Consideration: Granted for: <u>(Accepted for public purposes)</u> Description: Lot 112 of Washington Park, as shown on map recorded in Book 11, pages 74 and 75 of Maps, in the office of the County Recorder of said County. Accepted by State of California, January 19, 1951. #3434 Copied by Hostetler, March 21, 1951; compared by McWatters. BY DUTCH 3-3-52 PLATTED ON INEX MAP NO. 41 PLATTED ON CADASTRAL MAP NO. BY PLATTED ON ASSESSOR'S BOOK NO. BY 224 CHECKED BY CROSS REFERENCED BY Ehnes 4-27-55 Recorded in Book 35444, page 392, Official Records, Jan. 30, 1951 Grantor: Dorothy Clune Murray, a married woman Grantee: <u>State of California</u> Nature of Conveyance: Grant Deed Date of Conveyance: October 31, 1950 M.M. 150 Consideration:

E-104

Granted for:

Ţ,

1

Description: PARCEL 1: That portion of Lot 8 in Block 37 ofHancock's Survey as per map recorded in Book 2, Page 108, of Mis-cellaneous Records in the off ice of the County Recorder

of said County, described as follows: Beginning at the southeast corner of Lot 1 of Mallard Home Tract, as per map recorded in Book 1, Page 37 of Maps in the office of said County Recorder; thence East along the north line of Ninth Street a distance of 52 feet to the southeast corner of the land deeded by J.S. Mallard and wife to Walter Mallard by deed recorded in Book 481, Page 40, of Deeds, in the office of said County Recorder; thence Northerly parallel with the easterly line of said Lot 1 to the southerly line of the Florida Tract, as per map recorded in Book 42, Page 7, of Miscellaneous Records, in the office of said County Recorder; thence Westerly along the southerly line of said Florida Tract to the north-east corner of said Lot 1 of Mallard Home Tract; thence Southerly along the easterly line of said Lot 1 a distance of 96.18 feet to

said point of beginning. <u>PARCEL 2:</u> That portion of Lot 45 of said Florida Tract, <u>Beginning at the most westerly corner of said</u> described as follows: Beginning at the most westerly corner of said lot; thence Northeasterly along the westerly line thereof a distance of 17 feet; thence Southeasterly parallel with the southerly line of said lot to the easterly line thereof; thence Southwesterly along said easterly line to the most southerly corner of said lot; thence Northwesterly along the southerly line of said lot to the said point of beginning. ALSO, that portion of Lot 8 in said Block 37 of Han-cock's Survey, described as follows: Beginning at a point in the original north line of Ninth Street, 356 feet Easterly from the southeast corner of the Truman Tract, as per map recorded in Book 5, Page 405, of Miscellaneous Records, in the office of said County Recorder said point being also the said southeast corner of land Recorder, said point being also the said southeast corner of land above referred to as being described in deed to Walter Mallard, recorded in Book 481, at Page 40, of Deeds; thence Northerly along the easterly line of Walter Mallard's lot to the southerly line of said Florida Tract; thence Easterly along said southerly line a distance of 50 feet; thence Southerly parallel with the easterly line of said Mallards 8 lot to the north line of old Ninth Street; thence Westerly along said north line of Ninth Street to the said point of beginning; EXCEPT the south 5 feet thereof now included in Ninth Street as widened.

<u>PARCEL 3</u>: That portion of said Lot 8 in Block 37 of Hancock's Survey, described as follows: Beginning at a point in the north line of Ninth Street, as widened, distant 340.78 feet Westerly from the intersection of said line with the west line of Francisco Street, said point being at the southwest corner of G.W.Stimson's Ninth Street Addition to the Florida Tract, as per map recorded in Book 66, Page 58 of Miscellaneous Records, in the office of said County Recorder; thence Westerly along the north line of Ninth Street a distance of 50 feet; thence at right angles, Northerly a distance of 78.96 feet to the south line of said Florida Tract; thence Easterly along said south line a distance of 50.86 feet to the west line of said G.W .Stimson's Ninth Street Addition; thence Southerly along said west line a distance of 70.59 feet to the said point of beginning.

Accepted by State of California, January 10, 1951. #3435 Copied by Hostetler, March 20, 1951; compared by McWatters.

PLATTED	ON	INDEX MAP NO. 9	9	BY Sollance 2-6-52
PLATTED	ON	CADASTRAL MAP NO.	•	ВҮ
PLATTED	ON	ASSESSOR'S BOOK NO. 28		BY
CHECKED	BY	CROSS REFERENCEI	0	BY Ehnes 5-2-55

164

Recorded in Book 35444, page 398, Official Records, Jan. 30, 1951 Grantors: Benjamin F. Kelley and Hazel M. Kelley, husband and wife Grantee: State of California Nature of Conveyance: Grant Deed Date of Conveyance: October 31, 1950 C. S. B-1690-3 Consideration: Granted for: <u>Freeway</u> Description: That portion of Lot 146 of Tract No. 4704, as per map recorded in Book 50 at Page 45 of Maps, in the office of the County Recorder of said County, described as follows: Beginning at a point on the westerly line of said lot, distant thereon 32.43 feet Southerly from the Northwesterly corner of said lot; thence Northerly a distance of 32.43 feet to said corner; thence Easterly along the northerly line of said lot to the northeasterly corner thereof; thence Southerly slong the easterly line of said lot to said lot to the northeasterly corner thereof; thence Southerly along the easterly line of said lot to a line parallel with and distant 32.00 feet Southerly, measured at right angles, from said northerly line; thence Westerly along said parallel line, a distance of 18.16 feet to the point of tangency thereof with a curve, concave Southerly, having a radius of 1174.00 feet; thence Westerly along said curve, through an angle of 1° 33' 17", an arc distance of 31.86 feet to the said point of beginning. EXCEPTING therefrom the northerly 32.00 feet thereof. This conveyance is made for the purposes of a freeway and adjacent outer highway. Conditions not copied. Accepted by State of California, January 8, 1951. #3436 Copied by Hostetler, March 20, 1951; compared by McWatters. 42 & BY GER. PLATTED ON INDEX MAP NO. PLATTED ON CADASTRAL MAP NO. BY PLATTED ON ASSESSOR'S BOOK NO. ΒY 450-1 CHECKED BY CROSS REFERENCED BY GE Reid 10-23-51 Recorded in Book 35461, page 166, Official Records, Jan31, 1951. State of California, acting by and there its director of Public Works, THE HEIRS OR DEVISEES OF VERIA M. HOGLUND, also known as Verla M. Frakes, also known as Verla Frakes, also known as Verla Frakes Hoglund, also known as Verla M. Frakes Hoglund, Grantors: Grantee: also known as Verla Frakes Smith, also known as Verla Cooper also known as Verla M. Hoaglund, deceased. Nature of Conveyance: Easement Date of Conveyance: December 21, 1950 Consideration: Road Purposes Granted For: (Private) Beginning at the intersection of the northerly line of said S.W. 1/4 of Section 28 with a line that is parallel with and distant 60 feet westerly measured at right angles from the westerly line of the 100 foot strip of Description: land described in deed to the State of California recorded June 27, 1931 in Book 10995, Page 78, of Official Records of said County; thence S. 0° 09' 16" W. along said parallel line, a distance of 970.41 feet; thence S. 73° 42' 38" W., a distance of 52.13 feet; thence S. 0° 09' 16" W., parallel with said Westerly line, a distance of 15 feet to the northwest corner of that portion of the S.W. 1/4 of Section 28, described as Parcel 4 in deed to the State of California recorded July 7, 1949 in Book 30488, Page 307, of said Official Records; said last mentioned point being on the southerly line of the northerly 1000 feet of said S.W. 1/4 of Section 28; thence Northwesterly, Northerly and Northeasterly along a curve concave Northeasterly, Easterly and Southeasterly, tangent to said southerly line and having a radius of 20 feet, through an angle of 163° 16' 42",

an arc distance of 57.00 feet; thence tangent No. 73° 42' 38" E., a distance of 18.25 feet; thence Northeasterly along a curve concave northwesterly, tangent to last described course and having a radius of 25 feet, through an angle of 73° 33' 22", an arc distance of 32.10 feet to a point in a line parallel with and distant 20 feet Westerly, measured at right angles, from the first course of this description; thence N. 0° 09' 16" E., along said last mentioned parallel line, a distance of 931.57 feet to a point on the Northerly line of said S.W. 1/4 of Section 28; thence S. 89° 34' 04" E., thereon, a distance of 20 feet to the Point of Beginning.

FIRST, the Director of Public Works has heretofore found and determined and does hereby find and determine, that the said lands were acquired for State highway purposes and said easement rights are not necessary, and are not now being used for highway uses or purposes;

SECOND, that this conveyance is executed pursuant to the authority, vested in the Director of Public Works by law and, in particular, by the Streets and Highways Code.

#3177 Copied by Schwartz, March 21, 1951; compared by Hostetler.

PLATTED	ON INDEX MAP N	10.	BY		
PLATTED	ON CADASTRAL M	MAP NO.	BY		
PLATTED	ON ASSESSOR'S	BOOK NO. 122	BY		
CHECKED	BY "	CROSS REFERENCED	BY	0. K	Ehnes 6-16-55 No Ref.

Recorded in Book 35460, page 427, Official Records, Jan 31, 1951. Grantor: Antonio Morabito, and Gennie Morabito, also known as Jennie Morabito, hisband and wife.

Grantee: State of California

Nature of Conveyance: Grant Deed

Date of Conveyance: December 29, 1950 Consideration:

C.S.B-1690-3

Granted For: <u>Freeway</u> Description: All of Lot

All of Lot 3 in Block 1 of Ramona Park, as per map recorded in Book 11 at Page 114 of Maps, in the office of the County Recorder of said County, and that portion of Lot 2 of said Block and Tract, described as follows: Beginning at a point on the northerly line of said

Beginning at a point on the northerly line of said Lot 2, distant thereon 23.49 feet Easterly from the northwesterly corner of said Lot 2; thence Westerly along said northerly line, 23.49 feet to said northwesterly corner; thence Southerly along the westerly line of said Lot 2 to the southwesterly corner thereof; thence Northeasterly along a curve concave Southeasterly and having a radius of 140 feet, an arc distance of 55.61 feet to the said point of beginning.

This conveyance is made for the purposes of a freeway, and the grantor hereby releases and relinquishes to the grantee any and all vehicular access rights, appurtenant to grantor's remaining property, in and to said freeway.

Accepted by State of California, January 18, 1951. #3435 Copied by Schwartz, March 21, 1951; compared by Hostetler.

PLATED ON	INDEX MAP NO.	8 BY	G.E.REID	
PLATTED ON	CADASTRAL MAP NO.	BY		
PLATTED ON	ASSESSOR'S BOOK NO.	450- BY		
CHECKED BY	CROSS REFER	ENCED BY	G.E. REID	10-23-51

166 Recorded in Book 35460, page 395, Official Records, Jan. 31, 1951 Glenn Hamner and Virginia V. A. Hamner, husband and wife. Grantor: State of California Grantee: Nature of Conveyance: Grant Deed Date of Conveyance: December 22, 1950 Consideration: Granted For: (<u>Accepted for Public Purposes</u>) Description: Lot 224 of Tract No. 5304, as shown on map recorded in Book 56 of Page 51 of Maps, in the office of the County Recorder of said County. Conditions not copied Accepted by State of California, January 18, 1951. #3436 Copied by Schwartz, March 22, 1951; compared by Hostetler. PLATTED ON INDEX MAP NO BY PLATTED ON CADASTRAL MAP NO BY PLATTED ON ASSESSOR'S BOOK NO. BY CHECKED BY CROSS REFERENCED BY Recorded in Book 35482, page 278, Official Records, Feb. 2, 1951 Ida Shonts, a widow Grantor: State of California Grantee: Nature of Conveyance: Grant Deed Date of Conveyance: January 2, 1951 Consideration: Granted For: (Accepted for Public Purposes) Lot 4 of Washington Park, as shown on map recorded in Description: Book 11, Pages 74 and 75 of Maps, in the office of the County Recorder of said County. M.M. 133 Accepted by State of California, January 16,1951 #3121 Copied by Schwartz, March 22, 1951; compared by Hostetler. 4/ BY DUTCH 3-3-52 PLATTED ON INDEX MAP NO. PLATTED ON CADASTRAL MAP NO. BY PLATTED ON ASSESSOR'S BOOK NO. 224 BY CHECKED BY CROSS REFERENCED BY Ehnes 4-27-55 Recorded in Book 35482, page 273, Official Records, Feb. 2, 1951. Wade Denton and Ella Denton, husband and wife. Grantor: Grantee: <u>State of California</u> Nature of Conveyance: Grant Deed Date of Conveyance: December 28, 1950 M.M. 133 Consideration: Granted For: (<u>Accepted for Public Purposes</u>) Description: Lot 23 of Washington Park, as shown on map recorded in Book 11, pages 74 and 75 of Maps, in the office of the County Recorder of said County. Accepted by State of California, January 16, 1951. #3122 Copied by Schwartz, March 22, 1951; compared by Hostetler. PLATTED ON INDEX MAP NO. 4/ BY DUTCH 3-3-52 PLATTED ON CADASTRAL MAP NO. BY PLATTED ON ASSESSOR'S BOOK NO. 224 BY CHECKED BY CROSS REFERENCED BY Ehnes 4-27-55

Recorded in Book 35482, page 280, Official Records, Feb. 2, 1951. H.T.Powell and Dorothy L. Powell, husband and wife. Grantor: State of California Grantee:

Nature of Conveyance: Grant Deed

Date of Conveyance: December 20, 1950 CSB 2037-2

Consideration:

Granted For: (Accepted for Public Purposes)

Lot 38 of Pomona Land and Water Company's Resub-Description: division of Block "H" of Palomares Tract, as per map recorded in Book 28, at page 22, of Miscellaneous Records in the office of the County Recorder of said County.

Accepted by State of California, January 17, 1951 #3123 Copied by Schwartz, March 22, 1951; compared by Hostetler.

PLATTED ON INDEX MAP NO. 49 49 BY DUTCH- 2-20-52

PLATTED ON CADASTRAL MAP NO. BY

PLATTED ON ASSESSOR'S BOOK NO. 340-1 BY

CHECKED BY CROSS REFERENCED

Recorded in Book 35462, page 382, Official Records, Feb. 1, 1951 Grantor: Ludwig Trinajstich & Stella Trinajstich, his wife. Grantee: State of California Nature of Conveyance: Grant Deed

Date of Conveyance: March 20, 1950 CSB 1666-1

Consideration:

Granted for: Freeway Description:

That portion of Lot 45 of Rancho Laguna, as shown on map filed as Exhibit "A" in Case No. B-25296 of the Superior Court of the State of California, in and for the County of Los Angeles, described as follows:

BY GARCIA 12-5-52

of Los Angeles, described as follows: Beginning at the most northerly corner of the real property conveyed by Geo. E. Platt Company, a corporation, to E. F. Nelson et ux by deed recorded in Book 21015, page 18, of Official Records of said Los Angeles, County; thence along the northwesterly line of said real property S. 28°27'50" W., 38.44 feet; thence S. 46°57'10" E, 118.98 feet; thence S. 57°32'10" E., 410.91 feet to a point in the southerly line of said Lot 45 of said Rancho Laguna, distant thereon N. 84°05'48" W., 50.00 feet from the most easterly corner of said feal property so described in said deed to E. F. Nelson et ux; thence along said southerly line S. 84°05'48" E., 50.00 feet to said most easterly corner; thence along the northeasterly line of said real property along the following courses and distances: N. 54°05'48" W., 151.45 feet; N. 55°46'00" W., 338.09 feet, and N. 45°32'10" W., 88.08 feet to the point of beginning. This conveyance is made for the purpose of a Freeway. Accepted by the State of California March 21st., 1950 #1233 Copied by McWatters March 22, 1951; Compared by Hostetler.

#1233 Copied by McWatters March 22, 1951; Compared by Hostetler.

PLATTED ON INDEX MAP	NO. BC	36 BY Sollance	1-25-52
PLATTED ON CADASTRAL	MAP NO.	ВŶ	
PLATTED ON ASSESSOR'S	BOOK NO. 86	BY	
CHECKED BY	CROSS REFERENCED	BY GARCIA	2-10-52

168 Recorded in Book 35464, page 381, Official Records, Feb. 1, 1951 Grantor: Taylor Enterprises, Inc. State of California Grantee: Nature of Conveyance: Grant Deed Date of Conveyance: November 16, 1950 Consideration: (Accepted for public purposes) Granted for: Lots 1 and 2 of Longview Tract, as per map recorded in Description: Book 18, page 53, of Maps, in the office of the County Recorder of said County. Accepted by the State of California January 12, 1951 #1463 Copied by McWatters March 22, 1951; Compared by Hostetler. BY DILLON 1-24-52 40 40 PLATTED ON INDEX MAP NO. BY PLATTED ON CADASTRAL MAP NO. 631 PLATTED ON ASSESSOR'S BOOK NO. BY CHECKED BY CROSS REFERENCED BY Garcia 10-8-52 Recorded in Book 35471, page 152, Official Records, Feb. 1, 1951 Grantor: Whittier City School District Grantee: <u>State of California</u> Nature of Conveyance: Easement Date of Conveyance: December 13, 1950 1.5. 32-28 Consideration: Public Highway Granted for: That portion of Tract No. 6 of the Rancho Paso de Description: Bartolo, as shown on map recorded in Book 23, pages 55 and 56, of Miscellaneous Records, in the office of the County Recorder of said County, described as follows: Beginning at a point in the northwesterly line of Norwalk Blvd., formerly Norwalk-Puente Mill Road, 45 feet wide, distant South 39° 48'30" West, 574.15 feet from the most Southerly corner of Tract No. 6614, as shown on map recorded in Book 76, page 24, of Maps, in the office of said County Recorder; thence continuing along said North-westerly line South 39°48'30" West, 340.00 feet to the most southerly corner of that certain parcel of land as described in deed to Pico corner of that certain parcel of land as described in deed to Pico School District recorded in Book 149, page 220 of Deeds, in the office of said County Recorder and as shown on County Surveyor's Map No. 3553, on file in the office of the County Surveyor of said County; 3553, on file in the office of the County Surveyor of said County; thence along the southwesterly line of said cerain parcel of land; North 48°03'55" West to a line parallel with and distant 27.50 feet Northwesterly, measured at right angles, from said northwesterly line of Norwalk Puente Mill Road; thence along said parallel line, North 39°48'30" East, to the northeasterly line of that certain par-cel of land described in deed recorded in Book 17428, page 32 of Offi-cial Records, in the office of said County Recorder; thence along said northeasterly line South 50°38'00" East to the point of beginning. Accepted by the State of California January 22, 1951 #3170 Copied by McWatters March 22, 1951; Compared by Hostetler. BY DUTCH 1-16-52 PLATTED ON INDEX MAP NO. 37 PLATTED ON CADASTRAL MAP NO. BY PLATTED ON ASSESSOR'S BOOK NO. 842-2 BY CHECKED BY BY Ehnes CROSS REFERENCED 6-16-55

Recorded in Book 35471, page 267, Official Records, Feb. 1, 1951 Grantor: Roger L. Monson and Rosalie M. Monson, husband and wife. Grantee: State of California Nature of Conveyance: Grant Deed M. M. 133 Date of Conveyance: December 20, 1950 Consideration: (Accepted for public purposes) Granted for: Lot 145 of Washington Park, as shown on map recorded in Book 11, Pates 74 and 75 of Maps, in the office of Description: the County Recorder of said County. Accepted by the State of California January 9, 1951 #3171 Copied by McWatters March 22, 1951; Compared by Hostetler . A / PLATTED ON INDEX MAP NO. 41 BY DUTCH 3-3-52 PLATTED ON CADASTRAL MAP NO. BY PLATTED ON ASSESSOR'S BOOK NO. 224 BY CROSS REFERENCED CHECKED BY BY Ehnes 4-27-55 Recorded in Book 35471, page 160, Official Records, Feb. 1, 1951 Grantor: Elizabeth A. Nichols, a widow Grantee: State of Colifornia State of California Grantee: VOID Nature of Conveyance: Grant Deed See Corrected Deed Date of Conveyance: December 18, 1950 on Page 218 Accepted for public purposes) hat portion of the second se Consideration: Granted for: (That portion of Lot 3 in Tract No. 7278, as per map recorded in Book 73, at pages 15 and 16, of Maps in Description: the office of the County Recorder of said County described as follows: Beginning at a point on the northerly line of said lot, distant 43 feet Easterly from the northwesterly corner of said lot; thence Easterly along said northerly line to the northeasterly corner of said lot; thence Southerly along the easterly line of said lot to the southeasterly corner thereof; thence Westerly along the southerly line of said lot to the southwesterly corner thereof; thence Northerly along the westerly line of said lot to a point distant thereon 160 feet Southerly from the northerly line of said lot; thence Easterly and parallel with said northerly line a distance of 42 feet, more or less, to the southeasterly corner of the portion of said Lot 3 conveyed to C. W. Lynn and wife, by deed dated August 30, 1939 and recorded in Book 16950, page 44 of Official Records, in the office of said County Recorder; thence Northerly along the easterly line of said portion so conveyed to C. W. Lynn and wife, a distance of 160 feet, more or less, to said point of beginning. Accepted by the State of California January 10, 1951 #3172 Bopied by McWatters March 22, 1951; Compared by Hostetler. PLATTED ON INDEX MAP NO. 45 BY PLATTED ON CADASTRAL MAP NO. BY PLATTED ON ASSESSOR'S BOOK NO. 2464 BY BY { Donegan 6-27-5/

CROSS REFERENCED

CHECKED BY

E-104

Recorded in Book 35502, page 386, Official Records, Feb. 6, 1951 Grantors: Howard B. Kerr, a married man; Robert G. Kerr, a single man; Donald E. Waggoner, Sr., a married man; Charles V. Brewer and Helen Brewer, husband and wife. State of California Grantee: Nature of Conveyance: Quitclaim Deed Date of Conveyance: December 19, 1950 M.B. 41-45 Consideration: Public Highway Granted For: That portion of Lot 27 of Tract No. 3599, as shown on map recorded in Book 41, Page 45 of Maps in the Description: office of the County Recorder of said County, described as follows: Beginning at the northeast corner of said Lot 27; thence S. 86° 59' 30" W., along the north line of said Lot 27, 140.13 feet to the northwesterly corner of said lot; thence S. 0º 30' 15" E., along the West line of said lot 17.02 feet to a line parallel with and distant 17.00 feet southerly, measured at right angles from said North line of Lot 27; thence along said parallel line N. 86° 59' 30" E. 140.13 feet to the East line of said lot; thence along said East line N. 0° 30' 15". W., 17.02 feet to the point of beginning. Accepted by the State of California, January 23, 1951. #3395 Copied by Schwartz, March 22, 1951; compared by Hostetler. 44 BY Danvers 10-25-51 PLATTED ON INDEX MAP CO. PLATTED ON CADASTRAL MAP NO. BY PLATTED ON ASSESSOR'S BOOK NO. 934 BY BY Ehnes CROSS REFERENCED CHECKED BY 6-16-55 Recored in Book 35460, page 395, Official Records, Jan. 31, 1951. Grantors: Glenn Hamner and Virginia V.A. Hamner, husband and wife. State of California Grantee: Nature of Conveyance: Grant Deed Date of Conveyance: December 22, 1950 C.S.B - 1690-3 Consideration: Granted for: <u>(Accepted for Public Purposes</u>) Description: Lot 224 of Tract No. 5304, as shown on map recorded in Book 56 of Page 53 of Maps, in the office of the County Recorder of said County. EXCEPT that portion thereof conveyed to State of California by deed recorded July 19, 1941, in Book 18546 at Page 160 of Official Records, in the office of said County Recorder. Accepted by State of California, January 18, 1951. #3436 Copied by Schwartz, March 22, 1951; compared by Hostetler. 44 BY Danvers 10-24-51 PLATTED ON INDEX MAP NO. BY PLATTED ON CADASTRAL MAP NO. BY PLATTED ON ASSESSOR'S BOOK NO. BY G.E. REID 10.23.51 CROSS REFERENCED CHECKED BY

۲.

Torrens Doc. No.11306=B Entered on Cert.No.VQ75234, June 14,1949 Grantors: Tony Graffia and Mary Graffia, husband and wife; Joseph Porrazzo and Rose Porrazzo, husband and wife Grantee: State of California

Grantee: <u>State of California</u> Nature of Conveyance: Grant Deed ^Date of Conveyance: May 3, 1949 Consideration: Granted for: Public highway

Description:

. /

7

- .

v. 1

<u>^ .</u>

5

. Į_

XX

• • • •

- 4- ----

A ATTEN A CALLER

1.

.†·

ر م

7-7

.

×.

じょう

.

,

. 、

> <u>Public highway</u> That portion of Section 11,T.3 S.,R.12 W., in the Rancho Santa Gertrudes, as shown on map recorded in Book 1, page 502, of Miscellaneous Records, in the Office of the County Recorder of said County, described

F.M. 12029-2

171

as follows: Beginning at a point in the center line of Firestone Boulevard, formerly Downey Norwalk Road, as shown on County Surveyor's Map 7729, on file in the office of the County Surveyor of said County, distant thereon S. 59° 17' 55" E., 1454.79 feet from the West line of Section 2.T.3 S. R.12 W., as shown on said County Surveyor's Map; thence S. 28° 12' 55" W., 25.02 feet to a point in a line parallel to and distant 25 feet, measured at right angles, from said center line, said point being the true point of beginning; thence S. 28° 12' 55" W., 42.18 feet to a point in a curve concave Southwesterly, having a radius of 3934 feet, tangent to a line parallel to and distant 66 feet Southwesterly, measured at right angles, from said center line, a radial line at said point bearing N. 32° 04' 38" E.; thence Southeasterly along said curve through an angle of 0° 52' 34", a distance of 60.15 feet to a compound curve, concave Southwesterly, having a radius of 98 feet, said curve being tangent to the Westerly line of said Downey Norwalk Road, 50 feet wide; thence Southeasterly along said curve through an angle of 57° 17' 18" a distance of 97.99 feet to a point in the Westerly line of said Downey Norwalk Road; thence N.0° 14' 30" E., 35.56 feet to the beginning of a curve in said Westerly line, concave Southwesterly, having a radius of 125 feet; thence Northwesterly along said curve through an angle of 59° 12' 55" W., 16.80 feet to the point of beginning. Subject to an easement for public road and highway purposes

Subject to an easement for public road and highway purposes over that portion thereof included within the Southwesterly 15 feet of Firestone Boulevard, 80 feet wide. Conditions not copied.

Accepted by State of California, May 23, 1949. # 11306-R Copied by Hostetler, March 26, 1951; compared by McWatters.

PLATTED	ON	INDEX MAP NO.	33	33	3 BY	DILLON	3- 4-52
PLATTED	ON	CADASTRAL MAP NO	•		BY		
PLATTED	ON	ASSESSOR'S BOOK	NO. 7	780	ВУ		
CHECKED	BY	CROS	S REFE	RENCE	D BY	Ehnes 6-16-1	

Recorded in Book 35540, page 297, Official Records, Feb. 9, 1951 Grantor: Bertha R. Reed, a widow and Franklin A. Cooley, an unmarried man. Grantee: <u>State of California</u> Nature of Conveyance: Grant Deed M.M. 133 Date of Conveyance: January 15, 1951 Consideration: Granted for: <u>(Accepted for Public Purposes)</u> Description: Lot 80 of Washington Park, as shown on map recorded in Book 11, Pages 74 and 75 of Maps, in the office of The County Recorder of said County. Accepted by the State of California January 26, 1951 #3969 Copied by McWatters March 26, 1951; Compared by Hostetler.

172 -

BY DUTCH 3-3-52 4 41 PLATTED ON INDEX MAP NO. PLATTED ON CADASTRAL MAP NO. ΒY PLATTED ON ASSESSOR'S BOOK NO. 224 BY CHECKED BY CROSS REFERENCED BY Ehnes 4-27-55 Recorded in Book 35552, Page 342, Official Records, Feb. 13, 1951 Grantors: Stanley K. Foreman and Sue Foreman, husband and wife. Grantee: <u>State of California</u> Nature of Conveyance: Grant Deed Date of Conveyance: December 12, 1950 C.S. B-191-11 Consideration: Granted for: Highway Purposes A strip of land 10.00 feet wide, being the northerly Description: 10.00 feet of Lot 22 of Tract No. 10034, as per map recorded in Book 146, pages 51 to 57, of Maps, in the office of the County Recorder of said County. EXCEPTING therefrom the easterly 25.00 feet. Accepted by State of California, December 22, 1950. #3300 Copied by Schwartz, March 27, 1951; compared by Hostetler. 32 PLATTED ON INDEX MAP NO. 36 BY Sollance 1-25-52 PLATTED ON CADASTRAL MAP NO. BY 715-2 PLATTED ON ASSESSOR'S BOOM NO. BY BY CHECKED BY CROSS REFERENCED Ehnes 4-28-55 Recorded in Book 35551, Page 335, Official Records, Feb. 13, 1951 Grantor: Dessie D. Thompson, a single woman. Grantee: <u>State of California</u> Nature of Conveyance: Grant Deed **C.S. B-1979 Sheet 2** Date of Conveyance: September 1, 1950 C.S. B-1979 Sheet 2 * Consideration Consideration: Granted for: (<u>Accepted for Public Purposes</u>) Description: The east half of Lot 52 of Tract No. 8492, as shown on map recorded in Book 115, Pages 29 and 30, of Maps, in the office of the County Recorder of said County. Accepted by State of California, December 4, 1950 #3301 Copied by Schwartz, March 27, 1951; compared by Hostetler. 30 BY Parsons 1/21/52 30 PLATTED ON INDEX MAP NO. BY PLATTED ON CADASTRAL MAP NO. 732 PLATTED ON ASSESSOR'S BOOK NO. BY CROSS REFERENCED BY Beattie CHECKED BY Recorded in Book 35551, Page 324, Official Records, Feb. 13, 1951 Grantors: Harry H. Lamb and Emma Lamb, husband wife. Grantee: <u>State of California</u> Nature of Conveyance: Grant Deed Date of Conveyance: January 15, 1951 M.M. 133 Consideration: (Accepted for Public Purposes) Granted for:

Lot 3, of Washington Park, as shown on map recorded Description: in Book 11, Pages 74 and 75 of Maps, in the office

of the County Recorder of said County. Accepted by State of California, January 25, 1951. #3302 Copied by Schwartz, March 27, 1951, compared by Hostetler.

-41 BY DUTCH 3-3-52 PLATTED ON INDEX MAP NO. 1.1 PLATTED ON CADASTRAL MAP NO. BY 224 PLATTED ON ASSESSOR'S BOOK NO. BY CHECKED BY CROSS REFERENCED BY Ehnes 6-16-55

Recorded in Book 35551, Page 320, Official Records, Feb. 13, 1951 Grantors: Kenneth R. Herman and Lleaonna E. Herman, husb. and wife. Grantee: <u>State of California</u> Nature of Conveyance: Grant Deed Date of Conveyance: December 11, 1950 M. M. 133 Consideration: Granted for: (Accepted for Public Purposes)

Description: Lot 9 of Tract No. 575, as shown on map recorded in Book 16, Page 189, of Maps, in the office of the County Recorder of said County. Accepted by State of California, January 10, 1951. #3303 Copied by Schwartz, March 27, 1951; compared by Hostetler.

A! 4/ BY DUTCH 3-3-52 PLATTED ON INDEX MAP NO. PLATTED ON CADASTRAL MAP NO. BY PLATTED ON ASSESSOR'S BOOK NO. 224 BY CHECKED BY CROSS REFERENCED BY Ehnes

Recorded in Book 35551, Page 345, Official Records, Feb. 13, 1951 Grantors: Vera B. Thomson, a widow. State of California Grantee: () / (**197**) Nature of Conveyance: Grant Deed Date of Conveyance: December 22, 1950 M.M. 137 Consideration: Granted for:

Description:

Public Highway Purposes That portion of the N.E. 1/4 of Section 28, T. 6 N., R. 11 W., S.B.B. & M., according to the official plat of the survey of said land on file in the Bureau of Land Management, contained within a strip

4-29-55

of land 100 feet wide, lying 50 feet on each side of the following described center line: Beginning at the southwest corner of said N.E. 1/4 of Section 28; thence along the south line of said N.E. 1/4, S. 88 · 49' 50" E., 362.47 feet, more or less, to a point which is distant along said south line N. $88 \circ 49! 50"$ W., 967.73 feet from the northeast corner of the W. 1/2 of the S.E. 1/4 of said Section, said point being the beginning of a curve, concave to the Southwest, having a radius of 1000 feet and tangent to said south line, said curve being also tangent to the east line of said W. 1/2 of the S.E. 1/4; thence Southeasterly along said curve through an angle of 55° 07' 15", an arc distance of 1538.00 feet to said point of tangency with said east line. EXCEPTING therefrom that portion thereof lying within the souther-ly 20.00 feet of said N.E. 1/4 of Section 28. Accepted by State of California, January 9, 1951. #3304 Copied by Schwartz, March 27, 1951; compared by Hostetler.

E-104

174

Description:

PLATTED C	ON INDEX MAP NO). <u>(5</u> 6)	5 BY PARSONS	3/21/52
PLATTED C	ON CADASTRAL MA	AP NO.	BY	
PLATTED C	N ASSESSOR'S I	BOOK NO. 173	BY	
CHECKED E	CRC CRC	OSS REFERENCE	D BY IWAMOTO	2-1-85.
		*		
D		De ma 717 0	0.01 . 1 . 7 . D	

Recorded in Book 35551, Page 317, Official Records, Feb. 13, 1951 Grantors: Wilfrid L. Essex and Bronia Essex, husband and wife. State of California Grantee: Nature of Conveyance: Grant Deed Date of Conveyance: November 28, 1950 CSB 2401-2

Consideration: Granted for: Freeway

That portion of the East half of the Southwest quarter of the Northwest quarter of Section 14, T. 3 N., R. 16 W., S.B.M., according to the of-ficial plat of the survey of said land on file in the Bureau of Land Management described as

Beginning at the northeast corner of said East half of follows: the Southwest quarter of the Northwest quarter of Section 14; thence along the east line of said East half, S. 1° 59' 51" E., 427.15 feet; thence N. 69° 57' 02" W., 347.49 feet; thence N. 80° 02' 53" W. to a point in the west line of said East half of the Southwest quarter of the Northwest quarter of Section 14; thence Northerly along said west line to the North line of said Southwest quarter of the Northwest quarter; thence Easterly along said north line to the point of beginning. EXCEPTING therefrom that portion included within the east 330.00 feet of said East half of the Southwest quarter of the Northwest

quarter of Section 14.

Subject to an easement for State Highway purposes as granted to the State of California by deed recorded in Book 7134, page 260 of Official Records in the office of the County Recorder of said County.

This conveyance is made for the purposes of a freeway and the grantors hereby release and relinquish to the grantee any and all abutter's rights of access, appurtenant to grantors' remaining property, in and to said freeway. It is understood that the highway to be constructed on the

above described parcel is to be divided by the construction of a central dividing strip with openings therein to be designated by pbulic authority, and the grantors, for themselves, their successors or assigns, hereby waive any claim for damages to grantors' remaining property contiguous to the property hereby conveyed by reason of the construction of said central dividing Conditions not copied. strip.

Accepted by State of California, January 16, 1951. #3305 Copied by Schwartz, March 27, 1951; compared by Hostetler.

PLATTED ON INDEX MAP NO.	62 BY PARSONS 3/25/52
PLATTED ON CADASTRAL MAP NO.	BY
PLATTED ON ASSESSOR'S BOOK NO.	104 BY
CHECKED BY CROSS REFE	ERENCED BY GARCIA 1-13-53

Recorded in Book 35578, Page 293, Official Records, Feb. 15, 1951 Grantor: Roland W.F.Brockman, an unmarried man Grantee: State of California Grantee: <u>State of Cal</u> Nature of Conveyance: Grant Deed Date of Conveyance: January 9, 1951 M.M. 166 Consideration: (<u>Accepted for Public Purposes</u>) Lots 283, 284, 285 and 286 in Block 12 of Tract No. 6251, as shown on map recorded in Book 67, pages 7 Granted for: Description: to 12, inclusive, of Maps, in the office of the County Recorder of said County. Accepted by State of California, January 22, 1951. #3653 Copied by Schwartz, March 28, 1951; compared by Hostetler. 32 BY Sollance 2-26-52 PLATTED ON INDEX MAP NO PLATTED ON CADASTRAL MAP NO. BY PLATTED ON ASSESSOR'S BOOK NO. 425 BY CHECKED BY CROSS REFERENCED BY Ehnes 6-16-55 Recorded in Book 35578, Page 295, Official Records, Feb. 15, 1951 Grantors: Stephen A. Guidi, also known as Steven Guidi and Burnetta Guidi, husband and wife, State of California Grantee: Nature of Conveyance: Grant Deed Date of Conveyance: November 14, 1950 C.S. B-1979 Sheet 1 Consideration: Granted for: Freeway Description: Lots 1, 2, 3, 4 and 21 in Block 3 of the Subdivision of Blocks 1 to 24 inclusive, of the Inner Harbor Tract, as shown on map recorded in Book 10, page 178, of Maps, in the office of the County Recorder of said County. This conveyance is made for the purpose of Conditions not copied. a freeway. Accepted by State of California, December 13, 1950. #3654 Copied by Schwartz, March 28, 1951; compared by Hostetler. 30 BY Parsons / 21/52 PLATTED ON INDEX MAP NO. PLATTED ON CADASTRAL MAP NO. BY 158 PLATTED ON ASSESSOR'S BOOK NO. BY CROSS REFERENCED BY BEATTIE CHECKED BY Recorded in Book 35578, Page 307, Official Records, Feb. 15, 1951 Grantors: Anna Robertson and William M. Robertson, wife and husb. State of California Grantee: Nature of Conveyance: Grant Deed M.M. 133 Date of Conveyance: December 4, 1950 Consideration: (<u>Accepted for Public Purposes</u>) Lot 28 of Tract No. 575, as shown on map recorded in Book 16, Page 189, of Maps, in the office of the Granted for: Description: County Recorder of said County. Accepted by State of California, January 24, 1951. #3655 Copied by Schwartz, March 28, 1951; compared by Hostetler. PLATTED ON INDEX MAP NO. 4/ BY DUTCH 3-3-52 PLATTED ON INDEX MAP NO. BY PLATTED ON CADASTRAL MAP NO. BY PLATTED ON ASSESSOR'S BOOK NO. 2924 BY Ehnes CROSS REFERENCED CHECKED BY 4-29-55 E-104

176	
Recorded in Book 35578, Page 316, Official Records, Feb. 15, 1951 Grantors: Ben M. Stortz, a married man who acquired title as Ben M. Stortz an unmarried man, and Earla M. Stortz, his wife. Grantee: State of California	
Nature of Conveyance: Grant Deed Date of Conveyance: December 1, 1950 Consideration: Granted for: (Accepted for Public Purposes) Description: Lot 26 of Tract No. 12934, as per map recorded in Book 246, at pages 22 and 23, of Maps, in the of- ofice of the County Recorder of said County. Accepted by State of California, January 24, 1951. #3656 Copied by Schwartz, March 28, 1951; compared by Hostetler.	
PLATTED ON INDEX MAP NO. 49 BY DUTCH 2-20-52	
PLATTED ON CADASTRAL MAP NO. BY	
PLATTED ON ASSESSOR'S BOOK NO. BY	
CHECKED BY CROSS REFERENCED BY DONEGAN 6-27-51	
	•
Recorded in Book 35578, Page 318, Official Records, Feb. 15, 1951 Grantors: George F. Harris and Elsie M. Harris, husband and wife Grantee: <u>State of California</u> Nature of Conveyance: Grant Deed Date of Conveyance: January 2, 1951 Consideration: Granted for: <u>Freeway</u> Description: That portion of Lot 143 of Tract No. 4704, as per map recorded in Book 50 at Page 45 of Maps, in the	
office of the County Recorder of said County, des- cribed as follows: Beginning at a point on the westerly line of said lot, distant thereon S. 0° 25' 00" E., 48.98 feet from the northwesterly corner of said lot; thence Northeasterly along a curve, concave Southeasterly, tangent to said westerly line and having a radius of 15.00 feet, through an angle of 85° 50' 09", an arc distance of 22.47 feet to a point of compound curve; thence Easterly along a curve, con-	· · · ·
cave Southerly, having a radius of 975.00 feet, to a point on the easterly line of said lot, distant thereon S. 0° 25' 00" E., 32.34 feet from the northeasterly corner of said lot; thence along said easterly line, S. 0° 25' 00" E., a distance of 6.48 feet; thence S. 84° 35' 40" W., a distance of 38.96 feet; thence Southwesterly along a curve, concave Southeasterly, tangent to	· · · · · · · · · · · · · · · · · · ·
last described course and having a radius of 15.00 feet, through an angle of $85 \circ 00' 40"$, an arc distance of 22.26 feet to the point of tangency thereof with the said westerly line of said lot, distant thereon, S. $0 \circ 25' 00"$ E., 56.79 feet from the said northwesterly corner; thence N. $0 \circ 25' 00"$ W., a distance of 7.81 feet to the said point of beginning. This conveyance is	•
made for the purposes of a freeway. Conditions not copied. Accepted by State of California, January 17, 1951. #3657 Copied by Schwartz, March 28, 1951; compared by Hostetler.	• •
PLATTED ON INDEX MAP NO. 8 BY GER.	
PLATTED ON CADASTRAL MAP NO. BY	
PLATTED ON ASSESSOR'S BOOK NO. 450-1 BY	•
CHECKED BY CROSS REFERENCED BY G.E. REID 10.23.51	

)

 $\left(\int_{-\infty}^{\infty} \right)$

M

Recorded in Book 35590, Page 325, Official Records, Feb. 16, 1951 Grantor: Pacific Electric Railway Company State of California Grantee: Nature of Conveyance: Corporation Grant Deed Date of Conveyance: October 13, 1950 M. M. 150 Consideration: Freeway Lot 3, the Northerly 20 feet of Lot 9, all of Lot 10, and the Southerly 17.50 feet of Lot 11, in Block 14 of the Subdivision of Lots 500, 501, 502 and 503 of Granted for: Description: the Reservoir Lands (commonly known as the Woolen Mill Tract), as per map recorded in Book 42, Page 409 of Deeds, records of Los Angeles County. Conditions not copied. SUBJECT to easements, restrictions, reservations, conditions and covenants of record and to taxes for the fiscal year 1950-51. This conveyance is made for the purpose of a freeway. Accepted by State of California, January 23, 1951. #3583 Copied by Schwartz, March 29, 1951; compared by Hostetler. 9 BY Sollance 2-6-52 PLATTED ON INDEX MAP NO. 9 PLATTED ON CADASTRAL MAP NO. BY PLATTED ON ASSESSOR'S BOOK NO. 24 BY CHECKED BY CROSS REFERENCED BY Ehnes 5-2-55 Recorded in Book 35590, Page 299, Official Records, Feb. 16, 1951. Grantors: William V. Brenbarger and Marion L. Brenbarger, husb.& wife State of California Grantee: Nature of Conveyance: Grant Deed B-191-11 C. S. Date of Conveyance: January 11, 1951 Consideration: Public Highway A strip of Land 10.00 feet wide, being the northerly Granted for: Description: 10.00 feet of Lot 11 of Tract No. 10034, as per map recorded in Book 146, pages 51 to 57, of Maps, in the office of the County Recorder of said County. EXCEPTING therefrom the easterly 25.00 feet. Accepted by State of California, January 25, 1951. #3585 Copied by Schwartz, March 29, 1951; compared by Hostetler. 36 BY So//ance 1-25-52 PLATTED ON INDEX MAP NO. 36 BY PLATTED ON CADASTRAL MAP NO. PLATTED ON ASSESSOR'S BOOK NO. 715-2 BY CROSS REFERENCED BY CHECKED BY Ehnes 4-29-55 Recorded in Book 35590, Page 316, Official Records, Feb. 16, 1951. Grantors: Henry Alfred Mortenson, a married man, who acquired title as Henry Alfred Mortenson, a single man. Grantee: <u>State of California</u> Nature of Conveyance: Grant Deed C.S. B-191-11 Date of Conveyance: January 4, 1951 Consideration: Granted for: Public Highway Description: A strip of land 10.00 feet wide, being the northerly 10.00 feet of the easterly 25.00 feet of Lot 22 of Tract No. 10034, as per map recorded in Book 146, pages 51 to 57, of Maps, in the office of the County Recorder of said County. E-104

178 Accepted by State of California, January 19, 1951. #3586 Copied by Schwartz, March 29, 1951; compared by Hostetler. 36 36 BY Sollance 1-25-52 PLATTED ON INDEX MAP NO. PLATTED ON CADASTRAL MAP NO. BY PLATTED ON ASSESSOR'S BOOK NO. BY 715-2 CHECKED BY CROSS REFERENCED ΒY Ehnes 4-29-55 Recorded in Book 35590, Page 301, Official Records, Feb. 16, 1951 Grantors: Barbara Ellen Marty, a married woman, and Frank E. Marty, her husband. State of California Grantee: Nature of Conveyance: Grant Deed Date of Conveyance: December 28, 1950 CSB 2037-2 Consideration: (<u>Accepted for Public Purposes</u>) Lot 37 of the Pomona Land and Water Company's Resub-Granted for: Description: division of Block "H" in the Palomares Tract, as per map recorded in Book 25, at page 22, of Miscellaneous Records in the office of the County Recorder of said County. Accepted by State of California, January 26, 1951. #3587 Copied by Schwartz, March 29, 1951; compared by Hostetler. 49 BY DUTCH 2-20-52 PLATTED ON INDEX MAP NO. 49 PLATTED ON CADASTRAL MAP NO. BY PLATTED ON ASSESSOR'S BOOK NO. BY CROSS REFERENCED BY GARCIA 12-5-52 CHECKED BY Recorded in Book 35590, Page 303, Official Records, Feb. 16, 1951. Minnie Guthrie Blackburn, a widow, who acquired title as Grantor: Minnie G. Ryan. State of California Grantee: Nature of Conveyance: Grant Deed F.M. 12037-1 Date of Conveyance: October 31, 1950 Consideration: (Accepted for Public Purposes) All of Lot 19 of the Kenoak Tract, as per map recorded in Book 13 at Page 2 of Maps, in the office of the County Recorder of said County; and that portion of Granted for: Description: Lot 26 of said Tract, described as follows: Beginning at the southwesterly corner of said Lot 19; thence Easterly, in a direct line, to a point on the easterly line of said Lot 26, distant 20 feet Southerly from the southeasterly corner of said Lot 19; thence Northerly along said easterly line, 20 feet to said southeasterly corner; thence Westerly along the southerly line of said Lot 19 to the said point of beginning. Accepted by State of California, December 28, 1950. #3588 Copied by Schwartz, March 29, 1951; compared by Hostetler. PLATTED ON INDEX MAP NO. BY 49 BY DUTCH 2-20-52 49 PLATTED ON CADASTRAL MAP NO. 34-0-1 BY PLATTED ON ASSESSOR'S BOOK NO. BY Donegan 6-27-51 CROSS REFERENCED CHECKED BY

Recorded in Book 35590, Page 305, Official Records, Feb. 16, 1951. Mrs. Nell Louise Hill, a widow Grantor: State of California Grantee: Nature of Conveyance: Grant Deed M. B. 234 - 38 Date of Conveyance: December 28, 1950 Consideration: (<u>Accepted for Public Purposes</u>) Lots 13 and 14 of Tract No. 11502, as per map recorded in Book 234 at Pages 37 and 38, of Maps, in the office Granted for: Description: of the County Recorder of said County. EXCEPT the northerly 67 feet of said Lots 13 and 14. Accepted by State of California, January 18, 1951. #3889 Copied by Schwartz, March 29, 1951; compared by Hostetler. 4-PLATTED ON INDEX MAP NO. BY PLATTED ON CADASTRAL MAP NO. BY PLATTED ON ASSESSOR'S BOOK NO. 876 BY CHECKED BY CROSS REFERENCED BY Ehnes 6-27-55 Recorded in Book 35590, Page 390, Official Records, Feb. 16, 1951 Grantors: Major G. Foster and Helen B. Foster, husband and wife. Grantee: <u>State of California</u> Nature of Conveyance: Grant Deed F.M. 12037-1 Date of Conveyance: December 20, 1950 Consideration: Granted for: (Accepted for Public Purposes) Description: Lot 2 of Tract No. 7278, as per map recorded in Book 73, at pages 15 and 16, of Maps, in the office of the County Recorder of said County. Accepted by State of California, January 26, 1951. #3590 Copied by Schwartz, March 29, 1951; compared by Hostetler. 49 BY DUTCH 2-20-52 49 PLATTED ON INDEX MAP NO. BY PLATTED ON CADASTRAL MAP NO. PLATTED ON ASSESSOR'S BOOK NO. 340-1 BY CROSS REFERENCED BY Donegan 6-27-51 CHECKED BY Recorded in Book 35590, Page 307, Official Records, Feb. 16, 1951 Grantor: John A.Gray, Referee in Partition Case No. 410522, Superior Court of the State of California in and for the County of Los Angeles State of California Grantee: Nature of Conveyance: Grant Deed F.M. 20022 Date of Conveyance: December 1, 1950 MM 145 Consideration: F.M. 12013-2 Granted for: Lot "A" of Tract No. 171, as per map recorded in Book Description: 15 at page 74 of Maps, in the office of the County Recorder of said County. ALSO all right, title and interest in and to that certain party wall as disclosed by a party wall agreement between Benjamin Kingsbaker and James Fennessey recorded in Book 639, page 194 of Deeds, in the office of said County Recorder. This deed is executed in configrmity with and pursuant to that certain Judgment Confirming Sale and Ordering Referee to execute deed dated November 30, 1950, in matter of Murphy vs. Waldron, S.C. No. 410522, Los Angeles County, a certified copy of which Judgment is hereto attached and made a part hereof. E-104

180

Accepted by State of California, December 28, 1950. #3591 Copied by Schwartz, March 29, 1951; compared by Hostetler. 9 PLATTED ON INDEX MAP NO. 9 BY So//ance 2-6-52 PLATTED ON CADASTRAL MAP NO. BY PLATTED ON ASSESSOR'S BOOK NO. BY 16 CROSS REFERENCED BY Ehnes CHECKED BY 5-2-55 Recorded in Book 35590, Page 328, Official Records, Feb. 16, 1951 Los Angeles City School District of Los Angeles County, which acquired title to a portion of the property here-Grantors: in after described, as The Board of Education of the City of Los Angeles Grantee: State of California Nature of Conveyance: Grant Deed Date of Conveyance: November 8, 1945 M.M. 146 Consideration: Granted for: Freeway PARCEL 1: Lots 29, 30, 31, 32 and 33 in Block 9 of Park Tract, as per map recorded in Book 7, Pages 26 and 27, of Miscellaneous Records, in the office of Description: the County Recorder of said County. PARCEL 2: Those portions of Lots 34 and 35 in said Block 9 of Park Tract, lying Easterly of a direct line between a point on the northwesterly line of said Lot 34, distant south-westerly thereon 22 feet from the most northerly corner of said Lot 34, and a point on the southeasterly line of said Lot 35, dis-tant northeasterly thereon 37 feet from the most southerly corner of said Lot 35. This conveyance is made for the purposes of a freeway and the grantor hereby releases and relinquishes to the grantee any and all abbutter's rights, including access rights, appurtenant to grantor's remaining property, in and to said freeway. Accepted by State of California, January 29, 1951. #3592 Copied by Schwartz, March 29, 1951; compared by Hostetler 9 BY So/lance 2652 PLATTED ON INDEX MAP NO. PLATTED ON CADASTRAL MAP NO. BY PLATTED ON ASSESSOR'S BOOK NO. 37 ΒY CROSS REFERENCED CHECKED BY ΒY Ehnes 5-3-55 Recorded in Book 35590, Page 336, Official Records, Feb. 16, 1951 Grantor: Edythe A. Gameral, a married woman. Grantee: <u>State of California</u> Nature of Conveyance: Grant Deed Date of Conveyance: November 26, 1950 Consideration: Freeway Granted for: PARCEL 1: That portion of the southerly 40 feet of Lot 2 and the northerly 20 feet of Lot 3, as measur-Description: ed along the easterly line of said lots, of Tract No. 2448, as per map recorded in Book 23, Page 79, of Maps, in the office of the County Recorder of said County, described as follows: Beginning at the southwesterly corner of said northerly 20 feet of Lot 3; thence Northerly along the westerly lines of said Lot 3 and Lot 2 a

distance of 30 feet; thence Southeasterly in a direct line to a point in the southerly line of said northerly 20 feet of Lot 3, distant Easterly thereon 55 feet from said southwesterly corner; thence Westerly along said southerly line, 55 feet to the said point of beginning.

The Northerly 0.13 feet of the Westerly 46.90 feet of the Southerly 40.13 feet of said Lot 2 of said Tract No. 2448. This conveyance is made for the purposes of a freeway.

Conditions not copied.

Accepted by State of California, December 28, 1950.

#3593 Copied by Schwartz, March 29, 1951; compared by Hostetler.

PLATTED	ON INDEX MAP	NO. 40	40 BY	DILLON	1-24-52
PLATTED	ON CADASTRAL	MAP NO.	BY		
PLATTED	ON ASSESSOR'S	BBOOK NO. 23	5 BY		
CHECKED	BY	CROSS REFEREN	CED BYC	arcia	10-7-52

Recorded in Book 35564, Page 421, Official Records, Feb. 14, 1951 Grantors: Al Sperling Beauty Products Company, a co-partnership, composed of Albert Sperling, Herman Sperling, Samuel J. Sperling and Ruth Sperling.

Grantee: <u>State of California</u> Nature of Conveyance: Grant Deed Date of Conveyance: January 30, 1951 Consideration: Granted for: <u>Freeway</u>

Description:

Those portions of Lots 10 and 11 of a Subdivision of a portion of Lot 1 in Block 37 of Hancock's Survey, as per map recorded in Book 5, Page 566, of Miscellaneous Records, in the office of the County Recorder of said County described as follows: Beginning at

M. M. 150

laneous Records, in the office of the County Recorder of said County, described as follows: Beginning at the most easterly corner of said Lot 10; thence along the northeasterly line of said lot, N. 65° 30' 43" W., a distance of 13.29 feet; thence S. 60° 30' 04" W., a distance of 128.20 feet; thence Westerly along a curve, concave to the North and tangent to said last described course, having a radius of 40.00 feet, an arc distance of 37.70 feet, more or less, to the most westerly corner of said Lot 11; thence Southeasterly along the southwesterly lines of said lots to the most southerly corner of said Lot 10; thence Northeasterly along the southeasterly line of said Lot 10 to the said point of beginning. This conveyance is made for the purposes of a freeway. Conditions not copied.

Accepted by State of California, February 7, 1951.

#3870 Copied by Schwartz, March 29, 1951; compared by Hostetler.

PLATTED ON	INDEX MAP NO. 9	9 BY Sollance 2-6-52
PLATTED ON	CADASTRAL MAP NO	BY
PLATTED ON	ASSESSOR'S BOOK NO. 28	BY
CHECKED BY	CROSS REFERENCE	D BY Ehnes
•	·	5-3-55

Recorded in Book 35564, Page 419, Official Records, Feb. 14, 1951. Grantor: Milton C. Atkins, a widower Grantee: <u>State of California</u> *M.M. 133* Nature of Conveyance: Grant Deed Date of Conveyance: December 28, 1950 Consideration: Granted for: (Accepted for Public Purposes)

182	
Description: Lot 22 of Washington Park, as shown on map recorded in Book 11, Pages 74 and 75 of Maps, in the office of the County Recorder of said County. Accepted by State of California, January 16, 1951. #3871 Copied by Schwartz, March 29, 1951; compared by Hostetler.	
PLATTED ON INDEX MAP NO. $4'$ $4'$ BY OUTCH 3-3-52	
PLATTED ON CADASTRAL MAP NO. BY	
PLATTED ON ASSESSOR'S BOOK NO. 224 BY	
CHECKED BY CROSS REFERENCED BY Ehnes 4-27-55	
Recorded in Book 35564, Page 448, Official Records, Feb. 14, 1951 Grantor: Candace Elizabeth Martin, a widow. Grantee: <u>State of California</u> Nature of Conveyance: Grant Deed <u>M.M. 133</u> Date of Conveyance: January 2, 1951 Consideration: Granted for: (<u>Accepted for Public Purposes</u>) Description: Lot 21 of Washington Park, as shown on map recorded in Book 11, Pages 74 and 75 of Maps in the office of the County Recorder of said County. Accepted by State of California, January 22, 1951. #3872 Copied by Schwartz, March 29, 1951; compared by Hostetler.	
PLATTED ON INDEX MAP NO. 41 BY DUTCH 3-3-52	
PLATTED ON CADASTRAL MAP NO. BY	
PLATTED ON ASSESSOR'S BOOK NO. 224 BY	\bigcirc
CHECKED BY CROSS REFERENCED BY Ennes	•
4-27-55	*)
Recorded in Book 35564, Page 427, Official Records, Feb. 14, 1951. Grantors: Alice Manuel McGonigle, who acquired title as Alice V. McGonigle, a widow; and William Bernard McGonigle, a married man dealing with his separate property. Grantee: State of California Nature of Conveyance: Grant Deed Date of Conveyance: December 16, 1950 Consideration:	•
Granted for: (<u>Accepted for Public Purposes</u>) Description: All of that tract or parcel of land and premises des- cribed as follows: Beginning at a point in the south- erly line of Aliso Street, in the City, County and State aforesaid, at the northwest corner of lot con- veyed by Charles F. Lepaon to Medora and Caroline Hereford by deed recorded in Book 7 at Page 391 of Deeds, Records of said County; thence N. Sl ^o 31' W., along the southerly line of Aliso Street, 50 feet to the northeast corner of land conveyed by	
Charles F. Lepaon to William S. Van Dusen, by deed recorded in Book 7 at Page 387 of said Deed Records; thence S. 8° 30' W., along the easterly line of land so conveyed to Van Dusen, 100 feet; thence Easterly, parallel with the southerly line of Aliso Street, 50 feet to the westerly line of land so conveyed to Medora and Caroline Hereford; thence N. 8° 30' E., along said westerly line, 100 feet to the point of beginning. Accepted by State of California, January 8, 1951. #3873 Copied by Schwartz, March 29, 1951; compared by Hostetler. PLATTED ON INDEX MAP NO. 9 BY 50//ance 2-6-52	
PLATTED ON INDEX MAP NO.BYPLATTED ON CADASTRAL MAP NO.BYPLATTED ON ASSESSOR'S BOOK NO.BYCHECKED BYCROSS REFERENCEDE-1045-13-55	

Recorded in Book 35565, Page 184, Official Records, Feb. 14, 1951 Grantors: Richard H. Armstrong and Annie M. Armstrong, Husb. & wife. Grantee: <u>State of California</u> Nature of Conveyance: Grant Deed Date of Conveyance: November 29, 1950 C.S. B-1979 Sheet 2 Consideration: Granted for: (Accepted for Public Purposes)
Description: Lot 53 of Tract No. 12494 as shown on map recorded in
Book 260, pages 18 to 22, inclusive, of Maps, in the
office of the County Recorder of said County.
Accepted by State of California, January 2, 1951.
#3913 Copied by Schwartz, March 29, 1951; compared by Hostetler. PLATTED ON INDEX MAP NO. ĒC 30 BY Parsons 1/21/52 PLATTED ON CADASTRAL MAP NO. BY PLATTED ON ASSESSOR'S BOOK NO. BY BY BEATTIE CHECKED BY CROSS REFERENCED Recorded in Book 35628, page 146, Official Records, Feb. 21, 1951 Grantor: Foster and Kleiser Company Grantee: <u>State of California</u> Nature of Conveyance: Quitclaim Deed C.S. B-1979 Sheet 1 January 9, 1951 Date of Conveyance: Consideration: Granted for: (Accepted for public purposes) Description: Lot 6 in Block 2 of Subdivision of Blocks 1 to 24 inc. of the Inner Harbor Tract as shown on map recorded in Book 10, page 178, of Maps, in the office of the County Recorder of said County. EXCEPTING THEREFROM, the northerly 20 feet thereof. Accepted by State of California, January 23, 1951. #3726 Copied by Hostetler, March 29, 1951; compared by McWatters. 30 BY Tarsons 1/21/52 PLATTED ON INDEX MAP NO. PLATTED ON CADASTRAL MAP NO. BY PLATTED ON ASSESSOR'S BOOK NO. 158 BY CHECKED BY CROSS REFERENCED BY BEATTIE 11-21-52 Recorded in Book 35628, page 133, Official Records, Feb. 21, 1951 Grantor: C. C. Hensley, a single man Grantee: <u>State of California</u> Nature of Conveyance: Grant Deed Date of Conveyance: January 9, 1951 C. S. B-1979-1 Consideration: Granted for: <u>(Accepted for public purposes)</u> Description: Lot 6 in Block 2 of Subdivision of Blocks 1 to 24 inc. of the Inner Harbor Tract, as shown on map recorded in Book 10, page 178 of Maps, in the office of the County Recorder of said County. EXCEPTING THEREFROM, the northerly 20 feet thereof. Accepted by State of California, January 23, 1951. #3727 Copied by Hostetler, March 29, 1951; compared by ^McWatters. PLATTED ON INDEX MAP NO. BY PLATTED ON CADASTRAL MAP NO. BY PLATTED ON ASSESSOR'S BOOK NO. 158 BY CHECKED BY CROSS REFERENCED BY Ehnes 6-16-55 E-104 -

184 Recorded in Book 35628, page 292, Official Records, Feb. 21, 19 Grantors: John R. Heath and Lewis F. Marquis, Executors of the 1951 Estate of Harriet A. Heath, deceased State of California Grantee: Nature of Conveyance: Grant Deed F.M. 12029-3 Date of Conveyance: June 23, 1950 Consideration: Granted for: Public highway That portion of the N.1/2 of the S.W.1/4 of Section Description: 12, T.3 S., R.12 W., in the Rancho Santa Gertrudes, as per map recorded in Book 1, Page 502 of Miscellaneous Records, in the office of the County Recorder of said described as follows: Beginning at the inter-County, section of the east line of Studebaker Road, 60.00 feet wide, as described in deed recorded in Book 7162, Page 311, of Official Records in the office of the County Recorder of said County, with the northeasterly line of Firestone Blvd., 80.00 feet wide; thence along said northeasterly line S. 57° 10' 01" E.,282.07 feet; thence N. 53° 21' 10" W.,180.40 feet to a line parallel with and distant 12.00 feet Northeasterly, measured at right angles, from said northeasterly line of Firestone Blvd; thence along said parallel line N.57° 10' 01" W.,55.00 feet, more or less, to the point of tangency thereof with a curve, concave Northeasterly, having a radius of 101.00 feet, which curve is also tangent to said easterly line of Studebaker Road; thence Northwesterly along said curve an arc distance of 100.52 feet to said easterly line; thence along said easterly line, S. 0° 08' 46" E., 69.16 feet to the said point of beginning. This deed is executed in conformity with and pursuant to an order of Court Authorizing Conveyance of Easement had in the Matter of the Estate of Harriet A. Heath, deceased, Probate Case No.277177, a certified copy of which Order is attached hereto and made a part hereof. Accepted by State of California, October 25, 1950. #3728 Copied by Hostetler, March 29, 1951; compared by McWatters. 33 BY DILLON 3-14-52 PLATTED ON INDEX MAP NO. PLATTED ON CADASTRAL MAP NO. BY 788 PLATTED ON ASSESSOR'S BOOK NO. BY CHECKED BY CROSS REFERENCED BY Ehnes 6-16-55 Recorded in Book 35628, page 306, Official Records, Feb. 21, 1951 Grantors: George A. Ryan and Beulah A. Ryan, husband and wife Grantee: <u>State of California</u> Nature of Conveyance: Grant Deed C5B2010-6 Date of Conveyance: September 14, 1950 Consideration: Granted for: Fr<u>eeway</u> Description: That portion of the N. 1/8 of the S.E.1/4 of the N.W. 1/4 of Section 25, in T.5 N.,R.17 W.,S.B.B.& M., included within a strip of land 220 feet wide lying 80 feet Northeasterly and 140 feet Southwesterly of the following described center line: Beginning at a point in the south line of the northwest 1/4 of said Section 25, distant thereon S. 89° 49' 38" W., 583.19 feet from a 2" iron pipe with a brass cap set at the center of said Section 25; thence N.31°43'00"W., 3121.85 feet to a point in the north line of Section 25 distant thereon N. 89° 56' 16" E., 455.13 feet from a standard Los Angeles County monument marking the northwest corner of said Section 25. This conveyance is made for the purposes of a freeway. Conditions not copied. Conditions not copied. Accepted by State of California, January 24, 1951 #3729 Copied by Hostetler, March 29, 1951; compared by McWatters.

17 BY So//ance 3-24-52 PLATTED ON INDEX MAP NO. PLATTED ON CADASTRAL MAP NO. BY PLATTED ON ASSESSOR'S BOOK NO. 382 ΒY CROSS REFERENCED BY RUNCO 4-14-52 CHECKED BY

Recorded in Book 35614, Page 442, Official Records, Feb. 20, 1951 Grantors: Alfred E. Neumann and Mozelle A. Neumann, husband & wife. State of California Grantee: Nature of Conveyance: Grant Deed Date of Conveyance: July 14, 1950 C.S.B. 442-2 Consideration: Public Highway The northerly 20 feet of Lots 11 and 12 in Block 2 of Redondo Villa Tract, as per map recorded in Book 10 Granted for: Description:

at Pages 52 and 53 of Maps, in the office of the County Recorder of said County.

Accepted by the State of California, December 29, 1950. #3785 Copied by Schwartz, March 30, 1951; compared by Hostetler.

25 BY DILLON 1-15-51 PLATTED ON INDEX MAP NO. PLATTED ON CADASTRAL MAP NO. BY PLATTED ON ASSESSOR'S BOOK NO. 144 BY CHECKED BY CROSS REFERENCED BY GARCIA 10-17-52

Recorded in Book 35614, Page 434, Official Records, Feb. 20, 1951 Grantors: Philip E. Rossetti and Nellie B. Rossetti, husband & wife Grantee: <u>State of California</u> Nature of Conveyance: Grant Deed

Date of Conveyance: December 18, 1950 C.S. B-191-11 Consideration:

Granted for: Public Highway

Description: <u>A strip of land 10.00 feet wide</u>, being the northerly 10.00 feet of Lot 9 and the northerly 10.00 feet of the easterly 25.00 feet of Lot 10 of Tract No. 10034, as per map recorded in Book 146, pages 51 to 57, of Maps, in the office of the County Recorder of said

County. Subject to an easement over the northerly 10.00 feet of the westerly 25.00 feet of Lot 9 and over the northerly 10.00 feet of the easterly 25.00 feet of Lot 10 as reserved by the City of Monte-bello in deed recorded in Book 24202 page 330 of Official Records, in the office of said Recorder.

Accepted by State of California, January 22, 1951. #3786 Copied by Schwartz, March 30, 1951; compared by Hostetler.

PLATTED ON INDEX MAP NO. PLATTED ON CADASTRAL MAP NO. BY PLATTED ON ASSESSOR'S BOOK NO. 715-2 BY CROSS REFERENCED BY CHECKED BY Ehres 3-29-55

36 BY 50//ance 1-25-52

186 Recorded in Book 35614, Page 438, Official Records, Feb. 20, 1951 Grantors: Marvin M. Miller and Elma Miller, husband and wife Grantee: <u>State of California</u> Nature of Conveyance: Grant Deed Date of Conveyance: November 29, 1950 C. S. B-191-11 Consideration: Granted for: Public Highway A strip of land 10.00 feet wide, being the northerly 10.00 feet of Lot 32 of Tract No. 10034, as per map recorded in Book 146, pages 51 to 57, of Maps, in the office of the County Recorder of said County. Description: EXCEPTING therefrom the easterly 25.00 feet. Accepted by the State of California, January 10, 1951. #3787 Copied by Schwartz, March 30, 1951; compared by Hostetler. 36 BY Sollance 1-25-52 PLATTED ON INDEX MAP NO. BY PLATTED ON CADASTRAL MAP NO. 715-2 BY PLATTED ON ASSESSOR'S BOOK NO. CROSS REFERENCED BY Ehnes CHECKED BY 4-29-55 Recorded in Book 35614, Page 426, Official Records, Feb. 20, 1951 Grantors: Stephen B. Heck and Ethel V. Heck, husband and wife Grantee: State of California Nature of Conveyance: Grant Deed Date of Conveyance: November 11, 1950 C.S. B-1979 Sheet 1 Consideration: Granted for: Freeway That portion of Lot 13 in Block D of Tract No. 5728 as shown on map recorded in Book 68, page 10 of Maps, Description: in the office of the County Recorder of said County, described as follows: Beginning at a point in the northerly line of said lot, distant Westerly thereon 41.75 feet from the northeasterly corner of said lot; thence Easter-ly along said northerly line, 41.75 feet to said northeasterly corner; thence Southerly along the easterly line of said lot, a distance of 40.00 feet to the southeast corner of said lot; thence Westerly along the southerly line of said lot, a distance of 50.44 feet; thence Northerly in a direct line to said point of beginning. This conveyance is made for the purposes of a freeway. Conditions not copied. Accepted by the State of California, December 28, 1950. #3788 Copied by Schwartz, March 30, 1951; compared by Hostetler. 30 BY Parsons 1/21/52 PLATTED ON INDEX MAP NO. PLATTED ON CADASTRAL MAP NO. ΒY PLATTED ON ASSESSOR'S BOOK NO. 380-2 BY BY Bealtie 11-20.52 CROSS REFERENCED CHECKED BY Recorded in Book 35614, Page 420, Official Records, Feb. 20, 1951 Grantors: Posey L. Mabe and Inez W. Mabe, husband and wife. Grantee: <u>State of California</u> Nature of Conveyance: Grant Deed M. M. 133 Date of Conveyance: January 17, 1951 Consideration: Granted for: (Accepted for Public Purposes)

Description: Lot 47 of Washington Park, as shown on map recorded in Book 11, Pages 74 and 75 of Maps, in the office of the County Recorder of said County. Accepted by State of California, February 1, 1951. #3789 Copied by Schwartz, March 30, 1951; compared by Hostetler. 41 BY OUTCH 3-3-52 PLATTED ON INDEX MAP NO. PLATTED ON CADASTRAL MAP NO. BY PLATTED ON ASSESSOR'S BOOK NO. 224 BY CROSS REFERENCED BY Ehnes CHECKED BY 4-27-55 Recorded in Book 35614, Page 422, Official Records, Feb. 20, 1951 Granters: Posey L. Mabe and Inez W. Mabe, husband and wife. State of California Grantee: Some as Above Nature of Conveyance: Grant Deed Date of Conveyance: January 17, 1951 M.M. 133 Consideration: (<u>Accepted for Public Purposes</u>) Lot 47 of Washington Park, as shown on map recorded in Book 11, Pages 74 and 75 of Maps, in the office of the Granted for: Description: County Recorder of said County. Accepted by State of California, January 10, 1951. #3790 Copied by Schwartz, March 30, 1951; compared by Hostetler. 41 BY DUTCH 3-3-52 PLATTED ON INDEX MAP NO. PLATTED ON CADASTRAL MAP NO. BY PLATTED ON ASSESSOR'S BOOK NO. 224 BY BY CROSS REFERENCED Ebnes CHECKED BY 4-27-55 Recorded in Book 35614, Page 430, Official Records, Feb. 20, 1951 Grantors: Robert H. Worthington, also known as Robert Henry Worthington and Zelma L. Worthington, also known as Zelma Lea Worthington, husband and wife. Grantee: <u>State of California</u> Nature of Conveyance: Grant Deed C. S. B-1690-3 Date of Conveyance: December 9, 1950. Consideration: Granted for: (<u>Accepted for Public Purposes</u>) Description: Lot 12 in Block 6 of Ramona Park, as per map recorded in Book 11 at Pages 114 and 115 of Maps, in the office of the County Recorder of said County. Accepted by State of California, December 29, 1950. #3791 Copied by Schwartz, March 30, 1951; compared by Hostetler BY DILLON 2-15-52 8 PLATTED ON INDEX MAP NO. BY PLATTED ON CADASTRAL MAP NO. PLATTED ON ASSESSOR'S BOOK NO. 450-1 BY BY G.E. REID 10.24.51 CROSS REFERENCED CHECKED BY

E-104

Torrens Doc. 5480-T, Entered on Cert. YZ-101392, Feb. 19, 1951 Recorded in Book 35599, page 202, Official Records, Feb. 19, 1951 Entered in Judgment Book 2238, page 262, February 7, 1951 THE PEOPLE OF THE STATE OF CALIFORNIA, acting by and through the Department No. 552051

of Public Works,	C.S.B.2011	
vs. GEORGE HOE, et al.	Plaintiff.	PARCELS 8 and 9
deolide non, et al.	Defendants.	FINAL ORDER OF CONDEMNA- TION.

NOW, THEREFORE, IT IS HEREBY ORDERED, ADJUDGED AND DECREED that the following described pareels of real property be, and they are, hereby condemned to become the property of plaintiff for uses and purposes set forth in said complaint, to wit, for State High-way purposes, said real property being situated in the County of Los Angeles, State of California, and more particularly described as follows:

PARCEL 8 A right of way in fee for State highway purposes in and to that portion of Lot B of Tract No. 9942, in the County of Los Angeles, recorded in Book 140, pages 20 and 21, of Maps, in the Office of the County Recorder of said County, described as a whole as follows:

Beginning at the most southerly corner of said Lot B; thence northwesterly along the southwesterly line of said Lot a distance of 110.92 feet; thence northeasterly along a line parallel with the southeasterly line of said lot to a line which is parallel with and distant 17 feet northeasterly measured at right angles, from said southwesterly line; thence southeasterly along said parallel line to the southeasterly line of said lot; thence southwesterly along

said southeasterly line to the point of beginning. Containing 1886 square feet, being a part of a larger par-cel. **BARCEL 9:** A right of way in fee for State highway purposes in and to all of Lot D, and that portion of Lot C of Tract No. 9942, in the County of Los Angeles, shown on map thereof recorded in Book 140, pages 20 and 21, of Maps, in the office of theCounty Recorder of said County, described as follows:

Beginning at the most southerly corner of said Lot C; thence northwesterly along the southwesterly line of said Lot, a distance of 3.53 feet to the most westerly corner of said lot; thence north-easterly along the northwesterly line of said lot to a line parallel with the southwesterly lines of Lots B, D and E of said Tract No. 9942, and distant 17 feet northeasterly, measured at right angles, from said southwesterly lines; thence southeasterly along said parallel line to the southeasterly line of said Lot C; thence south westerly along said southeasterly line of Lot C to the point of beginning.

Containing 60 square feet, being a part of a larger parcel. The above described parcel is registered land under Land Registra-

tion Act, as shown by Certificate of Title No. SZ-54469, last registered in the name of Edward A. Bonner and W. Barton Griffith. IT IS FURTHER ORDERED that a copy of this order and judgment be filed in the Office of the County Recorder of the County of Los Angeles, State of California, and that a further copy of this order and judgment be filed in the office of the Registrar of Titles in and for the County of Los Angeles, State of California, and thereupon the real property as hereinabove described, together with any and all improvements thereon pertaining to the realty and the title thereto shall vest in plaintiff in fee simple absolute.

Dated Feb	. 6, 1951	W. TURNEY FOX	
	9	Judge of the Superior Court	
#3108 Cop	ied by McWatters Marc	h 30, 1951; Compared by Hostetler.	
PLATTED C	N INDEX MAP NO.	46 BY Parsons 1/14/51	
PLATTED C	N CADASTRAL MAP NO.	BY	
PLATTED C	N ASSESSOR'S BOOK NO.	322 BY	
CHECKED E	CROSS REFE	RENCED BY Marty 8-12-52	

Recorded in Book 35602, page 311, Official Records, Feb. 19, 1951 Grantor: Irma E. Francisco, a married woman, and Myron E. Francisco, her husband.

State of California Grantee: Nature of Conveyance: Grant Deed

Date of Conveyance: April 18, 1950 C.S.B.442-2

Consideration:

Granted for: <u>Public Highway</u> Description: The southerly 20 feet of Lots 21 and 22 in Block **112** of Redondo Villa Tract "B", as per map recorded in Book 11 at Pages 110 and 111 of Maps, in the office of the County Recorder of said County.

The undersigned also grants to the State of California the privilege and right to construct and maintain embankment slopes on the land of the undersigned, beyond the limits of the above described portions of Lots 21 and 22, not to exceed a distance of 13 feet Northerly from the northerly line of said portions of Lots 21 and 22.

The grantor understands that the present intention of the grantee. is to construct and maintain a public highway.

CONDITIONS NOT COPIED.

Accepted by the State of California January 16, 1951 #3428 Copied by McWatters March 30, 1951; Compared by Hostetler.

. 25 BY DILLON 1-15-52 PLATTED ON INDEX MAP NO. PLATTED ON CADASTRAL MAP NO. BY

140 PLATTED ON ASSESSOR'S BOOK NO. BY

CHECKED BY

CROSS REFERENCED

BY Garcia 10-16-52

Recorded in Book 35602, page 325, Official Records, Feb. 19, 1951 Grantor: Sadie Rosso, a widow Grantee: <u>State of California</u> Nature of Conveyance: Grant Deed

Date of Conveyance: November 21, 1950 C.S.B.442-2

Consideration: Granted for:

Public Highway The northerly 20 feet of Lots 6, 7 and 8 in Block 7 Description: of Redondo Villa Tract, as per map recorded in Book 10 at Pages 82 and 83 of Maps, in the office of the County Recorder of said County.

BY

BY GARCIA 10-16-52

It is understood that the highway to be constructed on the above described parcel - Conditions not copied.

Accepted by the State of California January 24, 1951

#3429 Copied by McWatters March 30, 1951; Compared by Hostetler.

25 BY DILLON 1-15-52 PLATTED ON INDEX MAP NO.

CROSS REFERENCED

PLATTED ON CADASTRAL MAP NO.

1.4 -BY PLATTED ON ASSESSOR'S BOOK NO.

CHECKED BY

Recorded in Book 35602, page 322, Official Records, Feb. 19, 1951 Grantor: Arthur N. Crawford and Mary C. Crawford, husband and wife Grantee: <u>State of California</u> Nature of Conveyance: Grant Deed Date of Conveyance: July 19, 1950 C.S.B. 442-2 Consideration: Public Highway The southerly 20 feet of Lot 23 and the southerly 20 feet of the westerly 7 feet of Lot 24, all in Block 109 of Redondo Villa Tract "B", as per map recorded in Book 11 at Pages 110 and 111 of Maps, in the Granted for: Description: office of the County Recorder of said County. The undersigned also grant to the State of California the privilege and right to construct and maintain excavation slopes and embank-ment slopes on the land of the undersigned, beyond the limits of the above described portions of Lots 23 and 24, not to exceed a distance of 6 feet Northerly from the northerly lines of the above described portions of Lots 23 and 24. <u>CONDITIONS NOT COPIED</u> #3430 Copied by McWatters March 30, 1951; Compared by Hostetler. Accepted by the State of California January 24, 1951 PLATTED ON INDEX MAP NO. 25 BY DILLON 1-15-52 PLATTED ON CADASTRAL MAP NO. BY 14-8-PLATTED ON ASSESSOR'S BOOK NO. BY CHECKED BY CROSS REFERENCED BY GARCIA 10-16-52 Recorded in Book 35602, page 250, Official Records, Feb. 19, 1951 Grantor: Ashmun Realty Inc. Grantee: <u>State of California</u> Nature of Conveyance: Grant Deed C. S. B-191-11 Date of Conveyance: January 9, 1951 Consideration: Public Highway A strip of land 10.00 feet wide, being the northerly 10 feet of the easterly 25.00 feet of Lot 38 of Tract No. 10034, as per map recorded in Bock 146, pages 51 to 57, of Maps, in the office of the County Recorder Granted for: Description: of said County. Accepted by the State of California February 1, 1951 #3431 Copied by McWatters March 30, 1951; Compared by Hostetler. 36 BY DILLON 1-15-52 PLATTED ON INDEX MAP NO. PLATTED ON GADASTRAL MAP NO. . ΒY PLATTED ON ASSESSOR'S BOOK NO. 715 BY BY Ehnes CHECKED BY CROSS REFERENCED 6-17-55

Recorded in Book 35602, page 327, Official Records, Feb. 19, 1951 Grantor: Nelson H. Thomas and Virginia B. Thomas, hus. & wife. Grantee: <u>State of California</u> Nature of Conveyance: Grant Deed Date of Conveyance: November 28th, 1950 F.M. 11979-5

Consideration:

Granted for: Freeway

Ż

ī,

That portion of Lot 57 of Tract No. 7717, as shown on map recorded in Book 164, pages 27 to 31, inclusive, of Description: maps, in the office of the County Recorder of said County.

EXCEPTING THEREFROM that portion of Lot 57 described as follows: Beginning at the southeast corner of said Lot 57; thence N. 26°08'45" Beginning at the southeast corner of said Lot 57; thence N. 2000.45" E., 15.64 feet to beginning of a tangent curve concave to the south-west and having a radius of 15 feet; thence northwest along said curve 23.56 feet; thence N. 63°51'15" W., tangent to last mentioned curve 30 feet; thence S. 26°08'45" W., 52.00 feet, more or less, to the southerly line of said lot; thence N. 89°55'55" E., along said southerly line 50.16 feet, more or less, to the point of beginning. This conveyance is made for the purpose of a freeway. Accepted by the State of California January 24, 1951. #3432 Copied by McWatters.April 2, 1951; Compared by Hostetler.

32 BY Sollance 2-26-52 PLATTED ON INDEX MAP NO. PLATTED ON CADASTRAL MAP NO. ΒY 425 PLATTED ON ASSESSOR'S BOOK NO. BY CROSS REFERENCED ΒY CHECKED BY Ehnes 6-17-55

Recorded in Book 35602, page 330, Official Records, Feb. 19, 1951 Grantor: W. C. Metgalfe and Ethel Metcalfe, husband and wife. State of California Grantee: Portions of this Note: Nature of Conveyance: Grant Deed deed fall within Brookpark Date of Conveyance: December 5, 1950 Rd Aas dedicated by Tract No. Consideration: CSB: 666-2 16345, N.B. 398-25, 26, but is N.G. for Nature of Conveyance: Grant Deed Consideration: Granted for: Freeway Description: That portion of Lot 3 in Block J of Tract No. 212 as shown on map recorded in Book 14, pages 54 and 55, of Maps, in the office of the County Recorder of said

County, described as follows:

Beginning at the most southerly corner of said Lot 3; thence along the southeasterly line of baid lot, N. 52°53'47" E., 445.20 feet to the most easterly corner of said lot; thence along the northeasterly line of said lot, N. 37°06'13" W., 20.00 feet to a line parallel with and distant 20.00 Northwesterly, measured at right angles, from said southeasterly line; thence along said parallel line, S. 52°53' 47" W., 258.52 feet to a curve concave Northeasterly and having a radius of 2915 feet; thence from a tangent which bears N. 32°46'25" W., Northwesterly along said curve, through an angle of 13°46'21", an arc distance of 700.69 feet to the northwesterly line of said lot thence Southwesterly along said northwesterly line to the most wester-ly corner of said lot; thence along the southwesterly line of said lot to said point of beginnning. This conveyance is made for the purpose of a freeway.

Accepted by the State of California December 18, 1950 #3433 Copied by McWatters April 2, 1951; Compared by Hostetler.

192			
PLATTED ON INDEX MAP NO.	36	BY So/lance 1-25.	-52
PLATTED ON CADASTRAL MAP		BY .	
PLATTED ON ASSESSOR'S BO		BY	
CHECKED BY		BYRunco 11-16-51	
CHECKED BI	CROSS REFERENCED	BIRONCO N 10 SI	
•	· · · ·		
Recorded in Book 35602, GrantonSabina Vina Bradw Grantee: State of Califor Nature of Conveyance: G Date of Conveyance: Jan Consideration: Granted for: (accepted Description: Lot 21 of 26, page 5 Accepted by the State of #3434 Copied by McWatter	ell, a widow rnia rant Deed uary 16, 1951 for public purposes) the Overton Tract, as 2, of Miscellaneous I California January 2	19. M. 157 s per map recorded Records, of said (26, 1951	in Book County.
PLATTED ON INDEX MAP NO.		9 BY So//ance 2-6-52	
PLATTED ON CADASTRAL MAP	NO.	BY	
PLATTED ON ASSESSORUS BO	ok no.	BY	
CHECKED BY C	ROSS REFERENCED	BY <i>Ehnes</i> 5-3-55	
Grantee: <u>State of Cali</u> Nature of Conveyance: G Date of Conveyance: Jan Consideration: Granted for: <u>(Accepted</u> Description: The south and 30 of Book26, pa office of North therefrom, measured Accepted by the State of #3435 Copied by McWatter	a, also known as Juli o known as Mary Marti fornia. rant Deed uary 11, 1951 for Public Purposes) 38.50 feet of those p the Overton Tract, as ge 52, of Miscellaned the County Recorder of line parallel with El d along the east line California January 2 s April 2, 1951; Comp	o Martinez, and M inez, husband & wi <i>M. M. 157</i> Fortions of Lots 2 s per map recorded bus Records, in th of said County, ly leventh Street and s of Overton Street 24, 1951	fary fe. 28, 29 in 19 19 176 ft. 2.
PLATTED ON INDEX MAP NO.	· · ·		
PLATTED ON CADASTRAL MAP		BY	
PLATTED ON ASSESSOR'S BO	•	ВҮ	
CHECKED BY C	ROSS REFERENCED	BY <i>Ehnes</i> 5-3-55	
	•		· .

Recorded in Book 35602, page 258, Official Records, Feb. 19, 1951 Grantor: Annie E. Curtis, a widow, also known as Annie Edna Curtis Grantee: <u>State of California</u> Nature of Conveyance: Grant Deed M.M. 133 Date of Conveyance: January 2, 1951 Consideration: Granted for: (Accepted for Public Purposes) Description: Lot 144 of Washington Park, as shown on map recorded in Book 11, pages 74 and 75 of Maps, in the office of the County Recorder of said County. Accepted by the State of California January 24, 1951 #3436 Copied by McWatters April 2, 1951; Compared by Hostetler. PLATTED ON INDEX MAP NO. 41 BY DUTCH 3-3-52 PLATTED ON CADASTRAL MAP NO. BY PLATTED ON ASSESSOR'S BOOK NO. BY 224 CHECKED BY CROSS REFERENCED BY Ehnes 4-27-55 Recorded in Book 35602, page 264, Official Records, Feb. 19, 1951 Grantor: Frank Biggs and Irene Biggs, husband and wife. Grantee: State of California Nature of Conveyance: Grant Deed Date of Conveyance: January 19, 1951 M.M. 133 Consideration: Granted for: (Accepted for Public Purposes) Description: Lot 159 of Washington Park, as shown on map recorded in Book 11, Pages 74 and 75 of Maps, in the office of the County Recorder of said County. Accepted by the State of California February 1, 1951 #3437 Copied by McWatters April 2, 1951; Compared by Hostetler. 41 BY DUTCH 3-3-52 PLATTED ON INDEX MAP NO. PLATTED ON CADASTRAL MAP NC. BY 2.2.4 PLATTED ON ASSESSOR'S BOOK NO. BY CHECKED BY CROSS REFERENCED BY Ehnes 4-27-55 Recorded in Book 35639, Page 261, Official Records, Feb. 23, 1951 Grantors: John R. Heath and Lewis F. Marquis, Executors of the estate of Harriet A. Heath, deceased, Grantee: <u>State of California</u> Nature of Conveyance: Easement F.M. 12029-3 Date of Conveyance: June 23, 1950 Consideration: Granted for:<u>Right of Way and Incidents thereto for a Public Highway</u> Description: That portion of the N.W. 1/4 of S.W. 1/4 of Section 12, T. 3 S., R. 12 W., in the Rancho Santa Gertrudes, as per map recorded in Book 1, Page 502 of Miscellaneous Records, in the office of the County Recorder of said County, described as follows: Beginning at the inter-section of the southwesterly line of Firestone Blvd., 80.00 feet wide as condemned by Superior Court Case No. 376047 of said County, and the easterly line of Studebaker Road, 60.00 feet wide; thence along said southwesterly line of Firestone Blvd., S. 57° 10' 01" E., E-104

811.88 feet to the southerly line of said portion of Section 12; thence along said southerly line, S. 89° 54' 09" W., 47.83 feet to a line parallel with and distant 26.00 feet Southwesterly, measured at right angles from said southwesterly line of Firesone Blvd; thence along said parallel line N. 57° 10' 01" W., 675.71 feet, more or less, to the point of tangency thereof with a curve, con-cave Southeasterly, having a radius of 43.00 feet, which curve is also tangent to said easterly line of Studebaker Road; thence Southwesterly along said curve an arc distance of 92.29 feet to said easterly line; thence along said line, N. 0° 08' 46" W., 110.15 feet to the said point of beginning.

Except that portion included within that certain 50-foot strip of land described in the deed to the Long Beach, Whittier and Los Angeles County Railroad Company, recorded in Book 388, Page 250 of Deeds, in the office of said County Recorder. Conditions not copied. Accepted by the State of California, October 19, 1950. #3720 Copied by Schwartz, April 2, 1951; compared by Hostetler.

PLATTED ON INDEX MAP NO.	BY	
PLATTED ON CADASTRAL MAP NO.	ΒΥ	
PLATTED ON ASSESSOR'S BOOK NO. 788	BY	
CHECKED BY CROSS REFERENCED	BY	Ehnes
· · · · · · · · · · · · · · · · · · ·		6-17-55

Recorded in Book 35639, Page 269, Official Records, Feb. 23, 1951 Grantors: Harry McKenzie Ralphs, a single man; James Lloyd Ralphs and Edna L. Ralphs, husband and wife; Mary M. Ralphs, a widow; Florence Irva Smith, also known as Florence Irva Ralphs, a married woman, dealing with her separate property; Marion Lauretta Ernenwein, also known as Marion Lauretta Ralphs, an unmarried woman; Clarence Leroy Ralphs, also known as Leroy Clarence Ralphs, and Mabel I. Ralphs, husband and wife; John Glen Ralphs, also known as John Glenn Ralphs, and Barbara J. Ralphs, husband and wife.

State of California Grantee: Nature of Conveyance: Grant Deed Date of Conveyance: June 30, 1950 Consideration: Granted for:

Description:

VOID - DESCRIPTION IN ERROR · See Re-Recorded Deed in E:110-44,0.R. 36072-375

Freeway That portion of the West 80 acres of the southeast quarter of Section 11, T. & N., R. 18 W., S.B.B. & M. according to the official plat of the survey of said land on file in the Bureau of Land Management, des-

land on file in the Bureau of Land Management, des-cribed as follows: commencing at a one-inch iron pipe marking the northeast corner of said southeast quarter; thence along the north line of said southeast quarter, N. 89° 55' 10" W., a distance of 1331.32 feet to the northeast corner of said west 80 acres, said corner being the True Point of Beginning of this description; thence along the east line of said 80 acres, S. 0° 41' 30" W., a distance of 109.66 feet; thence N. 81° 41' 26" W., a distance of 373.21 feet; thence S. 8° 18' 34" W., a distance of 60.00 feet; thence N. 83° 00' 30" W., a distance of 959.17 feet to the northwest corner of said 80 acres; thence Easterly along the north line of said 80 acres to the True Point of Beginning. Excepting therefrom any portions included within public roads. This conveyance is made for the purposes of a freeway. Conditions

This conveyance is made for the purposes of a freeway. Conditions not copied. 1 050

Accepted by the					
#3721 Copied by	Schwartz.	April 2.	1951: comp	ared by	Hostetler.
PLATTED ON INDE		····	BY		

PLATTED ON	CADASTRAL MAP NO.	BY
PLATTED ON	ASSESSOR'S BOOK NO. 12	BY
CHECKED BY	CROSS REFERENCED	BY
E-104		

Recorded in Book 35602, page 334, Official Records, Feb. 19, 1951. Grantor: Constance Mertens, a single woman Grantee: <u>State of California</u> Nature of Conveyance: Grant Deed F.M. 11291 Date of Conveyance: December 13, 1950 Consideration: - D:46-25**4** (Accepted for Public Purposes) That portion of Cotton Avenue, as shown on map of Tract Granted for: Description: No. 6332 as per map recorded in Book 67 at pages 89 to 97 inclusive, of maps, in the office of the County Recorder of said County, vacated by order of the Board of Supervisors of Los Angeles County, a Certified Copy of which order is recorded in Book 12683, at page 8 of Official Records of said County, lying between the northwesterly prolongation of the northeasterly and southwesterly lines of Lot 32 in Block 11 of said Tract No. 6332. Accepted by the State of California January 17, 1951 #3438 Copied by McWatters April 3, 1951; Compared by Hostetler. 7 BY Gesler 2.21.52 PLATTED ON INDEX MAP NO. PLATTED ON CADASTRAL MAP NO. ΒY PLATTED ON ASSESSOR'S BOOK NO. BY 434 CHECKED BY CROSS REFERENCED . BY Ehnes 6-14-55 Recorded in Book 35602, page 266, Official Records, Feb. 19, 1951 Grantor: Franklyn G. Naffziger and Charlotte E. Naffziger, Hus. & wif. Grantee: <u>State of California</u> Nature of Conveyence: Grant Deed F.M. 12037-1 Accepted by the State of California January 17, 1951 #3439 Copied by McWatters April 3, 1951; Compared by Hostetler. 49 BY DUTCH 2-20-52 PLATTED ON INDEX MAP NO. PLATTED ON CADASTRAL MAP NO. BY PLATTED ON ASSESSOR'S BOOK NO. BY 340-1 BY Donegan 6-27-5/ CROSS REFERENCED CHECKED BY Recorded in Book 35602, page 338, Official Records, Feb. 19, 1951 Grantor: Gregorio Arostegui and Michaela Arostegui, also known as Michela Arostegui, husband and wife. Grantee: <u>State of California</u> Nature of Conveyance: Grant Deed C.S.B-1690-1 \$ 2 Date of Conveyance: January 3, 1951 Consideration: Public Highway Granted for: That portion of Lots 1 and 2 of the Subdivision of the north half of the south half of Section 21, T. 15., Description:

195

R. 12 W., S.B.B. & M., as per map recorded in Book 822, at Page 120 of Deeds, in the office of the County Recorder of said County, described as follows:

Beginning at the most northerly corner of Lot 48 of Tract No. 7731, as per map recorded in Book 102 at Pages 30 and 31 of Maps, in the office of said County Recorder; thence Northeasterly along the Southeasterly line of Remona Boulevard as shown on said map of said Tract No. 7731 to the intersection thereof with the southerly line of Hellman Avenue, 60.00 feet wide, as said Avenue is shown on the map of a survey recorded in Book 12 at Page 17 of Records of Survey, in the office of said County Recorder; thence Easterly along said southerly line, 124.22 feet to the point of tangency thereof with a curve, concave Southerly andhaving a radius of 110.00 feet; thence Westerly along said curve, through an angle of 31°51'50", an arc distance of 61.17 feet to the point of tangency thereof with a line parallel with and distant 49.00 feet Southeasterly, measured at right angles, from said southeasterly line of Ramona Boulevard; thence Southwesterly along said parallel line, to a point on the northeasterly line of said Lot 48, distant thereon 49.53 feet Southeasterly from the said point of beginning; thence Northwesterly along said northeasterly line, 49.53 feet to the said point of beginning. This conveyance is made for the purposes of a freeway and adjacent outer highway, and the grantors hereby release and relinquish to the grantee any and all abutter's rights, including access rights, appurtenant to grantors' remaining property, in and to said freeway. Conditions not copied.

Accepted by the State of California January 24, 1951 #3440 Copied by McWatters April 3, 1951; Compared by Hostetler.

PLATTED ON INDEX MAP NO.	8	BY DILLON	2-15-52
PLATTED ON CADASTRAL MAP NO.	, .	BY	
PLATTED ON ASSESSOR'S BOOK NO.	199-2	ВҮ	
CHECKED BY CROSS REFI	ERENCED	BY GE Reid	1 10.29.51

Recorded in Book 35602, page 272, Official Records, Feb. 19, 1951 Grantor: Ida Sturtevant Kuehnle, a widow Grantee: <u>State of California</u> Nature of Conveyance: Grant Deed Date of Conveyance: December 20, 1950 C.S.B. 2401-3 Consideration:

Granted for: (Accepted for Public Purposes) Description: Lot 84 of Tract No. 9423 as per map recorded in Book INC. pages 30 to 33 inclusive of Maps, in the office of the County Recorder of said County.

Excepting and reserving to the grantor herein, her successors and assigns, all oil, oil rights, minerals, mineral rights, natural gas, natural gas rights, and other hydrocarbons, by whatsoever name known, that may be within or under the parcel of land hereinabove described, without, however, the right ever to drill, dig or mine through the surface of said land therefor, or otherwise develop same in such manner as to endanger the safety of any highway that may be constructed on the lands hereby conveyed. Accepted by the State of California January 25, 1951 #3441 Copied by McWatters April 3, 1951; Compared by Hostetler.

PLATTED ON INDEX MAP NO.62 BY DUTCH 3-17-52PLATTED ON CADASTRAL MAP NO.BYPLATTED ON ASSESSOR'S BOOK NO.BYCHECKED BYCROSS REFERENCEDBY Garcia 1-20-52

l

Recorded in Book 35602, page 319, Official Records, Feb. 19, 1951 Grantor: Pacific Electric Railway Company Grantee: <u>State of California</u> Nature of Conveyance: Corporation Grant Deed Date of Conveyance: October 13, 1950 M.M. 150 Consideration: Granted for: Freeway Lots 17 and 18 in Block 13 of the Subdivision of Lots 500, 501, 502, and 503 of the Reservoir Lands (commonly Description: known as the Woolen Mill Tract), as per map recorded in Book 42, page 409, of Deeds, in the office of the County Recorder of Los Angeles County. Conditions Not copied. Subject to easements, restrictions, reservations, conditions and covenants of record and to taxes for the fiscal year 1950-1951. This conveyance is made for the purpose of a freeway. Accepted by the State of California January 16, 1951 #3442 Copied by McWatters April 3, 1951; Compared by Hostetler. 9 BY Sollance 2-6-52 PLATTED ON INDEX MAP NO. PLATTED ON CADASTRAL MAP NO. BY 34 PLATTED ON ASSESSOR'S BOOK NO. BY Ehnes CHECKED BY CROSS REFERENCED BΥ 5-2-55 Recorded in Book 35661, page 339, Official Records, Feb. 27, 1951 Grantor: Western Precipitation Corporation Grantee: State of California Grantee: State of California Nature of Conveyance: Grant Deed Date of Conveyance: January 24, 1951 M.M. 150 Consideration: Granted for: Freeway Lot 6 of the Merriam, Marsh and Gardner's Subdivision Description: of a part of Lot 1 in Block 36 of Hancock's Survey, as per map recorded in Book 5, page 429, of Miscellan-eous Records, in the office of the County Recorder of said County. This conveyance is made for the purpose of a freeway. Conditions not copied. Accepted by the State of California February 6, 1951 #3705 Copied by McWatters April 3, 1951; Compared by Hostetler. 9 BY Sollance 2-6-52 PLATTED ON INDEX MAP NO. ΒY PLATTED ON CADASTRAL MAP NO. 30 ' ΒY PLATTED ON ASSESSOR'S BOOK NO. BY Ehnes CHECKED BY CROSS REFERENCED 5-3-55 Recorded in Book 35661, page 350, Official Records, Feb. 27, 1951 Grantor: Margarete M. Schiffmann, who acquired title as Margarete M. Schiffman, a widow. State of California Grantee: Nature of Conveyance: Grant Deed Date of Conveyance: February **B**, 1951 C.S.B-1690-3 Consideration: (Accepted for Public Purposes) Granted for: E-104

Description: Lot 99 of Tract No. 7022, as per map recorded in Book 75 at Page 87 of Maps, in the office of the County Recorder of said County.

Accepted by the State of California February 19, 1951 #3706 Copied by McWatters April 3, 1951; Compared by Hostetler.

PLATTED ON INDEX MAP NO.	44 BY Danvers 10-24-51
PLATTED ON CADASTRAL MAP NO.	ВХ
PLATTED ON ASSESSOR'S BOOK NO. 450-3	BY
CHECKED BY CROSS REFERENCED	BY GEREID 10 24 51

Recorded in Book 35661, page 353, Official Records, Feb. 27, 1951 Grantor: Robert E. Bering and Lynn Bering, husband and wife. Grantee: State of California Nature of Conveyance: Quitclaim Deed Date of Conveyance: March 22, 1950 Consideration: Granted for: Freeway Description: PARCEL I: That portion of Section 23, T. 5 N., R. 1

PARCEL I: That portion of Section 23, T. 5 N., R. 17 W., S.B.B. & M., described as follows:

Beginning at a point in the east line of said Section 23, distant thereon, N. 0002'26" W., 509.27 feet from a Los Angeles County Surveyor's monument marking the corner common to Sections 23, 24, 25 and 26; thence along said east line, N. 002'26" W., 418.88 feet; thence N. 32055'34" W., 947.54 feet; thence N. 2909'23" W., 900.68 feet; thence N. 34023'19" W., 750.82 feet; thence N. 310'0" W., 804.74 feet; thence N. 230'4'00" E., 45.18 feet; thence N. 7901'00" E., 79.48 feet; thence S. 68004 35" E., 59.14 feet to the southwesterly line of the 100-foot strip of land described in deed to the State of California recorded January 22, 1930 in Book 9678, page 187 of Official Records of said County, said point being on a curve concave Southwesterly and having a radius of 2950 feet; thence Northwesterly along said curve through an angle of 044'07", an arc distance of 41.29 feet to the easterly terminus of that certain course described as having a length of 21.11 feet in Farcel "A" of deed to Ernest J. Barker et ux recorded December 24, 1946 in Book 23964, page 385, of said Official Records; thence along said course S. 7895'3'05" W., 211.11 feet to the westerly terminus thereof; thence along that certain course described as having a length of 385.12 feet in Farcel "B" of said deed to Barkers, N. 78°32'55" W., 199.98 feet to a line parallel with and distant 200.00 feet Northwesterly, measured at right angles, from the course hereinabove described as having a bearing of N. 31°43'00" W., thence along said parallel line, S. 31°43'00" E., 34'6.15 feet; thence S. 45°45'10" E., 103.08 feet to said parallel line; thence along said parallel line, S. 31°43'00" E., 203.81 feet to the said point of beginning.

PARCEL 2: That portion of said Section 23 described as follows: Beginning at a point in the north line of said Section 23, distant thereon N. 89°54'02" W., 74.51 feet from a standard Los Angeles County Surveyor's monument marking the North 1/4 corner of said Section 23; thence along said north line, N. 89°54'02" W., 159.12 feet; thence S. 22°16'46" E., 718.44 feet; thence S. 46°43'00" E., 200.00 feet to said parallel line hereinabove described in Parcel 1; thence along said parallel line, S. 31°43'00" E., 474.35 feet to that certain course described as having a length of 255.35 feet

in Parcel B. of said deed to the Barkers; thence along said Course N. 23°47'30" E., 91.46 feet to course (3) in Parcel A of said deed; thence along said course (3) N. 41°35'00" W., 158.10 feet to course (4) of said Parcel A; thence along said last mentioned course, N. 79°02'30" E., 208.48 feet to that dertain course having a length of 425.88 feet in the southwesterly line of said 100-foot strip of land described in Parcel 1 above; thence along said southwesterly line, N. 46°48'55" W., 165.94 feet to the northwesterly prolongation of that certain course hereinabove described in Parcel 1 as having a bearing of N. 31°43'90" W., and a length of 804.74 feet; thence along said northwesterly prolongation N. 31°43'00" W. 133.25 feet; thence N. 43°11'05" E., 65.00 feet to a point in that certain course having a length of 425.86 feet in the northeasterly line of said 100-foot strip of land; thence along said last mentioned course, N. 46°48'55" W., 98.69 feet to the northwesterly terminus thereof; thence Northwesterly along that certain curve concave Northeasterly and having a radius of 1950 feet in said northeasterly line of said 100-foot strip of land, through an angle of 4°52'51", an arc distance of 166.07 feet to the intersection thereof with a curve, concave Northeasterly, having a radius of 19920.00 feet; thence Northwesterly along said curve, from a tangent which bears N. 31°09'24" W., through an angle of 1°12'30", an arc distance of 420.32 feet; thence N. 34°

28'56" W., 170.75 feet to the said point of beginning. PARCEL 3: That portion of said Section 23 described as follows: Beginning at a point on that certain course described in Pardel 1 above as having a length of 3456.15 feet, distant S. 31°43' 00" E., 71.53 feet from the northwesterly terminus of said course; thence N. 31°43'00" W., a distance of 525.38 feet; thence S. 58°17' 00" W., a distance of 40.00 feet; thence S. 31°43'00" E., a distance of 525.38 feet; thence N. 58°17'00" E., a distance of 40.00 feet to the said point of beginning. EXCEPTING that portion included within Parcel B of said deed to Ernest J. Barker, et ux.

Parcel B of said deed to Ernest J. Barker, et ux. <u>PARDEL 4</u>: An easement for State Highway drainage purposes upon, over and across that portion of said Section 23, described as follows: Beginning at the northwesterly terminus of that certain curve described in Parcel 2 above as having a radius of 19,920.00 feet; thence Southeasterly along said curve an arc distance of 347.90 feet; thence Northeasterly and radial to said curve a distance of 40.00 feet; thence Northwesterly and concentric with said curve an arc distance of 347.20 feet to a line radial to said first mentioned curve and which passes through said point of beginning; thence Southwesterly along said radial line to maid point of beginning.

EXCEPTING from the above described parcels of land those portions included within the South 1/2 of the Southeast 1/4 of the Northeast 1/4 of said Section 23.

EXCEPTING AND RESERVING to the grantors herein, their successors and assigns, their interest in and to all oil, oil rights, Conditions not copied.

Parcels 1 and 2 hereinabove are quitclaimed for the purposes of a freeway and the undersigned hereby release and relinquish to the grantee any and all abutter's rights of access, appurtenant to the remaining property in which the undersigned have some right, title or interest in and to said freeway, EXCEPTING AND RESERVING, however, to the grantors, their successors or assigns, the right of access to the freeway over and across those certain courses described in said Parcel 1 as having lengths of 79.48, 41.29 and 59.14 feet and over and across the southeasterly 40.00 feet of the northwesterly 71.53 feet of that certain course described in said Parcel 1 as having a length of 3456.15 feet and also over and across that certain course described in said Parcel 2 as having a length of 65.00 feet.

Parcel 3 hereinabove is quitclaimed for the purposes of an outer highway and grantees' remaining property shall abut upon and have access to said cuter highway which will have entry into the aforesaid freeway across said southeasterly 40.00 feet of the northwesterly 71.53 feet of the course described in said Parcel 1 as having a length of 3456.15 feet.

Other conditions not copied.

Accepted by the State of California February 7, 1951 #3707 Copied by McWatters April 3, 1951; Compared by Hostetler. PLATTED ON INDEX MAP NO. 17 BY Sollance 3-24-52

PLATTED ON CADASTRAL MAP NO.BYPLATTED ON ASSESSOR'S BOOK NO.BYCHECKED BYCROSS REFERENCEDBY

Y Ehn.es 6-1,7-55

.

Recorded in Book 35661, page 370, Official Records, Feb. 27, 1951 Grantor: H. P. Oates and Irene L. Oates, husband and wife. Grantee: <u>State of California</u> Nature of Conveyance: Quitclaim Deed Date of Conveyance: February 15, 1950 *F.M. 12010-6* Consideration:

Granted for: Freeway

Description: PARCEL 1: That portion of Section 23, T. 5 N., R. 17 W., S. B. B. & M., described as follows: Beginning at a point in the east line of said Section 23, distant thereon N. 0°02'26" W., 509.27 feet from

23, distant thereon N. 0°02'26" W., 509.27 feet from a Los Angeles County Surveyor's monument marking the borner common to Sections 23, 24, 25 and 26; thence along said east line, N. 0°02'26" W., 418.88 feet; thence N. 32°55'34" W., 947.54 feet; thence N. 29°29'23" W., 900.68 feet; thence N. 34°23'19" W., 750.82 feet; thence N. 31°43'C0" W., 804.74 feet; thence N. 23°54' 00" E., 45.18 feet; thence N. 79°31'C0" E., 79.48 feet; thence S. 68°04'35" E., 59.14 feet to the southwesterly line of the 100-foot strip of land described in deed to the State of California recorded January 22, 1930 in Book 9678, page 187 of Official Records of said County, said point being on a curve concave Southwesterly and having a radius of 2950 feet; thence Northwesterly along said curve through an angle of 0°48'07", an arc distance of 41.29 feet to the easterly terminus of that certain course described as having a length of 211.11 feet in Parcel "A" of déed to Ernest J. Barker et ux. recorded Dec. 24, 1946 in Book 23984, page 385 of said Official Records; thence along said course S. 78°53'05" W., 211.11 feet to the westerly terminus thereof; thence along that certain course described as having a length of 385.12 feet in Parcel "B" of said deed to Barkers, N. 78°32'55" W., 199.98 feet to a line parallel with and distant 200.00 feet Northwesterly, measured at right angles, from the course hereinabove described as having a bearing of N. 31°43'00" W.; thence along said parallel line, S. 31°43'C0" E., 3456.15 feet; thence leaving said parallel line, S. 24°35'30" E., 201.56 feet; thence S. 45°45'10" E., 103.08 feet to said parallel line; thence along said parallel line, S. 31°43'C0" E., 203.81 feet to the said point of beginning.

PARCEL 2: That portion of said Section 23 described as follows: Beginning at a point in the north line of said Section 23, distant thereon N. 89°54'02" W., 74.51 feet from a standard Los Angeles County Surveyor's monument marking the North 1/4 corner of said Section 23; thence along said north line, N. 89°54'02" W., 159.12 feet; thence S. 22°16'46" E., 718.44 feet; thence S. 46°43'00" E., 200.00 feet to said parallel line hereinabove described in Parcel 1; thence along said parallel line, S. 31°43'CO" E., 474.35 feet to that certain course described as having a length of 255.35 feet in Parcel B of said deed to the Barkers; thence along said course N. 23°47'30" E., 91.46 feet to course (3) in Parcel A of said deed;

thence along said course (3) N. 41°35'00" W., 158.10 feet to course (4) of said Parcel A; thence along said last mentioned course, N. 79°02'30" E., 208.48 feet to that certain course having a length of 425.68 feet in the southwesterly line of said 100-foot strip of land described in Parcel 1 above; thence along said southwesterly line, N. 46°48'55" W., 165.94 feet to the northwesterly prolongation of that certain course hereinabove described in Parcel 1 as having a bearing of N. 31°43'00" W., and a length of 804.74 feet; thence along said northwesterly prolongation N. 31°43'00" W., 133.25 feet; thence N. 43°11'05" E., 65.00 feet to a point in that certain course having a length of 425.88 feet in the northeasterly line of said 100-foot strip of land; thence along said last mentioned course, N. 46°48'55" W., 98.69 feet to the northwesterly terminus thereof; thence Northwesterly along that certain curve concave Northeasterly and having a radius of 1950 feet in said northeasterly line of said -100-foot strip of land, through an angle of 4052'51", an arc distance of 166.07 feet to the intersection thereof with a curve, concave Northeasterly, having a radius of 19920.00 feet; thence Northwesterly along said curve, from a tangent which bears N. 31°09'24" W., through an angle of 1°12'30", an arc aistance of 420.32 feet; thence N. 34°28' 170.75 feet to the said point of beginning. 56" W.,

PARCEL 3: That portion of said Section 23 described as Beginning at a point on that certain course described in follows: follows: Beginning at a point on that certain course described in Parcel 1 above as having a length of 3456.15 feet, distant S. 31° 43'00" E., 71.53 feet from the northwesterly terminus of said course, thence N. 31°43'00" W., a distance of 525.38 feet; thence S. 58°17'00" W., a distance of 40.00 feet; thence S. 31°43'00" E., a distance of 525.38 feet; thence N. 58°17'00" E., a distance of 40.00 feet to the said point of beginning. EXCEPTING that portion included within Parcel "B" of said deed to Ernest J. Barker, et ux. <u>PARCEL 4:</u> An essement for State highway drainage purposes upon,

over and across that portion of said Section 23, described as follows:

Beginning at the northwesterly terminus of that certain curve described in Parcel 2 above as having a radius of 19,920.00 feet; thence Southeasterly along said curve an arc distance of 347.90 feet; thence Northeasterly and radial to said curve a distance of 40.00 feet; thence Northwesterly and concentric with said curve an arc distance of 347.20 feet to a line radial to said first mentioned curve and which passes through said point of beginning; thence Southwesterly along said radial line to said point of beginning.

Conditions Not Copied.

Parcel 1 and 2 hereinabove are guitclaiied for the purposes of a freeway and theundersigned hereby release and relinquish to the grantee any and all abutter's rights of access, appurtenant to the remaining property in which the undersigned have some right, title or interest in and to said freeway, EXCEPTING AND RESERVING, however, to the grantors, their successors or assignes, the right of access to the freeway over and across those certain courses described in said Parcel 1 as having lengths of 79.48, 41.29 and 59.14 feet and over and across the southeasterly 40.00 feet of the northwesterly 71.53 feet of that certain course described in said Parcel 1 as having a length of 3456.15 feet and also over and across that certain course described in said Parcel 2 as having a length of 65.00 feet;

Parcel 3 hereinabove is quitclaimed for the purposes of an outer highway and grantee's remaining property shall abut upon and have access to said outer highway which will have entry into the aforesaid freeway across said southeasterly 40.00 feet of the northwesterly 71.53 feet of the course described in said Parcel 1 as having a length of 3456.15 feet.

Conditions not copied. Accepted by the State of California February 17, 1950. #3708 Copied by McWatters April 3, 1951; Compared by Hostetler.

PLATTED	ON	INDEX MAP NO.	17.BY.So//ance 3-27-52
FLATTED	ON	CADASTRAL MAP NO.	BY
PLATTED	ON	ASSESSOR'S BOOK NO. フミニ	BY
CHECKED	BY	CROSS REFERENCED	BY Ehnes

6-16-55

Recorded in Book 35661, page 364, Official Records, Feb. 27, 1951 Grantor: Ethel B. Alexander, a widow Grantee: <u>State of California</u> *CSB 2010 - 6* Nature of Conveyance: Grant Deed Date of Conveyance: September 29, 1950 Consideration: Granted for: <u>Freeway</u> Description: That portion of Section 23, T. 5 N., R. 17 W., S.B.B.

escription: That portion of Section 23, T. 5 N., R. 17 W., S.B.B. PARCEL 1: & M. described as follows:

Beginning at a point in the east line of said Section 23, distant thereon, N. 0°02'26" W., 509.27 feet from a standard Los Angeles County Survey monument marking the corner common to Sections 23, 24, 25, 26; thence along said east line, N. 0°02'26" W., 418.88 feet; thence N. 32°55' 34" W., 947.54 feet; thence N. 29°29'23" W., 900.68 feet; thence N. 34°23'19" W., 750.82 feet; thence N. 31°43'100" N., 804.74 feet; thence N. 23°54'00" E., 45.18 feet; thence N. 79°31'00" E., 79.48 feet; thence S. 68°04'35" E., 59.14 feet to the southwesterly line of the 100-foot strip of land described in deed to the State of California, recorded January 22, 1930 in Book 9678, page 187 of Official Records of said County, said point being on a curve concave Southwesterly and having a radius of 2950 feet; thence Northwesterly along said curve through an angle of 0°48'07", an arc distance of 41.29 feet to the easterly terminus of that certain course described as having a length of 211.11 feet in Parcel "A" of deed to Ernest J. Barker, et ux, recorded December 24, 1946 in Book 23984, page 385 of said Official Records; thence along said course S. 78°53'05" W., 211.11 feet to the westerly terminus thereof; thence along that certain course described as having a length of 385.12 feet in Parcel "B" of said deed to Barkers, N. 78°32'55" W., 199.98 feet to a line parallel with and distant 200.00 feet Northwesterly, measured at right angles, from the course hereinabove described as having a bearing of N. 31°43'00" W.; thence along said parallel line, S. 31° 43'00" E., 3456.15 feet; thence 1eaving said parallel line, S. 31° 43'00" E., 3456.15 feet; thence 8. 45°45'10" E., 103.08 feet to said parallel line; thence along said parallel line, S. 31° 43'00" E., 3456.15 feet; thence feeting. DAPCFU 2. "Dat perting.

PARCEL 2: That portion of said Section 23 described as follows: Beginning at a point in the north line of said Section 23, distant thereon, N. 89°54'02" W., 74.51 feet from a standard Los Angeles County Survey monument marking the North 1/4 corner of said Section 23; thence along said north line, N. 89°54'02" W., 159.12 feet; thence S. 22°16'46" E., 718.44 feet; thence S. 46°43'00" E., 200.00 feet to said parallel line hereinabove described in Parcel 1; thence along said parallel line, S. 31°43'00" E., 474.35 feet to that certain course described as having a length of 255.35 feet in Parcel B of said deed to the Barkers; thence along said course, N. 23°47'30" E., 91.46 feet to course (3) in Parcel A of said deed; thence along said course (3) N. 41°35'00" W., 158.10 feet to course (4) of said Parcel A; thence along said last mentioned course, N. 79°02'30" E., 208.48 feet to that certain course having a length of 425.88 feet in the southwesterly line of said loo-foot strip of land described in Parcel 1 above; thence along said southwesterly line, N. 46°48'55" W., 165.94 feet to the northwesterly prolongation of that certain course hereinabove described in Parcel 1 as having a bearing of N. 31°43'00" W., and a length of 804.74 feet; thence along said northwesterly prolongation, N. 31°43'10" W., 130.25 feet; thence N. 43°11'05" E., 65.00 feet to a point in that certain course having a length of 425.88 feet in the northwesterly line of said 100-foot strip of land; thence along said last mentioned course, N. 46°48'55" W., 98.69 feet to the northwesterly terminus thereof; thence northwesterly along that certain curve concave northeasterly and having a radius of 1950 feet in said northeasterly line of said 100-foot strip of land, through an angle of 4°52'51", an arc distance of 166.07 feet to the intersection thereof with a curve, concave Northeasterly, having a radius of 19920.00 feet; thence Northwesterly along said curve, from a tangent which bears N. 31°09'24" W., through an angle of 1°12'30", an arc distance of 420.32 feet; thence N. 34° 28'56" W., 170.75 feet to the said point of beginning. This conveyance of Parcels 1 and 2 is made for the purposes

This conveyance of Parcels 1 and 2 is made for the purposes of a freeway. EXCEPTING and RESERVING, however, to the grantor, her successors or assigns, the right of access to said freeway over and across those pertain courses hereinabove described in Parcel 1 as having lengths of 79.48 feet, 4129 feet and 59.14 feet and the Southeasterly 40 feet of the Northwesterly 71.53 feet of that certain course having a length of 3456.15 feet and also that certain course hereinabove described in Parcel 2 as having a length of 65 feet.

PARCEL 3: That portion of said Section 23 described as follows: Beginning at a point on that certain course described in Parcel 1 above as having a length of 3456.15 feet, distant S. 31°43' 00" E., 71.53 feet from the northwesterly terminus of said course; thence N. 31°43'00" W., a distance of 525.38 feet; thence 3. 58°17'00" W., a distance of 40.00 feet; thence S. 31°43'00" E., a distance of 525.38 feet; thence N. 58°17'00" E., a distance of 40.00 feet to the said point of beginning.

EXCEPTING that portion included within Parcel "B" of said deed to Ernest J. Barker, et ux., This conveyance of Parcel 3 is made for the purpose of an outer highway and grantor's remaining property shall abut upon and have access to said outer highway which will have entry into the aforesaid freeway across the southeasterly 40 feet of the northwesterly 71.53 feet of the course hereinabove described in Parcel 1 as having a length of 3456.15 feet.

Conditions not copied.

PARCEL 4: An easement for State highway draingage purposes upon, over and across that portion of said Section 23, described as follows:

A strip of land 40.00 feet wide, the southwesterly line of which is coincident with said curve having a radius of 19,920 feet hereinabove described in Parcel 2, extending Southeasterly from a line radial to said curve through the northwesterly terminus thereof to a line radial to said curve through a point distant Southeasterly along said curve an arc distance of 347.90 feet from said first mentioned radial line.

OTHER CONDITIONS NOT COPIED.

Accepted by the State of California February 7, 1951 #3709 Copied by McWatters April 3, 1951; Compared by Hostetler.

PLATTED ON INDEX MAP NO.17 BY Sol/lance 3-24-52PLATTED ON CADASTRAL MAP NO.BYPLATTED ON ASSESSOR'S BOOK NO.BYCHECKED BYCROSS REFERENCEDBY Runco 4-14-52

Recorded in Book 35667, page 351, Official Records, Feb. 27, 1951 Grantor: County of Los Angeles Grantee: State of California Nature of Conveyance: Quitclaim Deed Date of Conveyance: Consideration: Granted for: C.5. B-1251-3 F.M. 20022

Los Angeles, as shown on map recorded in Book 3, pages 64 and 65 of Patents, in the office of the

Recorder of the County of Los Angeles, described as Parcel 7 in final judgment in favor of the County of Los Angeles recorded as document No. 2540 on December 7, 1948, in Book 28905, page 368 of Official Records, in the office of said recorder, and described as Parcel 33 in final judgment in favor of said county recorded as document Nc. 1937 on January 19, 1949, in Book 29205, page 91 of said Official Records, lying northeasterly of the following described line:

Beginning at a point (near the northwesterly corner of Hill Street and Temple Street) in the northeasterly line of Temple Street as described in Final Judgment in favor of the City of Los Street as described in Final Judgment in favor of the City of Los Angeles, recorded on November 21, 1931, in Book **11283**, Page 111 of said Official Records, said point being northwesterly thereon 33.42 feet from the southeasterly terminus of that certain course descri-bed in said last mentioned final judgment as having a bearing and length of South 44029125" East 415.94 feet, (said bearing for the purpose of this description is to be South 44048'48" East); thence South 88026'54" East 14.48 feet to a point in the future northwest-erly line of Hill Street, said last mentioned point being the begin-ning of a curve concave to the southeast having a radiug of 1541 ning of a curve concave to the southeast, having a radius of 1541 a radial line to said last mentioned point bears North 41°53' feet, 59.94" West; thence northeasterly along said curve and future northwesterly line 253.01 feet; thence continuing along said future north-westerly line North 57°30'26" East 60.91 feet; thence North 43°36'37" West 190.54 feet; thence North 43°22'44" West 130.62 feet to a point in the southwesterly line of California Street. Parcel B. Lots 1 to 6 inclusive,

Parcel B. Lots 1 to 6 inclusive, Block C, of Official Map No. 3 of Los Angeles City, commonly known as "Fort Hill Tract", as shown on map recorded in Book 1, pages 465 and 466 of Miscellan-eous Records, in the office of above mentioned recorder. R. 32-11 Excepting from Lots 1 and 2, said Block C, those por-

M.R. 32-11 tions thereof lying southwesterly of the northwesterly prolongation of the northeasterly line of that certain parcel of land described in Parcel No. 1 of deed to United States of America recorded on February 18, 1932 in Book 11342, page 387 of above mentioned Official Records.

Also excepting from Lot 6, saia Block C, that portion thereof lying southwesterly of a line parallel with and 245 feet northeasterly, measured at right angles, from the northwesterly prolongation of the northeasterly line of said certain parcel of land described in Parcel No. 1 of deed to United States of America.

Also excepting from Lot 5, said Block C, that portion thereof lying northeasterly of the following described line; Beginning at the intersection of the northwesterly

prolongation of the northeasterly line of said certain parcel of land described in Parcel No. 1 of deed to United States of America with the center line of the 100 foot strip of land, Spring Street,

with the center line of the 100 foot strip of land, Spring Street, as shown on map filed in Case No. 287163 of the Superior Court of the State of California in and for the County of Los Angeles; thence North 37°44'58" East along maid center line 234.14 feet; thence North 54°13'59" West 92.03 feet; thence North 22°17'42" East 53.00 feet. Parcel C. Those portions of Lots 1, 2, and 3, Block E, of above mentioned Official Map No. 3 of Los Angeles City; that portion of Lot 2, Tract No. 1041, as shown on map recorded in Book 18, pages 122 and 123 of Maps, in the office of above mentioned recorder; and that portion of that certain parcel of land in above mentioned City Lands of Los Angeles described as Parcel No. 10 in final judgment in favor of the County of Los Angeles recorded on May 4, 1931, in book 10825, page 217 of above mentioned Official Records, all within the following described boundaries: all within the following described boundaries:

Commencing at the intersection of the northwesterly

Description:

prolongation of the northeasterly line of above mentioned certain parcel of land described in Parcel No. 1 of deed to United States of America with the center line of above mentioned 100 foot strip of land, Spring Street; thence North 37°44'58" East along said center line 234.14 feet; thence North 54°13'59" West 92.03 feet; thence North 22°17'42" East 53.00 feet to a point hereby designated Point A; thence North 43°03'18" East to a point in the southwesterly line of said Lot 1, Block E, said last mentioned point being the true point of beginning of this description; thence continuing North 43°03'18" East to a point that is North 43°03'18" East a distance of 185.00 feet from said Point A; there South 52°15'02" East 39.00 feet to the northwesterly line of above mentioned 100 foot strip of land, Spring Street; thence North 37°44'58" East along said northwesterly line 73.00 feet; thence North 52°15'02" West 82.00 feet; thence South 73°20'52" West 77.00 feet; thence North 27°41'58" West 133.00 feet; thence North 52°45'15" West 72.00 feet; thence South 37°14'45" West 57.00 feet; thence South 52°45'15" East 62.00 feet; thence South 28°35'00" East 25.00 feet; thence South 29°30'00" West 57.00 feet to the beginning of a curve concave to the northwest, tangent to said last mentioned course, and having a radius of 75.00 feet; thence southwesterly along said curve to the northwesterly line of said Lot 1, Block E; thence southwesterly and southeasterly along the northwesterly and southwesterly lines of said Lot 1, Block E, to said true point of beginning.

westerly lines of said Lot 1, Block E, to said true point of beginning. <u>Parcel D.</u> Lots 1, 2, 3, and 5 of the Braun Tract, as shown on map recorded in Book 27, page 82 of Maps, in the office of above mentioned recorder; that portion of Lot 5 of Wills' re-subdivision of a portion of the Arcadia Tract as shown on map recorded in Book 83, pages 59 and 60 of above mentioned Miscellaneous Records, described as Parcel No. 16 in final judgment in favor of the County of Los Angeles recorded on May 4, 1931 in Book 10825, page 217 of above mentioned Official Records; and those portions of Lots 11 to 16 inclusive, Arcadia Homestead Tract, as shown on map recorded in Book 1, page 459 of said Miscellanous Records, described as Parcels No. 17, No. 18, No. 19, No. 28 and No. 30 in said final judgment.

No. 18, No. 19, No. 28 and No. 30 in said final judgment. Excepting therefrom those portions thereof lying southwesterly of a line parallel with and 100 feet northeasterly, measured at right angles, from the northeasterly line of above mentioned certain parcel of land described in Parcel No. 1 of deed to United States of America. Also excepting therefrom that portion thereof lying northeasterly

and northerly of the following described line:

Commencing at the intersection of the center line of above mentioned 100 foot strip of land, Spring Street, with the northwesterly prolongation of the northeasterly line of said certain parcel of land described in Parcel No. 1 of deed to United States of America; thence North 37°44'58" East along said center line 234.14 feet to the <u>true</u> <u>point of beginning</u>; these along a line having a bearing of South 54°13'59" East to a point that is northwesterly thereon a distance of 10.00 feet from the northwesterly line of New High Street, as shown on map of said Braun Tract; thence easterly in a direct line to a point in said northwesterly line of New High Street that is northeasterly thereon a distance of 10.00 feet from said line having a bearing of South 54°13'59" East.

In addition to the grant of the above described parcels of land the County of Los Angeles does hereby release and relinquish to the State of California all abutters' rights of access appurtenant to County's remaining property in and to the Hollywood Freeway across these certain lines above described and apecifically set out below as follows:

In Parcel A; the courses of North 43°36'37" West 190.54 feet, and North 43°22'44" West 130.62 feet;

In Parcel B; the courses of North 54°13'59" West 92.03 feet; and North 22°17'42" East 53.00 feet.

In Parcel C; the courses of North 43°03'18" East 185.00 feet, South 52°15'02" East 39.00 feet, North 52°15'02" West 82.00 feet, South 73°20'52" West 77.00 feet, North 27°41'58" West 133.00 feet, North 52°45'15" West 72.00 feet, South 52°45'15" East 62.00 feet, S. 28°35'00" Mast 25.00 feet, South 29°30'00" West 57.00 feet, and the curve having a radius of 75.00 feet.

Accepted by the State of California February 20, 1951 #3710 Copied by McWatters April 4, 1951; Compared by Hostetler.

PLATTED	ON INDEX MAP NO.	BY	
PLATTED	ON CADASTRAL MAP NO.	BY	
PLATTED	ON ASSESSOR'S BOOK NO. 19	BY	}
CHECKED	BY CROSS REFERENCED	BY	Ehnes 6-15-55

Recorded in Book 35651, page 194, Official Records, Feb. 26, 1951 Entered in Judgment Book 2241, page 279, Feb. 19, 1951 THE PEOPLE OF THE STATE OF CALIFORNIA,) acting by and through the Department of) No. 566763 Public Works, Plaintiff,) vs. Parcels 1, 2, and 3 PETER L. STENDERUP, et al,) FINAL ORDER OF CONDEMNA-

Defendants

TION

C.S.B-1552-2

NOW, THEREFORE, IT IS ORDERED, ADJUDGED AND DECREED that the following described parcels of real property be, and they are hereby, condemned in fee to become the property of plaintiff for the uses and purposes set forth in said complaint and first amendment thereto, to wit, for a freeway and adjacent outer highway, the said real property being situate in the County of Los Angeles, State of California, and more particularly described as follows:

PARCEL 1 Amendéd

A right of way in fee for purposes of a freeway and adjacent outer highway in and to the following described property: That portion of the N.W. 1/4 of Section 20, T. 3 S., R. 11 W., in Rancho Los Coyotes, in the County of Los Angeles, described as follows: Beginning at the intersection of the north line of said Section (said north line being the center line of Rosecrans Avenue, 60 feet wide) with the center line of that portion of Firestone Boulevard, 80 feet wide, described in deed to the County of Los Angeles recorded in Book 12168, page 85, of Official Records in the office of the County Recorder of said County; thence along said north line of Section 20, N. 39° 30' 30" E., a distance of 398.64 feet to the westerly line of the land of Mabry; thence along said westerly line S. 0° 08' 40" W., a distance of 260.54 feet to a point in said center line of Firestone Boulevard; thence along said center line N. 57° 08' 05" W., a distance of 473.80 feet to the point of beginning.

Excepting therefrom the northerly 30 feet thereof, included within said Rosecrans Avenue,

Subject to an easement for highway purposes over that portion included within the lines of said Firestone Boulevard.

Containing 0.625 acres in addition to that portion thereof included within said Firestone Boulevard.

PARCEL 2: A right of way in fee for freeway purposes in and to that portion of the N. W. 1/4 of Section 20, T.3 S., R. 11 W., in Rancho Los Coyotes, in the County of Los Angeles, described as follows: Beginning at the intersection of the north line of said Section (said north line being the center line of Rosecrans Avenue, 60 feet wide) with the center line of that portion of Firestone Boulevard, 80 feet wide, described in deed to the County of Los Angeles recorded in Book 12168, page 85 of Official Records in the office of the County Recorder of said County; thence along said north line of Section 20, S. 89° 30' 30" W., a distance of 145.03 feet; thence, at right angles, S. 0° 29' 30" E., 30.00 feet to the southerly line of said Avenue; thence S. 69° 01' 18" E., 57.30 feet to a line parallel with and distant 93 feet Southwesterly, measured at right angles from said center line of Firestone Boulevard; thence along said parallel line, S. 57° 08' 05" E., 582.12 feet to the westerly line of the land of Mabry; thence along said westerly line, N. 0° 08' 40" E., 110.54 feet to said center line of Firestone Boulevard; thence along said center line N. 57° 08' 05" W., a dist-ance of 473.80 feet to the point of beginning.

EXCEPTING THEREFROM the northerly 30 feet thereof included within said Rosecrans Avenue.

SUBJECT TO an easement for highway purposes over that portion included within the lines of said Firestone Boulevard. Together with any and all abutter's rights including access rights appurtenant to the remaining portion of the property of which the above described parcel is a part, in and to said freeway. Containing 0.698 acres in addition to that portion thereof included within said easement. PARCEL 3 AMENDED.

A right of way in fee for purposes of a freeway and adjacent

outer highway in and to the following described property: That portion of the N. W. 1/4 of Section 20, T. 3 S., R.11 W., in the Rancho Los Coyotes, in the County of Los Angeles, described as follows: Beginning at the intersection of the northeasterly line of the Southern Pacific Railroad Company's 100-foot right of way, with the west line of said Section; said west line being the center line of Bloomfield Avenue, 60 feet wide; thence along said west line, N. 0° 08' 15" E., a distance of 94.67 feet; thence, at right angles, S. 89° 51' 45" E., a distance of 30 feet to the easterly line of Bloomfield Avenue; thence S. 27° 28' 49" E., a distance of 98.74 feet to a line parallel with and distant 47 feet Northeasterly, measured at right angles, from said northeasterly line; thence along measured at right angles, from said northeasterly line; thence along said parallel line, S. 57° 08' 05" E., a distance of 590.18 feet to the point of tangency thereof with a curve concave Northerly and having a radius of 456.79 feet; thence E asterly along said curve, through an angle of 36° 42' 51", an arc distance of 292.71 feet to the intersection of said curve with the westerly line of land of Mabry: thence along and westerly line of land of the intersection of said curve with the westerly line of land of Mabry; thence along said westerly line, S. 0° 08'40" W., a distance of 163.57 feet, to the northeasterly line of said 100-feet right of way; thence along said northeasterly line, N. 57° 08' 05" W., a distance of 1011.56 feet to the point of beginning. EXCEPTING THEREFROM the westerly 30 feet thereof, included

within the easterly half of said Bloomfield Avenue.

Containing 1.348 acres. Dated Feb. 16, 1951.

W. Turney Fox Judge of the Superior Court #2885 Copied by Hostetler, April 4, 1951; compared by McWatters 33BY Sollance 11-14-51 PLATTED ON INDEX MAP NO. 33 PLATTED ON CADASTRAL MAP NO. BY PLATTED ON ASSESSOR'S BOOK NO. 347 ΒY 10-17-51 BY G.E. Reid CHECKED BY CROSS REFERENCED

Recorded in Book 35654, page 226, Official Records, Feb. 26, 1951 Grantors: Pierina C. Juric, a married woman, who acquired title as Pierina C. Doyle, a married woman, and Gus Juric, her hus. Grantee: State of California Nature of Conveyance: Grant Deed Date of Conveyance: January 18, 1951 8-191-11 **C.** 5. Consideration: Granted for: <u>Public highway</u> Description: <u>A strip of land</u> A strip of land 10.00 feet wide, being the northerly 10.00 feet of that portion of Lot 23 of Tract No.10034, as per map recorded in Book 146, pages 51 to 57, of Maps, in the office of the County Recorder of said Description: County, lying East of a line which runs from a point in the north line of said lot, distant Westerly thereon 26.07 feet from

the northeast corner of said lot to a point in the south line of said lot, distant thereon Westerly 25.58 feet from the southeast corner thereof. E-104

Accepted by State of California, February 1, 1951 #3686 Copied by Hostetler, April 4, 1951; compared by McWatters. 36 BY Sollance 1-25-52 PLATTED ON INDEX MAP NO. BY PLATTED ON CADASTRAL MAP NO. PLATTED ON ASSESSOR'S BOOK NO. 715-2 BY Ehnes CHECKED BY CROSS REFERENCED BY 4-29-55 Recorded in Book 35654, page 222, Official Records, Feb. 26, 1951 Grantors: Sam Lehrer and Oscar Steinberg Grantee: State of California Nature of Conveyance: Quitclaim Deed C.S. B-191-11 December 1, 1950 Date of Conveyance: Consideration: Granted for: <u>Public highway</u> Description: That portion of Lot 44 of Tract No. 10034, as per map recorded in Book 146, pages 51 to 57, of Maps, in the office of the County Recorder of said County, lying Northerly of a line parallel with and distant 10.00 feet Southerly, measured at right angles, from that certain course in the northerly line of said lot shown on said map as having a length of 34.86 feet. Accepted by State of California, January 30, 1951. #3687 Copied by Hostetler, April 4, 1951; compared by McWatters. 36 BY So//ance 1-25-52 PLATTED ON INDEX MAP NO. PLATTED ON CADASTRAL MAP NO. BY 715-2 PLATTED ON ASSESSOR'S BOOK NO. BY CHECKED BY CROSS REFERENCED BY Ehnes 4-28-55 Recorded in Book 35654 page 220, Official Records, Feb. 26, 1951 Grantors: Walter E. Taylor and Thelma M. Taylor, husband and wife Grantee: <u>State of California</u> Nature of Conveyance: Grant Deed C.S. B-191-11 Date of Conveyance: December 21, 1950 Consideration: Public highway Granted for: Description: That portion of Lot 44 of Tract No. 10034, as per map recorded in Book 146, pages 51 to 57, of Maps, in the office of the County Recorder of said County, lying Northerly of a line parallel with and distant 10.00 feet southerly, measured at right angles, from that certain course in the northerly line of said lot shown on said map as having a length of 34.86 feet. #3688 Copied by Hostetler, April 4, 1951; compared by McWatters. Accepted by State of California, January 30, 1951 PLATTED ON INDEX MAP NO. 36 BY Sollance 1-25-52 PLATTED ON CADASTRAL MAP NO. ΒY PLATTED ON ASSESSOR'S BOOK NO. 715-2 BY CHECKED BY CROSS REFERENCED BY Ehnes 4-29-55

Recorded in Book 35654, page 224, Official Records, Feb. 26, 1951 Grantors: John Muller and Lena Muller, husband and wife State of California Grantee: Nature of Conveyance: Grant Deed Date of Conveyanc e: January 22, 1951 M. M. 133 Consideration: Granted for: (Accepted for public purposes)
Description: Lot 75 of Washington Park, as shown on map recorded in
Book 11, pages 74 and 75 of Maps, in the office of the
County Recorder of said County.
Accepted by State of California, February 1, 1951.
#3689 Copied by Hostetler, April 5, 1951; compared by McWatters. 4/ BY DUTCH 3-3-52 PLATTED ON INDEX MAP NO. PLATTED ON CADASTRAL MAP NO. BY PLATTED ON ASSESSOR'S BOOK NO. BY CHECKED BY CROSS REFERENCED ΒY Ehnes 4-27-55

Recorded in Book 35654, page 215, Official Records, Feb. 26, 1951 Grantors: Ronald J.Valenta and Kate S. Valenta, husband and wife Grantee: <u>State of California</u> State of California (MM.138) Nature of Conveyance: Grant Deed Date of Conveyance: January 9, 1951 Consideration: Granted for: Public highway That portion of Lot 1 in the Northwest quarter of Description:

Section 4, T. 5 N., R. 11 W., S.B.B.& M., according to the official plat of the survey of said land on to the official plat of the survey of said land on file in the Bureau of Land Management, described as follows: Beginning at a point on the northerly line of said Lot 1, distant N. 89° 41' 25" E., 208.19 feet from a 2-inch iron pipe set at the northwest corner thereof, said point being on a curve concave Northeasterly, having a radius of 1150. feet; thence Southeasterly along said curve, from a tangent bearing S. 28° 16'41" E., through an angle of 20° 42' 59", an arc distance of 415.80 feet to a line parallel with and distant 50.00 feet Northeasterly, meas-ured at right angles, from the center line of Palmdale Littlerock Boulevard, 40 feet wide, also known as Pear Blossom Highway, formerly Fort Tejon Road, as declared and dedicated to the use of the public for highway purposes by the Board of Supervisors of said County by for highway purposes by the Board of Supervisors of said County by Resolution filed July 25, 1916, in Road Book 17 pages 286 et seq.; thence along said parallel line, S. 48° 59 40" E., to the southerly line of said Lot 1; thence Westerly along said southerly line to the center line of aforesaid Palmdale Littlerock Boulevard; thence Northwesterly along said center line to said northerly line of Lot 1; thence Easterly along said northerly line to the point of beginning. Subject to the rights of the public over and across that portion included within the limits of said Palmdale Littlerock Boulevard. Subject to an easement for public road and highway purposes as described in deed to the County of Los Angeles recorded in Book 7262, pages 96 and 97, of Official Records, in the office of the County Recorder of said County. Accepted by State of California, February 6, 1951. #3690 Copied by Hostetler, April 5, 1951; compared by McWatters.

65 BY PARSONS 3/21/52 PLATTED ON INDEX MAP NO. PLATTED ON CADASTRAL MAP NO. ΒY PLATTED ON ASSESSOR'S BOOK NO. 173 BY

CHECKED BY

CROSS REFERENCED

E-104 -

BY IWAMOTO 1-31-55.

Recorded in Book 35654, page 218, Official Records, Feb. 26, 1951 Grantor: Lena E. Partridge, a widow F.M. 20022 Grantee: State of California F.M. 12013-2 Nature of Conveyance: Grant Deed Date of Conveyance: January 4, 1951 M.M. 145 Consideration: Granted for: (Accepted for public purposes) Description: A parcel of land described as follows: Beginning at a point in the northerly line of Commercial Street, 50 feet wide, said point being the southeast corner of the land described in deed to Ann Caroline Hereford, recorded in Book 12 at Page 482 of Deeds, in the office of the County Recorder of said County, and being also the southwest corner of the land conveyed to Jacob Farney by deed recorded in Book 11 at Page 224 of said Deeds; thence Northerly, along the easterly line of the land described in said deed to Ann Caroline Hereford, and along the easterly line of the land described in deed to Medora Hereford and Caroline Hereford, recorded in Book 7 at Page 391 of said Deeds, a distance of 101.73 feet, more or less, to the southeast corner of the northerly 100 feet of the land described in the last above mentioned deed; thence, Westerly, along the southerly line of said northerly 100 feet, a distance of 50 feet to the westerly line of the land described in the last above mentioned deed; thence Southerly along said westerly line, and along the westerly line of the land described in said deed recorded in Book 12 at Page 482 of said Deeds, 101.78 feet, more or less, to said notherly line of Commercial Street; thence Easterly along the said northerly line of Commercial Street, 50 feet to the point of beginning. Accepted by State of California, January 17, 1951. #3691 Copied by Hostetler, April 5, 1951; compared by McWatters. 9 BY Sollance 2.6.52 PLATTED ON INDEX MAP NO. PLATTED ON CADASTRAL MAP NO. BY PLATTED ON ASSESSOR'S BOOK NO. BY CHECKED BY **OROSS REFERENCED** BY Ehnes 5-3-55 Recorded in Book 35677, Page 443, Official Records, Feb. 28, 1951 Grantor: Sadie G. Cassin, a widow Grantee: <u>State of California</u> Nature of Conveyance: Grant Deed Date of Conveyance: January 15, 1951 C. S. B- 1666-2 Consideration: (Accepted for Public Purposes) Granted for: Lots 8 and 9 of Tract No. 9856, as shown on map record-ed in Book 140, pages 24 and 25, of Maps, in the of-Description: fice of the County Recorder of said County. Accepted by the State of California, February 6, 1951 #3730 Copied by Schwartz, April 5, 1951; compared by Hostetler. 36 BY Parsons 4/22/52 PLATTED ON INDEX MAP NO. PLATTED ON CADASTRAL MAP NO. BY PLATTED ON ASSESSOR'S BOOK NO.350-1 BY CROSS REFERENCED BY REID 9-10-52 CHECKED BY

Recorded in Book 3570], page 207, Official Records, March 2, 1951 Doris Warner Leroy Vidor, who acquired title as Doris Grantor: Warner LeRoy. State of California Grantee: Nature of Conveyance: Quitclaim Deed R.S. 13-27 Date of Conveyance: November 28, 1950 Consideration: Road Purposes All that certain lot, piece or parcel of land being Granted for: Description: a portion of Rancho San Vicente Y Santa Monica, in the City of Santa Monica, described as follows: the City of Santa Monica, described as follows: Beginning at a point in the southwesterly line of that certain 20 foot strip of land conveyed to the City of Santa Monica for road purposes, by deed recorded in Book 4530 page 152 of Deeds, Records of said County, said point being distant South 47°15[‡] East along said line, 34.93 feet from its intersection with the northwesterly line of the land conveyed by the Santa Monica Land Company to J. B. Lankershim and John W. Mitchell, by deed recorded in Book 4741 page 183 of Deeds, Records of said County; thence South 47°15[‡] East along said southwesterly line, 1025.07 feet to the true point of beginning; thence south 47°15[‡] East, along said southwesterly line. 30 feet to a point: thence south along said southwesterly line, 30 feet to a point; thence south 42°45' West to a point in the mean high tide line of the Pacific Ocean; thence northwesterly along said mean high tide line, 30.01 feet, more or less, to a point bearing south 42°45' West from the true point of beginning and thence North 42°45' East to said true point of beginning. Reference is hereby made to Parcel 108 as shown by the map of Palisades Beach Extension, recorded in Book 13 page 27 of Licen-sed Surveys, Records of said County. Subject to: Taxes for the fiscal year 1950-1951 and Covenants conditions, restrictions and easements of record. Accepted by the State of California January 17, 1951. #1585 Copied by McWatters April 4, 1951; Compared by Hostetler. BY Gesler 1-17-52 21 PLATTED ON INDEX MAP NO. PLATTED ON CADASTRAL MAP NO. BY PLATTED ON ASSESSOR'S BOOK NO. BY CROSS REFERENCED CHECKED BY BY Ehnes 6 - 17 - 55 Recorded in Book 35703, page 272, Official Records, March 2, 1951 Grantor: Johanna Reckinger, a widow; and Gordon G. Racho and Charlotte Racho, husband and wife. State of California Grantee: Nature of Conveyance: Grant Deed Date of Conveyance: January 16, 1951 C.S. B-1690-3 Consideration: (Accepted for Public Purposes) Lot 3 in Block 6 of Ramona Park, as per map recorded in Book 11 at pages 114 and 115 of Mars, in the office of the County Recorder of said County. Granted for: Description: Except therefrom the southerly 32 feet thereof. Accepted by the State of California January 31, 1951 #3431 Copied by McWatters April 4, 1951; Compared by Hostetler. DILLON 2-15-52 8 PLATTED ON INDEX MAP NO. PLATTED ON CADASTRAL MAP NO. BY BY 4.5. PLATTED ON ASSESSOR'S BOOK NO. BY BY GE. REID 10.24.51 CHECKED BY CROSS REFERENCED

E-104

an a		<u></u>	<u></u>
212			1
		4	
en e		r	
Recorded in Book 35703, page 258, Official Grantor: Irene MacFarlane, also known as a widow.			
Grantee: <u>State of California</u> Nature of Conveyance: Grant Deed Date of Conveyance: January 16, 1951 Consideration:	C.S.B-1690-3		-
Granted for: (Accepted for Public Purpose	в)		
Description: The southerly 40 feet of Lo Park, as per map recorded i and 115 of Maps, in the off der of said County.	n Book 11 at Pages 114		
Accepted by the State of California Februa #3432 Copied by McWatters April 4, 1951; C			
PLATTED ON INDEX MAP NO. 8	BY DILLON 2-15-52		
PLATTED ON CADASTRAL MAP NO.	BY	· · (
PLATTED ON ASSESSOR'S BOOK NO. 450	BY		
CHECKED BY CROSS REFERENCED	BY G.E. REID 10.24.51		
		-	:
	•		$\sqrt{1}$
Recorded in Book 35703, page 291, Official Grantor: James A. Dale andGrace A. Dale, Grantee: <u>State of California</u> Nature of Conveyance: Grant Deed	husband and wife.	• •	
Date of Conveyance: January 21, 1951 Consideration:	C.S.B-1690-3		
Granted for: (Accepted for Public Purpeses Description: Lot 70 of Tract No. 5795, as in Book 61 at Page 90, of Ma County Recorder of said Coun	shown on map recorded ps, in the office of the		0
Accepted by the State of California Februa #3433 Copied by McWatters April 4, 1951; C	ry 14, 1951	•	
PLATTED ON INDEX MAP NO.	44 BY Danvers 10-24-51	•	
PLATTED ON CADASTRAL MAP NO.	BY	s ⁴	
PLATTED ON ASSESSOR'S BOOK NO. 450 2	BY		
CHECKED BY CRCSS REFERENCED	BY G.E. Reid 10,24,51		
		C.	
	December Neuch 0, 1041		
Recorded in Book 35703, page 293, Official Grantor: Erik F. Haggstrom and Lucile Hag Grantee: <u>State of California</u> Nature of Conveyance: Grant Deed			v
Date of Conveyance: January 10, 1951 Consideration:			
Granted for: <u>(Accepted for Public Purpose</u> Description: Lot 31 of Washington Park, a in Book 11, pages 74 and 75 of the County Recorder of sa	s shown on map recorded of Maps, in the office		
Accepted by the State of California Januar #3434 Copied by McWatters April 5, 1951; C	y 30, 1951		
PLATTED ON CADASTRAL MAP NO.	BY		
PLATTED ON ASSESSOR'S BOOK NO. 224	ВХ	•	
CHECKED BY CROSS REFERENCED	BY Ehnes . 4-27-55		
E-104	· · ·		

Recorded in Book 35703, page 295, Official Records, March 2, 1951 Grantor: Maurice H. Bartholf and Marcella E. Bartholf, hus. & wife. State of California Grantee: Nature of Conveyance: Grant Deed Date of Conveyance: January 26, 1951 M.M. 157 Consideration: (Accepted for Public Purposes) PARCEL 1. Lot 7 in Block 2 of the Sentous Tract, as per map recorded in Book 12, Page 24, of Miscellaneous Granted for: Description: Records of said County. <u>PARCEL 2.</u> Lot 32 in Block 6 of the City Centre Tract, as per map recorded in Book 13, page 11 of Miscellanoues Records of said County. Accepted by the State of California February 8, 1951 #3435 Copied by McWatters April 5, 1951; Compared by Hostetler. ٢, 9 BY Sollance 2-6-52 PLATTED ON INDEX MAP NO. PLATTED ON CADASTRAL MAP NO. BY PLATTED ON ASSESSOR'S BOOK NO. ΒY CHECKED BY CROSS REFERENCED ΒY Ehnes 5-4-55 Recorded in Book 35704, page 386, Official Records, March 2, 1951 Grantor: Alfred K. Kellogg, dealing with my separate property. Grantee: <u>State of California</u> Nature of Conveyance: Grant Deed Date of Conveyance: January 24, 1951 M. M. 157 Consideration: Granted for: (Accepted for Public Purposes) Lot 20 in Block 7 of the Greenwell Tract, as per map recorded in Book 12, page 70, of Miscellaneous Records, in the office of the County Recorder of said County. Description: Accepted by the State of California February 8, 1951 #3436 Copied by McWatters April 5, 1951; Compared by Hostetler. 9 BY Sollance 2-6-52 PLATTED ON INDEX MAP NO. PLATTED ON CADASTRAL MAP NO. BY PLATTED ON ASSESSOR'S BOOK NO. 31 BY CHECKED BY CROSS REFERENCED BY Ehnes 4-4-55 Recorded in Book 35704, page 388, Official Records, March 2, 1951 Grantor: Robert B. Holloway, Jr., and Dortothy S. Holloway, Hus. & wif State of California Grantee: Nature of Conveyance: Grant Deed Date of Conveyance: December 11, 1950 C.S. B-1979 Sheet 2 Consideration: ranted for: Freeway That portion of Lot 49 of Tract No. 12494, as per map Description: recorded in Book 260, pages 18 to 22 inclusive, of Maps, in the office of the County Recorder of said County, described as follows:

6

E-104

Beginning at the northeasterly corner of said lot; thence Southerly along the easterly line of said lot to the southeasterly corner of along the easterly line of said lot to the southeasterly corner of said lot; thence Westerly along the southerly line of said lot a distance of 14.90 feet; thence Northerly in a direct line to a point on the northerly line of said lot distant 13.46 feet Westerly from said northeasterly corner; thence Easterly along said northerly line, a distance of 13.46 feet to said point of beginning. This conveyance is made for the purposes of a freeway and the grantors hereby release and relinquish to the grantee any and all abutter's rights of access, appurtenant to grantors' remaining prop-erty, in and to said freeway. Accepted by the State of California December 28th, 1950

Accepted by the State of California December 28th, 1950 #3437 Copied by McWatters April 5, 1951; Compared by Hostetler.

30 BY Parsons 1/21/52 PLATTED ON INDEX MAP NO. PLATTED ON CADASTRAL MAP NO. · BY PLATTED ON ASSESSOR'S BOCK NO. BY 934

BY BEATTIE CHECKED BY CROSS REFERENCED

Recorded in Book 35704, page 390, Official Records, March 2, 1951 Grantor: John S. Wareham and Elizabeth Wareham, hus. & wife. State of California Grantee: Nature of Conveyance: Grant Deed Date of Conveyance: January 15, 1951; B-191-11 6.5. Consideration: Granted for: Public Highway A strip of land 10.00 feet wide, being the northerly 10.00 feet of Lot 28 of Tract No. 10034, as per map recorded in Book 146, pages 51 to **57**, of Maps, in the office of the County Recorder of said County. Description: EXCEPTING therefrom the easterly 25.00 feet. Accepted by the State of California January 24, 1951 #3438 Copied by McWatters April 4, 1951; Compared by Hostetler. 36 BY Sollance 1-25-52 PLATTED ON INDEX MAP NO. BY PLATTED ON CADASTRAL MAP NO. PLATTED ON ASSESSOR'S BOOK NO. BY 715-2 CHECKED BY CROSS REFERENCED BY Ehnes

Recorded in Book 35692, Page 361, Official Records, March 1, 1951 Lewis E. Pinnow and Mable Pinnow, husb. & W., and E.R. Pinnow, Grantors: a widower, as joint tenants (E.R.Pinnow also known as Edward R. Pinnow) State of California Grantee: Nature of Conveyance: Grant Deed Date of Conveyance: January 9, 1951 C.S. B-1979 Sheet L Consideration: Granted for: Public Highway That portion of Lot 1 in Block 10 of the Subdivision of Blocks 1 to 24, inclusive, of the Inner Harbor Description: Tract, as shown on map recorded in Book 10, Page 178, of Maps, in the office of the County Recorder of said County, described as follows: Beginning at a point

4-29-55

in the easterly line of said lot, distant Southerly 40 feet from the northeast corner of said lot; thence Northerly along said easterly line 40 feet to said northeast corner; thence Westerly along the northerly line of said lot, 40 feet; thence Southeaster-ly, in a direct line, 40 feet to said point of beginning. Accepted by the State of California, January 26, 1951. #3898 Copied by Schwartz, April 6, 1951; compared by Hostetler. PLATTED ON INDEX MAP NO. 30 BY Parsons 1/21/52 PLATTED ON CADASTRAL MAP NO. BY PLATTED ON ASSESSOR'S BOOK NO. 158 BY CHECKED BY CROSS REFERENCED BY BEATTIE Recorded in Book 35692, Page 372, Official Records, March 1, 1951 Grantor: Suburban Land Company State of California Grantee: Nature of Conveyance: Grant Deed Date of Conveyance: November 17, 1950 CSB 1666-1 Consideration: Granted for: Public Highway Description: That portion of Lot 90 of Tract No. 12751, as per map recorded in Book 244, pages 20 and 21 of Maps, in the office of the Recorder of said County, described as follows: Beginning at the most easterly corner of said lot; thence along the southeasterly line of said lot, S. 27° 46' 37" W., 9.73 feet to a line parallel with and distant 9.00 feet Southwesterly, measured at right angles, from that certain tangent in the northeasterly line of said lot shown on map of said Tract as having a length of 118.14 feet; thence along said parallel line, N. 39° 53' 18" W., 123.52 feet; thence S. 83° 56' 25" W., 18.93 feet to that certain course in the northwesterly line of said lot shown on said map as having a length of 60 feet; thence along said last mentioned certain course, N. 27° 46' 10" E., 4.35 feet to the northeasterly terminus thereof; thence Easterly along that certain curve in the northerly line of said lot shown on said wap as having a feet to the said lot shown on said map as having a radius of 15 feet to the easterly terminus thereof; thence along said certain tangent in the northeasterly line of said lot, S. 39° 53' 18" E., to the point of beginning. Accepted by the State of California, December 19, 1950 #3899 Copied by Schwartz, April 6, 1951; compared by Hostetler. 36 BY Sollance 1-25-52 PLATTED ON INDEX MAP NO PLATTED ON CADASTRAL MAP NO BY PLATTED ON ASSESSOR'S BOOK NO. BY CHECKED BY CROSS REFERENCED BY GARCIA 12-15-52 Recorded in Book 35692, Page 367, Official Records, March 1, 1951 Grantor: Mary Rankin, a widow State of California Grantee: Nature of Conveyance: Grant Deed VOID Date of Conveyance: January 19, 1951 Consideration: (Accepted for Public Purposes) Lot 18 of the Overton Tract, as per map recorded in Granted for: Description: Book 26, Page 52, of Miscellaneous Records, in the office of the County Recorder of said County. Accepted by the State of California, February 2, 1951 #3900 Copied by Schwartz, April 6, 1951; compared by Hostetler.

E-104

PLATTED ON INDEX MAP NO.	BY			
PLATTED ON CADASTRAL MAP NO.	BY			
PLATTED ON ASSESSOR'S BOOK NO.	BY			
CHECKED BY CROSS REFERENCED	BY			
-				
Recorded in Book 35692, Page 367, Officia Grantor: Mary Rankin, a widow				

al Records, Mar. 1, 1951 State of California Grantee: Nature of Conveyance: Grant Deed M.M.157 Date of Conveyance: January 19, 1951 Consideration: (Accepted for Public Purposes) Lot 18 of the Overton Tract, as per map recorded Granted for: Description: in Book 26, Page 52, of Miscellaneous Records, in the office of the County Recorder of said County. Accepted by the State of California, February 2, 1951 #3900 Copied by Schwartz, April 6, 1951; compared by Hostetler. 9 BY Sollance 2-6-52 PLATTED ON INDEX MAP NO. PLATTED ON CADASTRAL MAP NO. BY PLATTED ON ASSESSOR'S BOOK NO. 30 BY

CHECKED BY CROSS REFERENCED BY Ehnes

Recorded in Book 35694, Page 384, Official Records, Mar.1, 1951 Grantor: Sam E. Wilkinson, also known as Samuel E. Wilkinson, dealing with my separate property. Grantee: <u>State of California</u> Nature of Conveyance: Grant Deed

Date of Conveyance: November 15, 1950 Consideration: Granted for: Freeway Description: Lot 12 in Block 4 of Tract No. 5526, as per recorded in Book 94 at pages 57 and 55 of Ma

Lot 12 in Block 4 of Tract No. 5526, as per map recorded in Book 94 at pages 87 and 88 of Maps, in the office of the Recorder of said County. This conveyance is made for the purposes of a freeway. Conditions not copied.

Accepted by the State of California, November 28, 1950 #3901 Copied by Schwartz, April 6, 1951; compared by Hostetler.

PLATTED ON INDEX MAP NO. 55 BY DUTCH 1-29-52

PLATTED ON CADASTRAL MAP NO. BY

PLATTED ON ASSESSOR'S BOOK NO. 566-2 BY

CHECKED BY CROSS REFERENCED BY Ehnes

6-17-55

5-3-55

Recorded in Book 35694, Page 416, Official Records, Mar.1, 1951 Grantor: Palmdale Irrigation District, a District organized and existing under the California Irrigation Dist.Act. Grantee: <u>State of California</u> Nature of Conveyance: Grant Deed (MM. 137) Date of Conveyance: December 8, 1950 Consideration: Granted for: <u>Public Highway</u> Description: The southerly 20.00 feet of Lot 7, Section 29 as

per map showing a portion of Palmdale Colony Lands, T. 6 N., R. 11 W., S.B M., recorded in Book 11, Pages 11 and 12 of Miscellaneous Records, in the office of the County Recorder of said County. Accepted by the State of California, February 6, 1951 #3902 Copied by Schwartz, April 6, 1951; compared by Hostetler. 65 BY PARSONS 3/21/52 PLATTED ON INDEX MAP NO. PLATTED ON CADASTRAL MAP NO. BY PLATTED ON ASSESSOR'S BOOK NO. BY CHECKED BY CROSS REFERENCED BY IWAMOTO 1-31-55. Recorded in Book 35694, Page 379, Official Records, Mar. 1, 1951 Grantor: Fred D. Dubel, a widower State of California Grantee: Nature of Conveyance: Grant Deed Date of Conveyance: January 22, 1951CSB 2037-2 Consideration: Granted for: (Accepted for Public Purposes) Lot 26 of the Pomona Land and Water Company's Re-Description: subdivision of Block "H" of the Palomares Tract, as per map recorded in Book 28, at page 22, of Miscellaneous Records in the office of the County Recorder of said County. Accepted by the State of California, February 15, 1951. #3904 Copied by Schwartz, April 6, 1951; compared by Hostetler. PLATTED ON INDEX MAP NO. BY PLATTED ON CADASTRAL MAP NO. BY PLATTED ON ASSESSOR'S BOOK NO. 3200 BY CROSS REFERENCED BY GARCIA 12-5-52 CHECKED BY Recorded in Book 35694, Page 374, Official Records, Mar. 1, 1951 Grantors: Albert S. Willis and Eunice M.Willis, husb. and wife. Grantee: <u>State of California</u> Nature of Conveyance: Grant Deed Date of Conveyance: December 20, 1950 C.S.B. 2037-2 Consideration: Granted for: (Accepted for Public Purposes) Description: Lot 39 of Pomona Land and Water Company's Resubdivision of Block "H" of the Palomares Tract, as per map recorded in Book 28, at page 22, of Miscel-laneous Records in the office of the County Recorder of said County. Accepted by the State of California, January 16, 1951 #3905 Copied by Schwartz, April 6, 1951; compared by Hostetler. PLATTED ON INDEX MAP NO. 49 BY DUTCH- 2-20-52 PLATTED ON CADASTRAL MAP NO. BY PLATTED ON ASSESSOR'S BOOK NO. 3. 191 BY

CHECKED BY CROSS REFERENCED BY GARCIA 12-5-52

E-104

218 Recorded in Book 35694, Page 226, Official Records, Mar. 1, 1951 Grantor: Elizabeth A. Nichols, a widow Grantee: <u>State of California</u> Nature of Conveyance: Grant Deed Date of Conveyance: February 26, 1951 F.M. 12037-1 Consideration: Granted for: (Accepted for Public Purposes) That portion of Lot 3 of Tract No. 7278 as per map recorded in Book 73, pages 15 and 16 of Maps, of said County, described as follows: Beginning at a point on the north line of said Lot 3, 42 feet Description: Easterly from the northwest corner of said lot, running thence Easterly along said north line to the northeast corner of said lot; thence Southerly along the east line of said lot to the southeast corner thereof; thence Westerly along the southerly line of said lot to the southwest corner thereof; thence Northerly along said westerly line to a point 160 feet Southerly from the northerly line of said lot; thence Easterly parallel with the said northerly line 42 feet, more or less, to the southeaster= ly corner of the portion of said Lot 3 conveyed to C.W.Lynn and wife, by deed recorded in Book 16950 page 44, Official Records, of said County; thence Northerly along the easterly line of said por-tion conveyed to C.W.Lynn and wife, 160 feet, more or less, to the point of beginning. <u>The purpose of this document is to correct an error in that</u> certain deed recorded February 1, 1951 as Instrument No. 3172 in the office of the County Recorder of said County.(Copied on Page 169) Accepted by the State of California, February 28, 1951. #3906 Copied by Schwartz, April 6, 1951; compared by Hostetler. 49 BY DUTCH 2-20-52 PLATTED ON INDEX MAP NO. PLATTED ON CADASTRAL MAP NO. BY PLATTED ON ASSESSOR'S BOOK NO. 340-BY CHECKED BY CROSS REFERENCED BY Donegan 6-27-5/ Recorded in Book 35694, Page 230, Official Records, Mar. 1, 1951 Grantors: Wilfrid L. Essex and Bronia Essex, husband and wife. Grantee: <u>State of California</u> Nature of Conveyance: Quitclaim Deed Date of Conveyance: November 28, 1950 CSB 2401-2 Consideration: Granted for: Freeway Description: That portion of the north 760 feet of the east 330 feet of the southwest quarter of the northwest quarter of Section 14, T. 3 N., R. 16W., S.B.B. & M. according to the official plat of the survey of said land on file in the Bureau of Land Management, described as follows: Beginning at the northeast corner of the southwest quarter of the northwest quarter of said Section 14; thence along the east line of said southwest quarter of the north-west quarter, S. 1° 59' 51" E., 427.15 feet; thence N. 69° 57' 02" W., 347.49 feet; thence N. 80° 02' 53" W. to the west line of said east 330 feet of the southwest quarter of the northwest quarter of east 330 feet of the southwest quarter of the northwest quarter of Section 14; thence along said west line, N. 1° 59' 51" W. to the north line of said southwest quarter of the northwest quarter of Section 14; thence Easterly along said north line to the point of beginning. Conditions not copied. This quitchim deed is made for the purposes of a freeway. Other conditions not copied. Accepted by the State of California, January 16, 1951. #3907 Copied by Schwartz, April 6, 1951; compared by Hostetler.

PLATTED ON INDEX MAP NO.

62 BY PARSONS 3.25.52

PLATTED ON CADASTRAL MAP NO. BY

PLATTED ON ASSESSOR'S BOOK NO. 100- BY

CHECKED BY CROSS REFERENCED BY Garcia 1-13-53

Recorded in Book 35694, Page 254, Official Records, Mar. 1, 1951. Grantors: Edward Murati and Helen M. Murati, husband and wife, and Margaret J. Kostelnik, a single woman.

Grantee: <u>State of California</u> Nature of Conveyance: Grant Deed

Date of Conveyance: December 4, 1950 CS B 2401-2 Consideration:

Granted for: Highway

Description:

Ł

That portion of the north 760 feet of the east 330 feet of the southwest quarter of the northwest quarter of Section 14, T. 3N., R. 16 W., S.B.B. & M., according to the official plat of the survey of said land on file in the Bureau of Land Management, des-

62 BY PARSONS 3.25-52

cribed as follows: Beginning at the northeast corner of the wouthwest quarter of the northwest quarter of said Section 14, thence along the east line of said southwest quarter of the northwest quarter, S. 1° 59' 51" E., 427.15 feet; thence N. 69° 57' 02" W., 347.49 feet; thence N. 80° 02' 53" W. to the west line of said east 330 feet of the southwest quarter of the northwest quarter of Section 14; thence along said west line, N. 1° 59' 51" W. to the north line of said southwest quarter of the northwest quarter of Section 14; thence Easterly along said north line to the point of beginning. Conditions not copied.

of beginning. Conditions not copied. Subject to an easement for State Highway purposes as granted to the State of California by deed recorded in Book 7134, page 260, of said Official Records.

This conveyance is made for the purposes of a freeway.and the grantors hereby release and relinquish to the grantee any and all abutter's rights of access, appurtenant to grantors' remaining property, in and to said freeway. Accepted by the State of California, January 16, 1951.

#3908 Copied by Schwartz, April 6, 1951; compared by Hostetler.

PLATTED ON INDEX MAP NO.

PLATTED ON CADASTRAL MAP NO. BY

PLATTED ON ASSESSOR'S BOOK NO. 104 BY

CHECKED BY CROSS REFERENCED BY Garcia 1-13-53

Recorded in Book 35694, Page 289, Official Records, Mar. 1, 1951 Grantor: J.E.Shimmin, a single man. State of California Grantee: Nature of Conveyance: Grant Deed Date of Conveyance: January 9, 1951 Consideration: (Accepted for Public Purposes) Lot 10, 11, 12 and 13 of Tract No. 1992, as per map Granted for: Description: recorded in Book 21, Page 96, of Maps, in the office of the County Recorder of said County. Accepted by the State of California, February 9, 1951. #3909 Copied by Schwartz, April 6, 1951; compared by Hostetl.er PLATTED ON INDEX MAP NO. 40 BY DILLON 1-24-52 BY PLATTED ON CADASTRAL MAP NO. PLATTED ON ASSESSOR'S BOOK NO. BY CHECKED BY CROSS REFERENCED BY Garcia 10-8-52

Recorded in Book 35731, Page 342, Official Records, March 6, 1951 Palmdale Irrigation District Grantor: Grantee: <u>State of California</u> Nature of Conveyance: Quitclaim Deed M. M. 136 C. S. B- 1804 Date of Conveyance: December 8, 1950 Consideration: Granted for: Public Highway PARCEL 1: The southerly 30.00 feet of Lot 10 01 Tract No. 7682, as per map recorded in Book 120, Pages 74 and 75 of Maps, in the office of the County Description: Recorder of said County <u>PARCEL 2</u>: That portion of Lot 35 of Tract No. 7682, as per map recorded in Book 120, Pages 74 and 75 of Maps, in the office of the County Recorder of said County, described as follows: Beginning at the southwest corner of said Lot 35; thence Northerly along the westerly line of said lot a distance of 30.00° feet to a line parallel with and distant 30.00 feet Northerly, measured at right angles, from the southerly line of said lot; thence along said parallel line, N. 89° 25' 55" E., 117.24 feet to a line which bears No. 0° 34' 05" W., from the easterly terminus of that certain course in the south boundary of said lot having a length of 117.22 feet; thence Easterly along a curve, concave to the North, having a radius of 1920.00 feet and tangent to said parallel line, an arc distance of 226.53 feet to a curve in the southerly line of said Lot 35; thence Westerly along said souther-ly lines, 348.73 feet to the point of beginning. Lot 2 in the Northwest 1/4 of Section 30, T. 6 N., R. 11 W., S B B & M., according to the official plat of the survey of said land on file in the Bureau of Land Management, described as follows: Beginning at a point in the north line of that certain parcel of land described in deed to the County of Los Angeles recorded in Book 330 at page 243 of Official Records in the office of the County Recorder of said County, distant N. 0° 36' 05" W., 20.00 feet from a point in the south line of said Lot 2, which is distant along said south line, N. 89° 23' 55" E., 395.52 feet from the southwest corner of said lot, said point of beginning being the beginning of a curve, concave Southerly, having a radius of 2080.00 feet, said curve being tangent at the easterly end thereof to a line parallel with and distant 50.00 feet Northerly, measured at right angles, from said south line of Lot 2; thence Easterly along said curve, from a tangent bearing N. 79° 39' 20" E., through an angle of 9° 44' 35", an arc distance of 353.70 feet to point of tangency with said parallel line; thence along said parallel line, N. 89° 23' 55" E., to the east line of said Lot 2; thence Southerly along said east line, 30.00 feet to the north line or the Easterly prolongation of said north line of said certain parcel of land so described; thence Westerly along said north line to the point of beginning. <u>PARCEL 4:</u> Those portions of Lots 34 and 36 of Tract No. 7682 as per map recorded in Book 120 Pages 74 and 75 of Maps, in the office of the County Recorder of said County described as follows: Beginning at the northwest corner of said Lot 34; thence Southerly along the westerly line of said lot a distance of 30.00 feet to a line parallel with and 30.00 feet Southerly, measured at right angles, from the northerly line of said Lot 34; thence along said parallel line, N. $89 \circ 25! 55!$ E., 635.44 feet to a line which bears S. $0 \circ 34! 05!$ E., from the easterly terminus of that certain course in the north boundary of said Lot 36 having a certain course in the north boundary of sale Lot 70 maying a length of 174.27 feet; thence Easterly along a curve concave to the North having a radius of 2020.00 feet and tangent to said parallel line, an arc distance of 235.47 feet to a point which is distant Westerly along said curve, 20.00 feet from a line parallel with and distant 10.00 feet Westerly, measured at right angles, from the east line of said Lot 36; thence S. 49° 17' 06" E., 26.64 feet to said parallel line; thence N. 88° 57' 30" E., 10.00 feet to said east line of lot; thence along said east line, N.1°02' 30"

W., to the northeast corner of said Lot 36; thence Westerly along the northerly lines of said Lots 36 and 34 a distance of 909.35 feet to the point of beginning.

This Quitclaim deed is issued for the purpose of eliminating all interests of the grantor in the hereinabove described property. which it may now have by reason of any and all District taxes, certificates of sale or tax deeds.

It is understood that the present intention of the State of California is to construct and maintain a public highway. Conditions not copied.

Accepted by the State of California, January 24, 1951. #3486 Copied by Schwartz, April 9, 1951; compared by Hostetler.

65 BY PARSONS 3/21/52 PLATTED ON INDEX MAP NO.

PLATTED ON CADASTRAL MAP NO. BY

PLATTED ON ASSESSOR'S BOOK NO. 124-1 BY

CHECKED BY

CROSS REFERENCED BY GEReid

8-12-52

Recorded in Book 35731, Page 338, Official Records, March 6, 1951. Grantor: Louis A. Brown, Jr., and Betty W. Bown, husb. and wife. Grantee: <u>State of California</u> M. M. 136 Nature of Conveyance: Grant Deed C.S.B-1804 Date of Conveyance: December 12, 1950 Consideration: Granted for: Public Highway Description:

Those portions of Lots 34 and 36 of Tract No. 7682 as per map recorded in Book 120 Pages 74 and 75 of Maps, in the office of the County Recorder of said

Maps, in the office of the County Recorder of said County described as follows: Beginning at the north-west corner of said Lot 34; thence Southerly along the westerly line of said lot a distance of 30.00 feet to a line parallel with and 30.00 feet Southerly, measured at right angles, from the northerly line of said Lot 34; thence along said parallel line, N. 89° 25' 55" E., 635.44 feet to a line which bears S. 0° 34' 05" E., from the easterly terminus of that certain course in the north boundary of said Lot 36 having a length of 174.27 feet; thence Easterly along a curve concave to the North having a radius of 2020.00 feet and tangent to said parallel line. an arc distance of 2020.00 feet and tangent to said parallel line, an arc distance of 235.47 feet to a point which is distant Westerly along said curve, 20.00 feet from a line parallel with and distant 10.00 feet Westerly, measured at right angles, from the east line of said Lot 36; thence S. $49 \circ 17'$ 06" E., 26.64 feet to said parallel line; thence N. $88 \circ 57'$ 30" E., 10.00 feet to said east line of lot; thence along said east line, N. $1 \circ 02'$ 30" W., to the northeast corner of said Lot 36; thence Westerly along the northerly lines of said Lots 36 and 34 a distance of 909.35 feet to the point of beginning beginning

EXCEPTING from said portion of Lot 34 an undivided one-half interest in and to all minerals. Conditions not copied. Accepted by the State of California, January 24, 1951. #3487 Copied by Schwartz, April 9, 1951; compared by Hostetler.

65 BY PARSONS 3/21/52 PLATTED ON INDEX MAP NO. PLATTED ON CADASTRAL MAP NO. BY PLATTED ON ASSESSOR'S BOOK NO. 24 BY CROSS REFERENCED BY G.E. Reid 8-12-52 CHECKED BY

222 Recorded in Book 35741, Page 399, Official Records, March 7, 1951 Grantor: Maybelle Batton, a widow Grantee: <u>State of California</u> Nature of Conveyance: Grant Deed M. M. 133 Date of Conveyance: January 2, 1951 Consideration: (<u>Accepted for Public Purposes</u>) Lot 13 of Washington Park, as shown on map recorded in Book 11, Pages 74 and 75 of Maps, in the office of the County Recorder of said County. Granted for: Description: Accepted by the State of California, January 16, 1951 #3308 Copied by Schwartz, April 9, 1951; compared by Hostetler 41 BY DUTCH- 3-3-52 PLATTED ON INDEX MAP NO. PLATTED ON CADASTRAL MAP NO. BY PLATTED ON ASSESSOR'S BOOK NO. 224 BY CROSS REFERENCED BY CHECKED BY Ehnes 4-28-55 Recorded in Book 35741, Page 395, Official Records, March 7, 1951 Grantors: Glen H. Mitchel and Charlotte C. Mitchel, husb. & wife, L.W.Frankley and Martha Frankley, husb. and wife, Hoyt H. Mitchel, and Adelaide P. Mitchel, husb. & wife. State of California Grantee: Nature of Conveyance: Grant Deed Date of Conveyance: January 4, 1951 Consideration: Freeway Those portions of the northwest quarter and of the Granted for: Description: southwest quarter of Section 29, T. 2 S., R. 14 W., in the Rancho Aguaje de la Centinella, described Beginning at the southeasterly corner as follows: of Tract No. 16160, as per map recorded in Book 355, Pages 37 to 43 inclusive, of Maps, records of said County, being a point in the northerly line of Eighty-third Street (formerly Kennebec Street) 50.00 feet wide, as conveyed to the County of Los Angeles by deed recorded in Book 5626, Page 289 of Deeds, records of said County; thence along said northerly line N. 89° 56' 30" E., 194.61 feet to the northwesterly line of the 60-foot right of way of the Atchison, Topeka and Santa Fe Railway Company; thence along said northwesterly right of way line, N. 64° 36' 45" E., 118.908 feet, more or less, to the westerly line of Freeman Avenue, 80.00 feet wide; thence along said westerly line N. 0° 07' 35" W., 1658.26 feet, more or less, to the southwesterly line N. 0° 0 the Pacific Electric Railway Company's 50-foot right of way, as shown on map of Tract No. 4635, recorded in Book 55, Page 19, of Maps, records of said County; thence Northwesterly along said southwesterly right of way line (and/or prolongation thereof) to the center line of La Tijera Boulevard, 100.00 feet wide, as described in deed to the City of Los Angeles, recorded in Book described in deed to the City of Los Angeles, recorded in Book 12372, Page 343, of Official Records of said County; thence along said center line S. 43°12' 47" W., 382.38 feet; thence S. 46° 47' 13" E., 230.00 feet; thence S. 65°49' 44" E., 625.34 feet to the most northerly corner of Lot 16 of said Tract No. 16160; thence along the northeasterly line of said Tract, S. 55° 26' 27" E., 775.04 feet and S. 41° 46' 40" E., 607.08 feet to the most easterly corner of Lot 42 of said Tract; thence S. 74° 53' 22" E. 129.37 feet; thence S. 3° 27' 37" E., 185.84 feet to the most northerly corner of Lot 43 of said Tract No. 16160; thence in a Ε. general Southerly direction along the various courses of the boundary line of said Tract No. 16160 to the said point of beginning. EXCEPT that portion of said land included within Toland Avenue, as conveyed to the County of Los Angeles, by deed

recorded in Book 5626, Page 249, of Deeds, records of said County. This conveyance is made for the purposes of a freeway. Conditions not copied. Accepted by the State of California, January 18, 1951. #3309 Copied by Schwartz, April 9, 1951; compared by Hostetler. PLATTED ON INDEX MAP NO. BY PLATTED ON CADASTRAL MAP NO. BY PLATTED ON ASSESSOR'S BOOK NO. 939 BY CHECKED BY CROSS REFERENCED BY - F.M. 20057. Ehnes 6-17-55 Recorded in Book 35741, Page 403, Official Records, March 7, 1951 Grantors: Norman W. Kelch and Mabel C. Kelch, husband and wife. State of California Grantee: Nature of Conveyance: Grant Deed M.M. 175 Date of Conveyance: January 24, 1951 Consideration: (<u>Accepted for Public Purposes</u>) Lot 4 of Tract No. 11242, as shown on map recorded Granted for: Description: in Book 297, Pages 5 and 6 of Maps, in the office of the County Recorder of said County. Accepted by the State of California, January 8, 1951. #3310 Copied by Schwartz, April 9, 1951; compared by Hostetler. 21 BY Gesler 1-17-52 PLATTED ON INDEX MAP NO. PLATTED ON CADASTRAL MAP NO. BY PLATTED ON ASSESSOR'S BOOK NO. 272 BY CHECKED BY CROSS REFERENCED BY Ehnes 5-17-55 Recorded in Book 35741, Page 407, Official Records, March 7, 1951 John N. Martin a widower, and John W. Martin and Grantors: Charlotte H. Martin, wife of John W. Martin State of California Grantee: Nature of Conveyance: Grant Deed Date of Conveyance: January 26, 1951 <u>CSB</u> 2037-2 Consideration: (<u>Accepted for Public Purposes</u>) Lot 62 of the Pomona Land and Water Company's Resub-division of Block "H" of the Palomares Tract, as per map recorded in Book 28, at page 22, of Miscellaneous Records in the office of the County Recorder of said Granted for: Description: County. Accepted by the State of California, February 14, 1951 #3311 Copied by Schwartz, April 9, 1951; compared by Hostetler. 49 BY DUTCH 2-20-52 PLATTED ON INDEX MAP NO. PLATTED ON CADASTRAL MAP NO. BY PLATTED ON ASSESSOR'S BOOK NO. 340-/ BY CHECKED BY CROSS REFERENCED BY GARCIA 12-5-52

Recorded in Book 35741, Page 411, Official Records, March 7, 1951 Grantors: Elias C. Crisp and Hilda Scott Crisp, husb. and wife. State of California Grantee: Nature of Conveyance: Grant Deed F.M. 12037-1 Date of Conveyance: January 16, 1951 Consideration: Granted for: (<u>Accepted for Public Purposes</u>) Description: Lot 1 of Tract No. 7278, as per map recorded in Book 73, at pages 15 and 16, of Maps, in the office of the County Recorder of said County. Accepted by the State of California, February 16, 1951 #3312 Copied by Schwartz, April 9, 1951; compared by Hostetler. 49 BY DUTCH 2-20-52 PLATTED ON INDEX MAP NO. PLATTED ON CADASTRAL MAP NO. BY PLATTED ON ASSESSOR'S BOOK NO. 346- BY 6-27-51 CROSS REFERENCED BY Donegan CHECKED BY Recorded in Book 35741, Page 417, Official Records, March 7, 1951 Portia A. Riley, a single woman Grantor: Grantee: <u>State of California</u> Nature of Conveyance: Grant Deed M.M. 190 Date of Conveyance: January 20, 1951 Consideration: Granted for (Accepted for Public Purposes) Lot 23 in Block 65 of the Town of Burbank, in the Description: City of Burbank, as shown on map recorded in Book 17, Page 19 et seq., of Miscellaneous Records, in Accepted by the State of California, February 14, 1951 #3313 Copied by Schwartz, April 9, 1951; compared by Hostetler. PLATTED ON INDEX MAP NO. PLATTED ON CADASTRAL MAP NO 2 40 BY DILLON 1-24-52 DA PLATTED ON ASSESSOR'S BOOK NO. 722 BY CROSS REFERENCED BY CHECKED BY Ehnes 6-20-55 Recorded in Book 35743, Page 378, Official Records, March 7, 1951 Grantors: Louis Mattis and Minnie Mattis, husband and wife. Grantee: <u>State of California</u> Nature of Conveyance: Grant Deed Date of Conveyance: January 26, 1951 C.S.B. 2401-3 Consideration: Granted for: Freeway That portion of the Northwest quarter of the South-east quarter of the Southeast quarter, and the east Description: 80 feet of the Southwest quarter of the Southeast quarter, all of Section 14, T. 3 N., R. 16 W., S.B.M according to the official plat of the survey of said land on file in the Bureau of Land Management, described as follows: Beginning at a point on the east line of said Section 14, distant N. 0° 22' 50" E., 968.19 feet from Los Angeles County Surveyor's Monument marking the southeast corner of said Section, said point being on a curve concave Southwesterly and having a radius of 1400.00 feet; thence Northwesterly along said curve from a tangent bearing N. 52 • 45' 42" W., through an angle of 11 • 24' 54", an arc distance of 278.92 feet; thence S. 25 • 46' 24"

W., 210.00 feet; thence N. $\$\$ \circ 5\$' 27"$ W. to a point in the east line of said Northwest quarter of the Southeast quarter of the Southeast quarter, said point being the TRUE POINT OF BEGINNING of this description; thence N. $\$\$ \circ 5\$' 27"$ W. to a point distant N. $\$\$ \circ 5\$' 27"$ W., 405.14 feet from the southerly terminus of that certain course hereinabove described as having a bearing of S. 25° 46' 24" W. and a length of 210.00 feet; thence N. 50° 24' 30" W., 499.77 feet; thence N. $7\$ \circ 43'$ 00" W., to a point in the west line of said east \$0 feet of the Southwest quarter of the Southeast quarter; thence Northerly along said west line to a point in the north line of said Southwest quarter of the Southeast quarter; thence Easterly along said north line to a point in the center line of that certain 100 foot strip of land described in deed to the State of California, recorded in Book 7104, page 311, of Official Records, in the office of the Southeast quarter of said county; thence Easterly along said center line to a point in said east line of the Northwest quarter of the Southeast quarter of the Southeast quarter; thence Southerly along said last mentioned east line to the TRUE POINT OF BEGINNING.

This conveyance is made for the purposes of a freeway. Conditions not copied. Subject to an easement for State Highway purposes as conveyed to the State of California by deed recorded in Book 7104, page 311, of said Official Records. Accepted by the State of California, February 14, 1951 #3314 Copied by Schwartz, April 9, 1951; compared by Hostetler.

PLATTED ON INDEX MAP NO. 62 BY PARSONS 3-25-52

PLATTED ON CADASTRAL MAP NO. BY

PLATTED ON ASSESSOR'S BOOK NO. 104- BY

CHECKED BY

CROSS REFERENCED BY GARCIA 1-14-53

Recorded in Book 35741, Page 430, Official Records, March 7, 1951 Grantor: Foster and Kleiser Company Grantee: <u>State of California</u> Nature of Conveyance: Quitclaim Deed M.M. 149 Date of Conveyance: March 6, 1951 Consideration:

Granted for: Freeway

Description: Those portions of Lots 13 and 14 of Hollywood Park Place, as per map recorded in Book 7, Page 62, of Maps, in the office of the County Recorder of said County, described as follows: Beginning at a point in the northerly line of the southerly 45.00 feet of

County, described as follows: Beginning at a point in the northerly line of the southerly 45.00 feet of said Lot 14, distant Easterly 82.00 feet from the northwesterly corner of said southerly 45.00 feet of Lot 14; thence Westerly along said northerly line a distance of 82.00 feet; thence Northerly along the westerly line of said lots a distance of 48.00 feet; thence Easterly, parallel with the northerly line of said Lot 13, a distance of 37.00 feet; thence Southeasterly in a direct line to apoint which is distant Easterly 62.00 feet from the westerly line of said Lot 13, measured on a line parallel with and distant Northerly 20.00 feet from aforesaid northerly line of the southerly 45.00 feet of Lot 14; thence continuing Southeasterly in a direct line to the said point of beginning.

This quitclaim deed is made for the purposes of a freeway. Conditions not copied. Accepted by the State of California, March 6, 1951. #3315 Copied by Schwartz, April 9, 1951; compared by Hostetler. PLATTED ON INDEX MAP NO. 40 BY DILLON 1-24-52 PLATTED ON CADASTRAL MAP NO. BY PLATTED ON ASSESSOR'S BOOK NO. 90 BY CHECKED BY CROSS REFERENCED BY Garcia 10-8-52

226 Recorded in Book 35741, Page 427, Official Records, March 7,1951 Grantors: Nathan Goldfield and Esther Goldfield, also known as Esther G. Goldfield, also known as Esther D. Goldfield husband and wife. State of California Grantee: M.M. 149 Nature of Conveyance: Grant Deed Date of Conveyance: January 10, 1951 Consideration: Granted for: <u>Freeway</u> Description: Those portions of Lots 13 and 14 of Hollywood Park Place, as per map recorded in Book 7, Page 62, of Maps, in the office of the County Recorder of said Maps, in the office of the County Recorder of said County, described as follows: Beginning at a point in the northerly line of the southerly 45.00 feet of said Lot 14, distant Easterly 82.00 feet from the northwesterly corner of said southerly 45.00 feet of Lot 14; thence Westerly along said northerly line a distance of 82.00 feet; thence North-erly along the westerly line of said lots a distance of 48.00 feet; thence Easterly, parallel with the northerly line of said Lot 13, a distance of 37.00 feet; thence Southeasterly in a direct line to a point which is distant Easterly 62.00 feet from the westerly line of said Lot 13, measured on a line parallel with the westerly line of said Lot 13, measured on a line parallel with and distant Northerly 20.00 feet from aforesaid northerly line of the southerly 45.00 feet of Lot 14; thence continuing Southeasterly in a direct line to the said point of beginning. This conveyance is made for the purposes of a freeway. Conditions not copied. Accepted by the State of California, February 7, 1951. #3316 Copied by Schwartz, April 9, 1951; compared by Hostetler. BY DILLON 1-24-52 PLATTED ON INDEX MAP NO. 40 PLATTED ON CADASTRAL MAP NO. BY PLATTED ON ASSESSOR'S BOOK NO. 900 BY CHECKED BY CROSS REFERENCED BY Ehnes 6-20-55 Recorded in Book 35741, Page 413, Official Records, March 7, 1951 Grantor: Southern California Edison Company Grantee: <u>State of California</u> Nature of Conveyance: Quitclaim Deed M.M. 126 Date of Conveyance: June 19, 1950 Consideration: Granted for: Freeway Granted for: Freeway
Description: Lot 13 to 26, inclusive; lots 54 to 61, inclusive, and Lots 95 and 96 of Verona Tract, as per map recorded in Book 14, page 80, of Maps, records of said County. ALSO Lots 18, 19, 54 and 55 of Dorris Tract, as per map recorded in Book 15, page 33 of Maps, records of said County. ALSO Lots 149 and 157 of Tract No. 3840, as per map recorded in Book 46, page 41, of Maps, records of said County. AND ALSO Lots 173, 197 and 205 of Tract No. 3840, as per map recorded in Book 47, page 65, of Maps, records of as per map recorded in Book 47, page 65, of Maps, records of said County. It is understood that the undersigned quitclaim only those portions of the above described lots in which it has any right, title or interest. This Quitclaim deed is made for the purposes of a freeway. conditions not copied. Accepted by the State of California, February 23, 1951. #3317 Copied by Schwartz, April 9, 1951; compared by Hostetler. PLATTED ON INDEX MAP NO. BY PLATTED ON CADASTRAL MAP NO. BY PLATTED ON ASSESSOR'S BOOK NO. 300 BY CHECKED BY CROSS REFERENCED BY No Fee Title Ehnes 6-20-55

Recorded in Book 35776, page 145, Official Records, March 12, 1951 Grantor: Anna L. Farren, and Tim Farren, wife and husband State of California Grantee: Nature of Conveyance: Grant Deed Date of Conveyance: January 22, 1951 C.S. B-191-11 Consideration: Granted for: <u>Public Highway</u> Description: A strip of land 10.00 feet wide, being the northerly 10.00 feet of Lot 5 of Tract No. 10034, as per map recorded in Book 146, pages 51 to 57, of Maps, in the office of the County Recorder of said County. EXCEPTING therefrom the easterly 25.00 feet. Accepted by the State of California February 14, 1951 #3143 Copied by McWatters April 11, 1951; Compared by Hostetler. PLATTED ON INDEX MAP NO. 36 BY Sollance 1-25-52 PLATTED ON CADASTRAL MAP NO. BY PLATTED ON ASSESSOR'S BOOK NO. 7/5-2 BY CHECKED BY CROSS REFERENCED BY Ehnes 4-29-55 Recorded in Book 35776, page 147, Official Records, March 12, 1951 Grantor: Christina Barsi, a widow Grantee: <u>State of California</u> Nature of Conveyance: Grant Deed MM 133 Date of Conveyance: January 30, 1951 Consideration: (Accepted for Public Purposes) Lot 67 of Washington Park, as shown on map recorded in Book 11, pages 74 and 75 of Maps, in the office Granted for: Description: of the County Recorder of said County. Accepted by the State of California February 23, 1951 #3144 Copied by McWatters April 11, 1951; Compared by Hostetler. 41 BY DUTCH 3-3-52 PLATTED ON INDEX MAP NO. PLATTED ON CADASTRAL MAP NO. ΒY PLATTED ON ASSESSOR'S BOOK NO. 224 BY BY.W.J. Poggione 12-18-54 CHECKED BY CROSS REFERENCED Recorded in Book 35776, page 149, Official Records, March 12, 1951 Grantor: Albert O. McNulty and Agnes M. McNulty, hus. & wife. State of California Grantee: Nature of Conveyance: Grant NIA 133 Deed Date of Conveyance: January 30, 1951 Consideration: Granted for: (Accepted for Public Purposes) Description: Lot 68 of Washington Park, as shown on map recorded in Book 11, pages 74 and 75, of Maps, in the office of the County Recorder of Said County. Accepted by theState of California February 21, 1951 #3145 Copied by McWatters April 11, 1951; Compared by Hostetler. 41 BY DUTCH 3-3-52 PLATTED ON INDEX MAP NO. PLATTED ON CADASTRAL MAP NO. BY 224 PLATTED ON ASSESSOR'S BOOK NO. BY BYM, J. Poggione 12-18-54 CHECKED BY CROSS REFERENCED

228

Recorded in Book 35776, page 437, Official Records, March 12, 1951 Grantor: Amelia Kling, a single woman Grantee: <u>State of California</u> Nature of Conveyance: Grant Deed Date of Conveyance: January 26, 1951CSB2037-2 Consideration: (Accepted for Public Purposes) Lot 61 of Pomona Land and Water Company's Resubdivi-Granted for: Description: sion of Block "H" of Palomares Tract, as per map recorded in Book 28, at page 22, of Miscellaneous Records in the office of the County Recorder of said County. Accepted by the State of California February 21, 1951 #3146 Copied by McWatters April 11, 1951; Compared by Hostetler. 49 BY DUTCH 2-20-52 PLATTED ON INDEX MAP NO. PLATTED ON CADASTRAL MAP NO. BY PLATTED ON ASSESSOR'S BOOK NO. 340-1 BY BY GARCIA 12.5-52 CHECKED BY CROSS REFERENCED Recorded in Book 35776, page 141, Official Records, March 12, 1951 Grantor: Louie Molduf, also known as Louis Molduf and Anita Molduf, Grantee: <u>State of California</u> Nature of Conveyance: Quitclaim Deed Date of Conveyance: January 22, 1951 F.M. 20022 Grantee: F.M. 12013-2 M.M.145 Consideration: (Accepted for Public Purposes) The north 100 feet of that certain parcel of land described in a deed dated November 1, 1865, executed Granted for: Description: by Charles Francis Lepaon, recorded November 16, 1865, in Book 7 at Page 391 of Deeds, in the office of the County Recorder of said County, and in said deed described as follows: Commencing at a point in the south line of Aliso Street, distant easterly, measured on the street line, 2 feet from the point at which the street line would be cut by the prolongation of the eastern exterior wall of the brick house now in course of erection on the premises by the Guardian of said minors (grantees); being the point of the northwest corner of the adobe house on the lot of Maria Antonio Romero; thence following the line of said Aliso Street, N. 81-1/2° W., 50 feet; thence at right angles to said street, S. 8-1/2° W., 140 feet; thence parallel with Aliso Street, S. 81-1/2° E., 50 feet and thence N. 8-1/2° E., 140 feet to the place of beginning. Accepted by the State of California February 21, 1951 #3147 Copied by McWatters April 11, 1951; Compared by Hostetler. 9 BY Sollance 2-6-52 PLATTED ON INDEX MAP NO. PLATTED ON CADASTRAL MAP NO. BY PLATTED ON ASSESSOR'S BOOK NO. EY CHECKED BY BY Ehnes CROSS REFERENCED 5-13-55

Recorded in Book 35776, page 138, Official F Grantor: Ella L. W. Eix, a married woman, f Carl N. Haag, a married man, Emma dealing with our separate property Franz Eix, wife and husband. Grantee: <u>State of California</u> Nature of Conveyance: Grant Deed Date of Conveyance: January 12, 1951 Consideration: Granted for: (Accepted for Public Purposes) Description: The north 100 feet of that cer cribed in a deed dated Novembe Charles Francis Lepaon, record Book 7 at Page 391 of Deeds in Recorder of said County, and M follows: Commencing at a point in the south line of A easterly, measured on the street line, 2 fee street line would be cut by the prolongation wall of the brick house now in course of erec the Guardian of said minors (grantees): bein west corner of the adobe house on the lot of thence following the line of said Alisc Street	Cormerly Ella L. W. Haag, M. Hess, a married woman, M. Hess, a married woman, M. Alma M. L. Eix and F. M. 20022 F. M. 12013-2 Marries Tain parcel of land des- er 1, 1865, executed by Hed November 16, 1865, in the office of the County in said deed described as Aliso Street, distant et from the point at which h of the eastern exterior etion on the premises by ing the point of the north- Maria Antonio Romero; eet, N. 81-1/2° W., 50						
feet; thence at right angles to said street, S. 8-1/2° W., 140 feet; thence parallel with Aliso Street, S. 81-1/2° E., 50 feet and thence N. 8-1/2° E. 140 feet to the place of beginning. Accepted by the State of California February 21, 1951							
#3148 Copied by McWatters April 11, 1951; Co							
PLATTED ON INDEX MAP NO.	9 BY Sollance 2-6-52						
PLATTED ON CADASTRAL MAP NO.	ВХ						
PLATTED ON ASSESSOR'S BOOK NO.	ВХ						
CHECKED BY CROSS REFERENCED	BY Ehnes 5-13-55						
Recorded in Book 35755, Page 440, Official H Grantors American Building Maintenance Co. Theodore Rosenberg and Neenah Rose and Sidney J. Rosenberg and Joyce Grantee; <u>State of California</u> Nature of Conveyance: Quitclaim Deed Date of Conveyance: November 24, 1950 Consideration: Granted for: <u>FreeWay</u> Description: Those portions of Lots 10 and Subdivision of Lots 500, 501, Reservoir Lands, known as the shown on map thereof recorded pate 409, in the office of the County, described as a whole as follows: Be easterly corner of said Lot 11; thence along of said Lot 11, N. 51° 55' 54" W., 91.43 fee corner of the existing brick building; then ly line of said building, S. 38° 04' 06" W. Southeasterly in a direct line to a point ir of said Lot 10 distant 63.00 feet from the m said Lot 11; thence along said southeasterly southeasterly line of said Lot 11, N. 38° 01 to the said point of beginning, together wit interest in and to that portion of Fourth St described portion of said Lot 11.	, a co-partnership; and enberg, husband and wife, Rosenberg, Husb. and wife. <i>M.M.150</i> 11 in Block 15 of the 502 and 503 of the Woolen Mill Tract, as in Book 42, of Deeds, at county Recorder of said eginning at the most g the northeasterly line et to the most easterly te along the south easter- , 10.00 feet; thence h the southeasterly line most easterly corner of y line and along the ! 21" E., 63.00 feet th all right, title and						

۰ •

Ċ

.

E-104-

This Quitclaim Deed is made for the purposes of a freeway, and the undersigned hereby releases and relinquishes to the grantee any and all abutter's rights, including access rights, appurtenant to the remaining property in which the undersigned has some right, title or interest, in and to said freeway, over and across the line of the above described parcel of land having a length of 10.00 feet and over the aforesaid direct line and also over and across the lines described as follows: Beginning at said most easterly corner of the existing brick building; thence along the northeasterly line of said Lot 11, N. 51° 55' 54" W., 20.00 feet; thence Northwesterly in a direct line to the most westerly corner of Lot 1 of the Chadwick Subdivision of Blocks 1, 2 and 12, Woolen Mill Tract, as per map recorded in Book 16, Page 59 of Miscellaneous Records, in the office of said County Recorder. Accepted by the State of California, March 6, 1951

#1465 Copied by Schwartz, April 11, 1951; compared by Hostetler.

PLATTED ON INDEX MAP NO.9 BY Sollance 2-6-52PLATTED ON CADASTRAL MAP NO.BYPLATTED ON ASSESSOR'S BOOK NO. 34BYCHECKED BYCROSS REFERENCED BY Ehnes

Recorded in Book 35755, Page 444, Official Records, Mar. 9, 1951 Grantors: Jules Howard and June Howard, husband and wife, formerly Julius J. Horowitz and June Horowitz, husband and wife.

Grantee: <u>State of California</u> Nature of Conveyance: Grant Deed Date of Conveyance: Sept. 28, 1950 Consideration:

M.M. 150

Granted for: Freeway

Description:

An undivided one-half interest in those portions of Lots 10 and 11 in Block 15 of the Subdivision of Lots 500, 501, 502 and 503 of the Reservoir Lands, known as the Woolen Mill Tract, as shown on map thereof

5-2-55

recorded in Book 42, of Deeds, at page 409, in the office of the County Recorder of said County, described as a whole as follows: Beginning at the most easterly corner of said Lot 11; thence along the northeasterly line of said Lot 11, N. 51° 55' 54" W., 91.43 feet to the most easterly corner of the existing brick building; thence along the southeasterly line of said building, S. 38° 04' 06" W., 10 feet; thence Southeasterly in a direct line to a point in the southeasterly line of said Lot 10 distant 63 feet from the most easterly corner of said Lot 11; thence along said southeasterly line of said Lot 11, N. 38° 01' 21" E., 63 feet to the said point of beginning, together with all right, title and interest in and to that portion of Fourth Street, adjoining the above described portion of said Lot 11. This conveyance is made for the further Subject to; a. General and special County and City taxes for the fiscal year 1950-1951, a lien not yet payable. b. An easement for a subway or tunnel beneath the surface of said Parcel 2, and to construct, maintain and operate in said subway or tunnel a railroad with one or more tracks, and all appendages necessary for the convenient use of same, as reserved in the deeds from Pacific Electric Land Company, recorded in Book 3090, Page 269 and in Book 3090, Page 268, Official Records, respectively. Accepted by the State of California, October 6, 1950. #1466 Copied by Schwartz, April 11, 1951; compared by Hostetler. PLATTED ON KADASTRAL MAP NO. BY PLATTED ON ASSESSOR'S BOOK NO. 34 BY

CHECKED BY CROSS REFERENCED BY Ehnes

5-2-55

Recorded in Book 35755, Page 447, Official Records, Mar. 9, 1951 Grantors: Dorothy Claire Airheart and Ted Stell Airheart, W & H. Grantee: <u>State of California</u>

Nature of Conveyance: Grant Deed Date of Conveyance: September 28, 1950 Consideration:

Granted for: Freeway

Description:

An undivided one-half interest in those portions of Lots 10 and 11 in Block 15 of the Subdivision of Lots 500, 501, 502 and 503 of the Reservoir Lands, known as the Woolen Mill Tract, as shown on map thereof recorded in Book 42, of Deeds, at page 409,

M.M. 150

in the office of the County Recorder of said County, described as a whole as follows: Beginning at the most easterly corner of said Lot 11; thence along the northeasterly line of said Lot 11, N. 51° 55' 54" W., 91.43 feet to the most easterly corner of the existing brick building; thence along the southeasterly line of said building, S. 36° 04' 06" W., 10 feet; thence Southeasterly in a direct line to a point in the southeasterly line of said Lot 10 distant 53 feet from the most easterly corner of said Lot 11; thence along said southeasterly line and along the southeasterly line of said Lot 11, N. 36° 01' 21" E., 63 feet to the said point of beginning, together with all right, title and interest in and to that portion of Fourth Street, adjoining the above described portion of said Lot 11. This conveyance is made for the purposes of a freeway. Conditions not copied. Exceptions - Title Taken Subject to: a. General and special County and City taxes for the fiscal year 1950-1951, a lien not yet payable.

1950-1951, a lien not yet payable. b. An easement for a subway or tunnel beneath the surface of said Parcel 2, and to construct, maintain and operate in said subway or tunnel a railroad with one or more tracks, and all appendages necessary for the convenient use of same, as reserved in the deeds from Pacific Electric Land Company, recorded in Book 3090, Page 269, and in Book 3090, Page 268, Official Records, respectively. Accepted by the State of California, October 6, 1950 #1467 Copied by Schwartz, April 11,1951; compared by Hostetler.

PLATTED ON INDEX MAP NO. 9 BY Sollance 2-6-52

PLATTED ON CADASTRAL MAP NO. BY

PLATTED ON ASSESSOR'S BOOK NO. 34 BY

CHECKED BY

CROSS REFERENCED BY Ehnes 5-2-55

Recorded in Book 35763, Page 417, Official Records, Mar. 9, 1951 Grantors: Carlton T. Ray and Ruth C. Ray, husband and wife. Grantee: <u>State of California</u> Nature of Conveyance: Grant Deed Date of Conveyance: January 25, 1951 M.M. 157 Consideration: (<u>Accepted for public purposes</u>) Lots 16 and 17 in Block 6 of the Greenwell Tract, as per map recorded in Book 12, Page 70 of Miscellaneous Granted for: Description: Records in the office of the County Recorder of said EXCEPT the northerly 34 feet of said Lot 17. County. Accepted by the State of California, February 8, 1951. #3560 Copied by Schwartz, April 11, 1951; compared by Hostetler. 9 BY Sollance 2-6-52 PLATTED ON INDEX MAP NO. PLATTED ON CADASTRAL MAP NO. BY

PLATTED ON ASSESSOR'S BOOK NO. 3/ BY

CHECKED BY CROSS REFERENCED BY Ehnes

5-3-5**5***

231

Grantor:

Grantee: State of Grant Deeu Nature of Conveyance: Grant Deeu Date of Conveyance: January 22, 1951 CSB |35-2 Granted for: Public Highway That portion of the Rancho Aguaje de la Centinella, Description: as shown on map recorded in Book 1, Page 512 of Patents, in the office of the County Recorder of said County, described as follows; Beginning at a 2-inch iron pipe marking the southerly terminus of that certain course having a bearing of N. 3° 32' 19" W., and a length of 20.00 feet being the easterly line of Centinela Avenue dedicated by and shown on map of Tract No. 15293 recorded in Book 328, Pages 33 and 34, of Maps, in the office of said County Recorder; thence along said easterly line and the northerly pro-longation thereof, N. $3^{\circ} 3^{4}$ 40" W., a distance of 50.00 feet to the center line of Centinela Avenue, 60 feet wide, as shown on said map of Tract No. 15293 and as described in deed to the County of Los Angeles, recorded in Book 1947 of Official Records at page 62, in the office of said Recorder; thence along said center line, N. $86 \circ 25! 20"$ E., a distance of 1477.40 feet to the intersection thereof with the center line of La Tijera Boulevard, 100 feet wide as shown on map of Tract No. 14055 recorded in Book 346, Pages 3 as shown on map of Tract No. 14055 recorded in Book 540, Pages 5 and 4, of said Maps; thence along said last mentioned center line, S. 43°13'13" W., a distance of 170.68 feet; thence at right angles, N. 46°46'47" W., a distance of 50.00 feet to the north-westerly line of said La Tijera Boulevard; thence N. 28°04'-15" W., a distance of 33.59 feet to a line parallel with and distant 50.00 feet Southerly, measured at right angles, from said center line of Centinela Avenue: thence along said parallel line line of Centinela Avenue; thence along said parallel line, S. 86° 25' 20" W., a distance of 1307.63 feet to said point of beginning. Subject to easements for public streets as granted the City of Los Angeles by deed recorded in Book 1726 at Page 207 and the County of Los Angeles by deeds recorded in Books 1947 and 12255 at pages 62 and 214, respectively, all of said Official Records. Conditions not copied. Accepted by the State of California, February 21, 1951. #3561 Copied by Schwartz, April 11, 1951; compared by Hostetler. 24 BY PARSONIS 3/10/52 PLATTED ON INDEX MAP NO. PLATTED ON CADASTRAL MAP NO. ΒY PLATTED ON ASSESSOR'S BOOK NO. 906 BY CHECKED BY CROSS REFERENCED BY Garcia 2-27-52 Recorded in Book 35763, Page 425, Official Records, Mar. 9, 1951 Grantor: Lucy W. Griffee, a widow State of California Conveyance: Grant Deed C.S.B.2037-2 Grantee: Nature of Conveyance: Grant Deed C. Date of Conveyance: January 26, 1951 Consideration: Granted for: (Accepted for public purposes) Description: Lot 59 of the Pomona Land and Water Company's Resubdivision of Block "H" of the Palomares Tract, as per map recorded in Book 28, at page 22, of Miscellaneous Records, in the office of the County Recorder of said County. EXCEPT therefrom the westerly 25 feet (measured at right angles to the westerly line)thereof. Accepted by the State of California, February 23, 1951 #3562 Copied by Schwartz, April 11, 1951; compared by Hostetler. E-104

Recorded in Book 35763, Page 409, Official Records, Mar. 9, 1951

Kaiser Community Homes, a corporation

State of California

PLATTED ON INDEX MAP NO.49 BY DUTCH 2-20-52PLATTED ON CADASTRAL MAP NO.BYPLATTED ON ASSESSOR'S BOOK NO.BYCHECKED BYCROSS REFERENCED BY GARCIA 12-5-52

Recorded in Book 35801, page 16, Official Records, March 14, 1951 Grantor: Leo Angle, a single man. Frantee: State of California Nature of Conveyance: Grant Deed C.S. B-1107 Date of Conveyance: January 23, 1951 C.S. B-16666-2

Date of Conveyance: January 23, 1951 C. S. B-1666-2 Consideration: F.M. 11552-4 Granted for: (Accepted for Public Purposes)

Granted for: (Accepted for Public Purposes) Description: PARCEL 1. That portion of the Irelan Tract, so called, in the Rancho Santa Gertrudes, described as follows:

Beginning at a point in the center line of Anaheim-Telegraph Road, distant South 50°12' East, 519.03 feet from the intersection of said center line with the center line of Lexington-Gallatin Road, known also as Downey-Ranchito Road; thence South 38°18'10" West, 1020.01 feet to the true point of beginning; thence South 38°18'10" West, 244.96 feet to a point in the northeasterly line of the land conveyed to T. N. Ellis by deed recorded in Book 121, page 627, of Deeds, in the office of the County Recorder of said County; thence along the northeasterly line of said land of Ellis, North 52°53'30" West, 200.27 feet; thence North 34°05'10" East, 255.54 feet to a line which bears North 50°12' West and passes through said true point of beginning; thence South 50°12' East, 219.08 feet to said true point of beginning.

EXCEPT therefrom that portion of said land lying northeasterly of the following described land:

Beginning at a point in the southeasterly line of said land, distant thereon South 38°18'10" West, 63.48 feet from the most easterly corner thereof; thence Northwesterly in a direct line to a point in the northwesterly line of said land, distant thereon South 34°05'10" West, 56.73 feet from the most northerly corner thereof.

ALSO EXCEPT therefrom that portion of said lang lying southwesterly of the following described line:

Beginning at a point in the southeasterly line of said land, distant thereon South 38°18'10" West, 126.95 feet from the most easterly corner thereof; thence Northwesterly in a direct line to a point in the northwesterly line of said land, distant thereon South 34°05'10" West, 113.46 feet from the most northerly corner thereof.

PARCEL 2: All right, title and interest in and to an easement for public utilities and for a readway over that portion of the Irelan Tract, so-called, in the Rancho Santa Gertrudes, being a strip of land 50 feet wide, 25 feet either side of the following described center line:

Beginning at a point in the center line of Anaheim-Telegraph Road, distant South 50°12' East, 519.03 feet from the intersection of said center line with the center line of Lexington-Gallatin Road, known also as Downey-Ranchito Road; thence South 38°18'10" West, 1264.97 feet to a point in the northeasterly line of the land conveyed to T. N. Ellis by deed recorded in Book 121, page 627 of Deeds, in the office of the County Recorder of said County, distant thereon North 52°53'30" West, 227.97 feet from the most westerly line of the land conveyed to R. Reynolds by deed recorded in Book 286, page 84 of said Deeds; as created by agreement recorded July 18, 1947, in Book 24779, page 325 of Official Records, in the office of said Recorder.

233

EXCEPTING therefrom that portion thereof within the bounds of Anaheim-Telegraph Road. ALSO EXCEPTING from Parcel 2 above that portion included within the lines of Parcel 1 above. Accepted by the State of California February 21, 1951 #3402 Copied by McWatters April 12, 1951; Compared by Hostetler. PLATTED ON INDEX MAP NO. BY PLATTED ON CADASTRAL MAP NO. BY PLATTED ON ASSESSOR'S BOOK NO. 356-BY CHECKED BY CROSS REFERENCED BY G.E. Reid 12-10-51 Recorded in Book 35801, page 49, Official Records, March 14, 1951 Grantor: Fred Rosner and Mary Rosner, husband and wife. Grantee: <u>State of California</u> Nature of Conveyance: Grant Deed Date of Conveyance: January 24, 1951 M.M. 178 Consideration: Granted for: (Accepted for Public Purpeses) Lot 20 of Tract No. 9758 as shown on map recorded in Book 151, page 35 of Maps, in the office of the County Recorder of said County. Description: Accepted by the State of California February 8, 1951 #3403 Copied by McWatters April 12, 1951; Compared by Hostetler. PLATTED ON INDEX MAP NO. 21 BY Gesler 1-17-52 PLATTED ON CADASTRAL MAP NO. BY BY AN 7- 3-5/ PLATTED ON ASSESSOR'S BOOK NO. CHECKED BY CROSS REFERENCED Ehnes BY 6-20-55 Recorded in Book 35801, page 11, Official Records, March 14, 1951 Wayne Young and Mary Helen Young, husband and wife. Grantor: Grantee: <u>State of California</u> Nature of Conveyance: Grant Deed Date of Conveyance: January 30, 1951 F.M. 12037-1 Consideration Granted for: (Accepted for Public Purposes) Description: <u>PARCEL 1.</u> The easterly 5 feet of Lot 2 in Block Q of Ganesha Park Tract, as shown on map recorded in Book 14, pages 74 and 75 of Maps, in the office of the County Recorder of said County. That portion of Lot 1 in said Block Q, ly-PARCEL 2. ing Westerly of a line parallel with and distant 65 feet easterly, measured at right angles, from the westerly line of said Lot. Accepted by the State of California February 21, 1951 #3404 Copied by McWatters April 12, 1951; Compared by Hostetler. BY OUTCH 2-20-52 49 PLATTED ON INDEX MAP NO. PLATTED ON CADASTRAL MAP NO. BY PLATTED ON ASSESSOR'S BOOK NO. 340-2-BY 1 BY Donegan 6-28-5/ CHECKED BY CROSS REFERENCED

Recorded inBook 35801, page 44, Official Records, March 14, 1951 Grantor: G. Edward Love, also known as Grenfaul Edward Love; and Evelyn C. Love, husband and wife. State of California Grantee: Nature of Conveyance: Grant Deed Date of Conveyance: December 29, 1950 C.S.B-1690-3 Consideration: (Accepted for Public Purposes) Lot 71 of Tract No. 5795, as shown on map recorded in Book 61 at Page 90, of Maps, in the office of the Granted for: Description: County Recorder of said County. Accepted by the State of California January 18, 1951 #3405 Copied by McWatters April 12, 1951; Compared by Hostetler. PLATTED ON INDEX MAP NO. 44 BY Danvers 10-25-51 PLATTED ON CADASTRAL MAP NO. BY PLATTED ON ASSESSOR'S BOOK NO. 4503 BY CHECKED BY CROSS REFERENCED BY G.E. Reid 10.24-51 Torrens Doc.No.35735-S, Entered on Cert.No.YL-97111, Nov 14, 1950 Grantors: Lewis E.Pinnow, Mable Pinnow, husband and wife; Edward R. Pinnow, single man. State of California Grantee: C.S. B-1979 Sheet 1 Nature of Conveyance: Grant Deed Date of Conveyance: August 19, 1950 Consideration: Granted for: Description: Lot 22, Block 3 of the Subdivision of Blocks 1 to 24 inclusive, of the Inner Harbor Tract, City of Long Beach, Los Angeles County, recorded in book 10, page 178 of Maps. Conditions not copied. Accepted by the State of California, October 9, 1950. #35735-S Copied by Schwartz, April 13,1951; compared by Hostetler. PLATTED ON INDEX MAP NO. 30 BY Parsons 1/21/52 PLATTED ON CADASTRAL MAP NO. ΒY PLATTED ON ASSESSOR'S BOOK NO. 158 ΒY CROSS REFERENCED BY BERTTIE CHECKED BY Torrens Doc.No.36251-S, Entered on Cert.No.YM-97274, Nov. 20, 1950. Grantors: Earl M. Wilkinson, Jr., and Bessie Carter Wilkinson, husb&W. Grantee: State of California Nature of Conveyance: Grant Deed Date of Conveyance:September 19, 1950 F.M. 12037-1 Consideration: Granted for: (Accepted for public purposes) Description: That portion of the Rancho San Jose, as per map recorded in Book 2, Pages 292 and 293 of Patents, in the office of the County Recorder of said County, described as follows: Beginning at a point in the northerly line of the land described in Certificate of Title No. FS-56011 on file in the office of the Registrar of Titles of said County, distant S. 88° 32' 00" E., 275.62 feet from the northwesterly corner of said land; thence parallel with the westerly line of said land, S. 3° 27' 30" W., 50.00 feet to the northerly line of Ganesha Park Tract, as shown on map recorded in Book 14, Page 74, et seq., of Maps,

235

in the office of said Recorder; thence along said northerly line of Ganesha Park Tract, N. $\$\$ \circ 32' 00"$ W., 165.62 feet to a point distant S. $\$\$ \circ 32' 00"$ E., 109.51 feet from the southeasterly corner of Lot 25 of Tract No. \$563, as shown on map recorded in Book 130, Page 91, et seq., of Maps, in the office of said Recorder; thence N. 3° 48' 45" E., \$0.35 feet to a point in the northerly line of the land described in Certificate of Title No. JM-\$5234 on file in the office of said registrar, distant S. $\$\$ \circ 26' 45"$ E., 110.00 feet from the northwesterly corner of said last mentioned land; thence along last mentioned northerly line, S. $\$\$ \circ 26' 45"$ E., 105.62 feet to a line that is parallel with the westerly line of last mentioned land and passes through the point of beginning: thence S. $3^{\circ} 27' 30"$ W.. passes through the point of beginning; thence S. 3° 27' 30" W., 30.12 feet to the point of beginning. Accepted by the State of California, October 31, 1950 #30251-S Copied by Schwartz, April 13,1951; compared by Hostetler. 49 BY QUTCH- 2-20-52 PLATTED ON INDEX MAP NO. PLATTED ON CADASTRAL MAP NO. BY . PLATTED ON ASSESSOR'S BOOK NO. 34C-2 BY CROSS REFERENCED BY Donegan 6-28-51 CHECKED BY Entered in Judgment Book 2247 page 310, March 9, 1951 Recorded in Book 35806, page 279, Official Records, March 15, 1951 THE PEOPLE OF THE STATE OF CALIFORNIA, Acting by and through the Department of Public Works, Plaintiff, No. 565037 **∀**8• STEWART A. DOWNS, Et al, FINAL ORDER OF CONDEMNATION Defendants. F.M. 12029-3

NOW, THEREFORE, IT IS HEREBY ORDERED, ADJUDGED AND DECREED that the following described parcel of real property, be, and it is hereby, condemned in fee to become the property of plaintiff for the uses and purposes set forth in said complaint, to wit, for State highway purposes, the said real property being situate in the County of Los Angeles, State of California, and more particularly described as follows:

<u>PARCEL 17</u>: A right of way in fee for State highway purposes in and to that portion of Fractional Section 13, T. 3 S., R. 12 W., in the Rancho Santa Gertrudes, in theCounty of Los Angeles, as per map recorded in Book 1, page 502, of Miscellaneous Records, in the office of the County Recorder of said County, described as follows:

office of the County Recorder of said County, described as follows: Beginning at the intersection of the west line of Pioneer Boulevard, 60 feet wide, formerly Downey-Norwalk Road, with the northwesterly prolongation of the center line of Broadway Street, 80 feet wide, as shown on map of Tract No. 5348, recorded in Book 63, Page 72, of Maps, in the office of said County Recorder; thence along said center line prolonged, N. 57°10'01" W., a distance of 1543.07 feet to the west line of the E. 1/2 of the N.E. 1/4 of said Section 13; thence S. 0°05'16" E., along said west line, a distance of 91.41 feet to a line parallel with and distant 66 feet Southwesterly, measured at right angles, from the center line of Firestone Boulevard, formerly Manchester Avenue, as shown on County Surveyor's Map No. 8818, on file in the office of the County Surveyor of said County; thence S. 57°10'01" E., along said parallel line, a distance of 1500.29 feet; thence Southeasterly along a curve, concave Southwesterly, taggent to last described course and having a radius of 78.00 feet, through an angle of 57°02'30" an arc distance of 77.65 feet to

a point on said west line of Pioneer Boulevard, distant thereon S. 0°07'31" E., 132.99 feet from said point of beginning; thence N. 0°07'31" W., along said West line, a distance of 132.99 feet to the point of beginning. SUBJECT to an easement for street purposes over that portion of above described land included within the lines of Firestone Blvd. Containing 40,424 square feet, in addition to that portion included within said street easement. Dated: March 8, 1951 W. Turney Fox Judge of the Superior Court #2091 Copied by McWatters April 16, 1951; Compared by Hostetler. BY DILLON 3-14-52 PLATTED ON INDEX MAP NO. 33. PLATTED ON CADASTRAL MAP NO. BY PLATTED ON ASSESSOR'S BOOK NO. BY 498-1. CHECKED BY CROSS REFERENCED BY Ehnes 6-16 Recorded in Book 35807, page 377, Official Records, March 15, 1951 Grantor: Hla E. James, an unmarried woman. Grantee: State of California Nature of Conveyance: Grant Deed Date of Conveyance: February 3, 1951 M.M. 157 Consideration: Granted for: (Accepted for Public Street Purposes) Lot 19 in Block 7 of the Greenwell Tract, as per map recorded in Book 12, page 70, of Miscellaneous Records, in the office of the County Recorder of said County. Description: Accepted by the State of California February 20, 1951 #3246 Copied by McWatters April 16, 1951; Compared by Hostetler. PLATTED ON INDEX MAP NO. 9 BY Sollance 2-6-52 PLATTED ON CADASTRAL MAP NO. BY 31 PLATTED ON ASSESSOR'S BOOK NO. BY CHECKED BY CROSS REFERENCED BY Ehnes 5-4-55

Recorded in Book 35807, page 381, Official Records, March 15, 1951 Grantor: Warren A. Root and Fern R. Root, hus. & wife. Grantee: <u>State of California</u> Na**ture of** Conveyance: Grant Deed Date of Conveyance: February 5, 1951 MM 133 Consideration: (Accepted for Public Purpeses) Granted for: Lot 37 of Washington Park, as shown on map recorded in Description: Book 11, pages 74 and 75 of Maps, in the office of the County Recorder of said County. Accepted by the State of California February 21, 1951 #3247 Bopied by McWatters April 16, 1951; Compared by Hostetler. 41 BY DUTCH 3-3-52 PLATTED ON INDEX MAP NO. BY PLATTED ON CADASTRAL MAP NO. 224 BY PLATTED ON ASSESSOR'S BOOK NO. BYW.J. Poggione 12-18-54 CHECKED BY CROSS REFERENCED

਼

E-104

Recorded in Book 35807, page 417, Official Records, March 15, 1951 Grantor: Hanna K. Behning Nelson, also known as Hannah K. Behning Nelson, a married womah, who acquired title as Hannah K. Behning, an unmarried woman. Grantee: <u>State of California</u> Nature of Conveyance: Grant Deed MM 133 Date of Conveyance: February 9, 1951 Consideration: (Accepted for Public Purposes) Lot 57 of Washington Park, as shown on map recorded in Book 11, pages 74 and 75, of Maps, in the office of the Granted for: Description: County Recorder of said County. Accepted by the State of California February 27, 1951 #3248 Copied by McWatters April 16, 1951; Compared by Hostetler. BY DUTCH 3-3-52 PLATTED ON INDEX MAP NO. 41 PLATTED ON CADASTRAL MAP NO. BY PLATTED ON ASSESSOR'S BOOK NO. 224 BY BYW. J. Poggione 12-18-54 CHECKED BY CROSS REFERENCED Recorded in Book 35807, page 384, Official Records, March 15, 1951 Grantor: J. Francis Guyton and Mary Gatten Guyton, hus. & wife. State of California Grantee: Nature of Conveyance: Quitclaim Deed February 10, 1951 Date of Conveyance: C 58 2010-6 Consideration: Granted for: Freeway PARCEL 1: Description: That portion of that certain road easement 25 feet in width conveyed to the grantors herein by deed recorded October 22, 1943 in Book 20371, page 125 of Official Records, in the office of the County Recorder of said County, included within a strip of land 200 feet wide, the northeasterly line of said strip being described as follows: Beginning at a point in that certain course in the southwesterly line beginning at a point in that certain course in the southwesterly line of the 100-foot strip of State Highway right of way the center line of which is described as having a bearing of N. 46°50'W., and a length of 425.88 feet in deed to the State of California recorded in Book 9678, page 187 of said Official Records, said point being dis-tant along said course, N. 46°48'55" W., (for this description) 165.94 feet from the southeasterly terminus of said course; thence from said point of beginning S. 31°43'E., 200.00 feet. PARCEL 2: That portion of said road easement, 25 feet in width, included within Parcel 3 of the land conveyed to State of of California by Ethel B. Alexander by deed executed September 29, 1950. This Quitclaim deed is made for the purpose of a Freeway, and adjacent frontage road and the undersigned hereby release and relinquish to the grantee any and all abutter's rights of access, appurtenant to the remaining property in which the undersigned have some right, title or interest in and to said freeway, provided, however, that such remaining property shall abut upon and have access to said frontage road over and across the southeasterly 40 feet of the northwesterly 71.53 feet of the course described in Parcel 1 of said deed to said State, as having a length of 3456.15'. Accepted by the State of California March 5, 1951 #3249 Copied by McWatters April 17, 1951; Compared by Hostetler.

239

PLATTED ON INDEX MAP NO.

PLATTED ON CADASTRAL MAP NO.

387 PLATTED ON ASSESSOR'S BOOK NO. BY CHECKED BY CROSS REFERENCED

BY RUNCO 4-14-52

17 BY Sollance 3-24-52

BY

Recorded in Book 35807, page 388, Official Records, March 15., 1951 Keluma, Incorporated State of California Grantor: Grantee:

17

Nature of Conveyance: Grant Deed

Date of Conveyance: January 27, 1951 CS.B.2401-3 Consideration:

Granted for: Freeway Description:

That portion of the East half of the West half of the Southeast quarter of Section 14, T.3 N., R. 16 W., S.B.M., according to theofficial plat of the survey of said land on file in the Bureau of LandManagement, described as follows:

Beginning at a point on the east line of said Section 14, distant N. 0°22'50" E., 968.19 feet from a Los Angeles County Surveyor's Monument marking the southeast cornerof said Section, said point being on a curve concave Southwesterly and having a radius of 1400.00 feet; thence Northwesterly along said curve, from a tangent bearing N. 52°48'42" W., through an angle of 11°24'52", an arc distance of 278.92 feet; thence S. 25°46'24" W., 210.00 feet; thence N. 88°58'27" W., 405.14 feet; thence N. 50°24'30" W., 499.77 feet; thence N. 78°43'00" W. to a point in the west line of the east 80 feet of said East half of the West half of the Southeast quarter, said point being the TRUE POINT OF BEGINNING of this description; thence N. 78°43'00" W. to a point bearing N. 78°43'00" W., 790.00 feet from the northwesterly terminus of that certain course hereinabove described as having a bearing of N. 50°24'30" W., and a length of 499.77 feet; thence S. 33°05'04" W., 53.85 feet to a line parallel with and distant 50.00 feet Southwesterly, measured at right angles, from said last mentioned course; thence along said parallel line, N. 78°43'00" W., 20.00 feet; thence N. 10°31'07" W., 53.85 feet; thence N.78°43'00" W. to a point in the west line of said East half of the West half of the Southeast quarter; thence Northerly along said west line to a point in the center line of that certain 100-foot strip of land described in deed to the State of California, recorded in Book 7104, page 311, of Official Records, in the office of the County Recorder of said County; thence easterly along said center line to said west line of the east 80 feet of the East half of the West half of the Southeast quarter; thence Southerly along said west line to the TRUE POINT OF BEGINNING.

This conveyance is made for the purpose of a freeway and the grantor hereby releases and relinquishes to the grantee any and all abutter's rights of access, appurtenant to grantor's remaining property, in and to said freeway; Excepting and reserving, however, to the gran-tor, its sucdessors or assigns the right of access to the freeway over and across a line extending N. 78°43'00" W., a distance of 15.00 feet from said TRUE POINT OF BEGINNING; and over and across that certain course hereinabove described as having a bearing of N. 78°43'00" W., and a length of 20.00 feet.

CONDITIONS NOT COPIED.

Accepted by the State of California February 28, 1951 #3250 Copied by McWatters April 17, 1951; Compared by Hostetler.

62 BY PARSONS 3.25.52 PLATTED ON INDEX MAP NO. PLATTED ON CADASTRAL MAP NO. BY 104 PLATTED ON ASSESSOR'S BOOK NO. BY CHECKED BY CROSS REFERENCED BY GARCIA 1-14-53 Torrens Doc.No.36252-S, Entered on Cert.No.YN-97275, Nov. 20, 1950 Grantors: William J. Schultz and Mary S. Schultz, husb. and wife. Grantee: <u>State of California</u> Nature of Conveyance: Grant Deed F.M. 18072 Date of Conveyance: August 26, 1950 Consideration: Granted for: Highway That part of Lot 4, Block 4, of Phillips Tract, as per map recorded in Book 9, Pages 3 and 4, of Miscellaneous Records of said County, described as follows; Description: Beginning at the intersection of the East line of Azusa Avenue, 66 feet wide, shown as Sierra Street on said map, and the South line of San Bernardino Road, 66 feet wide, shown as San Bernardino Road on said map; thence Easterly along said South line of San Bernardino Road, a distance of 45 feet; thence Southwesterly in a direct line to a point in said East line of Azusa Avenue, distant Southerly thereon 40 feet from said South line of San Bernardino Road; thence Northerly along said East line of Azusa Avenue, 40 feet to the point of beginning. Accepted by the State of California, October 26, 1950. #36252-S Copied by Schwartz, A_p ril 17, 1951; compared by Hostetler. BY DILLON 1-21-52 PLATTED ON INDEX MAP NO. 47 PLATTED ON CADASTRAL MAP NO. BY PLATTED ON ASSESSOR'S BOOK NO. 337 BY CROSS REFERENCED BY CHECKED BY Ehnes 6-20-55 Torrens Doc.No.36254-S, Entered on Cert.No. YM-97276, Nov. 20, 1950 Grantors: Wilbur J. Loberg, and Betty Loberg, husband and wife. Grantee: <u>State of California</u> Nature of Conveyance: Grant Deed Date of Conveyance: September 21, 1950 F.M. 12037-1 Consideration: (Accepted for Public Purposes) Granted for: That portion of the Rancho San Jose, as per map record-ed in Book 2, Pages 292 and 293, of Patents, in the office of the County Recorder of said County, described Description: office of the County Recorder of said County, describe as follows: Beginning at the northwest corner of Lot 7 in Block "Q" of Ganesha Park Tract, as per map recorded in Book 14, Pages 74 and 75 of Maps, in the office of said County Recorder; thence along the Northwesterly prolongation of the northerly line of said Block "Q" N. 88° 32' 00" W., 42.24 feet to the TRUE POINT OF BEGINNING, being also the southeasterly corner of lot 25 of Tract No. 8563, as per map recorded in Book 130, Pages 91 and 92 of Maps, in the office of said Recorder; thence along the easterly line of said last mentioned tract, N. 3° 27' 30" E., 80.50 feet to the most northeasterly corner of Lot 24 of said Tract No. 8563; thence along the northerly line of the property described in Certificate of Title No. JM-85234 on file in the office of the

Registrar of Titles of said County, S. 88° 26' 45" E., 110.00 feet; thence S. 3° 48' 45" W., 80.35 feet to a point in the northerly line of said Block "Q", distant S. 88° 32' 00" E., 109.51 feet from the said True Point of Beginning; thence N. 88° 32' 00" W., 109.51 feet to the said True Point of beginning. Accepted by the State of California, November 1, 1950 #36254-S Copied by Schwartz, April 17, 1951; compared by Hostetler. 49 BY DUTCH 2-20-52 PLATTED ON INDEX MAP NO. PLATTED ON CADASTRAL MAP NO. BY PLATTED ON ASSESSOR'S BOOK NO. 340-2 BY CHECKED BY CROSS REFERENCED BY Donegan 6-28-5/ Torrens Doc. No. 40748-S, Entered on Cert. No.YT-99321, Dec. 27,1950 Grantors: Clarence Joseph Siefke and Dorothy Aileen Siefke, H&W State of California Grantee: Nature of Conveyance: Grant Deed Date of Conveyance: November 20, 1950 C.S. B-1979 Sheet 2 Consideration: Granted for: (Accepted for Public Purposes) Granted for: (Accepted for Fublic Fulposes) Description: Lot 26 of Tract No. 13031 as shown on map recorded in Book 258, pages 32 to 36, inclusive, of maps, in the office of the County Recorder of said County. Accepted by the State of California, December 4, 1950. #40748-S Copied by Schwartz, April 17, 1951; compared by Hostetler. PLATIED ON INDEX MAP NO. <u>30 BY Parsons '/21/52</u> PLATTED ON CADASTRAL MAP NO. BY PLATTED ON ASSESSOR'S BOOK NO. 894 BY CROSS REFERENCED BY Beattie CHECKED BY Torrens Doc. No. 40750-S, Entered on Cert. No. YT-99322, Dec. 27, 1950 Grantors: Val N. Fortezzo and Nellie Fortezzo, husb. and wife. Grantee: <u>State of California</u> Nature of Conveyance: Grant Deed Date of Conveyance: November 16, 1950 C.S. B-1979 Sheet 2 Consideration: Granted for: (<u>Accepted for Public Purposes</u>) Description: Lot 92 of Tract No. 13031 as shown on map recorded in Book 258 pages 32 to 36, inclusive of Maps, in the office of the County Recorder of said County. Accepted by the State of California, November 30, 1950 #40750-S Copied by Schwartz, April 17, 1951; compared by Hostetler. PLATTED ON INDEX MAP NO. BY PLATTED ON CADASTRAL MAP NO. BY PLATTED ON ASSESSOR'S BOOK NO. 894 BY CROSS REFERENCED BY Beattie CHECKED BY

E-104

Torrens Doc.No.252-T, Entered on Cert. No.YU-99604, Jan. 3, 1951 Reavis Henry Seitz and Mary Barch Seitz, Husb.& wife Grantors: State of California Grantee: Nature of Conveyance: Grant Deed Date of Conveyance: November 16, 1950 C.S. B-1975 Sheet 2 Consideration: Granted for: (Accepted for public purposes) Lot 22 of Tract No. 13031 as shown on map recorded Description: in Book 258, pages 32 to 36, inclusive, of Maps, in the office of the County Recorder of said County. Accepted by the State of California, December 4, 1950 #252-T Copied by Schwartz, April 18, 1951; compared by Hostetler PLATTED ON INDEX MAP NO. BY PLATTED ON CADASTRAL MAP NO. BY PLATTED ON ASSESSOR'S BOOK NO. 894 BY CROSS REFERENCED BY Beattic CHECKED BY Torrens Doc.No.579-T, Entered on Cert.No.YU-99730, Jan. 5, 1951 Grantors: Kyle Blevins and Ruth Virginia Blevins, husb.and wife, State of California Grantee: Nature of Conveyance: Grant Deed Date of Conveyance: November 16, 1950 C.S. B-1979 Sheet 2 Consideration: (<u>Accepted for public purposes</u>) Lot 25 of Tract No. 13031, as shown on map recorded in Book 258, pages 32 to 36, inclusive, of Maps, in the office of the County Recorder of said County. Granted for: Description: Accepted by the State of California, December 4, 1950 #579-T Copied by Schwartz, April 18, 1951; compared by Hostetler PLATTED ON INDEX MAP NO. BY PLATTED ON CADASTRAL MAP NO. BY PLATTED ON ASSESSOR'S BOOK NO. 894 BY CROSS REFERENCED BY Beattic CHECKED BY Torrens Doc.No 1107-T, Entered on Cert.No.YU-99884, Jan.11, 1951 Grantors: August Rewert, a single man F.M. 20022 State of California Grantee: MM-145 Nature of Conveyance: Grant Deed C.5 B. 1251-3 Date of Conveyance: November 21, 1950 Consideration: Granted for: (Accepted for public purposes) Lot 5 of the Tunnel Tract, as per map recorded in Book 13 at Page 173 of Maps, in the office of the Description: County Recorder of said County. Accepted by the State of California, December 20, 1950 #1107-T Copied by Schwartz, April 18, 1951; compared by Hostetler PLATTED ON INDEX MAP NO. 9 BY Sollance 2-6-52 PLATTED ON CADASTRAL MAP NO. BY PLATTED ON ASSESSOR'S BOOK NO. BY 19 CHECKED BY CROSS REFERENCED BY Ehnes 6-20-55

Torrens Doc.No.2157-T, Entered on-Cert.No.YV-100175, Jan.18,1951 Grantors: Floyd Martin Wells and Helen M. Wells, husb.& wife Grantee: <u>State of California</u> Nature of Conveyance: Grant Deed Date of Conveyance: December 14, 1950 C.S. B-1979 Sheet 2 Consideration:

Granted for: (<u>Accepted for public purposes</u>)

Description: Lot 23 of Tract No. 13031 as shown on map recorded in Book 25%, pages 32 to 36, inclusive, of Maps, in the office of the County Recorder of said County.

Accepted by the State of California, December 29, 1950 #2157-T Copied by Schwartz, April 18, 1951; compared by Hostetler.

PLATTED ON INDEX MAP NO. 30 BY Parsons 1/21/52

PLATTED ON CADASTRAL MAP NO.

PLATTED ON ASSESSOR'S BOOK NO. 894 BY

CHECKED BY

CROSS REFERENCED BY BEATTIE

BY

Torrens Doc.No.3641-T, Entered on Cert.No.YX-100600, Jan.31,1951 Grantors: Norbert R. Nettleship and Althea White Nettleship,H&W Grantee: <u>State of California</u> Nature of Conveyance: Grant Deed Date of Conveyance: August 26, 1950 Consideration: C.S.B. 2022-2 Granted for: <u>Freeway</u> Description: That portion of the Southwest quarter of Section 21

That portion of the Southwest quarter of Section 21, T. 1 N., R. 17 W., S.B.B. & M., described as follows: Commencing at a point in the south line of said Southwest quarter distant S. 89° 50' 02" E., 1021.93 feet from the Southwest corner of said Southwest

Southwest quarter distant S. 59° 50' 02" E., 1021.93 feet from the Southwest corner of said Southwest quarter; thence N. 10°47' 47" W., a distance of 447.40 feet; thence N. 23° 02' 47"., a distance of 144.87 feet to the True Point of Beginning of this description; thence N. 37°13' 47" W., a distance of 268.84 feet to a point in the southerly line of Ventura Boulevard, formerly California State Highway, 60 feet wide, as described in Document No. 69385 entered on Certificate of Title 2095 on file in the office of the Registrar of Titles of said County, distant N. 60° 14' 18" E., 52.28 feet from the beginning of a curve in said southerly line concave to the North and having a radius of 480 feet; thence at right angles to said southerly line N. 29° 45' 42" W., a distance of 30 feet to the center line of said California State Highway; thence along said center line N. 60°14' 18" E., a distance of 203.06 feet; thence S. 29°45'-42" E., a distance of 260.05 feet; thence S. 58° 10' 42" E., a distance of 106.79 feet; thence N. 51° 09' 18" E., a distance of 278.28 feet; thence S. 26° 23' 30" E., a distance of 206.41 feet; thence S. 57° 10' 47" W., a distance of 15.00 feet; thence N. 18° 29' 04" W., a distance of 58.67 feet; thence S. 57° 31' 26" W., a distance of 568.23 feet to the True Point of Beginning. SUBLECT to easements for bisway purposes upon that portion

SUBJECT to easements for highway purposes upon that portion thereof included within said Ventura Boulevard as granted the State of California by deed (1) recorded in Book 5826 at page 320 of Deeds, in the office of the County Recorder of said County, (2) by deed registered as said Document No. 69385, (3) and by deed registered as Document No. 135232 on Certificate of Title No. E-4816, in the office of said Registrar and (4) upon that portion thereof included within that certain parcel of land

E-104-

Description:

conveyed to said State by deed registered as Document No.2058-E on Certificate of Title No. IM-77436, in the office of said Registrar. Conditions not copied. This conveyance is made for the purposes of a freeway.

Accepted by the State of California, December 29, 1950 #3641-T Copied by Schwartz, April 18, 1951; compared by Hostetler.

PLATTED ON INDEX MAP NO. 60 BY Gesler 9.30.52

PLATTED ON CADASTRAL MAP NO. BY

PLATTED ON ASSESSOR'S BOOK NO. 854 BY

CHECKED BY CROSS REFERENCED BY GARCIA 10-10-52

Torrens Doc.No.1960-T, Entered on Cert.No.YV-100098, Jan.17, 1951 Grantor: State of California Donald E. Meek and Orvallea D. Meek, H&W, as J/Ts Grantee;

Nature of Conveyance: Director's Deed Date of Conveyance: November 22, 1950 C.S. 8877 F. M. 11112 Consideration: Granted for:

> That portion of Lot 27 of the Western Two Thirds of the Rancho San Francisquito, in the County of Los

Angeles, State of California, as shown on map re-corded in Book 42, Pages 93 and 94, of Miscellaneous Records, in the office of the County Recorder of said County, described as follows: Beginning at the intersection of the Southerly line of said Lot 27 and the Southwesterly line of the Southern Pacific Railroad Company's right of way; thence along said Southwesterly line, N. 67° 42' 55" W., a distance of 319.26 feet to the Easterly line of Encinita Avenue. as described in feet to the Easterly line of Encinita Avenue, as described in Document No. 9210-K, entered as a memorial on Certificate of Title No. PI-26059, on file in the office of the Registrar of Titles of said County; thence along said Easterly line, S.2° 25' 35" E., a distance of 167.60 feet to said Southerly line of Lot 27; thence N. 80 °51 '05" E., along said Southerly line of said lot, a distance of 292.05 feet to the point of beginning.

SUBJECT to reservations, restrictions, and easements of record. AND BE IT FURTHER KNOWN: FIRST, the Director of Public Works has heretofore found and determined and does hereby find and determine, that the said lands were acquired for State highway purposes and are no long necessary, and are not now being used for highway uses or purposes; SECOND, that this conveyance is execut-ed pursuant to the authority, vested in the Director of Public Works by law and, in particular, by the Streets and Highways Code. #1960-T Copied by Schwartz, April 18, 1951; compared by Hostetler.

44 BY Danvers 10-24-51 PLATTED ON INDEX MAP NO. PLATTED ON CADASTRAL MAP NO. BY PLATTED ON ASSESSOR'S BOOK NO. 727 BY CHECKED BY CROSS REFERENCED BY Ehnes 6-20-55

Recorded in Book 35822, page 438, Official Records, March 16, 1951 Grantor: Austin A. Wyatt, a widower Grantee: <u>State of California</u> C.S. B-191-11 Nature of Conveyance: Grant Deed Date of Conveyance: January 4, 1951 Consideration: Granted for: Public highway Description: A strip of land 10.00 feet wide, being the northerly 10.00 feet of Lot 10 of Tract No. 10034 as per map recorded in Book 146, pages 51 to 57, of Maps, in the office of the County Recorder of said County. EXCEPTING therefrom the easterly 25.00 feet. Accepted by State of California, January 22, 1951. #3275 Copied by Hostetler, April 18, 1951; compared by McWatters. 36 BY So//ance 1-25-52 PLATTED ON INDEX MAP NO. PLATTED ON CADASTRAL MAP NO. BY 715-2 BY PLATTED ON ASSESSOR'S BOOK NO. CHECKED BY Ehnes CROSS REFERENCED BY 4-29-55 Recorded in Book 35833, page 171, Official Records, March 19, 1951 Grantor: Homer P. Shafer and Myna M. Shafer, husband and wife. Grantee: <u>State of California</u> Nature of Conveyance: Grant Deed 6.5. B-191-11 Date of Conveyance: December 19, 1950 Consideration: Public Highway A strip of land 10.00 feet wide, being the northerly 10.00 feet of the easterly 25.00 feet of Lot 5 of Granted for: Description: Tract No. 10034, as per map recorded in Book 146, pages 51 to 57, of Maps, in the office of the County Recorder of said County. Accepted by the State of California February 14, 1951 #3311 Copied by McWatters April 18, 1951; Compared by Hostetler. 36BY Sollance 1-25-52 PLATTED ON INDEX MAP NO. PLATTED ON CADASTRAL MAP NO. BY 715-L PLATTED ON ASSESSOR'S BOOK NO. BY CHECKED BY CROSS REFERENCED BY Ehnes 4-29-55 Recorded in Book 35833, page 166, Official Records, March 19, 1951 Grantor: Homer P. Shafer and Myna M. Shafer, hus. & wife. Grantee: <u>State of California</u> Nature of Conveyance: Grant Deed Date of Conveyance: December 19, 1950 B- 191-11 C. S. Consideration: Public Highway A strip of land 10.00 feet wide, being the northerly 10.00 feet of the easterly 25.00 feet of Lot 6 of Granted for: Description: Tract No. 10034, as per map recorded in Book 146, pages 51 to 57 of Maps, in the office of the County Recorder of said County. Accepted by the State of California February 14, 1951 #3312 Copied by McWatters April 18, 1951; Compared by Hostetler. PLATTED ON INDEX MAP NO. PLATTED ON CADASTRAL MAP NO. BY 7/5-2-BY E-104 PLATTED ON ASSESSOR'S BOOK NO. CROSS REFERENCED BY EHNES 4-29-55 CHECKED BY

246 Recorded in Book 35833, page 176, Official Records, March 19, 1951 Grantor: James E. Bohler Jr., and Wilma E. Bohler, hus. & Wife. State of California Grantee: Nature of Conveyance: Grant Deed M.M. 133 Date of Conveyance: January 23, 1951 Consideration: Granted for: (Accepted for Public Purposes) Description: Lot 111 of Washington Park, as shown on map recorded in Book 11, Pages 74 and 75, of Maps, in the office of the County Recorder of said County. Accepted by the State of California February 23, 1951 #3313 Copied by McWatters April 18, 1951; Compared by Hostetler. BY DUTCH 3-3-52 PLATTED ON INDEX MAP NO. 41 PLATTED ON CADASTRAL MAP NO. BY PLATTED ON ASSESSOR'S BOOK NO. BY 224 CROSS REFERENCED CHECKED BY BY Ehnes 6-20-55 Recorded in Book 35833, page 181, Official Records, March 19, 1951 Grantor: Anna Race, a married woman, who acquired title as Anna Wulstein, a single woman. Grantee: <u>State of California</u> Nature of Conveyance: Grant Deed MM133 Date of Conveyance: January 5, 1950 Consideration: (Accepted for Public Purposes) Lot 40 of Tract No. 575 as shown on map recorded in Book 16, Page 189 of Maps, in the office of the Granted for: Description: County Recorder of said County. Accepted by the State of California January 22, 1951 #3314 Copied by McWatters April 18, 1951; Compared by Hostetler. 41 BY DUTCH- 3-3-52 PLATTED ON INDEX MAP NO. PLATTED ON CADASTRAL MAP NO. BY 224 PLATTED ON ASSESSOR'S BOOK NO. BY BYW. J. Poggione 12-18-54 CHECKED BY CROSS REFERENCED Recorded in Book 35833, page 186, Official Records, March 19, 1951 Grantor: Judson T. Bertrand and Ruth E. Bertrand, hus. & wife. Grantee: <u>State of California</u> Nature of Conveyance: Grant Deed F.M. 12037-1 Date of Conveyance: December 28, 1950 Consideration: (Accepted for Public Purposes) Lot 4 of Tract No. 7278, as per map recorded in Book 73, at pages 15 and 16, of Maps in the office of the County Recorder of said County. Granted for: Description: EXCEPT the northerly 160 feet thereof lying Easterly of a line parallel with and distant 80 feet Easterly, measured along the northerly line of said lot, from the westerly line of said lot. Accepted by the State of California February 21, 1951 #3315 Copied by McWatters April 18, 1951; Compared by Hostetler. BY DUTCH- 2-20-52 PLATTED ON INDEX MAP NO. 49 PLATTED ON CADASTRAL MAP NO. ΒY PLATTED ON ASSESSOR'S BOOK NO. BY CHECKED BY

CROSS REFERENCED BY Donegan 6-28-51

Recorded in Book 35833, page 193, Official Records, March 19, 1951 Grantor: Pacific Electric Railway Company Grantee: State of California

Nature of Conveyance: Highway Quitclaim Easement Date of Conveyance: May 8, 1950 CSB 1691-1 Consideration:

Granted for: Public Highway

Description:

A rectangular parcel of land situate in theCounty of Los Angeles in Section 19, Township 1 South, Range 11 West, San Bernardino Base and Meridian and being a portion of that certain real property 120 feet wide, described in deed to the Los Angeles Inter-Urban Rail-way Company recorded September 11, 1906 in Book 2669, Page 252 of

Deeds in the office of the Recorder of Los Angeles County; bounded by the following described lines:

Beginning at the point of intersection of the southerly pro-longation of the center line of Rosemead Boulevard, 60 feet wide, (formerly Rosemead Avenue) as shown on map of Tract No. 2277 recorded in Book 31, page 56 of Maps in theOffice of the Recorder of Los Angeles County with a line which is parallel with and 20 feet north-erly, measured at right angles, from the southerly boundary of said real property; thence westerly along said parallel line to a point in a line which is parallel with and distant 110 feet westerly, measured at right angles, from said southerly prolongation of said Rosemead Boulevard; thence northerly along the last mentioned parallel line to a point in a line which is parallel with and distant 20 feet southerly, measured at right angles, from the northerly boundary of said real property; thence easterly along the last mentioned parallel line to a point in a line which is parallel with and distant 110 feet easterly, measured at right angles, from said southerly prolongation of said Rosemead Boulevard; thence southerly along the last mentioned parallel line to said first mentioned parallel line; thence westerly along said first mentioned parallel line to the point of beginning.

CONDITIONS NOT COPIED

SUBJECT TO: all valid and existing contracts, leases, liens, or encumbrances which may affect thesaid property, and the word grant as used herein shall not be construed as a covenant against the existence of any thereof. Accepted by the State of California

#3319 Copied by McWatters April 18, 1951; Compared by Hostetler.

PLATTED ON INDEX MAP NO.

44 BY Sollance 4-30-52

PLATTED ON CADASTRAL MAP NO.

843 PLATTED ON ASSESSOR'S BOOK NO. BY

CHECKED BY

CROSS REFERENCED BY GARCIA 11-5-52

BY

Recorded in Book 35844, page 426, Official Records, March 20, 1951 Grantor: Anna G. Steffes, a single woman. Grantee: <u>State of California</u> Nature of Gonveyance: Grant Deed M.M. 150 Date of Conveyance: January 25, 1951 Consideration: Granted for: Freeway That portion of Lot 10 in Block 2 of the Subdivision of Lots 500, 501, 502, 503 of the Reservoir Lands (commonly known as Woolen Mill Tract) as per map recorded in Book 42, page 409, of Deeds, in the office of the County Recorder of said County, described as follows: Description:

E_104

Beginning at the northeasterly corner of said Lot 10; thence Westerly along the southerly line of Diamond Street, as shown on said map, to the intersection thereof with a line parallel with and distant 40 feet Easterly from the easterly line of the land conveyed distant 40 feet Easterly from the easterly line of the land conveyed to William R. King and wife, by deed recorded in Book 2175, page 358, of Official Records, in the office of said County Recorder; thence Southerly along said parallel line to the southerly line of said Lot 10; thence Easterly along said southerly line of said lot to the southeasterly cornerthereof, being also the northeasterly corner of the land conveyed to John Schwickert, by deed recorded in Book 521, Page 210, of Deeds, in the office of said County Recorder; thence Northerly parallel with the easterly line of Beaudry Avenue (formerly Canal Street) as shown on said map, to the said point of beginning. Together with that part of Diamond Street vacated by Ordinance No. 6618, New Series, approved June 28, 1901, adjoining said property on the Northeast. on the Northeast.

This conveyance is made for the purpose of a freeway and the grantor hereby releases and relinquishes to the grantee any and all abutter's rights, including access rights, appurtemant to grantor's remaining property, in and to said freeway.

Accepted by the State of California February 23, 1951; #3777 Copied by McWatters April 18, 1951; Compared by Hostetler.

PLATTED	ON	INDEX MAP NO.		9	BYSO	llance	2-6-52	
PLATTED	ON	CADASTRAL MAP NO	•		BY			
PLATTED	ON	ASSESSOR'S BOOK	NO.	34	BY			
CHECKED	BY	G	ROSS	REFERENCED	BY	Ehnes 5-18-5		

Torrens Doc. 4381-T, Entered on Cert. YY-100846, Feb. 7, 1951 Grantors; Charles V. Brewer and Helen Brewer, husband wife Grantors; STATE of California Grantee; Nature of Conveyance: Grant Deed . M.B. 41-45 Date of Conveyance: December 19, 1950 Consideration:

Public Highway Granted for:

That portion of Lot 27 of Tract No. 3599, as shown on Description: a map recorded in Book 41, page 45 of Maps, in the office of the County Recorder of said County, described as follows: Beginning at the northeast corner of said Lot 27; thence S. 86 • 59' 30" W., along the north line of said Lot 27, 140.13 feet to the northwesterly corner of said lot; thence S. 0 • 30' 15" E., along the West line of said lot 17.02

feet to a line parallel with and distant 17.00 feet southerly, measured at right angles from said North line of Lot 27; thence along said parallel line N. 86° 59' 30" E., 140.13 feet to the East line of said lot; thence along said East line N. 0° 30' 15" W., 17.02 feet to the point of beginning. Accepted by the State of California, January 23, 1951

#4381-T Copied by Schwartz, April 20, 1951; compared by Hostetler.

44 BY Danvers 10-25-51 PLATTED ON INDEX MAP NO. PLATTED ON CADASTRAL MAP NO. BY PLATTED ON ASSESSOR'S BOOK NO. 99-/ BY CROSS REFERENCED BY CHECKED BY

Ehnes 6-16-55

Torrens Doc. 5213-T, Entered on Cert. YZ-101298, Feb. 15, 1951 Grantors: George D. Spinella, also known as George Dominic Spinella, and Pauline Spinella, husband and wife. Grantee: <u>State of California</u> Nature of Conveyance: Grant Deed Date of Conveyance: November 21, 1950 C.S.B. 442-2 Consideration: Public Highway Granted for: The northerly 20 feet of Lot 10 in Block 1 of Redondo Villa Tract, as per map recorded in Book 10 Description: at Pages 52 and 53, of Maps, in the office of the County Recorder of said County. Conditions not copied Accepted by the State of California, January 8, 1951 #5213-T Copied by Schwartz, April 20, 1951; compared by Hostetler. 25 BY DILLON 1-15-52 PLATTED ON INDEX MAP NO. PLATTED ON CADASTRAL MAP NO. BY PLATTED ON ASSESSOR'S BOOK NO. 144 BY CROSS REFERENCED BY GARCIA 10-20-52 CHECKED BY Torrens Doc.5230-T, Entered on Cert. YZ-101303, Feb. 15, 1951 Grantors: Richard Braun also known as Richard P. Braun and Grantors: Rosella Braun, husband and wife. State of California Grantee: Nature of Conveyance: Grant Deed Date of Conveyance: December 13, 1950 C.S. B-1979 Sheet 2 Consideration Granted for: (<u>Accepted for public purposes</u>) Description: Lot 21 of Tract No. 13031 as shown on map recorded in Book 258, pages 32 to 36, inclusive of Maps, in the office of the County Recorder of said County. Accepted by the State of California, December 29, 1950 #5230-T Copied by Schwartz, April 20, 1951; compared by Hostetler. 30 BY Parsons 1/21/52 PLATTED ON INDEX MAP NO. PLATTED ON CADASTRAL MAP NO. BY PLATTED ON ASSESSOR'S BOOK NO. 894 BY CHECKED BY CROSS REFERENCED BY BEATTIE Torrens Doc. 5233-T, Entered on Cert. YZ-101305, Feb. 15, 1951 Grantors: Robert F. Hulin and Loretta Jane Hulin, husb. and wife. Grantee: <u>State of California</u> Nature of Conveyance: Grant Deed Date of Conveyance: December 14, 1950 Ocde: B-1979 Sheet 2 Consideration: (<u>Accepted for public purposes</u>) Lot 27 of Tract No. 13031 as shown on map recorded in Book 258, pages 32 to 36, inclusive, of Maps, in the office of the County Recorder of said County. Granted for: Description: Accepted by the State of California, December 29, 1950 #5233-T Copied by Schwartz, April 20, 1951; compared by Hostetler. PLATTED ON INDEX MAP NO. BY PLATTED ON CADASTRAL MAP NO. BY PLATTED ON ASSESSOR'S BOOK NO. 894 BY CROSS REFERENCED BY BEATTIE CHECKED BY E-104

Torrens Doc. 5239-T, Entered on Cert. YZ-101309, Feb. 15, 1951 Max Yoken and Ruth F. Yoken, husband and wife Grantors: Grantee: <u>State of California</u> Nature of Conveyance: Grant Deed Date of Conveyance: December 14, 1950 Consideration: (<u>Accepted for Public Purposes</u>) Lot 94 of Tract No. 13031 as shown on map recorded in Book 258, pages 32 to 36, inclusive of Maps, in the office of the County Recorder of said County. Granted for: Description: Accepted by the State of California, December 29, 1950 #5239-T Copied by Schwartz, April 20, 1951; compared by Hostetler. PLATTED ON INDEX MAP NO. BY PLATTED ON CADASTRAL MAP NO. BY PLATTED ON ASSESSOR'S BOOK NO. 894 BY CROSS REFERENCED BY Beatties CHECKED BY Torrens Doc. 5243-T, Entered on Cert. YZ-101311, Feb. 15, 1951 Harold Baugh, also known as Harold V. Baugh, and Grantors: Ethelyn Maxine Baugh, husband and wife. State of California Grantee: Nature of Conveyance: Grant Deed C.S. B-1979 Sheet 2 Date of Conveyance: December 13, 1950 Consideration: Granted for: (<u>Accepted for Public Purposes</u>) Description: Lot 93 of Tract No. 13031 as shown on map recorded in Book 258, pages 32 to 36, inclusive of Maps, in the office of the County Recorder of said County. Accepted by the State of California, December 29, 1950 #5243-T Copied by Schwartz, April 20, 1951; compared by Hostetler. PLATTED ON INDEX MAP NO. BY PLATTED ON CADASTRAL MAP NO. BY PLATTED ON ASSESSOR'S BOOK NO. 824 RY CROSS REFERENCED BY Beatfic CHECKED BY Torrens Doc. 5461-T, Entered on Cert. YZ-101388, Feb. 19, 1951 Iva M. Cosby, a single woman, and Evelyn C. Towne, Grantors: a single woman. State of California Grantee: C.S. B-1979 Sheet 2 Nature of Conveyance: Grant Deed Date of Conveyance: December 13, 1950 Consideration: Granted for: (<u>Accepted for public purposes</u>) Description: Lot 24 of Tract No. 13031 as shown on map recorded in Book 258, pages 32 to 36 inclusive, of Maps, in the office of the County Recorder of said County. Accepted by the State of California, December 29, 1950 #5461-T Copied by Schwartz, April 20, 1951; compared by Hostetler. PLATTED ON INDEX MAP NO. BY PLATTED ON CADASTRAL MAP NO. BY PLATTED ON ASSESSOR'S BOOK NO. 894 BY CROSS REFERENCED BY Beattle CHECKED BY

Torrens Doc. 5236-T, Entered on Cert. YZ-101307, Feb. 15, 1951 Grantors: Richard H. Armstrong and Annie M. Armstrong, Hus.& Wife State of California Grantee: Nature of Conveyance: Grant Deed C.S. B-1979 Sheet 2 Date of Conveyance: December 14, 1950 Consideration: \$10.00 Granted for: Lot 139, Tract 12494 as per map recorded in Book 260, Pages 18 to 22 incl. of Maps Records in the office Description: of the County Recorder of said County. Accepted by the State of California, January 2, 1951. #5236-T Copied by Schwartz, April 20, 1951; compared Hostetler PLATTED ON INDEX MAP NO. BY PLATTED ON CADASTRAL MAP NO. BY PLATTED ON ASSESSOR'S BOOK NO. 894 By CHECKED BY CROSS REFERENCED BY BEATTIE

Recorded in Book 35844, page 429, Official Records, March 20, 1951 Grantor: Los Angeles Investment Company Grantee: <u>State of California</u> Nature of Conveyance: Grant Deed Date of Conveyance: February 20, 1951 Consideration: Granted for: <u>Public Highway</u> Description: That portion of Fractional Section 20, in T.2.S.,

That portion of Fractional Section 20, in T.2.S., R. 14.W., S.B.M., according to the official plat of the survey of said land on file in the Bureau of Land Management and that portion of the Rancho Aguaje de la Centinella, described as follows:

Beginning at the intersection of the center line of La Tijeja Blvd. 100 feet wide as described in deed to the City of Los Angeles, recorded in Book 12297, page 240 of Official Records of said County, with the center line of Centinela Avenue, 60 feet wide, as described in deed to the County of Los Angeles, recorded in Book 3149, page 160 of said Official Records; thence along said last mentioned center line in a general Westerly direction through the various courses, curves and distances therein to the westerly terminus of that certain curve described in said deed as being concave Northeasterly and having a radius of 500 feet and an arc length of 221.444 feet; thence along the radial line through the westerly terminus of said curve, N. 29029'55" E., 30.00 feet to the northerly line of said Centinela Avenue; thence N. 2930'40" E., 33.63 feet to a 950-foot radius curve concave northerly; thence along said curve Easterly from a tangent which bears S. 66°09'26" E., through an angle of 8°26'37", an arc distance of 140.00 feet; thence N. 58°42'39" E., a distance of 23.56 feet to a 933-foot radius curve, concave Northerly; thence Easterly along said curve from a tangent bearing S. 75°35'36" E., through an angle of 3°41' 04", an arc distance of 60.00 feet; thence S. 33°34'53" E., 23.56 feet to said 950-foot radius curve; thence Hasterly thereon, from a tangent bearing S. 80°16'13" E., through an angle of 5°36'22" an arc distance of 92.95 feet to the point of tangency thereof with a line parallel with and distant 50.00 feet Northerly, measured at right angles, from said center line of Centinela Avenue; thence N. 49°07'25" E., a distance of 24.04 feet to a line parallel with and distant 67.00 feet Northerly, measured at right angles, from said center line of Centinela Avenue; thence along said paralel line, S. 85°52'35" E., 60.00 feet; thence S. 40°52'35" E., a

distance of 24.04 feet to said first mentioned parallel line; thence along said parallel line (continued next page)

S.85°52'35" E., 661.73 feet to the point of tangency thereof with a 950-foot radius curve concave Northerly; thence along said curve Easterly through an angle of 19°34'00", an arc distance of 324.43 feet to the point of tangency thereof with a line parallel with and distant 50.00 feet Northerly, measured at right angles, from the center line of said Centinela Avenue; thence along said parallel line, N. 74°33'25" E., 384.77 feet; thence N. 29°33'25" E., 24.04 feet to a line parallel with and distant 67.00 feet Northerly, measured at right angles, from the center line of said Centinela Avenue; thence along said parallel line, N. 74°33'25" E., 60.00 ft. thence S. 60°26'35" E., 24.04 feet to said next to last mentioned parallel line; thence along the same, N. 74°33'25" E., 167.90 feet to the point of tangency thereof with a 1050-foot radius curve concave Southerly; thence Easterly along said curve, through an angle of 11°51'55", an arc distance of 217.44 feet to the point of tangency thereof with a line parallel line, N. 86°25'20" E., 1515.79 feet; thence Along said parallel line, N. 86°25'20" E., 1515.79 feet; thence Along said parallel line, N. 86°25'20" E., 1515.79 feet; thence N. 63°41'57" E., 65.24 feet to the northwesterly line of said La Tijera Blvd.; thence Easterly in a direct line to a point in the southeasterly line of said La Tijera Blvd., distant along said southeasterly line, N. 42°37'35" E., 75.66 feet from the intersection thereof with the northerly line of said Centinela Avenue; thence along said southeasterly line and its Southwesterly prolongation S. 42°37'35" W., to said center line of Centinela Avenue; thence along said center line of Centinela Avenue.

Westerly to said point of beginning. The grantor understands that the present intention of the grantee is to construct and maintain a public highway on the land herein conveyed.

CONDITIONS NOT COPIED.

Accepted by the State of California March 12, 1951 #3778 Copied by McWatters April 24, 1951; Compared by Hostetler.

PLATTED ON INDEX MAP NO.

24 BY Parsons 3/10/52

BY

BY

PLATTED ON CADASTRAL MAP NO.

PLATTED ON ASSESSOR'S BOOK NO.

CHECKED BY

BY Garcia 3-6-53

C. S. 7103

Recorded in Book 35861, page 241, Official Records, March 22, 1951 Grantor: City of Monrovia Grantee: <u>State of California</u>

332

CROSS REFERENCED

Nature of Conveyance: Quitclaim Deed Date of Conveyance: November 20, 1950 Consideration:

Granted for: <u>Public Highway</u> Description: The easterly 32 feet of the westerly 57 feet of that portion of Lot 10 in Section 25, T. 1 N., R. 11 W., in the Subdivision of Rancho Azusa de Durate as shown on map recorded in Book 6, pages 80 to 82, inclusive, of Miscellaneous Records, in the office of the Recorder of said County, lying South of the south line of the right of way of the Southern Pacific Railroad, 60 feet wide, as described in deed to the Southern Pacifid Railroad Company recorded in Book 1069, Page 211, of Deeds, in the office of said Recorder. EXCEPTING therefrom that portion thereof included within

Huntington Drive. Accepted by the State of California December 27, 1950 #1287 Copied by McWatters April 24, 1951; Compared by Hostetler.

PLATTED ON	INDEX MAP NO.	BY
PLATTED ON	CADASTRAL MAP NO.	BY
PLATTED ON	ASSESSOR'S BOOK NO. 169-2	BY
CHECKED BY	CROSS REFERENCED	EY Ehnes 6-20-55

Entered in Judgment Book 2249, page 88, March 15, 1951 Recorded in Book 35863, page 310, Official Records, March 22, 1951 THE PEOPLE OF THE STATE OF CALIFORNIA, acting by and through the Department of No. 572645 Public Works, (Parcel 2) Plaintiff, VS.

FINAL ORDER OF CONDEMNATION PACIFIC ELECTRIC LAND COMPANY, et al., F.M. 12013-1 Defendants. M.M. 145 M. 20022

NOW, THEREFORE, IT IS HERBY ORDERED, ADJUDGED AND DECREED that the following described parcel of real property be, and it is, hereby condemned in fee to become the property of plaintiff for the uses and purposes set forth in said complaint, to wit, for highway purposes, the said real property being situate in the County of Los Angeles, State of California, and more particularly described as follows:

<u>Parcel 2:</u> A fee simple estate for highway purposes in and to that portion of the City Lands of Los Angeles, in the City of Los Angeles, County of Los Angeles, as per map recorded in Book 2, pages 504 and 505 of Miscellaneous Records in the office of the County Recor-

der of said County described as follows: Beginning at the intersection of the southerly line of Sunset Boulevard with the northeasterly line of Hill Street as established by Ordinance No. 12649, New Series of the City of Los Angeles; thence easterly along said line of Sunset Boulevard, 91.80 feet, more or less, to thenorthwest corner of the Lot conveyed by Harry Chandler and C. P. Freeby to Silas J. Britton, by deed recorded in Book 1936, page 69, of deeds; thence along the northwesterly line of said Britton lot, South 33°54'45" West to the said northeasterly line ofHill Street; thence westerly along said northeast line of Hill Street to its intersection with the angle in the said northeasterly line of Hill Street; thence northerly, continuing along said line of Hill Street, 33.62 feet, more or less, to the point of beginning. Containing 2176 square feet. CONDITIONS NOT COPIED

MITONEV POV

Dated: March 14, 1951

()

		W. TURNEL FUX	
		Judge of the Superior Court	
	#2084 Copied by McWatters April	24, 1951; Compared by Hostetler.	J
	PLATTED ON INDEX MAP NO.	9 BY Sollance 2-6-52	
	PLATTED ON CADASTRAL MAP NO.	BY	
	PLATTED ON ASSESSOR'S BOOK NO.	€ BY	
•	CHECKED BY' CROSS REFE	CRENCED BY Ehnes 5-4-55	

Recorded in Book 35863, page 320, Official Records, March 22, 1951 Entered in Judgment Book 2249, page 91, March 15, 1951 THE PEOPLE OF THE STATE OF CALIFORNIA, acting by and through the Department of Public Works, Vs. JOE MORALES, et al. Defendants.

NOW, THEREFORE, IT IS HEREBY ORDERED, ADJUDGED AND DECREED that the following described parcel of real property be, and it is hereby, condemned in fee to become the property of plaintiff for the use and purpose set forth in said complaint, to wit, for State Highway purposes, the said real property being situate in the County of Los Angeles, State of California, and more particularly described as follows:

F.M. 11102

Parcel 9 (portion of) The westerly 52 feet of the North 82.5 feet of the South 330 feet of Lot 89 of Tract No. 621, in the County of Los Angeles, as per map recorded in Book 15, pages 182 and 183, of Maps, in the office of the Recorder of said County. EXCEPTING therefrom the northerly 40 feet thereof.

CONDITIONS NOT COPIED.

DATED: March 14, 1951

	W. TURNEY FOX
#2085 Copied by McWatters April	Judge of the Superior Gourt 24, 1951; Compared by Hostetler.
PLATTED ON INDEX MAP NO.	37 BY OUTCH- 1-16-52
PLATTED ON CADASTRAL MAP NO.	BY
PLATTED ON ASSESSOR'S EOOK NO.	SIS BY
CHECKED BY CROSS	REFERENCED BY R. GARCIA 8-8-52

Recorded in Book 35867, page 302, Official Records, March 22, 1951 Grantor: Albert S. Haneman, and Vera I. Haneman, Hus. & Wife. Grantee: <u>State of California</u> Nature of Conveyance: Grant Deed Date of Conveyance: December 4, 1950 CSB. 442-2 Consideration:

Granted for: <u>Public Highway</u> Description: The southerly 20 feet of Lots 13, 14, 15 and 16 in Block 110 of Redondo Villa Tract "B", as per map recorded in Book 11 at Pages 110 and 111 of Maps, in the office of the County Recorder of said County.

the County Recorder of said County. The Undersigned hereby grants to the State of California the privilege and right to construct and maintain embankment slopes on the land of the undersigned, beyond the limits of the above described portions of Lots 13, 14, 15 and 16, not to exceed a distance of 5 feet Northerly of the northerly line of said portions of Lots 13, 14, 15 and 16. "The grantor understands that the present intention of the

'The grantor understands that the present intention of the grantee is to construct and maintain a public highway on the lands hereby conveyed in fee and the grantor, for himself, his successors and assigns, hereby waives any claims for any and all damages to grantor's remaining property contiguous to the property hereby conveyed. Accepted by the State of California January 24, 1951

#3195 Copied by McWatters April 24, 1951; Compared by Hostetler.

PLATTED ON INDEX MAP NO.25BYDILON 1-15-52PLATTED ON CADASTRAL MAP NO.BYPLATTED ON ASSESSOR'S BOOK NO.143-1BYCHECKED BYCROSS REFERENCEDBYGARCIA 10-16-52

Recorded in Book 35867, page 322, Official Records, March 22, 1951 Grantor: Madge Ball Salyer, an unmarried woman as her separate property and W. F. Ball, Jr., a married man as his separate property. Grantee: State of California

Nature of Conveyance: Grant Deed

Date of Conveyance: February 10, 1951 C.S.B-1666-2 Consideration: Granted for: Freeway

Description: That portion of Lots 1, 2 and 3 in Block K of Tract No. 212 as shown on map recorded in Book 14, pages 54 and 55, of Maps, in the office of the County Recorder of said County described as follows:

Beginning at the most westerly corner of said Lot 1; thence along the northwesterly line of said Block K, N. 52°53'47" E., 772.58 feet; thence S. 37°06'13" E., 50.00 feet to a line parallel with and distant 50.00 feet, Southeasterly, from said Northwesterly line of said Block K; thence along said parallel line, S. 52°53'47" W., 429.90 feet; thence S. 37°08'43" E., 130.43 feet to a tangent curve concave Westerly and having a radius of 188.00 feet; thence Southerly along said curve through an angle of 77°00'35", an arc distance of 252.70 feet; thence tangent to last described curve, S. 39°51'52" W., 88.23 feet to a tangent curve concave Easterly, and having a radius of 110.00 feet; thence Southerly along said curve, through an angle of 81°29'53", an arc distance of 156.47 feet; thence tangent to last described curve, S. 41°38'01" E., to the southeasterly line of Lot 1; thence Southwesterly along said southeasterly line to the most southerly corner of said Lot 1; thence Northwesterly along the southwesterly line of said Lot 1, to said point of beginning.

This conveyance is made for the purpose of a freeway. SUBJECT TO an easement over the northwesterly 30.00 feet of that portion of said Block K as described in Final Decree of Condemnation in Superior Court of the State of California Case No. 530977, in and for the County of Los Angeles, a certified copy thereof being recorded September 16, 1948 as Instrument No. 1731, in the office of said Recorder.

Accepted by the State of California February 28, 1951 #3196 Copied by McWatters April 24, 1951; Compared by Hostetler.

PLATTED ON INDEX MAP NO.36 BY Sollance 1-25-52PLATTED ON CADASTRAL MAP NO.BYPLATTED ON ASSESSOR'S BOOK NO.4 2 2 - 4PLATTED ON ASSESSOR'S BOOK NO.4 2 2 - 4CHECKED BYCROSS REFERENCEDBY9-10-52

Recorded in Book 35867, page 307, Official Records, March 22, 1951 Grantor: Charles G. Phelan, also known as Chas. G. Phelan, and Ruth D. Phelan, husband and wife. Grantee: State of California Nature of Conveyance: Grant Deed M.M. 157 Date of Conveyance: February 9, 1951 Consideration: (Accepted for Public Purposes) Lot 7 in Block 4 of the Sentous Tract, as per map re-Granted for: Description: corded in Book 12, page 24, of Miscellaneous Records, in the office of the County Recorder of said County. Accepted by the State of California February 27, 1951 #3197 Copied by McWatters April 24, 1951; Compared by Hostetler. ·9 BY 50//ance 2-6-52 PLATTED ON INDEX MAP NO. PLATTED ON CADASTRAL MAP NO. BY PLATTED ON ASSESSOR'S BOOK NO. 30 BY CHECKED BY CROSS REFERENCED BY Ehnes 5-4-55 Recorded in Book 35867, page 309, Official Records, March 22, 1951 Grantor: Edward W. Greenfield, also known as Edward Walter Green-Grantor: Field, and Mattie Elizabeth Greenfield, husband and wife. Grantee: <u>State of California</u> Nature of Conveyance: Grant Deed Date of Conveyance: January 29, 1951 M.M. 157 Consideration: Granted for: (Accepted for Public Purposes) Description: Lot 15 in Block 6 of the City Centre Tract, as per map recorded in Book 13, page 11, of Miscellaneous Records, in the office of the County Recorder of said County. Accepted by the State of California February 28, 1951 #3198 Copied by McWatters April 24, 1951; Compared by Hostetler. 9 BY So//ance 2-6-52 PLATTED ON INDEX MAP NO. PLATTED ON CADASTRAL MAP NO. BY PLATTED ON ASSESSOR'S BOOK NO. BY 30 CHECKED BY CROSS REFERENCED BY Ehnes 5-3-55 Recorded in Book 35867, page 314, Official Records, March 22, 1951 Grantor: Peter Mikaliunas, and Anna Mikaliunas, hus. & wife. Grantee: <u>State of California</u> Nature of Conveyace: Grant Deed Date of Conveynce: February 8, 1951 M.M. 139 Consideration: Public Highway <u>PARCEL 1:</u> That portion of the S.E. 1/4 of the N.W. 1/4 of Section 14, T. 5 N., R.11 W., S.^{B.B}. & M., accor-ding to the official plat of the survey of said land on file in the Bureau of Land Management, included with-in a strip of land, 100.00 feet wide, lying 50.00 feet Granted for: Description: on each side of the following described center line: Beginning at thepoint of intersection of the west line of said Section 14, with the center line of Fort Tejon Road, 40 feet wide, as declared a public highway and dedicated to the use of the public by the Board of Supervisors of said County by Resoulution filed in

Road Book 17, pages 286, at seq., said point being distant S. 0°45' 35" W., 1103.78 feet from a 2-inch iron pipe set at the northwest corner of said Section 14; thence along said center line, S. 29°02' 40" E., 350.24 feet and S. 28°40'50" E., 189.48 feet to the point of tangency thereof with a curve concave northeasterly, having a radius of 1800 feet; thence leaving said center line of Fort Tejon Road, Southeasterly along said curve through an angle of 55°13'35", an arc distance of 1734.99 feet; thence tangent to said curve, S. 83°54'25" E., 222.00 feet to the center line of said Fort Tejon Road; thence along said center line, S. 83°54'25" E., 391.00 feet; thence S. 83° 42'25" E. 399.00 feet to a 3/4 inch pipe set at the southeast corner of said N.W. 1/4 of Section 14.

EXCEPTING therefrom that portion included within that certain parcel of land described in deed to Ervin A. Falk, et ux, recorded in Book 22353, page 143 of Official Records of said County.

ALSO EXCEPTING therefrom those portions granted to the County of Los Angeles by deeds recorded in ^Book 1084 Page 218 and in Book 2560 Page 31 both of Deeds in the Records of said County.

That portion of said S.E. 1/4 of the N.W. 1/4 of PARCEL 2: Section 14, described as follows:

Beginning at the point of intersection of the southerly line of the 100-foot strip of land described in Parcel 1 hereinabove, with the north lim of that 25-foot strip of land described in deed to the County of Los Angeles, Recorded in said Book 1084, page 218 of Deeds; thence Westerly along said North line of 25-foot strip of land, 130.00 feet; thence Northwesterly in a direct line to a point on said southerly line of 100-foot strip of land, said point being N. 83°54'25" W., 165.00 feet from the point of beginning; thence S. 83° 83°54'25" W., 165.00 feet from the point of beginning; 54'25" E., 165.00 feet to the said point of beginning. Accepted by the State of California February 27, 1951 #3199 Copied by McWatters April 24, 1951; Compared by Hostetler.

PLATTED	ON	INDEX MAP NO.			65	BY /	PARSON'S 3/21/5	ک
PLATTED	ON	CADASTRAL MAP NO	0.			BY		
PLATTED	ON	ASSESSOR'S BOOK	NO.	· 126		BY		
CHECKED	BY	C	CROSS	REFERENCE	D		Ehnes 6-20 ⁻¹ 55	

Recorded in Book 35867, page 311, Official Records, March 22, 1951 Charles W. Moore, also known as Chas. W. Moore, and Sarah Grantor: J. Moore, husband and wife. State of California

Grantee:

Grant Deed Nature of Conveyance:

Date of Conveyance: February 6, 1951 CSB 2037-2

Consideration:

(Accepted for Public Purposes) Granted for:

Lot 35 and the northerly half of Lot 34, both of the Pomona Land and Water Company's Resubdivision of Block "H" of the Palomares Tract, as per map recorded in Book Description: 28, at page 22, of Miscellaneous Records in the County Recorder of said County.

Accepted by the State of California February 28, 1951 #3200 Copied by McWatters April 24, 1951; Compared by Hostetler. BY DUTCH 2-20-52 49 PLATTED ON INDEX MAP NO. BY PLATTED ON CADASTRAL MAP NO. 340-1 BY PLATTED ON ASSESSOR'S BOOK NO. CROSS REFERENCED BY GARCIA 12-5-52 CHECKED BY

Recorded in Book 35868, page 11, Official Rec Grantor: Edward M. Wilson and Jeannie L. Wils Grantee: <u>State of California</u> Nature of Conveyance: Grant Deed Date of Conveyance: January 30, 1951 Consideration: Lot 25 of the Kenoak Tract, as Book 13 at page 2 of Maps, in County Recorder of said County Accepted by the State of California February 2 #3201 Copied by McWatters April 24, 1951; Comp	son, hus. & wife. s per map recorded in the office of the V. 21, 1951
PLATTED ON INDEX MAP NO. 49	BY DUTCH- 2-20-52
PLATTED ON CADASTRAL MAP NO.	BY
PLATTED ON ASSESSOR'S BOOK NO. 340-1	BY
CHECKED BY CROSS REFERENCED	BY Donegan 6-28-51
Recorded in Book 35868, page 2, Official Recorder Grantor: John James McShane and Loretta Eliza Grantee: <u>State of California</u> Nature of Conveyance: Grant Deed Date of Conveyance: January 12, 1951 Gonsideration: Tranted for: <u>Freeway</u> Description: That portion of Lot 139 of Tract recorded in Book 63 at Page 77, of the County Recorder of said (follows: Beginning at a point on the westerly line of s 0°25'05" W., 33.00 feet from the southwesterly thence along said westerly line, S. 0°25'05" F parallel with and distant 32.00 feet Northerly angles, from the southerly line of said lot; 11el line, N. 89°11'40" E., 49.50 feet to a po line of said lot; thence along said easterly 1 4.08 feet; thence S . 84°35'40" W., 3.77 feet 4 concave Northerly and having a radius of 1174. erly along said curve, through an angle of 2°1 ce of 45.87 feet to the said point of beginnin This conveyance is made for the purpose adjacent outer highway. Conditions not copied. Adcepted by the State of California February 2 #3202 Copied by McWatters April 24, 1951; Comp	abeth McShane, hus. & W. S.B-1690-2 t No. 6129, as per map of Maps, in the office County, described as said lot, distant N. y corner of said lot; E., 1.00 foot to a line y, measured at right thence along said para- bint on the easterly line, N. 0°25'05" W., to a tangent curve, c 00 feet; thence West- 14'19", an arc distan- ng. e of a freeway and 27, 1951
PLATTED ON INDEX MAP NO. 8	BY DILLON 2.15-52
PLATTED ON CADASTRAL MAP NO.	BY
PLATTED ON ASSESSOR'S BOOK NO. 499-2	BY
CHECKED BY CROSS REFERENCED	BY G.E. REID 10-29-51
	•••

Recorded in Book 35868, page 6, Official Records, March 22, 1951 Cecil S. Blinn, a married man and Joseph W. Aidlin, a Grantor: married man.

Grantee: State of California

Nature of Conveyance: Quitclaim Deed

Date of Conveyance: March 14, 1951 Consideration:

F.M. 12401-1

Public Highway Granted for: eseription:

That portion of Lot 7 and of the southwest quarter of the Southeast quarter of Section 4, T.3 N., R. 16 W., S.B.B. & M., according to the official Plat of the sur-vey of said land on file in theBureau of Land Management included within the following described parcels of land;

included within the following described parcels of land; <u>PARCEL 1:</u> Beginning at thepoint of intersection of the south line of said Section 4 with the southwesterly line of that certain par-cel of land conveyed to the State of California by deed recorded in Book 8172, page 187, of Official Records, in the office of the County Recorder of said County, distant S. 89°45'34" E., 1647.57 feet from a 2" x 2" stake marking the south quarter corner of said Section 4; thence along said south line, N. 89°45'34" W., 146.19 feet; thence N. 57°34'35" E., 100.54 feet to a point on a curve, concave Westerly, having a radius of 2917.00 feet; thence Northerly along said curve from a tangent bearing N. 25°34'56" W., through an angle of 2°15'14", an arc distance of 114.75 feet; thence tangent to said curve, N. 27° 50'10" W., 787.11 feet; thence N. 44°58'21" W., 125.57 feet; thence N. 7°31'54" W., 106.63 feet to a line parallel with and distant 63.00 feet Southwesterly, measured at right angles, from the southwesterly line of said parcel so conveyed to said State; thence along said para-llel line, N. 27°50'10" W., 309.04 feet to the north line of said southwest quarter of the southeast quarter; thence along said north southwest quarter of the southeast quarter; thence along said north line, N. 89°27'50" E., 70.90 feet to said last mentioned southwesterly line; thence Southeasterly along the southwesterly line of the parcel of land so conveyed to said State, to the said point of beginning.

pf land so conveyed to said State, to the said point of beginning. <u>PARCEL 2</u>: Beginning at a point on that certain course herein-above described as having a bearing of N. 27°50'10" W., and a length of 309.04 feet, distant N. 27°50'10" W. 2.00 feet from the southeast-erly terminus thereof; thence S. 62°09'50" W., 8.01 feet to the point of tangency of this course with a curve, concave Northeasterly, having a radius of 66.00 feet; thence Northwesterly along said curve, through an angle of 105°00'00", an arc distance of 120.95 feet; thence tan-gent to said curve, N. 12°50'10" W., 133.02 feet to the point of tan-gency of this course with a curve, concave Westerly, having a radius of 274.00 feet; thence Northerly along said curve, through an angle of 15°00'00", an arc distance of 71.73 feet to the point of tangency thereof with a line parallel with and distant 91.00 feet Southwesterly thereof with a line parallel with and distant 91.00 feet Southwesterly measured at right angles, from said last mentioned southwesterly line, thence along said parallel line, N. 27°50'10" W., 39.00 feet to the north line of said southwestequarter of the southeast quarter; thence along said north line, N. 89°27'50" E., 31.51 feet to said southwesterly line; thence along said southwesterly line, S. 27°50'10" E., 307.04 feet to the point of beginning.

PARCEL 3: Beginning at the point of intersection of said south line of Section 4 with the northeasterly line of said certain parcel of land conveyed to the State of California, distant S. 89°45'34" E., 1753.16 feet from a 2" x 2" stake marking the south quarter corner of said Section 4; thence along said south line, S. 89°45'34" E., 37.94 feet to a point on a curve, concave Westerly, having a radius of 3080.00 feet; thence Northerly along said curve, from a tangent bearing N. 23°15'14" W., through an angle of 4°34'55", an arc distance of 246.32 feet to the point of tangency thereof with the Southeasterly prolonga-tion of that certain course in the northeasterly line of said parcel of land so conveyed to said State described as having a bearing of S. 27°50' E., and a length of 960.63 feet; thence along said prolonged

N.27°50'10" W., 284.00 feet to the southeasterly terminus of said course; thence Southeasterly along said northeasterly line to said point of beginning.

PARCEL 4: Beginning at a point on said northeasterly line of that certain parcel of land conveyed to the State of California, distant thereon, N. 27°50'10" W., 736.18 feet from the northwesterly terminus of that certain course hereinabove described in Parcel 3 as having a length of 284.00 feet; thence N. 40°21'45" E., 53.85 feet; thence N. 27°50'10" W., 20.00 feet; thence S. 83°57'55" W., 53.85 feet to said northeasterly line; thence along said northeasterly line, S. 27°50'10" E., 60.00 feet to said point of beginning.

This quitclaim deed is made for the purpeses of a freeway, and the undersigned hereby release and relinquish to the grantee any all abutter's rights of access, appurtenant to the remaining property in which the undersigned have some right, title or interest, in and to said freeway, over and across those pertain courses described in (a) Parcel 1 above as having lengths of 114.75 feet, 787.11 feet, 125.57 feet, 106.63 feet, the southeasterly 2.00 feet of the course described as having a length of 309.04 feet and the northeasterly 50.27 feet of the course described as having a lengths of 246.32 feet and 284.00 feet, in (b) Parcel 3 above as having lengths of 53.85 feet; and also over and across those portions of the northeasterly line of said parcel of land conveyed to the State of California by said deed, extending Northwesterly from the most northerly corner of Parcel 3 above to the most southerly terminus of that certain course described in said Parcel 4 as having a bearing of S. 83°57'55" W., to the north line of the southwest quarter of the southeast quarter of said Section 4.

CONDITIONS NOT COPIED. Accepted by the State of California March 16, 1951 #3203 Copied by McWatters April 25, 1951; Compared by Hostetler.

-PLATTED ON INDEX MAP NO.	BY	
PLATTED ON CADASTRAL MAP NO.	BY	
PLATTED ON ASSESSOR'S BOOK NO. 104	BY	
CHECKED BY CROSS REFERENCED	BY Ehnes 6-20-55	

Recorded in Book 35857, Page 163, Official Records, Mar. 21, 1951 Grantors: Mary E. Gates and D.S.DeVan, surviving Trustees, under Declaration of Trust, recorded February 16, 1945, in Book 21674, page 250 of Official Records, in the office of the County Recorder of Los Angeles County, State of California.

Grantee: <u>State of California</u> Nature of Conveyance: Grant Deed Date of Conveyance: December 19, 1950 Consideration: Granted for: <u>Highway</u> Description: A strip of land 10.00 fee

Highway
 A strip of land 10.00 feet wide, being the northerly 10.00 feet of Lot 7 and the northerly 10.00 feet of the easterly 25.00 feet of Lot 8 of Tract No. 10034, as per map recorded in Book 146, pages 51 to 57 of Maps, in the office of the County Recorder of said

C. 5.

8-191-11

County. Accepted by the State of California, February 21, 1951 #3323 Copied by Schwartz, April 26, 1951; compared by Hostetler. PLATTED ON INDEX MAP NO.

36 BY Sollance 1-25-52

PLATTED ON CADASTRAL MAP NO.

PLATTED ON ASSESSOR'S BOOK NO. 715-2 BY

CHECKED BY CROSS REFERENCED BY Fhnes

Ennes 4-29-55

FM-116 - ---

C.S.B-1666-2

BY

Recorded in Book 35856, Page 436, Official Records, Mar. 21, 1951 Grantors: John C. Campbell and Heln Story Campbell, h/w, and

John Colin Campbell, a single man Grantee: <u>State of California</u> Nature of Conveyance: Grant Deed Date of Conveyance: December 1, 1950 Consideration: Granted for: <u>Freeway</u>

Description: Those portions of the Rancho Santa Gertrudes, as shown on map recorded in Book 1, page 156, et seq., of Patents, in the office of the County Recorder of said County, described as follows: Beginning at the northwesterly corner of Tract No. 16032, as shown on map recorded in Book 354, Pages 19 and 20, of Maps, in the office of the northwesterly corner; thence along the westerly prolongation of the northerly line of said Tract, S. 69° 30' 13" W., 160.90 feet to a line parallel with and distant Westerly, 160.00 feet; thence along said parallel line, N. 14° 26' 50" W., 305.00 feet; thence s. 75° 33' 10" W., 16.92 feet; thence N. 16° 41' 37" W., to the southeasterly line of the parcel of land conveyed in the deed from Abel Stearns to John Sex, recorded in Book 13, page 161, of Deeds, in the office of the County Recorder of said County; thence Northeasterly, along said southeasterly line to its intersection with a line having a bearing of N. 11° 17' 26" W., and passing through said northwesterly corner of Tract No. 16032; thence along said last described line, S. 11° 17' 26" E., to said point of beginning. EXCEPTING THEREFROM, that portion thereof, lying with-in Bangle Road. Conditions not copied.

This conveyance is made for the purposes of a freeway. Accepted by State of California, January 18, 1951 #3324 Copied by Schwartz, April 26, 1951; compared by Hostetler.

PLATTED ON INDEX MAP NO.

36 BY Sollance 1-25-52

PLATTED ON CADASTRAL MAP NO BY PLATTED ON ASSESSOR'S BOOK NO. 350-4 BY

CHECKED BY

CROSS REFERENCED BY RUNCO 11-14-51

Recorded in Book 35856, Page 446, Official Records, Mar. 21, 1951 Grantor: Alta San Rafael Company. Grantee: State of California Nature of Conveyance: Grant Deed *M.M. 189* Date of Conveyance: December 1, 1950 Consideration: Granted for: <u>Freeway</u> Description: All of Lot 16 of Tract No. 8601 as shown on map recorded in Book 116, Pages 43 and 44 of Maps, in the office of the County Recorder of said County, and that portion of Lot 17 of said Tract, described as follows: Beginning at the intersection of that

261

37.02 Leet Northeasterly along said certain course from the south-westerly terminus thereof; thence along the boundary lines of said Lot 17, (1) S. 25° 38' 02" W., 39.62 feet, (2) Westerly along a curve, concave Northerly, having a radius of 30.00 feet, an arc distance of 56.53 feet, (3) N. 46° 24' 28" W., 26.53 feet to the above mentioned curve having a radius of 3948.00 feet; thence Easterly along said curve from a tangent bearing N. 73° 20' 48" E. through an angle of 1° 16' 41", an arc distance of 88.07 feet to the point of beginning. This conveyance is made for the purposed of a free. 39.62 feet Northeasterly along said certain course from the south-This conveyance is made for the purposes of a freeway. Conditions not copied. Accepted by State of California, February 26, 1951 #3325 Copied by Schwartz, April 26, 1951; compared by Hostetler BY DILLON 2-15-52 8 PLATTED ON INDEX MAP NO. PLATTED ON CADASTRAL MAP NO. BY 52 PLATTED ON ASSESSOR'S BOOK NO. BΥ CHECKED BY CROSS REFERENCED BY L.J.E. 6-21-55 Recorded in Book 35856, Page 246, Official Records, Mar. 21, 1951 Grantor: Anna Center, a widow Grantee: <u>State of California</u> Nature of Conveyance: Grant Deed Date of Conveyance: January 26, 1951 C.S.B-1690-3 Consideration: Granted for: Freeway That portion of Lot 98 of Tract No. 7022, as per map recorded in Book 75 at Page 87 of Maps, in the of-fice of the County Recorder of said County, describ-ed as follows: Beginning at a point on the norther-Description: ly line of said lot, distant thereon 45 feet Westerly from the northeasterly corner of said lot; thence Easterly along said northerly line, 45 feet to said northeasterly corner; thence Southerly along the easterly line of said lot, a distance of 98 feet; thence Northwesterly, in a direct line to the said point of beginning. This conveyance is made for the purposes of a freeway. Conditions not copied. Accepted by State of California, February 20, 1951 #3326 Copied by Schwartz, April 26, 1951; compared by Hostetler 44 BY Danvers 10-25-51 PLATTED ON INDEX MAP NO. 11 PLATTED ON CADASTRAL MAP NO. BY PLATTED ON ASSESSOR'S BOOK NO. 450-3 BY CHECKED BY CROSS REFERENCED BY G.E. REID 10.24.51

certain course in the southeasterly line of said Lot 17, shown on said map of Tract No. Soul, as having a bearing of $S.25^{\circ} 35' 30''$ W., and a length of 120.07 feet, with a curve concave to the North having a radius of 3948.00 feet, said intersection being distant

Recorded in Book 35856, Page 212, Official Records, Mar. 21, 1951 Charles W. Sears and Laverne V. Sears, h/w Grantors: <u>State of California</u> Grantee: Nature of Conveyance: Grant Deed Date of Conveyance: January 17, 1951 CS 333-1 Consideration: Granted for: Highway That portion of Lot 2 in Section 25, T. 1 N., R. 11 Description:

W., of the Subdivision of the Rancho Azusa de Duarte, as shown on map recorded in Book 6, Pages 80 to 82 inclusive, of Miscellaneous Records in the office of the Recorder of said County, described as follows:

Beginning at the intersection of the southerly line of Wildrose Avenue, 40 feet wide with the easterly line of Mountain Avenue 82 feet wide, said intersection being the northeast corner of that certain parcel of land conveyed to the City of Monrovia, described in deed recorded in Book 30493, Page 291 of Official Records in the office of said Recorder; thence along said souther-ly line, N. 89 ° 28' 00" E., 16.00 feet; thence S. 0° 32' 00" E., 5.00 feet to a curve concave to the southeast having a radius of 16 feet; thence southwesterly along said curve from a tangent which bears S. 89° 28' 00" W., through an angle of 89° 59' 23" an arc distance of 25.13 feet to point of tangency with said easterly line of Mountain Avenue; thence along said easterly line, N. 0° 31' 23" W., 21.00 feet to the point of beginning. Accepted by State of California, February 20, 1951 #3327 Copied by Schwartz, April 26, 1951; compared by Hostetler

BY DUTCH 4-14-52 45 PLATTED ON INDEX MAP NO. PLATTED ON CADASTRAL MAP NO. BY PLATTED ON ASSESSOR'S BOOK NO. 168-2 BY BY GARCIA 8-4-52 CHECKED BY CROSS REFERENCED

Recorded in Book 35820, Page 417, Official Records, Mar. 16, 1951 Grantor: Marie Berg, a widow Grantee: <u>State of California</u> Nature of Conveyance: Grant Deed MM/33 Date of Conveyance: January 30, 1951 Consideration: Granted for: (Accepted for public purposes) Lot 72 of Washington Park, as shown on map recorded in Book 11, Pages 74 and 75 of Maps, in the office of the County Recorder of said County. Description: Accepted by State of California, February 23, 1951 #3276 Copied by Schwartz, April 26, 1951; compared by Hostetler PLATTED ON INDEX MAP NO. 41 BY DUTCH- 3-3-52 PLATTED ON CADASTRAL MAP NO. BY 224 BY PLATTED ON ASSESSOR'S BOOK NO. CROSS REFERENCED BY N.J. Poggione 12-18-54 CHECKED BY

Recorded in Book 35820, Page 414, Official Records, Mar. 16, 1951 Grantors: Leon C. Honor and Mary J. Honor, h/w State of California Grantee: Nature of Conveyance: Grant Deed (MM.137) Date of Conveyance: January 15, 1951 Consideration: Public Highway Granted for: That portion of the S.W. 1/4 of the N.W. 1/4 of Section 28, T. 6 N. R. 11 W., S.B.B. & M., accord-ing to the official plat of the survey of said land on file in the Bureau of Land Management, described Description: as follows: Beginning at the west quarter section corner of said Section 28; thence along the west quarter section section, N. 0° 50' 20" W., a distance of 46.35 feet; thence N. 89° 09' 40" E., 30.00 feet to a line parallel with and 30.00 feet Easterly, measured at right angles, from said west line of Section; thence S. 48° 53' 51" E., 26.70 feet to a curve, concave Souther-ly, having a radius of 2080.00 feet, said curve being tangent at the costorily and thereof to a line parallel with and distant 50.00 the easterly end thereof to a line parallel with and distant 50.00 feet Northerly, measured at right angles, from the south line of said N.W. 1/4 of Section; thence Easterly along said curve, from a tangent bearing N. 83° 15' 49" E., through an angle of 7° 54' 21", an arc distance of 287.00 feet to the point of tangency thereof with said parallel line; thence along said parallel line, S. 88 • 49' 50" E., to the west line of the East 20.00 feet of said S.W. 1/4 of the N.W. 1/4 of Section 28; thence Southerly along said west line, 30.00 feet to the northerly line of that certain parcel of land described in deed to the County of Los Angeles recorded in Book 6658, Page 293 of Deeds, in the office of the County Recorder of said County; thence westerly along said northerly line to the intersection thereof with the south line of said S.W. 1/4 of the N.W. 1/4; thence Westerly along said south line to the point of beginning. Accepted by the State of California, February 20, 1951 #3277 Conjed by Schwartz April 26 1051. corrected by Westerly #3277 Copied by Schwartz, April 26, 1951; compared by Hostetler 65 BY PARSONS 3/21/52 PLATTED ON INDEX MAP NO. PLATTED ON CADASTRAL MAP NO. ΒY PLATTED ON ASSESSOR'S BOOK NO. 173 BY BY IWAMOTO 2-1-55. CHECKED BY CROSS REFERENCED Recorded in Book 35820, Page 419, Official Records, Mar. 16, 1951 Francis Gottfried, a married woman who acquired title Grantor: as Francis D. Doliny, a single woman Grantee: <u>State of California</u> Nature of Conveyance: Grant Deed M. B. 10-13 Date of Conveyance: February 5, 1951 Consideration: Granted for: Public Highway That portion of Lot "F" of Grider and Hamilton's Description: Floral Park, as per map recorded in Book 10 at Page 13 of Maps, in the office of the County Recorder of said County, described as follows: Beginning at the most northerly point in the northwesterly line of Murphy Avenue as shown on map of Tract No. 10366, recorded in Book 155 at Pages 22 to 25, inclusive, of Maps, in the office of the County Recorder of said County; thence Norheasterly along a curve, concave Southeasterly, tangent to said northwesterly line of Murphy Avenue at said most northerly point therein, and having a radius of 1572.69 feet, an arc distance of 30.00 feet to the TRUE POINT OF BEGINNING; thence Northeasterly along the northeast-erly continuation of said curve, an arc distance of 111.54 feet

to the most easterly corner of the land described in "Parcel 2" of deed recorded in Book 21760 at Page 338 of Official Records, in the office of said County Recorder; thence Northwesterly along the northeasterly line of the land so described in said deed, a distance of 40.00 feet; thence Southwesterly, in a direct line, to said TRUE POINT OF BEGINNING. Accepted by the State of California, February 28, 1951 #3278 Copied by Schwartz, April 26, 1951; compared by Hostetler 8 BY Speechly 7-13-'54 PLATTED ON INDEX MAP NO. PLATTED ON CADASTRAL MAP NO. ΒY PLATTED ON ASSESSOR'S BOOK NO. ୨୫୦ BY CHECKED BY CROSS REFERENCED ΒY Ehnes 6-21-55 Recorded in Book 35822, Page 412, Official Records, Mar. 16, 1951 Grantor: Standard Oil Company of California Grantee: <u>State of California</u> Nature of Conveyance: Quitclaim Deed F.M. 10575 Date of Conveyance: January 18, 1951 Consideration: Public Highway Granted for: That portion of Lot 2 in Block G of Crescenta Canada, Description: shown on map recorded in Book 5 at pages 574 and 575 of Miscellaneous Recoras, of said County, included within a strip of land 17.00 feet wide, the southwesterly line of which is coincident with the northeasterly line of Foothill Boulevard, 66.00 feet wide, (formerly Michigan Avenue) as shown on County Surveyor's Map No. 7597, Sheet 1, on file in the office of the Surveyor of said County. Said strip to extend Southeasterly from the easterly line of Pennsylvania Avenue, 66.00 feet wide, to a line parallel thereto and distant 235.00 feet Southeasterly therefrom, measured along said northeasterly line of Foothill Boulevard. Accepted by the State of California, March 1, 1951 #3279 Copied by Schwartz, April 26, 1951; compared by Hostetler BY Parsons 2/8/52 5) PLATTED ON INDEX MAP NO. PLATTED ON CADASTRAL MAP NO. BY PLATTED ON ASSESSOR'S BOOK NO. 753-1 BY CHECKED BY CROSS REFERENCED BY Ehnes 6-21-55 Recorded in Book 35822, Page 436, Official Records, Mar. 16, 1951 Grantor: Hill-Penn Corporation Grantee: <u>State of California</u> Nature of Conveyance: Grant Deed F.M. 10575 Date of Conveyance: January 18, 1951 Consideration: Granted for: Public Highway That portion of Lot 2 in Block G of Crescenta Canada, shown on map recorded in Book 5 at pages 574 and 575 Description: of Miscellaneous Records, of said County, included within a strip of land 17.00 feet wide, the northeasterly line of which is parallel with an distant 50.00 feet Northeasterly, measured at right angles, from the center line of Foothill Boulevard (formerly Michigan Avenue) as shown on

E-104

266 County Surveyor's Map No. 7597, Sheet 1, on file in the office of the Surveyor of said County. Excepting therefrom that portion thereof described in Parcel No. 1 of deed to said State recorded February 11, 1932 in Book 11373 at page 265 of Official Records, of said County. Accepted by the State of California, February 27, 1951. #3280 Copied by Schwartz, April 26, 1951; compared by Hostetler. 258 PLATTED ON INDEX MAP NO. 51 BY Parsons 2/8/52 PLATTED ON CADASTRAL MAP NO. ΒY Â 7:53-1 PLATTED ON ASSESSOR'S BOOK NO. BY Ehnes CHECKED BY CROSS REFERENCED ΒY 7-1-55 Recorded in Book 35876, Page 418, Official Records, Mar. 23, 1951 Grantors: Jay S. Velazco and Grace Marie Velazco, h/w Grantee: <u>State of California</u> Nature of Conveyance: Grant Deed M.M. 157 Date of Conveyance: January 25, 1951 Consideration: (<u>Accepted for Public Purposes</u>) Lots 8 and 9 in Block 2 of the Sentous Tract, as per map recorded in Book 12, Page 24, of Miscellaneous Granted for: Description: Records of said County; Accepted by the State of California, February 8, 1951 #2655 Copied by Schwartz, April 26, 1951; compared by Hostetler 9 BY Sollance 2-6-52 PLATTED ON INDEX MAP NO PLATTED ON CADASTRAL MAP NO. BY PLATTED ON ASSESSOR'S BOOK NO. BY 30 CHECKED BY CROSS REFERENCED BY Ehnes 5-4-55 Recorded in Book 35876, Page 431, Official Records, Mar. 23, 1951 Grantors: James W. Briscoe and Leila R. Briscoe, h/w Grantee: <u>State of California</u> Nature of Conveyance: Grant Deed M.M. 189 Date of Conveyance: January 26, 1951 Consideration: Public Highway That portion of Lot 1 of Tract No. 8601, as shown on map recorded in Book 116, Pages 43 and 44 of Maps, Granted for: Description: in the office of the County Recorder of said County, described as follows: Beginning at the southwester-ly corner of said Lot 1; thence along the southerly line of said lot, N. 89° 24' 31" E., 15.00 feet; thence parallel with the westerly line of said lot, N. 10° 52' 37" E., 20.00 feet; thence Northwesterly in a direct line to a point in said westerly line of Lot 1, distant along said line, S. 10° 52' 37" W., 50.00 feet from the northwesterly corner of said lot; thence along said westerly line, S. 10° 52' 37" W., to the point of beginning. Accepted by the State of California, February 27, 1951 #2655 Conjed by Schwartz April 26 1951; compared by Montation #2656 Copied by Schwartz, April 26, 1951; compared by Hostetler. PLATTED ON INDEX MAP NO. 4| BY DUTCH- 3-3-52 PLATTED ON CADASTRAL MAP NO. BY ΒY PLATTED ON ASSESSOR'S BOOK NO. 52 CHECKED BY CROSS REFERENCED BY Ehnes 6-21-55

E-104

53-

Recorded in Book 35876, Page 425, Official Records, Mar 23, 1951 Grantors: Ralph E. Johnson and Barbara K. Johnson, h/w Grantee: State of California Nature of Conveyance: Grant Deed C.S.B-1690-3 Date of Conveyance: January 22, 1951 Consideration: Granted for: (Accepted for Public Purposes) Lot 74 of Tract No. 5795, as per map recorded in Description: Book 61 at Page 90 of Maps, in the office of the County Recorder of said County. Accepted by the State of California, February 15, 1951 #2657 Copied by Schwartz, April 26, 1951; compared by Hostetler PLATTED ON INDEX MAP NO. 44 BY Danvers 10-25-51 PLATTED ON CADASTRAL MAP NO. ΒY 450-3 PLATTED ON ASSESSOR'S BOOK NO BY CHECKED BY CROSS REFERENCED BY GE REID 10.24 51 . . Recorded in Book 35871, Page 400, Official Records, Mar. 23, 1951 Grantor: State of California, acting by and through its Director of Public Works Grantee: <u>Paul V. Pierce</u>, a married man -Nature of Conveyance: Director's Deed F.M. 11675-3 Date of Conveyance: January 24, 1951 Consideration: Granted for: State Highway Description: That portion of Lot 200 of Tract No. 941, as per map recorded in Book 16, Pages 194 and 195, of Maps, records of said County, described as follows: Beginning at the most Southerly corner of said Lot 200; thence Northwesterly, along the Southwesterly line of said lot to a point distant thereon, 47.35 feet Southeast-erly from the most Westerly corner thereof; thence, in a direct line, to a point in the Southeasterly line of said lot, distant thereon, 1.52 feet Southwesterly from the most Easterly corner thereof; thence Southwesterly, along said Southeasterly line to the point of beginning. EXCEPTING therefrom the Southeasterly 7.00 feet thereof. Conditions not copied. SUBJECT to restrictions, reservations and easements of record. AND BE IT FURTHER KNOWN: FIRST, the Director of Public Works has heretofore found and determined and does hereby find and determine, that the said lands were acquired for State Highway purposes and are no longer necessary, and are not now being used for highway uses of purposes; SECOND, that this conveyance is executed pursuant to the authority, vested in the Director of Public Works by law and, in particular, by the Streets and Highways Code. #2660 Copied by Schwartz, April 26, 1951; compared by Hostetler PLATTED ON INDEX MAP NO. ΒΥ PLATTED ON CADASTRAL MAP NO. BY PLATTED ON ASSESSOR'S BOOK NO. 14 BY. CHECKED BY. CROSS REFERENCED BY Ehnes 6-21-55

E-104

Recorded in Book 35868, page 14, Official Records, March 22, 1951 Grantor: William Mayhue, a widower Grantee: <u>State of California</u> Nature of Conveyance: Quitclaim Deed Date of Conveyance: January 31, 1951 C.S.B.2401-1 Consideration: Granted for: <u>Public Highway</u> Description: That portion of Lot 7 and of the southwest quarter of

iption: That portion of Lot 7 and of the southwest quarter of the southeast quarter of Section 4, T. 3 N., R. 16 W., S.B.B. & M., according to the official plat of the survey of said land on file in the Bureau of Land Management included within the following described parcel of land:

PARCEL 1: Beginning at the point of intersection of the south line of said Section 4 with the southwesterly line of that certain parcel of land conveyed to the State of California by deed recorded in Book 8172 page 187 of Official Records, in the office of the County Recorder of said County, distant S. 89°45'34" E., 1647.57 feet from a 2" x 2" stake marking the south quarter corner of said Section 4; thence along said south line, N. 89°45'34" W., 146.19 feet; thence N. 57°34'35" E., 100.54 feet to a point on a curve, concave Westerly, having a radius of 2917.00 feet; thence Northerly along said curve from a tangent bearing N. 25°34'56" W., through an angle of 2°15'14", an arc distance of 114.75 feet; thence tangent to said curve, N. 27°50'10" W., 787.11 feet; thence N. 44°58'21" W., 125.57 feet; thence N. 7°31'54" W., 106.63 feet to a line parallel with and distant 63.00 feet Southwesterly, measured at right angles, from the southwesterly line of said Parcel so conveyed to said State; thence along said north line, N. 27°50'10" W., 309.04 feet to the north line of said southwest quarter of the southeast quarter; thence along said north line, N. 89°27'50" E., 70.90 feet to said last mentioned southwesterly line; thence Southeasterly along the southwesterly line of the parcel of land so conveyed to said ^State, to the said point of beginning.

PARCEL 2: Beginning at a point on that certain course hereinabove described as having a bearing of N. 27°50'10" W., and a length of 309.04 feet, distant N. 27°50'10" W., 2.00 feet from the southeasterly terminus thereof; thence S. 62°09'50" W., 8.01 feet to the point of tangency of this course with a curve, concave Northeasterly, having a radius of 66.00 feet; thence Northwesterly along said curve, through an angle of 105°00'00", an arc distance of 120.95 feet; thence tangent to said curve, N. 12°50'10" W., 133.02 feet to the point of tangency of this course with a curve, concave Westerly, having a radius of 274.00 feet; thence Northerly along said curve, through an angle of 15°00'00", an arc distance of 71.73 feet to the point of tangency thereof with a line parallel with and distant 91.00 feet Southwesterly, measured at right angles, from said last mentioned southwesterly line; thence along said parallel line, N. 27°50'10" W., 39.00 feet to the north line of said southwest quarter of the southeast quarter; thence along said north line, N. 89°27'50" E., 31.51 feet to said southwesterly line; thence along said southwesterly line, S. 27°50'10" E., 307.04 feet to the point of beginning.

PARCEL 3: Beginning at the point of intersection of said south line of Section 4 with the northeasterly line of said certain parcel of land conveyed to the State of California, distant S. 89°45'34" E., 1753.16 feet from a 2" x 2" stake marking the south quarter corner of said Section 4; thence along said south line S. 89°45'34" E., 37.94 feet to a point on a curve, concave Westerly, having a radius of 3080.00 feet; thence Northerly along said curve, from a tangent bearing N. 23°15'14" W., through an angle of 4°34'55", an arc distance of 246.32 feet to the point of tangency thereof with the Southeasterly prolongation of that certain course in the northeasterly line of said parcel of land so conveyed to said State described as having a bearing of S. 27° 50' E., and a length of 960.63 feet; thence along said prolonged course, N. 27° 50'10" W., 284.00 feet to the southeasterly terminus of said course; thence Southeasterly along said northeasterly line to said point of beginning.

PARCEL 4: Beginning at a point on said northeasterly line of that certain parcel of land conveyed to the State of California, distant thereon N. 27°50'10" W., 736.18 feet from the northwesterly terminus of that certain course hereinabove described in Parcel 3 as having a length of 284.00 feet; thence N. 40°21'45" E., 53.85 feet; thence N. 27°50'10" W., 20.00 feet; thence S. 83°57'55" W., 53.85 feet tosaid northeasterly line; thence along said northeasterly line S. 27°50'10" E., 60.00 feet to said point of beginning.

This quitclaim deed is made for the purposes of a freeway and the undersigned hereby releases and **relinquishes** to the grantee any and all **abutter's** rights of access, appurtenant to the remaining property in which the undersigned has some right, title or interest, in and to said freeway, over and across these certain courses described in (a) Parcel 1 above as having lengths of 114.75 feet, 787.11 feet, 125.57 feet, 106.63 feet, the southeasterly 2.00 feet of the course described as having a length of 309.04 feet and the northeast**trly** 50.27 feet of the course described as having a length of 100.54 feet, in (b) Parcel 3 above as having lengths of 246.32 feet and 284.00 feet, in (c) Parcel 4 above as having lengths of 53.85 feet, AND ALSO over and across those portions of the northeasterly line of said parcel of land conveyed to the State of California by said deed, extending Northwesterly from the most northerly corner of Parcel 3 above to the most southerly corner of 'arcel 4 above and extending Northwesterly from the westerly terminus of that certain course described in said Parcel 4 as having a bearing os S. 83°57'55" W., to the north line of the southwest quarter of the southeast quarter of said Section 4.

CONDITIONS NOT COPIED.

The Undersigned further understands that the present intention of the grantee is to construct and maintain a public highway. Accepted by the State of California February 20, 1951 #3204 Copied by McWatters April 27, 1951; Compared by Hostetler.

PLATTED	ON	INDEX MAP NO.	BY			
PLATTED	ON	CADASTRAL MAP NO.	BY	•	•	1
PLATTED	ON	ASSESSOR'S BOOK NO. 104	BY			
CHECKED	BY	CROSS REFERENCED	BY	Garcia	1-8-53	

Recorded in Book 35868, page 42, Official Records, March 22, 1951 Grantor: Ross W. Stone, a married man Grantee: <u>State of California</u> Nature of Conveyance: <u>Guitclaim Deed</u> Date of Conveyance: January 22, 1951 CSB 2401-1 Consideration: Granted for: <u>Freeway</u> Description: That portion of Lot 7 and of the southwest quarter of

That portion of Lot 7 and of the southwest quarter of the southeast quarter of Section 4, T. 3 N., R. 16 W., S.B.B. & M., according to the official plat of the survey of said land on file in the Bureau of Land Management included within the following described parcels of land.

PARCEL 1: Beginning at the point of intersection of the south line of said Section 4 with the southwesterly line of that certain parcel of land conveyed to the State of California by deed recorded in Book 8172, page 187, of Official Records, in the office of the County Recorder of said County, distant S. 89°45'34" E., 1647.57 feet from a 2" x 2" stake marking the south quarter corner of said Section 4; thence along said south line, N. 89°45'34" K., 146.19 feet; thence N. 57°34'35" E., 100.54 feet to a point on a curve, concave Westerly,

having a radius of 2917.00 feet; thence Northerly along said curve from a tangent bearing N. 25°34'56" W., through an angle of 2°15'14" an arc distance of 114.75 feet; thence tangent to said curve, N. 27°50'10" W., 787.11 feet; thence N. 44°58'21" W., 125.57 feet; thence N. 7°31'54" W., 106.63 feet to a line parallel with and distant 63.00 feet Southwesterly, measured at right angles, from the southwesterly line of said parcel so conveyed to said State; thence along said parallel line, N. 27°50'10" W., 309.04 feet to the north line of said southwest quarter of the southeast quarter; thence along said north line, N. 89°27'50" E., 70.90 feet to said last mentioned southwesterly line; thence Southeasterly along the southwesterly line of the parcel of land so conveyed to said State, to the said point of beginning.

<u>PARCEL 2:</u> Beginning at a point on that certain course hereinabove described as having a bearing of N. 27°50'10" W., and a length of 309.04 feet, distant N. 27°50'10" W., 2.00 feet from the southeasterly terminus thereof; thence S. 62°09'50" W., 8.01 feet to the point of tangency of this course with a curve, concave North-easterly, having a radius of 66.00 feet; thence Northwesterly along said curve, through an angle of 105°00'00", an arc distance of 120.95 feet; thence tangent to said curve, N. 12°50'10" W., 133.02 feet to the point of tangency of this course with a curve the point of tangency of this course with a curve, concave Westerly, having a radius of 274.00 feet; thence Northerly along said curve through an angle of 15°00'00", an arc distance of 71.73 feet to the point of tangency thereof with a line parallel with and distant 91.00 feet Southwesterly, measured at right angles, from said last mentioned southwesterly line; thence along said parallel line, N. 27°50'10" W., 3900 feet to the north line of said southwest quarter of the southeast quarter; thence along said north line, N. 89°27'50" E., 31.51 feet to said southwesterly line; thence along said south-westerly line, S. 27°50'10" E., 307.04 feet to the point of beginning.

PARCEL 3: Beginning at the point of intersection of said south line of Section 4 with the northeasterly line of said certain parcel of land conveyed to the State of California, distant S. 89° 45'34" E., 1753.16 feet from a 2" x 2" stake marking the south quarter corner of said Section 4; thence along said south line, S. 89°45'34" E., 37.94 feet to a point on a curve, concave Westerly, having a radius of 3080.00 feet; thence Northerly along said curve, from a tangent bearing N. 23°15'14" W., through an angle of 4°34'55" an arc distance of 246.32 feet to the point of tangency thereof with the Southeasterly prolongation of that certain course in the northeasterly line of said parcel of land so conveyed to said State des-cribed as having a bearing of S. 27°50'E. and a length of 960.63 feet; thence along said prolonged course, N. 27°50'10" W., 284.00 feet to the southeasterly terminus of said course; thence southeasterly along said northeasterly line to said point of beginning. <u>PARCEL 4:</u> Beginning at a point on said northeasterly line of that certain parcel of land conveyed to the State of California, distant thereon N. 27°50'10" W., 736.18 feet from the northwesterly

distant thereon N. 27°50'10" W., 736.18 feet from the northwesterly terminus of that certain course hereinabove described in Parcel 3 as having a length of 284.00 feet; thence N. 40°21'45" E., 53.85 feet; thence N. 27°50'10" W., 20.00 feet; thence S. 83°57'55" W., 53.85 feet to said northeasterly line; thence along said northeasterly line., S. 27°50'10" E. 60.00 feet to said point of beginning. CONDITIONS NOT COPIED.

The undersigned understands that the present intention of the grantee is to construct and maintain a public highway. Accepted by the State of California February 20, 1951 #3205 Copied by McWatters April 27, 1951; Compared by Hostetler. PLATTED ON INDEX MAP NO. BY PLATTED ON CADASTRAL MAP NO. BY PLATTED ON ASSESSOR'S BOOK NO. BY 104 CHECKED BY BY Garcia 1-8-53 CROSS REFERENCED

Recorded in Book 35868, page 28, Official Records, March 22, 1951 Grantor: A. W. Lyon, whose full name is Addi W. Lyon and Edith S. Lyon, husband and wife.

Grantee: State of California

Nature of Conveyance: Grant Deed

Date of Conveyance: January 29, 1951 CS B. 2401-1 Consideration: Granted for: <u>Public Highway</u>

Granted for: Description:

That portion of Lot 7 of the southwest quarter of the southeast quarter of Section 4, T. 3 N., R. 16 W., S.B.B. & M., according to the official plat of the survey of said land on file in the Bureau of Land Management

included within the following described parcels of land: <u>PARCEL 1:</u> Beginning at the point of intersection of the

south line of said Section 4 with the point of intersection of the south line of said Section 4 with the southwesterly line of that certain parcel of land conveyed to the State of California by deed recorded in Bock 8172, page 187 of Official Records, in the office of the Gounty Recorder of said County, distant S. 89°45'34" E., 1647.57 feet from a 2" x 2" stake marking the south quarter corner of said Section 4; thence along said south line, N. 89°45'34" W., 146.19 feet, thence N. 57°34'35" E., 100.54 feet to a point on a curve, concave Westerly, having a radius of 2917.00 feet; thence Northerly along said curve from a tangent bearing N. 25°34'56" W., through an angle of 2°15'14", an arc distance of 114.75 feet; thence tangent to said curve, N. 27°50'10" W., 787.11 feet; thence N. 44°58'21" W., 125.57 feet; thence N. 7°31'54" W., 106.63 feet to a line parallel with and distant 63.00 feet Southwesterly, measured at right angles, from the southwesterly line of said parcel so conveyed to said state; thence along said parallel line N. 27°50'10" W., 309.04 feet to the north line of said southwest quarter of the **southreast** quarter; thence along said north line, N. 89°27'50" E., 70.90 feet to said last mentioned southwesterly line; thence Southeasterly along the southwesterly line of the parcel of land so conveyed to said State, to the said point of beginning.

PARCEL 2: Beginning at a point on that certain course hereinabove described as having a bearing of N. 27°50'10" W., and a length of 309.04 feet, distant N. 27°50'10" W., 2.00 feet from the southeasterly terminus thereof; thence S. 62°09'50" W., 8.01 feet to the point of tangency of this course with a curve, concave Northeasterly, having a radius of 66.00 feet; thence Northwesterly along said curve, through an angle of 105°00'00", an arc distance of 120.95 feet; thence tangent to said curve, N. 12°50'10" W., 133.02 feet to the point of tangency of this course with a curve, concave Westerly, having a radius of 274.00 feet; thence Northerly along said curve, through an angle of 15°00'00", an ard distance of 71.73 feet to the point of tangency thereof with a line parallel with and distant 91.00 feet Southwesterly, measured at right angles, from said last mentioned southwesterly line; thence along said parallel line N. 27°50'10" W., 39.00 feet to the north line of said southwest quarter of the southeast quarter; thence along said north line N. 89°27'50" E., 31.51 feet to said southwesterly line; thence along said southwesterly line, S. 27°50'10" E., 307.04 feet to the point of beginning. PARCEL 3: Beginning at the point of intersection of said

<u>PARCEL 3:</u> Beginning at the point of intersection of said south line of Section 4 with the northeasterly line of said certain parcel of land conveyed to the State of California, distant S. 89°45' 34" E., 1753.16 feet from a 2" x 2" stake marking the south quarter corner of said Section 4; thence along said south line S. 89°45'34" E. 37.94 feet to a point on a curve, concave Westerly, having a radius of 3080.00 feet; thence Northerly along said curve, from a tangent bearing N. 23°15'14" W., through an angle of 4°34'55", an arc distance of 246.32 feet to the point of tangency thereof with the Southeasterly prolongation of that certain course in the northeasterly line of said parcel of land so conveyed to said State described as having a bearing

of that certain parcel of land conveyed to the State of California, distant thereon N. 27°50'10" W., 736.18 feet from the northwesterly terminus of that certain course hereinabove described in Parcel 3 as having a length of 284.00 feet; thence N. 40°21'45" E., 53.85 feet; thence N. 27°50'10" W., 20.00 feet; thence S. 83°57'55" W., 53.85 feet to said northeasterly line; thence along said northeasterly line S. 27°50'10" E., 60.00 feet to said point of beginning. This conveyance is made for the purpose of a freeway. CONDITIONS NOT COPIED. Accepted by the State of California February 20, 1951 #3206 Copied by McWatters April 27, 1951; Compared by Hostetler. 63 BY DUTCH- 3-17-52 ·PLATTED ON INDEX MAP NO. PLATTED ON CADASTRAL MAP NO. ΒY PLATTED ON ASSESSOR'S BOOK NO. BY 10A 1.8-53 CROSS REFERENCED CHECKED BY BY Garcia Recorded in Book 35923, page 155, Official Records, March 29, 1951 Grantor: Laurine Wilkerson, a married woman, and Oliver A. Wilkerson, her husband Grantee: <u>State of California</u> Nature of Conveyance: Grant Deed Date of Conveyance: January 5, 1951 C.S. B-2038 Consideration: Granted for: Public Highway The southerly 50 feet of the easterly 64.5 feet of the westerly 129 feet of the easterly 903 feet of Lot 16 in Block 18 of California Cooperative Colony Tract, Description: as per map recorded in Book 21, pages 15 and 16, of Miscellaneous Records in the office of the Gounty Recorder of Said County. The southerly line of said southerly 50 feet being coincident with the center line of that certain unnamed street, shown on map of said Tract, as dividing Blocks 18 and 30 thereon and shown as the center

of S. 27°50'E. and a length of 960.63 feet; thence along said prolon-ged course, N. 27°50'10" W., 284.00 feet to the southeasterly terminus

PARCEL 4: Beginning at a point on said northeasterly line

of said course; thence Southeasterly along said northeasterly line to said point of beginning.

line of Artesia Avenue, 60 feet wide, on map of Tract No. 4498 recor ded in Book 49 at page 20 of Maps, in the office of said Recorder. SUBJECT TO the rights of the public in and to the southerly 30 feet thereof included within the lines of said Artesia Avenue.

CONDITIONS NOT COPIED.

Accepted by the State of California February 7, 1951 #3520 Copied by McWatters April 27, 1951; Compared by Hostetler.

PLATTED	ON	INDEX MAP NC.	<i>33</i>]	BY	DILLON . 3-14-52.
PLATTED	ON	CADASTRAL MAP NO.]	BY	÷ ÷
PLATTED	ON	ASSESSOR'S BOOK NO.	351-1	BY	
CHECKED	BY	CROSS RE	FERENCED	BY	REID 4-8-52

Recorded in Book 35923, page 162, Official Records, March 29, 1951 Grantor: Aram Zakaroff and Helen Zakaroff, hus. & wife. Grantee: State of California M.M. 127

Nature of Conveyance: Grant Deed Date of Conveyance: February 13, 1951

Consideration:

Granted for: Freeway Description:

That portion of Lot 276 of Tract No. 5024, as per map recorded in Book 53, at pages 53 and 54 of Maps, in the office of the County Recorder of said County, described as follows:

Beginning at a point on the westerly line of said lot, distant thereon 39.45 feet Southerly from the northwesterly corner of said lot; thence Northerly along said westerly line, a distance of 39.45 feet to the said northwesterly corner; thence Easterly along the northerly line of said lot to the northeasterly corner of said Lot 276; thence Southerly along the easterly line of said lot, a distance of 70.00 feet; thence Northwesterly, in a direct line, to the said point of

beginning. This conveyance is made for the purpose of a freeway. #3521 Copied by McWatters April 27, 1951; Compared by Hostetler.

36 BY Parsons 4/22/52 PLATTED ON INDEX MAP NO.

PLATTED ON CADASTRAL MAP NO.

PLATTED ON ASSESSOR'S BOOK NO. 428 BY

CHECKED BY

CROSS REFERENCED

L.J.E. 6-21-55

BY

BY

Recorded in Book 35923, page 166, Official Records, March 29, 1951 Salve Lalaian, a widow Grantor: State of California Conveyance: rant Deed M.M.127 Grantee: Nature of Conveyance: Grant Deed Date of Conveyance: February 14, 1951

Consideration:

Pescription:

1

Granted for: Freeway

Those portions of Lots 277, 278 and 279, of Tract No. 5024, as per map recorded in Book 53 at Pages 53 and 54, of Maps, in the office of the County Recorder of said County, described as a whole as follows:

Beginning at a point on the northerly line of said Lot 279, distant thereon 2.09 feet Westerly from the northeasterly corner of said Lot 279; thence Easterly along the northerly line of said lots to the northeasterly corner of said Lot 277; **thence** along the easterly line of said Lot 277, S. 0°04'17" E., a distance of 39.45 feet; thence N. 52°41'48" W., a distance of 34.57 feet to the point of tangency with a curve, concave Southerly and having a radius of 90.00 feet; thence Westerly along said curve, through an angle of 37°21'55", an arc distance of 58.69 feet to the point of tangency thereof with the north-erly line of said Lot 279 at the said point of beginning. This conveyance is made for the purpose of a freeway. Accepted by the State of California March 6, 1951

#3522 Copied by McWatters April 27, 1951; Compared by Hostetler.

36 BY Parsons 4/22/52 PLATTED ON INDEX MAP NO. BY PLATTED ON CADASTRAL MAP NO. PLATTED ON ASSESSOR'S BOOK NO. 428 BY CROSS REFERENCED BY L.J.E. CHECKED BY 5-21-55

Recorded in Book 35923, page 149, Official Records, March 29, 1951 Grantor: George Hunt and Mabel M. Hunt, husband and wife. Grantee: State of California M.M. 157 Nature of Conveyance: Grant Deed Date of Conveyance: February 21, 1951 Consideration: (Accepted for Public Purposes) The southerly 40 feet, front and rear, of Lot 12 in Block 8 of the Greenwell Tract, as per map recorded in Book 12, Page 70, of Miscellaneous Records, in the office of the County Recorder of said County. Granted for: Description: Accepted by the State of California March 6, 1951 #3523 Copied by McWatters April 27, 1951; Compared by Hostetler. 9 BY Sollance 2-6-52 PLATTED ON INDEX MAP NO. PLATTED ON GADASTRAL MAP NO. BY PLATTED ON ASSESSOR'S BOOK NO. BY 31 BY CHECKED BY CROSS REFERENCED Ehnes 5-4-55 Recorded in Book 35923, page 153, Official Records, March 29, 1951 Grantor: C. M. Hoover, a married man and Lena J. Hoover, wife. Grantee: State of California Grantee: <u>State of California</u> Nature of Conveyance: Grant Deed Date of Conveyance: February 8, 1951 MM 133 Consideration: (Accepted for Public Purposes) Lot 14 of Washington Park, as shown on map recorded in Book 11, Pages 74 and 75 of Maps, in the Office of the County Recorder of said County. Granted for: Description: Accepted by the State of California February 27, 1951 #3524 Copied by McWatters April 27, 1951; Compared by Hostetler. BY DUTCH- 3-3-52 41 PLATTED ON INDEX MAP NO. PLATTED ON CADASTRAL MAP NO. BY PLATTED ON ASSESSOR'S BOOK NO. BY 224 BYW. J. Poggione 1218-54 CHECKED BY CROSS REFERENCED Recorded in Book 35923, page 159, Official Records, March 29, 1951 Grantor: Virginia P. Anderson, a married woman, who acquired title as Virginia P. Davis, a widow State of California Grantee: Nature of Conveyance: Grant Deed Date of Conveyance: February 20, 1951 MM133 Consideration: Granted for: (Accepted for Public Purposes) Description: Lot 56 of Washington Park, as shown on map recorded in Book 11, pages 74 and 75 of Maps, in the office of the County Recorder of said County. Accepted by the State of California March 6, 1951 #3525 Copied by McWatters April 27, 1951; Compared by Hostetler.

PLATTED ON INDEX MAP NO.41 BY DUTCH 3-3-52PLATTED ON CADASTRAL MAP NO.BYPLATTED ON ASSESSOR'S BOOK NO.224CHECKED BYCROSS REFERENCEDBY M.J. Poggione 12-13-54

Recorded in Book 35922, page 171, Official Records, March 29, 1951 Grantor: Frank Zilbert and Trilby Zilbert, husband and wife Grantee:, <u>State of California</u> Nature of Conveyance: Grant Deed Date of Conveyance: February 19, 1951 MM 133 Consideration: 3 Granted for: <u>(Accepted for Public Purposes</u>) Description: Lot 69 of Washington Park, as shown on map recorded in Book 11, pages 74 and 75 of Maps, in the office of the County Recorder of said County. Accepted by the State of California March 12, 1951 #2627 Conied by Wawatters April 27, 1051; Connered by Wawatters #3527 Copied by McWatters April 27, 1951; Compared by Hostetler. PLATTED ON INDEX MAP NO. 41 BY DUTCH 3-3-52 PLATTED ON CADASTRAL MAP NO. BY PLATTED ON ASSESSOR'S BOOK NO. 224 BY CHECKED BY BYW. J. Poggione 12-18-54 CROSS REFERENCED

Recorded in Book 35922, page 175, Official Records, March 29, 1951 Grantor: Daniel J. Smith, a married man, who acquired title as a single man, and wife, Veva V. Smith Grantee: <u>State of California</u> Nature of Conveyance: Grant Deed Date of Conveyance: February 6, 1951 MM133 Consideration: Granted for: (Accepted for Public Purposes) Lot 71 of Washington Park, as shown on map recorded in Description: Book 11, pages 74 and 75 of Maps, in the office of the County Recorder of said County. Accepted by the State of California February 27, 1951 #3528 Copied by McWatters April 27, 1951; Compared by Hostetler. 41 BY DUTCH 3-3-52 PLATTED ON INDEX MAP NO. PLATTED ON CADASTRAL MAP NO. BY PLATTED ON ASSESSOR'S BOOK NO. 224 BY CHECKED BY CROSS REFERENCED BYW.J. Poggione 12-18-54

Grantee:

Date of Conveyance: January 26, 1951 Nature of Conveyance: Grant Deed M.M. 139 Consideration: Granted for: Public Highway That portion of the West half of the Southeast quarter of Section 10, T. 5 N., R. 11 W., S.B.B. & M., accord-Description: ing to the official plat of the surveyof said land on file in the Bureau of Land Management included within a strip of land 100.00 feet wide, being 50.00 feet wide on each side of the following described center line. Beginning at a 3/4-inch iron pipe set at the intersection of the south line of said Section 10, with the center line of Fort Tejon Road, 40 feet wide as declared a public highway and dedicated to the public by the Board of Supervisors of said County by Resolution filed in Road Book 17, pages 286, et seq., said 3/4-inch iron pipe being distant S. 89°59'21" W., 632.54 feet from a 2-inch iron pipe marking the southeast corner of said Section, as shown on County Surveyors the southeast corner of said Section, as shown on County Surveyors Map No. 8062-1, on file in the office of the County Surveyor of said County; there along said center line, N. 29°27'55" W., 385.02 feet, and N. 29°09'55" W., 446.98 feet to the point of tangency of this course with a curve concave Southwesterly, having a radius of 2000 feet; thence leaving said center line, Northwesterly along said curve through an angle of 19°49'45", an arc distance of 692.17 feet to the point of tangency thereof with the center line of said Fort Tejon Road; thence along said center line, N. 48°59'40" W., 1750.00 feet. Subject to the rights of the public over and across that portion thereof included within said Fort Tejon Road. portion thereof included within said Fort Tejon Road. Accepted by the State of California February 27, 1951 #3529 Copied by McWatters April 27, 1951; Compared by Hostetler. 65 BY PARSONS 3/21/52 PLATTED ON INDEX MAP NO. BY PLATTED ON CADASTRAL MAP NO. PLATTED ON ASSESSOR'S BOOK NO. 126 BY CROSS REFERENCED ΒY CHECKED BY Ehnes 6-20-55 : Recorded in Book 35922, page 163, OfficialRecords, March 29, 1951 Grace M. Armstrong, a single woman State of California Grantor: Grantee: Nature of Conveyance: Grant Deed Date of Conveyance: February 6, 1951 CSB 2037-2 Consideration: Grantéd for: (Accepted for Public Purposes) Lot 63 of Pomona Land and Water Company's Resubdivision of Block "H" of the Palomares Tract, as per map recor-ded in Book 28, at page 22, of Miscellaneous Records in the office of the County Recorder of said County. Description: Accepted by the State of California February 27, 1951 #3530 Copied by McWatters April 27, 1951; Compared by Hostetler. 49 BY DUTCH 2-20-52 PLATTED ON INDEX MAP NO. PLATTED ON CADASTRAL MAP NO. BY PLATTED ON ASSESSOR'S BOOK NO. 340-1 BY CHECKED BY CROSS REFERENDED BY GARCIA 12-5-52 E-104

Recorded in Book 35922, page 165, Official Records, March 29, 1951 Grantor: Edna Bell Howell and Frank G. Bell

State of California

Recorded in Book 35922, page 161, Official Records, March 29, 1951 Wesley M. Barnes and Ruth G. Barnes, husband and wife. Grantor: State of California Grantee: Nature of Conveyance: Grant Deed Date of Conveyance: December 28, 1950 Consideration: (Accepted for Public Purposes) Lot 28 of the Kenoak Tract, as shown on map recorded Granted for: Description: in Book 13, page 2, of Maps, in the office of the County Recorder of said County.Except water of under Accepted by the State of California January 24, 1951 #3531 Copied by McWatters April 27, 1951; Compared by Hostetler. 49 BY DUTCH 2-20-52 PLATTED ON INDEX MAP NO. PLATTED ON CADASTRAL MAP NO. BY PLATTED ON ASSESSOR'S BOOK NO. 340-/ BY CHECKED BY BY Donegan 6-28-51 CROSS REFERENCED Recorded in Book 35922, page 155, Official Records, March 29, 1951 Lora Viola Walker, a married woman, who acquired title as Lora V. Cofield Grantor: State of California Grantee: C.S. B-1979 Sheat 1 Nature of Conveyance: Grant Deed Date of Conveyance: February 1, 1951 Consideration: Freeway PARCEL 1: Granted for: The easterly 7 feet of the westerly 27 feet Description: of Lot 7 of Ideal Home Tract as shown on map recorded in Book 12, page 28 of Maps, in the office of the County Recorder of said County. PARCEL 2: That portion of said Lot 7 described as follows: Beginning at the intersection of the southerly line of said Lot 7 with the westerly line of the easterly 7 feet of the westerly 27 feet of said lot; thence Westerly along said southerly line 10 feet; thence Northeasterly in a direct line to a point in said westerly line distant 10 feet Northerly from said point of beginning; thence Southerly along said westerly line to said point of beginning. This conveyance is made for the purposes of a freeway. Conditions not copied. Accepted by the State of California February 27, 1951 #3535 Copied by McWatters April 27, 1951; Compared by Hostetler. 30 BY Parsons 1/21/52 PLATTED ON INDEX MAP NO. BY PLATTED ON CADASTRAL MAP NO. PLATTED ON ASSESSOR'S BOOK NO. 380-2 BY BY Beattie 11-24-52 CHECKED BY CROSS REFERENCED Recorded in Book 35922, page 157, Official Records, March 29, 1951 Grantor: Faye Stoddard and Wilcox Stoddard, wife and husband Grantee: State of California Nature of Conveyance: Grant Deed Date of Conveyance: February 26, 1951 Consideration: M. M. 157 Granted for: (Accepted for Public Purposes) E-104

278			
	Overton Tract, as per mar of Miscellaneous Records, he State of California Mar		
PLATTED ON INI	DEX MAP NO.	9 BY Sollance 2-6-52	
PLATTED ON CAL	DASTRAL MAP NO.	BY	
PLATTED ON ASS	SESSOR'S BOOK NO. 30	BY	
CHECKED BY	CROSS REFERENCEI) BY Ehnes . 5-3-55	
Entered in Juc THE PEOPLE OF acting by and Public Works, PACIFIC ELECTI NOW, THEN the following condemned in : purpose set fo the said real State of Cali: <u>PARCEL 12</u> the following Street Bank The as per map real the County Real AND IT IS be filed in the Angeles, State before descript thereon pertace in palintiff	agment Book 2250, Page 259 THE STATE OF CALIFORNIA, through the Department of Plaintiff, vs. RIC LAND COMPANY, et al., <u>Defendants</u> REFORE, IT IS HEREBY ORDEF described parcel of real fee to become the property orth in said complaint, to property being situate in fornia, and more particula 2: A fee simple estate for described property: Lots ract, in the City of Los A corded in Book 10 at Page corder of said County. Co 5 FURTHER ORDERED THAT a co he office of the County Re e of California, and there bed as Parcel 12, together ining to the realty, and to in fee, and shall discharg 1 liens, leaseholds, and e i real property.) f) <i>F.M. 20022</i>) No. 572645) Parcel 12) FINAL ORDER OF CONDEMNATION	
•		<u>S/ W. Tierney Fox</u> dge of the Superior Court 51; compared by Hostetler	
PLATTED ON INI	DEX MAP NO.	9 BY So//ance 2-6-52	
PLATTED ON CAI	DASTRAL MAP NO.	BY	
PLATTED ON ASS	SESSOR'S BOOK NO.	BY	
CHECKED BY	CROSS REFERENCED) BY Ehnes 5-5-55	
· · · ·			

Recorded in Book No. 35897, Page 122, Official Records, Mar. 27, 1951 Grantors: Harry F. Johnson and Della Johnson, h/w State of California Grantee: Nature of Conveyance: Grant Deed F.M. 11552-4 F.M. 11107 Date of Conveyance: February 6, 1951 F.M. 11666-2 Consideration: Granted for: (Accepted for public purposes) That portion of the Rancho Santa Gertrudes, as per Description: map recorded in Book 1, page 156, et seq., of Patents, records of said County, described in <u>Parcel</u> II of deed to Harry F. Johnson, et ux, recorded in Book 15445, page 394, of Official Records of said County, and lying Southeasterly of the center line of Lakewood Boulevard, 80 feet wide, as described in deed to the State of California recorded in Book 13970, page 196 of said Official Re-cords. EXCEPTING therefrom that portion thereof conveyed to the State of California, by deed recorded in <u>Book 18325</u>, page 302, of said Official Records. Conditions not copied. E:47-78Accepted by the State of California, February 26, 1951 #2945 Copied by Schwartz, April 30, 1951; compared by Hostetler. PLATTED ON INDEX MAP NO. BY DILLON 3-14-52 33 33 PLATTED ON CADASTRAL MAP NO. BY PLATTED ON ASSESSOR'S BOOK NO. BY 350 CHECKED BY CROSS REFERENCED BY Ehnes 7-1-55 Recorded in Book 35897, Page 126, Official Records, Mar. 27, 1951 Grantors: Harry F. Johnson and Della Johnson, h/wState of California Grantee: Nature of Conveyance: Grant Deed F.M. 11552-4 Date of Conveyance: February 6, 1951 F.M. 11107 Consideration: (Accepted for public purposes) F.M. 11666-2 Granted for: That portion of the Rancho Santa Gertrudes, as per Description: map recorded in Book 1, page 156, et seq., of Patents, records of said County, described in <u>Parcel 1</u> of deed to Harry F. Johnson, et ux, recorded in Book 15445, page 394, of Official Records of said County, and lying Southeasterly of the center line of Lakewood Boulevard, SO feet wide, as described in deed to the State of California recorded in Book 13970, page 196, of said Official Records. Excepting therefrom that portion thereof conveyed to the State of California by deed recorded in Book 18325, page 302, of said Of-- E: 47-78 ficial Records. Conditions not copied. Accepted by the State of California, February 23, 1951 #2946 Copied by Schwartz, April 30, 1951; compared by Hostetler 33 33 PLATTED ON INDEX MAP NO. BY DILLON 3-14-52 PLATTED ON CADASTRAL MAP NO. BY PLATTED ON ASSESSOR'S BOOK NO. BY 350 CROSS REFERENCED BY Ehnes CHECKED BY 7-1-55

E-104

280 Recorded in Book 35897, Page 124, Official Records, Mar. 27, 1951 Grantors: Harry F. Johnson and Della Johnson, h/w State of California Grantee: F.M. 11107 Nature of Conveyance: Grant Deed Date of Conveyance: February 6, 1951 F.M. 11666 - 2 Consideration: (Accepted for public purposes) Granted for: All those portions of the Rancho Santa Gertrudes, as Description: per map recorded in Book 1, page 156, et seq., of Patents, records of said County, described in deed to Harry F. Johnson, et ux, recorded in Book 15445, page 394, of Official Records of said County and lying Northwesterly of the center line of Lakewood Boulevard, 80 feet wide, as described in deed to the State of California record-ed in Book 13970, page 196, of said Official Records. EXCEPTING therefrom that portion thereof conveyed to the State of California by deed recorded in Book 18325, page 302, of said Official Records. Conditions not copied. E:47-78 Accepted by the State of California, February 23, 1951 #2947 Copied by Schwartz, April 30, 1951; compared by Hostetler BY DILLON 3-14-52 33 PLATTED ON INDEX MAP NO. 33 PLATTED ON CADASTRAL MAP NO. ΒY PLATTED ON ASSESSOR'S BOOK NO. 5.50 BY CROSS REFERENCED BY CHECKED BY Ehnes 7-1-55 Recorded in Book 35897, Page 140, Official Records, Mar. 27, 1951 Lee Leightner, an unmarried woman, also known as Grantor: Lee Lightner State of California Grantee; (FM. 11552-3) Nature of Conveyance: Grant Deed Date of Conveyance: February 16, 1951 Consideration: Granted for: Freeway That portion of the W. 1/2 of the N.E. 1/4 of Section 12, T. 3 S., R. 12 W., S.B.B. & M., in the Description: Rancho Santa Gertrudes, described as follows: Beginning at a point in the easterly line of the land described in deed to Allison G. Pickett, recorded in Book 522 at page 287 of Deeds, records of said County, distant along said easterly line, N. 0° 04' 30" W., 495.31 feet from the southeasterly corner of the land described in said deed; thence parallel with the southerly line of the north 30 acres of the W. 1/2 of the N.E. 1/4 of said Section 12, N. 89° 58' 30" E., 167.00 feet to the TRUE POINT OF BEGINNING, said TRUE POINT being the northeasterly corner of the real property described in Parcel l of the deed from Charles D. Summers, et ux, to Lee Leightner, recorded in Book 31617 at page 181 of Official Records of said County; thence along the easterly line of said Parcel 1, S. 0° 04' 30" E., 43.10 feet; thence, leaving said easterly line, N. 33° 53' 36" W., 34.54 feet to a line parallel with and distant 110.00 feet Southwesterly, measured at right angles from the center line of the 110-foot strip of land described in Parcel 3 of deed to the State of California recorded in Book 19658 at page 99 of Official Records of said County; thence along said parallel line,N. 30° 27' 35" W., 16.72 feet to the northerly line of said Parcel 1; thence along said northerly line, N. 89° 58' 30" E., 27.68 feet to the True Point of Beginning. This conveyance is made for the purposes of a freeway. Accepted by the State of California, March 12, 1951 #2948 Copied by Schwartz, April 30, 1951; compared by Hostetler. PLATTED ON INDEX MAP NO. 33 BY D'LLON 3-14-52 PLATTED ON CADASTRAL MAP NO ΒY PLATTED ON ASSESSOR'S BOOK NO. 788 BY CHECKED BY CROSS REFERENCED BY IWAMOTO 12-22-54 E-104

Recorded in Book 35897, Page 134, Official Records, Mar. 27, 1951 John E. McGinley, a married man, who acquired title Grantor: as a single man (MM. 138) <u>State of California</u> Grantee: Nature of Conveyance: Grant Deed Date of Conveyance: January 19, 1951 Consideration: Granted for: Public highway That portion of the E. 1/2 of the S.E. 1/4 of Section 28, T. 6 N., R. 11W., S.B B. & M., according to the official plat of the survey of said land on Description: file in the Bureau of Land Mangement, described as follows: Beginning at the southwest corner of said E. 1/2 of the S.E 1/4 of Section 28; thence along the west line of said E. 1/2, N. 0° 42' 35" W., 2197.97 feet, more or less, to a point which is distant Southerly along said west line 457.11 feet from the northwest corner of said E. 1/2 of the S. E. 1/4; thence N. 89° 17' 25" E., 20.00 feet to a point in a line parallel with and distant 20.00 feet Easterly, measured at right angles, from said west line; thence along said west line, S. 0° 42' 35" E., 261.42 feet to intersection thereof with a curve, concave Westerly, having a radius of 1050.00 feet and being tangent at its southerly end to a line which is parallel with and distant 50.00 feet Easterly, measured at right angles, from said west line; thence Southerly along said curve, from a tangent bearing, S, 20' 20" E., through an angle of $13^{\circ}43'$ 45" an arc distance of 140 251.60 feet to said point of tangency with said last mentioned parallel line; thence along said parallel line S. 0° 42' 35"-E., to the south line of said Section 28; thence along said south line N. 89° 11' 50" W., 50.00 feet to the point of beginning. Subject to easements for public road and highway purposes over the westerly 20.00 feet thereof granted to said County of Los Angeles as described in deeds recorded in Book 7051, Page 323 of Deeds and Book 6665, Page 170 of Deeds, in the office of the County Recorder of said County. Accepted by the State of California, February 20, 1951 #2949 Copied by Schwartz, April 30, 1951; compared by Hostetler 65 BY PARSONS 3/21/52 PLATTED ON INDEX MAP NO. PLATTED ON CADASTRAL MAP NO. BY 173 PLATTED ON ASSESSOR'S BOOK NO. BY BY IWAMOTO 1-31-55. CHECKED BY CROSS REFERENCED Recorded in Book 35897, Page 119, Official Records, Mar. 27, 1951 Grantors: Ralph Herron and Rosa L. Herron, h/w Grantee: <u>State of California</u> Nature of Conveyance: Grant Deed Date of Conveyance: February 6, 1951CSB 1691-1B (69) Consideration: Granted for: Freeway The northerly 55.00 feet of Lot 118 of Tract 2826, as per map recorded in Book 33 at Page 92 of Maps, in the office of the County Recorder of said County. Description: EXCEPT therefrom the westerly 55 feet thereof. This conveyance is made for the purposes of a freeway. Accepted by the State of California, February 27, 1951 #2950 Copied by Schwartz, April 30, 1951; compared by Hostetler PLATTED ON INDEX MAP NO. 44 BY Canvers 10-25-51 PLATTED ON CADASTRAL MAP NO. BY 375 PLATTED ON ASSESSOR'S BOOK NO. BY CHECKED BY CROSS REFERENCED BY GARCIA 11-6-52

E-104

Recorded in Book 35898, Page 318, Official Records, Mar. 27, 1951 Grantors: W. Paul Gant and Lora E. Gant, h/w State of California Grantee: Nature of Conveyance: Grant Deed Date of Conveyance: February 6, 1951 CSB 1691-1 Consideration: Granted for: Freeway The northerly 55.00 feet of the westerly 55.00 feet of Lot 115 of Tract No. 2526, as shown on map record ed in Book 33, page 92 of Maps, in the office of the County Recorder of said County. This conveyance is Description: made for the purposes of a freeway. Accepted by the State of California, March 12, 1951 #2951 Copied by Schwartz, April 30, 1951; compared by Hostetler 44 BY Danvers 10-25-51 PLATTED ON INDEX MAP NO. PLATTED ON CADASTRAL MAP NO. BY 375 PLATTED ON ASSESSOR'S BOOK NO. BY CROSS REFERENCED BYGARCIA 11-5-52 CHECKED BY Recorded in Book 35898, Page 321, Official Records, Mar. 27, 1951 D.S.Martin, also known as David S.Martin and Fridricka Grantors: Martin, h/w, and Frank Martin and Helen Louise Martin, his wife, as individuals, and Phillippe's Sandwich Shop, a co-partnership composed of Frank Martin and Dave Martin, as partners, sometimes known as Philippe The Original The Original F.M. 12013-2 State of California Grantee: Nature of Conveyance: Quitclaim Deed M. M. 145 Date of Conveyance: December 28, 1950 Consideration: Granted for: (Accepted for public purposes) Lots 1 and 2 of Tract No. 2912, as per map recorded Description: in Book 35 at Page 16 of Maps, in the office of the County Recorder of said County. Accepted by the State of California, February 28, 1951 #2952 Copied by Schwartz, April 30, 1951; compared by Hostetler PLATTED ON INDEX MAP NO. BY PLATTED ON CADASTRAL MAP NO. BY PLATTED ON ASSESSOR'S BOOK NO. BY 16 CROSS REFERENCED CHECKED BY BY Ehnes 5-5-55 Recorded in Book 35898, Page 366, Official Records, Mar. 27, 1951 Grantors: Josephine Mathieu and Phillippe Mathieu, w/h State of California Grantee: F.M. 20022 Nature of Conveyance: Grant Deed F.M. 12013+2 Date of Conveyance: June 28, 1950 MM-145 Consideration: Granted for: (Accepted for public purposes) Lots 1 and 2 of Tract No. 2912, as per map recorded Description: in Book 35 at Page 16 of Maps, in the office of the County Recorder of said County. Accepted by the State of California, February 28, 1951 #2953 Copied by Schwartz, April 30, 1951; compared by Hostetler 9 BY Sollance 2-6-52 PLATTED ON INDEX MAP NO. BY PLATTED ON CADASTRAL MAP NO. 16 PLATTED ON ASSESSOR'S BOOK NO. BY CROSS REFERENCED BY Ehnes CHECKED BY E-104 5-5-55

Recorded in Book 35899, Page 266, Official Records, Mar. 27, 1951 Grantors: Virgil L. Ellis and Lillian M. Ellis, h/w, as J/T Grantee: State of California Nature of Conveyance: Grant Deed C.8. B-1979 Sneet 1 Date of Conveyance: December 1, 1950 Consideration: Granted for: Freeway That portion of Lot 12 in Block D of Tract No. 5728, as shown on map recorded in Book 68, page 10, of Maps, in the office of the County Recorder of said Description: County, described as follows: Beginning at a point in the northerly line of said lot, distant 33.05 feet Westerly from the northeasterly corner of said lot; thence Easterly, along said northerly line, 33.05 feet to said northeast-erly corner; thence Southerly, along the easterly line of said lot, a distance of 40.00 feet to the southeasterly corner of said lot; thence Westerly, along the southerly line of said lot, a distance of 41.75 feet; thence Northerly, in a direct line, to said point of beginning. This conveyance is made for the purposes of a freeway. Accepted by the State of California, March 6, 1951 #3507 Copied by Schwartz, April 30, 1951; compared by Hostetler 30 BY Parsons 1/21/52 PLATTED ON INDEX MAP NO. BY PLATTED ON CADASTRAL MAP NO. PLATTED ON ASSESSOR'S BOOK NO. 380-2 BY BY Beattie 11-24-52. CHECKED BY CROSS REFERENCED Recorded in Book 35899, Page 269, Official Records, Mar. 27, 1951 Grantors: John C. Green and Beulah Green <u>State of California</u> Grantee: Nature of Conveyance: Grant Deed (FM. 11552-3) Date of Conveyance: February 16, 1951 Consideration: Accepted for public purposes) Granted for: Description: That portion of the W. 1/2 of the N.E. 1/4 of Section 12, T. 3 S., R. 12 W., in the Rancho Santa Gertrudes, County of Los Angeles, State of California described as follows: Commencing at a point in the easterly line of the parcel of land described in deed to Allison G. Pickett, recorded in Book 522 page 287 of Deeds, distant along said easterly line N. 00 • 04' 30" W., 495.31 feet from the southeasterly corner of said land; thence N. 89 • 58' 30" E., parallel with the southerly line of the north 30 acres of the W. 1/2 of the N.E. 1/4 of said Section 12, a distance of 167.00 feet to the TRUE POINT OF BEGINNING of this description; thence continuing N. 89° 58' 30" E., to the southwesterly line of the 110.00-foot strip of land described under Parcel 3 in deed to the State of California recorded in Book 19658 page 99 of Official Records of said County; thence along said southwesterly line S. 30° 27' 35" E., to the south line of the land described as Parcel "A" under Parcel No. 37 in deed to Anna S. Rheiner, re-corded June 2, 1923 as Document No. 256 in Book 2239 at page 211 of Official Records of said County; thence along said south line S. 89° 58' 30" W. to a line bearing S. 0° 04' 30" E. from the True Point of Beginning; thence along said line N. 0° 04' 30" W. 102.51 feet more or less, to the True Point of Beginning. Accepted by the State of California, March 5, 1951 #3508 Copied by Schwartz, May 1, 1951; compared by Hostetler BY DILLON 3-14-52 33 PLATTED ON INDEX MAP NO. PLATTED ON CADASTRAL MAP NO. BY 788 PLATTED ON ASSESSOR'S BOOK NO. BY CROSS REFERENCED BY IWAMOTO 12-22-54. CHECKED BY E-104

Recorded in Book 35899, Page 295, Official Records, Mar. 27, 1951 Grantors: Francisco S. Mendoza and Emma G. Mendoza, h/w Grantee: <u>State of California</u> Nature of Conveyance: Grant Deed Date of Conveyance: February 14, 1951 M. M. 157 Consideration: (Accepted for public purposes) Granted for: Lot 13 in Block 6 of the Greenwell Tract, as per map recorded in Book 12, Page 70, of Miscellaneous Re-cords, in the office of the County Recorder of said Description: County. Accepted by the State of California, February 27, 1951 #3509 Copied by Schwartz, May 1, 1951; compared by Hostetler 9 BY Sollance 2-6-52 PLATTED ON INDEX MAP NO. BY PLATTED ON CADASTRAL MAP NO N.C. 8. 31 PLATTED ON ASSESSOR'S BOOK NO BY CROSS REFERENCED ΒY Ehnes CHECKED BY 5-4-55 Recorded in Book 35899, Page 345, Official Records, Mar. 27, 1951 Grantors: Edwin P. Sellen and Bird B. Sellen, h/w State of California Grantee: Nature of Conveyance: Grant Deed Date of Conveyance: February 6, 1951 M. M. 157 Consideration: Granted for: (Accepted for public purposes) Description: Lot 14 in Block 7 of the Greenwell Tract, as per map recorded in Book 12, Page 70 of Miscellaneous Records, in the office of the County Recorder of said County. Accepted by the State of California, February 28, 1951 #3510 Copied by Schwartz, May 1, 1951; compared by Hostetler PLATTED ON INDEX MAP NO. 9 BY Sollance 2-6-52 PLATTED ON CADASTRAL MAP NO. BY 31 PLATTED ON ASSESSOR'S BOOK NO. BY CHECKED BY CROSS REFERENCED BY Ehnes 5-4-55 Recorded in Book 35899, Page 272, Official Records, Mar. 27, 1951 Grantors: Frank H. Bandy and Louise G. Bandy, h/w Grantee: <u>State of California</u> Nature of Conveyance: Grant Deed Date of Conveyance: February 19, 1951 C.S.B. 1786-1 Consideration: (<u>Accepted for public purposes</u>) That portion of Lot 29 of El Monte Walnut Place, as Granted for: Description: per map recorded in Book 6, Page 104, of Maps, in the office of the County Recorder of said County, described as follows: Commencing at the intersection of the southwesterly line of said lot with the southerly line of Garvey Boulevard, as described in deed recorded in Book 11646, Page 134, of Official Records in the office of said Recorder; thence along said southerly line N. 81 ° 06' 10" E., 415.07 feet; thence S. 3° 15' 33" E., 125.61 feet to the TRUE POINT OF BEGINNING; thence parailel with the southerly line of Garvey Boulevard, S. 81° 06' 10" W. to a line drawn at right angles with the southeasterly line of said lot that passes through

a point in said southeasterly line, distant thereon, N. 41 ° 32' 55" E., 160.87 feet from the most southerly corner of said lot; thence along said right angle line, S. 48 ° 27' 05" E. to said southeasterly line; thence along said southeasterly line, N. 41 ° 32' 55" E., 70.00 feet, more or less, to a line drawn at right angles from said southeasterly line that passes through said TRUE POINT OF BEGINNING; thence along said right angle line, N. 48 • 27' 05" W. to said TRUE POINT OF BEGINNING. Accepted by the State of California, March 12, 1951 #3511 Copied by Schwartz, May 1, 1951; compared by Hostetler 46 BY Parsons 1/14/52 PLATTED ON INDEX MAP NO. PLATTED ON CADASTRAL MAP NO. BY 782-1 PLATTED ON ASSESSOR'S BOOK NO. BY

CHECKED BY

BY GARCIA 11-28-52 CROSS REFERENCED

Recorded in Book 35899, Page 276, Official Records, Mar. 27, 1951 Grantors: J. Lucas Wise and Berna B. Wise, h/w State of California Grantee: Nature of Conveyance: Grant Deed Date of Conveyance: November 8, 1950 C.S.B-1690-3 Consideration: Granted for: Freeway That portion of Lot 145 of Tract No. 4704, as per map recorded in Book 50 at Page 45 of Maps, in the Description:

office of the County Recorder of said County, des-

cribed as follows: Beginning at a point on the westerly line of said lot, distant thereon S. 0° 25' 00" E., 34.86 feet from the northwesterly corner of said lot; thence along said westerly line, N. 0° 25' 00" W., a distance of 34.86 feet to said northwesterly corner; thence along the norther-ly line of said lot, N. 89° 11' 40" E., to the northeasterly cor-ner thereof; thence along the easterly line of said lot, S. 0° 25' 00" E., a distance of 32.43 feet to the intersection thereof with a curve, concave Southerly, having a radius of 1174.00 feet; thence Westerly along said curve from a tangent which bears S. 87° 38' 23" W., through an angle of 2° 26' 37", an arc distance of 50.07 feet to the said point of beginning. EXCEPTING therefrom the northerly 32.00 feet thereof.

This conveyance is made for the purposes of a freeway. Accepted by the State of California, February 27, 1951 #3512 Copied by Schwartz, May 1, 1951; compared by Hostetler

PLATTED	ON INDEX MAP NO. 8	BY DUTC H 11-19-51
PLATTED (ON CADASTRAL MAP NO.	ВҮ
PLATTED	on Assessor's book no. 450-1	BY
CHECKED	BY CROSS REFERENCED	BY G.E. REID 10.24.51

E-I04

Recorded in Book 35936, Page 35, Official Records, Mar. 30, 1951 Grantors: John Vandergiessen, Jr., and Ella Vandergiessen, h/w State of California Grantee: Nature of Conveyance: Grant Deed C.S.B-2038 Date of Conveyance: January 19, 1951 Consideration: Granted for: <u>Highway</u> The northerly 20 feet of the easterly 50 feet of the westerly half of Lot 26 of Tract No. 4498, as per Description: map recorded in Book 49, page 20, of Maps, in the office of the County Recorder of said County. It is understood that the highway to be constructed on the above described parcel is to be divided by the construction of a central dividing strip with openings therein to be designated by public authority, and the grantors, for themselves, their suc-cessors or assigns, hereby waive any claim for damages to grant-ors' remaining property contiguous to the property hereby conveyed by reason of the construction of said central dividing strip. Accepted by the State of California, February 28, 1951 #3789 Copied by Schwartz, May 1, 1951; compared by Hostetler BY DILLON 3-14-52 33 PLATTED ON INDEX MAP NO. PLATTED ON CADASTRAL MAP NO. BY 351-1 PLATTED ON ASSESSOR'S BOOK NO. BY 4-8-52 CHECKED BY CROSS REFERENCED BY G.E.REID Recorded in Book 35934, Page 206, Official Records, Mar. 30, 1951 Grantors: Owen Vinzant and Alice Vinzant, h/w <u>State of California</u> Grantee: Nature of Conveyance: Grant Deed Date of Conveyance: March 5, 1951 C.S.B-2038 Consideration: Granted for: <u>Highway</u> The southerly 50 feet of the westerly 64.4 feet of Description: the easterly 509.2 feet measured from the westerly line of Cerritos Avenue, now Lakewood Boulevard, 60 feet wide, of Lot 17 in Block 19 of California Cooperative Colony Tract, as per map recorded in Book 21, pages 15 and 16, of Miscellaneous Records, in the office of the County Recorder of said County. The southerly line of said southerly 50 feet being coincident with the center line of that certain unnamed street, shown on map of said Tract, as dividing Blocks 19 and 29 thereon and shown as the center line of Artesia Avenue, 60 feet wide, on map of Tract No. 5023, recorded in Book 58, at page 1 of Maps, in the office of said Recorder. SUBJECT TO the rights of the public in and to the southerly 30 feet thereof included within the lines of said Artesia Avenue. It is understood that the highway to be constructed on the above described parcel is to be divided by the construction of a central dividing strip with openings therein to be designated by public authority, and the grantors, for themselves, their success-ors or assigns, hereby waive any claim for damages to grantors' remaining property contiguous to the property hereby conveyed by reason of the construction of said central dividing strip. Accepted by the State of California, March 14, 1951 #3790 Copied by Schwartz, May 1, 1951; compared by Hostetler. 33 BY DILLON 3-14-52 PLATTED ON INDEX MAP NO. PLATTED ON CADASTRAL MAP NO. PLATTED ON ASSESSOR'S BOOK NO. 397-2 BY BY Reid 4-8-52 CROSS REFERENCED CHECKED BY

Recorded in Book 35936, Page 68, Official Records, Mar. 30, 1951 Grantors: Charles E. Perkins and Maude Perkins, h/w Grantee: <u>State of California</u>

Nature of Conveyance: Grant Deed (FM. 11552-3)

Date of Conveyance: February 19, 1951 Consideration:

Granted for: Freeway

Description: That portion of the W. 1/2 of the N.E. 1/4 of Section 12, T. 3 S., R. 12 W., in the Rancho Santa Gertrudes, described as follows: Beginning at a point in the easterly line of the parcel of land conveyed to Allison G. Pickett by deed recorded in Book

522, at page 287 of Deeds, records of said County, distant along said easterly line, N. 0 \circ 04' 30" W., 392.80 feet from the southeasterly corner of said land conveyed to said Allison G. Pickett; thence along a line parallel with the southerly line of the northerly 30 acres of said W. 1/2 of the N.E. 1/4 of Section 12, N. 89° 58' 30" E., 263.25 feet to the southwesterly line of the ll0-foot strip of land described in the deed to the State of California recorded in Book 19547 at page 99 of Official Records of said County, the TRUE POINT OF BEGINNING of this description; thence along the southwesterly line of said ll0-foot strip, S. 30° 27' 35" E., 75.92 feet to the southerly line of the real property described in deed to Charles E. Perkins, et ux, recorded in Book 2317 at page 189 of said Official Records; thence N. 33° 53' 36" W., 78.84 feet to the northerly line of said real property described in said deed to Charles E. Perkins, et ux.; thence along said northerly line, N. 89° 58' 30" E., 56.43 feet to the True Point of Beginning.

This conveyance is made for the purposes of a freeway. Accepted by the State of California, March 13, 1951 #3791 Copied by Schwartz, May 1, 1951; compared by Hostetler

PLATTED ON INDEX MAP NO.33BYDillow3-14-52PLATTED ON GADASTRAL MAP NO.BYPLATTED ON ASSESSOR'S BOOK NO.708BYCHECKED BYCROSS REFERENCED BYIWAMOTO 12-22-54.

Recorded in Book 35936, Page 63, Official Records, Mar. 30, 1951 Grantors: A.L.Smith and Verdie Smith, h/w Grantee: <u>State of California</u> Nature of Conveyance: Grant Deed Date of Conveyance: February 15, 1951 (FM.11552-3) Consideration: Granted for: <u>Freeway</u> Description: That portion of the W.1/2 of the N.E. 1/4 of Section

Description: <u>That</u> portion of the W.1/2 of the N.E. 1/4 of Section 12, T. 3 S., R. 12 W., in the Rancho Santa Gertrudes, described as follows: Beginning at a point in the easterly line of the parcel of land conveyed to Allison G. Pickett by deed recorded in Book 522, at page 287 of Deeds, records of said County, distant along said easterly line, N. 00° 04' 30" W., 327.34 feet; thence along a line parallel with the southerly line of the north 30 acres of the said W. 1/2 of the N.E. 1/4 of Section 12, N. 89° 58' 30" E., 301.62 feet to the southwesterly line of the 110-foot strip of land described in deed to the State of California, recorded in Book 19568 at page 32 of Official Records of said County, the TRUE POINT OF BEGINNING of this description; thence along the southwesterly line of said 100-foot strip of land, S. 30° 27' 35" E., 61.52 feet to the easterly line of the real property described in Parcel A of deed to A.L.Smith, et ux, recorded in Book 2290 at page 204 of said

288 Official Records; thence along the easterly line of said Parcel A, S. 00° 02' 40" E., 12.42 feet to the southerly line of said Parcel A; thence along said southerly line, S. 89° 58' 30" W., 38.18 feet; thence N. 33° 53' 36" W., 78.84 feet to the northerly line of the said Parcel A: thence slows and parther a start of the said Parcel of the said Parcel A; thence along said northerly line, N. 89 • 58 30" E., 50.95 feet to the TRUE POINT OF BEGINNING. This conveyance is made for the purposes of a freeway. Conditions not copied. Accepted by the State of California, March 14, 1951 #3792 Copied by Schwartz, May 1, 1951; compared by Hostetler 33 BY D'LLON 3-14-52 PLATTED ON INDEX MAP NO. PLATTED ON CADASTRAL MAP NO. BY PLATTED ON ASSESSOR'S BOOK NO. ΒY 788 CHECKED BY CROSS REFERENCED BY IWAMOTO 12-22-54. Recorded in Book 35936, Page 144, Official Records, Mar. 30, 1951 Grantor: Sentous Holding Company State of California Grantee: Nature of Conveyance: Grant Deed (F.M. 20057) Date of Conveyance: February 19, 1951 -185 B-185 Consideration: 8- 914-2 Granted for: Public Highway That portion of Lot 3 of Tract No. 9883 as shown on Description: map recorded in Book 160, Pages 7 and 8 of Maps, in the office of the County Recorder of said County, included within a strip of land 53.00 feet.wide, the southwesterly line of which is coincident with the northeasterly line of Centinela Avenue, 50 feet wide, as shown on map of said Tract 9883. Conditions not copied. Accepted by the State of California, March 13, 1951 #3793 Copied by Schwartz, May 1, 1951; compared by Hostetler PLATTED ON INDEX MAP NO. 23 BY Parsons 1/31/52 PLATTED ON CADASTRAL MAP NO. BY PLATTED ON ASSESSOR'S BOOK NO. 33Z BY CROSS REFERENCED CHECKED BY BY Ehnes 6-22 - 55 Recorded in Book 35822, Page 260, Official Records, Mar. 16, 1951 Board of Public Works of The City of Los Angeles Grantor: Grantee: <u>The State of California</u> Nature of Conveyance: Grant Deed F. M. 11514-3 Date of Conveyance: November 1, 1950 Consideration: (Accepted for Public Purposes) Lot 18, Blk. 11, Highland Park Addition as per map Granted for: Description: recorded in Book 2, Pages 69 and 70 of Maps, Records of Los Angeles County. Accepted by the State of California, March 14, 1951 #3269 Copied by Schwartz, May 1, 1951; compared by Hostetler BY DILLON 2-15-52 8 PLATTED ON INDEX MAP NO. PLATTED ON CADASTRAL MAP NO. ΒY 514 PLATTED ON ASSESSOR'S BOOK NO. BY CROSS REFERENCED CHECKED BY BY Ehnes 6-22-55

Recorded in Book 35822, Page 426, Official Records, Mar. 16, 1951 Grantor: Board of Public Works of The City of Los Angeles Grantee: <u>The State of California</u> Nature of Conveyance: Grant Deed F.M. 11514 - 3 Date of Conveyance: December 15, 1950 Consideration: (<u>Accepted for public purposes</u>) Lot 19, Blk. 11, Highland Park Addition as per map Granted for: Description: recorded in Book 2, Pages 69 and 70 of Maps, Records of Los Angeles County. Accepted by the State of California, March 14, 1951 May 1, 1951; compared by Hostetler #3270 Copied by Schwartz, PLATTED ON INDEX MAP NO. BY PLATTED ON CADASTRAL MAP NO. ΒY PLATTED ON ASSESSOR'S BOOK NO. 51à BY CHECKED BY CROSS REFERENCED BY Ehnes 6-22-55 Recorded in Book 35822, Page 428, Official Records, Mar. 16, 1951 Grantor: Board of Public Works of The City of Los Angeles Grantee: <u>The State of California</u> Nature of Conveyance: Grant Deed Date of Conveyance: October 10, 1950 F.M. 11514-3 Consideration: (Accepted for Public Purposes) Granted for: Lot 20, Blk, 11, Highland Park Addition as per map recorded in Book 2, Pages 69 and 70 of Maps, Records Description: of Los Angeles County. Accepted by the State of California, March 14, 1951 #3271 Copied by Schwartz, May 1, 1951; compared by Hostetler PLATTED ON INDEX MAP NO. BY PLATTED ON CADASTRAL MAP NO. BY BY PLATTED ON ASSESSOR'S BOOK NO. 514 CHECKED BY CROSS REFERENCED BY Ehnes 6-22-55 Recorded in Book 35822, Page 434, Official Records, Mar. 16, 1951 Grantor: Board of Public Works of The City of Los Angeles Grantee: <u>The State of California</u> Nature of Conveyance: Grant Deed F.M. 11514-3 Date of Conveyance: November 1, 1950 Consideration: (Accepted for Public Purposes) Granted for: Lot 21, Blk. 11, Highland Park Addition as per map recorded in Book 2, Pages 69 and 70 of Maps, Records Description: of Los Angeles County. Accepted by the State of California, March 14, 1951 #3272 Copied by Schwartz, May 1, 1951; compared by Hostetler PLATTED ON INDEX MAP NO. ΒY PLATTED ON CADASTRAL MAP NO. BY PLATTED ON ASSESSOR'S BOOK NO. BΥ 514 CROSS REFERENCED BY Ehnes CHECKED BY 6-22-55

E-104

290 Recorded in Book 35822, Page 431, Official Records, Mar. 16, 1951 Board of Public Works of The City of Los Angeles Grantor: Grantee: <u>The State of California</u> Nature of Conveyance: Grant Deed F.M. 11514-3 Date of Conveyance: October 10, 1950 Consideration: (<u>Accepted for public purposes</u>) Lot 13, Blk, 11, Highland Park Addition as per map recorded in Book 2, pages 69 and 70 of Maps, Records Granted for: Description: of Los Angeles County. Accepted by the State of California, March 14, 1951 #3273 Copied by Schwartz, May 1, 1951; compared by Hostetler PLATTED ON INDEX MAP NO. ΒY BY PLATTED ON CADASTRAL MAP NO. 514 PLATTED ON ASSESSOR'S BOOK NO. BY CROSS REFERENCED BY EHNES CHECKED BY 6-22-55 Recorded in Book 35936, Page 46, Official Records, March 30, 1951 Vera L. Catterlin, a single woman Grantor: State of California Grantee: Nature of Conveyance: Quitclaim Deed NIM133 Date of Conveyance: February 9, 1951 Consideration: Granted for: (Accepted for public purposes) Lot 58 of Washington Park, as shown on map recorded Description: in Book 11, Pages 74 and 75 of Maps, in the office of the County Recorder of said County. Accepted by the State of California, March 6, 1951 #3794 Copied by Schwartz, May 1, 1951; compared by Hostetler 41 BY DUTCH 3-3-52 PLATTED ON INDEX MAP NO. BY PLATTED ON CADASTRAL MAP NO. PLATTED ON ASSESSOR'S BOOK NO 224 ΒY CHECKED BY CROSS REFERENCED BYW. J. Poggione 12-18-54 Recorded in Book 35936, Page 138, Official Records, Mar. 30, 1951 Clara C. Shoop McCauley, a widow, who acquired title Grantor: as Clara C. Shopp, a single woman 1 Grantee: <u>State of California</u> Nature of Conveyance: Grant Deed Date of Conveyance: February 9, 1951 MM133 Consideration: Granted for: (<u>Accepted for public purposes</u>) Description: Lot 58 of Washington Park, as shown on map recorded in Book 11, Pages 74 and 75 of Maps, in the office of the County Recorder of said County. Accepted by the State of California, March 6, 1951 #3795 Copied by Schwartz, May 1, 1951; compared by Hostetler ŧ 41 BY DUTCH- 3-3-52 PLATTED ON INDEX MAP NO. PLATTED ON CADASTRAL MAP NO. BΥ PLATTED ON ASSESSOR'S BOOK NO 224 BY BYW.J. Poggione 12-18-54 CHECKED BY CROSS REFERENCED 1

Recorded in Book 35936, Page 128, Official Records, Mar. 30, 1951 Hanna K. Behning Nelson, also known as Hannah K. Grantor: Behning Nelson, a married woman, who acquired tithe as Hannah K. Behning, an unmarried woman, and Oscar E. Nelson, her husband Grantee: <u>State of California</u> Nature of Conveyance: Grant Deed MM133 Date of Conveyance: March 26, 1951 Consideration: Granted for: (<u>Accepted for public purposes</u>) Lot 57 of Washington Park, as shown on map recorded in Book 11, Pages 74 and 75, of Maps, in the office of the County Recorder of said County. Description: Accepted by the State of California, March 29, 1951 #3796 Copied by Schwartz, May 1, 1951; compared by Hostetler PLATTED ON INDEX MAP NO. 41 BY DUTCH- 3-3-52 PLATTED ON CADASTRAL MAP NO. BY PLATTED ON ASSESSOR'S BOOK NO. 224 BY CHECKED BY CROSS REFERENCED BYN. J. Poggione 12-18-54 Recorded in Book 35936, Page 150, Official Records, Mar. 30, 1951 Grantor: Howard C. Smith and Roberta M. Smith, h/w Grantee: <u>State of California</u> Nature of Conveyance: Grant Deed Date of Conveyance: January 25, 1951 M.M. 139 Consideration: Granted for: Public Highway That portion of the East half of the Southeast Description: quarter of Section 10, T. 5N., R. 11 W., S.B.B. & M., according to the official plat of the survey of said land on file in the Bureau of Land Management included within a strip of land 100.00 feet wide, being 50.00 feet wide on each side of the following described center line: Beginning at a 3/4-inch iron pipe set at the inter-section of the south line of said Section 10, with the center line of Fort Tejon Road, 40 feet wide, as declared a public highway and dedicated to the use of the public by the Board of Supervisors of said County by Resolution filed in Road Book 17, pages 286, et seq., said 3/4-inch iron pipe being distant S. 89° 59' 21" W., 632.54 feet from a 2-inch iron pipe marking the southeast corner of said Section, as shown on County Surveyors Map No. 8062-1, on file in the office of the County Surveyor of said County; thence along said center line, N. 29 ° 27' 55" W., 385.02 feet, and N. 29 ° 09' 55" W., 446.98 feet to the point of tangency with a curve concave Southwesterly, having a radius of 2000 feet; thence, leaving said center line, Northwesterly along said curve through an angle of 19° 49' 45", an arc distance of 692.17 feet. Subject to the rights of the public over and across Fort Tejon Road. Accepted by the State of California, February 27, 1951 #3797 Copied by Schwartz, May 1, 1951; compared by Hostetler 65 BY PARSONS 3/21/52 PLATTED ON INDEX MAP NO. BY PLATTED ON CADASTRAL MAP NO. PLATTED ON ASSESSOR'S BOOK NO. 126 BY CROSS REFERENCED BY Ehnes CHECKED BY 6-20-55

ŧ

٩.

291

E-104

292

292	
Recorded in Book 35936, Page 154, Official Records, Mar. 30, 1951 Grantors: Albert J. Olander and Gertrude S. Olander, h/w Grantee: <u>State of California</u> Nature of Conveyance: Grant Deed Date of Conveyance: January 17, 1951 C.S.B-1690-3	
Consideration: Granted for: Freeway	
Description: That portion of Lot 139 of Tract No. 4704, as per map recorded in Book 50 at Page 45 of Maps, in the office of the County Recorder of said County, des- cribed as follows: Beginning at the intersection of the westerly line of said lot with a line paral- lel with and distant 32.00 feet Northerly, measured at right angles, from the southerly line of said lot; thence Easterly along said parallel line, a distance of 32.04 feet; thence Westerly along a curve, concave Northerly, tangent to last described course and having a radius of 1174.00 feet, through an angle of 1°33' 51", an arc distance of 32.05 feet to a point on said westerly line, distant thereon 0.44 feet Northerly from the said point of beginning; thence Southerly along said westerly line, 0.44 feet to the said point of beginning. This conveyance is made for the purposes of a freeway. Conditions not copied. Accepted by the State of California, February 28, 1951 #3798 Copied by Schwartz, May 1, 1951; compared by Hostetler	
PLATTED ON INDEX MAP NO. 8 BY DILON 2-15-52	
PLATTED ON CADASTRAL MAP NO. BY	
PLATTED ON ASSESSOR'S BOOK NO. 450-1 BY	
CHECKED BY CROSS REFERENCED BY G.E. Reid 10.24.51	
Recorded in Book 35936, Page 147, Official Records, Mar. 30, 1951 Grantor: KTTV, Inc., a corporation Grantee: <u>State of California</u> Nature of conveyance: Grant Deed MM. 149 Date of Conveyance: January 19, 1951 Consideration: Granted for: <u>Freeway</u> Description: That portion of Lot 5 of Tract No. 4628, as per map recorded in Book 52, Page 76, of Maps, in the office of the County Recorder of said County, described as follows: Beginning at the northeasterly corner of said lot; thence Westerly along the northerly line of said lot a distance of 15.00 feet; thence Southeasterly in a direct line to a point in the easterly line of said lot, distant Southerly thereon 15.00 feet from said northeasterly corner; thence Northerly along said easterly line a distance of 15.00 feet to said point of beginning. This conveyance is made for the purposes of a freeway. Conditions not copied.	· · · · · · · · · · · · · · · · · · ·
Accepted by the State of California, February 20, 1951	
Accepted by the State of California, February 20, 1951 #3799 Copied by Schwartz, May 1, 1951; compared by Hostetler.	•
Accepted by the State of California, February 20, 1951 #3799 Copied by Schwartz, May 1, 1951; compared by Hostetler. PLATTED ON INDEX MAP NO. 40 BY DILLON 1-24-52	
Accepted by the State of California, February 20, 1951 #3799 Copied by Schwartz, May 1, 1951; compared by Hostetler. PLATTED ON INDEX MAP NO. 40 BY DILLON 1-24-52 PLATTED ON CADASTRAL MAP NO. BY	
Accepted by the State of California, February 20, 1951 #3799 Copied by Schwartz, May 1, 1951; compared by Hostetler. PLATTED ON INDEX MAP NO. 40 BY DILLON 1-24-52 PLATTED ON CADASTRAL MAP NO. BY	
Accepted by the State of California, February 20, 1951 #3799 Copied by Schwartz, May 1, 1951; compared by Hostetler. PLATTED ON INDEX MAP NO. 40 BY DILLON 1-24-52 PLATTED ON CADASTRAL MAP NO. BY PLATTED ON ASSESSOR'S BOOK NO. 295 BY	

 $\sqrt{}$

 $\overline{\mathbf{V}}$

Recorded in Book 35936, Page 124, Official Records, Mar. 30, 1951 Grantor: KTTV, Inc., a corporation Grantee: <u>State of California</u> Nature of Conveyance: Grant Deed M.M. 149 Date of Conveyance: January 19, 1951 Consideration: Granted for: (<u>Accepted for public purposes</u>) Description: Lot 7 of Tract No. 4628 as per map recorded in Book 52, Page 76 of Maps, in the office of the County Recorder of said County. Accepted by the State of California, February 9, 1951 #3800 Copied by Schwartz, May 1, 1951; compared by Hostetler BY DILLON 1-24-52 PLATTED ON INDEX MAP NO. . 40 PLATTED ON CADASTRAL MAP NO. ΒY PLATTED ON ASSESSOR'S BOOK NO. 295 BY BYGarcia 10-7-52 CROSS REFERENCED CHECKED 'BY Recorded in Book 35922, page 159, Official Records, March 29, 1951 Grantor: George W. Taylor and Lulia G. Taylor, husband and wife. State of California Grantee: Nature of Conveyance: Grant Deed Date of Conveyance: February 8, 1951 CSB 2037-2 Consideration: (Accepted for Public Purposes) Lot 60 of Pomona Land and Water Company's Resubdivi-sion of Block "H" of the Palomares Tract, as per map recorded in Book 28, at page 22, of Miscellaneous Records in the office of the County Recorder of said Granted for: Description: County. Accepted by the State of California February 27, 1951 #3537 Copied by McWatters May 2, 1951; Compared by Hostetler. 49 BY DUTCH 2-20-52 PLATTED ON INDEX MAP NO. PLATTED ON CADASTRAL MAP NO. BY 340-1 BY PLATTED ON ASSESSOR'S BOOK NO. CHECKED BY CROSS REFERENCED BY GARCIA 12-5-52 Recorded in Book 35922, page 149, Official Records, March 29, 1951 Los Nietos Company Grantor: Grantee: <u>State of California</u> Nature of Conveyance: Quitclaim Deed C.S.B.2401-3 Date of Conveyance: February 7, 1951 Consideration: Granted for: Freeway Description: That portion of the S. 1/2 of the S. 1/2 of Section 13, T. 3 N., R. 16 W., S.B.B. & M., according to the official plat of the survey of said land on file in the bureau of Land Management, described as follows: Beginning at a point on the west line of said Section 13, distant N. 0°22'50"'E., 674.33 feet from a Los Angeles County Surveyor's monument marking the southwest corner thereof; thence N. 0°22'50" E., along said west line 433.82 feet to the intersection thereof with a curve in the northeasterly line of that certain 100-foot strip of land described in deed to said State, recorded in Book 7236, page **E-104**

294

287 of Official Records of said County, said curve being concave Southwesterly, having a radius of 1050 feet; thence Southeasterly along said curve from a tangent bearing S. 53°55'11" E., through an angle of 13°38'36", an arc distance of 250.03 feet; thence along the northeasterly line of said 100-foot strip of land, S. 40°16'35" E., 111.47 feet; thence leaving said northeasterly line S. 77°09'32" E., 84.64 feet; thence 6. 35°35'25" E., 183.67 feet; thence S. 66°08'43" E., 646.56 feet; thence N. 70°57'38" E., 82.00 feet; thence S. 25°39'11" E., 145.78 feet; thence S. 10°14'39" W., 127.24 feet; thence S. 56°37'00" E., 325.00 feet; thence N. 51°49'07" E., 75.89 feet, thence S. 70°48'03" E., 93.86 feet; thence S. 49°49'03" E., 54.76 feet to a point in the south line of said section, said point being distant thereon S. 89°50'35" E., 1622.47 feet from said southwest corner of Sec. 13; thence along said south line N. 89° 50'35" W., 595.17 feet; thence N. 34°55'13" W., 186.01 feet to the easterly terminus of a curve in the Southeasterly line of said 100-foot strip of land, said curve being concave Northeasterly, having foot strip of land, said curve being concave Northeasterly, having a radius of 1050 feet; thence Northwesterly along said curve; from a tangent bearing N. 71°04' W., through an angle of 30°47'30" an arc distance of 564.29 feet to the northwesterly terminus of same; thence N. 84°38'59" W., 89.97 feet; thence N. 61°08'50" W., 419.24 feet to the point of beginning.

This conveyance is made for the purposes of a freeway.

62

BY

BY

Conditions not copied. Accepted by the State of California March 12, 1951 #3539 Copied by McWatters May 2, 1951; Compared by Hostetler.

PLATTED ON INDEX MAP NO. PLATTED ON CADASTRAL MAP NO.

175 PLATTED ON ASSESSOR'S BOOK NO.

CHECKED BY

BY GARCIA 1-14-53

BY PARSONS 3/25752

Recorded in Book 35922, page 152, Official Records, March 29, 1951 Nola Watson, a widow Grantor: Grantee: C.S.B. 2401-3 <u>State of California</u> Nature of Conveyance: Grant Deed Date of Conveyance: December 14, 1950 Consideration: Granted for: Freeway Description:

CROSS REFERENCED

That portion of the south half of the south half of Section 13, T. 3 N., R. 16 W., S.^{B.B.} & M., according to the official plat of the survey of said land on file in the Bureau of Land Management, described as follows:

Beginning at a Los Angeles County **Surveyor's** Monument marking the southwest corner of said Section 13; thence along the westerly line of said section, N. 0°22'50" E., 1108.15 feet to the intersection thereof with a curve in the northeasterly line of that certain 100-foot strip of land described in deed to the State of California, foot strip of land described in deed to the State of California, recorded in Book 7236, page 287, of Official Records, in the office of the County Recorder of said County, said curve being concave Southwesterly and having a radius of 1050.00 feet; thence South-easterly along said curve, from a tangent bearing S. 53°55'11" E., through an angle of 13°38'36", a distance of 250.03 feet; thence continuing along said northeasterly line, S. 40°16'35" E., 111.47 feet; thence leaving said northeasterly line, S. 77°09'32" E., 84.64 feet; thence S. 35°35'25" E., 183.67 feet; thence S. 66°08'43" E., 646.56 feet; thence N. 70°57'08" E., 82.00 feet; thence S. 25°39' 11" E., 145.78 feet; thence S. 10°14'39" W., 127.24 feet; thence S. 56°37'00" E., 325.00 feet; thence N. 51°49'07" E., 75.89 feet; thence S. 70°48'03" E., 93.86 feet; thence S. 49°49'03" E., 54.76 feet to the south line of said section; thence along said south line, N. 89°50'35" W., 1622.47 feet to the point of beginning. Subject to an easement for State Highway purposes and the right and privilege to extend excavation and embankment slopes as granted to the State of California by deed recorded in Book 7236, page 287, of Official Records, in the office of the County Recorder of said County. This conveyance is made for the purpose of a freeway and the grantor hereby releases and relinquishes to the grantee any and all abutter's rights of access appurtement to grantor is remaining

grantor hereby releases and relinquishes to the grantee any and all abutter's rights of access, appurtenant to grantor's remaining property, in and to said freeway. Conditions not copied.

Accepted by the State of California March 12, 1951 #3540 Copied by McWatters May 2, 1951; Compared by Hostetler.

PLATTED ON INDEX MAP NO.G2 BY PARSONS 3/25/52PLATTED ON CADASTRAL MAP NO.BYPLATTED ON ASSESSOR'S BOOK NO.175PLATTED BYCROSS REFERENCEDCHECKED BYCROSS REFERENCED

Recorded in Book 35939, page 365, Official Records, April 2, 1951 Grantor: N. Persis Pounds Grantee: <u>State of California</u> Nature of Conveyance: Grant Deed C.S. B. 1823-3 Date of Conveyance: July 10, 1950 Consideration: \$50,000.00 Granted for: Description: Late Thinty two (22) Thinty three (22)

Description: Lots Thirty-two (32), Thirty-three (33), Thirty-four (34), and Thirty-five (35) of the Moss Tract, Sheet No's 1 & 2, in the City of Santa Monica, County of Los Angeles, State of California, as per map recorded in Book 36, pages 64 and 65 of Maps, in the office of the County Recorder of said Los Angeles County.

Together with any and all of the Grantor's right, title and interest in and to any lands formed seaward of and adjacent to the above-described property.

Accepted by the State of California August 28, 1950 #1589 Copied by McWatters May 3, 1951; Compared by Hostetler.

PLATTED ON INDEX MAP NO. 21 BY Gester 1-17-52

PLATTED ON CADASTRAL MAP NO.BYPLATTED ON ASSESSOR'S BOOK NO.32.77BY

CHECKED BY

CROSS REFERENCED

Ehnes 6-22-55

ΒY

Recorded in Book 35947, page 169, Official Records, April 2, 1951 Grantor: Roy I. Baldwin, Evelyn V. Bakwin, husband and wife. Grantee: The State of California M.M.157

E-104

Nature of Conveyance: Grant Deed Date of Conveyance: February 9, 1951 Consideration: Accepted for Public Purposes) Granted for: Lot 16, Block 6, City Centre Tract, City of Los Description: Angeles, County of Los Angeles, recorded in Book 13, page 11 of Miscellaneous Records. Accepted by the State of California March 5, 1951 #3237 Copied by McWatters May 3, 1951; Compared by Hostetler. PLATTED ON INDEX MAP NO. 9 BY Sollance 2-6-52 PLATTED ON CADASTRAL MAP NO. BY PLATTED ON ASSESSOR'S BOOK NO. 30 BY CROSS REFERENCED CHECKED BY BY Ehnes 5-4-55

Recorded in Book 35947, page 142, Official Records, April 2, 1951 Grantor: Norbert R. Nettleship, Althea White Nettleship, also

known as M. Althea White Nettleship, husband and wife. <u>State of California</u> <u>Conveyence</u>: Grant Deed (The purpose of this Document Grantee: <u>State of California</u> Nature of Conveyance: Grant Deed Date of Conveyance: March 29, 1951 is to correct inaccuracies Consideration: Granted for: Description:

vance: March 29, 1951 in that certain deed Recorded in O.R. 35351-303. See E-104-123) <u>PARCEL 1:</u> That portion of the northwest 1/4 of the Southeast 1/4 and of the Northeast 1/4 of the South-west 1/4 of Section 25, Township 1 north, R. 18 W. S.B.B. & M, included within a strip of land 160 feet wide being 80 feet wide on each side of the following described

center line: Beginning at a point in the easterly line of said section 25, distant N. 0°05'41" E. 160.61 feet from the east 1/4 corner of said Section 25; thence S. 68°27'34" W., a distance of 998.14 feet to Engineer's Station 253 plus 81.38 B.C. (said station and all stations thereinafter mentioned being state Highway Engineer's Center line stations of this description); thence westerly along a curve, concave northerly, tangent to last described course having a radius of 3000 feet, through an angle of 7°42'27" an arc distance of 403.56 feet to station 257 plus 84.94 acpoint approximately in reasterly ? line of said northwest 1/4 of the southeast 1/4 distant southerly along said easterly line 334.54 feet more or less from the north-east corner of said northwest 1/4 of southeast 1/4; thence contin-uing westerly along said curve through an angle of 10°33'33" an arc distance of 552.88 feet to station 263 plus 37.82 E.C. thence tan-gent S. 86°43'34" West a distance of 907.03 feet to station 272 plus 144 85 B C thence westerly along a curve concerve southerly plus 44.85 B.C. thence westerly along a curve concave southerly tangent to last described course having a radius of 6000 feet, through an angle of 6°31'00" an arc distance of 682.42 feet to sta-tion 279 plus 27.27 E.C. thence tangent South 80°12'34" W. a dis-tance of 505.69 feet to station 284 plus 32.96 to a point approximately in westerly line of said Northeast 1/4 of southwest 1/4 distant southerly along said westerly line 655 feet more or less from horthwest corner of said northeast 1/4 of southwest 1/4 thence continuing S. 80°12'34" West a distance of 466.75 feet to Station 288 plus 99.71 B.C. thence westerly along a curve concave northerly tangent to last described course having a radius of 1800 feet through an angle of 17°51'33" an arc distance of 561.06 feet to Station 294 plus 60.77 E.G. a point in southeasterly line of

Ro Las Virgenes, distant along said southeasterly line N. 48°29'30" E. 389.42 feet from intersection of west line of said section 25 with said southeasterly line. Excepting that portion of said northwest 1/4 of southeast 1/4 lying northerly of centerline of Ventura Boulevard, 100 feet wide, as described in deed recorded December 10, 1929 in Book 9593, page 147 of Official Records. PARCEL 2: That portion of said Northwest 1/4 of Southeast

PARCEL 2: That portion of said Northwest 1/4 of Southeast 1/4 and of said Northeast 1/4 of southwest 1/4 and that portion of Bovernment Lot 3 of said Section 25, described as follows:

Beginning at the intersection of the southerly line of the 160 foot strip of land therein above described in parcel 1 with easterly line of said northwest 1/4 of southeast 1/4 thence southerly along said easterly line a distance of 28.74 feet; thence along a line S. 79°38'10" W. a distance of 604.47 feet to point of tangency thereof with a 2050 foot radius curve in southerly line of said said Ventura Boulevard; thence westerly along said curve through an angle of 15°27'25" an arc distance of 553.04 feet to westerly terminus thereof; thence tangent N. 84°54'125" W. a distance of 182.76 feet; thence leaving said southerly line S. 58°34'09" W. a distance of 147.26 feet; thence S. 82°31'35" W. a distance of 363.96 feet; thence N. 79°21'22" W. a distance of 312.23 feet to point in a 1950 foot radius curve in said southerly line; thence westerly along said curve through an angle of 7°28'21" an arc length of 254.31 feet to westerly terminus thereof; thence tangent S. 66°02'05" W. a distance of 238.80 feet; thence westerly along southerly line of land described in said deed to state of California being curved concave northerly having a radius of 2050 feet through an angle of 2°30'44" an arc distance of 89.97 feet to easterly line of gtate highway 60 feet wide as described in deed recorded in book 5826, page 320 of deeds, thence leaving said southerly line N. 24°43'53" W. a distance of 100.17 feet to the northerly line of land described in said first mentioned deed; thence N. 9°47'26" W. a distance of 33.98 feet to the said southerly line of said 160 foot strip of land; thence in a general easterly direction along said southerly line through the various courses, curves and distances therein to the **Feint of Beginning**, **Excepting** therefrom that portion of Government

Point of Beginning, Excepting therefrom that portion of Government Lot 3 lying northerly of the centerline of ventura Boulevard 100 feet wide as described in said first above mentioned deed.

PARCEL 3: That portion of said Northeasterly 1/4 of southwest 1/4 included within the following described boundaries. Beginning at the intersection of the East line of said North-

Beginning at the intersection of the Last line of said Northeast 1/4 of the southwest 1/4 paralled with northerly line of thereinabove described 160 foot strip of land; thence along said East line N. 0°21'35" E. a distance of 226.44 feet; thence S. 51° 19'45" W. a distance of 273.20 feet; thence S. 81°09'19" W. a distance of 1249.22 feet, thence S. 9°47'26" E. a distance of 56.62 feet to said northerly line; thence easterly along said northerly line to the Point of beginning.

Excepting from above described parcels the interest in and to those portions conveyed to Los Angeles County, by deed recorded in book 6235, page 140 of Deeds.

SUBJECT TO Easements for Highway purposes upon those portions of parcels 1 and 2 above as granted to state of california by said aforementioned deeds.

		This conveyar	nce is made for the	purpose of a freeway.
	Accepted	l by the State	of California April	2, 1951
-	and the second s			mpared by Hostetler.
	PLATTED	ON INDEX MAP I	NO. 19	BY Parson 1/31/52
	PLATTED	ON CADASTRAL N	MAP NO.	BY
	PLATTED	ON ASSESSOR'S	BOOK NO. 176	ВХ
	SHECKED	BM	CROSS REFERENCED	BIRUNCO 6-28-51

E-104

298 Torrens Doc. 8545-T, Entered on Cert. ZD-102375, March 16, 1951 Grantor: Dorathea A. McNally, a widow State of California Grantee: Nature of Conveyance: Grant Deed MM133 Date of Conveyance: January 18, 1951 Consideration: Granted for: (<u>Accepted for public purposes</u>) Description: Lot 51 of Washington Park, as shown on map recorded in Book 11, Pages 74 and 75, of Maps, in the office of the County Recorder of said County. Accepted by the State of California, February 13, 1951 #8545-T Copied by Schwartz, May 3, 1951; compared by Hostetler 41 BY DUTCH 3-3-52 PLATTED ON INDEX MAP NO. BY. PLATTED ON CADASTRAL MAP NO. PLATTED ON ASSESSOR'S BOOK NO. 224 BY CROSS REFERENCED BYW. J. Poggione 12-18-54 CHECKED BY Torrens Doc. 8906-T, Entered on Cert. ZD-102496, March 20, 1951 Grantors: Robert E. Robbins and Dona M. Robbins, h/w Grantee: <u>State of California</u> Nature of Conveyance: Grant Deed MM 133 Date of Conveyance: January 26, 1951 Consideration: Granted for: (Accepted for public purposes) Lot 50 of Washington Park, as shown on map recorded Description: in Book 11, Pages 74 and 75 of Maps, in the office of the County Recorder of said County. Accepted by the State of California, February 15, 1951 #8906-T Copied by Schwartz, May 3, 1951; compared by Hostetler 41 BY DUTCH 3-3-52 PLATTED ON INDEX MAP NO. PLATTED ON CADASTRAL MAP NO. BY PLATTED ON ASSESSOR'S BOOK NO. 226 BY CHECKED BY CROSS REFERENCED BYN. J. Poggione 12-18-54 Recorded in Book 35968, Page 63, Official Records, April 4, 1951 Entered in Judgment Book 2255, Page 143, April 2, 1951 THE STATE OF CALIFORNIA, acting by and through the State Public No. 580057 FINAL ORDER AND DECREE OF Works Board, Plaintiff, CONDEMNATION AS TO PARCEL 2 VS. LYMAN G. BERG and EVELYN M. BERG, M.R. 32-18 husband and wife, et al., Defendants. IT IS NOW ORDERED, ADJUDGED AND DECREED that the fee simple title to Parcel 2, hereinafter described, for the public purpose described in the complaint of plaintiff heretofore filed in the above-entitled proceeding, be and the same is finally condemned for the public use and purpose set forth in said complaint, and the plaintiff, the State of California, is hereby declared to be the sole owner of the real property hereinafter described; That the public purpose for which the fee simple title as to said property hereinbefore referred to and hereinafter described

is required is for use as additional land for the Norwalk State Hospital, Department of Mental Institutions. The property hereinabove referred to is all that certain real property, referred to in the complaint herein as Parcel 2, situate, lying and being in the County of Los Angeles, State of California, particularly described as follows: to wit: South one-half of the South one-half of the Southwest quarter of the Northeast quarter of Section 7, Township 3 South, Range 11 West, S.B.B. & M., in the Rancho Santa Gertrudes as per map re-corded in Book 1, Page 502, of Miscellaneous Records of Los Angeles Balance not copied. County. Done in this 2nd day of April, 1951. W. Turney Fox s/ Judge of the Superior Court #2219 Copied by Schwartz, May 7, 1951; compared by Hostetler 33BY So//ance 10-4-51 PLATTED ON INDEX MAP NO. PLATTED ON CADASTRAL MAP NO. BY PLATTED ON ASSESSOR'S BOOK NO. 429 BY CHECKED BY CROSS REFERENCED BY O.K. Ehnes 6-22-55 Recorded in Book 35970, Page 439, Official Records, Apr. 4, 1951 George W. Heaton and Minnie May Heaton, h/w, also Grantors: known as Geo.W.Heaton and Minnie M. Heaton, h/w State of California Grantee: Nature of Conveyance: Grant Deed Date of Conveyance: February 6, 1951C.S.B. 1886-4 Consideration: (Accepted for public purposes) The southerly 5 feet of Lot 15 of Tract No. 9603, as Granted for: Description: per map recorded in Book 155, at Page 11, of Maps, in the office of the County Recorder of said County. It is understood that State Road VII-LA-175-LBCH (Artesia Street) abutting the above described land is to be divided by the construction of a central dividing strip with openings therein to be designated by public authority, and the grantors herein for themselves, their successors or assigns hereby waive any claim for damages to grantors' remaining property, con-tiguous to the property herein conveyed, by reason of the construction of said central dividing strip. Accepted by the State of California, February 28, 1951 #3245 Copied by Schwartz, May 7, 1951; compared by Hostetler 32 BY Sollance 2-26-52 PLATTED ON INDEX MAP NO. BY PLATTED ON CADASTRAL MAP NO. - 820 PLATTED ON ASSESSOR'S BOOK NO. BY CHECKED BY CROSS REFERENCED BY GARCIA 10-22-52 Recorded in Book 35970, Page 442, Official Records, Apr. 4, 1951 Grantors: Armand A.Beltramo and Catherine M. Beltramo, h/w State of California Grantee: Nature of Conveyance: Grant Deed Date of Conveyance: March 3, 1951 C.S.B-2038 Consideration: Public Highway Granted for: The southerly 50 feet of the easterly 64.4 feet of Description: the westerly 128.8 feet of the easterly 638 feet measured from the westerly line of Cerritos Avenue,

1

E-104

300

now Lakewood Boulevard, 60 feet wide, of Lot 17 in Block 19 of California Cooperative Colony Tract, as per map recorded in Book 21, pages 15 and 16 of Miscellaneous Records, in the office of the County Recorder of said County. The southerly line of said southerly 50 feet being coincident with the center line of that certain unnamed street, shown on map of said Tract, as dividing Blocks 19 and 29 thereon and shown as the center line of Artesia Avenue, 60 feet wide, on map of Tract No. 5023 recorded in Book 58 at page 1 of Maps, in the office of said Recorder. SUBJECT TO the rights of the public in and to the

southerly 30 feet thereof included within the lines of said Conditions not copied. Artesia Avenue.

Accepted by the State of California, March 14, 1951 #3246 Copied by Schwartz, May 7, 1951; compared by Hostetler

BY DILLON 3-14-52 33 PLATTED ON INDEX MAP NO.

PLATTED ON CADASTRAL MAP NO. BY

PLATTED ON ASSESSOR'S BOOK NO. -337-Z BY

BY GEReid 4.8.52 CHECKED BY CROSS REFERENCED

Recorded in Book 35970, Page 436, Official Records, Apr. 4, 1951 Grantor: Jewell Kraft, a widow

Grantee: <u>State of California</u> Nature of Conveyance: Grant Deed

C.S.B-2038 Date of Conveyance: March 5, 1951 Consideration:

Granted for: Description:

Public Highway The southerly 50 feet of the westerly 64.4 feet of the easterly 638 feet measured from the westerly line of Cerritos Avenue, now Lakewood Boulevard, 60 feet wide, of Lot 17 in Block 19 of the California Cooper-

ative Colony Tract, as per map recorded in Book 21, pages 15 and 16 of Miscellaneous Records, in the office of the County Recorder of said County. The southerly line of said southerly 50 feet being coincident with the center line of that certain unnamed street, shown on map of said Tract as dividing Blocks 19 and 29 thereon and shown as the center line of Artesia Avenue, 60 feet wide, on map of Tract No.5023, recorded in Book 58, at page 1 of Maps, in the office of said Recorder. SUBJECT TO the rights of the public in and to the southerly 30 feet thereof included within the lines of said Artesia Avenue. Conditions not copied.

Accepted by the State of California, March 16, 1951 #3247 Copied by Schwartz, May 7, 1951; compared by Hostetler

BY DILLON 3-14-52 PLATTED ON INDEX MAP NO. 33 PLATTED ON CADASTRAL MAP NO. BY PLATTED ON ASSESSOR'S BOOK NO. 327-2 BY G.E.Reid 4+8-52 CHECKED BY BY CROSS REFERENCED