Recorded in Book 39030 Page 43, Official Records, May 27, 1952 Grantor: Palisades Post No. 283, The American Legion, Department of California, a corporation

<u>City of Los Angeles</u> Conveyance: Permanent Easement Grantee: Nature of Conveyance: Date of Conveyance: March 20, 1952

Consideration: \$1.00

Granted for:

CHECKED BY

Public Street Purposes All those portions of Lot B, Tract No. 9300, as per map recorded in Book 125, Pages 55 to 78, inclusive of Maps, in the office of the County Recorder of Los Angeles County and of Allotment No. 2 to Francisca M. Description: de Rios in the partition of the Rancho Boca de Santa Monica, described in Case No. 2405, of the 17th Judicial District Court in and for the County of Los Angeles, included within a parcel of land bounded and described as follows: Beginning at the intersection of the northwesterly line of La Cruz Drive with the southwesterly line of Sunset Boulevard, as shown on map of Tract No. 15615, recorded in Book 397, Pages 13 and 14 of Maps, in the office of said County Recorder; thence northwesterly along said southwesterly line 60 feet; thence southerly along a curve concave to the West having a radius of 30 feet and being tangent to said southwesterly line an arc distance of 47.12 feet to a point of tangency in a curve having a radius of 516.49 feet and being concentric with the curved northwesterly line of said Tract No. 15615; thence southwest-erly and westerly along said curve an arc distance of 514.43 feet to a point of tangency in a curve concave to the northeast having a radius of 30 feet and being tangent at its point of ending to the easterly line of Swarthmore Avenue, 60 feet wide, as shown on said map of Tract No. 9300; thence northwesterly along said last mention-ed curve an arc distance of 47.12 feet to said point of ending in said easterly line; thence southerly along said easterly line 120 feet; thence northeasterly along a curve concave to the southeast having a radius of 30 feet and being tangent at its point of ending to a curve having a radius of 576.49 feet and being concentric with said certain curve having a radius of 516.49 feet, an arc distance of 47.12 feet to said last mentioned point of ending in said curve having a radius of 576.49 feet; thence easterly along said last mentioned curve an arc distance of 227.59 feet to a point of tangen-cy in a curve concave to the South, having a radius of 30 feet and tangent at its point of ending to a curve having a radius of 734.98 feet and being concentric with the curved westerly line of Alma Real Drive, shown on said map of Tract No. 15615; thence southeasterly along said last mentioned curve having a radius of 30 feet an arc distance of 53.46 feet to said last mentioned point of ending in said curve having a radius of 734.98 feet; thence southeasterly along said last mentioned curve an arc distance of 455.29 feet to the northerly line of the land described in deed to the City of Los Angeles, recorded in Book 27705, Page 369 of Official Records, in the office of said County Recorder; thence northeasterly along the northwesterly line of said land to said westerly line of Alma Real Drive; thence northerly along said last mentioned westerly line to the northwesterly line of said La Cruz Drive; thence northeasterly along said last mentioned northwesterly line to the point of begin-ning; EXCEPTING therefrom, that portion included within the lines of Lot 4, "Future Street," in said Tract No. 15615. By the execution of the within deed the grantor herein grants the above easement only insofar as grantor's fee title is included in said easement, it being understood however, that the grantor consents to the establish-ment of the public street easement as it is above described in its entirety and hereby subordinates to said easement any private rights of ingress, egress and/or public utilities that grantor may own or enjoy therein. Accepted by City of Los Angeles, May 20, 1952 #2846 Copied by Schneider, July 14, 1952; Compared by Rose

PLATTED ON I	NDEX MAP NO.	58	BY
PLATTED ON C.	ADASTRAL MAP NO.	•	BY
PLATTED ON A	SSESSOR'S BOOK NO.	582	BY

CROSS REFERENCED

E-122

BY Garcia 7-25-52

Recorded in Book 39030 Page 48, Official Records, May 27, 1952 Florian J. Sauer and Mary E. Sauer, h/w, and John Bohannan, Grantor: Inc., a corporation <u>City of Los Angeles</u> <u>Conveyance: Permanent Easement</u>

Grantee: Oly Of Nature of Conveyance: Permanent Da Conveyance: March 24, 1952

\$1.00 Consideration:

Granted for: Description:

Public Street Purposes All those portions of Lot B, Tract No. 9300, as per

Description: All those portions of Lot B, Tract No. 9300, as per map recorded in Book 125, Pages 55 to 78, inclusive of Maps, in the office of the County Recorder of Los Angeles County and of Allotment No. 2 to Francisca M, de Rios in the partition of the Rancho Boca de Santa Monica, described in Case No. 2405 of the 17th Judicial District Court in and for the County of Los Angeles, included within a parcel of land bounded and described as follows: Beginning at the intensection of the northwesterly line of La Cruz Drive with the southwesterly line of Sunset Boulevard, as shown on map of Tract No. 15615, recorded in Book 397, Pages 13 and 14 of Maps, in the office of said County Recorder; thence northwesterly along said southwesterly line 60 feet; thence southerly along a curve concave to the West having a radius of 30 feet and being tangent to said Southwest erly line an arc distance of 47.12 feet to a point of tangency in a curve having a radius of 516.49 feet and being concentric with the curved northwesterly line of said Tract No. 15615; thence southwest erly and westerly along said curve an arc distance of 514.43 feet to a point of tangency in a curve concare to the northeast having a radius of 30 feet and being tangent at its point of ending to the easterly line of Swarthmore Avenue, 60 feet wide, as shown on said map of Tract No. 9300; thence northwesterly along said last mentioned curve an arc distance of 47.12 feet to said point of ending in said easterly line; thence southerly along said easterly line 120 feet; thence northeasterly along a curve concave to the southeast having a radius of 30 feet and being tangent at its point of ending to a curve having g radius of 576,49 feet and being concentric with said certain curve having a radius of 516.49 feet, an arc distance of 47.12 feet to said last mentioned point of ending in said curve having a radius of 576.49 feet; thence easterly along said last mentioned curve an arc distance of 227.59 feet to a point of tangen cy in a curve concave to the South, having a radius of 30 feet and being tangent at its point of ending to a curve having a radius of 734.98 feet and being concentric with the curved westerly line of Alma Real Drive, shown on said map of Tract No. 15615; thence south easterly along said last mentioned curve having a radius of 30 feet an arc distance of 53.46 feet to said last mentioned point of ending in said curve having a radius of 734.98 feet; thence southeasterly along said last mentioned curve an arc distance of 455.29 feet to the northerly line of the land described in deed to the City of Los Angeles, recorded in Book 27705, Page 369 of Official Records, in the office of said County Recorder; thence northeasterly along the northwesterly line of said land to said westerly line of Alma Real Drive; thence northerly along said last mentioned westerly line to the northwesterly line of said La Cruz Drive; thence northeasterly along said last mentioned northwesterly line to the point of beginning; EXCEPTING therefrom, that portion included within the line of Lot 4, "Future Street," in said Tract No. 15615. By the execution of the within deed, the grantor herein grants the above easement only insofar as grantor's fee title is included in said easement, i being understood however, that the grantor consents to the establish-ment of the public street easement as it is above described in its entirety and hereby subordinates to said easement any private rights of ingress, egress and/or public utilities that grantor may own or enjoy therein. Accepted by City of Los Angeles, May 20, 1952 #2847 Copied by Schneider, July 14, 1952; Compared by Rose #2847

PLATTED ON INDEX MAP NO. BY PLATTED ON CADASTRAL MAP NO. BY .582,917 PLATTED ON ASSESSOR'S BOOK NO. ΒY CHECKED BY CROSS REFERENCED BY Garcia . 7-25-52 E-122

Recorded in Book 39030 Page 53, Official Records, May 27, 1952 The Rector, Wardens, and Vestrymen of St. Matthew's Parish in Pacific Palisades, a corporation Grantor:

City of Los Angeles Grantee:

Nature of Conveyance: Permanent Easement

Date of Conveyance: April 1, 1952

Consideration: \$1.00

Granted for:

Public Street Purposes

Description: All those portions of Lot B, Tract No. 9300, as per map recorded in Book 125, Pages 55 to 78, inclusive, of Maps, in the office of the County Recorder of Los Angeles, County and of Allotment No. 2 to Francisca M. de Rios in the partition of the Rancho Boca de Santa Monica, described in Case No. 2405 of the 17th Judicial District fount in and for the County of Los Angeles, included within a parce Court in and for the County of Los Angeles, included within a parcel of land bounded and described as follows: Beginning at the intersection of the northwesterly line of La Cruz Drive with the southwesterly line of Sunset Boulevard, as shown on map of Tract No. 15615, recorded in Book 397, Pages 13 and 14 of Maps, in the office of said County Recorder; thence northwesterly along said southwesterly line 60 feet; thence southerly along a curve concave to the West having a radius of 30 feet and being tangent to said Southwesterly line an arc distance of 47.12 feet to a point of tangency in a curve having a radius of 516.49 feet and being concentric with the curved northwesterly line of said Tract No. 15615; thence southwesterly and westerly along said curve an arc distance of 514.43 feet to a point of tangency in a curve concave to the northeast having a radius of 30 feet and being tangent at its point of ending to the easterly line of Swarthmore Avenue, 60 feet wide, as shown on said map of Tract No. 9300; thence northwesterly along said last mentioned curve an arc distance of 47.12 feet to said point of ending in said easterly line; thence southerly along said easterly line 120 feet; thence northeasterly along a curve concave to the southeast having a radius of 30 feet and being tangent at its point of ending to a curve having a radius of 576.49 feet and being concentric with said certain curve having a radius of 516.49 feet, an arc distance of 47.12 feet to said last mentioned point of ending in said curve having a radius of 576.49 feet; thence easterly along said last mentioned curve an arc distance of 227.59 feet to a point of tangency in a curve concave to the South, having a radius of 30 feet and being tangent at its point of ending to a curve having a radius of 734.98 feet and being concentric with the curved westerly line of Alma Real Drive, shown on said map of Tract No. 15615; thence southeasterly along said last mentioned curve having a radius of 30 feet an arc distance of 53.46 feet to said last mentioned point of ending in said curve having a radius of 734.98 feet; thence southeasterly along said last mentioned curve an arc distance of 455.29 feet to the northerly line of the land described in deed to the City of Los Angeles, recorded in Book 27705, Page 369 of Official Records, in the office of said County Recorder; thence northeasterly along the northwesterly line of said land to said westerly line of Alma Real Drive; thence northerly along said last mentioned westerly line to the northwesterly line of said La Cruz Drive; thence northeasterly along said last mentioned northwesterly line to the point of beginning; EXCEPTING therefrom, that portion included within the line of Lot 4, "Future Street," in said Tract No. 15615. By the execution of the within deed the grantor herein grants the above easement only insofar as grantor's fee title is included in said easement, it being understood however, that the grantor consents to the establishment of the public street easement as it is above described in its entirety and hereby subordinates to said easement any private rights of ingress, egress and/or public utilities that grantor may own or enjoy therein. Accepted by City of Los Angeles, May 20, 1952 #2848 Copied by Schneider, July 14, 1952; Compared by Rose

PLATTED	ON	INDEX MAP NO.	· • •	BY	
PLATTED	ON	CADASTRAL MAP NO	D• ,	BY	
PLATTED	ON	ASSESSOR'S BOOK	NO. 582	ВҰ	
CHECKED	BY		CROSS REFERENCED	BY Garcia 7-25-52	E-122

Recorded in Book 39030 Page 58, Official Records, May 27, 1952 Grantor: Harvey E. Smith and Patricia A. Smith, h/w Grantee: <u>City of Los Angeles</u> Nature of Conveyance: Permanent Easement Date of Conveyance: March 20, 1952

Consideration: \$1.00

Granted for: Description: Public Street Purposes All those portions of Lot B, Tract No. 9300, as per map recorded in Book 125, Pages 55 to 78, inclusive of Maps, in the office of the County Recorder of Los Angeles County and of Allotment No. 2 to Francisca M.

de Rios in the partition of the Rancho Boca de Santa Monica, described in Case No. 2405 of the 17th Judicial District Court in and for the County of Los Angeles, included within a parcel of land bounded and described as follows: Beginning at the inter-section of the northwesterly line of La Cruz Drive with the south westerly line of Sunset Boulevard, as shown on map of Tract No. 15615, recorded in Book 397, Pages 13 and 14 of Maps, in the office of said County Recorder; thence northwesterly along said southwest erly line 60 feet; thence southerly along a curve concave to the West having a radius of 30 feet and being tangent to said southwest erly line an arc distance of 47.12 feet to a point of tangency in a erly line an arc distance of 47.12 feet to a point of tangency in a curve having a radius of 516.49 feet and being concentric with the curved northwesterly line of said Tract No. 15615; thence southwest-erly and westerly along said curve an arc distance of 514.43 feet to a point of tangency in a curve concave to the northeast having a radius of 30 feet and being tangent at its point of ending to the easterly line of Swarthmore Avenue, 60 feet wide, as shown on said map of Tract No. 9300; thence northwesterly along said last mention-ed curve an arc distance of 47.12 feet to said point of ending in said easterly line; thence southerly along said easterly line 120 feet. thence northeasterly along a curve concave to the southeast feet; thence northeasterly along a curve concave to the southeast having a radius of 30 feet and being tangent at its point of ending to a curve having a radius of 576.49 feet and being concentric with said certain curve having a radius of 516.49 feet, an arc distance of 47.12 feet to said last mentioned point of ending in said curve having a radius of 576.49 feet; thence easterly along said last mentioned curve an arc distance of 227.59 feet to a point of tangen cy in a curve concave to the South, having a radius of 30 feet and being tangent at its point of ending to a curve having a radius of 734.98-feet and being concentric with the curved westerly line of Alma Real Drive, shown on maid map of Tract No. 15615; thence south easterly along said last mentioned curve having a radius of 30 feet an arc distance of 53.46 feet to said last mentioned point of ending in said curve having a radius of 734.98 feet; thence southeasterly along said last mentioned curve an arc distance of 455.29 feet to the northerly line of the land described in deed to the City of Los Angeles, recorded in Book 27705, Page 369 of Official Records, in the office of said County Recorder; thence northeasterly along the northwesterly line of said land to said westerly line of Alma Real Drive; thence northerly along said last mentioned westerly line to the northwesterly line of said Lo Cruz Drive; thence northeasterly line to the northwesterly line of said La Cruz Drive; thence northeasterly along said last mentioned northwesterly line to the point of begin-ning; EXCEPTING therefrom, that portion included within the lines of Lot 4, "Future Street," in said Tract No. 15615. By the execution of the within deed, the grantor herein grants the above easement only insofar as grantor's fee title is included in said easement, it being understood however, that the grantor consents to the establishment of the public street easement as it is above described in its entirety and hereby subordinates to said easement any private rights of ingress, egress and/or public utilities that grantor may own or enjoy therein. Accepted by Gity of Los Angeles, May 20, 1952 #2849 Copied by Schneider, July 14, 1952; Compared by Rose

PLATTED ON INDEX MAP NO.BYPLATTED ON CADASTRAL MAP NO..BYPLATTED ON ASSESSOR'S BOOK NO.582<br/>917<br/>CROSS REFERENCED BYBYGarcia 7-25-52

4

Recorded in Book 39030 Page 63, Official Records, May 27, 1952 Grantor: Charles E. Patterson and Martha F. Patterson, his wife Grantee: City of Los Angeles

Nature of Conveyance: Permanent Easement Date of Conveyance: March 28, 1952 Consideration: \$1.00

Granted for: Public Street Purposes

Description:

All those portions of Lot B, Tract No. 9300, as per map recorded in Book 125, Pages 55 to 78, inclusive of Maps, in the office of the County Recorder of Los Angeles County and of Allotment No. 2 to Francisca M. de Bios in the partition of the Bancho Boca de Santa

de Rios in the partition of the Rancho Boca de Santa Monica, described in Case No. 2405 of the 17th Judicial District Court in and for the county of Los Angeles, included within a parcel of Land bounded and described as follows: Beginning at the intersection of the northwesterly line of La Cruz Drive with the southwesterly line of Sunset Boulevard, as shown on map of Tract No. 15615, recorded in Book 397, Pages 13 and 14 of Maps, in the office of said County Recorder; thence northwesterly along said southwesterly line 60 feet; thence southerly along a curve concave to the West having a radius of 30 feet and being tangent to said southwest erly line an arc distance of 47.12 feet to a point of tangency in a curve having a radius of 516.49 feet and being concentric with the curved northwesterly line of said Tract No. 15615; thence southwest-erly and westerly along said curve an arc distance of 514.43 feet to a point of tangency in a curve concave to the northeast having a radius of 30 feet and being tangent at its point of ending to the easterly line of Swarthmore Avenue, 60 feet wide, as shown on said map of Tract No. 9300; thence northwesterly along said last mention-ed curve an arc distance of 47.12 feet to said point of ending in said easterly line; thence southerly along said easterly line 120 feet; thence northeasterly along a curve concave to the southeast having a radius of 30 feet and being tangent at its point of ending to a curve having a radius of 576.49 feet and being concentric with said certain curve having a radius of 516.49 feet, an arc distance of 47.12 feet to said last mentioned point of ending in said curve having a radius of 576.49 feet; thence easterly along said last. mentioned curve an arc distance of 227.59 feet to a point of tangen-cy in a curve concave to the south, having a radius of 30 feet and being tangent at its point of ending to a curve having a radius of 734.98 feet and being concentric with the curved westerly line of Alma Real Drive, shown on said map of Tract No. 15615; thence southeasterly along said last mentioned curve having a radius of 30 feet an arc distance of 53.46 feet to said last mentioned point of ending in said curve having a radius of 734.98 feet; thence southeasterly along said last mentioned curve an arc. distance of 455.29 feet to the northerly line of the land described in deed to the City of Los Angeles, recorded in Book 27705, Page 369 of Official Records, in the office of said County Recorder; thence northeasterly along the northwesterly line of said land to said westerly line of Alma Real Drive; thence northerly along said last mentioned westerly line to the northwesterly line of said La Cruz Drive; thence northeasterly along said last mentioned northwesterly line to the point of begin-ning; EXCEPTING therefrom, that portion included within the lines of Lot 4, "Future Street," in said Tract No. 15615. By the execution of the within deed the grantor herein grants the above easement only insofar as grantor's fee title is included in said easement, it being understood however, that the grantor consents to the establish ment of the public street easement as it is above described in its entirety and hereby subordinates to said easement any private rights ingress, egress and/or public utilities that grantor may own or of enjoy therein. Accepted by City of Los Angeles, May 20, 1952 #2850 Copied by Schneider, July 14, 1952; Compared by Rose

PLATTED ON INDEX MAP NO.		BY
PLATTED ON CADASTRAL MAP	NO.	BY
PLATTED ON ASSESSOR'S BOOM	K NO. 582, 917	BY
CHECKED BY	CROSS REFERENCED	BY Garcia - 7-25-52-122

Grantee:

Nature of Conveyance: Permanent Easement March 20, 1952 Date of Conveyance: Consideration: \$1.00 Public Street Purposes Granted for: All those portions of Lot B, Tract No. 9300, as per map recorded in Book 125, Pages 55 to 78, inclusive of Description: Maps, in the office of the County Recorder of Los Angeles County and of Allotment No. 2 to Francisca M. Angeles county and an Allotment No. 2 to Francisca M. de Rios in the partition of the Rancho Boca de Santa Monica, described in Case No. 2405 of the 17th Judicial District Court in and for the County of Los Angeles, included within a parcel of land bounded and described as follows: Beginning at the inter-section of the northwesterly line of La Cruz Drive with the south westerly line of Sunset Boulevard, as shown on map of Tract No. 15615, recorded in Book 397, Pages 13 and 14 of Maps, in the office of said County Recorder; thence northwesterly along said southwester ly line 60 feet; thence southerly along a curve concave to the West having a radius of 30 feet and being tangent to said southwesterly line an arc distance of 47.12 feet to a point of tangency in a curve having a radius of 516.49 feet and being concentric with the curved northwesterly line of said Tract No. 15615; thence southwesterly and westerly along said curve an arc distance of 514.43 feet to a point of tangency in a curve concave to the northwast having a radius of 30 feet and being tangent at its point of ending to the easterly line of Swarthmore Avenue, 60 feet wide, as shown on said map of Tract No. 9300; thende northwesterly along said last mentioned curve an arc distance of 47.12 feet to said point of ending in said easter-ly line; thence southerly along said easterly line 120 feet; thence northeasterly along a curve concave to the southeast having a radius of 30 feet and being tangent at its point of ending to a curve having a radius of 576.49 feet and being concentric with said certain curve having a radius of 516.49 feet, an arc distance of 47.12 feet to said last mentioned point of ending in said curve having a radius of 576.49 feet; thence easterly along said last mentioned curve an arc distance of 227.59 feet to a point of tangency in a curve concave to the South, having a radius of 30 feet and being tangent at its point of ending to a curve having a radius of 734.98 feet and being con-centric with the curved westerly line of Alma Real Drive, shown on said map of Tract No. 15615; thence southeasterly along said last mentiohed curve having a radius of 30 feet an arc distance of 53.46 feet to said last mentioned point of ending in said curve having a radius of 734.98 feet; thence southeasterly along said last mentioned curve an arc.distance of 455.29 feet to the northerly line of the land described in deed to the City of Los Angeles, recorded in Book 27705, Page 369 of Official Records, in the office of said County Recorder; thence northeasterly along the northwesterly line of said land to said westerly line of Alma Real Drive; thence northerly along said last mentioned westerly line to the northwesterly line of said La Cruz Drive; thence northeasterly along said last mentioned north-westerly line to the point of beginning; EXCEPTING therefrom, that portion included within the lines of Lot 4, "Future Street," in said Tract No. 15615. By the execution of the within deed the grantor herein grants the above easement only insofar as grantor's fee title is included in said easement, it being understood however, that the grantor consents to the establishment of the public street easement as it is above described in its entirety and hereby subordinates to said easement any private rights of ingress and egress and/or public utilities that grantor may own or enjoy.therein. Accepted by City of Los Angeles, May 20, 1952 #2851 Copied by Schneider, July 14, 1952; Compared by Rose PLATTED ON INDEX MAP NO. BY BY PLATTED ON CADASTRAL MAP NO. 528, 97 PLATTED ON ASSESSOR'S BOOK NO. BY CROSS REFERENCED BY Garcia 7-25-52 CHECKED BY E-122 -

Recorded in Book 39029 Page 446, Official Records, May 27, 1952 Grantor: Walker M. Ware and Althea O. Ware, h/w

City of Los Angeles

Recorded in Book 39029 Page 441, Official Records, May 27, 1952 Grantor: Shoff & Company City of Los Angeles Grantee:

Nature of Conveyance: Quitclaim Deed Date of Conveyance: March 28, 1952

Consideration: \$1.00 Granted for:

Description: All right, title and interest in and to that certain easement for street purposes, as reserved by Shoff & Company in deed recorded in Book 19433, Page 210, Official Records, in the office of the County Recorder of Los Angeles County, insofar as said easement may affect a permanent easement and right of way for public street purposes being acquired by the City of Los Angeles over, all that real property in the City of Los Angeles, County of Los Angeles, State of California, described as: All those portions of Lot B, Tract No. 9300, as per map recorded in Book 125, Pages 55 to 78, inclusive of Maps, in the office of the County Recorder of Los Angeles County and of Allotment No. 2 to Francisca M. de Rios in the partition of the Rancho Boca de Santa Monica, described in Case No. 2405 of the 17th Judicial District Court in and for the County of Los Angeles, included within a parcel of land bounded and described as follows: Beginning at the intersection of the northwesterly line of La Cruz Drive with the southwesterly line of Sunset Boulevard, as shown on map of Tract No. 15615, recorded in Book 397, Pages 13 and 14 of Maps, in the office of said County Recorder; thence northwesterly along said southwesterly line 60 feet; thence southerly along a curve concave to the West having a radius of 30 feet and being tangent to said Southwesterly line an arc distance of 47.12 feet to a point of tangency in a curve having a radius of 516.49 feet and bing concentric with the curved northwesterly line of said Tract No. 15615; thence southwesterly and westerly along said curve an arc distance of 514.43 feet to a point of tangency in a curve concave to the northeast having a radius of 30 feet and being tangent at its point of ending to the easterly line of Swarthmore Avenue, 60 feet wide, as shown on said map of Tract No. 9300; thence northwesterly along said last mentioned curve an arc distance of 47.12 feet to said point of ending in said easterly line; thence southerly along said easterly line 120 feet; thence northeasterly along a curve concave to the southeast having a radius of 30 feet and being tangent at its point of ending to a curve having a radius of 576.49 feet and being concentric with said certain curve having a radius of 516.49 feet, an arc distance of 47.12 feet to said last mentioned point of ending in said curve having a radius of 576.49 feet; thence easterly along said last mentioned curve an arc distance of 227.59 feet to a point of tangency in a curve concave to the South, having a radius of 30 feet and being tangent at its point of ending to a curve having a radius of 734.98 feet and being concentric with the curved westerly line of Alma Real Drive, shown on said map of Tract No. 15615; thence Southeasterly along said last mentioned curve having a radius of 30 feet an arc distance of 53.46 feet to said last mentioned point of ending in said curve having a radius of 734.98 feet; thence southeasterly along said last mentioned curve an arc distance of 455.29 feet to the northerly line of the land described in deed to the City of Los Angeles, recorded in Book 27705, Page 369 of Official Records, in the office of said County Recorder; thence northeasterly along the northwesterly line of said land to said westerly line of Alma Real Drive; thence northerly along said last mentioned westerly line to the northwesterly line of said La Cruz Drive; thence northeasterly along said last mentioned northwesterly line to the point of begin-ning; EXCEPTING therefrom, that portion included within the line of Lot 4, "Future Street," in said Tract No. 15615. Accepted by City of Los Angeles, May 20, 1952 #2852 Copied by Schneider, July 14, 1952; Compared by Rose nillan

PLATTED	ON	INDEX MAP NO.	·	20	Bĭ	Jinon	10-21-52	
1		CADASTRAL MAP NO			BY			
PLATTED	ON	ASSESSOR'S BOOK	NO. 917		BY			
CHECKED	BY		CROSS REFERE	NCED	BY	Lacy	10.7.52	E-122

------

Recorded in Book 39062 Page 373, Official Records, June 2, 1952 Grantor: Erma W. Priester, a widow Grantee: City of Los Angeles Nature of Conveyance: Permanent Easement Date of Conveyance: April 14, 1952 Consideration: \$1.00 Granted for: Public Street Purposes Description: All that portion of Lot 97, Property of the Lankershin Ranch Land & Water Co., as per map recorded in Book 31, Pages 39 to 44, inclusive, of Miscellaneous Re- cords, in the office of the County Recorder of Los Angeles County, bounded and described as follows: Beginning at the intersection of the southerly line of Vineland Ave- nue, 65 feet wide, shown on map of Tract No. 8997, recorded in Book 122, Page 66 of Maps, in the office of said County Recorder, with the westerly prolongation of the southerly line of Lot 20, said Tract No. 8997 (said southerly line of Lot 20 being in the northerly line of Victory Boulevard, 100 feet wide); thence northerly along said easterly line of Vineland Avenue, 10 feet; thence easterly at right angles to said easterly line 10 feet; thence southeasterly in a direct line 14.14 feet to a point in said westerly prolongation of the southerly line of Lot 20, distant easterly thereon 20 feet from the point of beginning; thence westerly along said westerly prolongation 20 feet to the point of beginning. Accepted by City of Los Angeles, May 28, 1952 #3414 Copied by Schneider, July 18, 1952; Compared by Green	
PLATTED ON INDEX MAP NO. 54 BY Gesler 9-26-52	
PLATTED ON CADASTRAL MAP NO. BY	
PLATTED ON ASSESSOR'S BOOK NO. 676 BY	
CHECKED BY CROSS REFERENCED BY Beattie 10-14-52	
Recorded in Book 39062 Page 378, Official Records, June 2, 1952 Grantor: Anna C. De Boer, a married woman Granted <u>City of Los Angeles</u> Nature of Conveyance: Permanent Easement Date of Conveyance: April 14, 1952 Consideration: \$1.00 Granted for: <u>Public Street Purposes</u> Description: The southerly 25 feet of that portion of said Lot 97, Property of The Lankershim Ranch Land & Water Co,, as per map recorded in Book 31, Pages 39 to 44, inclusive of Miscellaneous Records, in the office of the County Recorder of Los Angeles County, bounded easterly by the westerly and southwesterly lines of Tract No. 8997, as per map recorded in Book 122, Page 66 of Maps, in the office of said County Recorder, and bounded westerly by the easterly line of that portion of said Lot 97 described in deed to the City of Los Angeles recorded in Book 28282, Page 386 of Official Records, in the office of said County Recorder. Accepted by City of Los Angeles, May 28, 1952 #3415 Copied by Schneider, July 18, 1952; Compared by Green	
PLATTED ON INDEX MAP NO. 54 BY Gesler 9-26-52	
PLATTED ON CADASTRAL MAP NO. BY	
PLATTED ON ASSESSOR'S BOOK NO. 676 BY	
CHECKED BY CROSS REFERENCED BY Beattie 10-14-52	
e de la companya de	

V

Ý

Recorded in Book 39093 Page 338, Official Records, June 5, 1952

### RESOLUTION

WHEREAS, Lots 21 to 32, inclusive, Tract No. 16561, recorded in Book 422, Pages 46 and 47, of Maps, Records of Los Angeles County, were offered for dedication for public use for street purposes by said Tract, the dedication to be completed at such time as the Council shall accept same for public street purposes; and NOW THEREFORE BE IT RESOLVED, that the former action of the City Council in rejecting said offer to dedicate is hereby rescinded and that the City of Los Angeles hereby accepts said Lots 21 to 32, inclusive, Tract No. 16561, as public street, said Lots 21, 22 and 23 to be known as Valjean Avenue, said Lots 24 and 25 to be known as Sophia Avenue, said Lots 26 and 27 to be known as Gothic Avenue, said Lots 28 and 29 to be known as Odessa Avenue, and said Lots 30, 31 and 32 to be known as Monogram Avenue: and 31 and 32 to be known as Monogram Avenue; and BE IT FURTHER RESOLVED, that the Director of the Bureau of Right of Way and Land of the City of Los Angeles is hereby directed to record a certified copy of this resolution in the office of the County Recorder of Los Angeles County, State of California. I HEREBY CERTIFY that the foregoing resolution was adopted by the Council of the City of Los Angeles at its meeting of April 24, 1952.

WALTER C. PETERSON, CITY CLERK By A. M. Morris, Deputy.

#3126 Copied by Schneider, July 21, 1952; Compared by Green BY OUTCH 9-19-52 PLATTED ON INDEX MAP NO. 56 PLATTED ON CADASTRAL MAP NO. BY 939 PLATTED ON ASSESSOR'S BOOK NO. -ΒY 45 CHECKED BY CROSS REFERENCED BY Lacy 10-20-52

Recorded in Book 39093 Page 340, Official Records, June 5, 1952

#### RESOLUTION

WHEREAS, Lots 18 and 19, Tract No. 16181, recorded in Book 383, Pages 7 and 8, Lot 21, Tract No. 14108 recorded in Book 329, Page 1, and Lots 16, 17 and 18, Tract No. 15378, recorded in Book 433, Pages 25 and 26, all of Maps, Records of Los Angeles County, were offered for dedication for public use for street purposes by said Tracts, and dedication to be completed at such time as the Council shall accept same for public street purposes; and NOW THEREFORE BE IT RESOLVED, that the former actions of the City Council in rejecting said offers to dedicate are hereby rescinded and that the City of Los Angeles hereby accepts said Lots 18 and 19, Tract No. 16181, said Lot 21, Tract No. 14108, and said Lots 16, 17 and 18, Tract No. 15378 as public street and Lots 18 and 19, Tract No. 16181 and said Lot 21, Tract No. 14108 to be known as Norwich Avenue and said Lots 16, 17 and 18, Tract No. 15378 to be Council of the City of Los Angeles at its meeting of April 24, 1952. WALTER C. PETERSON, CITY CLERK By A. M. Morris, Deputy. #3127 Copied by Schneider, July 21, 1952; Compared by Breen

55 BY DUTCH 9-4-52

PLATTED ON CADASTRAL MAP NO.

PLATTED ON INDEX MAP NO.

PLATTED ON ASSESSOR'S BOOK NO. 285 BY

CHECKED BY

CROSS REFERENCED BY Lacy 10-20-52

BY

Recorded in Book 39093 Page 342, Official Records, June 5, 1952 RESOLUTION

WHEREAS, Lots 12 and 13, Tract No. 17621, recorded in Book 433, Pages 33 and 34, of Maps, Records of Los Angeles County, were offered for dedication for public use for street purposes by said Tract, the dedication to be completed at such time as the Council shall accept same for public street purposes; and NOW THEREFORE BE IT RESOLVED, that the former action of the City Council in rejecting said offer to dedicate is hereby rescinded and that the City of Los Angeles hereby accepts said Lots 12 and 13, Tract No. 17621, as public street, to be known as Raymer Street, and BE IT FURTHER RESOLVED, that the Director of the Bureau of Right of Way and Land of the City of Los Angeles is hereby directed to record a certified copy of this resolution in the office of the County Recorder of Los Angeles County, State of California. I HEREBY CERTIFY that the foregoing resolution was adopted by the Council of the City of Los Angeles at its meeting of April 23, 1952.

WALTER C. PETERSON, CITY CLERK By A. M. Morris, Deputy #3128 Copted by Schneider, July 21, 1952; Compared by Green PLATTED ON INDEX MAP NO. 56 BY DUTCH- 9-19-32 PLATTED ON CADASTRAL MAP NO. BY PLATTED ON ASSESSOR'S BOOK NO. 939 BY CHECKED BY CROSS REFERENCED BY Lacy 10-20-52

Recorded in Book 39093 Page 344, Official Records, June 5, 1952;

RESOLUTION

WHEREAS, Lots 9 and 10, Tract No. 16442, recorded in Book 415, Page 22, of Maps, Records of Los Angeles County, were offered for dedication for public use for street purposes by said Tract, the dedication to be completed at such time as the Council shall accept the same for public street purposes; and NOW THEREFORE BE IT RESOLVED, that the former action of the City Council in rejecting said offer to dedicate is hereby rescinded and that the City of Los Angeles hereby accepts said Lot 10 and the southerly 100 feet of said Lot 9, Tract No. 16442, as public street, to be known as Lemp Avenue, and BE IT FURTHER RESOLVED, that the Director of the Bureau of Right of Way and Land of the City of Los Angeles is hereby directed to record a certified copy of this Resolution in the office of the County Recorder of Los Angeles County, State of California. I HEREBY CERTIFY that the foregoing resolution was adopted by the Council of the City of Los Angeles at its meeting of April 28, 1952. WALTER C. PETERSON, CITY CLERK

By A. M. Morris, Deputy #3129 Copied by Schneider, July 21, 1952; Compared by Green E-122

10

PLATTED ON INDEX MAP NO.

PLATTED ON CADASTRAL MAP NO.

PLATTED ON ASSESSOR'S BOOK NO. 616-1 · BY

CHECKED BY

CROSS REFERENCED BY Beattie 10-10-52

BY

Recorded in Book 39093 Page 346, Official Records, June 5, 1952

#### RESOLUTION

WHEREAS, Lots 97 and 98, Tract No. 17073, recorded in Book 406, Pages 45 to 47, inclusive, of Maps, Records of Los Angeles County, were offered for dedication for public use for street purposes by said Tract, the dedication to be completed at such time as the Council shall accept same for public street purposes; and NOW THEREFORE BE IT RESOLVED, that the former action of the City Council in rejecting said offer to dedicate is hereby rescinded and that the City of Los Angeles hereby accepts said Lots 97 and 98, Tract No. 17073, as public street, said Lot 98 and the southerly 31.54 feet of said Lot 97 to be known as Gruen Street and said Lot 97, except the southerly 31.54 feet thereof to be known as Obeck Avenue; and

<u>Avenue</u>; and <u>BE</u> IT FURTHER RESOLVED, that the Director of the Bureau of Right of Way and Land of the City of Los Angeles is hereby directed to record a certified copy of this resolution in the office of the County Recorder of Los Angeles County, State of California. I HEREBY CERTIFY that the foregoing resolution was adopted by the Council of the City of Los Angeles at its meeting held April 30, 1952.

WALTER C. PETERSON, CITY CLERK By A. M. Morris, Deputy #3130 Copied by Schneider, July 21, 1952; Compared by Green

PLATTED ON INDEX MAP NO.

53 BY PARSONS 9/23/52

PLATTED ON CADASTRAL MAP NO.

PLATTED ON ASSESSOR'S BOOK NO. 945 BY

CHECKED BY

CROSS REFERENCED BY Lacy 10-7-52

BY

Recorded in Book 39093 Page 348, Official Records, June 5, 1952

### RESOLUTION

WHEREAS, Lots 14 and 15, Tract No. 16511, recorded in Book 389, Pages 20 and 21, of Maps, Records of Los Angeles County, were offered for dedication for public use for street purposes by said Tract, the dedication to be completed at such time as the Council shall accept the same for public street purposes; and NOW THEREFORE BE IT RESOLVED, that the former action of the City Council in rejecting said offer to dedicate is hereby rescinded and that the City of Los Angeles hereby accepts said Lots 14 and 15, Tract No. 16511, as public street and Lot 14 to be known as Killion Street and said Lot 15 to be known as Albers Street; and BE IT FURTHER RESOLVED, that the Director of the Bureau of Right of Way and Land of the City of Los Angeles is hereby directed to record a certified copy of this Resolution in the office of the County Recorder of Los Angeles County, State of California. I HEREBY CERTIFY that the foregoing resolution was adopted by the Council of the City of Los Angeles at its meeting of April 24, 1952.

WALTER C. PETERSON, CITY CLERK By A. M. Morris, Deputy #3131 Copied by Schneider, July 21, 1952; Compared by Breen

PLATTED ON INDEX MAP NO. 54 BY Ges/er \_9-26-52 PLATTED ON CADASTRAL MAP NO. BY - 74-3 PLATTED ON ASSESSOR'S BOOK NO. BY CHECKED BY CROSS REFERENCED BY Lacy 10-7-52

Recorded in Book 39093, Page 349, Official Records, June 5, 1952

# RESOLUTION

WHEREAS, Lots 42 to 45, inclusive, Tract No. 12692, recorded in Book 310, Pages 11 and 12, of Maps, Records of Los Angeles County, were offered for dedication for public use for street purposes by said Tract, the dedication to be completed at such time as the Council shall accept the same for public street purposes; and NOW THEREFORE BE IT RESOLVED, that the former action of the City Council in rejecting said offer to dedicate is hereby rescinded and that the City of Los Angeles hereby accepts said Lots 42, 43, 44 and the northerly 199.17 feet of Lot 45, Tract No. 12692, as public street, said Lot 43 to be known as Murietta Avenue and said Lots 42, 44 and the northerly 199.17 feet of Lot 45 to be known as Costello Avenue; and BE IT FURTHER RESOLVED, that the Director of the Bureau of Right of Way and Land of the City of Los Angeles is hereby directed to record a certified copy of this resolution in the office of the County Recorder of Los Angeles County, State of California. I HEREBY CERTIFY that the foregoing resolution was adopted by the Council of the City of Los Angeles at its meeting of April 24, 1952

WALTER C. PETERSON, CITY CLERK By **å.** M. Morris, Deputy. #3132 Copied by Schneider, July 21, 1952; Compared by Green

55 BY DUTCH 9-4-52 PLATTED ON INDEX MAP NO. BLATTED ON CADASTRAL MAP NO. BY PLATTED ON ASSESSOR'S BOOK NO. 630-1 BY CROSS REFERENCED BY Lacy 10-7-52 CHECKED BY

	Recorded in Book 39103 Page 350, Official Records, June 6, 1952 Grantor: Los Angeles County Flood Control District Grantee: <u>City of Los Angeles</u>
	Nature of Conveyance: Permanent Easement Date of Conveyance: March 4, 1952
	Consideration: \$1.00
	Granted for: <u>Public Street Purposes</u> Description: Those portions of Lots 503 to 515, inclusive, Tract
	No. 1719, as per map recorded in Book 21, Pages 162 and 163, of Maps, in the office of the County Recorder of Los Angeles County, lying within a strip of land 40.00 feet wide, the westerly line of said 40.00-foot
	strip being parallel with and 20.00 feet easterly from the following described line: Beginning at the intersection of the northerly prolongation of that portion of the center line of Mesa Road, lying between the westerly line of Lot 92 and the easterly line of Lot 93
	of said Tract No. 1719, as shown on said map with the westerly pro- longation of the center line of that strip of land shown as "Channel" 40.00 feet wide on said map; thence North 76° 20' 21" East along
	said center line of "Channel", and its westerly prolongation, 486.22 feet to the beginning of a tangent curve concave to the Northwest
	and having a radius of 446.99 feet; thence northeasterly along said curve and center line of "Channel", 635.95 feet; thence, tangent to said curve and leaving said center line of "Channel", North 5° 10'
	39" West 270.55 feet to the beginning of a tangent curve concave to
с	the East and having a radius of 800.00 feet; thence northerly along said last mentioned curve, 399.86 feet to a point in the northeast-
	said last mentioned curve, 399.86 feet to a point in the northeast- erly line of Lot A in said Tract No. 1719, distant thereon North
	44° 01' 56" West 353.55 feet, more or less, from the northerly pro- longation of the center line of Elder Street shown 40.00 feet wide
	on said map, a radial line of said last mentioned curve through said
	last mentioned point bears South 66° 32' 22" East. Accepted by City of Los Angeles, May 28, 1952 #3032 Copied by Schneider, July 21, 1952; Compared by Green
	PLATTED ON INDEX MAP NO. 58 BY Dillon 10-27-52
	PLATTED ON CADASTRAL MAP NO. BY
	PLATTED ON ASSESSOR'S BOOK NO. 5805 BY
	CHECKED BY CROSS REFERENCED BY Lacy 11-10-52
	Recorded in Book 39155 Page 223, Official Records, June 13, 1952 Grantor: Louis Spielman and Sadie Spielman, h/w Grantee: City of Los Angeles
	Grantee: <u>City of Los Angeles</u> Nature of Conveyance: Grant Deed
	Date of Conveyance: December 6, 1951
	Granted for: Public Street Purposes
	Description: The northerly 10 feet of Lots 9 and 10, Hartford Villa Tract, as per map recorded in Book 8, pages 58 and 59 of Maps, in the office of the County Recorder of Los Angeles County.
	TO BE USED FOR PUBLIC STREET PURPOSES. Accepted by City of Los Angeles, June 10, 1952 #1108 Copied by Schneider, July 23, 1952; Compared by Green
	PLATTED ON INDEX MAP NO. 40 BY Hayes 9-22-52
	PLATTED ON CADASTRAL MAP NO. BY
	PLATTED ON ASSESSOR'S BOOK NO. 295 BY
	CHECKED BY CROSS REFERENCED BY Lacy 10-8-52
	E-122

 $\bigcirc$ 

13

ł

Recorded in Book 39149 page 191, Official Records, June 12, 1952 Grantor: Panorama Community Homes, a corporation Grantee: <u>City of Los Angeles</u> Nature of Conveyance: Permanent Easement Date of Conveyance: April 21, 1952 \$1.00 Consideration: \$1.00 Granted for: <u>Public Street Purposes</u> Description: All that portion of Lot A, as shown on map attached to the agreement between the Los Angeles Farming and Milling Company, Amestoy Estate Company, et al., recorded in Book 4232, page 118 et seq. of Deeds, in the office of the County Recorder of Los Angeles County, included within a strip of land 84 feet wide lying 42 feet on each side of a center line, said center line being the westerly prolongation of a line parallel with and distant 154.63 feet southerly, measured at right angles from the northerly line of Lot 124, Tract No. 1212, as per map recorded in Book 18, pages 126 and 127 of Maps, in the office of said County Recorder, said strip of land extending from the westerly line of said Lot 124 to the easterly line of Lot 218 "Future Street and Drainage Ease-ment" in Tract No. 16680, as per map recorded in Book 390, pages Consideration: ment" in Tract No. 16680, as per map recorded in Book 390, pages 42 to 47 inclusive of Maps, in the office of said County Recorder. Accepted by City of Los Angeles, June 6, 1952 #3326 Copied by Rose, July 24, 1952; compared by Schneider PLATTED ON INDEX MAP NO. 55 BY DUTCH 10-1-62 PLATTED ON CADASTRAL MAP NO. BY 631-2. PLATTED ON ASSESSOR'S BOOK NO. BY CROSS REFERENCED BY Lacy H-17-52 CHECKED BY Recorded in Book 39150 page 244, Official Records, June 12, 1952 Grantor: H. B. Barker & Co., a corporation Grantee: <u>City of Los Angeles</u> Nature of Conveyance: Permanent Easement Date of Conveyance: March 26, 1952 Consideration: \$1.00 Public Street Purposes Granted for: Description: All that portion of Lot 108, Property of the Lankershim Ranch Land & Water Co., as per map re-corded in Book 31, pages 39 to 44 inclusive, of Miscellaneous Records, in the office of the County Recorder of Los Angeles County, included within a strip of land, 25 feet wide, lying southerly of and contiguous to the southerly line of Victory Boulevard, 75 feet wide, as shown on map of Tract No. 15405, recorded in Book 375, pages 11 and 12 of Maps, in the office of said County Recorder, said strip of land extending from the westerly line of the land described in deed to Harry A. Schwartz, recorded in Book 18874 page 90 of Official Re-cords, in the office of said County Recorder, to the easterly line of the land described in deed to W. I. Hollingsworth and Elaine Hollingsworth, recorded in Book 36224, page 86 of Official Records in the office of said County Recorder. Accepted by City of Los Angeles, June 9, 1952 Description: All that portion of Lot 108, Property of the Accepted by City of Los Angeles, June 9, 1952 #3329 Copied by Rose, July 24, 1952; compared by Schneider #3329 PLATTED ON INDEX MAP NO. 54 BY Gesler 9.26.52 PLATTED ON CADASTRAL MAP NO. ΒY PLATTED ON ASSESSOR'S BOOK NO. 657-2 BY 1/2 -15-53 CHECKED BY CROSS REFERENCED BY Beattie 10-14-52

Recorded in Book 39149 page 215, Official Records, June 12, 1952 Grantors: W. I. Hollingsworth, a married man, as his separate property, and Elaine Hollingsworth, a married woman, as her séparate property

<u>City of los Angeles</u> conveyance: Permanent Easement Grantee: Nature of Conveyance: April 1, 1952 Date of Conveyance: \$1.00 Consideration: Public Street Purposes Granted for:

All that portion of that certain parcel of land in Lot 108, Property of the Lankershim Ranch Land & Water Co., as per map recorded in Book 31, pages 39 to 44, inclusive of Miscellaneous Records, in the office of the County Recorder of Los Angeles

County, described in deed to W. I. Hollingsworth and Elaine Hollingsworth, recorded in Book 36224, page 86 of Official Re-Hollingsworth, recorded in Book 30224, page of of Official Re-cords in the office of said County Recorder, included within a strip of land, 25 feet wide, lying southerly of and contiguous to the southerly line of that portion of Victory Boulevard, 75 feet wide, shown on map of Tract No. 15405, recorded in Book 375 pages 11 and 12 of Maps, in the office of said County Recorder. Accepted by City of Los Angeles, June 9, 1952; #3330 Copied by Rose, July 24, 1952; compared by Schneider

PLATTED ON INDEX MAP NO.

54 BY Ges/er 9.26-52

631-2 PLATTED ON CADASTRAL MAP NO.

PLATTED ON ASSESSOR'S BOOK NO. BY

CHECKED BY

Description:

CROSS REFERENCED BY Beattic 10-14-52

ΒY

Recorded in Book 39149 page 211, Official Records, June 12, 1952 Harry Rosenthal, a single man Grantor: City of Los Angeles Grantee: Nature of Conveyance: Permanent Easement Date of Con-veyance: March 20, 1952 Consideration: \$1.00 Public Street Purposes Granted for: All that portion of that certain parcel of land in Description: Lot 108, Property of the Lankershim Ranch Land & Water Co., as per map recorded in Book 31, pages 39 to 44, inclusive, of Miscellaneous Records, in the office of the County Recorder of Los Angeles in County, described in deed to Harry Rosenthal, recorded in Book 32551, page 147 of Official Records, in the office of said County Recorder, included within a strip of land, 25 feet wide, lying southerly of and contiguous to the southerly line of that portion of Victory Boulevard, 75 feet wide, shown on map of Tract No. 15405, recorded in Book 375, pages 11 and 12 of Maps, in the office of said County Recorder. Accepted by City of Los Angeles, June 9, 1952 #3331 Copied by Rose, July 24, 1952; compared by Schneider 54 BY Gesler 9.26.52 PLATTED ON INDEX MAP NO. PLATTED ON CADASTRAL MAP NO. BY PLATTED ON ASSESSOR'S BOOK DO. 65/-2 BY

CHECKED BY

CROSS REFERENCED BY Section 10-14-52

Recorded in Book 39150 page 241, Official Records, June 12, 1952 Grantor: Stiles O. Clements, a married man as his separate property Grantee: <u>City of Los Angeles</u> Nature of Conveyance: Permanent Easement Date of Conveyance: March 19, 1952 Consideration: \$1.00	<b>r</b>
Granted for: Description: All that portion of that certain parcel of land in Lot 108, Property of The Lankershim Ranch Land & Water Co., as per map recorded in Book 31, pages 39 to 44 inclusive of Miscellaneous Records, in the office of the County Recorder of Los Angeles County,	
described in deeds to Stiles O. Clements, recorded in Book 28878 page 108 and in Book 30043 page 287 of Official Records, in the office of said County Recorder, included within a strip of land, 25 feet wide, lying southerly of and contiguous to the southerly line of that portion of Victory Boulevard, 75 feet wide, shown on map of Tract No. 15405, recorded in Book 375, pages 11 and 12 of Maps, in the office of saidCounty Recorder. Accepted by City of Los Angeles, June 9, 1952 #3332 Copied by Rose, July 24, 1952; compared by Schneider	
PLATTED ON INDEX MAP NO. 54 BY Gesler 9-26-52	
PLATTED ON CADASTRALMAP NO. BY	
PLATTED ON ASSESSOR'S BOOK NO. 651-7 BY	
CHECKED BY CROSS REFERENCED BY Beattie 10-14-52	
Eecorded in Book 39149 page 202, Official Records, June 12, 1952 Grantors: Robert C. Symonds also known as R.C. Symonds and Gladys E. Symonds, husband and wife Grantee: <u>City of Los Angeles</u> Nature of Conveyance: Permanent Easement Date of Convyenace: May 3, 1952 Consideration: \$1.00	
Granted for: <u>Public Street Purposes</u> Description: All that portion of Lot 108, Property of The Lankershim Ranch Land & Water Co., as per map re- corded in Book 31, pages 39 to 44, inclusive of Miscellaneous Records, in the office of the County Recorder of Los Angeles County, included within a	
strip of land, 25 feet wide, lying southerly of and contiguous to the southerly line of Victory Boulevard, 75 feet wide, as shown on map of Tract No. 15405, recorded in Book 375, pages 11 and 12 of Maps, in the office of said County Recorder, said strip of land extending from the westerly line of the land described	•
in deed to Stiles 0. Clements, recorded in Book 300+3, page 287 of Official Records, in the office of said County Recorder to the easterly line of the land described in deed to the Department of Recreation and Parks of the City of Los Angeles, recorded in Book 10398, page 305, of Official Records, in the office of said County Recorder;	
Excepting therefrom those portions included in the land des- cribed in Parcel 1 of deed to S. H. Alexander, recorded in Book 34713, page 385 of Official Records, in the office of said County Recorder and in deed to R. C. Symonds, et al., recorded in Book 36854 page 283 of Official Records, in the office of said County Recorder. Accepted by City of Los Angeles, June 9, 1952 #3333 Copied by Rose, July 24, 1952; compared by Schneider	-
#3333       Copied by Rose, July 24, 1992; compared by Schneider         PLATTED ON INDEX MAP NO.       54 BY Gesler 9.26.52         PLATTED ON CADASTRAL MAP NO.       BY	
PLATTED ON ASSESSOR'S BOOK NO. 65/-2 CHECKED BY CROSS REFERENCED BY Beatlie 10-14-52	
E-100	1

Recorded in Book 39149 page 206, Official Records, June 12, 1952 Grantor: Marjorie L. Mc Lain, as her separate property-Grantee: <u>City of Los Angeles</u> Nature of Conveyance: Permanent Easement Date of Conveyance: March 25, 1952 \$1.00 Consideration: Public Street Purposes The northerly 25 feet of Lot 79 Tract No. 1468, Sheet No. 2, as per map recorded in Book 20, pages 50 and 51 of Maps, in the office of the County Re-corder of Los Angeles County. Granted for: Description: Accepted by City of Los Angeles, June 9, 1952 #3334 Copied by Rose, July 24, 1952; compared by Schneider 54 BY Gesler\_9-26-52 PLATTED ON INDEX MAP NO. PLATTED ON CADASTRAL MAP NO. BY PLATTED ON ASSESSOR'S BOOK NO. 651-7 BY CHECKED BY CROSS REFERENCED BY Lacy 10-7-52 Recorded in Book 39149 page 102, Official Records, June 12, 1952 Grantors: Harold Hardy and Grace V. Hardy, h/w Grantee: <u>City of Los Angeles</u> Nature of Conveyance: Permanent Easement Date of Conveyance: May 13, 1952 Consideration: \$1.00 Public Street Purposes The northerly 25 feet of Lot 77, Tract No. 1468, Sheet No. 2 as per map recorded in Book 20, pages 50 and 51 of Maps, in the office of the County Re-corder of Los Angeles County. Except any portion thereof lying within the West 1/2 Granted for: Description: of said Lot. Accepted by City of Los Angeles, June 9, 1952 #3335 Copied by Rose, July 24, 1952; compared by Schneider PLATTED ON INDEX MAP NO. 54 BY Gesler 9-26-52 PLATTED ON CADASTRAL MAP NO. BY PLATTED ON ASSESSOR'S BOOK NO. ΒY 657-Z CHECKED BY CROSS REFERENCED BY Lacy 10-7-52

17

Recorded in Book 39149 page 94, Official Records, June 12, 1952 Grantors: -Walter T. Ohm and Bertha A. Ohm, h/w-Mons O. E. Olson and Mathilda K. Olson, husband and wife Grantee: <u>City of Los Angeles</u> Nature of Conveyance: Permanent Easement April 14, 1952 Date of Conveyance: \$1.00 Consideration: Public Street Purposes Granted for: All that portion of that certain parcel of land in Description: Lot 24, Tract No. 1000, as per map recorded in Book 19, pages 1 to 34, inclusive of Maps, in the office of the County Recorder of Los Angeles County, des-cribed in deed to Walter T. Ohm, et al, recorded in Book 37828, page 343, of Official Records, in the office of said IN BOOK 37020, page 343, of Official Records, in the office of said County Recorder, lying southerly of the following described line: Beginning at the intersection of the southerly prolongation of the easterly line of that portion of Babcock Avenue, 54 feet wide, shown on map of Tract No. 13140, recorded in Book 253, pages 19 and 20 of Maps, in the office of said County Recorder, with a curve concave to the northeast, having a radius of 20 feet, being tangent at its point of beginning to said prolonged line and being tangent at its point of ending to a line parallel with and distant 25 feet northerly, measured at right angles from the northerly line of Victory Boulevard. shown as the northerly line of Seventh Street of Victory Boulevard, shown as the northerly line of Seventh Street 50 feet wide on said map of Tract No. 1000; thence southeasterly along said curve an arc distance of 31.41 feet to said point of ending in said parallel line; thence easterly along said parallel line 50 feet. Accepted by City of Los Angeles June 9, 1952 #3336 ,Copied by Rose, July 24, 1952; compared by Schneider 54 BY Gesler 9-26-52 PLATTED ON INDEX MAP NO. PLATTED ON CADASTRAL MAP NO. BY 679-7 PLATTED ON ASSESSOR'S BOOK NO+ BY BY Beattie 10-15-52 CHECKED BY CROSS REFERENCED Recorded in Book 39148 page 136, Official Records, June 12, 1952 Entered in Judgment Book 2396 page 241, June 9, 1952 THE CITY OF LOS ANGELES, a ) No. 593,876 Plaintiff,) FINAL ORDER OF CONDEMNATION AS municipal corporation, -vs-TO PARCEIS 20-A AND 20-B MAX L. APPEL, et al., <u>Defendants</u>) NOW, THEREFORE, IT IS HEREBY ORDERED, ADJUDGED AND DECREED: The the easement for public street purposes in and upon the real property set forth and described in Paragraph XIII of the plaintiff's complaint as Parcel 20-A, and the right to improve construct and maintain the public improvement mentioned in plaintiff's complaint, contiguous to Parcel 20-B, described in plaintiff's complaint, be and the same/hereby condemned to the use of the plain-tiff, The City of Los Angeles, a municipal corporation, and to the use of the public and dedicated to such public use for public street purposes of said City: The the real property in and upon which said easement for public street purposes is hereby condemned is located in the City of Los Angeles, County of Los Angeles, State of California, and is

more particularly described as follows, to wit:

PARCEL 20-A: The southerly 10 feet of Lot 22, Leibold & Bird Tract, Sheet 2, as per map recorded in Book 13, page 15 of Maps, in the office of the County Recorder of Los Angeles County. That the right and easement condemned herein is as follows: The right to improve, construct and maintain the portions of the public street referréd to in Paragraph VIII of the complaint on file herein, in accordance with, to the grades, in the manner, and within the limits designated and shown on Special Plans and Profiles numbered P-13394 and P-13395 on file in the office of the City Engineer of said City hereinabove referred to, all as contemplated by Ordinance No. 97,936 of the City of Los Angeles, contemplated by ordinance No. 97,930 of the City of Los Angeles, contiguous to certain real property, which said real property is located in the City of Los Angeles, County of Los Angeles, State of California, and is designated as Parcel 20-B, and is more particularly described as follows, to wit: <u>PARCEL 20-B</u>: Lots 22 and 23, Leibold & Bird Tract, Sheet 2, as per map recorded in Book 13, page 15 of Maps, in the office of the County Recorder of Los Angeles County. County Recorder of Los Angeles County. EXCEPT the southerly 10 feet of said Lot 22. DATED this 6th day of June, 1952 <u>Barnes</u> Presiding Judge of the Superior Court #3357 Copied by Rose, July 25, 1952; compared by Schneider 40 BY Hayes 9-22-52 PLATTED ON INDEX MAP NO. PLATTED ON CADASTRA L MAP NO. BY PLATTED ON ASSESSOR'S BOOK NO. BY 631 CHECKED BY CROSS REFERENCED BY Lacy 10-8-52

Recorded in Book 39164 page 67, Official Records, June 16, 1952 Grantor: Auguste E. Nelson, a widow Grantee: <u>City of Los Angeles</u> Nature of Conveyance: Grant Deed Date of Conveyance: February 11, 1952 Consideration: \$10.00 Granted for: <u>Public Street Purposes</u> Description: That portion of Lot 1, Tract No. 2243, as per map recorded in Book 22, page 36 of Maps, in the offic of the County Recorder of Los Angeles County, lyin southerly of the following described line: Be-

Granted for: <u>Public Street Purposes</u> Description: That portion of Lot 1, Tract No. 2243, as per map recorded in Book 22, page 36 of Maps, in the office of the County Recorder of Los Angeles County, lying southerly of the following described line: Beginning at a point in the easterly line of said Lot 1 distant along said easterly line 22.58 feet northerly from the southeasterly corner of said Lot; thence westerly in a direct line to a point in the westerly line of said Lot, distant on said westerly line 24.88 feet northerly from the southwesterly corner of said Lot.

TO BE USED FOR PUBLIC STREET PURPOSES Accepted by City of Los Angeles, May 2, 1952 #324 Copied by Rose, July 25, 1952; compared by Schneider

PLATTED ON INDEX MAP NO.40 BY Hayes 9-22-52PLATTED ON CADASTRAL MAP NO.BYPLATTED ON ASSESSOR'S BOOK NO.63BYBYCHECKED BYCROSS REFERENCED BYLzcy 10-23-52

19

Recorded in Book 39172 page 136, Official Records, June 16, 1952 Grantor: Southern Pacific Railroad Company, a corporation, and its Lessees, Southern Pacific Company, a corporation and Pacific Electric Railway Company, a corporation, herein-after collectively termed first party Grantee: <u>City of Los Angeles</u> Nature of Conveyance: Easement Date of Conveyance: July 26, 1951 Consideration: Granted for: Highway A portion of the Southern Pacific Railroad Company's 40-foot right of way as shown on map of Barrett Description: Villa Tract and marked thereon "Southern Pacific R.R.", recorded in Book 70, page 32 of Miscellaneous Records in the office of the Recorder of Los Angeles County; said parcel of land being bounded on the northwest and on the southeast by the northeasterly prolongations of the northwesterly line and the southeasterly line of Ohio Avenue (60 feet wide) as shown on said map of Barrest Villa Tract, and bounded on the northeast and on the southwest by the northeasterly boundary and southwesterly boundary respectively of said 40-foot right of way, containing an area of 2,400 square feet. The location of the above described parcel of land is shown tinted red on attached print of Los Angeles Division Drawing D-108, Sheet No. 1 of 1, Revised February 15, 1951. Conditions Not Copied This instrument is subject to all valid and existing contracts, leases, liens, or encumbrances which may affect the said property and the word "grant" as used herein shall not be construed as a covenant against the existence of any thereof. Accepted by City of Los Angeles, June 6, 1952 #3343 Copied by Rose, July 25, 1952; compared by Schneider 21 BY Hayes 11-12-52 PLATTED ON INDEX MAP NO. PLATTED ON CADASTRAL MAP NO. BY 625% PLATTED ON ASSESSOR'S BOOK NO. BY CHECKED BY CROSS REFERENCED BY Lacy 10-9-52 Recorded in Book 39172 page 197, Official Records, June 16, 1952 RESOLUTION WHEREAS, Lot 44, Tract No. 13999, as per map recorded in Book 305 pages 17 to 19, inclusive, of Mpas, in the office of the County Recorder of Los Angeles County, was offered for dedication for public use street purposes by said Tract, the dedication to be completed at such time as the Countil of the City of Los Angeles shall accept the same for public street purposes; and, NOW THEREFORE BE IT RESOLVED, that the former action of the City Countil in rejecting said offer to dedicate is hereby rescinded and that the City of Los Angeles hereby accepts the easterly 30 feet of said Lot 44 as a public street to be known as Orion Avenue and and BE IT FURTHER RESOLVED that the Director of the Bureau of Right of Way and Land of the City of Los Angeles is hereby directed to record a certified copy of this Resolution in the office of the County Recorder of Los Angeles County, State of California. I HEREBY CERTIFY that the foregoing resolution was adopted by the Council of the City of Los Angeles at its meeting of May 9, 1952. WALTER C. PETERSON, CITY CIERK By <u>A. M. Morris</u> Deputy #2258 Conied by Peece Fully 25, 1052; compared by Centeddar Copied by Rose, July 25, 1952; compared by Schneider #3358 **~122**.

55 BY DUTCH 9-4-52 PLATTED ON INDEX MAP NO. BY PLATTED ON CADASTRAL MAP NO. BY PLATTED ON ASSESSOR'S BOOK NO. Lacy 10-8-52 CROSS REFERENCED BY CHECKED BY

Recorded in Book 39203 page 283, Official Records, June 19, 1952 Grantors: Thomas E. Moran and Leah E. Moran, husband and wife Grantee: <u>City of Los Angeles</u> Nature of Conveyance: Easement (Permanent) May 11, 1952 Date of Conveyance: \$1.00 Consideration: Consideration: \$1.00 Granted for: <u>Public Street Purposes</u> Description: The northerly 30 feet of the easterly 75 feet of the westerly 370 feet of Lot 432, Tract No. 1000, as per map recorded in Book 19, pages 1 to 34, inclusive of Maps, in the office of the County Re-corder of Los Angeles County, (said 370 feet being measured from the easterly line of Woodley Avenue, 50 feet wide, shown as Alvarado Avenue, 50 feet wide on said map of Tract No.1000) Accepted by City of Los Angeles, June 16, 1952 #2209 Copied by Rose, July 25, 1952; compared by Schneider

PLATTED ON INDEX MAP NO. 55 BY DUTCH 9-4-52 PLATTED ON CADASTRAL MAP NO. BY

PLATTED ON ASSESSOR'S BOOK NO. 233-3

CHECKED BY

Recorded in Book 39203 page 288, Official Records, June 19, 1952 Grantors: Garland E. Lincoln, Jr., and Pauline J. Lincoln, h/w Grantee: <u>City of Los Angeles</u> Nature of Conveyance: Permanent Easement Date of Conveyance: May 2, 1952 Consideration: \$1.00 Granted for: <u>Public Street Purposes</u> Description: The northerly 30 feet of the easterly 75 feet of the westerly 445 feet of Lot 432, Tract No. 1000, as per map recorded in Book 19, pages 1-to 34 inclusive of Maps, in the office of the County Recorder of Los Angeles County, (said 445 feet being measured from the easterly line of Woodley Avenue, 50 feet wide, shown as Alvarado Avenue, 50 feet wide, on said map of Tract No. 1000.) Accepted by City of Los Angeles, June 16, 1952 #2210 Copied by Rose, July 25, 1952; compared by Schneider Consideration: \$1.00 BY DUTCH 9-4-52 PLATTED ON INDEX MAP NO. 55

PLATTED ON CADASTRAL MAP NO. BY PLATTED ON ASSESSOR'S BOOK NO. 283-3 BY

CHECKED BY

CROSS REFERENCED BY Beattie 10-15-52

BT

BY Beattie 10-15-52

Recorded in Book 39203 page 293, Official Records, June 19, 1952 Grantors: C. Robert Reinhard and Helen S. Reinhard, h/w Grantee: <u>City of Los Angeles</u> Nature of Conveyance: Permanent Easement Date of Conveyance: May 13, 1952 \$1.00 Consideration: Public Street Purposes The northerly 30 feet of the westerly 100 feet of the easterly 850 feet of Lot 432, Tract No. 1000, as per map recorded in Book 19, pages 1 to 34 in-Granted for: Description: clusive of Maps, in the office of the County Recorder of Los Angeles County. Accepted by City of Los Angeles, June 16, 1952 #2211 Copied by Rose, July 25, 1952; compared by Schneider PLATTED ON INDEX MAP NO. 55 BY DUTCH 9-4-52 PLATTED ON CADASTRAL MAP NO. BY 2855 PLATTED ON ASSESSOR'S BOOK NO. BY BY Beattie 10-15-52 CHECKED BY CROSS REFERENCED Recorded in Book 39203 page 298, Official Records, June 19, 1952 Grantor: Paul W. Speer, Inc. Grantee: <u>City of Los Angeles</u> Nature of Conveyance: Permanent Easement Date of Conveyance: April 21, 1952 Consideration: \$1.00 Consideration: \$1.00 Granted for: <u>Public Street Purposes</u> Description: The northerly 30 feet of the easterly 186 feet of the westerly 286 feet of the easterly 850 feet of Lot 432, Tract No. 1000, as per map recorded in Book 19 pages 1 to 34 inclusive of Maps, in the office of the County Recorder of Los Angeles County. Accepted by City of Los Angeles, June 16, 1952 #2212 Copied by Rose, July 25, 1952; compared by Schneider PLATTED ON INDEX MAP NO. BY DUTCH 9-4-52 55 PLATTED ON CADASTRAL MAP NO. BY PLATTED ON ASSESSOR'S BOOK NO. 283-3 BY CHECKED BY BY Beattie 10-15-52 CROSS REFERENCED Recorded in Book 39203 page 302, Official Records, June 19, 1952 Grantor: Milton Halet Armstrong, a single man Grantee: <u>City of Los Angeles</u> Nature of Conveyance: Permanent Easement Date of Conveyance: April 22, 1952 Consideration: \$1.00 Public Street Purposes The northerly 30 feet of the westedy 141 feet of the easterly 564 feet of Lot 432, Tract No. 1000, as per Granted for: Description: 

map recorded in Book 19, pages 1 to 34 inclusive, of Maps, in the office of the County Recorder of Los Angeles County. Accepted by City of Los Angeles, June 16, 1952 #2213 Copied by Rose, July 25, 1952; compared by Schneider 55 BY DUTCH 9-4-52 PLATTED ON INDEX MAP NO. BY PLATTED ON CADASTRAL MAP NO. PLATTED ON ASSESSOR'S BOOK NO. BY ۔ ری – رج BY Beattie 10-15-52 CHECKED BY CROSS REFERENCED Recorded in Book 39203 page 306, Official Records, June 19, 1952 Grantors: Robert F. Haines and Clara N. Haines, h/w Grantee: <u>City of Los Angeles</u> Nature of Conveyance: Permanent Easement Date of Conveyance: April 22, 1952 Consideration: \$1.00 Public Street Purposes The northerly 30 feet of the westerly 141 feet of the easterly 423 feet of Lot 432, Tract No. 1000, as per map recorded in Book 19, pages 1-to-34, in-clusive of Maps, in the office of the County Recorder Granted for: Description: of Los Angeles County. Accepted by City of Los Angeles, June 16, 1952 #2214 Copied by Rose, July 25, 1952; compared by Schneider 55 BY DUTCH 9-4-52 PLATTED ON INDEX MAP NO. PLATTED ON CADASTRAL MAP NO. BY PLATTED ON ASSESSOR'S BOOK NO. BY 283-CHECKED BY CROSS REFERENCED BY Beattie 10-15-52 Recorded in Book 39203 page 429, Official Records, June 19, 1952 Grantors: John P. Corbett, and Margaret Corbett, h/w Permanent Easement Grantee: Date of Conveyance: April 22, 1952 Consideration: \$1.00 Public Street Purposes The northerly 30 feet of the westerly 141 feet of the easterly 282 feet of Lot 432, Tract No. 1000, as per map recorded in Book 19, pages 1 to 34, Granted for: Description: inclusive of Maps, in the office of the County Re-corder of Los Angeles County. Accepted by City of Los Angeles, June 16, 1952 #2215 Copied by Rose, July 25, 1952; compared by Schneider 55 BY DUTCH 9-4-52 PLATTED ON INDEX MAP NO. PLATTED ON CADASTRAL MAP NO. BY 283-3 PLATTED ON ASSESSOR'S BOOK NO. BY CROSS REFERENCED BY Beattie 10-15-52 CHECKED BY

E-122

23

Recorded in Book 39203 page 362, Official Records, June 19, 1952 Grantors: Frances L. Kellogg, an unmarried woman and Harvey S. Kellogg, an unmarried man Grantee: <u>City of Los Angeles</u> Nature of Conveyance: Permanent Easement Date ofConveyance: April 23, 1952 \$1.00 Consideration: Granted for: Public Street Purposes Granted for: <u>Public Street Purposes</u> Description: All that portion of Lot 432, Tract No. 1000 as per map recorded in Book 19, pages 1 to 34 inclusive of Maps, in the office of the County Recorder of Los Angeles County, bounded and described as follows: thence Westerly line of the easterly 141 feet of said lot; thence to the westerly line of the easterly 141 feet of said lot; thence Description: southerly along said westerly line to a line parallel with and distant 30 feet southerly, measured at right angles from said northerly line; thence easterly along said parallel line to a point of tangency in a curve concave to the southwest, having a radius of 15 feet and being tangent at its point of ending to a line parallel with and distant 30 feet westerly, measured at right angles from the easterly line of said lot; thence south-easterly along said curve an arc distance of 23.57 feet to said point of ending in said last mentioned parallel line; thence easterly at right angles to said last mentioned parallel line a distance of 30 feet to said easterly line of Lot 432; thence northerly along said easterly line to the point of beginning. Accepted by City of Los Angeles, June 16, 1952 #2216 Copied by Rose, July 25, 1952; compared by Schneider PLATTED ON INDEX MAP NO. 55 BY DUTCH 9-4-52 PLATTED ON CADASTRAL MAP NO. BY 283-3 PLATTED ON ASSESSOR'S BOOK NO. BY BY Beattie 10-15-52 CHECKED BY CROSS REFERENCED

Recorded in Book 39224 Page 108, Official Records, June 23, 1952

## RESOLUTION

WHEREAS, Lot 22, Tract No. 17473, recorded in Book 428, Page 38, Lots 25 and 26, Tract No. 13598, recorded in Book 366, Pages 21 and 22, and Lots 66 and 67, Tract No. 17407, recorded in Book 433, Pages 7 and 8, all of Maps, Records of Los Angeles County, were offered for dedication for public use for street purposes by said Tracts, the dedication to be completed at such time as the Council shall accept same for public street purposes and public street purposes; and

NOW THEREFORE BE IT RESOLVED, that the former actions of NOW THEREFORE BE IT RESOLVED, that the former actions of the City Council in rejecting said offers to dedicate are hereby rescinded and that the City of Los Angeles hereby accepts said Lot 22, Tract No. 17473, said Lots 25 and 26, Tract No. 13598, and said Lots 66 and 67, Tract No. 17407 as public street, said Lots 22, 25 and 26 to be known as Louise Avenue, and said Lots 66 and 67 to be known as Sunburst Street; and BE IT FURTHER RESOLVED, that the Director of the Bureau of Right of Way and Land of the City of Los Angeles is hereby directed to record a certified copy of this resolution in the

directed to record a certified copy of this resolution in the office of the County Recorder of Los Angeles County, State of California.

I HEREBY CERTIFY that the foregoing resolution was adopted by the Council of the City of Los Angeles at its meeting of May 21, 1952.

> WALTER C. PETERSON, CITY CLERK By

> > A. M. Morris, Deputy

E-122

24

#2309 Copied by Remey, July 29, 1952, Compared by Schneider PLATTED ON INDEX MAP NO. 56 BY DOTCHODE2 PLATTED ON CADASTRAL MAP NO. BY PLATTED ON ASSESSOR'S BOOK NO. BY CHECKED BY CROSS REFERENCED BY Lacy 10-9-52

Recorded in Book 39224 Page 110, Official Records, June 23, 1952

### RESOLUTION

WHEREAS, Lots 57 and 58, Tract No. 15695, recorded in Book 404, Pages 32 and 33, of Maps, Records of Los Angeles County, were offered for dedication for public use for street purposes by said Tract, the dedication to be completed at such time as the Council shall accept same for public street purposes; and

NOW THEREFORE BE IT RESOLVED, that the former action of the City Council in rejecting said offer to dedicate is hereby rescinded and that the City of Los Angeles hereby accepts said Lots 57 and 58, Tract No. 15695, as public street, to be known as Lull Street; and

Lots 57 and 58, Tract No. 15695, as public street, to be known as Lull Street; and BE IT FURTHER RESOLVED, that the Director of the Bureau of Right of Way and Land of the City of Los Angeles is hereby directed to record a certified copy of this resolution in the office of the County Recorder of Los Angeles County, State of California.

I HEREBY CERTIFY that the foregoing resolution was adopted by the Council of the City of Los Angeles at its meeting of May 23, 1952.

WALTER C. PETERSON, CITY CLERK

A. M. Morris, Deputy #2310 Copied by Remey July 29, 1952, Compared by Schneider

PLATTED ON INDEX MAP NO.

57 BY PARSONS 9/29/52

PLATTED ON CADASTRAL MAP NO.

PLATTED ON ASSESSOR'S BOOK NO. 984-3 BY

CHECKED BY CROSS REFERENCED

D BY Lacy 10-9-52

Recorded in Book 39224 Page 111, Official Records, June 23, 1952

RESOLUTION

Bу

BY

WHEREAS, Lots 68 and 69, Tract No. 17436, recorded in Book 431, Pages 15 and 16, of Maps, Records of Los Angeles County, were offered for dedication for public use for street purposes by said Tract, the dedication to be completed at such time as the Council shall accept the same for public street purposes; and

purposes; and NOW THEREFORE BE IT RESOLVED, that the former action of the City Council in rejecting said offer to dedicate is hereby rescinded and that the City of Los Angeles hereby accepts said Lots 68 and 69, Tract No. 17436, as public street, to be known as Sunburst Street, and

as <u>Sunburst Street</u>, and BE IT FURTHER RESOLVED, that the Director of the Bureau of Right of Way and Land of the City of Los Angeles is hereby directed to record a certified copy of this Resolution in the

office of the County Recorder of Los Angeles County, State of California. I HEREBY CERTIFY that the foregoing resolution was adopted by the Council of the City of Los Angeles at its meeting of May 26, 1952.

WALTER C. PETERSON, CITY CLERK By

<u>A. M. Morris,</u> #2311 Copied by Remey July 29, 1952, Compared by Schneider Morris, Deputy 56 BY DUTCH- 9-19-52 PLATTED ON INDEX MAP NO. PLATTED ON CADASTRAL MAP NO. BY

PLATTED ON ASSESSOR'S BOOK NO. 591 BY

CHECKED BY CROSS REFERENCED BY Lacy 10-20-52

Recorded in Book 39224 Page 112, Official Records, June 23, 1952

# RESOLUTION

WHEREAS, Lot 75, Tract No. 16291, recorded in Book 417, Pages 1 to 3, inclusive, of Maps, Records of Los Angeles County was offered for dedication for public use for street purposes by said Tract, the dedication to be completed at such time as the Council shall accept same for public street

purposes; and NOW THEREFORE BE IT RESOLVED, that the former action of the City Council in rejecting said offer to dedicate is hereby rescinded and that the City of Los Angeles hereby accepts said Lot 75, Tract No. 16291 as public street, said Lot 75, except the westerly 45 feet thereof, to be known as Hatteras Street and the westerly 45 feet of said Lot 75 to be known as Coldwater Canyon Avenue; and

BE IT FURTHER RESOLVED, that the Director of the Bureau of Right of Way and Land of the City of Los Angeles is hereby directed to record a certified copy of this resolution in the office of the County Recorder of Los Angeles County, State of California.

I HEREBY CERTIFY that the foregoing resolution was adopted by the Council of the City of Los Angeles at its meeting of May 26, 1952.

WALTER C. PETERSON, CITY CLERK

Ву

54 BY Gesler 9-26-52

BY

A. M. Morris, Deputy #2312 Copied by Remey July 29, 1952, Compared by Schneider

PLATTED ON INDEX MAP NO.

PLATTED ON CADASTRAL MAP NO.

PLATTED ON ASSESSOR'S BOOK NO. 679-3 BY CHECKED BY CROSS REFERENCED BY

Lacy 10-9-52

Recorded in Book 39224 Page 113, Official Records, June 23, 1952

## RESOLUTION

WHEREAS, Lots 161 to 164, inclusive, Tract No. 16595, recorded in Book 434, Pages 6, 7 and 8, of Maps, Records of Los Angeles County, were offered for dedication for public use for street purposes by said Tract, the dedication to be completed at such time as the Council shall accept the same for public street purposes; and

NOW THEREFORE BE IT RESOLVED, that the former action of the City Council in rejecting said offer to dedicate is hereby rescinded and that the City of Los Angeles hereby accepts said Lots 161 to 164, inclusive, Tract No. 16595, as public street, to be known as Amestoy Avenue, and

to be known as Amestoy Avenue, and BE IT FURTHER RESOLVED, that the Director of the Bureau of Right of Way and Land of the City of Los Angeles is hereby directed to record a certified copy of this Resolution in the office of the County Recorder of Los Angeles County, State of California.

I HEREBY CERTIFY that the foregoing resolution was adopted by the Council of the City of Los Angeles at its meeting of May 28, 1952.

WALTER C. PETERSON, CITY CLERK

#2313 Copied by Remey July 29, 1952, Compared by Schneider

Вy

BY

PLATTED ON INDEX MAP NO.

PLATTED ON CADASTRAL MAP NO.

PLATTED ON ASSESSOR'S BOOK NO. 984 BY

CHECKED BY

CROSS REFERENCED

BY Lacy 10-23-52

55 BY DUTCH 9-4-37

Recorded in Book 39224 Page 114, Official Records, June 23, 1952

#### RESOLUTION

WHEREAS, Lot 8, Tract No. 15596, recorded in Book 402, Page 19, Lot 4, Tract No. 15501, recorded in Book 339, Pages 22 and 23, and Lot 8, Tract No. 13513, recorded in Book 328, Pages 9 and 10, all of Maps, Records of Los Angeles County, were offered for dedication for public use for street purposes by said Tracts, the dedications to be completed at such time as the Council shall accept same for public street purposes: and

the Council shall accept same for public street purposes; and NOW THEREFORE BE IT RESOLVED, that the former actions of the City Council in rejecting said offers to dedicate are hereby rescinded and that the City of Los Angeles hereby accepts said Lot 8, Tract No. 15596, said Lot 4, Tract No. 15501, and said Lot 8, Tract No. 13513 as public street to be known as Weddington Street, and

BE IT FURTHER RESOLVED, that the Director of the Bureau of Right of Way and Land of the City of Los Angeles is hereby directed to record a certified copy of this resolution in the office of the County Recorder of Los Angeles County, State of California.

I HEREBY CERTIFY that the foregoing resolution was adopted by the Council of the City of Los Angeles at its meeting of May 28, 1952.

WALTER C. PETERSON, CITY CLERK

By A. M. Morris, Deputy

#2314 Copied by Remey July 29, 1952, Compared by Schneider

27

PLATTED ON INDEX MAP NO.55 BY DUTCH 10-1-52PLATTED ON CADASTRAL MAP NO.BY

PLATTED ON ASSESSOR'S BOOK NO.

D BY Lacy 11-5-52

BY

Recorded in Book 39224 Page 122, Official Records, June 23, 1952 RESOLUTION

WHEREAS, Lot 18, Tract No. 14401, recorded in Book 308, Pages 12, 13, and 14, of Maps, Records of Los Angeles County, was offered for dedication for public use for street purposes by said Tract, the dedication to be completed at such time as the Council shall accept the same for public street purposes; and

NOW THEREFORE BE IT RESOLVED, that the former action of the City Council in rejecting said offer to dedicate is hereby rescinded and that the City of Los Angeles hereby accepts the easterly 200 feet of said Lot 18, Tract No. 14401 as public street, to be known as Killion Street, and

street, to be known as Killion Street, and BE IT FURTHER RESOLVED, that the Director of the Bureau of Right of Way and Land of the City of Los Angeles is hereby directed to record a certified copy of this Resolution in the office of the County Recorder of Los Angeles County, State of California.

I HEREBY CERTIFY that the foregoing resolution was adopted by the Council of the City of Los Angeles at its meeting of May 29, 1952.

WALTER C. PETERSON, CITY CLERK By

#2315 Copied by Remey July 29, 1952, Compared by Schneider PLATTED ON INDEX MAP NO. A. M. Morris, Deputy Compared by Schneider 54 BY Gesler 9-26-52

PLATTED ON CADASTRAL MAP NO.

PLATTED ON ASSESSOR'S BOOK NO. 679-3 BY

CHECKED BY

CROSS REFERENCED BY Lacy 10-9-52

BY

Recorded in Book 39224 Page 121, Official Records, June 23, 1952

# RESOLUTION

WHEREAS, Lots 10, 11 and 12, Tract No. 17312, recorded in Book 435, Pages 16 and 17, of Maps, Records of Los Angeles County, were offered for dedication for public use for street purposes by said Tract, the dedication to be completed at such time as the Council shall accept same for public street purposes; and

NOW THEREFORE BE IT RESOLVED, that the former action of the City Council in rejecting said offer to dedicate is hereby rescinded and that the City of Los Angeles hereby accepts said Lots 10, 11 and 12, Tract No. 17312, as public street, to be known as Lemona Avenue; and

BE IT FURTHER RESOLVED, that the Director of the Bureau of Right of Way and Land of the City of Los Angeles is hereby directed to record a certified copy of this resolution in the office of the County Recorder of Los Angeles County, State of California.

I HEREBY CERTIFY that the foregoing resolution was adopted by the Council of the City of Los Angeles at its meeting of June 5, 1952.

WALTER C. PETERSON, CITY CLERK By

	A. M. Morris, Deputy
#2316 Copied by Remey July 29, 1952,	Compared by Schneider
PLATTED ON INDEX MAP NO.	55 BY DUTCH 9-4-52
PLATTED ON CADASTRAL MAP NO.	BY
PLATTED ON ASSESSOR'S BOOK NO. 986	BY
CHECKED BY CROSS REFERENCED	BY Lacy 10-9-52

Recorded in Book 39234 Page 365, Official Records, June 24, 1952 SEE E: 128-261 WHEREAS, Lot (44) Tract No. 15696, recorded in Book 437, Pages 19 and 20, and Lots 55 and 56, Tract No. 15695, recorded in Book 404, Pages 32 and 33, all of Maps, Records of Los Angeles County, were offered for dedication for public use for street purposes by said Tracts, the dedications to be completed at such time as the Council shall accept the same for public street purposes; and

for public street purposes; and NOW THEREFORE BE IT RESOLVED, that the former actions of the City Council in rejecting said offers to dedicate are hereby rescinded and that the City of Los Angeles hereby accepts said Lot 44, Tract No. 15696 and said Lots 55 and 56, Tract No. 15695, as public street, said Lot 44 to be known as Yarmouth <u>Avenue</u> and said Lots 55 and 56 to be known as Zelzah Avenue; and BE IT FURTHER RESOLVED, that the Director of the Bureau of Right of Way and Land of the City of Los Angeles is hereby directed to record a certified conv of this Besolution in the

directed to record a certified copy of this Resolution in the office of the County Recorder of Los Angeles County, State of California.

I HEREBY CERTIFY that the foregoing resolution was adopted by the Council of the City of Los Angeles at its meeting of June 4, 1952.

WALTER C. PETERSON, CITY CLERK By A. M. Morris, Deputy

#3361 Copied by Remey July 29, 1952, Compared by Schneider PLATTED ON INDEX MAP NO. 57 BY PARSONS 9/29/52 PLATTED ON CADASTRAL MAP NO. BY PLATTED ON ASSESSOR'S BOOK NO. BY CHECKED BY CROSS REFERENCED BY Lacy 10-9-52

29

Recorded in Book 39234 Page 366, Official Records, June 24, 1952

# RESOLUTION

WHEREAS, Lots 62, 63 and 64, Tract No. 16484, recorded in Book 410, Pages 33 and 34, of Maps, Records of Los Angeles County, were offered for dedication for public use for street purposes by said Tract, the dedication to be completed at such time as the Council shall accept same for public street purposes; and

NOW THEREFORE BE IT RESOLVED, that the former action of the City Council in rejecting said offer to dedicate is hereby rescinded and that the City of Los Angeles hereby accepts said Lots 63, 64 and the northerly 205.16 feet of said Lot 62, Tract No. 16484, as public street, to be known as Ethel Avenue, and BE IT FURTHER RESOLVED, that the Director of the Bureau of Right of Way and Land of the City of Los Angeles is hereby

directed to record a certified copy of this resolution in the office of the County Recorder of Los Angeles County, State of California.

I HEREBY CERTIFY that the foregoing resolution was adopted by the Council of the City of Los Angeles at its meeting of June 4, 1952.

WALTER C. PETERSON, CITY CLERK

BY Lacy 10-9-52

M. Morris, Deputy #3362 Copied by Remey July 29, 1952, Compared by Schneider PLATTED ON INDEX MAP NO. 54BY Gesler 9:28-52 PLATTED ON CADASTRAL MAP NO. BY

By

PLATTED ON ASSESSOR'S BOOK NO. 670 BY

CHECKED BY CROSS REFERENCED

Recorded in Book 39123 Page 350, Official Records, June 10, 1952

#### RESOLUTION

WHEREAS, Lot 8, Tract No. 15523, recorded in Book 418, Page 44, and Lot 8, Tract No. 17324, recorded in Book 424, Pages 24 and 25, all of Maps, Records of Los Angeles County, were offered for dedication for public use for street purposes by said Tracts, the dedications to be completed at such time as the Council shall accept same for public street purposes; and

the Council shall accept same for public street purposes; and NOW THEREFORE BE IT RESOLVED, that the former actions of the City Council in rejecting said offers to dedicate are hereby rescinded and that the City of Los Angeles hereby accepts said Lot 8, Tract No. 15523, and said Lot 8, Tract No. 17324 as public street to be known as Hesby Street, and BE IT FURTHER RESOLVED, that the Director of the Bureau of Right of Way and Land of the City of Los Angeles is hereby directed to record a certified copy of this resolution in the office of the County Becorder of Los Angeles County. State of

office of the County Recorder of Los Angeles County, State of California.

I HEREBY CERTIFY that the foregoing resolution was adopted by the Council of the City of Los Angeles at its meeting of May 8, 1952.

WALTER C. PETERSON, CITY CLERK

A.M.Morris, Deputy

#2724 Copied by Remey July 29, 1952, Compared by Schneider

By

PLATTED ON	I INDEX MAP NO.	54 BY Gesler 9-28-52
PLATTED ON	I CADASTRAL MAP NO.	BY
PLATTED ON	ASSESSOR'S BOOK NO. 553	BY .
CHECKED BY	CROSS REFERENCED	BY BERTTIE 10-14-52

Recorded in Book 39123 Page 348, Official Records, June 10, 1952

#### RESOLUTION

WHEREAS, Lots 36 and 37, Tract No. 16095, recorded in Book 413, Pages 44 to 46, inclusive, of Maps, Records of Los Angeles County, were offered for dedication for public use for street purposes by said Tract, the dedication to be completed at such time as the Council shall accept the same

for public street purposes; and NOW THEREFORE BE IT RESOLVED, that the former action of the City Council in rejecting said offer to dedicate is hereby rescinded and that the City of Los Angeles hereby accepts Lots 36 and 37, said Tract No. 16095, as public street to be known as Alcove Avenue, and BE IT FURTHER RESOLVED, that the Director of the Bureau of Right of Way and Land of the City of Los Angeles is hereby directed to record a certified copy of this Resolution in the office of the County Becorder of Los Angeles County. State of

office of the County Recorder of Los Angeles County, State of California.

I HEREBY CERTIFY that the foregoing resolution was adopted by the Council of the City of Los Angeles at its meeting of May 8, 1952.

WALTER C. PETERSON, CITY CLERK Ву

BY Lacy 10-23-52

M. Morris, Deputy #2725 Copied by Remey July 29, 1952, Compared by Schneider PLATTED ON INDEX MAP NO. 54 BY Gesler 9-26.52

PLATTED ON CADASTRAL MAP NO. BY

PLATTED ON ASSESSOR'S BOOK NO. ちらろ BY

CROSS REFERENCED CHECKED BY

Recorded in Book 39124 Page 167, Official Records, June 10, 1952

#### RESOLUTION

WHEREAS, Lots 52 and 53, Tract No. 16066, recorded in Book 360, Pages 26 and 27, of Maps, Records of Los. Angeles County, were offered for dedication for public use for street purposes by said Tract, the dedication to be completed at such time as the Council shall accept the same for public street

purposes; and NOW THEREFORE BE IT RESOLVED, that the former action of the City Council in rejecting said offer to dedicate is hereby rescinded and that the City of Los Angeles hereby accepts said Lots 52 and 53, Tract No. 16066, as public street, to be known as Arbor Dell Place, and

BE IT FURTHER RESOLVED, that the Director of the Bureau of Right of Way and Land of the City of Los Angeles is hereby directed to record a certified copy of this Resplution in the

office of the County Recorder of Los Angeles County, State of California. I HEREBY CERTIFY that the foregoing resolution was adopted by the Council of the City of Los Angeles at its meeting of May 12, 1952. WALTER C. PETERSON, CITY CLERK By Morris, Deputy

#2726 Copied by Remey July 30, 1952, Compared by Schneider 4/ BY Gesler 10.8.52 PLATTED ON INDEX MAP NO. PLATTED ON CADASTRAL MAP NO. BY PLATTED ON ASSESSOR'S BOOK NO. 562 BY CROSS REFERENCED BY

32

CHECKED BY

Recorded in Book 39124 Page 166, Official Records, June 10, 1952

# RESOLUTION

М.

Lacy 10-9-52

WHEREAS, Lots 40, 41 and 42, Tract No. 14905, recorded in Book 407, Pages 23 and 24, Lots 175 and 176, Tract No. 14349 recorded in Book 385, Pages 10 to 14, inclusive, and Lots 120, 121 and 122, Tract No. 15577, recorded in Book 369, Pages 4, 5 and 6, all of Maps, Records of Los Angeles County, were offered for dedication for public use for street purposes by said Tracts, the dedications to be completed at such time as the Council shall accent same for public street purposes; and

shall accept same for public street purposes; and NOW THEREFORE BE IT RESOLVED, that the former actions of the City Council in rejecting said offers to dedicate are hereby rescinded and that the City of Los Angeles hereby accepts said Lots 40, 41 and 42, Tract No. 14905, said Lots 175 and 176, Tract No. 14349, and said Lots 120, 121 and 122, Tract No. 15577, as public street said Lots 41, 42 and 40, except the northerly 30 feet thereof, to be known as Genesta Avenue; the northerly 30 feet of said Lot 40, said Lots 175, 176 and 122 to be known as Valerio Street, and said Lots 120 and 121 to be known as Wyandotte Street; and

BE IT FURTHER RESOLVED, that the Director of the Bureau of Right of Way and Land of the City of Los Angeles is hereby directed to record a certified copy of this resolution in the office of the County Recorder of Los Angeles County, State of California.

I HEREBY CERTIFY that the foregoing resolution was adopted by the Council of the City of Los Angeles at its meeting of May 12, 1952.

WALTER C. PETERSON, CITY CLERK By

Morris, Deputy A. M. #2727 Copied by Remey July 30, 1952, Compared by Schneider 55 BY DUTCH 9-4-53 PLATTED ON INDEX MAP NO. PLATTED ON CADASTRAL MAP NO. BY PLATTED ON ASSESSOR'S BOOK NO. 254 BY CHECKED BY CROSS REFERENCED BY Lacy 10-20-52

Recorded in Book 39124 Page 165, Official Records, June 10, 1952

## RESOLUTION

WHEREAS, Lots 42 and 43, Tract No. 16289, recorded in Book 378, Pages 5 and 6, of Maps, Records of Los Angeles County, were offered for dedication for public use for street purposes by said Tract, the dedication to be completed at such time as the Council shall accept the same for public street purposes; and

NOW THEREFORE BE IT RESOLVED, that the former action of the City Council in rejecting said offer to dedicate is hereby rescinded and that the City of Los Angeles hereby accepts said Lots 42 and 43, Tract No. 16289, as public street, said Lot 42 and the northerly 361.89 feet of said Lot 43 to be known as <u>Cleon Avenue</u> and the southerly 30 feet of said Lot 43 to be known as Erwin Street; and

BE IT FURTHER RESOLVED, that the Director of the Bureau of Right of Way and Land of the City of Los Angeles is hereby directed to record a certified copy of this Resolution in the office of the County Recorder of Los Angeles County, State of California.

I HEREBY CERTIFY that the foregoing resolution was adopted by the Council of the City of Los Angeles at its meeting of May 12, 1952.

WALTER C. PETERSON, CITY CLERK

A. M. Morris, Deputy

54 BY Gesler 9-26-52

BY

#2728 Copied by Remey July 30, 1952, Compared by Schneider

PLATTED BY INDEX MAP NO.

PLATTED BY CADASTRAL MAP NO.

PLATTED ON ASSESSOR'S BOOK NO. 676. BY

CHECKED BY

CROSS REFERENCED BY Lacy 10-9-52

By

Recorded in Book 39124 Page 164, Official Records, June 10, 1952

### RESOLUTION

WHEREAS, Lots 13, 14 and 15, Tract No. 14350, recorded in Book 419, Pages 22 and 23, of Maps, Records of Los Angeles County, were offered for dedication for public use for street purposes by said Tract, the dedication to be completed at such time as the Council shall accept the same for public street purposes; and NOW THEREFORE BE IT RESOLVED, that the former action of

NOW THEREFORE BE IT RESOLVED, that the former action of the City Council in rejecting said offer to dedicate is hereby rescinded and that the City of Los Angeles hereby accepts said Lot 13, (except the easterly 200 feet thereof), and said Lots 14, and 15 Tract No. 14380, as public street, to be known as Santa Rita Street, and

BE IT FURTHER RESOLVED, that the Director of the Bureau of Right of Way and Land of the City of Los Angeles is hereby directed to record a certified copy of this Resolution in the office of the County Recorder of Los Angeles County, State of California.

I HEREBY CERTIFY that the foregoing resolution was adopted by the Council of the City of Los Angeles at its meeting of May 14, 1952.

WALTER C. PETERSON, CITY CLERK By

A. M. Morris, Deputy

57 BY Parsons 3/23/5 PLATTED ON INDEX MAP NO. PLATTED ON CADASTRAL MAP NO. ΒY PLATTED ON ASSESSOR'S BOOK NO. 691 BY BY Lacy 10-20-52 CROSS REFERENCED CHECKED BY Recorded in Book 39123 Page 371, Official Records, June 10, 1952 Grantor: McGuire & Rennick, Inc., a corp. Grantee: <u>City of Los Angeles</u> Nature of Conveyance: Permanent easement Date of Conveyance: March 18, 1952 Consideration: \$1.00 Consideration: \$1.00 Granted for: <u>Public street purposes</u> Description: The westerly 30 feet of Lot 141, Property of The Lankershim Ranch Land & Water Co., as per map recorded in Book 31, Pages 39 to 44, inclusive, of Miscellaneous Records, in the office of the County Recorder of Los Angeles County; Except the northerly 761.23 feet thereof; Also except the southerly 412 feet thereof. Accepted by City of Los Angeles June 4, 1952 #2720 Copied by Remey July 30, 1952, Compared by Schneider PLATTED ON INDEX MAP NO. 54 BY Gester 9-28-52 PLATTED ON CADASTRAL MAP NO. BY PLATTED ON ASSESSOR'S BOOK NO. 676. BY CHECKED BY CROSS REFERENCED BY Beattie 10-14-52 Recorded in Book 39123 Page 365, Official Records, June 10, 1952 Grantor: McGuire & Rennick, Inc., a corp. Grantee: <u>City of Los Angeles</u> Nature of Conveyance: Permanent easement Date of Conveyance: March 18, 1952 Consideration: \$1.00 Consideration: \$1.00 Granted for: Public street purposes Description: The westerly 30 feet of the northerly 50 feet of the southerly 267 feet of Lot 141, Property of the Lankershim Ranch Land & Water Co., as per map recorded in Book 31, Pages 39 to 44, inclusive, of Miscellaneous Records, in the office of the office of the County Recorder of Los Angeles County. Accepted by City of Los Angeles June 4, 1952 #2721 Copied by Remey July 30, 1952, Compared by Schneider PLATTED ON INDEX MAP NO. 54BY Gesler 9.23.52 PLATTED ON CADASTRAL MAP NO. BY PLATTED ON ASSESSOR'S BOOK NO. BY 6/2 CHECKED BY CROSS REFERENCED BY Beat ie 10-14-52

#2729 Copied by Remey July 30, 1952, Compared by Schneider

Recorded in Book 39123 Page 360, Official Records, June 10, 1952 Grantor: McGuire & Rennick, Inc., a corp. Grantee: <u>City of Los Angeles</u> Nature of Conveyance: Permanent easement Date of Conveyance: March 18, 1952 SEE E: 128 - 161 Consideration: \$1.00 Public street purposes All that portion of Lot 141, Property of The Granted for: Description: Lankershim Ranch Land & Water Co., as per map recorded in Book 31, Pages 39 to 44, inclusive, of Miscellaneous Records, in the office of the County Recorder of Los Angeles County, bounded and described Recorder of Los Angeles County, bounded and described as follows: Beginning at the southwesterly corner of said lot; then northerly along the westerly line of said lot to the northerly line of the southerly 115 feet of said lot; thence easterly along said northerly line to a line parallel with and distant 20 feet westerly measured at right angles from said westerly line; thence southerly along said parallel line to a point distant thereon 29.96 feet north-erly from the southerly line of said lot; thence southeasterly along a curve concave to the Northeast, tangent at its point of beginning to said parallel line, and having a radius of 20 feet, an arc distand of 31.38 feet to a point of tangency in a line parallel with and distant 10 feet northerly at right angles to said last mentioned parallel line to the point of beginning. Accepted by City of Los Angeles June 4, 1952 #2722 Copied by Remey July 30, 1952, Compared by Schneider PLATTED ON INDEX MAP NO. BY. PLATTED ON CADASTRAL MAP NO. BY PLATTED ON ASSESSOR'S BOOK NO. 675 BY BY Beattie 10-14-52 CHECKED BY CROSS REFERENCED Recorded in Book 39265 Page 271, Official Records, June 27, 1952 Grantor: Pacific Palisades Community Methodist Church, a corp. formerly Pacific Palisades Community Methodist Episcopal Church, a corp. City of Los Angeles Grantee: Nature of Conveyance: Permanent easement Date of Conveyance: April 10, 1952 Consideration: \$1.00 Granted for: <u>Public alley purposes</u> Description: <u>The westerly 18 feet of Lots 34 to 38 inclusive in</u> Description: Block 32 of Tract No. 9300 as per map recorded in Book 125, Pages 55 to 78 of Maps, in the office of the County Recorder of said County. Also, The southerly 20 feet of Lot 38 in Block 32 of said Tract 9300; Except the westerly 18 feet. Accepted by City of Los Angeles June 25, 1952 # 2980 Copied by Remey July 30, 1952, Compared by Schneider PLATTED ON INDEX MAP NO. BY Dillon 10-27-52 58 BY PLATTED ON CADASTRAL MAP NO. platted on assessor's book no. 9/7BY CROSS REFERENCED BY Garcia 10-6-52 CHECKED BY

E-122

35

36 Recorded in Book 39265 Page 276, Official Records, June 27, 1952 Grantor: Pacific Palisades Community Methodist Church, a corp. formerly Pacific Palisades Community Methodist Episcopal Church, a corp. Grantee: <u>City of Los Angeles</u> Nature of Conveyance: Permanent easement Date of Conveyance: December 12, 1951 Consideration: \$1.00 Granted for: Public alley purposes Description: All that portion of Lot 38, Block 32, Tract No. 9300, as per map recorded in Book 125, Pages 55 to 78, inclusive, of Maps, in the office of the County Recorder of Los Angeles County, bounded and described as follows: Beginning at the intersection of the easterly line of the westerly 18 feet of said lot, with the north-erly line of the southerly 20 feet of said lot; thence northerly along said easterly line 10 feet to a point of tangency in a curve concave to the northeast. having a radius of 10 feet and being tangen Granted for: Public alley purposes concave to the northeast, having a radius of 10 feet and being tangent at its point of ending to said northerly line; thence southeasterly along said curve, an arc distance of 15.71 feet to said point of ending in said northerly line; thence westerly along said northerly line 10 feet to the point of beginning. Accepted by City of Los Angeles June 25, 1952 #2981 Copied by Remey July 30, 1952, Compared by Schneider 58 BY DILLON' 10-28-52 PLATTED ON INDEX MAP NO. PLATTED ON CADASTRAL MAP NO. BY BY. PLATTED ON ASSESSOR'S BOOK NO. 917 CROSS REFERENCED BY Garcia 10-6-52 CHECKED BY Recorded in Book 39265 Page 367 Official Records, June 27, 1952 Grantor: Harriet C. Johnston, a single woman Grantee: <u>City of Los Angeles</u> Nature of <u>Conveyance</u>: Permanent easement Date of Conveyance: May 19, 1952 Consideration: \$1.00 Granted for: Public alley purposes Description: The westerly 18 feet of Lot 22 in Block 32 of Tract No. 9300, as per map recorded in Book 125, Pages 55 to 78 of Maps, in the office of the County Recorder of said County. Accepted by City of Los Angeles June 25, 1952 #2989 Copied by Remey July 30, 1952, Compared by Schneider PLATTED ON INDEX MAP NO. 58 BY Dillon 10-29-52 PLATTED ON CADASTRAL MAP NO. BY PLATTED ON ASSESSOR'S BOOK NO. . BY BY Garcia 10-6-52 CHECKED BY CROSS REFERENCED

Recorded in Book 39265 Page 362, Official Records, June 27, 1952 Grantor: George B. Ross and Sue Ross, h/w Grantee: City of Los Angeles Nature of Conveyance: Permanent Easement Date of Conveyance: April 2, 1952 Consideration: \$1.00 Granted for: Public alley purposes The westerly 18 feet of Lot 23 in Block 32 of Tract No. 9300, as per map recorded in Book 125, Pages 55 to 78, inclusive, of Maps, in the office of the County Recorder of said County. Description: Accepted by City of Los Angeles June 25, 1952 #2990 Copied by Remey July 30, 1952, Compared by Schneider 58 BY Dillon 10-27-52 PLATTED ON INDEX MAP NO. PLATTED ON CADASTRAL MAP NO. BY PLATTED ON ASSESSOR'S BOOK NO. 7/7 BY CROSS REFERENCED BY Garcia 10-7-52 CHECKED BY Recorded in Book 39265 Page 357, Official Records, June 27, 1952 Grantor: Michael A. Kennedy, a married man Grantee: <u>City of Los Angeles</u> Nature of Conveyance: Permanent easement 1 Date of Conveyance: April 10, 1952 \$**1.**00 Consideration: Granted for: <u>Public alley purposes</u> Description: <u>The westerly 18 feet of Lot 24 in Block 32 of Tract</u> No. 9300, as per map recorded in Book 125, Pages 55 to 78, inclusive, of Maps, in the office of the County Recorder of said County. Accepted by City of Los Angeles June 25, 1952 #2991 Copied by Remey July 30, 1952, Compared by Schneider 58 BY Dillon 10-27-52 PLATTED ON INDEX MAP NO. PLATTED ON CADASTRAL MAP NO. BY -PLATTED ON ASSESSOR'S BOOK NO. BY CROSS REFERENCED BYGarcia 10-6-52 CHECKED BY Recorded in Book 39265 Page 352, Official Records, June 27, 1952 Grantor: Arilla E. Cameron, an unmarried woman City of Los Angeles Grantee: Nature of Conveyance: Permanent easement Date of Conveyance: April 4, 1952 Consideration: \$1.00 Granted for: Public alley purposes Description: The westerly 18 feet of Lot 25 in Block 32 of Tract No. 9300, as per map recorded in Book 125, Pages 55 to 78, inclusive, of Maps, in the office of the County Recorder of said County. Accepted by City of Los Angeles June 25, 1952 #2992 Copied by Remey July 30, 1952, Compared by Schneider

E-122

BY DILLON 10-27-52 PLATTED ON INDEX MAP NO. 58 PLATTED ON CADASTRAL MAP NO. ΒY PLATTED ON ASSESSOR'S BOOK NO. BY BY Garcia 10-7-52 CHECKED BY CROSS REFERENCED Recorded in Book 39265 Page 347, Official Records, June 27, 1952 Grantor: Roy G. Bose and Lois E. Bose, his wife Grantee: <u>City of Los Angeles</u> Nature of Conveyance: Permanent easement Date of Conveyance: April 5,1952 Consideration: \$1.00 Granted for: Public alley purposes Description: The westerly 18 feet of Lot 26 in Block 32 of Tract No. 9300, as per map recorded in Book 125, Pages 55 to 78, inclusive, of Maps, in the office of the County Recorder of said County. Accepted by City of Los Angeles June 25, 1952 #2993 Copied by Remey July 30, 1952, Compared by Schneider PLATTED ON INDEX MAP NO. 58 BY DILLON 10-27-52 PLATTED ON CADASTRAL MAP NO. BY. PLATTED ON ASSESSOR'S BOOK NO. BY CHECKED BY CROSS REFERENCED BY Garcia 10-7-52 Recorded in Book 39265 Page 342, Official Records, June 27, 1952 Grantor: Clifford D. Clearwater and Zola L. Clearwater, his wife Grantee: <u>City</u> of Los Angeles Grantee: <u>City of Los Angeles</u> Nature of Conveyance: Permanent easement Date of Conveyance: April 2, 1952 Consideration: \$1.00 Granted for: <u>Public alley purposes</u> Description: The westerly 18 feet of Lot 27, in Block 32 of Tract No. 9300, as per map recorded in Book 125, Pages 55 to 78, inclusive, of Maps, in the office of the County Recorder of said County. Accepted by City of Los Angeles June 25, 1952 #2994 Copied by Remey July 30, 1952, Compared by Schneider PLATTED ON INDEX MAP NO. BY DILLON 10-27-52 58 PLATTED ON CADASTRAL MAP NO. BY PLATTED ON ASSESSOR'S BOOK NO. BY CHECKED BY CROSS REFERENCED BY Garcia 10-7-52

E-122

Recorded in Book 39265 Page 312, Official Records, June 27, 1952 Grantor: Mabel Clare Thorp, a widow Grantee: City of Los Angeles Nature of Conveyance: Permanent easement Date of Conveyance: May 12, 1952 Consideration: \$1.00 Granted for: Public street purposes The westerly 18 feet of Lot 28 in Block 32 of Tract No. 9300, as per map recorded in Book 125, Pages 55 to 78, inclusive, of Maps, in the office of the County Recorder of said County. Description: Accepted by City of Los Angeles June 25, 1952 #2995 Copied by Remey July 30, 1952, Compared by Schneider 58 BY DILLON 10-27-52 PLATTED ON INDEX MAP NO. PLATTED ON CADASTRAL MAP NO. BY PLATTED ON ASSESSOR'S BOOK NO. BY CROSS REFERENCED CHECKED BY BYLLACY 10-7-52 Recorded in Book 39265 Page 307, Official Records, June 27, 1952 Grantor: Metropolitan Finance Corporation of California, a corp. Grantee: <u>City of Los Angeles</u> Nature of <u>Conveyance</u>: <u>Permanent</u> easement Date of Conveyance: April 1st, 1952 Consideration: \$1.00 Public alley purposes Granted for: The westerly 18 feet of Lot 30 in Block 32 of Tract No. 9300, as per map recorded in Book 125, Pages 55 to 78 inclusive, of Maps, in the office of the County Recorder of said County. Description: Accepted by City of Los Angeles June 25, 1952 #2996 Copied by Remey July 30, 1952, Compared by Schneider 58 BY DILLON 10-27-52 PLATTED ON INDEX MAP NO. PLATTED ON CADASTRAL MAP NO. BY PLATTED ON ASSESSOR'S BOOK NO. BY CHECKED BY CROSS REFERENCED BY Lacy 10-7-52 Recorded in Book 39265 Page 302, Official Records, June 27, 1952 Grantor: Adelle E. Glenn, a married woman, Howard P. Gluckman, a married man, and Jacob Gluckman, a widower, and Carmel G. Gluckman, wife of Howard P. Gluckman Grantee: City of Los Angeles Nature of Genveyance: Permanent easement April 7, 1952 Date of Conveyance: Consideration: \$1.00 Granted for: Public alley purposes The westerly 18 feet of Lot 31, in Block 32 of Tract Description: No. 9300, as per map recorded in Book 125, Pages 55 to 78 inclusive, of Maps, in the office of the County Recorder of said County. the Accepted by City of Los Angeles June 25, 1952 #2997 Copied by Remey July 30, 1952, Compared by Schneider E-122

40 BY D'-LON' 10-27-52 - 58 PLATTED ON INDEX MAP NO. PLATTED ON CADASTRAL MAP NO. BY PLATTED ON ASSESSOR'S BOOK NO. BY Lacy 10-7-52 CROSS REFERENCED BY CHECKED BY Recorded in Book 39265 Page 296, Official Records, June 27, 1952 Grantor: International Child Evangelism Fellowship, a corp. Grantee: City of Los Angeles Nature of Conveyance: Permanent easement Date of Conveyance: April 4, 1952 Consideration: \$ 1.00 Public alley purposes The westerly 18 feet of Lot 33 in Block 32 of Tract Granted for: Description: No. 9300, as per map recorded in Book 125, Pages 55 to 78, inclusive, of Maps, in the office of the County Recorder of said County. Accepted by City of Los Angeles June 25, 1952 #2998 Copied by Remey July 30, 1952, Compared by Schneider BY DILLON 10-27-52 58 PLATTED ON INDEX MAP NO. PLATTED ON CADASTRAL MAP NO. BY PLATTED ON ASSESSOR'S BOOK NO. 917 BY Lacy CHECKED BY CROSS REFERENCED BY 10-7-52 Recorded in Book 39265 Page 293, Official Records, June 27, 1952 Grantor: Harry A. Schwartz & Rosalyne G. Schwartz, h/w Grantee: <u>City of Los Angeles</u> Nature of Conveyance: Permanent easement Date of Conveyance: May 22, 1952 Consideration: \$1.00 Public street purposes That portion of Lot 108, Property of the Lankershim Ranch Land & Water Co., as per map recorded in Book 31, Pages 39 to 44, inclusive, of Miscellaneous Decorder of the County Recorder of Los Granted for: Description: Ranch Land & Water Co., as per map recorded in book 31, Pages 39 to 44, inclusive, of Miscellaneous Records, in the office of the County Recorder of Los Angeles County, bounded and described as follows: Beginning at the intersection of the northerly line of said Lot 108, (said northerly line being also the easterly prolongation of the southerly line of Victory Boulevard, 75 feet wide, as shown on map of Tract No. 15405, recorded in Book 375, Pages 11 and 12 of Maps, in the office of the County Recorder of said County), with the easterly line of said lot (said easterly line being also the north-erly prolongation of the westerly line of Laurel Canyon Boulevard, 75 feet wide, as shown on said map of Tract No. 15405); thence south-erly along said easterly line 145 feet; thence westerly along a line parallel with said northerly line to a line parallel with and distant 25 feet westerly, measured at right angles from said easterly line; thence northerly along said parallel line to a point distant thereon 35 feet southerly from its intersection with said northerly line; thence northwesterly in a direct line to a point in said northerly line distant 60 feet westerly from the point of beginning; thence easterly along said northerly line 60 feet to the point of beginning. Accepted by City of Los Angeles June 25, 1952 Accepted by City of Los Angeles June 25, 1952 #2999 Copied by Remey July 30, 1952, Compared by Schneider

54 BY Fester 9-26-52 PLATTED ON INDEX MAP NO. PLATTED ON CADASTRAL MAP NO. BY PLATTED ON ASSESSOR'S BOOK NO. 656 BY BY BERTTIE 10-19-52 CHECKED BY CROSS REFERENCED

Recorded in Book 39267 Page 335, Official Records, June 27, 1952 Entered in Judgment Book 2400, Page 351, June 24, 1952 CITY OF LOS ANGELES,

a municipal corporation,	Plaintiff,	No. 588,546
VS	ALCONTRACTOR OF	FINAL ORDER OF CONDEMNATION
JAMES M. FIDLER, et al.,	no solmo datant	) PARCELS 12-A(4) AND 14-A
Bain Concentration Comp	Defendants	aciant doint than a bide
	and the second second second	A STONE TO NOT OF THE STORE STORE

NOW, THEREFORE, IT IS HEREBY ORDERED, ADJUDGED, AND DECREED that the easements required for the widening and laying out of the first alley westerly of Gower Street from its terminus approximately 175 feet northerly of Hollywood Boulevard to Yucca Street as set forth and described in Paragraphs IX and XIV of the plaintiff's complaint on file herein and designated as Parcels 12-A (4) and 14-A, be and the same are herein and designated as parcels 12-A (4) and 14-A, be and the same are hereby condemned to the use of the plaintiff, The City of Los Angeles, a municipal corporation, and to the use of the public and dedicated to such public use for public street purposes of The City of Los Angeles; That the real properties in and upon which said easements for public street purposes are hereby condemned are located in the City of Los Angeles, County of Los Angeles, State of California and are more particularly described as follows, to wit:

PARCEL 12-A (4): That portion of the west four (4) feet of that certain ditch dedicated on the map of Del Mar Tract, in The City of Los Angeles, County of Los Angeles, State of California, as shown on map recorded in Book 6, Page 154 of Maps, in the office of the County Recorder of said County, which lies between the east-erly prolongation of the northerly and southerly lines of Lot: 14 of said Del Mar Tract.

PARCEL 14-A: The easterly 12 feet of Lot 14, Del Mar Tract, as per map recorded in Book 6, Page 154 of Maps, in the office of the County Recorder of Los Angeles County. DATED: June 20, 1952

Judge of the Superior Court #3652 Copied by Remey July 31, 1952, Compared by Schneider

PLATTED	ON	INDEX MAP	NO.		40 E	BY .	Hayes 9-	22-52	
PLATTED	ON	CADASTRAL	MAP NO.		E	BY			
PLATTED	ON	ASSESSOR	BOOK NO	. 29	5 E	BY			
CHECKED	BY	10. E J 01.	TROSS REF	ERENCED	E	BY	Lacy	10-20-	-52

Recorded in Book 39270 Page 148, Official Records, June 30, 1952 James M. Fidler, a married man, & Adeline C. Fidler, his wife Grantor: First Presbyterian Church of Hollywood, a corp. City of Los Angeles Grantee: Nature of Conveyance: Grant Deed Date of Conveyance: March 19, 1952 \$10.00 Public alley purposes and Public street purposes Consideration: Granted for: The easterly 50 feet of Lots 8 and 9, Del Mar Tract, as per map recorded in Book 6, Page 154, of Maps, in the office of the County Recorder of Los Angeles Description: County. To be used for PUBLIC STREET PURPOSES That portion of the East four (4) feet of that certain ditch Also, dedicated on the map of Del Mar Tract, in the City of Los Angeles, County of Los Angeles, State of California, as per map recorded in Book 6, Page 154, of Maps, in the office of the County Recorder of said County, which lies between the westerly prolongation of the northerly line of Lot 8 and the southerly line of Lot 9 of said Del Mar Tract. To be used for PUBLIC ALLEY PURPOSES Accepted by City of Los Angeles May 20, 1952 #396 Copied by Remey July 31, 1952, Compared by Schneider 40 BY Hayes 9-22-52 PLATTED ON INDEX MAP NO. PLATTED ON CADASTRAL MAP NO. ΒY PLATTED ON ASSESSOR'S BOOK NO. BY CHECKED BY CROSS REFERENCED BY-Lacy 10-20 57 Recorded in Book 39270 Page 143, Official Records, June 30, 1952 Grantor: National Kids! Day Foundation, a corp. Grantee: <u>City of Los Angeles</u> Nature of <u>Conveyance</u>: <u>Quitclaim Deed</u> Date of Conveyance: <u>March 19</u>, 1952 Consideration: \$1.00 Granted for: <u>Public alley purposes and Public street purposes</u> Description: <u>The easterly 50 feet of Lots 8 and 9, Del Mar Tract,</u> as per map recorded in Book 6, Page 154, of Maps, in the office of the County Recorder of Los Angeles County. To be used for PUBLIC STREET PURPOSES That portion of the East four (4) feet of that certain ditch Also, dedicated on the map of Del Mar Tract, in the City of Los Angeles, County of Los Angeles, State of California, as per map recorded in Book 6, Page 154, of Maps, in the office of the County Recorder of said County, which lies between the westerly prolongation of the northerly line of Lot 8 and the southerly line of Lot 9 of said Del Mar Tract. To be used for PUBLIC ALLEY PURPOSES Accepted by City of Los Angeles May 20, 1952 #395 Copied by Remey July 31, 1952, Compared by Schneider 40 BY Hoyes 9-22-52 PLATTED ON INDEX MAP NO. PLATTED ON CADASTRAL MAP NO. BY 19. PLATTED ON ASSESSOR'S BOOK NO. BY CHECKED BY Lacy 10-20-52 CROSS REFERENCED BY

Recorded in Book 39313 Page 434, Official Records, July 3, 1952 Harry A. Schwartz, joined by his wife, Rosalyne G. Schwartz City of Los Angeles Grantor: Grantee: Nature of Conveyance: Permanent Easement

Date of Conveyance: April 11, 1952

\$**1.0**0 Consideration: Granted for:

Public street purposes Description:

All that portion of Lot 108, Property of the Lankershim Ranch Land & Water Co. as per map recorded in Book 31, Pages 39 to 44 inclusive of Miscellaneous Records, in the office of the County Recorder of Los Angeles County, bounded and described as follows: Beginning at a point in the southerly line of Victory Boulevard 75 feet wide, distant westerly along said southerly line and its east-erly prolongation 60 feet from the northerly prolongation of the westerly line of Laurel Canyon Boulevard, 75 feet wide, as said

Victory Boulevard and Laurel Canyon Boulevard are shown on map of Tract No. 15405, recorded in Book 375, Pages 11 and 12 of Maps, in the office of said County Recorder; thence westerly along said south-erly line 85 feet to the westerly line of the land described in deed to Harry A. Schwartz, recorded in Book 18874, Page 90 of Official Records, in the office of said County Recorder; thence southerly along said last mentioned westerly line to a line parallel with and distant 25 feet southerly, measured at right angles from said south-erly line of Victory Boulevard; thence easterly along said parallel line to a line extending from the point of beginning of this description to a point in the northerly prolongation of a line parallel with and distant 25 feet westerly, measured at right angles from said westerly line of Laurel Canyon Boulevard, said point being distant southerly along said last mentioned northerly prolongation 35 feet from said easterly prolongation of the southerly line of Victory Boulevard; thence northwesterly, in a direct line to the point of beginning. Accepted by City of Los Angeles July 1, 1952

#2859 Copied by Remey August 4, 1952, Compared by Schneider

PLATTED ON INDEX MAP NO.

54 BY Ges/er 9-28-52

BY

PLATTED ON CADASTRAL MAP NO.

651-2 PLATTED ON ASSESSOR'S BOOK NO. BY

CHECKED BY

CROSS REFERENCED

BY Beattie 10-14-52

AS TO PARCEL S

Recorded in Book 39305 Page 305, Official Records, July 3, 1952 Entered in Judgment Book 2403 Page 257, June 27, 1952 CITY OF LOS ANGELES a ) No. 588-547 CITY OF LOS ANGELES a municipal corporation plaintiff, STINAL ORDER OF CONDEMNATION

JOHN HARRY JOHNSON, et al., Defendants,

NOW, THEREFORE, IT IS HEREBY ORDERED, ADJUDGED AND DECREED that the easement required for public street purposes in and upon the real property described in Paragraph VII of the complaint on file herein and designated therein as Parcel 8, in connection with the widening of Gaviota Avenue, a public street of The City of Los Angeles, ad-jacent to the westerly side thereof between a line approximately 1277 feet northerly of and a line approximately 1029 feet northerly of Ventura Boulevard, in The City of Los Angeles, County of Los Angeles, State of California, be and the same is hereby condemned to the use of the plaintiff THE CITY OF LOS ANGELES, a municipal corp-oration, and to the use of the public for public street purposes of The City of Los Angeles, and dedicated to such public use for public street purposes of The City of Los Angeles.

44 That the real property in and upon which said easement for public That the real property in and upon which said easement for public street purposes is condemned is located in The City of Los Angeles, County of Los Angeles, State of California, and is more particularly described as follows, to wit: <u>PARCEL 8</u>: The easterly 30 feet of the south 82.5 feet of the north 165 feet of Lot 6, Block 25, Tract No. 2955, as per map recorded in Book 31, Pages 62 to 70 inclusive of Maps, in the office of the County Recorder of Los Angeles County of the County Recorder of Los Angeles County. DATED: June 26, 1952 Samuel R. Blake Presiding Judge of the Superior Court #3532 Copied by Remey August 4, 1952, Compared by Schneider 55 BY DUTCH 9-4-52 PLATTED ON INDEX MAP NO. BY PLATTED ON CADASTRAL MAP NO. 566-2 PLATTED ON ASSESSOR'S BOOK NO. BY BY CROSS REFERENCED Lacy 10-21-52 CHECKED BY Recorded in Book 39293 Page 287, Official Records, July 2, 1952 Grantor: Jess A. Selby and Etta V. Selby, h/w Grantee: City of Los Angeles Nature of Conveyance: Permanent Easement Date of Conveyance: April 18, 1952 Consideration: \$1.00 Granted for: Public Street Purposes Description: All that portion of Lot 7, Tract No. 12139, as per map recorded in Book 236, Pages 38 to 40 inclusive, of Maps, in the office of the County Recorder of Los Angeles County, lying westerly of the following described line: Beginning at the intersection of the northeasterly line of Lot 2, Tract No. 1584, as per map recorded in Book 22, Pages 174 and 175 of Maps, in the office of said County Recorder, with a line parallel with and distant 20 feet southeast-erly. measured at right angles from the southeasterly line of Van Consideration: \$1.00 Recorder, with a line parallel with and distant 20 feet southeast-erly, measured at right angles from the southeasterly line of Van Nuys Boulevard as described in deed to the City of Los Angeles, recorded in Book 533, Page 100 of Official Records, in the office of said County Recorder; thence southwesterly along said parallel line 322.02 feet; thence southwesterly along a curve concave to the Southeast, having a radius of 950 feet and being tangent to said last mentioned course, an arc distance of 806.15 feet to a point of tangency in the westerly line of Lot 8, said Tract No. 12139. Accepted by City of Los Angeles, June 30, 1952 # 3342 Copied by Remey August 4, 1952, Compared by Schneider 53 BY PARSONS 9/23/52 PLATTED ON INDEX MAP NO.

PLATTED ON CADASTRAL MAP NO.BYPLATTED ON ASSESSOR'S BOOK NO.BYCHECKED BYCROSS REFERENCEDBYLacy 10-21-52

Recorded in Book 39293 Page 274, Official Records, July 2, 1952 Grantor: Los Angeles County Flood Control District Grantee: <u>City of Los Angeles</u> Nature of Conveyance: Permanent Easement Date of Conveyance: October 23, 1951 Consideration: Granted for: Public street purposes Those portions of Lots 1, 2, 3, 4 and 11, Block 20, Tract No. 7307, as shown on map recorded in Book 55, pages 1 to 5 inclusive, of Maps, in the office of the Recorder of the County of Los Angeles, lying souther b Description: Recorder of the County of Los Angeles, lying southerly of the following described line: Beginning at the southeasterly corner of Lot 4 of said Block 20; thence S. 88°18'19"W 24.25 feet along the southerly line of said Lot 4 to the beginning of a tangent curve, concave to the north and having a radius of 575 feet; thence westerly along said curve 218.08 feet; thence tangent to said curve N. 69°57'50" W. 150.81 feet to a point in the westerly line of said Lot 11, distant N. 0°01'52" E. 23.06 feet from the south westerly corner of said Lot. Also those portions of Lots 19, 20, 21 22, 23 and 28, Block 18, of said Tract No. 7307, lying southerly of the following described line: Beginning at the southwesterly corner of Lot 28 of said Block 18; thence N. 87°16'57" E. 108.33 feet, along the southerly line of said Lot 28, to the beginning of a tangent curve concave to the north and having a radius of 475 feet; thence easterly along said curve 57.28 feet; thence tangent to said curve, N. 80°22'25" E. 154.38 feet to a point in the southerly line of said Lot 19, said point being in a curve concave to the south and having a radius of 504.85 feet and distant easterly along said curve, 7.39 feet from the southwesterly corner of said Lot 19. Subject to all matters of record. Accepted by City of Los Angeles June 30, 1952 Accepted by City of Los Angeles June 30, 1952 #3343 Copied by Remey August 4, 1952, Compared by Schneider 55 BY DUTCH 9-1-52 PLATTED ON INDEX MAP NO. PLATTED ON CADASTRAL MAP NO. BY 6 BY PLATTED ON ASSESSOR'S BOOK NO. CHECKED BY CROSS REFERENCED BY Lacy 10-21-52 Recorded in Book 39344 Page 309, Official Records, July 9, 1952 Grantor: Los Angeles City High School District Grantee: City of Los Angeles Grantee: <u>City of Los Angeles</u> Nature of <u>Conveyance</u>: Easement Date of Conveyance: March 14, 1952 Consideration: FM-20140). Public street purposes FM-2014C Lots 2, 3, 4 and 5 in Tract No. 14285, as per map recorded in Book 404, Pages 36 and 37 of Maps, in the office of the County Recorder of Los Angeles County. Granted for: Descriptions Accepted:by City of Los Angeles July 7, 1952 #2986 Copied by Remey August 4, 1952, Compared by Schneider PLATTED ON INDEX MAP NO. 54 BY Gesler 9.26.52 PLATTED ON CADASTRAL MAP NO. BY 915-1 PLATTED ON ASSESSOR'S BOOK NO. BY CHECKED BY CROSS REFERENCED BY Lacy 10-20-52

E-122

Recorded in Book 39338 Page 270, Official Records, July 9, 1952 Entered in Judgment Book 2406 Page 9, July 3, 1952 CITY OF LOS ANGELES, a municipal corporation, No. 580,521

	Plaintiff,	
VS		)FINAL ORDER OF. CONDEMNATION
BYRON HERNON, et al.,	<ul> <li>A second sec second second sec</li></ul>	) Parcels 6-A, 7-A, 8-A
	Defendan <b>ts.</b>	

NOW, THEREFORE, IT IS HEREBY ORDERED, ADJUDGED AND DECREED that the easements required for the widening and laying out of Vista Del Mar Lane adjacent to the easterly side thereof between Vista Del Mar and a line approximately 355 feet northerly thereof, in The City of Los Angeles, County of Los Angeles, State of California, as set forth in Paragraph VIII of the complaint, in, upon, along and across Parcels 6-A, 7-A, and S-A, together with the right to improve, construct and maintain Vista Del Mar Lane from Culver Boulevard to Vista Del Mar, Vista Del Mar Lane, as proposed to be widened and laid out adjacent to the easterly side thereof between Vista Del Mar and a line approximately 355 feet northerly thereof and Vista Del Mar, as set forth in Paragraphs IX and X of the complaint on file herein, contiguous to and abutting on Parcels 3-B, 4-B, 5-B, 6-B, 7-B and S-B, together with the easements for the extension of slopes of fills as described in Paragraph XI of the complaint in and upon the parcels designated as Parcels 3-C, 4-C, 5-C, 6-C, 7-C and S-C, be and the same are hereby condemned to the use of the plaintiff, The City of Los Angeles, a municipal corporation, and to the use of the public for public street purposes of The City of Los Angeles. That Parcels 6-A, 7-A and S-A hereinbefore referred to are described as follows, to wit:

hereinbefore referred to are described as follows, to wit: <u>PARCEL 6-A</u>: That portion of Lot 29, Block D, Tract No. 8557, as per map recorded in Book 103, Pages 1, 2 and 3 of Maps, in the office of the County Recorder of Los Angeles County, lying westerly of the following described line: Beginning at the northwesterly corner of Lot 23, Block D, said Tract No. 8557; thence southerly along the curved westerly lines of Lots 23, 24, 25, 26 and 27 said Block D, an arc distance of 237.05 feet to a point of tangency in the straight westerly line of said Lot 27; thence South 7°07'53" East along the westerly line of Lots 27 and 28, said Block D a distance of 99.89 feet; thence easterly at right angles to said last mentioned course 2 feet to a line parallel with and distant 2 feet easterly measured at right angles from said last mentioned course; thence southeasterly along a curve, concave to the East tangent at its point of beginning to said parallel line and having a radius of 685.23 feet an arc distance of 202.00 feet to a point. DADCEL 7 A: "Becar pertings of Plack D, Place Del Bey

PARCEL 7-A: Those portions of Block D, Playa Del Rey Townsite, Sheet No. 2, as per map recorded in Book 2, Pages 65 and 66 of Maps, in the office of the County Recorder of Los Angeles County, lying southerly of the southerly line of Lot 32, Block D, Tract No. 8557, as per map recorded in Book 103, Pages 1, 2 and 3 of Maps, in the office of the County Recorder of said County, and of Lots 30, 31 and 32, Block D said Tract No. 8557, conveyed to Cora W. McCoye, described in deeds recorded in Book 14291, Page 268 and Book 25026, Page 43 both Official Records, in the office of the County Recorder of Los Angeles County lying westerly of the following described line: Beginning at the northwesterly corner of Lot 23, Block D said Tract No. 8557; thence southerly along the curved westerly lines of Lots 23, 24, 25, 26 and 27 said Block D, an arc distance of 237.05 feet to a point of tangency in the straight westerly line of said Lot 27; thence South 7°07'53" East along the westerly line of Lots 27 and 28, said Block D a distance of 99.89 feet; thence easterly at right angles to said last mentioned course 2 feet to a line parallel with and distant 2 feet easterly measured at right angles from said last mentioned course; thence southeasterly along a curve, concave to the East tangent at its point of beginning to said parallel line and having a radius of 688.23 feet an arc distance of 202.00 feet to a point of tangency in a line that bears South 23°56'53" East; thence South 23°56'53" East 77.33 feet to a point of tangency in a curve

concave to the north, having a radius of 13 feet; thence easterly along said last mentioned curve to a line extending southwesterly from the southeasterly corner of Lot 32 Block D said Tract No.8557, said last mentioned line is shown on map of said Tract No.8557 as having a bearing of South 15°22'00" West and a length of 244.23 feet. Except any portion thereof that may be public street.

PARCEL 5-A: Those portions of Block D, Playa Del Rey Townsite, Sheet No. 2, as per map recorded in Book 2, Pages 65 and 66 of Maps, in the office of the County Recorder of Los Angeles County lying southerly of the southerly line of Lot 32, Block D, Tract No. 8557, as per map recorded in Book 103, Pages 1, 2 and 3 of Maps, in the office of the County Recorder of said County, and of said Lot 32, Block D, Tract No. 8557, included within a parcel of land bounded and described as follows: Commencing at the northwesterly corner of and described as follows: Commencing at the northwesterly corner of Lot 23, Block D said Tract No. 8557; thence southerly along the curved westerly lines of Lots 23, 24, 25, 26and 27 said Block D, an arc distance of 237.05 feet to a point of tangency in the straight westerly line of said Lot 27; thence South 7°07'53" East along the westerly line of Lots 27 and 28, said Block D a distance of 99.89 feet; thence easterly at right angles to said last mentioned course 2 feet to a line parallel with and distant 2 feet easterly measured 2 feet to a line parallel with and distant 2 feet easterly measured at right angles from said last mentioned course; thence southeasterly along a curve, concave to the East tangent at its point of beginning to said parallel line and having a radius of 688.23 feet an arc distance of 202.00 feet to a point of tangency in a line that bears South 23°56'53" East; said last mentioned point of tangency being the TRUE POINT OF BEGINNING; thence South 23°56'53" East 77.33 feet to a point of tangency in a curve, concave to the north having a radius of 13 feet; thence easterly along said last mentioned curve to a line extending southwesterly from the southeasterly corner of Lot 32, Block D, said Tract No. 8557, said last mentioned line is shown on map of said Tract No. 8557 as having a bearing of South 18° 22'00" West and a length of 244.23 feet; thence South 18°22'00" West along said last mentioned line to the easterly line of Vista Del Mar Lane, 18 feet wide, shown as Ocean View Lane on map of said Tract No. 8557; thence northerly along said easterly line of Vista Del Mar Lane to the northerly line of said Lot 32, Block D, Tract No. 8557; thence easterly along said last mentioned northerly line to that certain curve hereinbefore described as being concave to the East and having a radius of 688.23 feet; thence southeasterly along said certain curve to the TRUE POINT OF BEGINNING. Except any portion of said parcel of land conveyed to Cora W. McCoye described in deeds recorded in Book 14291 Page 268 and Book 25026, Page 43, both Official Records, in the office of the County Recorder of Los Angeles County. Also except any portion that may be public street.

PARCEL 3-B to 8-B (Not copied-pertain to damages)

PARCEL 3-C to 8-C (Not copied-pertain to slopes)

DATED: July 2, 1952

		amuel R. Blake
	Acting Presiding Jud	lge of the Superior Court
	#3095 Copied by Remey August 5, 1952, Co	ompared by Schneider
•	PLATTED ON INDEX MAP NO.	BY
		777
	PLATTED ON CADASTRAL MAP NO.	BY
	PLATTED ON ASSESSOR'S BOOK NO. 572	BY
	CHECKED BY CROSS REFERENCED	BY
	and the second	

Recorded in Book 39351 Page 436, Official Records, July 10, 1952

#### RESOLUTION

WHEREAS, Lots 39 to 44, inclusive, Tract No. 17726, recorded in Book 437, Pages 24 and 25, of Maps, Records of Los Angeles County, were offered for dedication for public use for street purposes by said Tract, the dedication to be completed at such time as the Council shall accept the same for public street purposes; and

NOW THEREFORE BE IT RESOLVED, that the former action of the City Council in rejecting said offer to dedicate is hereby rescinded and that the City of Los Angeles hereby accepts said Lots 39 to 44, inclusive, Tract No. 17726, as public street, said Lots 40, 41 and the northerly 515 feet of said Lot 39 to be known as <u>Goodland Avenue</u>, the southerly 29 feet of said Lot 39 to be known as Hatteras Street and said Lots 42, 43 and 44 to be known as Alcove Avenue; and

BE IT FURTHER RESOLVED, that the Director of the Bureau of Right of Way and Land of the City of Los Angeles is hereby directed to record a certified copy of this Resolution in the office of the Approved and adopted this 16th day of June,

WALTER C. PETERSON, CITY CLERK Morris By\_\_

A. W. Morr. Deputy

BY

BY

#2894 Copied by Remey August 5, 1952, Compared by Schneider

PLATTED ON INDEX MAP NO.

48

PLATTED ON CADASTRAL MAP NO.

PLATTED ON ASSESSOR'S BOOK NO. 679

CHECKED BY CROSS REFERENCED -BY Lacy 10-21-52

54 BY Gesler 9.26.52

Recorded in Book 39351 Page 437, Official Records, July 10, 1952

# RESOLUTION

WHEREAS, Lot 92, Tract No. 14340, recorded in Book 315, Pages 48 and 49, of Maps, Records of Los Angeles County, was offered for dedication for public use for street purposes by said Tract, the dedication to be completed at such time as the Council shall accept the

same for public street purposes; and NOW THEREFORE BE IT RESOLVED, that the former action of the City Council in rejecting said offer to dedicate is hereby rescind-ed and that the City of Los Angeles hereby accepts said Lot 92, Tract No. 14340, as public street, the northerly 120 feet of said Lot 92 to be known as Stansbury Avenue and the southerly 29 feet of said Lot 92 to be known as Hart Street; and

BE IT FURTHER RESOLVED, that the Director of the Bureau of Right of Way and Land of the City of Los Angeles is hereby directed to record a certified copy of this Resolution in the office of the County Recorder of Los Angeles County, State of California.

Approved and adopted June 19, 1952

WALTER C.PETERSON, CITY CLERK By\_ A. W. Morris

Deputy

#2895 Copied by Remey August 5, 1952, Compared by Schneider

PLATTED ON INDEX MAP NO.55BY DUTCH 9-4-52PLATTED ON CADASTRAL MAP NO.BYPLATTED ON ASSESSOR'S BOOK NO. 630-1BYCHECKED BYCROSS REFERENCEDBYLacy 10-23-52

Recorded in Book 39351 Page 438, Official Records, July 10, 1952

RESOLUTION

WHEREAS, Lots 38, 39 and 40, Tract No. 16095, recorded in Book 413, Pages 44 to 46, inclusive, of Maps, Records of Los Angeles County, were offered for dedication for public use for street purposes by said Tract, the dedication to be completed at such time as the Council shall accept the same for public street purposes; and NOW THEREFORE BE IT RESOLVED, that the former action of the City Council in rejecting said offer to dedicate is hereby rescinded and that the City of Los Angeles hereby accepts said Lots 38, 39 and 40, Tract No. 16095 to be known as La Maida Street; and BE IT FURTHER RESOLVED, that the Director of the Bureau of Right of Way and Land of the City of Los Angeles is hereby directed to record a certified copy of this Resolution in the office of the County Recorder of Los Angeles County, State of California. Approved and adopted this 18th day of June, 1952 WALTER C. PETERSON, CITY CLERK A. W. Morris By Deputy #2896 Copied by Remey August 5, 1952, Compared by Schneider PLATTED ON INDEX MAP NO. 54 BY Gesler 9-27-52 PLATTED ON CADASTRAL MAP NO. BY PLATTED ON ASSESSOR'S BOOK NO. 553 BY CHECKED BY CROSS REFERENCED BY Lacy 10-23-52 Recorded in Book 39291 Page 235, Official Records, July 1, 1952 Grantor: Reese L. Milner, doing business as, Milner Oil Company, Warren L. Meeker, an unmarried man and Russell D.Garner. City of Los Angeles Grantee: Nature of Conveyance: Quitclaim Deed Date of Conveyance: May 14, 1952 Consideration: \$1.00 Granted for: Description: That portion of Lot V of the One Hundred Eleven Acre Range of New San Pedro (commonly known as Wilmington), as per map recorded in Book 6, Pages 66 and 67 of deeds Records of Los Angeles County, included within a strip of land, 35 feet wide, lying easterly of and contigu-ous to the westerly line of said Lot V and extending from the north-erly line of that certain parcel of land in said Lot V vested in the Ronan Realty Company and described in deed recorded in Book 6482, Page 141 of Deeds, Records of said County, to the northerly line of that certain parcel of land described in deed to the City of Los Angeles recorded in Book 24617, Page 41, Official Records of said County. Accepted by City of Los Angeles June 30, 1952 #4150 Copied by Remey August 5, 1952, Compared by Schneider Description: That portion of Lot V of the One Hundred Eleven Acre

49

E-122 .

PLATTED ON INDEX MAP NO.

PLATTED ON CADASTRAL MAP NO.

PLATTED ON ASSESS	OR'S BOOK NO.	2.65 B	Y	
CHECKED BY	CROSS REFERENC	ED B	Y Lacy 11-6-	52
Recorded in Book 39 Entered in Judgment	763 Page 372, Off Book 2406 Page 2	icial Records	, July 11, 952	1952
THE CITY OF LOS ANG municipal corporati	ELES, a )	NO. 564,	680	
· · · · · · · · ·		FINAL ORDER	OF CONDEMNA	ATION
vs. NOLA W. HAINES, et	) 	AS TO PARCEL	S 55-4 55-	-B
NOLA W. HAINES, CO	Defendants.	56-A AND 56-	$B \cdot C F 234$	0-1
			· · ·	÷
NOW, THEREFORE, IT the real properties quired for the wide 437 feet easterly of Fulton Avenue; Fult from a line approxi imately 323 feet so from a line approxi ly 304 feet westerl easterly side there 210 feet southerly a line approximatel 1301 feet southerly approximately 634 f westerly of Coldwat approximately 786 f westerly of Coldwat Ordinance No. 95221 Parcels 55-A and 56 and maintain the po Street and Vanowen line approximately feet westerly of Fu herein proposed to southerly of to a 1	IS HEREBY ORDEREI s set forth in the ening of Vanowen S of to a line appro- con Avenue, adjace mately 226 feet s outherly of Vanowe mately 982 feet e of from Victory B of from Victory B of Victory Bouley y 1300 feet north of Oxnard Street Set easterly of t feet easterly of t feet easterly of t feet canyon Avenue; eet easterly of t feet as herein 0 The City of I ortions of public Street as herein 437 feet easterly ton Avenue; Fult be widened from a	ADJUDGED, A complaint on street from a eximately 363 ent to the eas southerly of t en Street; Vic easterly of to bulevard to a vard; Coldwate erly of to a t; Oxnard Stre to a line appr burbank Boul to a line appr in the manne os Angeles, a the right to street referr proposed to b y of to a line a line approxi	ND DECREED file here line approx feet wester terly side o a line ap tory Boule a line approx a line approx canyon A line approx et from a oximately r provided nd designat improve, o e widened Fulton Ave mately 226	That In re- ximately rly of thereof, pprox- ward proximate- to the pximately venue from ximately line +09 feet a line 329 feet for by ted as construct, anowen from a tely 363 enue as feet
Street; Victory Bou	levard and Victor	y Boulevard a	s herein pi	coposed to
be widened from a 1	ine approximately	r 982 feet eas	terly of to	aline
approximately 304 f Ethel Avenue as her	eet westerly of H	chel Avenue; De widened fro	m Victory F	le and Boulevard
to a line approxima	tely 210 feet sou	therly of Vic	tory Boule	vard; Cold-
water Canyon Avenue	and Coldwater Ca	nyon Avenue a	s herein pi	coposed to
be widened from a l approximately 1301	feet southerly of	' Oxnard Stree	t: Oxnard S	Street and
Oxnard Street as he	rein proposed to	be widened fr	om a line a	approximate -
ly 634 feet easterl	y of to a line ap	proximately 4	09 feet we	sterly of
Coldwater Canyon Av herein proposed to				
easterly of to a li Canyon Avenue, as s	ne approximately	329 feet west	erly of Col	Ldwater

28 BY Hayes 10-3-52

BY

herein, contiguous to Parcels 55-B and 56-B, be and the same are here-by condemned to the use of the plaintiff, The City of Los Angeles, a municipal corporation, and to the use of the public for public street purposes of The City of Los Angeles. That the real properties herein condemned for the aforesaid uses is located in the City of Los Angeles,

County of Los Angeles, State of California, and are more particularly bounded and described as follows, to wit:

PARCEL <u>55-A</u>. The northerly 17 feet of the westerly 0.02 feet of the easterly 219.52 feet of the northerly 80 feet of the west one-half (1/2) of Lot 50, Tract No. 1000, Sheet No. 2, as per map recorded in Book 19, Page 2 of Maps, in the office of the County Recorder of Los Angeles County. PARCEL 56-A. The northerly 17 feet of the westerly 0.48 feet of the PARCEL 56-A. The northerly  $\frac{1}{2}$  feet of the west one-half (1/2) easterly 220 feet of the northerly 80 feet of the west one-half (1/2) of Lot 50, Tract No. 1000, Sheet No. 2, as per map recorded in Book 19, Page 2 of Maps in the office of the County Recorder of Los Angeles County. That the real properties contiguous to and abutting upon tho'se streets, the right to improve, construct and maintain which is condemned in accordance with Paragraphs IX and X of the complaint herein, are described as follows: <u>PARCEL 55-B</u>. The westerly 0.02 feet of the easterly 219.52 feet of the northerly 80 feet of the west half of Lot 50, Tract No. 1000 as per map recorded in Book 19, Page 2 of Maps, in the office of the County Recorder of Los Angeles County. Except that portion described in Parcel 55-A hereof. PARCEL 56-B. The westerly 0.48 feet of the east 220 feet of the north 80 feet of the west half of Lot 50, Tract No. 1000, as per map re-corded in Book 19, Page 2 of Maps, in the office of the County Re-corder of Los Angeles County. Except that portion described in Parcel 56-A hereof. DATED: July 3, 1952 Samuel R. Blake Acting Presiding Judge of the Superior Court #3429 Copied by Remey August 7, 1952, Compared by Schneider

PLATTED ON INDEX MAP NO.

PLATTED ON CADASTRAL MAP NO.

PLATTED ON ASSESSOR'S BOOK NO. 679-3 ΒY

CHECKED BY CROSS REFERENCED

Recorded in Book 39373 Page 13, Official Records, July 14, 1952

## RESOLUTION

WHEREAS, Lots 85, 86 and 87, Tract No. 15465, recorded in Book 403, Pages 28 and 29, of Maps, Records of Los Angeles County, were offered for dedication for public use for street purposes by said Tract, the dedication to be completed as such time as the Council shall accept the same for public street purposes; and

NOW THEREFORE BE IT RESOLVED, that the former action of the City Council in rejecting said offer to dedicate is hereby rescinded and that the City of Los Angeles hereby accepts said Lots 85, 86 and 87, Tract No. 15465, as public street, to be known as Burnet Avenue, and

BE IT FURTHER RESOLVED, that the Director of the Bureau of Right of Way and Land of the City of Los Angeles is hereby directed to record a certified copy of this Resolution in the office of the County Recorder of Los Angeles County, State of California. I HEREBY CERTIFY that the foregoing resolution was adopted by

the Council of the City of Los Angeles at its meeting of June 18,1952

Bv

WALTER C. PETERSON, CITY CLERK

M. Morris

54 BY Geser 9-26-52

Lacy 10-24-52

ΒY

BY

Deputy #1847 Copied by Remey August 8, 1952, Compared by Schneider

53 BY DUTCH 9-19-52 PLATTED ON INDEX MAP NO. PLATTED ON CADASTRAL MAP NO.

PLATTED ON ASSESSOR'S BOOK NO.

CROSS REFERENCED CHECKED BY

Recorded in Book 39373 Page 15, Official Records, July 14, 1952

## RESOLUTION

WHEREAS, Lot 91, Tract No. 13893, recorded in Book 330, Pages 31 and 32, of Maps, in the office of the County Recorder of Los Angeles County, State of California, was offered for dedication for public use for street purposes by said Tract, the dedication to be completed at such time as the Council shall accept the same for

public street purposes; and NOW THEREFORE BE IT RESOLVED, that the former action of the City Council in rejecting said offer to dedicate is hereby rescinded and that the City of Los Angeles hereby accepts said Lot 91, Tract No. 13893, as a public street said Lot 91, except the northerly 30 feet and the southerly 62 feet thereof, to be known as Varna Avenue; the northerly 30 feet of said Lot 91, to be known as Bessemer Street, and the Southerly 62 feet of said Lot 91 to be known as Oxnard Street; and

BE IT FURTHER RESOLVED, that the Director of the Bureau of Right of Way and Land of the City of Los Angeles is hereby directed to record a certified copy of this Resolution in the office of the County Recorder of Los Angeles County, State of California.

I HEREBY CERTIFY that the foregoing resolution was adopted by the Council of the City of Los Angeles at its meeting of June 18, 1952.

WALTER C. PETERSON, CITY CLERK By

Morrig

Ъſ

BY

BY

BY Beattie 10-14-52

#1848 Copie	ed by Remey August 8,	Deput 1952, Compared b	y y Schneider
PLATTED ON	INDEX MAP NO.	54 BY Ges	ler 9.26-52
PLATTED ON	CADASTRAL MAP NO.	ВҮ	
PLATTED ON	ASSESSOR'S BOOK NO.	679   BY	
CHECKED BY	CROSS REFERE	ENCED BY L	acy 10-24-52

52

Recorded in Book 39421 Page 445, Official Records, July 21, 1952 Grantor: Rupert G. Massey and Lupe Massey, h/w Grantee: City of Los Angeles Nature of Conveyance: Grant Deed Date of Conveyance: February 20, 1952 Date of Conveyance: February Lo, -,-Consideration: \$10.00 Granted for: Public Street Purposes Description: The Northerly Twenty (20) feet of Lot 383, Wilgary Tract, as per map recorded in Book 21, Pages 138 and 139 of Maps, in the office of the County Recorder of Los Angeles County. TO BE USED FOR PUBLIC STREET PURPOSES Accepted by City of Los Angeles July 5, 1952 #2773 Copied by Remey August 12, 1952, Compared by Schneider 28 BY Hayes 10- 3-52 PLATTED ON INDEX MAP NO. 28 PLATTED ON CADASTRAL MAP NO. BY PLATTED ON ASSESSOR'S BOOK NO. 206 ÈΥ CROSS REFERENCED BY Lacy 11-5-52 CHECKED BY Recorded in Book 39425 Page 172, Official Records, July 21, 1952 Granter: Joseph Stein and Sophia Stein, h/w Grantee: <u>City of Los Angeles</u> Nature of Conveyance: Grant Deed Date of Conveyance: October 1, 1951 C. F. 2026-1 Date of Conveyance: October 1, 1991 Consideration: \$10.00 Granted for: Public Street Purposes Description: The Southerly Twenty (20) feet of Lot 355, Wilgary Tract, as per map recorded in Book 21, Pages 138 and 139 of Maps, Records of Los Angeles County. TO BE USED FOR PUBLIC STREET PURPOSES Accepted by City of Los Angeles July 8, 1952 #2775 Copied by Remey August 12, 1952, Compared by Schneider 2.1 28 BY Hayes 10-3-52 PLATTED ON INDEX MAP NO. PLATTED ON CADASTRAL MAP NO. BY PLATTED ON ASSESSOR S BOOK NO. 961 BY BY Lacy 11-5-52 CHECKED BY CROSS REFERENCED Recorded in Book 39424 Page 296, Official Records, July 21, 1952 Grantor: Evangelical Lutheran Joint Synod of Wisconsin and other States, a religious corporation Grantee: <u>City of Los Angeles</u> Nature of Conveyance: Permanent Easement Date of Conveyance: May 12, 1952 Consideration: \$1.00 Granted for: Public Street Purposes The southwesterly 9 feet of Lot 12, Block A, Re-Sub-Description: division of Ocean Park Heights Addition, as per map recorded in Book 7, Page 166 of Maps, in the office of the County Recorder of Los Angeles County. Accepted by City of Los Angeles July 15, 1952 #2777 Copied by Remey August 12, 1952, Compared by Schneider

53

1

PLATTED ON INDEX MAP NO. 21 21 BY Hayes 11-12-52
PLATTED ON CADASTRAL MAP NO. BY
PLATTED ON ASSESSOR'S BOOK NO. 9% (BY
CHECKED BY CROSS REFERENCED BY Lacy 10-24-52
Recorded in Book 39424 Page 307, Official Records, July 21, 1952 Grantor: McCullah St.Johns and Frances N.St.Johns, h/w and Kenneth R. Dare and Elaine St.Johns Dare, h/w Grantee: City of Los Angeles Nature of Conveyance: Permanent Easement Date of Conveyance: June 18, 1952 Consideration: \$1.00 Granted for: Public Street Purposes Description: All that portion of that certain parcel of land in Lot 411, Tract No. 1000, as per map recorded in Book 19, Pages 1 to 34, inclusive, of Maps, in the office of the County Recorder of Los Angeles County des- cribed in Parcel 1 of deed to #1111 June James Faulkner and Evelyn Clara Faulkner, recorded in Book 32123, Page 7 of Official Records, in the office of the County Recorder of said County, in- cluded within a strip of land 60 feet wide lying 30 feet on each side of the following described center line: Beginning at the southeasterly corner of Tract No. 11050, as per map recorded in Book 199, Pages 32 and 33 of Maps, in the office of the County Recorder of said County; thence South 89°44'00" East along the easterly prolongation of the southerly line of said Tract No.11050 a distance of 39,59 feet; thence easterly along a curve concave to the South tangent at its point of beginning to said last-mentioned course, and having a radius of 1000 feet an arc distance of 80.77 feet to a point of tangency in a line bearing South 85°06'21" East; thence South 55°06'21" East 91.07 feet to a point of tangency in a curve concave to the North having a radius of 1000 feet and being tangent at its point of ending to the westerly prolongation of the northerly line of Tract No. 5526, as per map recorded in Book 94, Pages 87 and 88 of Maps, in the office of the County Recorder of said County; thence easterly along said last-mentioned curve an arc dis- tance of 86.34 feet to its point of tangency in said westerly prolong- ation 36.80 feet to the northwesterly corner of said Tract No. 5526. Accepted by City of Los Angeles July 15, 1952 #2779 Copied by Remey August 12, 1952, Compared by Schneider
PLATTED ON INDEX MAP NO. 55 BY DUTCH :0-1-32
PLATTED ON CADASTRAL MAP NO. BY
PLATTED ON ASSESSOR'S BOOK NO. 566 BY
CHECKED BY CROSS REFERENCED BY Lacy 10-24-52
Recorded in Book 39424 Page 320, Official Records, July 21, 1952 Grantor: Harold M. Meyer and Edith S. Meyer, h/w Grantee: <u>City of Los Angeles</u> Nature of Conveyance: Permanent Easement Date of Conveyance: March 20, 1952 Consideration: \$1.00 Granted for: <u>Public Street Purposes</u> Description: The southerly 20 feet of Lot 261, Western Empire Tract, Sheet No. 2, as per map recorded in Book 18, Pages 154 and 155 of Maps, in the office of the County

V,

-

Recorder of Los Angeles County. Except the easterly 66 feet of the southerly 20 feet of said Lot 261. Accepted by City of Los Angeles July 15, 1952 #2782 Copied by Remey August 12, 1952, Compared by Schneider 51 52 . PLATTED ON INDEX MAP NO. BY PLATTED ON CADASTRAL MAP NO. **ΒΥ** PLATTED ON ASSESSOR'S BOOK NO. 608 BY . CHECKED BY CROSS REFERENCED BY Lacy 11-10-52 Recorded in Book 39438 Page 324, Official Records, July 23, 1952 Grantor: Los Angeles City School District Grantee: <u>City of Los Angeles</u> Nature of Conveyance: Grant Deed Date of Conveyance: August 7, 1951 C.F. 455 Consideration: \$10.00 Granted for: Public Street Purposes Granted for: Public Street Purposes Description: All those portions of Lot 4, Holst Tract, as per map recorded in Book 827, Page 278, of Deeds, in the office of the County Recorder of Los Angeles County, and of Lot 1, Stassforth Tract, as per map recorded in Book 1, Page 29, of Maps, in the office of the County Recorder of said County, included within a parcel of land bounded and described as follows: Beginning at the intersection of the westerly line of Hoover Street, 50 feet wide, as said westerly line is described in final judgment had in Case No. 47956 of the Superior Court of the State of California, in and for the County of Los Angeles (a certified copy of said judgment is recorded in Book 3036, Page 20 of Deeds, in the office of the County Recorder of said County), with the northerly line of Hoover Street to the southerly line of said Lot 1, Stassforth Tract; thence westerly along said southerly said Lot 1, Stassforth Tract; thence westerly along said southerly line 20 feet; thence northeasterly in a direct line to a point in a line parallel with and distant 10 feet westerly measured at right angles from said westerly line of Hoover Street, distant along said parallel line 10 feet northerly from said southerly line; thence northerly along said parallel line to a point distant thereon 10 feet southerly from said northerly line of Lot 4, Holst Tract; thence northwesterly in a direct line to a point in said northerly line distant thereon 20 feet westerly from the point of beginning; thence easterly along said northerly line 20 feet to the point of beginning. Including all right, title and interest of the grantor in and to any public street or alley abutting the above described parcel of land. This conveyance in fee is made for the purpose of dedicating the fee title to said land for public street purposes. Accepted by City of Los Angeles July 17, 1952 #1138 Copied by Remey August 15, 1952, Compared by Schneider 9 PLATTED ON INDEX MAP NO. BY PLATTED ON CADASTRAL MAP NO. BY PLATTED ON ASSESSOR'S BOOK NO. 915 ΒY CROSS REFERENCED BY Lacy 11-5-52 CHECKED BY

Recorded in Book 39465 Page 100, Official : UNITED STATES OF AMERICA, for the Use	Records, July 25, 1952
of REGONSTRUCTION FINANCE CORPORATION,	) No. 2454-HW Civil
a Federal Corporation, Acting in Behalf	JUDGMENT UPON STIPULATION
of DEFENSE PLANT CORPORATION, a Federal	)FOR THE EXCLUSION OF PRO-
Corporation,	PERTY FROM PROCEEDING IN
Plaintiff,	CONDEMNATION AND REVEST-
Vs.	)ING TITLE IN DEFENDANT,
CERTAIN PARCELS OF LAND IN THE CITY OF	)PURSUANT TO SECTION 258(f),
LOS ANGELES, COUNTY OF LOS ANGELES,	)40 U.S.C.A., AND DETERMIN-
STATE OF CALIFORNIA; CITY OF LOS ANGELES,	)ING JUST COMPENSATION FOR
a Municipal Corporation, et al.,	)PROPERTY TAKEN.
Defendants.	)Portions of Parcels 5 & 6

NOW, THEREFORE, by reason of said stipulation, and by virtue of the law in such case made and provided, IT IS HEREBY ORDERED, ADJUDGED AND DECREED: That there shall be and hereby is excluded from the property that was taken or is to be taken by or in behalf of the filing of the declaration of taking herein, or otherwise, and that there is revested in the county of Los Angeles, all of its right, title and interest, as the same existed on Octber 26, 1942, in all of those portions of Quiver Boulevard and Defferson Boulevard, in the County of Los Angeles, included within the perimeter of the property described in plaintiff's declaration of taking recorded the 4th day of November, 1942, in Book 1965, Page 346, Official Records of Los Angeles County; excepting and reserving to the United States of America and its assigns all the mineral interest and estate in said land, together with the exclusive right to use the subsurface oil and gas formations for injecting, storing and withdrawing natural gas therein and therefrom and for repressuring the same, but not reserving to the United States of America, however, the right to go upon or use the surface of said land, or any part or portion thereof, for any of the aforesaid purposes. Balance of conditions of county of the aforesaid purposes.

part or portion thereof, for any of the aforesaid purposes. (Balance of conditions not copied) That the Court retains jurisdiction to make and enter such further orders, judgments and decrees as may be necessary or proper in this proceeding.

DATED: This 6th day of June, 1952.

#3084 Copied by Remey August 15,	Harry C. Westover United States District Judge 1952, Compared by Schneider
PLATTED ON INDEX MAP NO.	BY
PLATTED ON CADASTRAL MAP NO.	BY
PLATTED ON ASSESSOR'S BOOK NO.	BY
CHECKED BY CROSS REFEREN	NCED BY

Recorded in Book 39434 Page 129, Official Records, July 22, 1952 Grantor: Department of Water and Power of the City of Los Angeles Grattee: City of Los Angeles Nature of Conveyance: Grant Deed

Nature of Conveyance: Grant Deed Date of Conveyance: May 67 1952 Consideration: \$1.00

Granted for: Description:

Public Highway All that portion of that certain parcel of land in Lot 4, Home Villa Tract, as per map recorded in Book 72, Pages 23 to 28, inclusive of Miscellaneous Records, in the office of the County Recorder of

Los Angeles County, described as Substation No.9 under Exhibit E-1, and granted to the City of Los Angeles by deed recorded in Book 14755, Page 1 of Official Records, in the office of the County Recorder of said County, lying southerly of the follswing described line: Beginning at the intersection of a line parallel with and distant 3 feet northeasterly, measured at right angles from the northeasterly line of the right of way of the Southern Pacific Railroad Company, commonly known as the Pacific Electric Railway Company's Airline, with the southerly prolongation of the westerly line of that portion of Ninth Avenue, 60 feet wide, extending northerly from said right of way; thence North 74°22'07.4" West along said parallel line 135.21 feet; thence northwesterly along a tangent curve concare to the Southwest, and having a radius of 14455.46 feet; an arc distance of 145.70 feet; thence northwesterly along a compound curve concave to the Southwest and having a radius of 1375 feet; an arc distance of 149.79 feet; thence northwesterly along a reverse curve concave to the Northeast, and having a radius of 1375 feet; an arc distance of 50.09 feet; thence northwesterly along a reverse curve concave to the Southwest and having a radius of 1375 feet, an arc distance of 50.09 feet; thence northwesterly along a reverse curve being concave to the Northeast and having a radius of 1975 feet an arc distance of 161.44 feet. EXCEPTING therefrom, and reserving unto the Department of Water and Power; the right to use said property and also said public street and highway for all public utility purposes not inconsistent with the use thereof for public street and highway purposes. The said right is granted upon and subject to the following conditions: That the right so granted shall be irrevocable so long as said property shall be continuously used and maintained as a public street or highway; That in the event said property shall not be so opened or so continuously used and maintained, the said right shall thereupon forever cease

Accepted by City of Los Angeles June 30, 1952 #3039 Copied by Remey August 15, 1952, Compared by Schneider

PLATTED ON 1	INDEX MAP NO. 2	.2	BY		
PLATTED ON C	CADASTRAL MAP NO.	· ·	BY		
PLATTED ON A	ASSESSOR'S BOOK NO.	637	BY		
Checked by	CROSS REFEREN	NCED	BY	Lacy	11 <del>-</del> 6-52

E-122

# Recorded in Book 39453 Page 180, Official Records, July 24, 1952

## RESOLUTION

WHEREAS, Lot 10, Tract No. 14174, recorded in Book 309, Pages 43 and 44, and Lots 23, 24 and 25, Tract No. 14187, recorded in Book 340, Pages 12 and 13, all of Maps, Records of Los Angeles County, were offered for dedication for public use for street purposes by said Tracts, and dedication to be completed at such time as the Council shall accept same for public street purposes; and

public street purposes; and NOW THEREFORE BE IT RESOLVED, that the former actions of the City Council in rejecting said offers to dedicate are hereby rescinded and that the City of Los Angeles hereby accepts said Lot 10, Tract No. 14174, and said Lots 23, 24 and 25, Tract No. 14187 as public street to be known as 159th Street, and

BE IT FURTHER RESOLVED, that the Director of the Bureau of Right of Way and Land of the City of Los Angeles is hereby directed to record a certified copy of this resolution in the office of the County Recorder of Los Angeles County, State of California

I HEREBY CERTIFY that the foregoing resolution was adopted by the Council of the City of Los Angeles at its meeting of June 25, 1952.

WALTER C. PETERSON, CITY CLERK By <u>A. M. Morris</u>

BY Lacy 11-5-52

Deputy#2493 Copied by Remey August 15, 1952, Compared by SchneiderPLATTED ON INDEX MAP NO.26PLATTED ON CADASTRAL MAP NO.BYPLATTED ON ASSESSOR'S BOOK NO.263-2BY

CHECKED BY CROSS REFERENCED

Recorded in Book 39453 Page 179, Official Records, July 24, 1952

#### RESOLUTION

WHEREAS, Lot 41, Tract No. 14517, recorded in Book 329, Pages 41 and 42, and Lot 18, Tract No. 15310, recorded in Book 425, Pages 34 and 35, all of Maps, Records of Los Angeles County, were offered for dedication for public use for street purposes by said Tracts, the dedication to be completed at such time as the Council shall accept same for public street purposes; and

by said Tracts, the dedication to be completed at such time as the Council shall accept same for public street purposes; and NOW THEREFORE BE IT RESOLVED, that the former actions of the City Council in rejecting said offers to dedicate are hereby rescinded and that the City of Los Angeles hereby accepts said Lot 18, Tract No. 15310, and the southerly 29.95 feet of said Lot 41, Tract No. 14517, as public street, to be known as Darby Avenue, and

BE IT FURTHER RESOLVED, that the Director of the Bureau of Right of Way and Land of the City of Los Angeles is hereby directed to record a certified copy of this resolution in the office of the County Recorder of Los Angeles County, State of California.

I HEREBY CERTIFY that the foregoing resolution was adopted by the Council of the City of Los Angeles at its meeting of July 1, 1952.

WALTER C. PETERSON, CITY CLERK By <u>A. M. Morris</u> Deputy #2494 Copied by Remey August 15, 1952, Compared by Schneider **PLATTED ON INDEX MAP NO.** 55 57 57 BY PARSONS  $\frac{9}{2}$ PLATTED ON CADASTRAL MAP NO. BY PLATTED ON ASSESSOR'S BOOK NO. 984-4 BY CHECKED BY CROSS REFERENCED BY Lacy 10-24-52

A . . . .

Torrens Doc. 10731-U, Entered on Cert. XT-91739, June 12, 1952 Grantor: Marie Pollard, a married woman, as her separate property Grantee: <u>City of Los Angeles</u> Nature of Conveyance: Permanent Easement Date of Conveyance: October 23, 1951 Consideration: \$1.00 Granted for: <u>Public Street Purposes</u> Description: The northerly 30 feet of the easterly 200 feet of the westerly 400 feet (measured from the easterly line of

Woodman Avenue, shown as the easterly line of Castro Avenue, 50 feet wide, on map of Tract No. 1000, recorded in Book 19, Pages 1 to 34, inclusive, of Maps, in the office of the County Recorder of Los Angeles County) of that portion of Lot 188, said Tract No. 1000, lying southerly of the southerly line of Tract No. 10907, as per map recorded in Book 195, Pages 1 and 2 of Maps, in the office of the County Recorder of said County.

BY

CROSS REFERENCED BY Lacy 10-24-52

Accepted by City of Los Angeles, December 18, 1951 # Copied by Green, Aug. 19, 1952; Compared by Schneider

PLATTED ON INDEX MAP NO. 55 5454 BY Gesler 9.26-52

PLATTED ON CADASTRAL MAP NO.

PLATTED ON ASSESSOR'S BOOK NO. 54 BY

CHECKED BY

Torrens Doc. 11345-U, Entered on Cert. VC-70965, June 23, 1952 Grantor: Los Angeles City School District Grantee: <u>City of Los Angeles</u> Nature of Conveyance: Easement Date of Conveyance: April 1, 1952 Consideration: Granted for: <u>Public Street Purposes</u> Description: <u>All that partian of Lots 162 and 163</u> Tract No. 1

Granted for: <u>Public Street Purposes</u> Description: All that pertion of Lets 162 and 163, Tract No. 1000, as per map recorded in Book 19, Pages 1 to 34, inclusive of Maps, in the office of the Caunty Recorder of Los Angeles County, included within the lines of Lots 2, 3, 4 and a portion of Lot 5, (said portion of Lot 5 being that portion lying westerly of the southerly prolongation of the easterly line of Lot 8, Tract No. 15596, as per map recorded in Book 402, Page 19 of Maps, in the office of said County Recorder) as said Lots 2, 3, 4 and 5 are shown on map of Tract No. 15804, recorded in Book 377, Pages 38 and 39 of Maps, in the office of said County Recorder. Accepted by City of Los Angeles, June 6, 1952

Copied by Green, Aug. 19, 1952; Compared by Schneider

54 55 BY DUTCH 10- 32 PLATTED ON INDEX MAP NO. BY PLATTED ON CADASTRAL MAP NO. PLATTED ON ASSESSOR'S BOOK NO. 670 BY CROSS REFERENCED BY Lacy 10-24-52 CHECKED BY Recorded in Book 39497 Page 86, Official Records, July 30, 1952 Grantor: Loren E. Gaither and Catherine I. Gaither, h/w Grantee: City of Los Angeles Nature of Conveyance: Permanent Easement Date of Conveyance: March 24, 1952 Date of Conveyance: March Li, \_\_\_\_ Consideration: \$1.00 Granted for: Public Street Purposes Description: All that portion of Judd Street, 60 feet wide, shown on map recorded in Book 8680, Page 259 of Official Records, in the office of the County Recorder of Los Angeles County, which would pass with a conveyance of that certain parcel of land in Block 300, The Maclay Rancho, as per map recorded in Book 37, Pages 5 to 16, in-clusive, of Miscellaneous Records, in the office of said County Recorder, described in deed to Loren E. Gaither and Catherine I. Gaither, recorded in Book 24590, Page 126 of Official Records, in the office of said County Recorder. Accepted by City of Los Angeles June 16, 1952 #2798 Copied by Remey August 21, 1952, Compared by Schneider 53 PLATTED ON INDEX MAP NO. BY PLATTED ON CADASTRAL MAP NO. BY PLATTED ON ASSESSOR'S BOOK NO. 945 BY CHECKED BY CROSS REFERENCED BY Lacy 10-28-52 Recorded in Book 39497 Page 90, Official Records, July 30, 1952 Grantor: Loren E. Gaither and Gatherine I. Gaither, h/w Grantee: <u>City of Los Angeles</u> Nature of Conveyance: Quitclaim Deed Date of Conveyance: March 24, 1952 \$1.00 Consideration: Public Street Purposes All that portion of Block 300, The Maclay Rancho, as per map recorded in Book 37, Pages 5 to 16, inclusive, of Miscellaneous Records, in the office of the County Recorder of Los Angeles County, included within the lines of Judd Street, 60 feet wide, within the Granted for: Description: common intersection of said Judd Street and Remick Avenue, 60 feet wide, within the southeasterly 15 feet of that portion of said Remick Avenue lying northwesterly of said common intersection and within the northwesterly 15 feet of that portion of said Remick Avenue lying southeasterly of said common intersection, as said Judd Street, said common intersection and said Remick Avenue are shown on map recorded in Book 8680, Page 259 of Official Records, in the office of said County Recorder; Excepting those portions of said Judd Street, said common intersection and said portions of Remick Avenue which would pass with a conveyance of that certain parcel of land in said Block 300 described in deed to Loren E. Gaither and Catherine I. Gaither, recorded in Book 24590, Page 126 of Official Records, in the office of said County Recorder. Accepted by City of Los Angeles June 16, 1952 #2799 Copied by Remey August 21, 1952, Compared by Schneider

PLATTED ON	INDEX MAP NO.	BY
PLATTED ON	CADASTRAL MAP NO.	BY
PLATTED ON	ASSESSOR'S BOOK NO. 945	BY
CHECKED BY	CROSS REFERENCED	BY Lacy 10-28-52

Recorded in Book 39494 Page 228, Official Records, July 30, 1952

RESOLUTION

WHEREAS, Lot 19, Tract No. 14401, recorded in Book 308, Pages 12 to 14, inclusive, Lot 17, Tract No. 15307, recorded in Book 421, Pages 26 and 27, all of Maps, Records of Los Angeles County, were offered for dedication for public use for street purposes by said Tracts, the dedications to be completed at such time as the Council shall accept the same for public street purposes; and NOW THEREFORE BE IT RESOLVED, that the former actions

NOW THEREFORE BE IT RESOLVED, that the former actions of the City Council in rejecting said offers to dedicate are hereby rescinded and that the City of Los Angeles hereby accepts said Lot 19, Tract No. 14401 and the westerly 130 feet of said Lot 17, Tract No. 15307, as public street, to be known as Killion Street, and

Street, and BE IT FURTHER RESOLVED, that the Director of the Bureau of Right of Way and Land of the City of Los Angeles is hereby directed to record a certified copy of this resolution in the office of the County Recorder of Los Angeles County, State of California.

I HEREBY CERTIFY that the foregoing resolution was adopted by the Council of the City of Los Angeles at its meeting of July 14, 1952.

	C. PETERSON, CITY CLERK M. Morris
	Deputy
#2803 Copied by Remey August 21, 1952,	
PLATTED ON INDEX MAP NO.	54 BY Gesler 9-26-52
PLATTED ON CADASTRAL MAP NO.	BY
PLATTED ON ASSESSOR'S BOOK NO. 679-3	BY
CHECKED BY CROSS REFERENCED	BY Lacy 11-7-52
Recorded in Book 39516 Page 331, Offic Grantor: Carmine Delisio and Palmo De Delisio, h/w	ial Records, August 1, 1952 lisio, also known as Palma
Grantee: City of Los Angeles	
Nature of Conveyance: Permanent Easem	ent

Nature of Conveyance: Permanent Laseme

Date of Conveyance: June 2, 1952

Consideration: \$1.00

Granted for: Description: Description: The northerly 30 feet of that portion of Lot 116, Property of the Lankershim Ranch Land & Water Co., as per map recorded in Book 31, Pages 39 to 44, inclusive, of Miscellaneous Records, in the office of the County Recorder of Los Angeles County, lying easterly of the easterly line of Tract No. 15637, as per map recorded in Book 374, Pages 1 and 2 of Maps, in the office of said County Recorder; Excepting therefrom the easterly 148 feet. Accepted by City of Los Angeles July 28, 1952 #3468 Copied by Remey August 22, 1952, Compared by Schneider E-122

54 BY Gesler 9.26.52 PLATTED ON INDEX MAP NO. BY PLATTED ON CADASTRAL MAP NO. 675 BY PLATTED ON ASSESSOR'S BOOK NO. CHECKED BY CROSS REFERENCED BY Lacy 11-6-52 Recorded in Book 39516 Page 337, Official Records, August 1, 1952 Grantor: Charles E. Bundy and Ruth M. Bundy, h/w Grantee: <u>City of Los Angeles</u> Nature of Conveyance: Permanent Easement Date of Conveyance: June 4, 1952 Consideration: \$1.00 Granted for: Public Street Purposes The northerly 30 feet of the easterly 148 feet of Lot 116, Property of the Lankershim Ranch Land & Water Co., as per map recorded in Book 31, Pages 39 to 44 inclusive, of Miscellaneous Records, Description: Pages 39 to 44 inclusive, of Miscellaneous Records, in the office of the County Recorder of Los Angeles County; ALSO, All that portion of said Lot 116 bounded and described as follows: Beginning at the intersection of the easterly line of said lot with the southerly line of the northerly 30 feet of said lot; thence westerly along said southerly line 45 feet to a point of tangency in a curve concave to the Southwest having a radius of 15 feet and being tangent at its point of ending to a line paral-lel with and distant 30 feet westerly, measured at right angles from said easterly line;- thence southeasterly along said curve an arc distance of 23.56 feet to said point of ending in said parallel line; thence easterly at right angles to said parallel line 30 feet to said easterly line; thence northerly along said easterly line 15 feet to the point of beginning. the point of beginning. Accepted by City of Los Angeles July 28, 1952 #3469 Copied by Remey August 22, 1952, Compared by Schneider PLATTED ON INDEX MAP NO. 54 BY Gesler 9-26-52 PLATTED ON CADASTRAL MAP NO. BY PLATTED ON ASSESSOR'S BOOK NO. 675 BT BY Lacy 11-6-52 CHECKED BY CROSS REFERENCED Recorded in Book 39516 Page 348, Official Records, August 1, 1952 Grantor: R.C.Symonds and Gladys E. Symonds, h/w, Leon M. Saliba, a married man and George A. Lyddy, a married man Grantee: <u>City of Los Angeles</u> Nature of Conveyance: Permanent Easement Date of Conveyance: May 29, 1952 Consideration: \$1.00 Granted for: Public street purposes Description: All that portion of that certain parcel of land in Lot 108, Property of The Lankershim Ranch Land & Water Co., as per map recorded in Book 31, Pages 39 to 44, inclusive of Miscellaneous Records, in the office of the County Recorder of Los Angeles County, described in deed to Leon M. Saliba, et al, recorded in Book 36854, Page 283 of Official Records in the office of said County Recorder, included of Official Records, in the office of said County Recorder, included within a strip of land 25 feet wide, lying southerly of and contigu-ous to the southerly line of that portion of Victory Boulevard, 75

feet wide, shown on map of Tract No. 15405, recorded in Book 375, Pages 11 and 12 of Maps, in the office of said County Recorder. Accepted by City of Los Angeles, July 29, 1952 #3471 Copied by Remey August 25, 1952, Compared by Schneider PLATTED ON INDEX MAP NO. BY PLATTED ON CADASTRAL MAP NO. ΒY PLATTED ON ASSESSOR'S BOOK NO. 651-2 BY Lacy 11-6-52 BY CHECKED BY CROSS REFERENCED Recorded in Book 39516 Page 354, Official Records, August 1, 1952 Grantor: Edwin P. Hain and Myrtle G. Hain, h/w Grantee: <u>City of Los Angeles</u> Nature of Conveyance: Permanent Easement June 27, 1952 Date of Conveyance: Date of Conveyance: June 21, 1992 Consideration: \$1.00 Granted for: Public Street Purposes Description: All that portion of Lot 24, Tract No.1000, as per map recorded in Book 19, Pages 1 to 34, inclusive of Maps, in the office of the County Recorder of Los Angeles County, included within a strip of land, 15 feet wide lying westerly of and contiguous to the feet wide, lying westerly of and contiguous to the westerly line of Whitsett Avenue, 65 feet wide, shown as the westerly line of Encino Avenue, 50 feet wide on said map of Tract No.1000, said strip of land extending from the easterly prolongation of the southerly line of Lot 173, Tract No.13140, as per map recorded in Book 253, Pages 19 and 20 of Maps, in the office of said County Recorder, to the northerly line of the land described in deed to Gabriel Monteleone and Raffaela Monteleone, recorded in Book 23975, Page 268 of Official Records, in the office of said County Recorder. Accepted by City of Los Angeles July 29, 1952 #3472 Copied by Remey August 25, 1952, Compared by Schneider PLATTED ON INDEX MAP NO. 54 BY Gesler 9.27-52 PLATTED ON CADASTRAL MAP NO. BY PLATTED ON ASSESSOR'S BOOK NO. 679-2BY CHECKED BY CROSS REFERENCED BY Lacy 11-17-52 Recorded in Book 39519 Page 421, Official Records, August 1, 1952 Grantor: Peter Duyan and Helen Duyan, h/w Grantee: <u>Eity of Los Angeles</u> Nature of Conveyance: Permanent Easement Date of Conveyance: June 23, 1952 Condideration: \$1.00 Granted for: Public Street Purposes Description: All those portions of Lots 1 and 2; Tract No. 2877; as per map recorded in Book 36, Pages 26 and 27 of Maps, in the office of the County Recorder of Los Angeles County, included within a strip of land, 84 feet wide, lying 42 feet on each side of the center line of that portion of Coldwater Canyon Avenue, 50 feet wide, extending north-erly from Magnolia Bouleward and the northerly prolongation of said erly from Magnolia Boulevard, and the northerly prolongation of said center line, as said Coldwater Canyon Avenue is shown as Diaz Avenue, and as said Magnolia Boulevard is shown on Rita Street on map of said Tract No. 2877.

Accepted by City of Los Angeles July 29, 1952 #3477 Copied by Remey August 25, 1952, Compared by Schneider BY PLATTED ON INDEX MAP NO. BY PLATTED ON CADASTRAL MAP NO. 553 PLATTED ON ASSESSOR'S BOOK NO. BY BY Lacy 11-7-52 CROSS REFERENCED CHECKED BY Recorded in Book 39519 Page 329, Official Records, August 1, 1952 Grantor: Los Angeles City School District Grantee: City of Los Angeles Nature of Conveyance: Easement Date of Conveyance: May 27, 1952 Consideration: Public Street Purposes Lot 2, Tract No. 15825, as per map recorded in Book 360, Pages 38 and 39 of Maps, in the office of the County Recorder of Los Angeles County. Granted for: Description: Accepted by City of Los Angeles July 29, 1952 #3484 Copied by Remey August 25, 1952, Compared by Schneider PLATTED ON INDEX MAP NO. BY PLATTED ON CADASTRAL MAP NO. BY PLATTED ON ASSESSOR'S BOOK NO. 988 BY CHECKED BY CROSS REFERENCED BY Lacy 10-24-52 Recorded in Book 39518 Page 332, Official Records, August 1, 1952 Grantor: State of California Grantee: <u>City of Los Angeles</u> Nature of Conveyance: Easement M.M. 174 Date of Conveyance: April 29, 1952 C.F. 1702 Consideration: Street Purposes Granted for: The northwesterly 40.00 feet of Lot 9 of the Will C. Description: Prather Tract as per map recorded in Book 16, page 80 of Maps, of said County. EXCEPTING THEREFROM the northeasterly 50.00 feet. SUBJECT to restrictions, reservations, easements, liens and assessments of record. AND BE IT FURTHER KNOWN: FIRST, the Director of Public Works has heretofore found and determined and does hereby find and determined that the said longs of a state biobrar determine that the said lands were acquired for State highway purposes and that the easement herein conveyed is no longer necessary, and is not now being used, for State highway uses or purposes; SECOND, that this conveyance is executed pursuant to the authority vested in the Director of Public Works by law and, in particular, by the Streets and Highways Code. Accepted by City of Los Angeles July 29, 1952 #3485 Copied by Remey August 25, 1952, Compared by Schneider 21 BY Hayes 11-12-52 PLATTED ON INDEX MAP NO. PLATTED ON CADASTRAL' MAP NO. BY PLATTED ON ASSESSOR'S BOOK NO. 627 BY CROSS REFERENCED CHECKED BY BY Lacy 11-14-52

Recorded in Book 39519 Page 290, Official Records, August 1, 1952

## RESOLUTION

WHEREAS, Lot 59, Tract No. 15868, recorded in Book 419, Pages 36 to 38, inclusive, of Maps, Records of Los Angeles County, was offered for dedication for public use for street purposes by said Tract, the dedication to be completed at such time as the Council shall accept same for public street purposes; and NOW THEREFORE BE IT RESOLVED, that the former action of the City Council in rejecting said offer to dedicate is

NOW THEREFORE BE IT RESOLVED, that the former action of the City Council in rejecting said offer to dedicate is hereby rescinded and that the City of Los Angeles hereby accepts said Lot 59, Tract No. 15868, as public street to be known as Calife Street, and

BE IT FURTHER RESOLVED, that the Director of the Bureau of Right of Way and Land of the City of Los Angeles is hereby directed to record a certified bopy of this resolution in the office of the County Recorder of Los Angeles County, State of California.

I HEREBY CERTIFY that the foregoing resolution was adopted by the Council of the City of Los Angeles at its meeting of July 16, 1952.

	WALTER C. PETERSON, CITY CLERK	
	By A. M. Morris	
<i>,</i> .	Deputy	1
Remev	August 25, 1952, Compared by Schneider	

BY

BY

55 BY DUTCH 10-1-52

#3486 Copied by Remey August 25, 1952, Compared by Schneider

PLATTED ON INDEX MAP NO.

PLATTED ON CADASTRAL MAP NO.

PLATTED ON ASSESSOR'S DOK NO. 670

CHECKED BY, CROSS REFERENCED BY Lacy 10-24-52

Recorded in Book 39577 Page 306, Official Records, August 11, 1952

## RESOLUTION

WHEREAS, Lots 49 and 50, Tract No.16117, recorded in Book 359, Pages 5 and 6, of Maps, Records of Los Angeles County, were offered for dedication for public use for street purposes by said Tract, the dedication to be completed at such time as the Council shall accept the same for public street purposes; and

the same for public street purposes; and NOW THEREFORE BE IT RESOLVED, that the former action of the City Council in rejecting said offer to dedicate is hereby rescinded and that the City of Los Angeles hereby accepts said Lots 49 and 50, Tract No. 16117, as public street to be known as Nagle Avenue, and

BE IT FURTHER RESOLVED, that the Director of the Bureau of Right of Way and Land of the City of Los Angeles is hereby directed to record a certified copy of this Resolution in the office of the County Recorder of Los Angeles County, State of California.

I HEREBY CERTIFY that the foregoing resolution was adopted by the Council of the City of Los Angeles at its meeting held July 25, 1952.

	WALTER C By	. PETERSON, C A. M. Morris		
#1994 Copied by Remey August PLATTED ON INDEX MAP NO. PLATTED ON CADASTRAL MAP NO. PLATTED ON ASSESSOR'S BOOK NO		Deputy Compared by 54 BY Gesler BY BY		
CHECKED BY CROSS REFE	RENCED	BY Lacy	1/-6-52	

Recorded in Book 39577 Page 309, Official Records, August 11, 1952

## RESOLUTION

WHEREAS, Lot 20, Tract No. 17532, recorded in Book 427, Pages 36 and 37, of Maps, Records of Los Angeles County, was offered for dedication for public use for street purposes by said Tract, the dedication to be completed at such time as the Council shall accept the same for public street purposes; and

NOW THEREFORE BE IT RESOLVED, that the former action of the City Council in rejecting said offer to dedicate is hereby rescinded and that the City of Los Angeles hereby accepts the southeasterly 341.48 feet of said Lot 20, Tract No. 17532 to be known as Bartee Avenue; and

BE IT FURTHER RESOLVED, that the Director of the Bureau of Right of Way and Land of the City of Los Angeles is hereby directed to record a certified copy of this Resolution in the office of the County Recorder of Los Angeles County, State of California.

I HEREBY CERTIFY that the foregoing resolution was adopted by the Council of the City of Los Angeles at its meeting held July 23,1952. WALTER C. PETERSON, CITY CLERK

By A. M. Morris

#1995 Copied by Remey August 26, 1952,	Compared by Schneider
PLATTED ON INDEX MAP NO.	53 BY PARSONS %23/52
PLATTED ON CADASTRAL MAP NO.	BY
PLATTED ON ASSESSOR'S BOOK NO. $945$	BY
CHECKED BY CROSS REFERENCED	BY Lacy 11-7-52

Recorded in Book 39577 Page 308, Official Records, August 11, 1952

### RESOLUTION

WHEREAS, Lots 7 and 8, Tract No. 15229, recorded in Book 336, Pages 34, 35 and 36, of Maps, Records of Los Angeles County, were offered for dedication for public use for street purposes by said Tract, the dedication to be completed at such time as the Council shall accept the same for public street purposes; and

purposes; and NOW THEREFORE BE IT RESOLVED, that the former action of the City Council in rejecting said offer to dedicate is hereby rescinded and that the City of Los Angeles hereby accepts Lot 8 and the northerly 29 feet of Lot 7, said Tract No. 15229, as public street, to be known as Hart Street, and

BE IT FURTHER RESOLVED, that the Director of the Bureau of Right of Way and Land of the City of Los Angeles is hereby directed to record a certified copy of this resolution in the office of the County Recorder of Los Angeles County, State of California.

I HEREBY CERTIFY that the foregoing resolution was adopted by the Council of the City of Los Angeles at its meeting held July 25,1952. WALTER C.PETERSON, CITY CLERK By\_\_\_\_A. M. Morris

1
,

Recorded in Book 39596 Page **67**, Official Records, August 12, 1952 Grantor: Beulah M. Pierce, also known as Beulah Manker Pierce, a widow, and Albert N. Manker, a widower Grantee: <u>City of Los Angeles</u> Nature of Conveyance: Permanent Easement Date of Conveyance: April 29, 1952 Date of Conveyance: April 29, 1952 Consideration: \$1.00 Granted for: <u>Public Street Purposes</u> The easterly 20 feet of Lot 11, Tract No. 5215, as per map recorded in Book 57, Page 49 of Maps, in the office of the County Recorder of Los Angeles County. Description: Accepted by City of Los Angeles August 7, 1952 #2929 Copied by Remey August 29, 1952, Compared by Schneider PLATTED ON INDEX MAP NO. 54 BY Gesler 9.26.52 PLATTED ON CADASTRAL MAP NO. ΒY PLATTED ON ASSESSOR'S BOOK NO. 651-2 BY CHECKED BY CROSS REFERENCED BY Lacy 10-20-52 Recorded in Book 39596 Page 109, Official Records, August 12, 1952 Grantor: Alfred E. Messerly and Mimy Messerly, h/wGrantor: Alfred E. Messerly and Milly Messerly, 14 m Grantee: <u>City of Los Angeles</u> Nature of Conveyance: Permanent Easement Date of Conveyance: May 6, 1952 Consideration: \$1.00 Granted for: <u>Public Street Purposes</u> Description: <u>The easterly 20 feet of Lot 10, Tract No. 5215, as</u> per map recorded in Book 57, Page 49 of Maps, in the office of the County Recorder of Los Angeles County. office of the County Recorder of Los Angeles County. Accepted by City of Los Angeles August 7, 1952 #2930 Copied by Remey August 29, 1952, Compared by Schneider PLATTED ON INDEX MAP NO. 54 BY Ges/er 9-26-52 PLATTED ON CADASTRAL MAP NO. BY 651-2 PLATTED ON ASSESSOR'S BOOK NO. BY CHECKED BY CROSS REFERENCED BY Lacy 10-21-52 Recorded in Book 39596 Page 113, Official Records, August 12, 1952 Grantor: Herbert Frei and Bess M. Frei, h/w Grantee: <u>City of Los Angeles</u> Nature of Conveyance: Permanent Easement pate of Conveyance: April 24, 1952 Consideration: \$1.00 Granted for: Public Street Purposes Description: The easterly 20 feet of Lot 9, Tract No. 5215 as per map recorded in Book 57, Page 49 of Maps, in the office of the County Recorder of Los Angeles County. Accepted by City of Los Angeles August 7, 1952 #2932 Copied by Remey August 29, 1952, Compared by Schneider 54 BY Gesler 9-26-52 PLATTED ON INDEX MAP NO. PLATTED ON CADASTRAL MAP NO. BY PLATTED ON ASSESSOR'S BOOK NO. 651-2BY CHECKED BY CROSS REFERENCED BY Lacy 10-21-52 E-122

Recorded in Book 39596 Page 117, Official Records, August 12, 1952 Grantor: Vernon Jay Morse and Hazel Morse, h/w City of Los Angeles Grantee: Nature of Conveyance: Permanent Easement April 14, 1952 Date of Conveyance: Consideration: \$1.00 Granted for: Public Street Purposes Description: The easterly 20 feet of Lot 8, Tract No.5215, as per map recorded in Book 57, Page 49 of Maps, in the office of the County Recorder of Los Angeles County. Accepted by City of Los Angeles August 7, 1952 #2933 Copied by Remey August 29, 1952, Compared by Schneider 54 BY Gesler 9-26-52 PLATTED ON INDEX MAP NO. PLATTED ON CADASTRAL MAP NO. ̈́ΒΥ PLATTED ON ASSESSOR'S BOOK NO. 651-2 ΒY CROSS REFERENCED BY CHECKED BY Lacy 10-21-52 Recorded in Book 39596 Page 175, Official Records, August 12, 1952 Grantor: Harold A. Peet and Marjorie H. Peet, h/w City of Los Angeles Grantee: Nature of Conveyance: Permanent Easement Date of Conveyance: April 11, 1952 Consideration: \$1.00 Granted for: <u>Public Street Purposes</u> Description: <u>The easterly 20 feet of Lot 5, Tract No.5215, as per</u> map recorded in Book 57, Page 49 of Maps, in the office of the County Recorder of Los Angeles County. Accepted by City of Los Angeles August 7, 1952 #2025 Copied by Ermer August 29, 1952 Compared by Schneider #2935 Copied by Remey August 29, 1952, Compared by Schneider 54 BY Gesler 9.28-52 PLATTED ON INDEX MAP NO. PLATTED ON CADASTRAL MAP NO. BY PLATTED ON ASSESSOR'S BOOK NO. BY Lacy CHECKED BY CROSS REFERENCED BY 10-21-52 Recorded in Book 39596 Page 179, Official Records, August 12, 1952 Grantor: Misha Gegna and Hazel M. Gegna, h/w Grantee: <u>City of Los Angeles</u> Nature of Conveyance: Permanent Easement Date of Conveyance: April 29, 1952 Consideration: \$1.00 Public Street Purposes The easterly 20 feet of the northerly 1/2 of Lot 4, Tract No.5215, as per map recorded in Book 57, Page 49 of Maps, in the office of the County Recorder of Granted for: Description: Los Angeles County. Accepted by City of Los Angeles August 7, 1952 #2936 Copied by Remey August 29, 1952, Compared by Schneider PLATTED ON INDEX MAP NO. 54 BY Geslev 9-26-52 PLATTED ON CADASTRAL MAP NO. BY PLATTED ON ASSESSOR'S BOOK NO. 651-2 BY CHECKED BY CROSS REFERENCED BY Lacy 10-21-52

Recorded in Book 39596 Page 63, Official Records, August 12, 1952 Grantor: Bob H. Zacho and Alberta C. Zacho, h/w City of Los Angeles Grantee: Nature of Conveyance: Permanent Easement Date of Conveyance: April 29th, 1952 Consideration: \$1.00 Public Street Purposes The easterly 20 feet of the southerly 1/2 of Lot 4, Tract No.5215, as per map recorded in Book 57, Page 49 of Maps, in the office of the County Recorder of Los Angeles County. Granted for: Description: Accepted by City of Los Angeles August 7, 1952 #2938 Copied by Remey August 29, 1952, Compared by Schneider PLATTED ON INDEX MAP NO. 54 BY Gesler 9-25-52 PLATTED ON CADASTRAL MAP NO. BY PLATTED ON ASSESSOR'S BOOK NO. 651-2 BY Lacy 10-21-52 CHECKED BY CROSS REFERENCED ΒY Recorded in Book 39607 Page 142, Official Records, August 13, 1952 Grantor: Alvin J. Spengel, also known as A.J.Spengel, a married man, and Laura Spengel, his wife Grantee: <u>City of Los Angeles</u> Nature of Conveyance: Permanent E**s**sement Date of Conveyance: May 7, 1952 \$1.00 Consideration: CS 8219 Public Street Purposes Granted for: The easterly 10 feet of Lots 1 and 2, Block 4, South Los Angeles, as per map recorded in Book 21, Page 78 Description: of Miscellaneous Records, in the office of the County Recorder of Los Angeles County. Accepted by City of Los Angeles August 8, 1952 #2474 Copied by Remey Saptember 2, 1952, Compared by Schneider 7 BY Hayes 10-24-52 PLATTED ON INDEX MAP NO. PLATTED ON CADASTRAL MAP NO. BY PLATTED ON ASSESSOR'S BOOK NO. 966 BY CHECKED BY CROSS REFERENCED BY Lacy 11-10-52 Recorded in Book 39607 Page 113, Official Records, August 13, 1952 Grantor: Garrit Baker and Ora C. Baker, h/w Grantee: <u>City of Los Angeles</u> Nature of Conveyance: Permanent Easement Date of Conveyance: April 23, 1952 \$1.00 CS 8219 Consideration: Public Street Purposes The easterly 10 feet of Lot 4, Block 4, South Los Granted for: Description: Angeles, as per map recorded in Book 21, Page 78 of Miscellaneous Records, in the office of the County Recorder of Los Angeles County. Accepted by City of Los Angeles August 8, 1952 #2475 Copied by Remey September 2, 1952, Compared by Schneider PLATTED ON INDEX MAP NO. PLATTED ON CADASTRAL MAP NO. PLATTED ON ASSESSOR'S BOOK NO. 966 7 BY Hoyes 10-24-52 BY, BY CROSS REFERENCED CHECKED BY BY Lacy 11-10-52 E-122

Recorded in Book 39605 Page 215, Official Records, August 13, 1952 Grantor: Margaret Morse, formerly Margaret Hale, as her separate property grantee: <u>City of Los Angeles</u> Nature of Conveyance: Permanent Easement Date of Conveyance: April 23, 1952 :CS 8219 Consideration: \$1.00 Public Street Purposes The easterly 10 feet of Lot 5, Block 4, South Los Angeles, as per map recorded in Book 21, Page 78 of Miscellaneous Records, in the office of the County Granted for: Description: Recorder of Los Angeles County. Accepted by City of Los Angeles August 8, 1952 #2476 Copied by Remey September 2, 1952, Compared by Schneider 7 BY Hayes 10-24-52 PLATTED ON INDEX MAP NO. PLATTED ON CADASTRAL MAP NO. BY PLATTED ON ASSESSOR'S BOOK NO. 966 BY CHECKED BY CROSS REFERENCED BY Lacy 11-10-52 Recorded in Book 39605 Page 279, Official Records, August 13, 1952 Avalon Paper Box Co., Inc., a corp. Grantor: Grantee: <u>City of Los Angeles</u> Nature of Conveyance: Quitclaim Deed Date of Conveyance: April 29, 1996 Consideration: \$1.00 Granted for: Public Street Purposes Description: The easterly 10 feet of Lot 5, Block 4, South Los Angeles, as per map recorded in Book 21, Page 78 of Miscellaneous Records, in the office of the County Date of Conveyance: April 25, 1952 Page 78 of Recorder of Los Angeles County. Accepted by City of Los Angeles August 8, 1952 #2477 Copied by Remey September 2, 1952, Compared by Schneider 7 BY Hayes 10-24-52 PLATTED ON INDEX MAP NO. PLATTED ON CADASTRAL MAP NO. BY PLATTED ON ASSESSOR'S BOOK NO. 966 BY CHECKED BY CROSS REFERENCED BY Lacy 11-10-52 . . Recorded in Book 39605 Page 285, Official Records, August 13, 1952 Grantor: Bernard Rademacher and Mary A. Rademacher, h/w Grantee: <u>City of Los Angeles</u> Nature of Conveyance: Permanent Easement Date of Conveyance: April 23, 1952 \$1.00 Consideration: CS 8219 Public Street Purposes The easterly 10 feet of Lot 3 and of the northerly half of Lot 4, Block 5, South Los Angeles, as per map recorded in Book 21, Page 78 of Miscellaneous Records, Granted for: Description: in the office of the County Recorder of Los Angeles County. Accepted by City of Los Angeles August 8, 1952 #2478 Copied by Remey September 2, 1952, Compared by Schneider PLATTED ON INDEX MAP NO. PLATTED ON CADASTRAL MAP NO. PLATTED ON ASSESSOR'S BOOK NO. 966 7 BY Hayes 10-24-52 BY BY CHECKED BY CROSS REFERENCED BY Lacy 11-10-52

Recorded in Book 39608 Page 263, Official Records, August 13, 1952 Grantor: Frank A. Book and Helen M. Book, his wife Grantee: City of Los Angeles Nature of Conveyance: Permanent Easement Date of Conveyance: April 25, 1952 CS 8219 Consideration: \$1.00 Granted for: <u>Public Street Purposes</u> Description: The easterly 10 feet of the southerly half of Lot 4, Block 5, South Los Angeles, as per map recorded in Book 21, Page 78 of Miscellaneous Records, in the office of the County Recorder of Los Angeles County. Accepted by City of Los Angeles August 8, 1952 #2479 Copied by Remey September 2, 1952, Compared by Schneider 7 BY Hayes 10-24-52 PLATTED ON INDEX MAP NO. PLATTED ON CADASTRAL MAP NO. BY PLATTED ON ASSESSOR'S BOOK NO. 966 BY BY Lacy 11-10-52 CHECKED BY CROSS REFERENCED Recorded in Book 39608 Page 162, Official Records, August 13, 1952 Grantor: Henry C. Tyler, a single man Grantee: <u>City of Los Angeles</u> Nature of Conveyance: Permanent Easement Date of Conveyance: May 12, 1952 Consideration: \$1.00 CS 8219 Granted for: Public Street Purposes The westerly 10 feet of Lot 85, Tract No.1977, as per map recorded in Book 21, Page 121 of Maps, in the Description: office of the County Recorder of Los Angeles County. Accepted by City of Los Angeles August 8, 1952 #2480 Copied by Remey September 2, 1952, Compared by Schneider 7 BY Hayes 10-29-52 PLATTED ON INDEX MAP NO. PLATTED ON CADASTRAL MAP NO. BY PLATTED ON ASSESSOR'S BOOK NO. 966ΒY CROSS REFERENCED -CHECKED BY BY Lacy 11-5-52 Recorded in Book 39608 Page 144, Official Records, August 13, 1952 Irving Rogowin and Gloria Rogowin, his wife Grantor: Grantee: <u>City of Los Angeles</u> Nature of Conveyance: Permanent Easement Date of Conveyance: May 1, 1952 Consideration: \$1.00 Granted for: <u>Public Street Purposes</u> Description: The westerly 10 feet of Lot 87, Tract No. 1977, as p map recorded in Book 21, Page 121 of Maps, in the office of the County Recorder of Los Angeles County. Accepted by City of Los Angeles August \$ 1952 as per

Accepted by City of Los Angeles August 8, 1952 #2481 Copied by Remey September 2, 1952, Compared by Schneider

PLATTED ON INDEX MAP NO.	7 BY Hoyes 10-24-52
PLATTED ON CADASTRAL MAP NO.	BY
PLATTED ON ASSESSOR'S BOOK NO. 965	BY
CHECKED BY CROSS REFERENCED	BY Lacy 11-5-52
Recorded in Book 39608 Page 140, Offic Grantor: F.F.Powders and Hazel Powder Powders Grantee: <u>City of Los Angeles</u> Nature of Conveyance: <u>Quitelaim Deed</u> Date of Conveyance: <u>May 17, 1952</u> Consideration: \$1.00 Granted for: <u>Street Purposes</u> Description: <u>The westerly 10 feet of map recorded in Book 21 office of the County Re Accepted by City of Los Angeles August #2482 Copied by Remey September 2, 195</u>	Lot 87, Tract No.1977, as per , Page 121 of Maps, in the corder of Los Angeles County. 8, 1952
PLATTED ON INDEX MAP NO.	7 BY Hayes 10-24-52
PLATTED ON CADASTRAL MAP NO.	BY
PLATTED ON ASSESSOR'S BOOK NO. 906	ВҮ
CHECKED BY CROSS REFERENCED	BY Lacy 11-5-52
Recorded in Book 39608 Page 136, Offic Grantor: International Church of the in ous corp. Grantee: <u>City of Los Angeles</u> Nature of Conveyance: Permanent Easemed Date of Conveyance: May 21, 1952 Consideration: \$1.00 Granted for: <u>Public Street Purposes</u> Description: The westerly 10 feet of map recorded in Book 21 office of the County Rec Accepted by City of Los Angeles August #2483 Copied by Remey September 2, 1958	Four Square Gospel, a religi- ent <i>csszig</i> Lot 85, Tract No.1977, as per , Page 121 of Maps, in the corder of Los Angeles County. 8, 1952
PLATTED ON INDEX MAP NO.	7 BY Hayes 10-24-52
PLATTED ON CADASTRAL MAP NO.	BY
PLATTED ON ASSESSOR'S BOOK NO. 986	BY
CHECKED BY CROSS REFERENCED	BY Lacy 11-7-52

•

Recorded in Book 39605 Page 437, Official Records, August 13, 1952 Grantor: Nor Porter, a married man, and Ida L. Porter, his wife Grantee: <u>City of Los Angeles</u> Nature of Conveyance: Permanent Easement Date of Conveyance: May 7, 1952 Consideration: \$1.00 Granted for: <u>Public Street Purposes</u> C 58219 The westerly 10 feet of Lot 145, Tract No.1977, as per map recorded in Book 21, Page 121 of Maps, in the office of the County Recorder of Los Angeles County. Description: Accepted by City of Los Angeles August 8, 1952 #2485 Copied by Remey September 2, 1952, Compared by Schneider 7 BY Hoyes 10-24-52 PLATTED ON INDEX MAP NO. PLATTED ON CADASTRAL MAP NO. BY PLATTED ON ASSESSOR'S BOOK NO. 965 BY BY Lacy 11-7-52 CHECKED BY CROSS REFERENCED Recorded in Book 39605 Page 392, Official Records, August 13, 1952 Grantor: Daylite Markets, Inc., a corp. Grantee: <u>City of Los Angeles</u> Nature of Conveyance: Permanent Easement Date of Conveyance: May 3, 1952 \$1.00 Consideration: Public Street Purposes The easterly 10 feet of Lot 7, Block 1, New Main St. and Wilmington Ave. Tract, as per map recorded in Book 37, Page 65 of Miscellaneous Records, in the office of the County Recorder of Los Angeles County; Traceting therefrom. the northerly 123 feet thereof. Granted for: Description: Excepting therefrom, the northerly 123 feet thereof. Accepted by City of Los Angeles August 8, 1952 #2486 Copied by Remey September 2, 1952, Compared by Schneider 7 BY Hayes 10-24-52 PLATTED ON INDEX MAP NO. BY PLATTED ON CADASTRAL MAP NO. PLATTED ON ASSESSOR'S BOOK NO. 966 BY CHECKED BY CROSS REFERENCED BY Lacy 10-28-52 Recorded in Book 39657 Page 429, Official Records, August 20, 1952 Title Insurance and Trust Company, a corp. Grantor: City of Los Angeles Grantee: Nature of Conveyance: Quitclaim Deed Date of Conveyance: March 12, 1952 \$1.00 Consideration: Granted for: All right, title and interest in and to that certain easement and right of way as reserved by Title Description: Insurance and Trust Company, a corporation, by deed recorded in Book 5918, Page 87 of Deeds, in the office of the County Recorder of Los Angeles County, insofar as said reservations may affect all that real property in the City of Los Angeles, County of Los Angeles, State of California, described as: the southerly 10 feet of the westerly 970 feet of Lot 15, Tract No. 1336, as per map recorded in Book 18, Pages 146 and

E-122

74 147 of Maps, in the office of the County Recorder of Los Angeles County; Also, The northerly 35 feet of the southerly 45 feet of the westerly 10 feet of Lot 15, Tract No. 1336. Accepted by City of Los Angeles August 18, 1952 #2615 Copied by Remey September 4, 1952, Compared by Schneider PLATTED ON INDEX MAP NO. 54 BY Gesler 9-26-52 PLATTED ON CADASTRAL MAP NO. BY PLATTED ON ASSESSOR'S BOOK NO. 679-3 BY CHECKED BY CROSS REFERENCED BY Lacy 11-12-52 Recorded in Book 39655 Page 443, Official Records, August 20, 1952/ Grantor: Security-First National Bank of Los Angeles, a corp. formerly Los Angeles First National Trust & Savings Bank, a corp. City of Los Angeles Grantee: Nature of Conveyance: Quitclaim Deed Date of Conveyance: February 26, 1952 \$1.00 <u>Public Street and Storm Drain Purposes</u> All right, title and interest in and to that certain and the street of way as reserved by Los Angeles Consideration: Granted for: Description: First National Trust & Savings Bank, a corporation, now the Security-First National Bank of Los Angeles, a corporation, by deed recorded in Book 9224, Page 210, Official Records, in the office of the County Recorder of Los 210, Official Records, in the office of the County Recorder of Los Angeles County, insofar as said reservations may affect all that real property in the City of Los Angeles, County of Los Angeles, State of California, described as: <u>PARCEL 1:</u> (For Public Street Purposes) The southerly 30 feet of the westerly 970 feet of Lot 15, Tract No. 1336, as per map re-corded in Book 18, Pages 146 and 147 of Maps, in the office of the County Recorder of Los Angeles County. <u>PARCEL 2:</u> (For Storm Drain Purposes) All that portion of the northerly 5 feet of the southerly 22.5 feet of said Lot 15, Tract No. 1336, extending from the easterly line of the westerly 970 feet of said Lot 15, to the westerly line of the land condemned for flood control purposes as described in Final Judgment had in Case No. 512739 of the Superior Court of the State of California, in and for the County of Los Angeles. of Los Angeles. Accepted by City of Los Angeles August 18, 1952 #2616 Copied by Remey September 5, 1952, Compared by Schneider PLATTED ON INDEX MAP NO. 54 BY Gesler 9-26-52 PLATTED ON CADASTRAL MAP NO. BY PLATTED ON ASSESSOR'S BOOK NO. 679-3 BY CHECKED BY CROSS REFERENCED BY Lacy 11-12-52

Recorded in Book 39655 Page 438, Official Records, August 20, 1952  $^{\circ}$  Grantor: Frank Lollis and Euna Lollis, h/nGrantee: City of Los Angeles

Grantee: <u>City of Los Angeles</u> Nature of Conveyance: Quitclaim Deed Date of Conveyance: March 18, 1952 Consideration: **\$ 1.00** Granted for:

Description: All right, title and interest in and to that certain easement for street purposes as reserved by Fred E. Montgomery and Jean Montgomery, husband and wife, by deed recorded in Book 23514, Page 241, Official Records, in the official of the Gounty Decender of Les America

in the office of the County Recorder of Los Angeles County, and subsequently conveyed to Frank Lollis and Euna Lollis, husband and wife, insofar as said reservations may affect All that real property in the City of Los Angeles, County of Los Angeles, State of California, described as: The southerly 30 feet of the westerly 970 feet of Lot 15, Tract No.1336, as per map recorded in Book 18, Pages 146 and 147 of Maps, in the office of the County Recorder of Los Angeles County; Also, All that portion of the northerly 5 feet of the southerly 22.5 feet of said Lot 15, Tract No. 1336, extending from the easterly line of the westerly 970 feet of said Lot 15, to the westerly line of the land condemned for flood control purposes as described in Final Judgment had in Case No. 512739 of the Superior Court of the State of California, in and for the County of Los Angeles.

BY

BY

BY

Lacy 11-12-52

Accepted by City of Los Angeles August 18, 1952 #2617 Copied by Remey September 5, 1952, Compared by Schneider

PLATTED ON INDEX MAP NO.

PLATTED ON CADASTRAL MAP NO.

PLATTED ON ASSESSOR'S BOOK NO. 679-3 BY

CHECKED BY

CROSS REFERENCED

Recorded in Book 39655 Page 398, Official Records, August 20, 1952 Grantor: John J. Hudock, a single man, and John J. Martin and Mary M. Martin, h/w Grantee: <u>City of Los Angeles</u> Nature of Conveyance: Quitclaim Deed

Nature of Conveyance: Quitclaim Deed Date of Conveyance: November 14, 1951

Consideration: \$1.00

granted for:

Description: All right, title and interest in and to all that real property in the City of Los Angeles, County of Los Angeles, State of California, described as: All that portion of the northerly 5 feet of the southerly 22.5 feet of Lot 15, Tract No.1336, as per map recorded in Book 18, Pages 146 and 147, of Maps, in the office of the County

Book 18, Pages 146 and 147, of Maps, in the office of the County Recorder of Los Angeles County, extending from the easterly line of the westerly 970 feet of said Lot 15 to the westerly line of the land condemned for flood control purposes as described in Final Judgment had in Case No.512739 of the Superior Court of the State of California in and for the County of Los Angeles; Also, The southerly 30 feet of the westerly 970 feet of said Lot 15; EXCEPTING therefrom the southerly 30 feet of the easterly 50 feet of the westerly 540 feet of said Lot 15. Accepted by City of Los Angeles August 18, 1952 #2618 Copied by Remey September 5, 1952, Compared by Schneider

PLATTED ON	INDEX MAP NO.	BY			
PLATTED ON	CADASTRAL MAP NO.	BY			
	ASSESSOR'S BOOK NO. 679-3	BY			
CHECKED BY		BY	Lacy	11-12-52	

76

Recorded in Book 39714 Page 282, Official Records, August 27, 1952 Hossein Farmy, a single man Grantor: Grantee: <u>City of Los Angeles</u> Nature of Conveyance: Permanent Easement Date of Conveyance: August 7, 1952 Consideration: \$1.00 Granted for: <u>Public Alley Purposes</u> Description: The westerly 18 feet of Lot 32, in Block 32 of Tract Description: No. 9300, as per map recorded in Book 125, Pages 55 to 78, inclusive, of Maps, in the office of the County Recorder of said County. Accepted by City of Los Angeles, August 25, 1952 #3443 Copied by Schneider, September 30, 1952; Compared by Remey PLATTED ON INDEX MAP NO. BY PLATTED ON CADASTRAL MAP NO. BY PLATTED ON ASSESSOR'S BOOK NO. 917 BY CHECKED BY Lacy 11-7-52 CROSS REFERENCED BY

Recorded in Book 39748 Page 120, Official Records, September 2, 1952

# RESOLUTION

WHEREAS, the westerly portion of Lots 28, 30, 32, 34, 36, 38, 40, 42, 44, 46, and 52, in Tract No. 11126, as per map recorded in Book 196, Pages 47 and 48 of Maps, in the office of the County Recorder of Los Angeles County, were offered for dedication for public use for street purposes by said Tract, the dedication to be completed at such time as the Council shall accept the same for public street purposes; and

purposes; and NOW, THEREFORE BE IT RESOLVED, that the former action of the Council in rejecting said offer of dedication over all those portions of said Lots 28 and 52 which were offered for dedication by map of said Tract No. 11126, and the westerly 30 feet of Lots 30, 32, 34, 36, 38, 40, 42, 44, and 46, said Tract No. 11126, is rescinded, and that the City of Los Angeles hereby accepts all those portions of said Lots 28 and 52 and the westerly 30 feet of Lots 30, 32, 34, 36, 38, 40, 42, 44, and 46, said Tract No. 11126, which were offered for dedication by map of said Tract No. 11126, for public use for street purposes, to be known as Zelzah Avenue.

dedication by map of said Tract No. 11120, for public use for the second purposes, to be known as Zelzah Avenue. BE IT FURTHER RESOLVED, that the Director of the Bureau of Right of Way and Land is hereby instructed to record a certified copy of this resolution in the office of the County Recorder of Los Angeles County. I HEREBY CERTIFY that the foregoing resolution was adopted by the Council of the City of Los Angeles at its meeting held August 7, 1952.

#2861 Copied by Schmmider, O	By A.	M. Morris,	N, CITY CLERK Deputy y Remey
PLATTED ON INDEX MAP NO.		ВХ	
PLATTED ON CADASTRAL MAP NO.	·	BX	
PLATTED ON ASSESSOR'S BOOK NO	984-3	Bĩ	
CHECKED BY CR	OSS REFERENCED	BY Lacy 11-	7-52

Recorded in Book 39748 Page 100, Official Records, September 2, 1952

#### RESOLUTION

WHEREAS, Lots 182 and 183, Tract No. 15620, recorded in Book 342, Pages 25 to 28, inclusive, of Maps, Records of Los Angeles County, were offered for dedication for public use for street purposes by said Tract, the dedication to be completed at such time as the Council shall accept the same for public street purposes; and NOW THEREFORE BE IT RESOLVED, that the former action of the City Council in rejecting said offer to dedicate is hereby rescinded and that the City of Los Angeles hereby accepts said Lot 182 and the southerly 60 feet of said Lot 183, Tract No. 15620, as public street, to be known as Yarmouth Avenue; and BE IT FURTHER RESOLVED, that the Director of the Bureau of Right of Way and Land of the City of Los Angeles is hereby directed to record a certified copy of this resolution in the office of the County Recorder of Los Angeles County, State of California. I HEREBY CERTIFY that the foregoing resolution was adopted by the Council of the City of Los Angeles at its meeting held July 31, 1952. WALTER C. PETERSON, CITY CLERK

ByA. M. Morris, Deputy#2857 Copied by Schneider, October 7, 1952; Compared by RemeyPLATTED ON INDEX MAP NO.BYPLATTED ON CADASTRAL MAP NO.BYPLATTED ON ASSESSOR'S BOOK NO. 672-/BYCHECKED BYCROSS REFERENCED BY Lacy II-10-52

Recorded in Book 39748 Page 105, Official Records, September 2, 1952

RESOLUTION

WHEREAS, Lots 162 to 165, inclusive, Tract No. 17145, recorded in Book 397, Pages 22 to 24, inclusive, of Maps, Records of Los Angeles County, were offered for dedication for public use for street purposes by said Tract, the dedication to be completed at such time as the Council shall accept same for public street purposes; and NOW THEREFORE BE IT RESOLVED, that the former action of the City Council, in rejecting said offer to dedicate is hereby rescinded and that the City of Los Angeles hereby accepts said Lots 162 to 165, inclusive, Tract No. 17145, as public street, said Lots 162 and 163 to be known as Hamlin Street and said Lots 164 and 165 to be known as Gilmore Street, and BE IT FURTHER RESOLVED, that the Director of the Bureau of Right of Way and Land of the City of Los Angeles is hereby directed to record

a certified copy of this resolution in the office of the County Recorder of Los Angeles County, State of California. I HEREBY CERTIFY that the foregoing resolution was adopted by the Council of the City of Los Angeles at its meeting held July 31, 1952.

WALTER C. PETERSON, CITY CLERK By <u>A. M. Morris</u>, Deputy #2858 Copied by Schneider, October 7, 1952; Compared by Remey PLATTED ON INDEX MAP NO. PLATTED ON CADASTRAL MAP NO. PLATTED ON ASSESSOR'S BOOK NO. 283-2 BY CHECKED BY CROSS REFERENCED BY Lacy 11-10-52

E-122

Recorded in Book 39748 Page 110, Official Records, September 2, 1952

## RESOLUTION

WHEREAS, Lots 37 and 38, Tract No. 16096, recorded in Book 413, Pages 35 and 36 of Maps, Records of Los Angeles County, were offered for dedication for public use for street purposes by said Tract, the dedication to be completed at such time as the Countil shall accept the same for public street purposes; and NOW THEREFORE BE IT RESOLVED, that the former action of the City Council in rejecting said offer to dedicate is hereby rescinded and that the City of Los Angeles hereby accepts said Lots 37 and 38, Tract No. 16096 as public street, said Lot 38 and the southerly 30 feet of Lot 37 to be known as Hartsook Street, and said Lot 37, except the southerly 30 feet thereof, to be known as Stansbury Avenue, BE IT FURTHER RESOLVED, that the Director of the Bureau of Right of Way and Land of the City of Los Angeles is hereby directed to record a certified copy of this Resolution in the office of the County Recorder of Los Angeles County, State of California. I HEREBY CERTIFY that the foregoing resolution was adopted by the Council of the City of Los Angeles at its meeting held, July 31, 1952.

WALTER By <u>A</u> #2859 Copied by Schneider, October 7, 1952	R C. PETERSON, CITY CLERK M. Morris, Deputy Compared by Beney
PLATTED ON INDEX MAP NO.	BY
PLATTED ON CADASTRAL MAP NO.	BY
PLATTED ON ASSESSOR'S BOOK NO. 933	BY
CHECKED BY CROSS REFERENCED	BY Lacy 11-7-52

Recorded in Book 39748 Page 115, Official Records, September 2, 1952

## RESOLUTION

WHEREAS, Lot 58, Tract No. 15868, recorded in Book 419, Pages 36, 37 and 38, of Maps, Records of Los Angeles County, was offered for dedication for public use for street purposes by said Tract, the dedication to be completed at such time as the Council shall accept the same for public street purposes; and NOW THEREFORE BE IT RESOLVED, that the former action of the City Council in rejecting said offer to dedicate is hereby rescinded and that the City of Los Angeles hereby accepts said Lot 58, Tract No. 15868, as public street, to be known as Cantaloupe Avenue; and BE IT FURTHER RESOLVED, that the Director of the Bureau of Right of Way and Land of the City of Los Angeles is hereby directed to record a certified copy of this Resolution in the office of the County Recorder of Los Angeles County, State of California. I HEREBY CERTIFY that the foregoing resolution was adopted by the Council of the City of Los Angeles at its meeting held July 31, 1952.

WALTER C. PETERSON, CITY CLERK By <u>A. M. Morris</u>, Deputy #2860 Copied by Schneider, October 7, 1952; Compared by Remey PLATTED ON INDEX MAP NO. PLATTED ON CADASTRAL MAP NO. PLATTED ON ASSESSOR'S BOOK NO. 670-1. BY CHECKED BY CROSS REFERENCED BY Lacy 11-17-52

E-122

Recorded in Book 39748 Page 137, Official Records, September 2, 1952

#### RESOLUTION

WHEREAS, Lots 37, 38 and 39, Tract No. 16781, recorded in Book 396, Pages 49 and 50, of Maps, Records of Los Angeles County were offered for dedication for public use for street purposes by said Tract, the dedication to be completed at such time as the Countil shall accept same for public street purposes; and NOW THEREFORE BE IT RESOLVED, that the former action of the City Council in rejecting said offer to dedicate is hereby rescinded and that the City of Los Angeles hereby accepts said Lots 37, 38 and 39, Tract No. 16781, as public street, said Lot 37 to be known as Hamlin Street and said Lots 38 and 39 to be known as Gilmore Street, and BE IT FURTHER RESOLVED, that the Director of the Bureau of Right of Way and Land of the City of Los Angeles is hereby directed to record a certified copy of this resolution in the office of the County Recorder of Los Angeles County, State of California. I HEREBY CERTIFY that the foregoing resolution was adopted by the

WALTER C. PETERSON, CITY CLERK By J. F. Schwartzlose, Deputy #2862 Copied by Schneider, October 7, 1952; Compared by Remey PLATTED ON INDEX MAP NO. PLATTED ON CADASTRAL MAP NO. PLATTED ON ASSESSOR'S BOOK NO. 679-/ PLATTED ON ASSESSOR'S BOOK NO. 679-/ CHECKED BY CROSS REFERENCED BY Lacy 11-7-52

Council of the City of Los Angeles at its meeting held August 8, 1952.

Recorded in Book 39748 Page 141, Official Records, September 2, 1952

RESOLUTION

WHEREAS, Lots 18, 19 and 20, Tract No. 15307, recorded in Book 421, Pages 26 and 27, of Maps, Records of Los Angeles County, were offered for dedication for public use for street purposes by said Tract, the dedication to be completed at such time as the Council shall accept same for public street purposes; and NOW THEREFORE BE IT RESOLVED, that the former action of the City Council in rejecting said offer to dedicate is hereby rescinded and that the City of Los Angeles hereby accepts said Lots 18, 19 and 20, Tract No. 15307, as public street to be known as Albers Street, and BE IT FURTHER RESOLVED, that the Director of the Bureau of Right of

Tract No. 15307, as public street to be known as Albers Street, and BE IT FURTHER RESOLVED, that the Director of the Bureau of Right of Way and Land of the City of Los Angeles is hereby directed to record a certified copy of this resolution in the office of the County Recorder of Los Angeles County, State of California. I HEREBY CERTIFY that the foregoing resolution was adopted by the Council of the City of Los Angeles at its meeting held August 8, 1952.

WALTER C. PETERSON, CITY CLERK By J. F. Schwartzlose, Deputy #2863 Copied by Schneider, October 7, 1952; Compared by Remey PLATTED ON INDEX MAP NO, PLATTED ON CADASTRAL MAP NO. PLATTED ON ASSESSOR'S BOOK NO. 679-3 BY CHECKED BY CROSS REFERENCED BY Lacy 4-7-52

Recorded in Book 39748 Page 145, Official Records, September 2, 1952

# RESOLUTION

WHEREAS, Lot 95, Tract No. 15710, as per map recorded in Book 355, Pages 3, 4 and 5 of Maps, in the office of the County Recorder of Los Angeles County, was offered for dedication for public use for alley purposes by map of said Tract No. 15710, the dedication to be completed at such time as the Council shall accept the same for public alley purposes; and NOW THEREFORE BE IT RESOLVED, that the former action of the Council in rejecting said offer of dedication is hereby rescinded and that the City of Los Angeles hereby accepts said Lot 95, Tract No. 15710 as a public alley. BE IT FURTHER RESOLVED that the Director of the Bureau of Right of Way and Land is hereby instructed to record a certified copy of this resolution in the office of the County Recorder of Los Angeles County. I HEREBY CERTIFY that the foregoing resolution was adopted by the Council of the City of Los Angeles at its meeting held August 14,1952. WALTER C. PETERSON, CITY CLERK By J. F. Schwartzlose, Deputy Copied by Schneider, October 7, 1952; Compared by Remey #2864 21 BY Hayes 11-12-52 PLATTED ON INDEX MAP NO. PLATTED ON CADASTRAL MAP NO. BY PLATTED ON ASSESSOR'S BOOK NO. 628-2 BY CROSS REFERENCED BY Lacy 11-13-52 CHECKED BY Recorded in Book 39745 Page 38, Official Records, September 2, 1952 Walter R. Smith and Nellie Lou Smith, his wife, and Grantor: Samuel Rosner and Ilon Rosner, his wife Grantee: <u>City of Los Angeles</u> Nature of Conveyance: Permanent Easement July 5, 1952 Date of Conveyance: \$1.00 Consideration: Public Street Purposes Granted for: All that portion of Lot 464, Tract No. 1000, as per map recorded in Book 19, Pages 1 to 34, inclusive, of Maps, in the office of the County Recorder of Los Description: Angeles County, bounded and described as follows: Beginning at the northwesterly corner of said lot, thence easterly along the northerly line of said lot to the easterly line of the westerly 82 1/2 feet of said lot; thence southerly along said easterly line to a line parallel with and distant 30 feet southerly, measured at right angles from said northerly line; thence westerly along said parallel line to a point of tangency in a curve concave to the Southeast, having a radius of 15 feet and being tan-gent at its point of ending to the easterly line of the westerly 30 feet of said lot; thence southwesterly along said curve an arc distance of 23.56 feet to said point of ending in said last mentioned easterly line; thence westerly, at right angles to said easterly line 30 feet to the westerly line of said lot; thence northerly along said westerly line 45 feet to the point of beginning. Accepted by City of Los Angeles, August 25, 1952 #1756 Copied by Schneider, October 8, 1952; Compared by Remey PLATTED ON INDEX MAP NO. BY PLATTED ON CADASTRAL MAP NO. BY 905 PLATTED ON ASSESSOR'S BOOK NO. BY

CHECKED BY E-122

CROSS REFERENCED BY Lacy 11-17-52

Recorded in Book 39745 Page 71, Official Records, September 2, 1952 George K. Bigler, a single man Grantor: Grantee: City of Los Angeles Nature of Conveyance: Permanent Easement Date of Conveyance: June 23, 1952 Consideration: \$1.00 Public Street Purposes Granted for: The northerly 30 feet of the easterly 82 1/2 feet of the westerly 165 feet of Lot 464, Tract No. 1000, as per map recorded in Book 19, Pages 1 to 34, inclusive, of Maps, in the office of the County Recorder of Los Angeles County. Description: Accepted by City of Los Angeles, August 25, 1952 #1757 Copied by Schneider, October 8, 1952; Compared by Remey PLATTED ON INDEX MAP NO. . BY PLATTED ON CADASTRAL MAP NO. BY PLATTED ON ASSESSOR'S BOOK NO. 905. BY CHECKED BY CROSS REFERENCED BY Lacy 11-17-52 Recorded in Book 39745 Page 121, Official Records, September 2, 1952 John H. Heinmiller and Margaret Heinmiller, h/w <u>City of Los Angeles</u> Conveyance: Permanent Easement Grantor: Grantee: Nature of Conveyance: June 25, 1952 Date of Conveyance: \$1.00 Consideration: Public Street Purposes Granted for: The northerly 30 feet of the easterly 165 feet of the westerly 330 feet of Lot 464, Tract No. 1000, as per map recorded in Book 19, Pages 1 to 34 inclusive, of Maps, in the office of the County Recorder of Los Description: Angeles County. Accepted by City of Los Angeles, August 25, 1952 #1758 Copied by Schneider, October 8, 1952; Compared by Remey PLATTED ON INDEX MAP NO. BY PLATTED ON CADASTRAL MAP NO. BY PLATTED ON ASSESSOR'S BOOK NO. 905. BY CHECKED BY CROSS REFERENCED BY Lacy 11-17-52 Recorded in Book 39745 Page 158, Official Records, September 2,1952 Orpha M. Nanney, a widow <u>City of Los Angeles</u> Conveyance: Permanent Easement Grantor: Grantee: Grantee: <u>Uly</u> Nature of Conveyance: Permanent La Data of Conveyance: June 24, 1952 Consideration: \$1.00 Granted for: Public Street Purposes The northerly 30 feet of the westerly 82.5 feet of the easterly 165 feet of the westerly 495 feet of Lot 464, Tract No. 1000, as per map recorded in Book 19, Pages 1 to 34, inclusive, of Maps, in the office of the County Recorder of Los Angeles County. Description: Accepted by City of Los Angeles, August 25, 1952 #1759 Copied by Schneider, October 8, 1952; Compared by Remey BY PLATTED ON INDEX MAP NO. PLATTED ON CADASTRAL MAP NO. BY PLATTED ON ASSESSOR'S BOOK NO. 905 BY **E-122** CHECKED BY CROSS REFERENCED BY Lacy 11-17-52

82

E-122

Recorded in Book 39745 Page 164, Official Records, September 2, 1952 Grantor: Harriet M. Bigler, a married woman Grantee: <u>City of Los Angeles</u> Nature of Conveyance: Permanent Easement July 15, 1952 Date of Conveyance: Consideration: \$1.00 Public Street Purposes The northerly 30 feet of the easterly 82.5 feet of the Granted for: Description: westerly 495 feet of Lot 464, Tract No. 1000, as per map recorded in Book 19, Pages 1 to 34, inclusive, of Maps, in the office of the County Recorder of Los Angeles County. Accepted by City of Los Angeles, August 25, 1952 #1760 Copied by Schneider, October 8, 1952; Compared by Remey PLATTED ON INDEX MAP NO. - BY PLATTED ON CADASTRAL MAP NO. BY 905 PLATTED ON ASSESSOR'S BOOK NO. BY CHECKED BY CROSS REFERENCED BY Lacy 11-17-52 Recorded in Book 39745 Page 180, Official Records, September 2, 1952 D. Bruce Quant and Muriel Dawn Quant, h/w Grantor: Grantee: <u>City of Los Angeles</u> Nature of Conveyance: Permanent Easement July 16, 1952 Date of Conveyance: Consideration: \$1.00 Public Street Purposes Granted for: The northerly 30 feet of the westerly 82 1/2 feet of the easterly 165 feet of the westerly 660 feet of Lot Description: 464, Tract No. 1000, as per map recorded in Book 19, Pages 1 to 34 inclusive, of Maps, in the office of the County Recorder of Los Angeles County. Accepted by City of Los Angeles, Sugust 25, 1952 #1761 Copied by Schneider, October 8, 1952; Compared by Remey PLATTED ON INDEX MAP NO. · BY PLATTED ON CADASTRAL MAP NO. BY 905. PLATTED ON ASSESSOR'S BOOK NO. BY CROSS REFERENCED BY Lacy 11-17-52 CHECKED BY Recorded in Book 39745 Page 189, Official Records, September 2, 1952 Grantor: Loren B. Hibarger and Ruby E. Hibarger, h/w City of Los Angeles Grantee: <u>Grantee:</u> Permanent in Nature of Conveyance: July 31, 1952 Permanent Easement Date of Conveyance: \$1.00 Consideration: Public Street Purposes Granted for: The northerly 30 feet of the easterly 82 1/2 feet of the westerly 660 feet of Lot 464, Tract No. 1000, as per map recorded in Book 19, Pages 1 to 34, inclusive of Maps, in the office of the County Recorder of Los Angeles County. Description: Accepted by City of Los Angeles, August 25, 1952 #1762 Copied by Schneider, October 8, 1952; Compared by Remey PLATTED ON INDEX MAP NO. BY PLATTED ON CADASTRAL MAP NO. BY PLATTED ON ASSESSOR'S BOOK NO. 905 BY CROSS REFERENCED BY Lacy 11-17-52 CHECKED BY

Recorded in Book 39765 page 229, Official Records, September 4, 1952 RESOLUTION

WHEREAS, Lots 13, 14, 15, and 16, Tract No. 14872, recorded in Book 413, pages 10 and 11, and Lot 76 and the westerly 214.07 feet of Lot 77, Tract No. 14704, recorded in Book 424, pages 40, 41 and 42, all of Maps, in the office of the County Recorder of Los Angeles County, State of California, were offered for dedication for public use for street purposes by said Tracts, the dedication to be completed at such time as the Council shall accept the same for public street purposes; and NOW THEREFORE BE IT RESOLVED, that the former action of the City Council in rejecting said offer to dedicate is hereby rescinded and that the City of Los Angeles hereby accepts Lots 13, 14, 15 and 16, Tract No. 14872, and Lot 76 and the westerly 214.07 feet of Lot 77, Tract No. 14872, to be known as Sunburst Street, and Lot 16, Tract No. 14872, Lot 76 and the westerly 214.07 feet of Lot 77, Tract No. 14872, Lot 76 and the westerly 214.07 feet of Lot 77, Tract No. 14872, Lot 76 and the westerly 214.07 feet of Lot 77, Tract No. 14872, Lot 76 and the westerly 214.07 feet of Lot 77, Tract No. 14704, to be known as Rayen Street, and BE IT FURTHER RESOLVED, that the Director of the Bureau of Right of Way and Land of the City of Los Angeles is hereby directed to record a certified copy of this Resolution in the office of the County Recorder of Los Angeles County, State of California. I HEREBY CERTIFY that the foregoing resolution was adopted by the Countil of the City of Los Angeles at its meeting held July 31, 1952.

WALTER C. PETERSON, CITY CLERK By <u>A.M. Morris</u>, Deputy #1989 Copied by Rose, October 10, 1952; compared by Schneider PLATTED ON INDEX MAP NO. BY

PLATTED ON INDEX MAP NO.BYPLATTED ON CADASTRAL MAP NO.BYPLATTED ON ASSESSOR'S BOOK NO. 939BY

CHECKED BY

CROSS REFERENCED BY Lacy 11-7-52

Recorded in Book 39765 page 202, Official Records, Sept. 4, 1952 RESOLUTION

WHEREAS, Lots 110, 111, 112, 113, 114, and 115, Tract No. 17245, recorded in Book 438, Pages 20 to 22 inclusive, Lots 59 and 60, Tract No. 15695, recorded in Book 404, Pages 32 and 33, and Lot 37, Tract No. 15694, recorded in Book 371, Pages 6 and 7, all of Maps, Records of Los Angeles County, were offered for dedication for public use for street purposes by said Tracts, the dedications to be completed at such time as the Council shall accept the same for public street purposes; and PNOW THEREFORE BE IT RESOLVED, that the former actions of the City

Council in rejecting said offers to dedicate are hereby rescinded and that the City of Los Angeles hereby accepts as public street said Lots 110 and 111, Tract No. 17245, to be known as Stagg <u>Street</u>, Lots 112 and 113, Tract No. 17245, to be known as Zelzah <u>Avenue</u>, Lots 114 and 115 to be known as Hatton Street, Lots 59 and 60, Tract No. 15695, to be known as Hesperia Avenue, and Lot 37, Tract No. 15694, to be known as Keswick Street, and

84 BE IT FURTHER RESOLVED, That the Director of the Bureau of Right of Way and Land of the City of Los Angeles is hereby directed to record a certified copy of this resolution in the office of the County Recorder of Los Angeles County, State of California. I HEREBY CERTIFY that the foregoing resolution was adopted by the Council of the City of Los Angeles at its meeting held August 15, 1952. WALTER C. PETERSON, City Clerk By J. F. Schwartzlose, Deputy Copied by Rose, October 10, 1952; compared by Schneider #1990 PLATTED ON INDEX MAP NO. BY PLATTED ON CADASTRAL MAP NO. BY PLATTED ON ASSESSOR'S BOOK NO. 984-3 BY · CHECKED BY CROSS REFERENCED BY Lacy 11-10-52 Recorded in Book 39773 Page 383, Official Records, Sept. 5, 1952 Grantor: The City of Los Angeles and the Department of Water and Power of the City of Los Angeles Board of Public Works of the City of Los Angeles Grantee: Nature of Conveyance: Grant Deed May 9, 1952 Date of Conveyance: Consideration: \$1.00 Granted for: <u>Public Highway</u> Description: All that portion of the Ballona Rancho as per map record-ed in Book 1, Pages 309 and 310 of Patents in the office of the County Recorder of Los Angeles County, allotted as a 61.1783 Acre Tract to Dolores Machado by Final Decree of Condemnation in Case No. 2722 of the District Court of the 17th Judicial District in said County, conveyed to the City of Los Angeles as Parcel No. 3 of Section A in deed recorded in Book 37372, Page 349 of Official Records, of said County, except therefrom that portion lying northeasterly of that certain course in the northwesterly line of Lot 141 of Tract No. 13381 shown on map of said Tract recorded in Book 269, Page 47 of Maps in said County Re-corder's office as having a bearing of North 41° 27' 24" East and having a length of 103.41 feet. EXCEPTING therefrom, and reserving unto the Department of Water and Power, the fight to use said property and also the public street and highway for all public utility purposes not inconsistent with the use thereof for public street and highway Public Highway Granted for: not inconsistent with the use thereof for public street and highway purposes. Conditions not copied. Accepted by the Board of Public Works of the City of L.A., Aug.18,1952 #3721 Copied by Schneider, October 14, 1952; Compared by Remey #3721 PLATTED ON INDEX MAP NO. BY PLATTED ON CADASTRAL MAP NO. BY PLATTED ON ASSESSOR'S BOOK NO. 626 BY CHECKED BY CROSS REFERENCED BY Lacy 11-17-52

Recorded in Book 39773 Page 409, Official Records, Sept. 5, 1952 Grantor: The City of Los Angeles and the Department of Water and Power of The City of Los Angeles

Board of Public Works of the City of Los Angeles Grantee: Nature of Conveyance: Grant Deed September 24, 1951 Date of Conveyance: \$1.00 Consideration:

Public Highway Granted for:

C5B 1811-2

All that portion of Section 33, Township 2 South, Range 13 West, S.B.B. & M., bounded and described as follows: Beginning at the intersection of the south-Description: erly line of Tract No. 7953 as per map recorded in Book 86, Pages 76 and 77 of Maps, in the office of the County Recorder of Los Angeles County, with a line parallel with and distant 30 feet easterly, measured at right angles from the easterly line of Tract No. 8359, as per map recorded in Book 100, Pages 11 and 12 of Maps, in the office of the County Recorder of said County: there easterly along the coutherly line of said 100, Pages 11 and 12 of Maps, in the office of the County Recorder of said County; thence easterly along the southerly line of said Tract No. 7953, a distance of 635.24 feet to the most westerly corner of the land described as Parcel 2 in deed to the County of Los Angeles, recorded in Book 4048, Page 336 of Official Records in the office of the County Recorder of said County; thence southeast-erly along the southwesterly line of said Parcel 2, to the most southerly corner thereof, said most southerly corner being a point in the easterly line of the land quitclaimed to the City of Los Angeles by deed recorded in Book 13835, Page 184 of Official Records, in the office of the County Recorder of said County; thence souther-ly along said easterly line to a line parallel with and distant 50 feet northerly, measured at right angles from the northerly line of feet northerly, measured at right angles from the northerly line of Tract No. 6478, as per map recorded in Book 68, Pages 93 to 99, inclusive, of Maps, in the office of the County Recorder of said County; thence westerly along said parallel line 40 feet; thence northeasterly, in a direct line to a point in a line parallel with and distant 30 feet westerly, measured at right angles from said easterly line, said last mentioned point being distant northerly along said last mentioned parallel line and its southerly prolonga-tion, 60 feet from said northerly line of Tract No. 6478; thence northerly along said last mentioned parallel line 1515.72 feet to a point distant southerly thereon 97.23 feet from said southerly line of Tract N<sub>0</sub>. 7953; thence northerly along a tangent curve being concave to the West and having a radius of 237.44 feet, an arc dis-tance of 49.27 feet to a point of tangency in a compound curve being concave to the southwest, having a radius of 15 feet and being tangent at its point of ending to a line parallel with and distant 35 feet southerly, measured at right angles from said southerly line of Tract No. 7953; thence northwesterly along said curve having a radius of 15 feet an are distance of 20.75 feet to said point of ending in said last mentioned parallel line; thence westerly along said last mentioned parallel line to a point distant thereon 35 feet easterly from said easterly line of Tract No. 8359; thence south-westerly, in a direct line, 7.07 feet to a point in a line parallel with and distant 30 feet easterly, measured at right angles from said last mentioned easterly line, said last mentioned point being distant southerly along said last mentioned point being distant southerly along said last mentioned parallel line 40 feet from the point of beginning; thence northerly along said parallel line 40 feet to the point of beginning. EXCEPTING from the above described Parcel and reserving unto the Department of Water and Power the right to use the property and also any public street, road or highway now or hereafter constructed thereon, for all public utility purposes not inconsistent with the use thereof for public street and highway purposes. Gonditions not copied. Accepted by Board of Public Works of the City of L.A., Aug.18, 1952 #3722 Copied by Schneider, October 14, 1952; Compared by Remey BY PLATTED ON INDEX MAP NO.

PLATTED ON CADASTRAL MAP NO. BY 607 PLATTED ON ASSESSOR'S BOOK NO. BY CROSS REFERENCED BY Lacy 1- 14-52 E-122 CHECKED BY

86 Recorded in Book 39793 page 249, Official Records, Sept. 8, 1952 Grantors: George Konjoyan and Margaret Konjoyan, his wife Grantee: <u>City of Los Angeles</u> Nature of Conveyance: Permanent Easement December 19, 1951 Date of Conveyance: Consideration: \$1.00 Public Street Purposes All that portion of that certain parcel of land in Granted for: Description: All that portion of that certain parcel of land in Lot 105, property of The Lankershim Ranch Land & Water Co., as per map recorded in Book 31, Pages 39 to 44, inclusive of Miscellaneous Records, in the office of the County Recorder of Los Angeles County, described as Parcel 1 in deed to George Konjoyan and Margaret Konjoyan, recorded in Book 21343, Page 80 of Official Records, in the office of the County Recorder of said County, included within a strip of land 30 feet wide lying westerly of and contiguous to the westerly line of Tract No. 8637, as per map recorded in Book 105, pages 17 and 18 of Maps, in the office of the County Recorder of said County. Description: of said County. Accepted by City of Los Angeles, September 2, 1952 #2804 Copied by Rose, October 15, 1952; compared by Schneider PLATTED ON INDEX MAP NO. BY PLATTED ON CADASTRAL MAP NO. BY 976 PLATTED ON ASSESSOR'S BOOK NO. BY CROSS REFERENCED BY Lacy 11-7-52 CHECKED BY Recorded in Book 39794 page 284, Official Records, Sept, 8, 1952 Grantors: Sarah Negri and Morris Negri, her husband, Antonia Herrera, a widow; and Juan Herrera, a single man Grantee: <u>City of Los Angeles</u> Nature of Conveyance: Permanent Easement Date of Conveyance: June 13, 1952 Consideration: \$1.00 Granted for: Public Street Purposes All that portion of the northeasterly half of Widney Street, 60 feet wide, shown on map of the Porter Land Description: & Water Co.'s Resurvey of the Town of San Fernando, as per map recorded in Book 34, pages 65 and 66 of Miscellaneous Records, in the office of the County Re-corner of Los Angeles County, and vacated by ordinance of the Board of Supervisors of said County dated August 14, 1911, and filed in the office of said Board Lying between the courty are learned. the office of said Board, lying between the southwesterly prolonga-tion of the northwesterly line of Lot 31 and the southwesterly pro-longation of the southeasterly line of the northwesterly half of Lot 32, Block 105, in said Porter Land & Water Co.'s Resurvey of the Town of San Fernando. Accepted by City of Los Angeles, September 3, 1952 #2834 Copied by Rose, October 15, 1952; compared by Schneider PLATTED ON INDEX MAP NO. BY PLATTED ON CADASTRAL MAP NO. BY BLATTED ON ASSESSOR'S BOOK NO. 594 BY CHECKED BY CROSS REFERENCED BY Lacy 11-13-52

87 Recorded in Book 39794 page 230, Official Records, Sept. 8, 1952 Grantors: Ygnacio Araiza, also known as Ignacio Araiza, and Dolores Araiza, husband and wife Grantee: <u>City of Los Angeles</u> Nature of Conveyance: Permanent Easement Date of Conveyance: June 12, 1952 \$1.00 Consideration: Public Street Purposes All that portion of the southwesterly half of Widney Street, 60 feet wide, shown on map of the Porter Land & Water Co's Resurvey of the Town of San Granted for: Description: Land & Water Co's Resurvey of the Town of San Fernando, as per map recorded in Book 34, pages 65 and 66 of Miscellaneous Records, in the office of the County Recorder of Los Angeles County, and vacated by ordinance of the Board of Supervisors of said County, dated August 14, 1911, and filed in the office of said Board, lying between the north-easterly prolongation of the southeasterly line of Lot 17 and the northeasterly prolongation of the northeasterly line of Lot 17 and the northeasterly prolongation of the northwesterly line of Lot 20, Block 116, in said Porter Land & Water Co's Resurvey of the Town of San Fernando. Accepted by City of Los Angeles, September 3, 1952 #2825 Copied by Rose, October 15, 1952; compared by Schneider PLATTED ONINDEX MAP NO. BY PLATTED ON CADASTRAL MAP NO. BY 594 PLATTED ON ASSESSOR'S BOOK NO. BY CHECKED BY CROSS REFERENCED BY Lacy 11-13-52 Recorded in Book 39794 page 236, Official Records, Sept. 8, 1952 Grantors: Ramon Castillo and Rómona Castillo, husband and wife Grantee: <u>City of Los Angeles</u> Nature of Conveyance: Permanent Easement Date of Conveyance: July 1, 1952 \$1.00 Consideration: Public Street Purposes All that portion of the southwesterly half of Widney Street, 60 feet wide, shown on map of the Porter Land & Water Co's Resurvey of the Town of San Granted for: Description: Land & Water Co's Resurvey of the Town of San Fernando, as per map recorded in Book 34, pages 65 and 66 of Miscellaneous Records, in the office of the County Recorder of Los Angeles County, and vacated by ordinance of the Board of Supervisors of said County, dated August 14, 1911, and filed in the office of said Board, lying between the north-easterly prolongation of the southeasterly line of Lot 13 and the northeasterly prolongation of the northwesterly line of Lot 14, Block 116. in said Porter Land & Water Co's Besurvey of the Town of 116, in said Porter Land & Water Co's Resurvey of the Town of San Fernando. Accepted by City of Los Angeles, September 3, 1952 #2826 Copied by Rose, October 15, 1952; compared by Schneider PLATTED ON INDEX MAP NO. BY PLATTED ON CADASTRAL MAP NO. BY PLATTED ON ASSESSOR'S BOOK NO. 594 BY CHECKED BY CROSS REFERENCED BY Lacy 11-13-52

88 Recorded in Book 39794 page 242, Official Records, Sept. 8, 1952 Grantors: Lino Estrada and Tiburcia S. Estrada, hus. and wife City of Los Angeles Grantee: Nature of Conveyance: Permanent Easement Date of Conveyance: June 20, 1952 \$1.00 Consideration: Granted for: Public Street Purposes All that portion of the southwesterly half of Widney Street, 60 feet wide, shown on map of the Porter Land & Water Co's Resurvey of the Town of San Fernando, as per map recorded in Book 34, pages 65 and 66 of Miscellaneous Records, in the office of the County Re-Description: corder of Los Angeles County, and vacated by ordinance of the Board of Supervisors of said County, dated August 14, 1911, and filed in the office of said Board, lying between the northeasterly prolongation of the southeasterly line of Lot 7 and the northeasterly prolongation of the northwesterly line of Lot 10, Block 116, in said Porter Land & Water Co's Resurvey of the Town of San Fernando. Accepted by City of Los Angeles, September 3, 1952 #2827 Copied by Rose, October 15, 1952; compared by Schneider PLATTED ON INDEX MAP NO. BY PLATTED ON CADASTRAL MAP NO. BY 594 PLATTED ON ASSESSOR'S BOOK NO. BY CHECKED BY CROSS REFERENCED BY Lacy 11-13-52 Recorded in Book 39794 page 248, Official Records, Sept. 8, 1952 Grantors: Morris Negri a married man and Sarah Negri, his wife Grantee: <u>City of Los Angeles</u> Nature of Conveyance: Permanent Easement Date of Conveyance: June 6, 1952 \$1.00 Consideration: Public Street Purposes Granted for: All that portion of the southwesterly half of Widney Street, 60 feet wide, shown on map of the Porter Land & Water Co's Resurvey of the Town of San Fernando, as per map recorded in Book 34, pages 65 and 66 of Misc-ellaneous Records, in the office of the County Re-Description: ellaneous Records, in the office of the County Re-corder of Los Angeles degrees County, and vacated by ordinance of the Board of Supervisors of said County, dated August 14, 1911, and filed in the office of said Board, lying between the northeasterly prolonga-tion of the southeasterly line of Lot 5 and the northeasterly prolonga-tion of the northwesterly line of Lot 12, Block 116, in said Porter Land & Water Co's Resurvey of the Town of San Fernando; Excepting therefrom, that portion thereof lying between the north-easterly prolongation of the southeasterly line of Lot 7 and the northeasterly prolongation of the northwesterly line of Lot 10, in said Block 116. Accepted by City of Los Angeles, September 3, 1952 Accepted by City of Los Angeles, September 3, 1952 #2828 Copied by Rose, October 15, 1952; compared by Schneider PLATTED ON INDEX MAP NO. BY PLATTED ON CADASTRAL MAP NO. BY 5**9**4 PLATTED ON ASSESSOR'S BOOK NO. BY CHECKED BY CROSS REFERENCED BY Lacy 11-13-52

89 Recorded in Book 39794 page 254, Official Records, Sept. 8, 1952 Grantors: Jose Ornelas, a married man, who acquired title as a single man, and Rafaela Ornelas, his wife, who acquired title as Rafaela Torres C., a widow, also known as Rafaela F. Ornelas City of Los Angeles Grantee: <u>UIU</u> Nature of Conveyance: Permanent 1. Af Conveyance: June 26, 1952 Permanent Easement Consideration: \$1.00 Public Street Purposes Granted for: All that portion of the southwesterly half of Widney Street, 60 feet wide, shown on map of the Porter Land & Water Co's Resurvey of the Town of San Fernando, as per map recorded in Book 34, pages 65 and 66 of Description: as per map recorded in Book 34, pages 65 and 66 of Miscellaneous Records, in the office of the County Recorder of Los Angeles County, and vacated by ordinance of the Board of Supervisors of said County, dated August 14, 1911, and filed in the office of said Board, lying between the northeasterly prolongation of the southeasterly line of Lot 3 and the northeasterly prolongation of the northwesterly line of Lot 4, Block 116, in said Porter Land & Water Co's Resurvey of the Town of San Fernando. Accepted by City of Los Angeles, September 3, 1952 #2829 Copied by Rose, October 15, 1952; compared by Schneider PLATTED ON INDEX MAP NO. ΒY PLATTED ON CADASTRAL MAP NO. ΒY 594 PLATTED ON ASSESSOR'S BOOK NO. BY CHECKED BY Lacy 11-13-52 CROSS REFERENCED BY Recorded in Book 39794 page 266, Official Records, Sept. 8, 1952 Grantors: Sarah Negri, a married woman and Morris Negri, her hus. Grantee: <u>City of Los Angeles</u> Nature of Conveyance: Permanent Easement June 12, 1952 Date of Conveyance: Consideration: \$1.00 <u>Public Street Purposes</u> All that portion of the northeasterly half of Widney Street, 60 feet wide, shown on map of the Porter Land & Water Co's Resurvey of the Town of San Fernando, Granted for: Description: Land & Water Co's Resurvey of the fown of San remain as per map recorded in Book 34, pages 65 and 66 of Miscellaneous Records, in the office of the County Recorder of Los Angeles County, and vacated by ordinance of the Board of Supervisors of said County dated August 14, 1911, and filed in the office of said Board, lying between the southwesterly prolongation of the northwesterly line of Lot 36 and the southwesterly prolongation of the southeasterly line of Lot 37, Block 105 in said Porter Land & Water Co's Resurvey of the Town of San Fernando Accepted by City of Los Angeles, September 3, 1952 #2831 Copied by Rose, October 16, 1952; compared by Schneider PLATTED ON INDEX MAP NO. BY PLATTED ON CADASTRAL MAP NO. BY PLATTED ON ASSESSOR'S BOOK NO. 594 BY CHECKED BY CROSS REFERENCED BY Lacy 11-13-52

90 Recorded in Book 39794 page 260, Official Records, Sept. 8, 1952 Jose R. Silva and Flora H. Silva, husband and wife <u>City of Los Angeles</u> Conveyance: Permanent Easement Grantors: Grantee: Nature of Conveyance: Date of Conveyance: June 25, 1952 Consideration: \$1.00 Public Street Purposes Granted for: <u>Public Street Purposes</u> Description: All that portion of the northeasterly half of Widney Street, 60 feet wide, shown on map of the Porter Land & Water Co's Resurvey of the Town of San Fernando, as per map recorded in Book 3<sup>4</sup>, pages 65 and 66 of Misc-ellaneous Records, in the office of the County Recorder of the Los Angeles County, and vacated by ordinance of the Board of Supervisors of said County dated August 1<sup>4</sup>, 1911, and filed in the office of said Board, lying between the southwesterly prolongation of the northwesterly line of Lot 38, and the southwesterly prolonga-tion of the southeasterly line of Lot 40, Block 105, in said Porter Land & Water Co's Resurvey of the Town of San Fernando. Accepted by City of Los Angeles, September 3, 1952 Granted for: Accepted by City of Los Angeles, September 3, 1952 #2830 Copied by Rose, October 16, 1952; compared by Schneider PLATTED ON INDEX MAP NO BΥ PLATTED ON CADASTRAL MAP NO. ΒY PLATTED ON ASSESSOR'S BOOK NO., 594 BY CHECKED BY CROSS REFERENCED BY Lacy 11-13-52 Recorded in Book 39794 page 278, Official Records, Sept. 8, 1952 Grantor: Ernest A. Campa, a single man, also known as Ernest Campa Grantee: <u>City of Los Angeles</u> Nature of Conveyance: Permanent Easement June 26, 1952 Date of Conveyance: \$1.00 Consideration: \$1.00 Granted for: <u>Public Street Purposes</u> Description: All that portion of the northeasterly half of Widney Street, 60 feet wide, shown on map of the Porter Land & Water Co.'s Resurvey of the Town of San Fernando, as per map recorded in Book 34, pages 65 and 66 of Misce-llaneous Records, in the office of the County Recorder of Los Angeles County, and vacated by ordinance of the Board of Supervisors of said County, dated August 14, 1911, and filed in the office of said Board, lying between the southwesterly prolongation of the northwesterly line of the southeasterly half of Lot 32 and the southwesterly prolongation of the southeasterly line of Lot 33, Consideration: the southwesterly prolongation of the southeasterly line of Lot 33, Block 105 in said Porter Land & Water Co's Resurvey of the Town of San Fernando. Accepted by City of Los Angeles, September 3, 1952 #2833 Copied by Rose, October 16, 1952; compared by Schneider PLATTED ON INDEX MAP NO. ΒY PLATTED ON CADASTRAL MAP NO. BY 594 PLATTED ON ASSESSOR'S BOOK NOL BY CHECKED BY CROSS REFERENCED BY Lacy 11-13-52

91 Recorded in Book 39794 page 272, Official Records, Sept. 8, 1952 Grantors: William Tapia and Damiana G. Tapia, husband and wife Grantee: <u>City of Los Angeles</u> Nature of Conveyance: Permanent Easement Date of Conveyance: June 7, 1952 Consideration: \$1.00 Granted for: <u>Public Street Purposes</u> Description : All that portion of the northeasterly half of Widney Street, 60 feet wide, shown on map of the Porter Land & Water Co.'s Resurvey of the Town of San Fernando, as per map recorded in Book 34, pages 65 and 66 of Miscellaneous Records, in the office of the County Recorder of Los Angeles County, and vacated by ordinance of the Board of Supervisors of said County dated August 14, 1911, and filed in the office of said Board. lving between the southwesterly pro-Consideration: \$1.00 in the office of said Board, lying between the southwesterly pro-longation of the northwesterly line of Lot 34, and the south-westerly prolongation of the southeasterly line of Lot 35, Block 105 in said Porter Land & Water Co.'s Resurvey of the Town of San Fernando. Accepted by City of Los Angeles, September 3, 1952 #2832 Copied by Rose, October 16, 1952; compared by Schneider PLATTED ON INDEX MAP NO. BY PLATTED ON CADASTRAL MAP NO.º BY PLATTED ON ASSESSOR'S BOOK NO. 594 BY 12-3-52 CHECKED BY CROSS REFERENCED BY Lacy Recorded in Book 39816 Page 272, Official Records, Sept. 11, 1952 RESOLUTION WHEREAS, Lot 26, Tract No. 14733, recorded in Book 411, Pages 25 and 26, of Maps, Records of Los Angeles County, was offered for dedication for public use for street purposes by said Tract, the dedication to be completed at such time as the Council shall accept the same for public street purposes; and NOW THEREFORE BE IT RESOLVED, that the former action of the City Council in rejecting said offer to dedicate is hereby rescinded and that the City of Los Angeles hereby accepts said Lot 26, Tract No. 14733, as public street to be known as Noble Avenue, and BE IT FURTHER RESOLVED, that the Director of the Bureau of Right of Way and Land of the City of Los Angeles is hereby directed to record a certified copy of this resolution in the office of the County Recorder of Los Angeles County, State of California. I HEREBY CERTIFY that the foregoing resolution was adopted by the Council of the City of Los Angeles at its meeting held August 21, 1952. WALTER C. PETERSON, CITY CLERK By A. M. Morris, Deputy #2532 Copied by Schneider, October 17, 1952; Compared by Rose PLATTED ON INDEX MAP NO. BY PLATTED ON CADASTRAL MAP NO. BY

PLATTED ON ASSESSOR'S BOOK NO. 594 BY CHECKED BY CROSS REFERENCED BY Lacy 11-25-52

92

Recorded in Book 39831 Page 126, Official Records, Sept. 12, 1952 Grantor: Corvan Corporation, a corp. Grantee: <u>City of Los Angeles</u> Nature of Conveyance: Grant Deed Date of Conveyance: June 16, 1952 Consideration: \$1.00 Granted for: Description: All that portion of Lot 629, Tract No. 1000, as per map recorded in Book 19, Pages 1 to 34 of Maps, in th office of the County Recorder of Los Angeles County

Description: All that portion of Lot 629, Tract No. 1000, as per map recorded in Book 19, Pages 1 to 34 of Maps, in the office of the County Recorder of Los Angeles County, bounded and described as follows: Beginning at the southeasterly corner of Lot 45, Tract No. 14905, as per map recorded in Book 407, Pages 23 and 24 of Maps, in the office of said County Recorder; thence westerly along the southerly line of said Lot 45 to the southeasterly corner of Lot 44 in said Tract No. 14905; thence southerly at right angles to the southerly line of said Lot 44 a distance of 23 feet to a line parallel with and distant 23 feet southerly measured at right angles from said last mentioned southerly line; thence westerly along said parallel line a distance of 154 feet to a point of tangency in a curve concave to the southeast, having a radius of 16 feet and being tangent at its point of ending to the westerly line of Lot 43 in said Tract No. 14905; thence southwesterly along said easterly line to a point of tangency in a curve concave to the southeast, having a radius of 15 feet and being tangent at its point of ending to a line parallel with and distant 24 feet southerly, measured at right angles from said southerly lines of Lots 44 and 45; thence northeasterly along said last mentioned curve an arc distance of 23.56 feet to sail last mentioned point of ending in said last mentioned parallel line; thence easterly along said last mentioned parallel line; thence northerly in a direct line 24 feet to the point of beginning. Accepted by City of Los **äng**eles, September 8, 1952 #2902 Copied by Schneider, October 20, 1952; Compared by Rose

PLATTED ON INDEX MAP NO. BY PLATTED ON CADASTRAL MAP NO. BY

PLATTED ON ASSESSOR'S BOOK NO. 284

CHECKED BY

CROSS REFERENCED BY Lacy 11-28-52

BY

Recorded in Book 39831 Page 423, Official Records, Sept. 12, 1952 Grantor: Corvan Corporation, a corp. Grantee: <u>City of Los Angeles</u> Nature of Conveyance: Permanent Easement Date of Conveyance: June 16, 1952 Consideration: \$1.00 Granted for: <u>Public Street Purposes</u> Description: All that portion of Lot 629, Tract No. 1000, as per map recorded in Book 19, Pages 1 to 34 of Maps, in the office of the County Recorder of Los Angeles County, bounded and described as follows: Beginning at the southwesterly corner of Lot 44, Tract No. 14905, as per map recorded in Book 407, Pages 23 and 24 of Maps, in the office of said County Recorder; thence easterly along the southerly line of said Lot 44 a distance of 169 feet to the southeasterly corner of said Lot 44; thence southerly at right angles to said last mentioned course 23 feet to a line parallel with **and** distance 23 feet southerly along said parallel line 154 feet to a point of tangency in a curve concave to the southeast, having a radius of 16 feet and being tan-

concave to the southeast, Maving a radius of 16 feet and being tangent at its point of ending to the westerly line of Lot 43 in said Tract No. 14905; thence southwesterly along said curve to the easter ly line of said Lot 43; thence northerly along said easterly line to the point of beginning. E-122 Accepted by City of Los Angeles, September 8, 1952 #2901 Copied by Schneider, October 21, 1952; Compared by Rose BY PLATTED ON INDEX MAP NO. PLATTED ON CADASTRAL MAP NO. BY 984 BY PLATTED ON ASSESSOR'S BOOK NO. CROSS REFERENCED BY Lacy 11-28-52 CHECKED BY

Recorded in Book 39839 page 244, Official Records, Sept. 15, 1952 **RESOLUTION** 

WHEREAS, Lot 4, Tract No. 15615, recorded in Book 397, pages 13 and 14 of Maps, in the office of the County Recorder of Los Angeles County, was offered for dedication for public use for street purposes by said Tract, the dedication to be completed at such time as the

by said Tract, the dedication to be completed at such time as the City Council shall accept the same for public street purposes; and NOW THEREFORE BE IT RESOLVED, that the former action of the City Council in rejecting said offer to dedicate is hereby rescinded and that the City of Los Angeles hereby accepts said Lot 4 as <u>public street</u>, and BE IT FURTHER RESOLVED, that the Director of the Bureau of Right of Way and Landoff the City of Los Angeles is hereby directed to record a certified copy of this resolution in the office of the County Recorder of Los Angeles County, State of California/ I HEREBY CERTIFY that the foregoing resolution was adopted by the Council of the City of Los Angeles at its meeting held August 29, 1952 August 29, 1952

WALTER C. PETERSON, CITY CLERK ΒY

BY

BY

J. F. Schwartzlose, Deputy #2108 Copied by Rose, October 27, 1952; compared by Schneider

PLATTED ON INDEX MAP NO.

PLATTED ON CADASTRAL MAP NO.

609 PLATTED ON ASSESSOR'S BOOK NO. BŸ

Lacy 11-25-52 CHECKED BY CROSS REFERENCED ΒY

Recorded in Book 39840 page 284, Official Records, Sept. 15, 1952

## RESOLUTION

WHEREAS, Lots 15, 16 and 17, Tract No. 17022, recorded in Book 400, pages 30 and 31 of Maps, Records of Los Angeles County, were offered for dedication for public use for street purposes by said Tract, the dedication to be completed at such time as the Council shall accept the same for public street purposes; and NOW EHEREFORE BE IT RESOLVED, that the former action of the City Council in rejecting said offer to dedicate is hereby rescinded and that the City of Los Angeles hereby accepts said Lots 15, 16 and 17, Tract No. 17022 as public street, to be known as Wyandotte Street; and

BE IT FURTHER RESOLVED, that the director of the Bureau of Right of Way and Land of the City of Los Angeles is hereby directed to record a certified copy of this resolution in the office of the County Recorder of Los Angeles County, State of California. I HEREBY CERTIFY that the foregoing resolution was adopted by the Council of the City of Los Angeles at its mosting hold Angust 27 Council of the City of Los Angeles at its meeting held August 27, 1952. WALTER C. PETERSON, CITY CLERK

By J. F. Schwartzlose, Deputy #3333 Copied by Rose, October 27, 1952; compared by Schneider

PLATTED ON INDEX MAP NO.

PLATTED ON CADASTRAL MAP NO.

630 PLATTED ON ASSESSOR'S BOOK NO.

CHECKED BY CROSS REFERENCED BY Lacy 11-25-52

Recorded in Book 39855 Page 212, Official Records, Sept. 16, 1952 Grantor: City of Santa Monica Grantee: <u>City of Los Angeles</u> Nature of Conveyance: Permanent Easement August 26, 1952 & Sept. 11, 1952(Double Dated) Date of Conveyance: Public Street Purposes SEE: D:82-23 All those portions of the D:93-4 Consideration: \$1.00 Granted forI All those portions of those certain parcels of land in Description:

BY

BY

ΒY

Description: All those portions of those certain parcels of land in the John D. Young 1092.84 Acre Allotment in the Rancho La Ballona, as shown on map of the final partition of said Rancho in Case No. 965 in the District Court of the First Judicial District, State of California for Los Angeles County, described as Parcels 1 and 5 of deed recorded in Book 10791, Fage 220 of Official Records, and in deeds recorded in Book 11244, Page 134, in Book 11989, Page 36 and in Book 12364, Page 223, all of Official Records, in the office of the County Recorder of Los Angeles County, included within a strip of land 84 feet wide lying 42 feet on each side of a center line described as follows: Beginning at a point in the northeasterly prolongation of the center lying 42 feet on each side of a center line described as follows: Beginning at a point in the northeasterly prolongation of the center line of that portion of Ocean Park Avenue, 80 feet wide, extending southwesterly from McHaughlin Avenue, 50 feet wide, distant South 58° 00° 05" West along said northeasterly prolongation 51.77 feet from the northeasterly line of said McLaughlin Avenue, as said center line of Ocean Park Avenue, 80 feet wide, is shown as the southeaster-ly line of Ocean Park Avenue, 40 feet wide, and as said McLaughlin Avenue is shown on map of Tract No. 13371, recorded in Book 272, Page 42 to 44, inclusive, of Maps, in the office of the County Re-corder of said County; thence northeasterly along a curve concave to the Southeast having a radius of 2000 feet and being tangent to said northeasterly prolongation of said center line of Ocean Park Avenue, 80 feet wide, an arc distance of 204.60 feet to a point of tangency in a line bearing North 63° 51' 45" East; thence North 63° 51' 45" East, 121.42 feet to a point of tangency in a curve concave to the Northwest having a radius of 2000 feet and being tangent at its point of ending to a line parallel with and distant 42 feet south-easterly measured at right angles from the northwesterly line of the land described in deed to the City of Santa Monica, recorded in Book 12364, Page 223 of Official Records, in the office of the County Re-corder of said county repeated at right angles from the northwesterly line of the land described in deed to the City of Santa Monica, recorded in Book 12364, Page 223 of Official Records, in the office of the County Re-corder of said County; thence northeasterly along said last mentioned curve an arc distance of 202.27 feet to said point of tangency in said parallel line; thence North 58° 04' 05" East along said parallel line and its northeasterly **pre**longation 1271.36 feet to **the** south-westerly line of Sawtelle Boulevard, 40 feet wide. ALSO, all that portion of said land described as Parcel No. 1 in deed recorded in Book 10791, Page 220 of Official Records, in the office of the County Recorder of said County, bounded and described as follows:

Beginning at the intersection of the southwesterly line of Sawtelle Boulevard, 40 feet wide with the southwasterly line of the above described strip of land, 84 feet wide; thence southwesterly along said southeasterly line 41.17 feet to a point of tangency in a curve concave to the South having a radius of 20 feet and being tangent at its point of ending to a line parallel with and distant 22 feet southwesterly measured at right angles from said southwest-erly line of Sawtelle Boulevard, 40 feet wide; thence easterly along said last mentioned curve an are distance of 30.55 feet to said last mentioned point of tangency in said last mentioned parallel line; thence southeasterly along said parallel line 50 feet; thence northeasterly at right angles to said last mentioned parallel line 22 feet to the southwesterly line of Sawtelle Boulevard, 40 feet wide; thence northwesterly along said southwesterly line of Sawtelle Boulevard 68-20 feet to the point of beginning; ALSO, all that portion of said parcel of land described as Parcel 5 of deed recorded in Book 10791, Page 220 of Official Records, in the office of the County Recorder of said County, bounded and described as follows: Beginning at the intersection of the northeasterly line of Lot 40, Tract No. 14717, as per map recorded in Book 395, Pages 23 and 24 of Maps, in the office of the County Recorder of Los Angeles County with the southeasterly line of the above described strip of land 84 feet wide; thence northeasterly along said last mentioned southeasterly line, the same being a curve concave to the Southeast and having a radius of 1958 feet an arc distance of 72.43 feet to a point of tangency in a curve concave to the East having a radius of 20 feet and being tangent at its point of ending to a line parallel with and distant 50 feet northeasterly measured at right angles from the northeasterly line of said Lot 40; thence southerly along said last mentioned curve 33.57 feet to said point of ending in said parallel line; thence southeasterly along said last mentioned parallel line 100 feet; thence southwesterly at right angles to said last mentioned parallel line 50 feet to the northeasterly line of said Lot 40; thence northwesterly along said northeasterly line of said Lot 40 to the point of beginning. Said conveyance of the above described real property is subject to all easements, conditions and encumbrances of record and subject to e certain lease entered into between the City of Santa Monica as Lessor and Carroll W. C. Lorbeer as Lessee dated July 3, 1947. Other Conditions not copied. Accepted by City of Los Angeles, September 16, 1952 #3628 Copied by Schneider, October 28, 1952; Compared by Rose TATITITI ON TNDEX MAP NO

ALLEN PRI LEN	ON	INDEX MAP NO.		'	DT		
PLATTED	ON	CADASTRAL MAP NO	* •	•	BY		
PLATTED	ON	ASSESSOR'S BOOK	NC.	625	BY		
CHECKED	BY		CROSS	REFERENCED	BY	Lacy	12-2-52

Por. of the above, described third, vacated - Ord. 116,870

96

Recorded in Book 39874 Page 69, Official Records, Sept. 18, 1952 Grantor: Francesco Riggio and Concetta Riggio, h/w Grantee: <u>City of Los Angeles</u> Nature of Conveyance: Grant Deed March 5, 1952 Date of Conveyance: \$10.00 Consideration: Granted for: <u>Public Street Purposes</u> Description: All that pertion of Lot 21, Block 7, Chavez Tract, as per map recorded in Book 5, Page 289 of Miscellaneous Records, in the office of the County Recorder of Los Angeles County, lying easterly of the following des-cribed line: Beginning at a point in the southeaster ly line of said Lot 21, distant southwesterly thereon 54.10 feet from the most easterly corner of said lot: thence portherly, in a from the most easterly corner of said lot; thence northerly, in a direct line, to a point in the northeasterly line of Lot 20 in said Block 7, Chavez Tract, distant 92 feet northwesterly along the north-easterly lines of said Lots 20 and 21 from the most easterly corner of said Lot 21. TO BE USED FOR PUBLIC STREET PURPOSES. Accepted by City of Los Angeles, August 25, 1952 #2052 Copied by Schneider, October 30, 1952; Compared by Rose PLATTED ON INDEX MAP NO. BY PLATTED ON CADASTRAL MAP NO. BY 5 PLATTED ON ASSESSOR'S BOOK NO. BY CROSS REFERENCED BY Lacy 11-28-52 CHECKED BY Recorded in Book 39874 Page 112, Official Records, Sept. 18, 1952 Grantor: Lucile Watson Shipman, a widow Grantee: <u>City of Los Angeles</u> Nature of Conveyance: Grant Deed Date of Conveyance: **June** 6, 1952 Consideration: \$10.00 Granted for: The South 60 feet of Lot 37 of Hollywood Park Place, as per map recorded in Book 7, Page 62, of Maps, in the office of the County Recorder of Los Angeles County Description: Accepted by City of Los Angeles, September 16, 1952 #2049 Copied by Schneider, October 30, 1952; Compared by Rose #2049 PLATTED ON INDEX MAP NO. BY PLATTED ON CADASTRAL MAP NO. BY 900 PLATTED ON ASSESSOR'S BOOK NO. BY CHECKED BY CROSS REFERENCED BY Lacy 12-1-52

Recorded in Book 39885 page 105, Official Records, Sept. 19, 1952 Grantor: Los Angeles City High School District Grantee: <u>City of Los Angeles</u> Nature of Conveyance: Easement Date of Conveyance: June 27, 1952 Consideration: Granted for: Public Street Purposes Description: An easement and right of way for public street purposes in, over, along, upon and across all that parcel of land, situate and lying in the City of Los Angeles, County of Los Ingeles, State of California, described as follows, to-wit: Lots Lots 2,3, 4, 5, 6, 7, and 8, of Tract No. 15333, as per map recorded in Book 391, pages 25 and 26 of Maps, in the office of the County Recorder of Los Angeles County. Accepted by City of Los Angeles, September 16, 1952 #2121 Copied by Rose, October 30, 1952; compared by Schneider PLATTED ON INDEX MAP NO. BY PLATTED ON CADASTRAL MAP NO. BY 284 PLATTED ON ASSESSOR'S BOOK NO. ΒY 1 Lacy 11-25-52 CROSS REFERENCED BY CHECKED BY Recorded in Book 39885 page 86, Official Records, Sept. 19, 1952 Grantor: Los Angeles City School District City of Los Angeles Grantee: Nature of Conveyance: Easement Date of Conveyance: June 27, 1952 Consideration: Public Street Purposes Granted for: An Easement and right of way for Public Street pur-Description: poses in, over, along, upon and across all that parcel of land situate and lying in the City of Los Angeles, County of Los Angeles, State of California, described as follows, to-wit: The East 334 feet of Lot 6, Tract No. 15305, as per map recorded in Book 338, pages 40 and 41 of Maps, in the office of the County Recorder of Los Angeles County. Recorder of Los Angeles County. Accepted by City of Los Angeles, September 16, 1952 #2122 Copied by Rose, October 30, 1952; compared by Schneider PLATTED ON INDEX MAP NO. BY PLATTED ON CADASTRAL MAP NO. BY PLATTED ON ASSESSOR'S BOOK NO. ΒY CHECKED BY CROSS REFERENCED BY Lacy 11-25-52

97

98

Description:

Recorded in Book 39921 Page 259, Official Records, Sept. 24, 1952 Grantor: Mitchell G. Kovaleski and Faith A. Kovaleski, who acquired title as F. Angeline Rookus, h/w, and Ray Spencer and

Helen M. Spencer, h/w (F.M. 2002 City of Los Angeles Conveyance: Permanent Easement (F.M. 20046-2) Grantee: See also Pages Nature of Conveyance: 32 A 101 to 114 Date of Conveyance: May 1, 1952 2A, Consideration: \$1.00

Public Street Purposes Granted for:

All that portion of Lot 1, Replat of a portion of the property of The Lankershim Ranch Land and Water Co. as per map recorded in Book 66, Pages 83, 84, and 85

as per map recorded in Book 66, Pages 83, 84, and 85 of Miscellaneous Records, in the office of the County Recorder of Los Angeles County, included within a strip of land 30 feet wide, lying 15 feet on each side of the follow-ing described center line: Beginning at the westerly terminus of that certain course in the center line of Multiview Drive, 30 feet wide, shown on map of Tract No. 11380, recorded in Book 215, Pages 8 to 11, inclusive, of Maps, in the office of said County Becorder, as having a length of 79.86 feet and a bearing of North 77<u>22</u> 03" East: thence southwesterly along a tangent curve having a radius of 8 to 11, inclusive, of Maps, in the office of said County Becorder, as having a length of 79.86 feet and a bearing of North 77\_22\* 03" East; thence southwesterly along a tangent curve having a radius of 80 feet and being concave to the southeast an arc distance of 98.05 feet to a point of tangency in a line bearing South 7° 08\* 50" West; thence South 7° 08\* 50" West 56.43 feet; thence southwesterly along a tangent curve having a radius of 75.18 feet and being concave to the northwest an arc distance of 97.39 feet to a point of tangency in a line bearing South 81° 22\* 10" West; thence southwesterly along a tangent curve having a radius of 61.39 feet and being con-cave to the southeast an arc distance of 86.62 feet to a point of tangency in a line bearing South 0° 31\* 46" West; thence South 0° 31\* 46" West 86.97 feet; thence southwesterly along a tangent curve having a radius of 138.50 feet and being concave to the northwest an arc distance of 118.34 feet to a point of tangency in a line bearing South 49° 29\* 11" West; thence South 49° 29\* 11" West 24.36 feet; thence westerly along a tangent curve having a radius of 75 feet and being concave to the North an arc distance of 86.47 feet to a point of tangency in a line bearing North 64° 27\* 30" West; thence North 64° 27\* 30" West 108.28 feet; thence northwesterly along a tangent curve having a radius of 95 feet and being concave to the northeast an arc distance of 38.32 feet to a point of tangency in a line bear-ing North 41° 20\* 41" West; thence North 41° 20\* 41" West 42.92 feet thence northwesterly along a tangent curve having a radius of 75 feet and being concave to the southwest an arc distance of 67.63 feet to a point of tangency in a line bearing South 86° 59\* 10" West; thence thence northwesterly along a tangent curve having a radius of 75 feet and being concave to the southwest an arc distance of 80.36 feet to a point of tangency in a line bearing South 86° 59\* 10" West; 51.70 feet; thence northwesterly along a tangent curve having a radius of 80 feet and thence northwesterly along a tangent curve having a radius of 80 feet and being concave to the northeast an arc distance of 89.36 feet to a point of tangency in a line bearing North 29° 00° 50" West; thence North 29° 00° 50" West 142.62 feet; thence southwesterly along a tangent curve having a radius of 58 feet and being concave to the southeast an arc distance of 212.58 feet to a point of tangency in a line bearing South 59° 00° 50" East; thence South 59° 00° 50" East 48.30 feet; thence southeasterly along a tangent curve having a radius of 108.42 feet and being concave to the southwest an arc dis-tance of 98.51 feet to a point of tangency in a line bearing South 6° 57° 15" East; thence South 6° 57° 15" East 60.92 feet; thence southeasterly along a tangent curve having a radius of 75 feet and being concave to the northeast an arc distance of 74.61 feet to a point of tangency in a line bearing South 63° 57° 15" East; thence South 63° 57° 15" East 37.91 feet; thence Southeasterly along a tan-gent curve having a radius of 75 feet and being concave to the south-west an arc distance of 66.80 feet to a point of tangency in a line bearing South 12° 55° 25" East; thence South 12° 55° 25" East 43.30 feet; thence southeasterly along a tangent curve having a radius of feet; thence southeasterly along a tangent curve having a radius of 86.46 feet and being concave to the northeast an arc distance of 97.24 feet to a point of tangency in a line bearing South 77° 21' 36" East; thence south 77° 21' 36" East 53.64 feet; thence southeasterly along a tangent curve having a radius of 68.89 feet and being concave

to the southwest an arc distance of 72.48 feet to a point of tan-gency in a line bearing South  $17^{\circ}$  04\* 53" East; thence South  $17^{\circ}$  04\* 53" East 52.03 feet; thence southeasterly along a tangent curve having a radius of 81.23 feet and being concave to the northeast an arc distance of 108.47 feet to a point of tangency in a line bear-ing North 86° 24\* 41" East; thence North 86° 24\* 41" East 62.54 feet; thence easterly along a tangent curve having a radius of reet; thence easterly along a tangent curve having a radius of 386.53 feet and being concave to the South an arc distance of 59.88 feet to a point of tangency in a line bearing South 84° 42° 45" East East 45.12 feet; thence northeasterly along a tangent curve having a radius of 70 feet and being concave to the northwest an arc dis-tance of 64.62 feet to a point of tangency in a line bearing North 42° 23° 45" East; thence North 42° 23° 45" East 106.15 feet; thence southeasterly along a tangent curve having a radius of 60 feet and being concave to the southwest an arc distance of 193.35 feet to a point of tangency in a line bearing South 47° 01° 55" West; thence feet; thence southwesterly along a tangent curve having a radius of 305.32 feet and being concave to the northwest an arc distance of 305.32 feet and being concave to the northwest an arc distance of 64.83 feet to a point of tangency in a line bearing South 59° 11° 55" West; thence South 59° 11° 55" West 30.05 feet; thence south-westerly along a tangent curve having a radius of 90 feet and being concave to the northwest an arc distance of 52.99 feet to a point of tangency in a line bearing North 87° 04° 10" West; thence North 87° 04° 10° West 31.68 feet; thence southwesterly along a tangent curve having a radius of 60 feet and being concave to the southeast an arc distance of 57.98 feet to a point of tangency in a line bearing South 37° 33° 35" West; thence South 37° 33° 35" West 30.16 feet: thence southwesterly along a tangent curve having a radius of an arc distance of 57.98 feet to a point of tangency in a line bearing South 37° 33' 35" West; thence South 37° 33' 35" West 30.16 feet; thence southwesterly along a tangent curve having a radius of 193.57 feet and being concave to the northwest an arc distance of 168.49 feet to a point of tangency in a line bearing South 87° 25' 55" West; thence South 87° 25' 55" West 37.77 feet; thence south-westerly along a tangent curve having a radius of 129.19 feet and being concave to the southeast an arc distance of 68.36 feet to a point of tangency in a line bearing South 57° 06' 55" West; thence 7684; thence southWesterly along a tangent curve having a radius of 60 feet and being concave to the northwest, an arc distance of 111.98 feet to a point of tangency in a line bearing North 15° 57' 15" West; thence North 15° 57' 15" West 30.00 feet; thence north-westerly along a tangent curve, concave to the southwest, having a radius of 81.07 feet, an arc distance of 56.50 feet to a point of tangency in a line bearing North 55° 53' 05" West; thence North 55° 53' 05" West 86.52 feet; thence westerly, southerly and easterly along a tangent curve concave to the East and having a radius of 60 feet, an arc distance of 227.81 feet to a point of tangency in a line bearing North 86° 34' 05" East; thence North 86° 34' 05" East 31.49 feet; thence southeasterly along a tangent curve concave to the southwest and having a radius of 65.00 feet, an arc distance d 82.87 feet to a point of tangency in a line bearing South 20° 23' 15" East; thence find tangency in a line bearing South 20° 23' 15" East; thence find tangency in a line bearing South 20° 23' 15" East; thence find tangency in a line bearing South 40° 26' 49" East; thence South 40° 26' 49" East 34.59 feet; thence easterly along a tangent curve concave to the North and having a radius of 65.00 feet, an arc distance of 99.30 feet to a point of tangency in 49" East; thence South 40° 26° 49" East 34.59 feet; thence easterly along a tangent curve concave to the North and having a radius of 65.00 feet, an arc distance of 99.30 feet to a point of tangency in a line bearing North 52° 01° 05" East; thence North 52° 01° 05" East 32.74 feet; thence easterly along a tangent curve concave to the South and having a radius of 91.81 feet, an arc distance of 81.44 feet to a point of tangency in a line bearing South 77° 09° 25" East; thence South 77° 09° 25" East 59.89 feet; thence easterly along a tangent curve, concave to the North, and having a radius of 200.71 feet, an arc distance of 49.74 feet to a point of tangency in a line bearing North 88° 38° 35" East; thence North 88° 38° 35" East 30.00 feet; thence northeasterly along a tangent curve concave to the northwest and having a radius of 125.27 feet, an arc distance of 49.35 feet to a point of tangency in a line bearing North 66° 04° 15" East; thence North 66° 04° 15" East 30.40 feet; thence south-easterly along a tangent curve concave to the southwest and having easterly along a tangent curve concave to the southwest and having a radius of 65.00 feet, an arc distance of 113.56 feet to a point

E-122

100

of tangency in a line bearing South 13° 49' 35" East; thence South 13° 49' 35" East 48.55 feet; thence southeasterly along a tangent curve concave to the northeast and having a radius of 115.48 feet, an arc distance of 51.40 feet to a point of tangency in a line bearing South 39° 19' 35" East 48.64 feet; thence southeasterly along a tangent curve concave to the southwest and having a radius of 265.65 feet, an arc distance of 58.65 feet to a point of tangency in a line bearing South 26° 40' 35" East 51.64 feet; thence southeasterly along a tangent curve concave to the northeast and having a radius of 67.19 feet, an arc distance of 60.40 feet to a point of tangency in a line bearing South 78° 10' 55" East 44.57 feet; thence easterly along a tangent curve concave to the northeast and having a radius of 67.19 feet, an arc distance of 60.40 feet to a point of tangency in a line bearing South 78° 10' 55" East; thence South 78° 10' 55" East 44.57 feet; thence easterly along a tangent curve concave to the North and having a radius of 20' 45" East 29.03 feet; thence southeasterly along a tangent curve concave to the southeast and having a radius of 58.43 feet, an arc distance of .61.71 feet to a point of tangency in a line bearing South 30° 08' 35" East; thence South 33° 08' 35" East; thence southeasterly along a tangent curve concave to the southeast and having a radius of 62.06 feet, an arc distance of 79.52 feet; thence southwesterly along a tangent curve concave to the southeast and having a radius of 116.48 feet, an arc distance of 51.39 feet to a point of tangency in a line bearing South 14° 59' 45" west; thence South 14° 59' 45" west; thence South 14° 59' 45" west; thence southeasterly along a tangent curve concave to the southeast and having a radius of 22.52 feet, an arc distance of 30.69 feet to a point of tangency in a line bearing South 14° 59' 45" west; thence South 6° 28' 55" west; thence southeasterly along a tangent curve concave to the southeast rely along a tangent or we concave to the southeasterly a of tangency in a line bearing South 13° 49' 35" East; thence South 13° 49' 35" East 48.55 feet; thence southeasterly along a tangent westerly along a tangent curve south 90° 17° 09° west 4.09 leet; the westerly along a tangent curve concave to the North and having a radius of 45.75 feet, an arc distance of 76.02 feet to a point of tangency in the curved northeasterly line of Mulholland Drive, 100 feet wide, as granted and dedicated by deed recorded in Book 3911, Page 34 of Official Records in the office of said County Recorder; 100 thence southeasterly along said curved northeasterly line, an arc distance of 117.50 feet; thence northeasterly along a tangent curve concave to the East and having a radius of 40 feet, an arc distance of 45.11 feet to a point of tangency in a line bearing North 58° 17° 05" East; thence North 58° 17° 05" East 24.32 feet; thence northeast erly along a tangent curve concave to the northwest and having a radius of 133.57 feet, an arc distance of 120.76 feet to a point of tangency in a line bearing North 6° 28' 55" East; thence North 83° 31' 05" West 15 feet to the point of beginning. By the execution of the within deed the grantor herein grants the above easement only insofar as grantor's feet title is included in said easement, it be insofar as grantor's feet title is included in said easement, it being understood however, that the grantor consents to the establish-ment of the public street easement as it is above described in its entirety and hereby subordinates to said easement any private rights of ingress, egress and/or public utilities that grantor may own or enjoy therein. Accepted by City of Los Angeles, September 18, 1952 #3708 Copied by Schneider, November 3, 1952; Compared by Rose PLATTED ON INDEX MAP NO. BY

Lacy 11-25-52

PLATTED ON CADASTRAL MAP NO.BYPLATTED ON ASSESSOR®S BOOK NO.548CHECKED BYCROSS REFERENCED BY

Recorded in Book 39921 Page 273, Official Records, Sept. 24, 1952 Grantor: Newell T. Reynolds, a married man, & Mrs. Bella Reynolds, his wife Grantee: <u>City of Los Angeles</u> Nature of Conveyance: Permanent Easement (F.M. 20046-2) Date of Conveyance: May 11, 1952 · LA Consideration: \$1.00 Granted for: <u>Public Street Purposes</u> Description: Same as Document No. 3708 recorded in Book 39921 Page 259, Official Records, September 24, 1952; Copied on Page 98. Accepted by City of Los Angeles, September 18, 1952 #3709 Copied by Schneider, November 3, 1952; Compared by Rose PLATTED ON INDEX MAP NO. BY PLATTED ON CADASTRAL MAP NO. BY 548.2 PLATTED ON ASSESSOR'S BOOK NO. BY CHECKED BY CROSS REFERENCED BY Lacy 11-25-52 Recorded in Book 39921 Page 283, Official Records, Sept. 24, 1952 Grantor: Warren C. Gill, a single man Grantee: <u>City of Los Angelæ</u> Nature of Conveyance: Permanent Easement 5 A Date of Conveyance: May 1, 1952 (F.M. 20046-2) Consideration: \$1.00 Granted for: Public Street Purposes Same as Document No. 3708 recorded in Book 39921 Page 259, Official Records, September 24, 1952; Copied on Page 98. Description: Accepted by City of Los Angeles, September 18, 1952 #3710 Copied by Schneider, November 3, 1952; Compared by Rose PLATTED ON INDEX MAP NO. BY PLATTED ON CADASTRAL MAP NO. BY 548/2 PLATTED ON ASSESSOR'S BOOK NO. BY CROSS REFERENCED BY Lacy 11-25-52 CHECKED BY Recorded in Book 39921 Page 290, Official Records, Sept. 24, 1952 Grantor: Joseph Vogel, and Sadie Vogel, h/w Grantee: <u>City of Los Angeles</u> Nature of Conveyance: Permanent Easement 6 6 Å Date of Conveyance: May 20, 1952 (F.M. 20046-2) Consideration: \$1.00 Public Street Purposes Granted for: Same as Document No. 3708 recorded in Book 39921 Description: Page 259, Official Records, September 24, 1952; Copied on Page 98. Accepted by City of Los Angeles, September 18, 1952 #3711 Copied by Schneider, November 3, 1952; Compared by Rose PLATTED ON INDEX MAP NO. BY PLATTED ON CADASTRAL MAP NO. BY 548/2 PLATTED ON ASSESSOR'S BOOK NO. BY CHECKED BY CROSS REFERENCED BY Lacy 11-25-52 E-122

102 Recorded in Book 39921 Page 298, Official Records, Sept. 24, 1952 Grantor: David Hilberman and Libbie Hilberman, h/w Grantee: <u>City of Los Angeles</u> Nature of Conveyance: Permanent Easement Date of Conveyance: May 27, 1952 Consideration: \$1.00 (F.M. 20046-2) Granted for: <u>Public Street Purposes</u> (F.M. 20046-2) Description: Same as Document No. 3708 recorded in Book 39921 Page 259, Official Records, September 24, 1952; Copied on Page 98. Accepted by City of Los Angeles, September 18, 1952 #3712 Copied by Schneider, November 5, 1952; Compared by Rose PLATTED ON INDEX MAP NO. BY PLATTED ON CADASTRAL MAP NO. BY 548/2 PLATTED ON ASSESSOR'S BOOK NO. BY CHECKED BY CROSS REFERENCED BY Lacy 11-25-52 Recorded in Book 39921 Page 305, Official Records, Sept. 24, 1952 Grantor: Quentin Watts and Ruth Watts, h/w Grantee: <u>City of Los Angeles</u> Nature of Conveyance:: Permanent Easement Date of Conveyance: May 1, 1952 (F.M. 20046-2) Consideration: \$1.00 Public Street Purposes Same as Document No. 3708 recorded in Book 39921 Page 259, Official Records, September 24, 1952; Copied on Granted for: Description: Page 98. Accepted by City of Los Angeles, September 18, 1952 #3713 Copied by Schneider, November 5, 1952; Compared by Rose PLATTED ON INDEX MAP NO. RY PLATTED ON CADASTRAL MAP NO. BY PLATTED ON ASSESSOR'S BOOK NO. 548 BY CHECKED BY CROSS REFERENCED BY Lacy 11-25-52 Recorded in Book 39921 Page 313, Official Records, Sept. 24, 1952 Grantor: Hilda T. Cady, an unmarried woman City of Los Angeles Grantee: Nature of Conveyance: Permanent Easement Date of Conveyance: May 14, 1952 (F.M. 20046-2) Consideration: \$1.00 Granted for: Public Street Purposes Same as Document No. 3708 recorded in Book 39921 Page Description: 259, Official Records, September 24, 1952; Copied on Page 98. Accepted by City of Los Angeles, September 18, 1952 Copied by Schneider, November 5, 1952; Compared by Rose #3714 PLATTED ON INDEX MAP NO. BY PLATTED ON CADASTRAL MAP NO. BY PLATTED ON ASSESSOR'S BOOK NO. 548 BY CHECKED BY CROSS REFERENCED BY Lacy 11-25-52

Recorded in Book 39921 Page 320, Official Records, Sept. 24, 1952 Grantor: Norman Parker, and Mary M. Parker, h/w Grantee: <u>City of Los Angeles</u> Nature of Conveyance: Permanent Easement Date of Conveyance: May 17, 1952 || A (F.M. 20046-2) Consideration: \$1.00 Public Street Purposes Granted for: Description: Same as Document No. 3708 recorded in Book 39921 Page 259, Official Records, September 24, 1952; Copied on Page 98. Accepted by City of Los Angeles, September 18, 1952 #3715 Copied by Schneider, November 6, 1952; Compared by Rose #3715 PLATTED ON INDEX MAP NO. BY PLATTED ON CADASTRAL MAP NO. BY 548 PLATTED ON ASSESSOR'S BOOK NO. BÝ CHECKED BY CROSS REFERENCED BY Lacy 11-25-52 Recorded in Book 39921 Page 327, Official Records, Sept. 24, 1952 Grantor: Alexander Greenberg, a married man, and Eloise Lott Greenberg, his wife Grantee: <u>City of Lós Angeles</u> Nature of Conveyance: Permanent Easement (F.M. 20046-2) Date of Conveyance: May 29, 1952 IZA Consideration: \$1.00 Granted for: <u>Public Street Purposes</u> Description: Same as Document No. 3708 recorded in Book 39921 Page 259, Official Records, September 24, 1952; Copied on Page 98. Accepted by City of Los Angeles, September 18, 1952 #3716 Copied by Schneider, November 6, 1952; Compared by Rose PLATTED ON INDEX MAP NO. BY PLATTED ON CADASTRAL MAP NO. BY PLATTED ON ASSESSOR'S BOOK NO. 548 BY CHECKED BY CROSS REFERENCED BY Lacy 11-25-52 Recorded in Book 39921 Page 334, Official Records, Sept. 24, 1952 Grantor: Eunice Jourdan, a married woman, as her sole and separate property Grantee: <u>City of Los Angeles</u> Nature of Conveyance: Permanent Easement 13A . Date of Conveyance: May 1, 1952 (F.M. 20046-2) Consideration: \$1.00 Granted for: <u>Public Street Purposes</u> Same as Document No. 3708 recorded in Book 39921 Page Description: 259, Official Records, September 24, 1952; Copied on Page 98. Accepted by City of Los Angeles, September 18, 1952 #3717 Copied by Schneider, November 6, 1952; Compared by Rose PLATTED ON INDEX MAP NO. BY PLATTED ON CADASTRAL MAP NO. BY PLATTED ON ASSESSOR'S BOOK NO. 548 BY CHECKED BY CROSS REFERENCED BY Lasy 11-25-52 E-122

104 Recorded in Book 39921 Page 341, Official Records, Sept. 24, 1952 Grantor: Maurice Kallis and Dorothy Kallis, h/w Grantee: <u>City of Los Angeles</u> Nature of Conveyance: Permanent Easement (F.M. 20046-2) Date of Conveyance: May 1, 1952 Consideration: \$1.00 Public Street Purposes Same as Document No. 3708 recorded in Book 39921 Page 259, Official Records, September 24, 1952; Copied on Page 98. Granted for: Description: Accepted by City of Los Angeles, September 18, 1952 #3718 Copied by Schneider, November 6, 1952; Compared by Rose PLATTED ON INDEX MAP NO. BY PLATTED ON CADASTRAL MAP NO. BY 540 PLATIED ON ASSESSOR'S BOOK NO. BY Lacy 11-25-52 CHECKED BY CROSS REFERENCED BY Recorded in Book 39921 Page 348, Official Records, Sept. 24, 1952 Grantor: Millard Kaufman and Lorraine P. Kaufman, h/w Grantee: <u>City of Los Angeles</u> Nature of Conveyance: Permanent Easement Date of Conveyance: May 1, 1952 (F.M. 200 (F.M. 20046-2) 1(1 Consideration: \$1.00 Public Street Purposes Granted for: Same as Document No. 3708 recorded in Book 39921 Page 259, Official Records, September 24, 1952; Copied on Description: Page 98. Accepted by City of Los Angeles, September 18, 1952 Copied by Schneider, Novémber 6, 1952; Compared by Rose #3719 PLATTED ON INDEX MAP NO. BY PLATTED ON CADASTRAL MAP NO. BY 548 PLATTED ON ASSESSOR'S BOOK NO. BY CROSS REFERENCED BY Lacy 11-25-52 CHECKED BY Recorded in Book 39921 Page 355, Official Records, Sept. 24, 1952 Grantor: Joseph Doar Smith and Paula Walling Smith, h/w Grantee: <u>City of Los Angeles</u> Nature of Conveyance: Permanent Easement 1-17 Date of Conveyance: May 13, 1952 (F.M. 20046-2) Consideration: \$1.00 Public Street Purposes Granted for: Same as Document No. 3708 recorded in Book 39921 Page Description: 259, Official Records, September 24, 1952; Copied on Page 98. Accepted by City of Los Angeles, September 18, 1952 #3720 Copied by Schneider, November 6, 1952; Compared by Rose PLATTED ON INDEX MAP NO. BY PLATTED ON CADASTRAL MAP NO. BY PLATTED ON ASSESSOR'S BOOK NO. 548 BY CHECKED BY Lacy 11-25-52 CROSS REFERENCED BY

Recorded in Book 39921 Page 362, Official Records, Sept. 24, 1952 Grantor: Oser Eimer and Sabine Eimer, h/w Grantee: <u>City of Los Angeles</u> Nature of Conveyance: Permanent Easement Date of Conveyance: May 1, 1952 121 (F.M. 20046-2) Consideration: \$1.00 Public Street Purposes Same as Document No. 3708 recorded in Book 39921 Granted for: Description: Page 259, Official Records, September 24, 1952; Copied on Page 98. Accepted by City of Los Angeles, September 18, 1952 #3721 Copied by Schneider, November 6, 1952; Compared by Rose PLATTED ON INDEX MAP NO. BY PLATTED ON CADASTRAL MAP NO. BY 548 PLATTED ON ASSESSOR'S BOOK NO. BY J CROSS REFERENCED BY Lacy 11-25-52 CHECKED BY Recorded in Book 39921 Page 369, Official Records, Sept. 24, 1952 Grantor: Charles Martin Jones and Dorothy W. Jones, h/w Grantee: <u>City of Los Angeles</u> Nature of Conveyance: Permanent Easement Date of Conveyance: May 1, 1952 \$1.00 Consideration: (F.M. 20046-2) Public Street Purposes Granted for: Same as Document No. 3708 recorded in Book 39921 Page 259, Official Records, September 24, 1952; Copied on Page 98. Description: Accepted by City of Los Angeles, September 18, 1952 #3722 Copied by Schneider, November 6, 1952; Compared by Rose PLATTED ON INDEX MAP NO. BY PLATTED ON CADASTRAL MAP NO. BY PLATTED ON ASSESSOR'S BOOK NO. 54은 BY 1 CHECKED BY CROSS REFERENCED BY Lacy 11-25-52 Recorded in Book 39921 Page 376, Official Records, Sept. 24, 1952 Grantor: Daniel Weiss and Shirley Ann Weiss, h/w Grantee: <u>City of Los Angeles</u> Nature of Conveyance: Permanent Easement 20A May 1, 1952 Date of Conveyance: (F.M. 20046-2) \$1.00 Consideration: Granted for: Public Street Purposes Same as Document No. 3708 recorded in Book 39921 Page 259, Official Records, September 24, 1952; Copied on Page 98. Description: Accepted by City of Los Angeles, September 18, 1952 #3723 Copied by Schneider, November 6, 1952; Compared by Rose BY PLATTED ON INDEX MAP NO. PLATTED ON CADASTRAL MAP NO. BY PLATTED ON ASSESSOR'S BOOK NO. 548 BY 1 CHECKED BY CROSS REFERENCED BY Lacy 11-25-52

105

106 Recorded in Book 39921 Page 383, Official Records, Sept. 24, 1952 Grantor: Donald E. Pinder, and Lucia R. Pinder, h/w Grantee: <u>City of Los Angeles</u> Nature of Conveyance: Permanent Easement 214 Date of Conveyance: May 1, 1952 (F.M. 20046-2) Consideration: \$1.00 Granted for: <u>Public Street Purposes</u> Description: Same as Document No. 3708 recorded in Book 39921 Page 259, Official Records, September 24, 1952; Copied on Page 98. Accepted by City of Los Angeles, September 18, 1952 #3724 Copied by Schneider, November 6, 1952; Compared by Rose PLATTED ON INDEX MAP NO. BY PLATTED ON CADASTRAL MAP NO. BY 548 PLATTED ON ASSESSOR'S BOOK NO. BY CROSS REFERENCED BY Lacy 11-25-52 CHECKED BY Recorded in Book 39921 Page 395, Official Records, Sept. 24, 1952 Grantor: L. S. Woodruff and Anne Woodruff, h/w Grantee: <u>City of Los Angeles</u> Nature of Conveyance: Permanent Easement Date of Conveyance: May 1, 1952 (F.M. 20046-2) Consideration: \$1.00 Public Street Purposes Granted for: Same as Document No. 3708 recorded in Book 39921 Page 259, Official Records, September 24, 1952; Copied on Page 98. Description: Accepted by City of Los Angeles, September 18, 1952 #3725 Copied by Schneider, November 6, 1952; Compared by Rose PLATTED ON INDEX MAP NO. BY PLATTED ON CADASTRAL MAP NO. BY 548 PLATTED ON ASSESSOR'S BOOK NO. BY 1 CHECKED BY CROSS REFERENCED BY Lacy 11-25-52 Recorded in Book 39922 Page 10, Official Records, Sept. 24, 1952 Grantor: Francis Rene Richie and Bertha P. Richie, h/w Grantee: <u>City of Los Angeles</u> Nature of Conveyance: Permanent Easement 2.3A Date of Conveyance: May 1, 1952 (F.M. 20046-2) Consideration: \$1.00 Public Street Purposes Granted for: Same as Document No. 3708 recorded in Book 39921 Page Description: 259, Official Records, September 24, 1952; Copied on Page 98. Accepted by City of Los Angeles, September 18, 1952 #3726 Copied by Schneider, November 6, 1952; Compared by Rose PLATTED ON INDEX MAP NO. BY PLATTED ON CADASTRAL MAP NO. BY PLATTED ON ASSESSOR'S BOOK NO. 548 BY 1 CHECKED BY CROSS REFERENCED BY Lacy 11-25-52

Recorded in Book 39922 Page 25, Official Records, Sept. 24, 1952 Grantor: Morton H. Appleton and Shirley Appleton, h/w Grantee: Grantee: <u>City of Los Angeles</u> Nature of Conveyance: Permanent Easement 24A Date of Conveyance: May 1, 1952 (F.M. 20046-2) Consideration: \$1.00 Public Street Purposes Granted for: Same as Document No. 3708 recorded in Book 39921 Page Description: 259, Official Records, September 24, 1952; Copied on Page 98. Accepted by City of Los Angeles, September 18, 1952 #3727 Copied by Schneider, November 6, 1952; Compared by Rose PLATTED ON INDEX MAP NO. BY PLATTED ON CADASTRAL MAP NO. BY PLATTED ON ASSESSOR'S BOOK NO. 548 BY J CROSS REFERENCED BY Lzcy 11-28-52 CHECKED BY Recorded in Book 39922 Page 39, Official Records, Sept. 24, 1952 Grantor: Edward Huebsch, a married man, as his separate property Grantee: <u>City of Los Angeles</u>, Nature of Conveyance: Permanent Easement Date of Conveyance: May 7, 1952 254 \$1.00 (F.M. 20046-2) Consideration: Granted for: <u>Public Street Purposes</u> Description: Same as Document No. 3708 recorded in Book 39921 Page 259, Official Records, September 24, 1952; Copied on Page 98. Accepted by City of Los Angeles, September 18, 1952 #3728 Copied by Schneider, November 6, 1952; Compared by Rose PLATTED ON INDEX MAP NO. BY PLATTED ON CADASTRAL MAP NO. BY PLATTED ON ASSESSOR'S BOOK NO. 548 BY 1 CHECKED BY CROSS REFERENCED BY Lacy 11-28-52 Recorded in Book 39922 Page 48, Official Records, Sept. 24, 1952 Grantor: William Watson and Virginia Watson, his wife Grantee: <u>City of Los Angeles</u> Nature of Conveyance: Permanent Easement 26A Date of Conveyance: May 1, 1952 (F.M. 20046-2) \$1.00 Consideration: Granted for: <u>Public Street Purposes</u> Same as Document No. 3708 recorded in Book 39921 Page Description: 259, Official Records, September 24, 1952; Copied on Page 98. Accepted by City of Los Angeles, September 18, 1952 #3729 Copied by Schneider, November 6, 1952; Compared by Rose PLATTED ON INDEX MAP NO. BY PLATTED ON CADASTRAL MAP NO. BY PLATTED ON ASSESSOR'S BOOK NO. 548 BY 1 CHECKED BY CROSS REFERENCED BY Lacy 11-28-52

107

108 Recorded in Book 39922 Page 55, Official Records, Sept. 24, 1952 Grantor: Clement Kenneth Adams and Cecelia A. Adams, h/w Grantee: <u>City of Los Angeles</u> Nature of Conveyance: Permanent Easement Date of Conveyance: May 1, 1952 Canadamation: #1 00 (F.M. 20046-2) 17 P Consideration: \$1.00 Granted for: <u>Public Street Purposes</u> Description: Same as Document No. 3708 recorded in Book 39921 Page 259, Official Records, September 24, 1952; Copied on Page 98. Accepted by City of Los Angeles, September 18, 1952 #3730 Copied by Schneider, November 6, 1952; Compared by Rose PLATTED ON INDEX MAP NO. BY PLATTED ON CADASTRAL MAP NO. BY PLATTED ON ASSESSOR'S BOOK NO. BY CHECKED BY CROSS REFERENCED BY Lacy 11-28-52 Recorded in Book 39922 Page 62, Official Records, Sept. 24, 1952 Grantor: Gordon W. Graff and Beverly Culver Graff, h/w Grantee: <u>City of Los Angeles</u> Nature of Conveyance: Permanent Easement (F.M. 20046-1)28A Date of Conveyance: May 1, 1952 Consideration: \$1.00 Public Street Purposes Same as Document No. 3708 recorded in Book 39921 Page 259, Official Records, September 24, 1952; Copied on Granted for: Description: Page 98. Accepted by City of Los Angeles, September 18, 1952 #3731 Copied by Schneider, November 6, 1952; Compared by Rose PLATTED ON INDEX MAP NO. BY PLATTED ON CADASTRAL MAP NO. BY 5<u>48</u> PLATTED ON ASSESSOR'S BOOK NO. BY 1 CHECKED BY CROSS REFERENCED BY Lacy 11-28-52 Recorded in Book 39922 Page 69, Official Records, Sept. 24, 1952 Grantor: Paul R. Ferguson and Joan B. Ferguson, h/w Grantee: <u>City of Los Angeles</u> Nature of Conveyance: Permanent Easement (F.M. 20046-1) 2.9 \* Date of Conveyance: May 9, 1952 Consideration: \$1.00 Granted for: Public Street Purposes Same as Document No. 3708 recorded in Book 39921 Page Description: 259, Official Records, September 24, 1952; Copied on Page 98. Accepted by City of Los Angeles, September 18, 1952 #3732 Copied by Schneider, November 6, 1952; Compared by Rose PLATTED ON INDEX MAP NO. BY PLATTED ON CADASTRAL MAP ND. BY PLATTED ON ASSESSOR'S BOOK NO. 548 BY 1 CHECKED BY CROSS REFERENCED BY Lacy 11-28-52

Recorded in Book 39922 Page 76, Official Records, Sept. 24, 1952 Grantor: Robert H. Rodgers and Harriet E. Rodgers, h/w Grantee: <u>Gity of Los Angeles</u> Nature of Conveyance: Permanent Easement 30 1 Date of Conveyance: May 1, 1952 (F.M. 20046-1) Consideration: \$1.00 Public Street Purposes Same as Document No. 3708 recorded in Book 39921 Page 259, Official Records, September 24, 1952; Copied on Page 98. Granted for: Description: Accepted by City of Los Angeles, September 18, 1952 Copied by Schneider, November 6, 1952; Compared by Rose #3733 PLATTED ON INDEX MAP NO. BY PLATTED ON CADASTRAL MAP NO. BY 548 PLATTED ON ASSESSOR'S BOOK NO. BY CROSS REFERENCED BY Lacy 11-28-52 CHECKED BY Recorded in Book 39922 Page 83, Official Records, Sept. 24, 1952 Grantor: Arthur W. Wheeler, also known as Arthur M. Wheeler and Margaret D. Wheeler, h/w Grantee: <u>City of Los Angeles</u> Nature of Conveyance: Permanent Easement 314 Date of Conveyance: May 1, 1952 Consideration: \$1.00 (F.M. 20046-2) Granted for: Public Street Purposes Same as Document No. 3708 recorded in Book 39921 Page 259, Official Records, September 24, 1952; Copied on Page 98. Description: Accepted by City of Los Angeles, September 18, 1952 #3734 Copied by Schneider, November 6, 1952; Compared by Rose PLATTED ON INDEX MAP NO. BY PLATTED ON CADASTRAL MAP NO. BY PLATTED ON ASSESSOR'S BOOK NO. 548 BY CHECKED BY CROSS REFERENCED BY Lacy 11-28-52 Recorded in Book 39922 Page 97, Official Records, Sept. 24, 1952 Grantor: Ray Spencer and Helen M. Spencer, h/w, and Mitchell G. Kovaleski and Faith A. Kovaleski, h/w Grantee: <u>City of Los Angeles</u> Nature of Conveyance: Permanent Easement 32 A I May 1, 1952 Date of Conveyance: (F.M. 20046-2)\$1.00 Consideration: Public Street Purposes Granted for: Same as Document No. 3708 recorded in Book 39921 Description: Page 259, Official Records, September 24, 1952; Copied on Page 98. Accepted by City of Los Angeles, September 18, 1952 #3735 Copied by Schneider, November 6, 1952; Compared by Rose PLATTED ON INDEX MAP NO. BY PLATTED ON CADASTRAL MAP NO. BY PLATTED ON ASSESSOR'S BOOK NO. 548 BY CHECKED BY CROSS REFERENCED BY Lacy 11-28-52 E-122

Recorded in Book 39922 Page 107, Official Records, Sept. 24, 1952 Grantor: Lillian B. Mines and Julian L. Mines, her husband Grantee: <u>City of Los Angeles</u> Nature of Conveyance: Permanent Easement Date of Conveyance: May 1, 1952 331 (F.M. 20046-2) Consideration: \$1.00 Granted for: <u>Public Street Purposes</u> Same as Document No. 3708 recorded in Book 39921 Page 259, Official Records, September 24, 1952; Copied on Page 98. Description: Accepted by City of Los Angeles, September 18, 1952 Copied by Schneider, November 6, 1952; Compared by Rose #3736 PLATTED ON INDEX MAP NO. BY PLATTED ON CADASTRAL MAP NO. BY 548 PLATTED ON ASSESSOR'S BODK NO. BY CHECKED BY CROSS REFERENCED BY Lacy 11-28-52 Recorded in Book 39922 Page 114, Official Records, Sept. 24, 1952 Grantor: Carey C. Ballard and Nellie Grey Ballard, h/w Grantee: <u>City of Los Angeles</u> Nature of Conveyance: Permanent Easement NSP Date of Conveyance: May 1, 1952 Consideration: \$1.00 (F.M. 20046-1) Granted for: <u>Public Street Purposes</u> Description: Same as Document No. 3708 recorded in Book 39921 Page 259, Official Records, September 24, 1952; Copied on Page 98. Accepted by City of Los Angeles, September 18, 1952 #3737 Copied by Schneider, November 6, 1952; Compared by Rose PLATTED ON INDEX MAP NO. BY PLATTED ON CADASTRAL MAP NO. BY PLATTED ON ASSESSOR'S BOOK NO. 548 BY CHECKED BY CROSS REFERENCED BY Lacy 11-28-52 Recorded in Book 39922 Page 145, Official Records, Sept. 24, 1952 Grantor: Harry Lyon and Lucile M. Lyon, h/w Grantee: <u>City of Los Angeles</u> Nature of Conveyance: Permanent Easement ali Date of Conveyance: May 10, 1952 (FM 20046-1) Consideration: \$1.00 Public Street Purposes Same as Document No. 3708 recorded in Book 39921 Granted for: Description: Page 259, Official Records, September 24, 1952; Copied on Page 98. Accepted by City of Los Angeles, September 18, 1952 #3738 Copied by Schneider, November 6, 1952; Compared by Rose PLATTED ON INDEX MAP NO. BY PLATTED ON CADASTRAL MAP NO. BY 548 PLATTED ON ASSESSOR'S BOOK NO. BY CHECKED BY CROSS REFERENCED BY Lacy 11-28-52

Recorded in Book 39923 Page 52, Official Records, Sept. 24, 1952 Grantor: Edward Owen and Mary Owen, h/w City of Los Angeles Grantee: 37 A 47:50A Nature of Conveyance: Permanent Easement Date of Conveyance: May 27, 1952 Consideration: \$1.00 (F.M. 20046-1) Public Street Purposes Same as Document No. 3708 recorded in Book 39921 Granted for: Description: Page 259, Official Records, September 24, 1952; Copied on Page 98. Accepted by City of Los Angeles, September 18, 1952 #3739 Copied by Schneider, November 6, 1952; Compared by Rose PLATTED ON INDEX MAP NO. BY PLATTED ON CADASTRAL MAP NO. BY 548 PLATTED ON ASSESSOR'S BOOK NO. BY ' 11-28-52 CROSS REFERENCED BY Lacy CHEKCED BY Recorded in Book 39922 Page 166, Official Records, Sept. 24, 1952 Grantor: Glen Fulkerson and Mildred Irene Fulkerson, h/w Grantee: <u>City of Los Angeles</u> Nature of Conveyance: Permanent Easement 38F Date of Conveyance: May 1, 1952 \$1.00 Consideration: (F.M. 20046-1) Public Street Purposes Granted for: Same as Document No. 3708 recorded in Book 39921 Page 259, Official Records, September 24, 1952; Copied on Page 98. Description: Accepted by City of Los Angeles, September 18, 1952 #3740 Copied by Schneider, November 6, 1952; Compared by Rose PLATTED ON INDEX MAP NO. BY PLATTED ON CADASTRAL MAP NO. BY 548 PLATTED ON ASSESSOR'S BOOK NO. BY 1 CHECKED BY CROSS REFERENCED BY Lacy 11-28-52 Recorded in Book 39922 Page 173, Official Records, Sept. 24, 1952 Ernest E. Brashear, a married man, who acquired title as Grantor: Ernest L. Brashear, h/w Grantee: <u>City of Los Angeles</u> Nature of Conveyance: Permanent Easement Date of Conveyance: May 22, 1952 Ernest E. Brashear, a single man, and G. Gwenthleen 39 A (F.M. 20046-1) Granted for: <u>Public Street Purposes</u> Description: Same as Document No. 3708 recorded in Book 39921 Page 259, Official Records, September 24, 1952; Copied on Page 98. Accepted by City of Los Angeles, September 18, 1952 #3741 Copied by Schneider, Novémber 6, 1952; Compared by Rose PLATTED ON INDEX MAP NO. BY PLATTED ON CADASTRAL MAP NO. BY 1 PLATTED ON ASSESSOR'S BOOK NO. 548 BY CHECKED BY CROSS REFERENCED BY Lacy 11-28-52 E-122

Recorded in Book 39922 Page 181, Official Records, Grantor: Elmore R. Nelson and Leila Joy Nelson, h/ Grantee: <u>City of Los Angeles</u> Nature of Conveyance: Permanent Easement Date of Conveyance: May 1, 1952 Consideration: \$1.00 (F.M. 20046-1) Granted for: <u>Public Street Purposes</u> Description: Same as Document No. 3708 recorded in Page 259, Official Records, September Copied on Page 98.	/w 1 Book 39921 24, 1952;
Accepted by City of Los Angeles, September 18, 1952 #3742 Copied by Schneider, November 6, 1952; Compa	ared by Rose
PLATTED ON INDEX MAP NO. BY	
PLATTED ON CADASTRAL MAP NO. BY	
PLATTED ON ASSESSOR'S BOOK NO. 548 BY	
CHECKED BY CROSS REFERENCED BY Lac	y 11-28-52
Recorded in Book 39922 Page 197, Official Records, Grantor: George W. Morton and Lucile L. Morton, h/ Grantee: <u>City of Los Angeles</u> Nature of Conveyance: Permanent Easement Date of Conveyance: May 1, 1952 Consideration: \$1.00 (F.M. 20046-1). Granted for: <u>Public Street Purposes</u> Description: <u>Same as Document No. 3708 recorded in</u> Page 259, Official Records, September Copied on Page 98.	/w b Book 39921
Accepted by City of Los Angeles, September 18, 1952 #3743 Copied by Schneider, November 6, 1952; Compa	ared by Bose
Accepted by City of Los Angeles, September 18, 1952 #3743 Copied by Schneider, November 6, 1952; Compa PLATTED ON INDEX MAP NO. BY	ared by Rose
#3743 Copied by Schneider, November 6, 1952; Compa	ared by Rose
#3743 Copied by Schneider, November 6, 1952; Compa PLATTED ON INDEX MAP NO. BY	ared by Rose
#3743Copied by Schneider, November 6, 1952; CompaPLATTED ON INDEX MAP NO.BYPLATTED ON CADASTRAL MAP NO.BYPLATTED ON ASSESSOR'S BOOK NO. $\frac{548}{2}$ BY	ared by Rose
#3743Copied by Schneider, November 6, 1952; CompaPLATTED ON INDEX MAP NO.BYPLATTED ON CADASTRAL MAP NO.BYPLATTED ON ASSESSOR'S BOOK NO. $\frac{548}{2}$ BY	ared by Rose
<ul> <li>#3743 Copied by Schneider, November 6, 1952; Compa PLATTED ON INDEX MAP NO. BY</li> <li>PLATTED ON CADASTRAL MAP NO. BY</li> <li>PLATTED ON ASSESSOR'S BOOK NO. 548 BY</li> <li>CHECKED BY CROSS REFERENCED BY 4 a</li> <li>Recorded in Book 39923 Page 75, Official Records, S Grantor: Carl F. Critz and Luisa M. Critz, h/w</li> <li>Grantee: <u>City of Los Angeles</u> Nature of Conveyance: Permanent Easement Date of Conveyance: May 1, 1952 (F.M. 20046-1)</li> <li>Granted for: <u>Public Street Purposes</u> Description: Same as Document No. 3708 recorded in Page 259, Official Records, September Copied on Page 98.</li> <li>Accepted by City of Los Angeles, September 18, 1952 #3744 Copied by Schneider, November 6, 1952; Compa</li> <li>PLATTED ON INDEX MAP NO. BY</li> </ul>	cy 11-28-52 Sept. 24, 1952 1 Book 39921 2 24, 1952;
#3743       Copied by Schneider, November 6, 1952; Compa         PLATTED ON INDEX MAP NO.       BY         PLATTED ON CADASTRAL MAP NO.       BY         PLATTED ON ASSESSOR'S BOOK NO. 548       BY         CHECKED BY       CROSS REFERENCED BY 4 a         Recorded in Book 39923 Page 75, Official Records, S       Grantor: Carl F. Critz and Luisa M. Critz, h/w         Grantee:       City of Los Angeles         Nature of Conveyance:       Permanent Easement         Date of Conveyance:       May 1, 1952         Consideration:       \$1.00         Granted for:       Public Street Purposes         Description:       Same as Document No. 3708 recorded in         Page 259, Official Records, September 18, 1952         Copied on Page 98.         Accepted by City of Los Angeles, September 18, 1952         #3744       Copied by Schneider, November 6, 1952; Compa         PLATTED ON INDEX MAP NO.       BY         PLATTED ON CADASTRAL MAP NO.       BY	ared by Rose

Recorded in Book 39923 Page 121, Official Records, Sept. 24, 1952 Grantor: Florence Polin, a married woman, as her separate property, and Ben M. Polin, her husband Grantee: <u>City of Los Angeles</u> Nature of Conveyance: Permanent Easement Date of Conveyance: May 1, 1952 Date of Conveyance: May 1, 1952 46 A . Consideration: \$1.00 (F.M. 20046-1)Granted for: <u>Public Street Purposes</u> Description: Same as Document No. 3708 recorded in Book 39921 Page 259, Official Records, September 24, 1952; Copied on Page 98. Accepted by City of Los Angeles, September 18, 1952 #3745 Copied by Schneider, November 6, 1952; Compared by Rose PLATTED ON INDEX MAP NO. BY PLATTED ON CADASTRAL MAP NO. BY 548 PLATTED ON ASSESSOR'S BOOK NO. BY CHECKED BY CROSS REFERENCED BY Lacy 11-28-52 Recorded in Book 39923 Page 128, Official Records, Sept. 24, 1952 Grantor: Ernest V. Arnold and Charlotte M. Arnold, h/w Grantee: <u>City of Los Angeles</u> Nature of Conveyance: Permanent Easement [8 A Date of Conveyance: May 7, 1952 (F.M. 20046-1) Consideration: \$1.00 Public Street Purposes Granted for: Same as Document No. 3708 recorded in Book 39921 Page 259, Official Records, September 24, 1952; Copied on Page 98. Description: Accepted by City of Los Angeles, September 18, 1952 #3746 Copied by Schneider, November 6, 1952; Compared by Rose PLATTED ON INDEX MAP NO. BY PLATTED ON CADASTRAL MAP NO. BY 548 PLATTED ON ASSESSOR'S BOOK NO. BY CROSS REFERENCED BY Lacy 11-28-52 CHECKED BY Recorded in Book 39923 Page 352, Official Records, Sept. 24, 1952 Grantor: Eugene S. Palmer and Alice M. Palmer, h/w Grantee: <u>City of Los Angeles</u> Nature of Conveyance: Permanent Easement Date of Conveyance: May 1, 1952 19A Consideration: \$1.00 (F.M. 20046-1) Public Street Purposes Granted for: Same as Document No. 3708 recorded in Book 39921 Page Description: 259, Official Records, September 24, 1952; Copie Page 98. Accepted by City of Los Angeles, September 18, 1952 #3747 Copied by Schneider, November 6, 1952; Compared by Rose Copied on PLATTED ON INDEX MAP NO. BY PLATTED ON CADASTRAL MAP NO. BY 548 PLATTED ON ASSESSOR'S BOOK NO. BY CHECKED BY CROSS REFERENCED BY Lacy 11-28-52

113

114 Recorded in Book 39923 Page 346, Official Records, Sept. 24, 1952 Grantor: Robert H. Lane and Rose Lane, h/w, who acquired title to a portion of the land hereinafter described as Robert Leiberman and Rose Leiberman, h/w <u>City of Los Angeles</u> Conveyance: Permanent Easement Grantee: Nature of Conveyance: SIA Date of Conveyance: May 7, 1952 Consideration: \$1.00 (F.M. 20046-1) Public Street Purposes Granted for: Same as Document No. 3708 recorded in Book 39921 Page Description: 259, Official Records, September 24, 1952; Copied on Page 98. Accepted by City of Los Angeles, September 18, 1952 #3748 Copied by Schneider, November 7, 1952; Compared by Rose PLATTED ON INDEX MAP NO. BY PLATTED ON CADASTRAL MAP NO. BY 548 PLATTED ON ASSESSOR'S BOOK NO. BY CROSS REFERENCED BY Lacy 11- 28-52. CHECKED BY Recorded in Book 39923 Page 316, Official Records, Sept. 24, 1952 Grantor: Dorothy Kirschner, a married woman, as her separate property Grantee: <u>City of Los Angeles</u> Nature of Conveyance: Permanent Easement 52A May 7, 1952 Date of Conveyance: (F.M. 20046-1) Consideration: \$1.00 Public Street Purposes Same as Document No. 3 Granted for: 3708 recorded in Book 39921 Page Description: 259, Official Records, September 24, 1952; Copied on Page 98. Accepted by City of Los Angeles, September 18, 1952 #3749 Copied by Schneider, November 7, 1952; Compared by Rose PLATTED ON INDEX MAP NO. BY PLATTED ON CADASTRAL MAP NO. BY 548 PLATTED ON ASSESSOR'S BOOK NO. BY CHECKED BY CROSS REFERENCED BY Lacy 11-28-52 Recorded in Book 40034 Page 146, Official Records, October 8, 1952 Barnett J. Denenberg, an unmarried man, as his separate Grantor: property City of Los Angeles Grantee: cs 8079 Nature of Conveyance: Permanent Easement Date of Conveyance: November 25, 1950 Consideration: \$1.00 <u>Public Street Purposes</u> The easterly 10 feet of Lot 4, Block E, Moneta Avenue Home Tract, as per map recorded in Book 11, Page 58 of Maps, in the office of the County Recorder of Los Granted forr Description: Angeles County. Accepted by City of Los Angeles, October 3, 1952 #3657 Copied by Schneider, November 7, 1952; Compared by Rose PLATTED ON INDEX MAP NO. BY PLATTED ON CADASTRAL MAP NO. BY 205 PLATTED ON ASSESSOR'S BOOK NO. BY CHECKED BY CROSS REFERENCED BY LZCY 11-28-52 E-122

Re-Recorded in Book 39954 Page 264, O.R., Sept. 29, 1952; #3400 Recorded in Book 39894 Page 413, Official Records, Sept. 22, 1952 Entered in Judgment Book 2433 Page 311, September 17, 1952 THE CITY OF LOS ANGELES, a municipal corporation, Plaintiff,

No. 592,048

FINAL ORDER OF CONDEMNATION

## ALICE J. HEPPNER, et al., Defendants.

VS.

Parcels 3-A, 3-B and 3-C

NOW, THEREFORE, IT IS HEREBY ORDERED, ADJUDGED AND DECREED that the easement for public street purposes required for the widening and laying out of Huntington Drive North, a public street of The City of Los Angeles, adjacent to the northerly side thereof from approx-imately 50 feet westerly of to approximately 104 feet westerly of Edison Walk, as set forth in Paragraph VI of the complaint on file in this action, in and upon Parcel 3-A, as designated and described in the said complaint, together with the right to improve, construct and maintain Huntington Drive North and Huntington Drive North as and maintain Huntington Drive North and Huntington Drive North as proposed to be widened and laid out from approximately 50 feet west-erly of to approximately 104 feet westerly of Edison Walk, as set forth in Paragraphs VII and VIII of the said complaint, contiguous to and abutting upon Parcel 3-B, as designated and described in the said complaint, together with an easement for public street purposes for the extension of the slopes of cuts as described in Paragraph IX of the said complaint in and upon Parcel 3-C, as designated and described in the said complaint, be and the same are hereby condemned to the use of the plaintiff THE CITY OF LOS ANGELES, a municipal corporation, and to the use of the public for public street purposes corporation, and to the use of the public for public street purposes of The City of Los Angeles. That the said Parcels 3-A, 3-B and 3-C hereinbefore referred to are situated in The City of Los Angeles, County of Los Angeles, State of California. That Parcel 3-A herein-before referred to is described as follows: before referred to is described as follows: <u>PARCEL 3-A:</u> That portion of Lot 113, Tract No. 4451, as per map recorded in Book 50, Page 13 of Maps, in the office of the County Recorder of Los Angeles County, lying southerly of the following described line: Beginning at the intersection of the southwesterly line of Stillwell Avenue, 60 feet wide (formerly Stilwell Avenue, 60 feet wide), with the northwesterly line of Huntington Drive North, 50 feet wide, as said intersection is shown on map of Tract No. 3898, recorded in Book 44, Page 22 of Maps, in the office of the County Recorder of said County; thence southwesterly along said northwest-erly line of Huntington Drive North 809.66 feet to a point of tan-gency in a curve concave to the northwest having a radius of 1138.39 feet; thence southwesterly along said curve 693.27 feet to a point of tangency in the northerly line of said Huntington Drive North. of tangency in the northerly line of said turve 093.27 feet to a point That Parcel 3-B hereinbefore referred to is described as follows: <u>PARCEL 3-B:</u> Lot 113, Tract No. 4451, as per map recorded in Book 50, Page 13 of Maps, in the office of the County Recorder of Los Angeles County. EXCEPT that portion described in Parcel 3-A hereof. That Parcel 3-C hereinbefore referred to is described as follows: <u>PARCEL 3-C:</u> That portion of Lot 113, Tract No. 4451, as per map recorded in Book 50, Page 13 of Maps, in the office of the County Recorder of Los Angeles, County, described as follows: Beginning at the intersection of the easterly line of said Lot with that certain curve described in Parcel 3-A hereof as being concave to the north-west and having a radius of 1138.39 feet; thence westerly along said curve to the westerly line of said Lot; thence northerly along said westerly line 7 feet; thence easterly in a direct line to a point in the easterly line of said Lot distant along said easterly line 7 feet northerly from the point of beginning; thence southerly along said easterly line 7 feet to the point of beginning. DATED: This 10 day of September, 1952 William R. Mc Ray Judge of the Superior Court

#3070 Copied by Schneider, November 7, 1952; Compared by Rose PLATTED ON INDEX MAP NO. BY PLATTED ON CADASTRAL MAP NO. BY PLATTED ON ASSESSOR'S BOOK NO. 927 BY CHECKED BY CROSS REFERENCED BY HE Wall 12/15/53 E-122 Recorded in Book 39923 Page 26, Official Records, Sept. 24, 1952

Margaret B. Louis, a widow Grantor: City of Los Angeles Grantee:

Nature of Conveyance: Quitclaim Deed Date of Conveyance: September 12, 1952 \$1.00 Consideration:

Granted for:

All right, title and interest in and to all those certain easements as reserved by Margaret B. Louis by deed recorded in Book 13462, Page 192, Official Records, insofar as said easements may affect all that real Description:

Insolar as said easements may affect all that real property in the City of Los Angeles, County of Los Angeles, State of California, described as: All that portion of Lot 10, Coldwater Canon Tract, as per map recorded in Book 18, Pages 22 and 23 of Maps, in the office of the County Recorder of Los Angeles County, bounded and described as follows: Beginning at the inter-section of the northerly line of the southerly 31 feet of said lot with the easterly line of the westerly 10 feet of said lot; thence easterly along said northerly line 146.17 feet; thence southeasterly along a curve concave to the southwest, having a radius of 134.30 along a curve concave to the southwest, having a radius of 134.30 feet and being tangent to said northerly line to the easterly line of the westerly 210 feet of said lot (said westerly 210 feet being measured along the northerly line of said lot); thence southerly along said last mentioned easterly line of the northerly line of the southerly the feet of said Lot; thence westerly along said last ment-ioned/line to said easterly line of the westerly 10 feet of said lot; thence northerly along said last mentioned easterly line to the point of beginning.

Accepted by City of Los Angeles, September 23, 1952 #3699 Copied by Schneider, November 7, 1952; Compared by Rose

PLATTED ON INDEX MAP NO.

PLATTED ON CADASTRAL MAP NO. BY 21/2 PLATTED ON ASSESSOR'S BOOK NO. BY

CHECKED BY

CROSS REFERENCED BY Lacy 11-28-52

BY

Recorded in Book 39912 Page 70, Official Records, Sept. 24, 1952 Richfield Oil Corporation, a corp. Grantor: City of Los Angeles Grantee: Nature of Conveyance: Grant Deed Date of Conveyance: December 11, 1951 \$10.00 Consideration: Public Street Purposes

Granted for: Description:

## CS 8219

That portion of Lot 4 in Block 3 of South Los Angeles as per map recorded in Book 21 Page 78, of Miscellane ous Records, in the office of the County Recorder of Los Angeles County, bounded and described as follows:

Beginning at the southeasterly corner of said Lot 4; thence northerly along the easterly line of said Lot, a distance of 137.68 feet to the southerly line of Manchester Avenue, 100 feet wide, as said southerly line is described in a final decree of Condemnation had in Case No. 245763 in the Superior Court of the State of California, in and for the County of Los Angeles ( a certi-fied copy of said Decree is recorded in Book 12577 Page 224, of Official Records, in the office of said County Recorder); thence westerly along said southerly line of Manchester Avenue, 10 feet to a point in a line parallel with and distant 10 feet westerly, meas-ured at right angles from said easterly line of said lot; thence southerly along said parallel line to the southerly line of said Lot; thence easterly along said last mentioned southerly line to the point of beginning.

TO BE USED FOR PUBLIC STREET PURPOSES. Accepted by City of Los Angeles, September 18, 1952 #191 Copied by Schneider, November 7, 1952; Compared by Rose PLATTED ON INDEX MAP NO.

PLATTED ON CADASTRAL MAP NO.

966 PLATTED ON ASSESSOR'S BOOK NO. BY Lacy 12-2-52 CROSS REFERENCED BY CHECKED BY

Recorded in Book 39920 Page 423, Official Records, Sept. 24, 1952 Grantor: John R. O'Neal and Daisy Deane O'Neal, h/w Grantee: <u>City of Los Angeles</u> Nature of Conveyance: Grant Deed Date of Conveyance: February 5, 1952 Consideration: \$10.00 Granted for:

BY

BY

Description: All that portion of Block 257, The Maclay Rancho, as per map recorded in Book 37, Pages 5 to 16, inclusive, of Miscellaneous Records, in the office of the County Recorder of Los Angeles County, included within a strip of land, 1 foot wide, lying westerly of and con-tiguous to the following described line: Beginning at the inter-section of the northwesterly line of Tract No. 16196, as per map recorded in Book 364, Pages 39 and 40 of Maps, in the office of said County Recorder, with a line parallel with and distant 30 feet northeasterly. measured at right angles from the northeasterly line northeasterly, measured at right angles from the northeasterly line of Tract No. 16670, as per map recorded in Book 381, Pages 23 and 24 of Maps, in the office of said County Recorder; thence northwest-erly along said parallel line 193.47 feet to a line parallel with and distant 60 feet northeasterly, measured at right angles from the southeasterly prolongation of the straight northeasterly line of Lot 6 in said Tract No. 16670: thence northwesterly along said last 6 in said Tract No. 16670; thence northwesterly along said last mentioned parallel line 94.46 feet to a point of tangency in a curve concave to the East having a radius of 20 feet and being tangent at its point of ending to a line parallel with and distant 20 feet southeasterly, measured at right angles from the northeasterly pro-longation of the northwesterly line of said Tract No. 16670; thence northerly along said curve an arc distance of 36.02 feet to said point of ending in said last mentioned parallel line; thence north-westerly, at right angles to said last mentioned parallel line 20 feet to said northeasterly prolongation of the northwesterly line of Tract No. 16670.

Accepted by City of Los Angeles, September 18, 1952; #3684 Copied by Schneider, November 7, 1952; Compared by Rose

PLATTED ON INDEX MAP NO.

PLATTED ON CADASTRAL MAP NO.

PLATTED ON ASSESSOR'S BOOK NO.

CHECKED BY

CROSS REFERENCED BY Lacy 12-2-52

BY

BY

BY

118 Recorded in Book 39922 Page 415, Official Records, Sept. 24, 1952 Grantor: Clifford J. Sullivan and Elba W. Sullivan City of Los Angeles Grantee: Nature of Conveyance: Grant Deed Date of Conveyance: August 20, 1952 \$10.00 Consideration: Granted for: Lot 76 of Tract No. 12489, as per map thereof recorded in Book 369, Pages 7 to 10 inclusive, of Maps, Records of Los Angeles County. Description: SUBJECT to taxes for the fiscal year 1952-53. Conditions not copied. Accepted by City of Los Angeles, September 11, 1952 #27 Copied by Schneider, November 7, 1952; Compared by Rose PLATTED ON INDEX MAP NO. BY PLATTED ON CADASTRAL MAP NO. BY 69/2 PLATTED ON ASSESSOR'S BOOK NO. BY CHECKED BY CROSS REFERENCED BY Lacy 12-1-52 Recorded in Book 39911 Page 391, Official Records, Sept. 24, 1952 Grantor: A. McVicker and Eva B. McVicker, h/w Grantee: <u>City of Los Angeles</u> Nature of Conveyance: Grant Deed Date of Conveyance: May 22, 1952. \$10.00 Consideration: Public Street Purposes The South 20 feet of Lot 34 of Hollywood Park Place, as per map recorded in Book 7, Page 62 of Maps, in the office of the County Recorder of Los Angeles County. Granted for: Description: TO BE USED FOR PUBLIC STREET PURPOSES. Accepted by City of Los Angeles, September 19, 1952 #33 Copied by Schneider, November 7, 1952; Compared by Rose PLATTED ON INDEX MAP NO. BY PLATTED ON CADASTRAL MAP NO. BY 900 PLATTED ON ASSESSOR'S BOOK NO. BY CHECKED BY Lacy 11-28-52 CROSS REFERENCED BY Recorded in Book 39920 Page 210, Official Records, Sept. 24, 1952 Daisy M. Brown, a widow City of Los Angeles Grantor: Grantee: Nature of Conveyance: Permanent Easement June 26, 1952 Date of Conveyance: Consideration: \$1.00 Public Street Purposes Granted for: Description: All that portion of the westerly 66 feet of the east-erly 330 feet of the westerly 635 feet of Lot 43, Tract No. 1000, as per map recorded in Book 19, Pages 1 to 34 inclusive, of Maps, in the office of the County Recorder of Los Angeles County, included within a strip of land 30 feet wide, lying northerly of and contiguous to the northerly line of Tract No. 13893, as per map recorded in Book 330, Pages 31 and 32, of Maps, in the office of said County Recorder. Accepted by City of Los Angeles, September 18, 1952 #3670 Copied by Schneider, November 7, 1952; Compared by Bose #3670 Copied by Schneider, November 7, 1952; Compared by Rose

PLATTED ON INDEX MAP NO. BY PLATTED ON CADASTRAL MAP NO. BY 679 PLATTED ON ASSESSOR'S BOOK NO. BY CHECKED BY CROSS REFERENCED BY Lacy 11-28-52 Recorded in Book 39920 Page 202, Official Records, Sept. 24, 1952 Grantor: William L. Rand and Caroline R. Rand, h/w Grantee: <u>City of Los Angeles</u> Nature of Conveyance: Permanent Easement Date of Conveyance: July 7, 1952 Consideration: \$1.00 Granted for: <u>Public Street Purposes</u> Description: All that portion of the easterly 132 feet of the west-erly 198 feet of the easterly 330 feet of the westerly 635 feet of Lot 43, Tract No. 1000, as per map recorded in Book 19, Pages 1 to 34, inclusive, of Maps, in the office of the County Recorder of Los Angeles County, included within a strip of land 30 feet wide, lying northerly of and contiguous to the northerly line of Tract No. 13893, as per map re-corded in Book 330, Pages 31 and 32 of Maps, in the office of said County Recorder. County Recorder. Accepted by City of Los Angeles, September 18, 1952 #3671 Copied by Schneider, November 7, 1952; Compared by Rose PLATTED ON INDEX MAP NO. BY PLATTED ON CADASTRAL MAP NO. BY 679 PLATTED ON ASSESSOR'S BOOK NO. BY 1 CROSS REFERENCED BY Lacy 11-28-52 CHECKED BY Recorded in Book 39922 Page 437, Official Records, Sept. 24, 1952 Grantor: Tex Ritter and Dorothy Fay Ritter, h/w Grantee: <u>City of Los Angeles</u> Nature of Conveyance: Permanent Easement Date of Conveyance: June 13, 1952 Consideration: \$1.00 Granted for: <u>Public Street Purposes</u> Description: All that portion of the easterly 132 feet of the west-erly 635 feet of Lot 43, Tract No. 1000, as per map Recorded in Book 19; Pages 1 to 34, inclusive, of Maps, in the office of the County Recorder of Los Angeles County, included within a strip of land 30 feet wide, lying northerly of and contiguous to the northerly line of Tract No. 13893, as per map recorded in Book 330, Pages 31 and 32 of Maps, in the office of said County Recorder. Accepted by City of Los Angeles, September 18, 1952 #3673 Copied by Schneider, November 12, 1952; Compared by Rose PLATTED ON INDEX MAP NO. BY PLATTED ON CADASTRAL MAP NO. BY PLATTED ON ASSESSOR'S BOOK NO. BY CHECKED BY CROSS REFERENCED BY Lacy 11-28-52

E-122

Recorded in Book 39920 Page 183, Official Records, Sept. 24, 1952 Grantor: T. A. Tierney, a widower, who acquired title as a married Grantee: <u>City of Los Angeles</u> Nature of Conveyance: Permanent Easement man Date of Conveyance: July 15, 1952 Consideration: \$1.00 Public Street Purposes Granted for: All that portion of the westerly 165 feet of the east-erly 660 feet of Lot 43, Tract No. 1000, as per map recorded in Book 19, Pages 1 to 34, inclusive, of Maps, in the office of the County Recorder of Los Angeles County, included within a strip of land 30 feet wide, Description: lying northerly of and contiguous to the northerly line of Tract No 13893, as per map recorded in Book 330, Pages 31 and 32 of Maps, in the office of said County Recorder. EXCEPT therefrom the East onehalf of said land. Accepted by City of Los Angeles, September 18, 1952 #3674 Copied by Schneider, November 12, 1952; Compared by Rose PLATTED ON INDEX MAP NO. BY PLATTED ON CADASTRAL MAP NO. BY 675 PLATTED ON ASSESSOR'S BOOK NO. BY Lacy 11-28-52 CHECKED BY CROSS REFERENCED BY Recorded in Book 39920 Page 122, Official Records, Sept. 24, 1952 Mary Patricia Coultas, a married woman, as her separate Grantor: property Grantee: <u>City of Los Angeles</u> Nature of Conveyance: Permanent Easement Date of Conveyance: June 12, 1952 Consideration: \$1.00 Granted for: <u>Public Street Purposes</u> Description: All that portion of the easterly half of the westerly 165 feet of the easterly 660 feet of Lot 43, Tract No. 1000, as per map recorded in Book 19, Pages 1 to 34 inclusive, of Maps, in the office of the County Record-er of Los Angeles County, included within a strip of land 30 feet wide, lying northerly of and contiguous to the norther-ly line of Tract No. 13893, as per map recorded in Book 330, Pages 31 and 32 of Maps, in the office of said County Recorder. Accepted by City of Los Angeles, September 18, 1952 #3675 Copied by Schneider. November 12. 1952; Compared by Rose Public Street Purposes Granted for: #3675 Copied by Schneider, November 12, 1952; Compared by Rose PLATTED ON INDEX MAP NO. BY PLATTED ON CADASTRAL MAP NO. BY 679 PLATTED ON ASSESSOR'S BOOK NO. BY CHECKED BY CROSS REFERENCED BY Lacy 11-28-52

Recorded in Book 39920 Page 324, Official Records, Sept. 24, 1952 Grantor: Welton E. Swain and Dorothy G. Swain, h/w, and Frances Carrie Orgibet, a widow Grantee: <u>City of Los Angeles</u> Nature of ConveyanceD: Permanent Easement Date of Conveyance: June 13, 1952 Consideration: \$1.00 Granted for: <u>Public Street Purposes</u> Description: All that portion of the easterly 82 1/2 feet of the westerly 330 feet of the easterly 660 feet of Lot 43; westerly 330 feet of the easterly 600 feet of Lot 43; Tract No. 1000, as per map recorded in Book 19, Pages 1 to 34 inclusive, of Maps, in the office of the County Recorder of Los Angeles County, included within a strip of land 30 feet wide, lying northerly of and contiguous to the northerly line of Tract No. 13893, as per map recorded in Book 330, Pages 31 and 32, of Maps, in the office of said County Recorder. Accepted by City of Los Angeles, September 18, 1952 #3676 Copied by Schneider, November 17, 1952; Compared by Rose PLATTED ON INDEX MAP NO. BY PLATTED ON CADASTRAL MAP NO. BY PLATTED ON ASSESSOR'S BOOK NO. BY CHECKED BY CROSS REFERENCED BY Lacy 12-4-52 Recorded in Book 39920 Page 388, Official Records, Sept. 24, 1952 Fred E. Coultas and Mae L. Coultas, h/w City of Los Angeles Grantor: Grantee: Nature of Conveyance: Permanent En Date of Conveyance: June 25, 1952 Permanent Easement Consideration: \$1.00 Granted for: Public Street Purposes All that portion of the westerly 66 feet of the east-erly 330 feet of Lot 43, Tract No. 1000, as per map recorded in Book 19, Pages 1 to 34, inclusive, of Maps, in the office of the County Recorder of Los Angeles County, included within a strip of land 30 feet wide, Description: lying northerly of and contiguous to the northerly line of Tract Na 13893, as per map recorded in Book 330, Pages 31 and 32 of Maps, in the office of said County Recorder. Accepted by City of Los Angeles, September 18, 1952 #3677 Copied by Schneider, November 17, 1952; Compared by Rose PLATTED ON INDEX MAP NO. BY PLATTED ON CADASTRAL MAP NO. BY 679 PLATTED ON ASSESSOR'S BOOK NO. BY CROSS REFERENCED BY Lacy 12-4-52 CHECKED BY

121

Recorded in Book 39920 Page 395, Official Records, Sept. 24, 1952 Grantor: Robert Earl Townsend and Anna R. Townsend, also known as Anna Townsend, h/w Grantee: <u>City of Los Angeles</u> Nature of Conveyance: Permanent Easement Date of Conveyance: July 25, 1952 Consideration: \$1.00 Granted for: <u>Public Street Purposes</u> Description: All that portion of Lot 43, Tract No. 1000, as per map recorded in Book 19, Pages 1 to 34 inclusive, of Maps, in the office of the County Recorder of Los Angeles County, bounded and described as follows: Beginning at the intersection of the easterly line of the westerly 66 feet of the easterly 198 feet of said Lot 43 with the northerly line of Tract No. 13893, as per map recorded in Book 330, Pages 31 and 32 of Maps, in the office of the County Recorder of Los Angeles County; thence northerly along said easterly line 30 feet to a line parallel with and distant 30 feet northerly measure feet to a line parallel with and distant 30 feet northerly, measured at right angles from said northerly line of Tract No. 13893; thence westerly along said parallel line to the westerly line of the east-erly 66 feet of the westerly 132 feet of the easterly 330 feet of said lot; thence southerly along said westerly line to said norther-ly line of Tract No. 13893; thence easterly along said northerly line to the point of beginning. Accepted by City of Los Angeles, September 18, 1952 #3678 Conjed by Schneider November 17 1952; Compared by Bose #3678 Copied by Schneider, November 17, 1952; Compared by Rose PLATTED ON INDEX MAP NO. BY PLATTED ON CADASTRAL MAP NO. BY 679 PLATTED ON ASSESSOR'S BOOK NO. BY CHECKED BY CROSS REFERENCED BY Lacy 12-4-52 Recorded in Book 39920 Page 403, Official Records, Sept. 24, 1952 Grantor: Leonard R. Davison and Merle N. Davison, h/w Grantee: <u>City of Los Angeles</u> Nature of Conveyance: Permanent Easement July 19, 1952 Date of Conveyance: Consideration: \$1.00 Public Street Purposes Granted for: <u>Public Street Purposes</u> Description: All that portion of the westerly 66 feet of the east-erly 132 feet of Lot 43, Tract No. 1000, as per map recorded in Book 19, Pages 1 to 34, inclusive, of Maps, in the office of the County Recorder of Los Angeles County, included within a strip of land 30 feet wide, lying northerly of and contiguous to the northerly line of Tract No. 13893, as per map recorded in Book 330, Pages 31 and 32, of Maps, in the office of said County Recorder. Accepted by City of Los Angeles, September 18, 1952 #3679 Copied by Schneider, November 17, 1952; Compared by Rose Granted for: PLATTED ON INDEX MAP NO. BY PLATTED ON CADASTRAL MAP NO. BY PLATTED ON ASSESSOR'S BOOK NO. BY Lacy 12-4-52 CHECKED BY CROSS REFERENCED BY

Recorded in Book 39920 Page 407, Official Records, Sept. 24, 1952 Grantor: Allen B. Kennedy and Vernetta B. Kennedy, h/w, and Mabel L. Baldwin, a widow, as joint tenants Grantee: <u>City of Los Angeles</u> Nature of Conveyance: Permanent Easement July 1, 1952 Date of Conveyance: Consideration: \$1.00 Granted for: <u>Public Street Purposes</u> Description: All that portion of the easterly 66 feet of Lot 43, Description: Tract No. 1000, as per map recorded in Book 19, Pages 1 to 34 inclusive, of Maps, in the office of the County Recorder of Los Angeles County, included within a strip of land 30 feet wide, lying northerly of and contiguous to the northerly line of Tract No. 13893, as per map recorded in Book 330, Pages 31 and 32 of Maps, in the office of said County Recorder said County Recorder. Accepted by City of Los Angeles, September 18, 1952 #3680 Copied by Schneider, November 17, 1952; Compared by Rose PLATTED ON INDEX MAP NO. BY PLATTED ON CADASTRAL MAP NO. BY PLATTED ON ASSESSOR'S BOOK NO. BY CHECKED BY CROSS REFERENCED BY Lacy 12-4-52 Recorded in Book 39920 Page 411, Official Records, Sept. 24, 1952 Grantor: Barney O. Best and Willma E. Best, h/w Grantee: <u>City of Los Angeles</u> Nature of Conveyance: Permanent Easement July 8, 1952 Date of Conveyance: Consideration: \$1.00 <u>Public Street Purposes</u> All that portion of the westerly half of the westerly 165 feet of Lot 44, Tract No. 1000, as per map record-ed in Book 19, Pages 1 to 34 inclusive, of Maps, in the office of the County Recorder of Los Angeles Granted for: Description: County, included within a strip of land 30 feet wide, lying northerly of and contiguous to the northerly line of Tract No. 13893, as per map recorded in Book 330, Pages 31 and 32 of Maps, in the office of said County Recorder. Accepted by City of Los Angeles, September 18, 1952 #3681 Copied by Schneider, November 17, 1952; Compared by Rose PLATTED ON INDEX MAP NO. BY PLATTED ON CADASTRAL MAP NO. BY 672 Lacy 12-4-52 PLATTED ON ASSESSOR'S BOOK NO. BY CHECKED BY CROSS REFERENCED BY

123

Recorded in Book 39920 Page 415, Official Records, Sept. 24, 1952 Mayre Metcalf Coleman, an unmarried woman Grantor: <u>City of Los Angeles</u> Conveyance: Permanent Easement Grantee: <u>Gity Ca</u> Nature of Conveyance: Permanent A Conveyance: July 2, 1952 Consideration: \$1.00 Granted for: <u>Public Street Purposes</u> All that portion of the easterly half of the westerly 165 feet of Lot 44, Tract No. 1000, as per map recorded in Book 19, Pages 1 to 34, inclusive, of Maps, in the office of the County Recorder of Los Angeles County, Description: included within a strip of land 30 feet wide, lying northerly of and contiguous to the northerly line of Tract No. 13893, as per map recorded in Book 330, Pages 31 and 32 of Maps, in the office of said County Recorder. Accepted by City of Los Angeles, September 18, 1952 #3682 Copied by Schneider, November 17, 1952; Compared by Rose PLATTED ON INDEX MAP NO. BY BY PLATTED ON CADASTRAL MAP NO. 612 PLATTED ON ASSESSOR'S BOOK NO. BY CHECKED BY CROSS REFERENCED BY Lacy 12-4-52 Recorded in Book 39920 Page 419, Official Records, September 24,1952 Grantor: John R. O'Neal and Daisy Deane O'Neal, h/w Grantee: <u>City of Los Angeles</u> Nature of Conveyance: Permanent Easement Date of Conveyance: February 5, 1952 Consideration: \$1.00 Granted for: <u>Public Street Purposes</u> Soc Ord # 117,665 Description: All that portion of that certain parcel of land in Block 257, The Maclay Rancho, as per map recorded in Book 37, Pages 5 to 16, inclusive, of Miscellaneous Records, in the office of the County Recorder of Los Angeles County, described in deed to John R. O'Neal, recorded in Book 34451, Page 110 of Official Records, in the office of said County Recorder, included within a parcel of land bounded and described as follows: Beginning at the most westerly corner of Consideration: \$1.00 of said County Recorder, included within a parcel of land bounded and described as follows: Beginning at the most westerly corner of Tract No. 16196, as per map recorded in Book 364, Pages 39 and 40 of Maps, in the office of said County Recorder, (said point of beginning being also in the northeasterly line of Tract No. 16670, as per map recorded in Book 381, Pages 23 and 24 of Maps, in the office of said County Recorder; thence northeasterly along the northwesterly line of said Tract No. 16196, a distance of 30 feet to a line parallel with and distant 30 feet northeasterly, measured at right angles from the northeasterly line of said Tract No. 16670; thence northwesterly along said parallel line 193.47 feet to a line parallel with and distant 60 feet northeasterly, measured at right angles from the southeasterly prolongation of the straight northangles from the southeasterly prolongation of the straight north-easterly line of Lot 6 in said Tract No. 16670; thence northwester-ly along said last mentioned parallel line 94.46 feet to a point of tangency in a curve concave to the East having a radius of 20 feet and being tangent at its point of ending to a line parallel with and being tangent at its point of ending to a line parallel with and distant 20 feet southeasterly, measured at right angles from the northeasterly prolongation of the northwesterly line of said Tract No. 16670; thence northerly along said curve an arc distance of 36.02 feet to said point of ending in said last mentioned par-allel line; thence northwesterly, at right angles to said last mentioned parallel line 20 feet to said northeasterly prolongation of the northwesterly line of Tract No. 16670; thence southwesterly along said northeasterly prolongation 27.90 feet to the northeast-erly line of said Tract No. 16670; thence southeasterly plang said erly line of said Tract No. 16670; thence southeasterly along said

E-122

northeasterly line to the point of beginning.

EXCEPTING therefrom a strip of land, 1 foot wide, lying westerly of and contiguous to the following described line: Beginning at the intersection of the northwesterly line of said Tract No. 16196 with a line parallel with and distant 30 feet northeasterly, measured at right angles from the northeasterly line of said Tract No. 16670; therea parthwesterly along said parallel line 192 h7 foot to a line thence northwesterly along said parallel line 193.47 feet to a line parallel with and distant 60 feet northeasterly, measured at right angles from the southeasterly prolongation of the straight northeasterly line of Lot 6 in said Tract No. 16670; thence northwesterly along said last mentioned parallel line 94.46 feet to a point of tangency in a curve concave to the East having a radius of 20 feet and being tangent at its point of ending to a line parallel with and distant 20 feet southeasterly, measured at right angles from the northeasterly prolongation of the northwesterly line of said Tract No. 16670; thence northerly along said curve an arc distance of 36.02 feet to said point of ending in said last mentioned parallel line; thence northwesterly, at right angles to said last mentioned parallel line 20 feet to said northeasterly prolongation of the northwesterly line of Tract No. 16670. Accepted by City of Los Angeles, September 18, 1952

#3683 Copied by Schneider, November 18, 1952; Compared by Rose

32

PLATTED ON INDEX MAP NO.

PLATTED ON CADASTRAL MAP NO.

PLATTED ON ASSESSOR'S BOOK NO.

CHECKED BY

CROSS REFERENCED BY Lacy 12-15-52

BY

BY

BY

Recorded in Book 39920 Page 428, Official Records, Sept. 24, 1952 Wally Ella Askam, a widow Grantor: Grantee: <u>City of Los Angeles</u> Nature of Conveyance: Permanent Easement Date of Conveyance: July 16, 1952 \$1.00 Consideration: Granted for: Public Street Purposes

Description: All that portion of Lot 21, Tract No. 1875, as per map recorded in Book 19, Page 38 of Maps, in the office of the County Recorder of Los Angeles County bounded and described as follows: Beginning at the southwesterly corner of said lot; thence easterly along the southerly line of said lot to the easterly line of the westerly 125 feet thereof; thence northerly along said easterly line to the northerly line of the southerly 30 feet of said lot; thence westerly along said northerly line 80 feet, more or less, to a point of tangency in a curve concave to the northeast, having a radius of 15 feet and being tangent at its point of ending to the easterly line of the westerly 30 feet of said lot; thence northwest-erly along said curve an arc distance of 23.56 feet to said point of ending in said last mentioned easterly line; thence westerly at right angles to said last mentioned easterly line a distance of 30 feet to said westerly line of Lot 21; thence southerly along said westerly line 45 feet more or less to the point of beginning. Accepted by City of Los Angeles, September 18, 1952 #3685 Copied by Schneider, November 18, 1952; Compared by Rose

PLATTED ON INDEX MAP NO. BY PLATTED ON CADASTRAL MAP NO. BY PLATTED ON ASSESSOR'S BOOK NO. BY CHECKED BY

CROSS RECERENCED BY Lacy 12-4-52

125

126 Recorded in Book 39920 Page 432, Official Records, Sept. 24, 1952 Grantor: Jack D. Allenberg and Ava Allenberg, h/w, as j/t Grantee: <u>City of Los Angeles</u> Nature of Conveyance: Permanent Easement Date of Conveyance: June 25, 1952 Consideration: \$1.00 Granted for: <u>Public Street Purposes</u> Description: The southerly 30 feet of the easterly 112 feet of the westerly 237 feet of Lot 21, Tract No. 1875, as per map recorded in Book 19, Page 38 of Maps, in the office of the County Recorder of Los Angeles County. Accepted by City of Los Angeles, September 18, 1952 #3686 Copied by Schneider, November 18, 1952; Compared by Rose PLATTED ON INDEX MAP NO. BY PLATTED ON CADASTRAL MAP NO. BY PLATTED ON ASSESSOR'S BOOK NO. BY CHECKED BY CROSS REFERENCED BY Lacy 12-4-52 Recorded in Book 39920 Page 435, Official Records, Sept. 24, 1952 Grantor: R. H. Osborn and Carol M. Osborn, h/w, as j/t Grantee: <u>City of Los Angeles</u> Nature of Conveyance: Permanent Easement July 19, 1952 Date of Conveyance: Consideration: \$1.00 Granted for: <u>Public Street Purposes</u> Description: The southerly 30 feet of the easterly 100 feet of the westerly 487 feet of Lot 21, Tract No. 1875, as per map recorded in Book 19, Page 38 of Maps, in the office of the County Recorder of Los Angeles County. Accepted by City of Los Angeles, September 18, 1952¢ #3687 Copied by Schneider, November 18, 1952; Compared by Rose PLATTED ON INDEX MAP NO. BY PLATTED ON CADASTRAL MAP NO. BY 284 BY PLATTED ON ASSESSOR'S BOOK NO. CHECKED BY CROSS REFERENCED BY Lacy 12-4-52 Recorded in Book 39920 Page 439, Official Records, Sept. 24, 1952 Grantor: Paul J. Cox and Ethel L. Cox, h/w Grantee: <u>City of Los Angeles</u> Nature of Conveyance: Permanent Easement Date of Conveyance: July 2, 1952 Donsideration: \$1.00 **Bublic Street Purposes** Granted for: Description: The southerly 30 feet of the easterly 100 feet of the westerly 587 feet of Lot 21, Tract No. 1875, as per map recorded in Book 19, Page 38 of Maps, in the office of the County Recorder of Los Angeles County. Accepted by City of Los Angeles, September 18, 1952 #3688 Copied by Schneider, November 18, 1952; Compared by Rose PLATTED ON INDEX MAP NO. BY 1 PLATTED ON CADASTRAL MAP NO. BY PLATTED ON ASSESSOR'S BOOK NO. BY CHECKED BY CROSS REFERENCED BY Lacy 12-4-52 E-122

Recorded in Book 39920 Page 443, Official Records, Sept. 24, 1952 Joseph G. Sells and Margie E. Sells, his wife Grantor: Grantee: <u>City of Los Angeles</u> Nature of Conveyance: Permanent Easement Date of Conveyance: July 15, 1952 Consideration: \$1.00 Granted for: <u>Public Street Purposes</u> Description: The southerly 30 feet of the easterly 100 feet of the westerly 687 feet of Lot 21, Tract No. 1875, as per map recorded in Book 19, Page 38 of Maps, in the office of the County Recorder of Los Angeles County. Accepted by City of Los Angeles, September 18, 1952 #3689 Copied by Schneider, November 18, 1952; Compared by Rose PLATTED ON INDEX MAP NO. BY PLATTED ON CADASTRAL MAP NO. BY PLATTED ON ASSESSOR'S BOOK NO. BY CHECKED BY CROSS REFERENCED BY Lacy 12-4-52 Recorded in Book 39920 Page 347, Official Records, Sept. 24, 1952 Grantor: William G. Lauesen and Helen M. Lauesen, h/w Grantee: <u>City of Los Angeles</u> Nature of Conveyance: Permanent Easement Date of Conveyance: August 8, 1952 Consideration: \$1.00 Granted for: <u>Public Street Purpeses</u> Description: The southerly 30 feet of the easterly 100 feet of the westerly 787 feet of Lot 21, Tract No. 1875, as per map recorded in Book 19, Page 38 of Maps, in the office of the County Recorder of Los Angeles County. Accepted by City of Los Angeles, September 18, 1952 #3690 Copied by Schneider, November 18, 1952; Compared by Rose PLATTED ON INDEX MAP NO. BY PLATTED ON CADASTRAL MAP NO. BY 284 PLATTED ON ASSESSOR'S BOOK NO. BY-CHECKED BY CROSS REFERENCED BY 12-4-52 Lacy Recorded in Book 39928 Page 80, Official Records, Sept. 25, 1952 Grantor: Harley C. Granart and Laura L. Granart, h/w Grantee: <u>City of Los Angeles</u> Nature of Conveyance: Grant Deed Date of Conveyance: July 1, 1952 Consideration: \$10.00 <u>Public Street Purposes</u> The southerly 20 feet of Lot 36, Hollywood Park Place, as per map recorded in Book 7, Pages 62 and 63 of Maps, in the office of the County Recorder of Los Angeles Granted for: Description: County TO BE USED FOR PUBLIC STREET PURPOSES. Accepted by City of Los Angeles, September 19, 1952 #378 Copied by Schneider, November 18, 1952; Compared by Rose PLATTED ON INDEX MAP NO. BY PLATTED ON CADASTRAL MAP NO. BY 900 PLATTED ON ASSESSOR'S BOOK NO. BY Lacy 12-4-52 E-122 CHECKED BY CROSS REFERENCED BY

Recorded in Book 39932 Rage 286, Official Records, Sept. 25, 1952

## RESOLUTION

LACY

12-4-52

WHEREAS, Lots 39 and 40, Tract No. 16096, recorded in Book 413, Pages 35 and 36, of Maps, Records of Los Angeles County, were offered for dedication for public use for street purposes by said Tract, the dedication to be completed at such time as the Countil shall the dedication to be completed at such time as the council shall accept same for public street purposes; and NOW THEREFORE BE IT RESOLVED, that the former action of the City Council in rejecting said offer to dedicate is hereby rescinded and that the City of Los Angeles hereby accepts said Lot 39 and the southerly 149.94 feet of Lot 40, said Tract No. 16096, as public street to be known as Costello Avenue, and BE IT FURTHER RESOLVED, that the Director of the Bureau of Right of Way and Land of the City of Los Angeles is hereby directed to record Way and Land of the City of Los Angeles is hereby directed to record a certified copy of this resolution in the office of the County Recorder of Los Angeles County, State of California. I HEREBY CERTIFY that the foregoing resolution was adopted by the Council of the City of Los Angeles at its meeting of August 27, 1952. WALTER C. PETERSON, CITY CLEE By J. F. Schwartzlose, Deput #3314 Copied by Schneider, November 18, 1952; Compared by Röse CITY CLERK Deputy PLATTED ON INDEX MAP NO. BY PLATTED ON CADASTRAL MAP NO. BY 670 PLATTED ON ASSESSOR'S BOOK NO. BY CHECKED BY CROSS REFERENCED BY Recorded in Book 39926 Page 294, Official Records, Sept. 25, 1952 Grantor:: John H. Alvord and Bertha B. Alvord, h/w Grantee: <u>City of Los Angeles</u> Nature of Conveyance: Grant Deed September 1, 1951 Date of Conveyance: C.F. 455 Consideration: \$10.00 Granted for: <u>Public Street Purposes</u> Description: All that portion of Lot 1, in Block Two, Bonita Vista Tract No. 1, as per map recorded in Book 2, Page 41, of Maps, in the office of the County Recorder of Los Angeles County, bounded and described as follows: Beginning at the intersection of the westerly line of Hoover Street, 50 feet wide, as said westerly line is described in final judgment had in Case No. 47956 of the Superior Court of the State of California, in and for the County of Los Angeles, (A certi-fied copy of said judgment is recorded in Book 3036, Page 20 of Deeds, in the office of the County Recorder of said County), with the southerly line of Eighth Street, 80 feet wide, said southerly line being a line parallel with and distant 10 feet southerly measur-ed at right angles from the northerly line of said Lot 1; thence Public Street Purposes Granted for: line being a line parallel with and distant 10 feet southerly measured at right angles from the northerly line of said Lot 1; thence southerly along said westerly line of Hoover Street to the southerly line of said Lot 1; thence westerly along said last mentioned southerly line 10 feet to a point in a line parallel with and distant 10 feet westerly measured at right angles from said westerly line of Hoover Street; thence northerly along said last mentioned parallel line to a point distant thereon 10 feet southerly from said southerly line of Eighth Street; thence northwesterly in a direct line to a point in said last mentioned southerly line distant there on 20 feet westerly from the point of beginning; thence easterly along said last mentioned southerly line 20 feet to the point of beginning. Including all right, title and interest of the Grantor beginning. Including all right, title and interest of the Grantor in and to any public street abutting the above described parcel of TO BE USED FOR PUBLIC STREET PURPOSES. land. Accepted by City of Los Angeles, September 19, 1952 #374 Copied by Schneider, November 18, 1952; Compared by Rose E-122

PLATTED ON INDEX MAP NO.BYPLATTED ON CADASTRAL MAP NO.BYPLATTED ON ASSESSOR'S BOOK NO.9/5BYCROSS REFERENCED BYLacy 12-15-52

Recorded in Book 39928 Page 84, Official Records, Sept. 25, 1952 Grantor: Union Oil Company of California, a corp. Grantee: <u>City of Los Angeles</u> Nature of Conveyance: Quitclaim Deed Date of Conveyance: May 5, 1952 Consideration: \$1.00 Granted for: Description: All right title and interest in and to all that por-

tion of Lot 1, in Block Two, Bonita Viata Tract No. 1, as per map recorded in Book 2, Page 41, of Maps, in the office of the County Recorder of Los Angeles County, bounded and described as follows: Beginning at the intersection of the westerly line of Hoover Street, 50 feet wide, as said westerly line is described in final Judgment had in Case No. 47956 of the Superior Court of the State of California, in and for the County of Los Angeles, (A Certified Copy of said Judgment is recorded in Book 3036, Page 20, of Deeds, in the office of the County Recorder of said County), with the southerly line of Eighth Street, 80 feet wide, said southerly line being a line parallel with and distant 10 feet southerly measured at right angles from the northerly line of said Lot 1; thence southerly along said westerly line of Hoover Street to the southerly line 10 feet to a point in a line parallel with and distant 10 feet westerly measured at right angles from said westerly line of Hoover Street; thence northerly along said last-mentioned parallel line to a point distant thereon 10 feet southerly from said southerly line of Eighth Street; thence northwêsterly in a direct line to a point in said last-mentioned southerly line of Eighth Street; thence northwêsterly in a direct line to a point in said last-mentioned southerly line of feet westerly from the point of beginning; thence easterly along said last-mentioned southerly line 20 feet to the point of beginning. Accepted by City of Los Angeles, September 19, 1952 #376 Copied by Schneider, November 18, 1952; Compared by Rose

PLATTED ON INDEX MAP NO.BYPLATTED ON CADASTRAL MAP NO.BYPLATTED ON ASSESSOR'S BOOK NO.915BYCROSS REFERENCED BYLacy 12-15-52

Recorded in Book 39998 Page 380, O.R., October 3, 1952; #1747 Grantor: Idamae Ridgway, a married woman, Claribel Lippman, a married woman, and Christina Lanthier, a widow Grantee:1 <u>City of Los Angeles</u> Nature of Conveyance: Grant Deed Date of Conveyance: July 8, 1952 Granted for: <u>Public Street Purposes</u> Description: The southerly 20 feet of Lot 35, Hollywood Park Place, as per map recorded in Book 7, Pages 62 and 63 of Maps in the office of the County Recorder of Los Angeles County. TO BE USED FOR PUBLIC STREET PURPOSES. Accepted by City of Los Angeles, September 30, 1952 Copied Nov. 28, 1952.

E-122

Recorded in Book 39924 Page 319, Official Records, Sept. 25, 1952 Grantor: Paul W. Pence and Mabel R. Pence, h/w Grantee: <u>City of Los Angeles</u> Nature of Conveyance: Grant Deed Date of Conveyance: June 26, 1952 Consideration: \$10.00 Public Street Purposes Granted for: That portion of Lot 38, Hollywood Park Place, as per map recorded in Book 7, Pages 62 and 63 of Maps, in the office of the County Recorder of Los Angeles Description: County, lying southerly of the following described line: Beginning at the intersection of a line paral-lel with and distant 20 feet northerly from the northerly line of Franklin Avenue, 60 feet wide, shown as Franklin St. on said map of Hollywood Park Place, with a line which is normal to and passes through a point on the center line of said Franklin Avenue, distant westerly along said center line 109.15 feet from the southerly pro-longation of the center line of that portion of Franklin Circle, 30 feet wide, extending northerly from said Franklin Avenue, said point of intersection being the beginning of a curve concave to the north tangent to said parallel line and having a radius of 551.36 feet; thence easterly along said curve to a point distant on said curve 3.65 feet westerly from the easterly line of said Lot 38 thence 3.65 feet westerly from the easterly line of said Lot 38; thence northeasterly in a direct line to a point in said easterly line 33.11 feet northerly from the southeasterly corner of said Lot. TO BE USED FOR PUBLIC STREET PURPOSES. Accepted by City of Los Angeles, September 19, 1952 #203 Copied by Schneider, November 18, 1952; Compared by Rose PLATTED ON INDEX MAP NO. BY PLATTED ON CADASTRAL MAP NO. BY PLATTED ON ASSESSOR'S BOOK NO. 900 RY CHECKED BY CROSS REFERENCED BY Lacy 12-4-52 Recorded in Book 39950 page 242, O.R., Sept. 29, 1952; #1947 Grantor: The City of Los Angeles and the Department of Water and Power of the City of Los Angeles Grantee: The Board of Public Works of the City of Los Angeles Nature of Conveyance: Grant Deed Date of Conveyance: January 2, 1948 *Por Vacated Ord* 111570 Granted for: <u>Public Street</u> and <u>Highway Purposes</u> Description: The right to open, construct, improve and maintain a public street and highway on, over and across said real property situate in the County of Los Angeles, State of California more particularly described of Nature of Conveyance: Grant Deed State of California, more particularly described as follows: Those portions of those certain parcels of follows: Those portions of those certain parcels of land in the Rancho Cienega O'Paso de la Tijera, as per map recorded in Bobk 1, page 259 of Patents, records of Los Angeles County, vested in the City of Los Angeles, by deeds recorded in Book 23737, page 365 in Book 23916 page 141 and in Book 23661, page 417 all Official Records of said County, included within a strip of land, 84 feet wide, extending from the southerly line of the right of way, 50 feet wide, of the Southern Pacific Railroad Company, described in deed to the Los Angeles and Independence Railroad Company; trecorded in Book 131, page 228 of Deeds, Records of said County to the northerly line of Rodeo Road as shown on map of Tract No. 11626, recorded in Book 254, pages 17 and 18 of Maps, Records of said County, and lying 42 feet on each side of the following described center line: 42 feet on each side of the following described center line:

LACY 12-16-5

Beginning at the intersection of the southerly line of said right m of way, 50 feet wide, of the Southern Pacific Railroad Company, with the southwesterly prolongation of the center line of that portion of Hauser Boulevard, 60 feet wide, extending southwesterly in from Homeside Avenue; thence southwesterly along said southwesterly prolongation 254.39 feet to the beginning of a tangent curve, concave to the Southeast, having a radius of 1000 feet and being tangent at its point of ending to the northerly prolongation of the center line of that portion of Hauser Boulevard, 80 feet wide, extending southerly from Rodeo Road; thence southwesterly along said tangent curve an arc distance of 273.10 feet to said northerly prolongation; thence southerly along said northerly prolongation 92.47 feet to the easterly prolongation of the center line of Rodeo Road, 100 feet wide. Also, that portion of said Rancho Cienega O'Paso de la Tijera bounded and described as follows: Beginning at the intersection of the northerly line of said Rodeo Road with a line parallel with and distant 42 feet westerly, measured at right angles from the northerly prolongation of the center line of that portion of Hauser Boulevard, 80 feet wide, extending southerly from said Rodeo Road; thence northerly along said parallel line, 19.26 feet to the beginning of a tangent curve, concave to the Northwest, having a radius of 20 feet and being tangent at its point of ending to said northerly line of Rodeo Road; thence southwesterly along said tangent curve an arc distance of 30.66 feet to said northerly line; thence easterly along said northerly line 19.26 feet to the point of beginning; Gonditions Not Copied

Accepted by the Board of Public Works of the City of L.A., Sept.15'52 Copied, November 20, 1952

Recorded in Book 39950 page 171, O.R., September 29, 1952; #1942 Grantors: Alex Garcia Primero and Jessie Primero, husband and wife Grantee: <u>City of Los Angeles</u> Nature of Conveyence: Permanent Fasement

Nature of Conveyance: Permanent Easement

Date of Conveyance: August 20, 1952 Granted for: <u>Public Street Purposes</u>

Description:

acy 12-452

2CY 17-4-52

<u>Public Street Purposes</u> All thatportion of the southwesterly 1/2 of Widney Street, 60 feet wide, shown on map of the Porter Land & Water Co's Resurvey of the Town of San Fernando, as per map recorded in Book 34 pages 65 and 66 of Miscellaneous Records, in the office of the

and 66 of Miscellaneous Records, in the office of the County Recorder of Los Angeles, County, and vacated by ordinance of the Board of Supervisors of said County, dated August 14, 1911 and filed in the office of said Board, lying between the northeaster ly prolongation of the southeasterly line of Lot 1 and the northeasterly prolongation of the northwesterly line of Lot 2, Block 116 in said Porter Land & Water Co's Resurvey of the Town of San Fernando.

Accepted by City of Los Angeles, September 23, 1952 Copied, November 20, 1952

Recorded in Book 39950 page 175, O.R., Sept. 29, 1952; #1943 Grantors: Faustino Velasquez and Francisca S. Velasquez, h/w Grantee: <u>City of Los Angeles</u> Nature of Conveyance: Easement-permanent Date of Conveyance: September 3, 1952 Granted for: <u>Public Street Purposes</u> Description: All that portion of the northwasterly 1/2 of Widney Street, 60 feet wide, shown on map of the Porter Land

R-128

and Water Co's resurvey of the Town of San Fernando, as per map recorded in Book 34 pages 65 and 66 of Miscellaneous Records, in the office of the County Recorder of Los Angeles County, and vacated by Ordinance of the Board of Supervisors of said County, dated, August 14, 1911 and filed in the office of the said Board, lying between the southwesterly prolongation of the northwesterly line of Lot 21 and the southwesterly prolongation of the southeasterly line of Lot 27, Block 105 in said Porter Land & Water Co's resurvey of the Town of San Fernando.

Accepted by City of Los Angeles, September 23, 1952 Copied, November 20, 1952

Re-Recorded in Book 39960 Page 443, O.R., Sept. 30, 1952; #2522 Recorded in Book 39953 Page 400, O.R., September 29, 1952; #3401 Entered in Judgment Book 2439 Page 2, September 26, 1952 THE CITY OF LOS ANGELES, a ) municipal corporation, ) No. 582,642

Plaintiff, ) vs. ) FINAL ORDER OF CONDEMNATION MARY E. SHERWIN, et al., ) Parcels 1, 1.1, 2, 3, 4, 5, 6, <u>Defendants.</u>) 7, 8, and 9

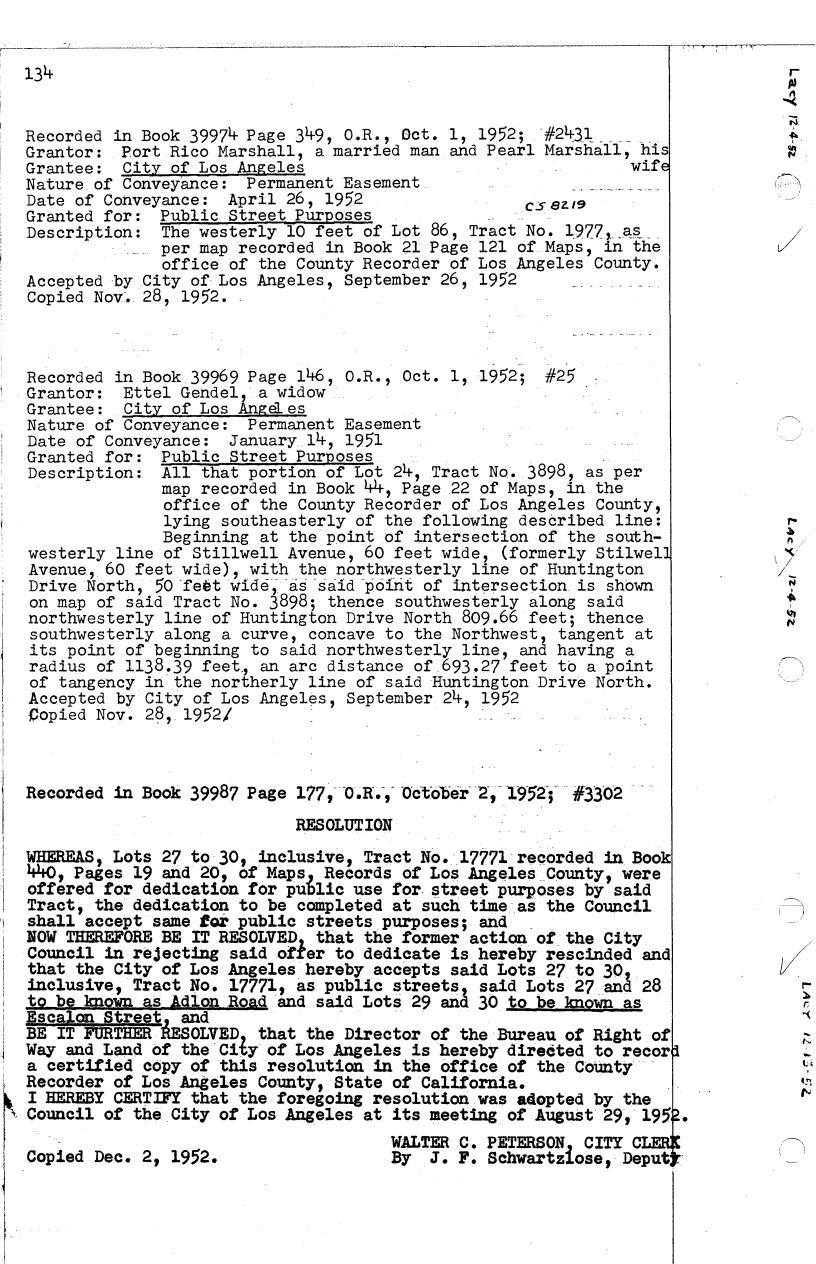
NOW, THEREFORE, IT IS HEREBY ORDERED, ADJUDGED AND DECREED: That t lands required for the widening of Glamis Street, adjacent to the southeasterly side thereof, between San Fernando Road and Eldorado That the Avenue, designated in the complaint as Parcels Nos. 1, 1.1, 2, 3, 4, 5, 6, 7, 8, and 9, and hereinafter descirbed, be, and the same are hereby condemned to the use of the Plaintiff, The City of Los Angeles, a municipal corporation, and to the use of the public for public street purposes of the City of Los Angeles, and dedicated to such use as a public street of the City of Los Angeles, and that the Plaintiff, The City of Los Angeles, a municipal corporation, shall be forever discharged and released from any and all liability for any damages which may hereafter accrue to the lands hereinafter described damages which may hereafter accrue to the lands hereinafter described by reason of the construction and maintenance of the aforesaid improvement described in Plaintiff's complaint on file herein. That the lands herein condemned for the aforesaid uses are situated in the City of Los Angeles, County of Los Angeles, State of California, and are more particularly described as follows: <u>PARCEL 1:</u> The northwesterly 30 feet of Lot 11, Gormon Tract, as per map recorded in Book 65, Page 2 of Maps in the office of the County Recorder of Los Angeles County. ALSO Those portions of Lots 10 and 11, said Gormon Tract bounded and described as follows: Beginning at a point in the northeasterly line of said Lot 10 distant along the northeasterly line of Lots 10 and 11 said Gormon Tract 50 feet southeasterly from the most northerly corner of said Lot 11; thence westerly along a curve concave to the south, tangent at its point of beginning to said northeasterly line of Lot 10 and having a radius of 20 feet, an arc length of 31.42 feet to a point of tangency in a line parallel with and distant 30 feet southeasterly measured at right angles from the northwesterly line of said Lot 11; thence north-easterly along said parallel line to the northeasterly line of said Lot 11; thence southeasterly along the northeasterly line of said Lots 11 and 10 to the point of beginning. The northwesterly 30 feet of Lot 12, Gormon Tract, as PARCEL 1.1: per map recorded in Book 65, page 2 of Maps, in the office of the County Recorder of Los Angeles County. PARCEL 2: The northwesterly 30 feet of Lot 13, Gormon Tract, as per map recorded in Book 65, Page 2 of Maps, in the office of the County Recorder of Los Angeles. The northwesterly 30 feet of Lot 14, Gormon Tract, as per PARCEL 3: map recorded in Book 65, Page 2 of Maps, in the office of the County Recorder of Los Angeles County. PARCEL 5: The northwesterly 30 feet of Lot 15, Gormon Tract, as per map recorded in Book 65, Page 2 of Maps, in the office of the County Recorder of Los Angeles County.

LACY 12-4-52

<u>PARCEL 5:</u> The northwesterly 30 feet of Lot 16, Gormon Tract, as per map recorded in Book 65, Page 2 of Maps, in the office of the County Recorder of Los Angeles County.
<u>PARCEL 6:</u> The northwesterly 30 feet of Lot 17, Gormon Tract, as per map recorded in Book 65, Page 2 of Maps, in the office of the County Recorder of Los Angeles County.
<u>PARCEL 7:</u> The northwesterly 30 feet of Lot 18, Gormon Tract, as per map recorded in Book 65, Page 2 of Maps, in the office of the County Recorder of Los Angeles County.
<u>PARCEL 7:</u> The northwesterly 30 feet of Lot 18, Gormon Tract, as per map recorded in Book 65, Page 2 of Maps, in the office of the County Recorder of Los Angeles County.
<u>PARCEL 8:</u> The northwesterly 30 feet of Lot 19; Gormon Tract, as per map recorded in Book 65; Page 2 of Maps, in the office of the County Recorder of Los Angeles County.
<u>PARCEL 8:</u> The northwesterly 30 feet of Lot 19; Gormon Tract, as per map recorded in Book 65; Page 2 of Maps, in the office of the County Recorder of Los Angeles County.
<u>PARCEL 8:</u> The northwesterly 30 feet of Lot 19; Gormon Tract, as per map recorded in Book 65; Page 2 of Maps, in the office of the County Recorder of Los Angeles County.
<u>PARCEL 9:</u> The northwesterly 30 feet of Lot 20, Gorman Tract, as <u>PARCEL 9:</u> The northwesterly 30 feet of Lot 20, Gorman Tract, as per map recorded in Book 65, Page 2 of Maps, in the office of the County Recorder of Los Angeles County. ALSO That portion of said Lot 20, Gormon Tract, bounded and described as follows: Beginning at a point in the southwesterly line of said Lot 20, distant there-on 45 feet southeasterly from the most westerly corner of said Lot; thence northerly along a curve concave to the east, tangent at its point of beginning to said southwesterly line of Lot 20 and having a radius of 15 feet, an arc distance of 23.56 feet to a point of tangency in a line parallel with and distant 30 feet southeasterly measured at right angles from the northwesterly line of said Lot 20, thence southwesterly along said parallel line to said southwesterly line of Lot 20; thence southeasterly along said last mentioned southwesterly line to the point of beginning. DATED: This 26 day of September, 1952. William R. Mc Kay Copied Nov. 25, 1952. Acting Presiding Judge of the Superior Cort Recorded in Book 39953 Page 407, 0.R., Sept. 29, 1952; #3402 Entered in Judgment Book 2438 Page 10, September 25, 1952 THE CITY OF LOS ANGELES, a municipal corporation, No. 584,508 Plaintiff, FINAL ORDER OF CONDEMNATION VS. RUTH NEWMAN, et al., Defendants. Parcels 1, 2, and 4. NOW, THEREFORE, IT IS HEREBY ORDERED, ADJUDGED, AND DECREED that the real properties and all improvements thereon pertaining to the realty required for public buildings and grounds, to be used as a Health Center, including Emergency Medical Facilities, located in the block northerly of Weddington Street and easterly of Tujunga Avenue, described in Paragraph IX of plaintiff's complaint on file herein, and designated as Parcels 1, 2, and 4, and hereinafter described, be, and the same are hereby condemned in fee to the use of the Plaintiff The City of Los Angeles a municipal componstion of the Plaintiff, The City of Los Angeles, a municipal corporation, and to the use of the public and dedicated to such public use for public buildings and grounds of The City of Los Angeles. That the real properties and all improvements thereon pertaining to the realty herein condemned in fee for the aforesaid use are located in the City of Los Angeles, County of Los Angeles, State of California, and are more particularly described as follows, to wit: <u>PARCEL 1:</u> Lot 17, Block 14, Lankershim, as per map recorded in Book 16, Pages 114 and 115 of Maps, in the office of the County Recorder of Los Angeles County. <u>PARCEL 2:</u> Lot 18, Block 14, Lankershim, as per map recorded in Book 16, Pages 114 and 115 of Maps, in the office of the County Recorder of Los Angeles County. <u>PARCEL 2:</u> Lot 18, Block 14, Lankershim, as per map recorded in Book 16, Pages 114 and 115 of Maps, in the office of the County Recorder of Los Angeles County. <u>PARCEL 4:</u> Lot 20, Block 14, Lankershim, as per map recorded in Book 16, Pages 114 and 115 of Maps, in the office of the County Recorder of Los Angeles County. realty herein condemned in fee for the aforesaid use are located in Recorder of Los Angeles County. DATED: This 25th day of September, 1952. Barnes Presiding Judge of the Superior Court Copied Nov. 25, 1952.

125-1-11 KOF1

133



Recorded in Book 39999 Page 415, O.R., October 3, 1952; #3610 Grantor: Thelma P. Pettiford, as administratrix of the Estate of Paul Pettiford, deceased City of Los Angeles Grantee: Nature of Conveyance: Permanent Easement CSB 1811-2 Date of Conveyance: April 28, 1952 Granted for: <u>Public Street Purposes</u> Description: The westerly 30 feet of Lots 175, 176, and 177, York Tract, as per map recorded in Book 8, Page 75 of Maps, in the office of the County Recorder of Los Angeles County; ALSO, All that portion of said Lot 175 bound-ed and described as follows: Beginning at the inter-section of the northerly line of said lot with the easterly line of the westerly 30 feet of said lot; thence southerly along said east-erly/9 feet; thence northeasterly in a direct line to a point in said northerly line, distant easterly thereon 5 feet from the point said northerly line, distant easterly in a direct line to a point in of beginning; thence westerly along said northerly line to the point of beginning. Accepted by City of Los Angeles, October 2, 1952 Copied.Dec. 2, 1952. Recorded in Book 39995 Page 149, O.R., October 3, 1952; #2841 Grantor: Los Angeles County Flood Control District Grantee: <u>The City of Los Angeles</u> Nature of Conveyance: Permanent Easement CSB 2019-2 Date of Conveyance: October 16, 1951 Public Street Purposes Those portions of "Los Angeles River Channel", as Granted for: Description: shown on map of Tract No. 8267, recorded in Book 102, pages 24 and 25, of Maps in the office of the Record-er of the County of Los Angeles, described in "Parcels 236 and 277" in a Final Judgment had in Superior Court Case No. 539872, recorded in Book 30196, page 260, of Official Re-cords in the office of said Recorder. Subject to all matters of record. Accepted by City of Los Angeles, March 25, 1952 Copied Dec. 2, 1952/ Recorded in Book 39995 Page 153, O.R., October 3, 1952; #2842 Grantor: Los Angeles County Flood Control District Grantee: <u>The City of Los Angeles</u> Nature of Conveyance: Permanent Easement <u>CSB 2019-2</u> Date of Conveyance: October 16, 1951 Granted for: <u>Public Street Purposes</u> Public Street Purposes Those portions of Lots 240 and 279 of "Plat showing Dividing line between the Land of J. B. Lankershim and Lots 234, 235, 236, 237 & 238 of the Lankershim Ranch Land and Water Co.", as shown on map recorded Description: Ranch Land and Water Co.", as shown on map recorded in Book 83, pages 11 and 12, of Miscellaneous Records, in the office of the Recorder of the County of Los Angeles, des-cribed in "Parcels 309, 1366 and 1368" in a Final Judgment had in Superior Court Case No. 539872, recorded in Book 29888, page 334, of Official Records in the office of said Recorder. Subject to all matters of record. Accepted by City of Los Angeles, March 25, 1952 Copied Dec. 2, 1952.

5

1-23-

LACY

LACY 1-28.558

1-28-53

135

# Recorded in Book 40022 Page 319, 0.R., October 7, 1952; #3804

### RESOLUTION

WHEREAS, Lots 33, 34 and 35, **Tract** No. 17771, recorded in Book 440, Pages 19 and 20, of Maps, Records of Los Angeles, County, were offered for dedication for public use for street purposes by said Tract, the dedication to be completed at such time as the Council shall accept the same for public street purposes; and NOW THEREFORE BE IT RESOLVED, that the former action of the City Council in rejecting said offer to dedicate is hereby rescinded and that the City of Los Angeles hereby accepts said Lots 33, 34 and 35, Tract No. 17771 as public street to be known as Hayvenhurst Avenue, BE IT FURTHER RESOLVED, that the Director of the Bureau of Right of Way and Land of the City of Los Angeles is hereby directed to record a certified copy of this Resolution in the office of the County Re-corder of Los Angeles County, State of California. corder of Les Angeles County, State of California. I HEREBY CERTIFY that the foregoing resolution was adopted by the Council of the City of Los Angeles at its meeting of August 27, 1952.

Copied Dec. 2, 1952.

WALTER C. PETERSON, CITY CLERK By J. F. Schwartzlose, Deputy LACY

n v

LACY 1-23-53

Recorded in Book 40022 Page 320, O.R., October 7, 1952; #3805

### RESOLUTION

WHEREAS, Lot 45, Tract No. 12692, recorded in Book 310, Pages 11 and 12, Lots 110 and 111, Tract No. 16577, recorded in Book 375, Pages 25 and 26, and Lots 42 and 43, Tract No. 17283, recorded in Book 434, Pages 37 and 38, all of Maps, Records of Los Angeles County, were offered for dedication for public use for street pur-poses by said Tracts, the dedication for public street purposes; NOW THEREFORE BE IT RESOLVED, that the former actions of the City Council in rejecting said offers to dedicate are hereby rescinded and that the City of Los Angeles hereby accepts as public street, the southerly 84 feet of said Lot 45, Tract No. 12692, to be known as Costello Avenue, Lot 111 and the westerly 130 feet of Lot 110, Tract No. 16577, to be known as Hart Street, and Lots 42 and 43, Tract No. 17283, to be known as Enadia Way, and BE IT FURTHER RESOLVED, that the Director of the Bureau of Right of Way and Land of the City of Los Angeles is hereby directed to record a certified copy of this resolution in the office of the County Re-corder of Los Angeles County, State of California. I HEREBY CERTIFY that the foregoing resolution was adopted by the Council of the City of Los Angeles at its meeting held August 29, Council of the City of Los Angeles at its meeting held August 29, 1952.

Copied Dec. 2, 1952.

WALTER C. PETERSON, CITY CLERK By J. F. Schwartzlose, Deputy

Recorded in Book 40016 Page 261, O.R., October 7, 1952; #3183 Grantor: Andrew Laier and Sydney S. Laier, h/w= <u>City of Los Angeles</u> Grantee: Nature of Conveyance: Permanent Easement Nature of Conveyance: Fermanent Basement Date of Conveyance: September 6, 1952 Granted for: <u>Public Street Purposes</u> Description: The easterly 17 feet of the northerly 55 feet of the southerly 315 feet of Lot 393, Tract No. 1000, as per map recorded in Book 19, Pages 1 to 34 of Maps, in the office of the County Recorder of Los Angeles County (said easterly 17 feet being measured westerly of and contiguous to the westerly line of Hazeltine Avenue as shown on said map. Accepted by City of Los Angeles, October 3, 1952 Copied Dec. 2, 1952. E-122

Recorded in Book 40022 Page 321, 0.R., October 7, 1952; #3806

## RESOLUTION

WHEREAS, Lots 13, 14, 15 and 16, Tract No. 16412, recorded in Book 419, pages 39 and 40, of Maps, Records of Los Angeles County, were offered for dedication for public use for street purposes by said Tract, the dedication to be completed at such time as the Council shall accept same for public street purposes; and NOW THEREFORE BE IT RESOLVED, that the former action of the City Council in rejecting said offer to dedicate is hereby rescinded and that the City of Los Angèles hereby accepts said Lots 13, 14, 15 and 16, Tract No. 16412, as public street, to be known as Longridge Avenue. and

Avenue, and BE IT FURTHER RESOLVED, that the Director of the Bureau of Right of Way and Land of the City of Los Angeles is hereby directed to record a certified copy of this resolution in the office of the County Recorder of Los Angeles County, State of California. I HEREBY CERTIFY that the foregoing resolution was adopted by the Council of the City of Los Angeles at; its meeting held August 29,

1952.

Copied Dec. 2, 1952.

13

シマコ

- 10

Э

2

トットイ

LAKY (

1-23-5-

WALTER C. PETERSON, CITY CLERK By F. J. Schwartzlose, Deputy

Recorded in Book 40022 Page 322, 0.R., October, 7, 1952; #3807

#### RESOLUTION

WHEREAS, Lots 58 to 61, inclusive, Tract No. 17147, recorded in Book 406, Pages 29 and 30, of Maps, Records of Los Angeles County, were offered for dedication for public use for street purposes by were offered for dedication for public use for street purposes by said Tract, the dedication to be completed at such time as the Council shall accept the same for public street purposes; and NOW THEREFORE BE IT RESOLVED, that the former action of the City Council in rejecting said offer to dedicate is hereby rescinded and that the City of Los Angeles hereby accepts said Lots 58 to 61, in-clusive, Tract No. 17147, as public streets, said Lots 58 and 59 to be known as Cohasset Street, and said Lots 60 and 61 to be known as Runnymede Street; and BE IT FURTHER RESOLVED, that the Director of the Bureau of Right of Way and Land of the City of Los Angeles is hereby directed to record a certified copy of this Resolution in the office of the County Recorder of Los Angeles County. State of California.

Recorder of Los Angeles County, State of California. I HEREBY CERTIFY that the foregoing Resolution was adopted by the Council of the City of Los Angeles at its meeting held September 5, 1952.

Copied Dec. 2, 1952.

WALTER C. PETERSON, CITY CLERK BY A. M. Morris, Deputy

Recorded in Book 40016 Page 265, O.R., October 7, 1952; #318 Grantor: Verne Daniel Tooch and Cloty Margaret Tooch, his wife Grantee: City of Los Angeles Grantee: <u>City of Los Angeles</u> Nature of Conveyance: Permanent Easement Date of Conveyance: September 12, 1952

Granted for: <u>Public Street Purposes</u> Description: The easterly 17 feet of the northerly 80 feet of the southerly 260 feet of Lot 393, Tract No. 1000, as per map recorded in Book 19, Pages 1 to 34 of Maps, in the office of the County Recorder of Los Angeles County (said easterly 17 feet being measured westerly of and contiguous to the westerly line of Hazeltine Avenue as shown on said map) on said map).

Accepted by City of Los Angeles, October 3, 1952 Copied Dec. 3, 1952.

# Recorded in Book 40022 Page 323, O.R., October 7, 1952; #3808

## RESOLUTION

WHEREAS, Lots 39 and 46, Tract No. 16801, recorded in Book 389, Pages 26, 27 and 28, of Maps, Records of Los Angeles County, were offered for dedication for public use for street purposes by said Tract, the dedication to be completed at such time as the Council shall accept same for public street purposes; and NOW THEREFORE BE IT RESOLVED, that the former action of the City Council in rejecting said offer to dedicate is hereby rescinded and that the City of Los Angeles hereby accepts said Lots 39 and 46, Tract No. 16801, as public street, to be known as White Oak Place, BE IT FURTHER RESOLVED, that the Director of the Bureau of Right of Way and Land of the City of Los Angeles is hereby directed to record a certified copy of this resolution in the office of the County Recorder of Los Angeles County, State pf California. I HEREBY CERTIFY that the foregoing resolution was adopted by the Council of the City of Los Angeles at its meeting of September 10, 1952.

Copied Dec. 3, 1952.

WALTER C. PETERSON, CITY CLERK By J. F. Schwartzlose, Deputy 50

12-23-5

in n

123-53

33

) LACY 122.5.

Recorded in Book 40022 Page 324, O.R., October 7, 1952; #3809

## RESOLUTION

WHEREAS, Lot 23, Tract No. 17544, recorded in Book 422, Pages 1 and 2, of Maps, Records of Los Angeles County was offered for dedication for public use for street purposes by said Tract, the dedication to be completed at such time as the Council shall accept same for public street purposes; and NOW THEREFORE BE IT RESOLVED, that the former action of the City Council in rejecting said offer to dedicate is hereby rescinded and that the City of Los Angeles hereby accepts said Lot 23, Tract No. 17544, as public street, to be known as Huston Street, and BE IT FURTHER RESOLVED, that the Director of the Bureau of Right of Way and Land of the City of Los Angeles is hereby directed fo record a certified copy of this resolution in the office of the County Recorder of Los Angeles County, State of California. I HEREBY CERTIFY that the foregoing resolution was adopted by the Council of the City of Los Angeles at its meeting of September 10, 1952.

Copied Dec. 3, 1952.

WALTER C. PETERSON, CITY CLERK By J. F. Schwartzlose, Deputy

Recorded in Book 40016 Page 176, O.R., October 7, 1952; #3186 Grantor: David E. Wycherley and Zella Wycherley, h/w Grantee: <u>City of Los Angeles</u> Nature of Conveyance: Permanent Easement Date of Conveyance: September 5, 1952 Granted for: <u>Public Street Purposes</u> Description: The easterly 17 feet of the southerly 130 feet of Lot 393, Tract No. 1000, as per map recorded in Book 19, Pages 1 to 34, inclusive, of Maps, in the office of the County Recorder of Los Angeles, (said easterly 17 feet being measured westerly of and contiguous to the westerly line of Hazeltine Avenue as shown on said map). Accepted by City of Los Angeles, October 3, 1952 Copied.Dec. 3, 1952.

Recorded in Book 40022 Page 325, 0.R., October 7, 1952; #3810

m4

h

5

LACY

1-25-93353

A Y

8-

LACY 1-28-53

## RESOLUTION

WHEREAS, Lots 10 and 11, Tract No. 16855, recorded in Book 384, Page 12, of Maps, Records of Los Angeles County, were offered for dedication for public use for street purposes by said Tract, the dedication to be completed at such time as the Council shall accept the same for public street purposes; and NOW THEREFORE BE IT RESOLVED, that the former action of the City Council in rejecting said offer to dedicate is hereby rescinded and that the City of Los Angeles hereby accepts said Lot 10 and the northerly 149.36 feet of Lot 11, Tract No. 16855 as public street to be known as Sunnyslope Avenue, and northerly 149.30 feet of hot II, fract no. hosy as public solution to be known as Sunnyslope Avenue, and BE IT FURTHER RESOLVED, that the Director of the Bureau of Right of Way and Land of the City of Los Angeles is hereby directed to record a certified copy of this Resolution in the office of the County Recorder of Los Angeles, County, State of California. I HEREBY CERTIFY that the foregoing resolution was adopted by the Council of the City of Los Angeles at its meeting held September 15. Council of the City of Los Angeles at its meeting held September 15, 1952. WALTER C. PETERSON, CITY CLERK By A. M. Morris, Deputy Copied.Dec. 3, 1952. Recorded in Book 40016 Page 192, O.R., October 7, 1952; #3185 Grantor: Donald John Mc Cormack, Sr. and Johanna Teresa Mc Cormack, Grantee: <u>City of Los Angeles</u> h/w Nature of Conveyance: Permanent Easement Date of Conveyance: September 12, 1952 Granted for: <u>Public Street Purposes</u> Public Street Purposes The easterly 17 feet of the southerly 50 feet of the Description: northerly 130 feet of the southerly 260 feet of Lot 393, Tract No. 1000, as per map recorded in Book 19, Pages 1 to 34 of Maps, in the office of the County Recorder of Los Angeles County, (said easterly 17 feet being measured westerly of and contiguous to the westerly line of Hazeltine Avenue as shown on said map). Accepted by City of Los Angeles, October 3, 1952 Copied Dec. 3, 1952. Recorded in Book 40032 Page 415, O.R., October 8, 1952; #3677 Grantor: Marguerite St. Onge, as her separate property Grantee: <u>City of Los Angeles</u> Nature of Conveyance: Permanent Easement Date of Conveyance: July 17, 1952 Granted for: <u>Public Street Purposes</u> Description: All that portion of Lot 9, Block 29, Los Angeles Land= and Water Co's. Subdivision of a part of Maclay Rancho, as per map recorded in Book 3, Pages 17 and 18 of Maps, in the office of the County Recorder of Los Angeles County bounded and described as follows: Beginning in the office of the County Recorder of Los Angeles County, bounded and described as follows: Beginning at a point in the northeasterly line of said Lot 9, distant thereon North 42° 27' West 232.85 feet from the easterly line of said lot; thence South 33° 36' West 142.76 feet; thence South 42° 27' East to a line parallel with and distant 40 feet southeasterly, measured at right angles from the southeasterly line of a strip of land, 20 feet wide, described in deed to the City of Los Angeles for public street purposes recorded in Book 6184, Page 45 of Official Records, in the office of the County Recorder of Los Angeles County; thence north-easterly along said parallel line to said northeasterly line of Lot 9: thence northwesterly along said northeasterly line to the point 9; thence northwesterly along said northeasterly line to the point of beginning; EXCEPTING therefrom, that portion described in deed to Charles P. Kakac and Violet Kakac, recorded in Book 15760, Page 385 of said Official Records; EXCEPTING also, that portion within the of said Official Records; EXCEPTING also, that p lines of any public street. Accepted by City of Los Angeles, October 3, 1952 Copied Dec. 4. 1952. E-122

Recorded in Book 40032 Page 300, O.R., October 8, 1952; #3678 Grantor: Will C. Mattson and Ann C. Mattson, h/w Grantee: <u>City of Los Angeles</u> Nature of Conveyance: Quitclaim Deed (Permanent Easement) Date of Conveyance: July 16, 1952 Granted for: <u>Public Street Purposes</u> FM 20075-1 Description: All right, title and interest in and to a permanent easement for public street purposes over all that portion of Lot 9, Block 29, Los Angeles Land and Water Co's. Subdivision of a part of Maclay Rancho, as per map recorded in Book 3, Pages 17 and 18 of in the office of the County Recorder of Los Angeles County, Maps, bounded and described as follows: Beginning at a point in the northeasterly line of said Lot 9, distant thereon North 42° 27' West 232.85 feet from the easterly line of said lot; thence South 33° 36' West 142.76 feet; thence South 42° 27' East to a line par-allel with and distant 40 feet southeasterly, measured at right angles from the southeasterly line of a strip of land, 20 feet wide, described in deed to the City of Los Angeles for public street pur-poses recorded in Book 6184, Page 45 of Official Records, in the office of the County Resorder of Los Angeles County; thence north-easterly along said parallel line to said northeasterly line of Lot easterly along said parallel line to said northeasterly line of Lot 9; thence northwesterly along said northeasterly line **to** the point of beginning; EXCEPTING therefrom, that portion described in deed to Charles P. Kakac and Violet Kakac, recorded in Book 15760, Page 385, of said Official Records; ALSO, All that portion of said Lot 9, bounded and described as follows: Beginning at the intersection of the northeasterly line of the land described in deed to Mike J. Kunkel and wife recorded in Book 1656, Page 204 of Official Records, in the office of said County Recorder, with the southeasterly line of the strip of land, 20 feet wide, described in deed to the City of Los Angeles for public street purposes recorded in Book 6184, Page 45 of said Official Records; thence northeasterly along said southeasterly line to the southwesterly line of the land described southeasterly line to the southwesterly line of the land described in deed to Charles A. Bridge and wife recorded in Book 11452, Page 309 of said Official Records; thence southeasterly along said south-westerly line to a line parallel with and distant 40 feet southeastwesterly line to a line parallel with and distant 40 feet southeast-erly, measured at right angles from said southwasterly line; thence southwesterly along said parallel line to said northeasterly line; thence northwesterly along said northeasterly line to the point of beginning. ALSO, All that portion of said Ept 9, included between the northeasterly prolongations of the southeasterly line, and of the center line, of that portion of Sunland Boulevard, 80 feet wide, shown as Tomah Avenue on map of Tract No. 6929, as per map recorded in Book 74, Pages 51 and 52 of Maps, in the office of the County Recorder of Los Angèles County, and lying southwesterly of the southwesterly line of the land described in said deed to Mike J. Kunkel and wife: EXCEPT that portion within the lines of any public Kunkel and wife; EXCEPT that portion within the lines of any public street. Accepted by City of Los Angeles, October 3, 1952 Copied Dec. 4, 1952. Recorded in Book 40034 Page 198, O.R., October 8, 1952; Grantor: John J. Holzworth and Margaret Holzworth, h/w= Grantee: <u>City of Los Angeles</u> Nature of Conveyance: Permanent Easement #3653 Date of Conveyance: May 19, 1950 Granted for: <u>Public Street Purposes</u> Description: The easterly 10 feet of Lot 1, Melvin Place, as per map recorded in Book 11, Page 90 of Maps, in the office of the County Recorder of Los Angeles County. Accepted by City of Los Angeles, October 3, 1952 Copied.Dec. 4, 1952.

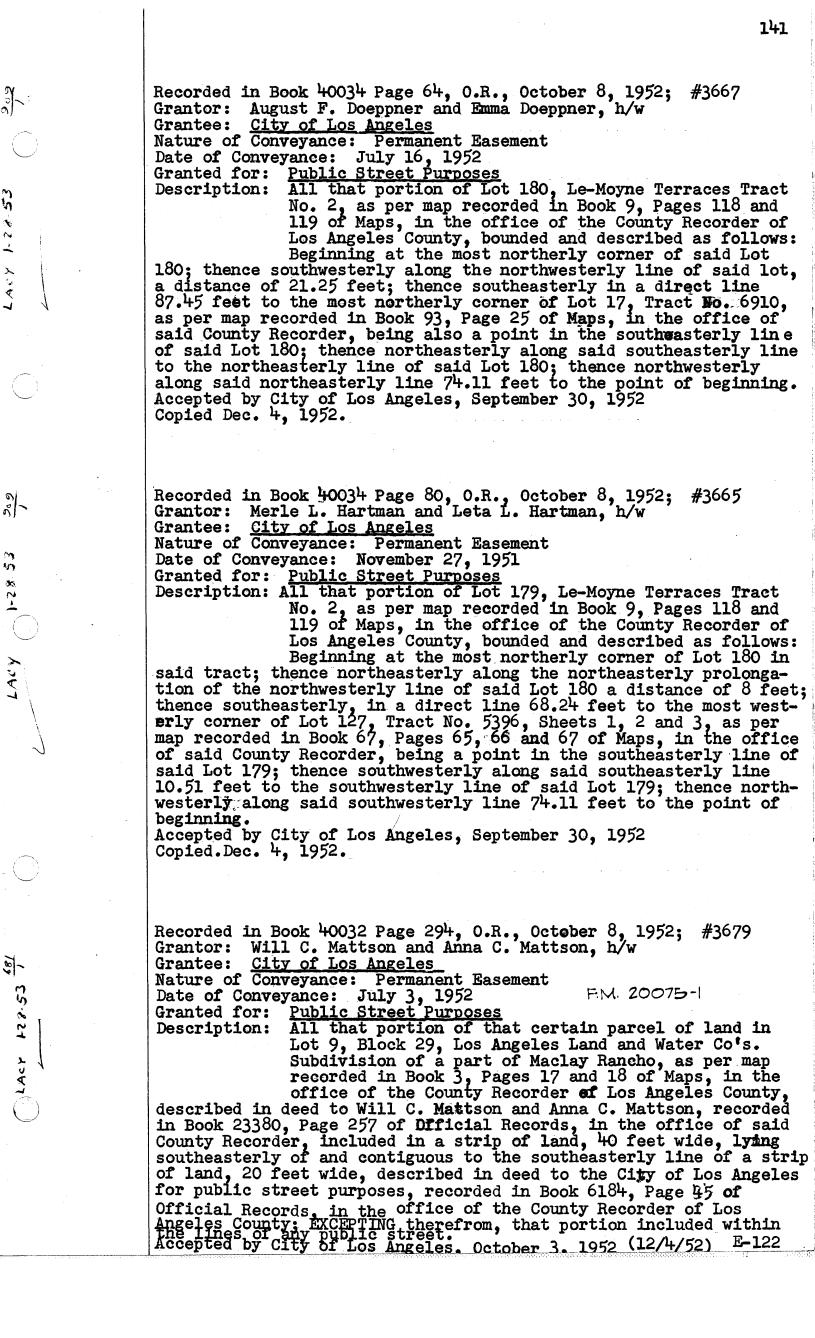
651

5

1-28

LACY

LACY 1-2



142 Recorded in Book 40034 Page 194, O.R., October 8, 1952; #3654 Grantor: John J. Holzworth and Margaret Holzworth, his wife <u>City of Los Angeles</u> Conveyance: Permanent Easement Grantee: Nature of Conveyance: Nature of Conveyance: Permanent Easement Date of Conveyance: May 19, 1950 Granted for: <u>Public Street Purposes</u> Description: The easterly 10 feet of Lot 2, Melvin Place, as per map recorded in Book 11, Page 90 of Maps, in the office of the County Recorder of Los Angeles County. Accepted by City of Los Angeles, October 3, 1952 Copied Dec. 4, 1952. Recorded in Book 40034 Page 189, O.R., October 8, 1952; #3656 The Faith Lutheran Church, a corp. Grantor: Grantor: The Faith Lutheran Church, a corp. Grantee: <u>City of Los Angeles</u> Nature of Conveyance: Permanent Easement Date of Conveyance: August 20, 1950 *CS 8079* Granted for: <u>Public Street Purposes</u> Description: The easterly 10 feet of Lot 3, Melvin Place, as per map recorded in Book 11, Page 90 of Maps, in the office of the County Recorder of Los Angeles County. Accepted by Sity of Los Angeles, October 3, 1952 Copied Dec. 4, 1952. Recorded in Book 40034 Page 140, 0.R., October 8, 1952; #3658 Grantor: Frank Gliozzi, an unmarried man ò Grantee: <u>City of Los Angeles</u> Nature of Conveyance: Permanent Easement Date of Conveyance: June 21, 1950 Granted for: <u>Public Street Purposes</u> CS 8079 The Easterly 10 feet of Lot 5, Block "E", Moneta Ave-Description: nue Home Tract, as per map recorded in Book 11, Page 56, of Maps, in the office of the County Recorder of Los Angeles County. -4 -Accepted by City of Los Angeles, October 3, 1952 Copied.Dec. 4, 1952. Recorded in Book 40034 Page 128, O.R., October 8, 1952; #3659 Grantor: Carmen Simone and Florence Simone, h/w Grantee: <u>City of Los Angeles</u> Nature of Conveyance: Permanent Easement Date of Conveyance: June 21, 1950 Granted for: <u>Public Street Purposes</u> Description:: The Easterly 10 feat of Lot 6 Block "F" Monete 1-28-53 Description:; The Easterly 10 feet of Lot 6, Block "E", Moneta Ave-nue Home Tract, as per map recorded in Book 11, Page 58, of Maps, in the office of the County Recorder of Los Angeles County. Accepted by City of Los Angeles, October 3, 1952 Copied Dec. 4, 1952 4 9 CY

Recorded in Book 40034 Page 109, O.R., October 8, 1952; #3661 Grantor: Laura G. Schwartz, a married woman and Moses H. Schwartz, her husband Grantee: <u>City of Los Angeles</u> Nature of Conveyance: Permanent Easement Date of Conveyance: June 21, 1950 Granted for: <u>Public Street Purposes</u> Description: The Easterly 10 feet of Lot 1, Block "F", Moneta Ave-nue Home Tract, as per map recorded in Book 11, Page 58 of Maps, in the office of the County Recorder of Los Angeles County. Accepted by City of Los Angeles October 3, 1952 CS 8079 Accepted by City of Los Angeles, October 3, 1952. Copied Dec. 4, 1952. Recorded in Book 40034 Page 96, O.R., October 8, 1952; #3663 Grantor: Victor Holmgren and Ida A. Holmgren, h/w City of Los Angeles Grantee: Nature of Conveyance: Permanent Easement Date of Conveyance: June 2, 1950 Granted for: <u>Public Street Purposes</u> Description: The Easterly 10 feet of Lot 3, Block "F", Moneta Avenue Home Tract, as per map recorded in Book 11, Page 58 of Maps, in the office of the County Recorder of Los Angeles County. Accepted by City of Los Angeles, October 3, 1952 Copied Dec. 4, 1952. Recorded in Book 40034 Page 90, 0.R., October 8, 1952; #3664 Grantor: Harry V. Knight, a widower Grantee: <u>City of Los Angeles</u> Nature of Conveyance: Permanent Easement Date of Conveyance: June 2, 1959 Granted for: <u>Public Street Purposes</u> Description: The Easterly 10 feet of Lots 4 and 5, Block "F", Moneta Avenue Home Tract, as per map recorded in Book 11, Page 58, of Maps, in the office of the County Re-corder of Los Angeles County. Accepted by City of Los Angeles, October 3, 1952. Copied Dec. 4, 1952, Recorded in Book 40041 page 247, O.R., October 9, 1952; #3301 RESOLUTION WHEREAS, Lots 150, 151 and 152, Tract No. 17545, recorded in Book 441, pages 4, 5, 6 and 7 of Maps, Records of Los Angeles County, were offered for dedication for public use for street purposes by said Tract, the dedication to be completed at such time as the Council shall accept the same for public street purposes; and NOW THEREFORE BE IT RESOLVED, that the former action of the City Council in rejecting said offer to dedicate is hereby res-cinded and that the City of Los Angeles hereby accepts, said Lots 150, 151 and 152, Tract No. 17545 as public streets, said Lot 150 and the westerly 8 feet of Lot 151 to be known as Noble Avenue, and said Lot 151, except the westerly 8 feet thereof, and said Lot 152 to be known as Romar Street, and E-122

درع

3

-28-1

رز. ح ۲

503

3

1-28

トマット

1-28-5303

LACY

1-2

トットレ

BE IT FURTHER RESOLVED, that the Director of the Bureau of Right of Way and Land of the City of Los Angeles is hereby directed to record a certified copy of this Resolution in the office of the County Recorder of Los Angeles County, State of California. I HEREBY CERTIFY that the foregoing Resolution was adopted by the Council of the City of Los Angeles at its meeting hold by the Council of the City of Los Angeles at its meeting held,

> WALTER C. PETERSON, CITY CLERK By A. M. Morris, Deputy

1-23-53

LANY 1-23-

Copied, Dec. 4, 1952

September 16, 1952

Recorded in Book 40041 page 248, O.R., October 9, 1952; #3302

## RESOLUTION

WHEREAS, Lots 47, 48 and 49, Tract No. 16694, recorded in Book 396, pages 2 and 3 of Maps, Records of Los Angeles County, were offered for dedication for public use for street purposes by said Tract, the dedication to be completed at such time as the

Council shall accept the same for public street purposes; and NOW THEREFORE BE IT RESOLVED, that the former action of the City Council in rejecting said offer to dedicate is hereby rescinded and that the City of Los Angeles hereby accepts said Lots 47, 48 and 49, Tract No. 16694 as public streets, and Lots 47 and 48 to be known as Rincon Avenue and said Lot 49 to be known as Amboy Avenue; and

BE IT FURTHER RESOLVED, that the Director of the Bureau of Right of Way and Land of the City of Los Angeles is hereby directed to record a certified copy of this Resolution in the office of the County Recorder of Los Angeles County, State of California. I HEREBY CERTIFY the foregoing resolution was adopted by the

Council of the City of Los Angeles at its meeting held, September 15, 1952.

WALTER C. PETERSON, CITY CLERK BY A. M. Morris, Deputy

Copied, Dec. 4, 1952

Recorded in Book 40041 page 249, O.R., October 9, 1952; #3303

## RESOLUTION

WHEREAS, Lot 37, Tract No. 14453, recorded in Book 411, pages 27 and 28 of Maps, Records of Los Angeles County, was offered for dedication for public use for street purposes by said Tract, the dedication to be completed at such time as the Council shall accept the same for public street purposes; and

NOW THEREFORE BE IT RESOLVED, that the former action of the City Council in rejecting said offer to dedicate is hereby rescinded and that the City of Los Angeles hereby accepts the easterly 485.54 feet of the westerly 648.06 feet of said Lot 37, Tract No.

14453 to be known as Vincennes Street; and BE IT FURTHER RESOLVED, that the Director of the Bureau of Right of Way and Land of the City of Los Angeles is hereby directed to record a certified copy of this Resolution in the office of the County Recorder of Los Angeles County, State of California. I HEREBY CERTIFY that the foregoing Resolution was adopted by the Council of the City of Los Angeles at its meeting held, September 17, 1952

WALTER C. PETERSON, CITY CLERK By A. M. Morris, Deputy

Copied, Dec. 4, 1952

Recorded in Book 40041 page 250, O.R., October 9, 1952; #3304

#### **RESOLUTION**

WHEREAS, Lot 34, Tract No. 13194, recorded in Book 330, pages 33 and 34 and Lot 11, Tract No. 17662, recorded in Book 423, pages 14 and 15, all of Maps, Records of Los Angeles County, were offered for dedication for public use for street purposes by said Tracts, the dedications to be completed at such time as the Council shall accept same for public street purposes; and NOW THEREFORE BE IT RESOLVED, that the former actions of the City Council in rejecting said offers to dedicate are hereby res-cinded and that the City of Los Angeles hereby accepts said Lot 34

cinded and that the City of Los Angeles hereby accepts said Lot 34 Tract No. 13194 and said Lot 11, Tract No. 17662, as public street

to be known as Lorne Street, and BE IT FURTHER RESOLVED, that the Director of the Bureau of Right of Way and Land of the City of Los Angeles is hereby directed to record a certified copy of this resolution in the office of the County Recorder of Los Angeles County. I HEREBY CERTIFY that the foregoing resolution was adopted by

the Council of the City of Los Angeles at its meeting of September 18, 1952 WALTER C. PETERSON, CITY CLERK

BY A. M. Morris, Deputy

Copied, Dec. 4, 1952

N 1

LACY

5

LACY

Recorded in Book 40041 page 251, O.R., October 9, 1952; #3305 RESOLUTION

WHEREAS, Lot 13, Tract No. 14507, recorded in Book 313, page 43 of Maps, Records of Los Angeles County, was offered for dedication for public use for street purposes by said Tract, the dedication to be completed at such time as the Council shall

accept the same for public street purposes; and NOW THEREFORE BE IT RESOLVED, that the former action of the City Council in rejecting said offer to dedicate is hereby rescinded and that the City of Los Angeles hereby accepts said Lot 13, Tract No. 14507, as public street to be known as Willis Avenue, and - BE IT FURTHER RESOLVED, that the Director of the Bureau of Right of Way and Land of the City of Los Angeles is hereby directed to record a certified copy of this Resolution in the officw of the

County Recorder of Los Angeles County, State of California. I HEREBY CERTIFY that the foregoing Resolution was adopted by the Council of the City of Los Angeles at its meeting held, September 17,m1952

Copied, Dec. 4, 1952

WALTER C. PETERSON, CITY CLERK BY A. M. Morris, Deputy

Recorded in Book 40041 page 252, O.R., October 9, 1952; #3306 RESOLUTION

WHEREAS, Lots 9 and 10, Tract No. 14087, recorded in Book 365, pages 34 and 35 of Maps, Records of Los Angeles County, were offered for dedication for public use for street purposes by said Tract, the dedication to be completed at such as the Council shall accept the same for public street purposes; and

NOW THEREFORE BE IT RESOLVED, that the former action of the City Council in rejecting said offer to dedicate is hereby rescinded and that the City of Los Angeles hereby accepts said Lots 9 and 10, Tract No. 14087 as public street, to be known as

Weddington Street, and BE IT FURTHER RESOLVED, that the Director of the Bureau of Right of Way and Land of the City of Los Angeles is hereby directed to record a certified copy of this Resolution in the office of the County Recorder of Los Angeles County, State of California. I HEREBY CERTIFY that the foregoing resolution was adopted by the Council of the City of Los Angeles at its meeting held,

September 16, 1952.

WALTER C. PETERSON, CITY CLERK By A. M. Morris, Deputy

<u>\_</u>

1-28-53

() 2acy

Copied, Dec. 4, 1952

Recorded in Book 40032 Page 290, O.R., October 8, 1952; #3681 Grantor: Claudia Gosnell, a widow, a sole surviving heir of E. O. Gosnell, also known as Eugene Olin Gosnell, deceased Grantee: <u>City of Los Angeles</u> Nature of Conveyance: Permanent Easement

Date of Conveyance: July 30, 1952 Granted for: <u>Public Street Purposes</u> Description: All that portion of Lot 9 Block 29, Los Angeles Land and Water Co's. Subdivision of a part of Maclay Rancho, in the County of Los Angeles and City of Los Angeles,

recorded in Book 3 Page 17 of Maps, in the office of the County Recorder of said County, bounded and des-cribed as follows: Beginning at the intersection of the northeasterly line of the land described in deed to Mike J. Kunkel and wife, recorded in Book 1656 Page 204, Official Records, in the office of County Recorder of said County, with the southwasterly line of the strip of land, 20 feet wide, described in deed to the City of Los Angeles for public street purposes, recorded in Book 6184 Page 45,, Official Records, in the office of the County Recorder of said County: thence Northeasterly along said southeasterly line to the County; thence Northeasterly along said southeasterly line to the County; thence Northeasterly along said southeasterly line to the southwesterly line of the land described in deed to Charles A. Bridge and wife, recorded in Book 11452 Page 309, Official Records, in the office of the Recorder of said County; thence southeasterly along said southwesterly line to a line parallel with and distant 40 feet southeasterly, measured at right angles from said southeast-erly line; thence southwesterly along said parallel line to said northeasterly line; thence northwesterly along said northeasterly line to the point of beginning. ALSO, All that portion of said Lot 9 included between the northeasterly prolongations of the southeast-9 included between the northeasterly prolongations of the southeast-erly line and of the center line, of that portion of Sunland Blvd., 80 feet wide, shown as Tomah Avenue on map of Tract No. 6929, in the County of Los Angeles, recorded in Book 74 Page 51 of Maps, in the office of the Recorder of said County; and lying southeasterly of the southwesterly line of the land described in said deed to Mike J. Kunkel and wife. EXCEPTING that portion within the lines of any public street. Conditions not copied.

Accepted by City of Los Angeles, October 3, 1952 Copied Dec. 5, 1952.

147 Recorded in Book 40034 Page 25, 0.R., October 8, 1952; #3672 Violet Kakac, a widow Grantor: Grantee: <u>City of Los Ángeles</u> Nature of Conveyance: Permanent Easement Date of Conveyance: July 18, 1952 Public Street Purposes All that portion of Lot 9, Block 29, of the Los Angeles Land and Water Co's. Subdivision of a part of Maclay Rancho, recorded in Book 3 Page 17 of Maps, in the office of the Recorder of Los Angeles, bounded and described as follows: Beginning at the inter-F.M. 20075-1 Granted for: Description: and described as follows: Beginning at the inter-section of the northeasterly line of said Lot 9 with the southeast-erly line of a strip of land 20 feet wide described in deed to the City of Los Angeles, for public street purposes, recorded in Book 6184 Page 45, Official Records, of said County; thence southwester-ly along said southeasterly line 140.57 feet to the southwesterly line of the land described in deed to Charles P. Kakac and Violet Kakac, recorded in Book 15760 Page 385, Official Records, of said County; thence southeasterly along said southwesterly line to a line parallel with and distant 40 feet southeasterly measured at right angles from said southeasterly line: thence northeasterly right angles from said southeasterly line; thence northeasterly along said parallel line to said northeasterly line of Lot 9; thence northwesterly along said northeasterly line to the point of begin-Conditions not copied. ning. Accepted by City of Los Angeles, October 3, 1952 Copied.Dec. 5, 1952. Recorded in Book 40057 Page 22, 0.R., October 10, 1952; #3717 Grantor: Josef Shaftel, a single man, as owner, and Mitchell Kovaleski, as trustee, and Sidney Sharp, as Beneficiary under the certain trust agreement recorded 3/22/48 in Book 26758, Page 133, Official Records Grantee: <u>City of Los Angeles</u> Nature of Conveyance: Permanent Easement 16-A Date of Conveyance: May 29, 1952 (F.M. 20046-2) Granted for: <u>Public Street Purposes</u> Description: Same as Document No. 3708, recorded in Book 39921, Page 259 of Official Records, September 24, 1952, Copied on Page 98. Accepted by City of Los Angeles, October 7, 1952 Copied Dec. 5, 1952. Recorded in Book 40053 Page 344, O.R., October 10, 1952; #1693 Pearl Coker, an unmarried woman City of Los Angeles Grantor: Grantee: Nature of Conveyance: Grant Deed Date of Conveyance: August 26, 1952 CSB 1811-2 Public Street Purposes The westerly 30 feet of Lots 3, 4, and 5, York Tract, as per map recorded in Book 8, Page 75 of Maps, in Granted for: Description: as per map recorded in BOOK 0, Page /5 of Maps, in the office of the County Recorder of Los Angeles County, also, All that portion of said Lot 5 bounded and described as follows: Beginning at the inter-section of the southerly line of said lot with the easterly line of the westerly 30 feet of said lot; thence northerly along said east-erly line 5 feet, thence southeasterly in a direct line to a point in said southerly line, distant easterly thereon 5 feet from the point of beginning: thence westerly along said southerly line to point of beginning; thence westerly along said southerly line to the point of beginning. TO BE USED FOR PUBLIC STREET PURPOSES. Accepted by City of Los Angeles, October 9, 1952 Copied Dec. 5, 1952. E-122

-10

ACK 1-28 53

LACY 1-29 53

LACY 1-29-53

Recorded in Book 40258 Page 203, O.R., November 7, 1952; #2568 Grantor: Pacific Electric Railway Company, a corp. Grantee: <u>City of Los Angeles</u> Nature of Conveyance: Quitclaim Easement

Date of Conveyance: May 14, 1952 SEE MAP ON OPPOSITE P. Granted for: <u>Public Highway</u> Description: The right to construct and maintain a highway upon SEE MAP ON OPPOSITE PAGE

**")** ta

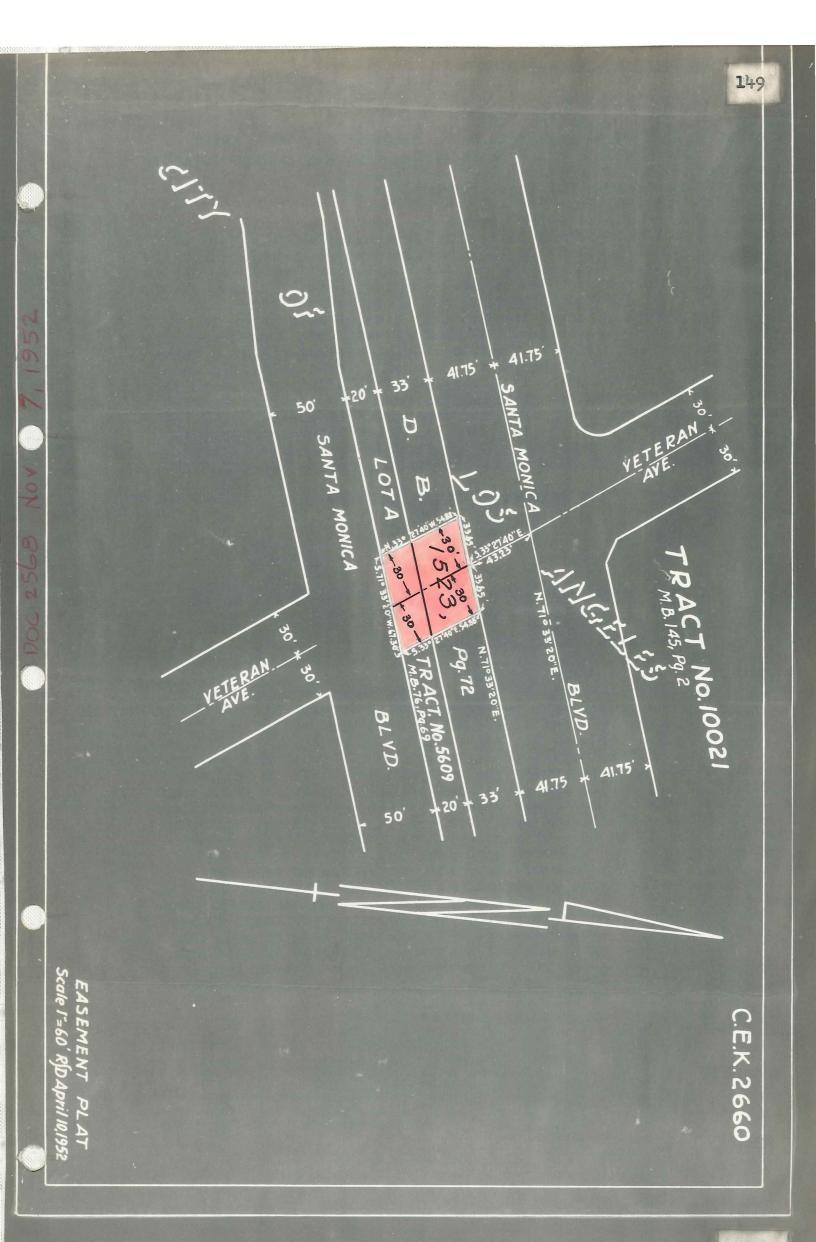
1-2.3-

1964

and across that certain parcel of land situated in the City of Los Angeles, County of Los Angeles, State of California, and lying within the railroad right of the city of Los Angeles, county of Los Angeles, board of California, and lying within the railroad right of way of first party, and described as follows: to-wit: All that portion of Lot A, Trast No. 5609, Sheets No. 13 to 16, as per map recorded in Book 76, Pages 68 to 71, inclusive, of Maps, in the office of the County Recorder of Los Angeles County, and of the Pacific Electric Railway Company's Right of Way, 33 feet wide, des-cribed in deed recorded in Book 1523, Page 72 of Deeds, in the office of the County Recorder of said County, bounded and described as follows: Commencing at the intersection of the southeasterly prolongation of the center line of Veteran Avenue, 60 feet wide, with the southwesterly prolongation of the center line of Santa Monica Boulevard, 83.5 feet wide, as said Veteran Avenue and Santa Monica Boulevard are shown on map of Tract No. 10021, recorded in Book 145, Pages 1 and 2 of Maps, in the office of the County Re-corder of said County (said center line of Santa Monica Boulevard having a bearing of North 71° 33' 20" East for the purposes of this description); thence South 33° 27' 40" East 43.23 feet to a point in the northwesterly line of said right of way, said last mentioned point being the TRUE POINT OF BEGINNING; thence North 71° 33' 20" East along said northwesterly line 33.65 feet to a point in a line parallel with and distant 30 feet northeasterly, measured at right angles from the southeasterly prolongation of that certain course heredrabue described as heaving a bearing of South 33° 27' 40" East angles from the southeasterly prolongation of that certain course hereinabove described as having a bearing of South 33° 27' 40" East and a length of 43.23 feet; thence South 33° 27' 40" East along said parallel line 54.88 feet to a point in the southeasterly line of said Lot A; thence South 71° 33' 20" West along said southeast-erly line 67.30 feet to a point in a line parallel with and distant 30 feet southwesterly, measured at right angles from the southeast erly line 67.30 feet to a point in a line parallel with and distant 30 feet southwesterly, measured at right angles from the southeast-erly prolongation of that certain course hereinabove described as having a bearing of South 33° 27' 40" East and a length of 43.23 feet; thence North 33° 27' 40" West along said last mentioned par-allel line and along its northwesterly prolongation, 54.88 feet to a point in said northwesterly line of said right of way; thence North 71° 33' 20" East along said northwesterly line 33.65 feet to the TRUE POINT OF BEGINNING. The above described parcel of land is shown colored RED on plat C.E.K. 2660 hereto attached and made a part hereof. part hereof.

This instrument is subject to all valid and existing contracts, leases, liens or encumbrances which may affect the said property, and the word grant as used herein shall not he construed as a covenant against the existence of any thereof. Conditions not copied.

Accepted by City of Los Angeles, November 7, 1952 Copied Dec. 5, 1952.



Recorded in Book 40056 Page 167, O.R., October 10, 1952; #3693 Grantor: Paul De Monte and Rose De Monte, h/w, and Anthony De Monte Grantee: City of Los Angeles Nature of Conveyance: Permanent Easement Date of Conveyance: July 28, 1952 Granted for: <u>Public Street Purposes</u> Description: The southerly 25 feet of the easterly 190.5 feet of Lot 3, Tract No. 1336, as per map recorded in Book 18, Pages 146 and 147 of Maps, in the office of the County Recorder of Los Angeles County. ALSO, All that portion of said Lot 3 bounded and described as follows: Begin-ning at the intersection of the easterly line of said lot with the northerly line of the southerly 25 feet of said lot; thence westerly along said northerly line 35 feet to a point of tangency in a curve concave to the northwest having a radius of 20 feet and being tangent at its point of ending to a line parallel with and distant 15 feet westerly, measured at right angles from said easterly line; thence northeasterly along said curve an arc distance of 31.42 feet to said point of ending in said parallel line; thence easterly at right angles to said parallel line 15 feet to said easterly line; thence southerly along said easterly line 20 feet to the point of beginning. Accepted by City of Los Angeles, October 7, 1952 Copied.Dec. 5, 1952. Recorded in Book 40056 Page 187, O.R., October 10, 1952; #3699 Grantor: Arthur F. Scharz and Annie W. Scharz, h/w City of Los Angeles Grantee: Nature of Conveyance: Permanent Easement Date of Conveyance: August 11, 1952 Granted for: <u>Public Street Purposes</u> Description: The southerly 25 feet, (being measured northerly of and contiguous to the northerly line of Victory Bouleand contiguous to the northerly line of victory Boule-vard, 50 feet wide,) of that portion of Lot 19, Tract No. 1000, as per map recorded in Book 19, Pages 1 to 34, inclusive, of Maps, in the office of the County Recorder of Los Angeles County, bounded and described as follows: Beginning at a point in the south line of said Lot 19, distant west 823.37 feet from the southeast corner of said lot; thence north par-allel with the west line of said lot, 649.55 feet; thence east par-allel with the south line of said lot, 161.50 feet; thence south parallel with the west line of said lot, 649.55 feet to the south line of said lot; thence west along the south line of said lot 161.50 feet to the point of beginning; EXCEPTING therefrom that por-tion described as follows: Beginning at a point in the south line of said Lot 19, distant west 741.87 feet from the southeast corner of said lot; thence north parallel with the west line of said lot 649.55 feet; thence east parallel with the south line of said lot, 80 feet; thence south parallel with the west line of said lot, 649.55 feet to the south line of said lot; thence west along the south line, 80 feet to the point of beginning. Accepted by City of Los Angeles, October 7, 1952 Copied Dec. 5, 1952.

AcY 1-29-

1-23

Acr

E-122

Recorded in Book 40056 Page 171, O.R., October 10, 1952; #3695 Grantor: Anthony De Monte, as his sole and separate property Grantee: <u>City of Los Angeles</u> Nature of Conveyance: Permanent Easement Date of Conveyance: July 28, 1952 Date of Conveyance: July 28, 1952 Granted for: <u>Public Street Purposes</u> Description: The southerly 25 feet of the westerly 217.5 feet of Lot 3, Tract No. 1336, as per map recorded in Book 18, Pages 146 and 147 of Maps, in the office of the County Recorder of Los Angeles County. ALSO, All that por-tion of said Lot 3 bounded and described as follows: Beginning at the intersection of the westerly line of said lot (said westerly line being the easterly line of that portion of Varna Ave-nue shown on map of Tract No. 8520, recorded in Book 107, Page 44 of said Maps) with the northerly line of the southerly 25 feet of said Lot: thence easterly along said northerly line 50 feet to a point of Lot; thence easterly along said northerly line 50 feet to a point of tangency in a curve concave to the northeast having a radius of 20 feet and being tangent at its point of ending to a line parallel with and distant 30 feet easterly, measured at right angles from said westerly line; thence northwesterly along said curve an arc distance of 31.42 feet to said point of ending in said parallel line; thence westerly at right angles to said parallel line 30 feet to said westerly line; thence southerly along said westerly line 20 feet to the point of beginning. Accepted by City of Los Angeles, October 7, 1952 Copied Dec. 8, 1952. Recorded in Book 40056 Page 179, O.R., October 10, 1952; #3697 Grantor: Anna M. Pullin, a married woman Grantee: <u>City of Los Angeles</u> Nature of Conveyance: Permanent Easement Date of Conveyance: August 6, 1952 Granted for: <u>Public Street Purposes</u> Bescription: The southerly 25 feet (being measured northerly of and contiguous to the northerly line of Victory Boulevard, contiguous to the northerly line of victory Boulevard, 50 feet wide), of that portion of Lot 19, Tract No. 1000, as per map recorded in Book 19, Pages 1 to 34, inclusive, of Maps, in the office of the County Record-er of Los Angeles County, bounded and described as follows: Begin-ning at a point in the southerly line of said Lot 19, distant there-on westerly 328.98 feet from the southeasterly corner of said lot, said point being the southwesterly corner of the land conveyed to on westerly 328.98 feet from the southeasterly corner of said lot, said point being the southwesterly corner of the land conveyed to John R. Hook and Laura S. Hook, by deed recorded in Book 404, Page 163, Official Records; thence westerly along the southerly line of said Lot 19, 161.5 feet; thence northerly parallel with the westerly line of the land of said Hook, 649.55 feet; thence easterly **parallel** with the southerly line of said Lot 19, 161.5 feet to a point in the westerly line of said land of Hook; thence along said westerly line 649.55 feet to the point of beginning. Accepted by City of Los Angeles, October 7, 1952 Copied Dec. 8, 1952. Recorded in Book 40056 Page 163, 0.R., October 10, 1952; #3694 Grantor: Paul De Monte and Rose De Monte, h/w Grantee: <u>City of Las Angeles</u> Nature of Conveyance: Permanent Easement Nature of Conveyance: Fermanent Easement Date of Conveyance: July 28, 1952 Granted for: <u>Public Stmeet Purposes</u> Description: The southerly 25 feet of the easterly 100 feet of the westerly 317.5 feet of Lot 3, Tract No. 1336, as per map recorded in Book 18, Pages 146 and 147 of Maps, in the office of the County Recorder of Los Angeles County Accepted by City of Los Angeles, October 7, 1952 E-122 Copied Dec. 8, 1952.

りか

トクロ

トットコ

67.9

LA. 4 1-29-53

Recorded in Book 40056 Page 191, O.R., October 10, 1952; #3700 Grantor: James H. Redmond and Helen Redmond, h/w Grantor: James H. Redmond and Helen Redmond, h/w Grantor: James H. Redmond and Helen Redmond, h/w Grantee: <u>City of Los Angeles</u> Nature of Conveyance: Permanent Easement Date of Conveyance: August 11, 1952 Granted for: <u>Public Street Purposes</u> Description: The southerly 25 feet, (being measured northerly of and contiguous to the northerly line of Victory Boule-vard, 50 feet wide,) of that portion of Lot 19, Tract No. 1000, as per map recorded in Book 19, Pages 1 to 34, inclusive, of Maps, in the office of the County Recorder of Los Angeles County, beinded and described as follows: The easterly 60 feet of the southerly 324.55 feet of that portion of Lot 19 of Tract No. 1000, in the City of Los Angeles, County of Los Angeles, State of California, as per map recorded in Book 19, Page 1, et seq., of Maps, in the office of the County Recorder of said County, lying westerly of a line drawn parallel with the west-erly line of said lot and through a point in the southerly line of said lot, distant westerly 823.37 feet thereon from the southeaster-ly corner of said lot. Accepted by City of Los Angeles, October 7, 1952 Copied Dec. 8, 1952. Recorded in Book 40056 Page 183, O.R., October 10, 1952; #3698 Grantor: Katherine A. Murray, a single woman Grantee: <u>City of Los Angeles</u> Nature of Conveyance: Permanent Easement Nature of Conveyance: Formulation intervention and conveyance: August 14, 1952 Granted for: Public Street Purposes Description: The southerly 25 feet, (being measured northerly of and contiguous to the northerly line of Victory Boule-vard, 50 feet wide,), of that portion of Lot 19, Tract No. 1000, as per map recorded in Book 19, Pages 1 to 34, inclusive, of Maps, in the office of the County Recorder of Los Angeles County, bounded and described as follows: Beginning at a point in the southerly line of said Lot 19, distant thereon westerly 490.48 feet from the southeasterly corner of said lot; thence westerly along said southerly line 171.39 feet; thence northerly parallel with the westerly line of said Lot 19, 649.55 feet; thence easterly parallel with the southerly line of said lot, 171.39 feet to a point distant westerly 161.5 feet from a point in the westerly line of the land conveyed to John R. Hook and Laura S. Hook, by deed recorded in Book 404, Page 163 of Official Records of said county; thence southerly parallel with the westerly line of said land of Hook, 649.55 feet to the point of beginning. Accepted by City of Los Angeles, October 7, 1952 Date of Conveyance: August 14, 1952 Accepted by City of Los Angeles, October 7, 1952 Copied Dec. 8, 1952. Recorded in Book 40056 Bage 175, O.R., October 10, 1952; #3696 Grantor: Lina Kofler, a widow Grantee: <u>City of Los Angeles</u> Nature of Conveyance: **Permanent** Easement Nature of Conveyance: Fermanent Easement Date of Conveyance: August 20, 1952 Granted for: <u>Public Street Purposes</u> Description: The southerly 25 feet of the westerly half of Lot 2, Tract No. 1336, as per map recorded in Book 18, Pages 146 and 147 Of Maps, in the office of the County Re-140 and 147 OF Maps, in the office of the County Re-corder of Los Angeles County, except those portions included within the lines of Tract No. 16781, as per map recorded in Book 396, Pages 49 and 50 of said Maps. ALSO, The southerly 25 feet of the easterly 328.98 feet of Lot 19, Tract No. 1000, as per map recorded in Book 19, Pages 1 to 34, inclusive, of said Maps, (the southerly line of said Lot 19 being the northerly line of Victory Boulevard 50 feet wide), except that portion included ed in said Tract No. 16781. E-122 Accepted by City of Los Angeles, October 7, 1952

N/

1404 1-23.

3/~

23

ŝ

Recorded in Book 40055 Page 411, O.R., October 10, 1952; #3701 Reginald E. Wike, a widower Grantor: Grantee: <u>City of Los Angeles</u> Nature of Conveyance: Permanent Easement Date of Conveyance: August 21, 1952 Public Street Purposes Granted for: All that portion of the westerly 330 feet of Lot 29, Description: All that portion of the westerly 330 feet of Lot 29, Tract No. 1000, as per map recorded in Book 19, Pages 1 to 34, inclusive, of Maps, in the office of the County Recorder of Los Angeles County included in a strip of land 25 feet wide, lying southerly of and contiguous to the southerly line of Victory Boulevard (shown as the southerly line of Seventh Street, 50 feet wide, on said map), except that portion included within the lines of Tract No. 17401, as per map recorded in Book 432, Pages 27 to 29, inclusive, of Maps. Accepted by City of Los Angeles, October 7, 1952 Copied Dec. 8, 1952. Description: Recorded in Book 40055 Page 436, O.R., October 10, 1952; #3704 Edwin C. Brandelius and Grace H. Brandelius, h/w Grantor: City of Los Angeles Grantee: Nature of Conveyance: Permanent Easement Date of Conveyance: July 24, 1952 Granted for: <u>Public Street Purposes</u> Description: The southerly 25 feet of that portion of Lot 18, Tract No. 1000, as per map recorded in Book 19, Pages 1 to 34, inclusive, of Maps, in the office of the County Recorder of Los Angeles County, bounded and described as follows: Beginning at a point in the southerly line of said Lot 18, distant thereon westerly 211 feet from the southeasterly corner of said lot; thence northerly parallel with the easterly line of said lot, 300 feet; thence westerly parallel with the southerly line of said lot, 160 feet; thence southerly par-allel with the easterly line of said lot; thence easterly along said southerly line, 160 feet to the point of beginning. Accepted by City of Los Angeles, October 7, 1952 Nature of Conveyance: Permanent Easement Accepted by City of Los Angeles, October 7, 1952 Copied Dec. 8, 1952. Recorded in Book 40055 Page 439, O.R., October 10, 1952; #3705 Grantor: M. D. Judkins, and Ada May Judkins, his wife City of Los Angeles Grantee: Nature of Conveyance: Permanent Easement Date of Conveyance: August 5, 1952 Granted for: <u>Public Street Purposes</u> Description: The southerly 25 feet of that portion of Lot 18, Tract No. 1000, as per map recorded in Book 19, Pages 1 to 34, inclusive, of Maps, in the office of the County Recorder of Los Angeles County, bounded and described as follows: Beginning at a point in the south line of lot, distant 371 feet west, from the southeast corner thereof; thence north parallel with the east line of said lot, 637.05 feet; thence west parallel with the south line of said lot, 264 feet to the west line thereof; thence south along the said west line 637.05 feet to the southwest corner of said lot; thence east and along the south line of said lot, 264 feet to the point of beginning. EXCEPT the Public Street Purposes Granted for: line of said lot, 264 feet to the point of beginning. west 132 feet thereof. Accepted by City of Los Angeles, October 7, 1952 Copied Dec. 8, 1952. E-122

3

1-22

101

٩đ

1-22

インタイ

23-221 X V7

Recorded in Book 40055 Page 417, O.R., October 10, 1952; #3702 Grantor: Mary Agnes Mitzner, a married woman Grantee: <u>City of Los Angeles</u> Nature of Conveyance: Permanent Easement Nature of Conveyance: Permanent Easement Date of Conveyance: August 5, 1952 Granted for: <u>Public Street Purposes</u> Description: All that portion of the westerly 99 feet of the east-erly 330 feet of the westerly 660 feet of Lot 29, Tract No. 1000, as per map recorded in Book 19, Pages 1 to 34, inclusive, of Maps, in the office of the County Recorder of Los Argeles County, included in a strip of land 25 feet wide lying southerly of and contiguous to the southerly line of Victory Boulevard (shown as the southerly line of Seventh Street, 50 feet wide, on said map). Accepted by City of Los Angeles, October 7, 1952 Copied Dec. 8, 1952. Recorded in Book 40055 Page 433, O.R., October 10, 1952; #3703 Grantor: C. L. Alexander and Elizabeth A. Alexander, his wife; said C. L. Alexander also known as Claude L. Alexander Grantee: <u>City of Los Angeles</u> Nature of Conveyance: Permanent Easement Nature of Conveyance: Permanent Easement Date of Conveyance: August 19, 1952 Granted for: <u>Public Street Purposes</u> Description: .All that portion of the easterly 330 feet of the wester-ly 660 feet of Lot 29, Tract No. 1000, as per map re-corded in Book 19, Pages 1 to 34, inclusive, of Maps, in the office of the County Recorder of Los Angeles County, included in a strip of land 25 feet wide, lying southerly of and continuous to the southerly line of Victory Boulevard (shown of and contiguous to the southerly line of Victory Boulevard (shown as the southerly line of Seventh Street, 50 feet wide, on said map). Accepted by City of Los Angeles, October 7, 1952 Copied Dec. 8, 1952. Recorded in Book 40055 Page 442, O.R., October 10, 1952; #3706 Grantor: Clarence Y. Hunt and Mazie E. Hunt, his wife Grantee: <u>City of Los Angeles</u> Grantee: <u>City of Los Angeles</u> Nature of Conveyance: Permanent Easement Date of Conveyance: August 22, 1952 Granted for: <u>Public Street Purposes</u> Description: The southerly 25 feet of the easterly half of Lot 17, Tract No. 1000, as per map recorded in Book 19, Pages 1 to 34, inclusive, of Maps, in the office of the County Recorder of Los Angeles County, faid southerly 25 feet being northerly of and contiguous to the northerly line of Victory Boulevard, 50 feet wide). EXCEPT the westerly 180 feet thereof. Accepted by City of Los Angeles, October 7, 1952 Copied Dec. 8, 1952.

3

LALY 1-22 5.

1.

LACT

1-22-5

<u>N</u>-

ACY 1-22.5

Recorded in Bpok 40055 Page 445, O. R., October 10, 1952; #3707 Grantor: John Thornton and Margaret V. Thornton, h/w <u>City of Los Angeles</u> Conveyance: Permanent Easement Grantee: Nature of Conveyance: Date of Conveyance: August 14, 1952 <u>Public Street Purposes</u> The southerly 25 feet of the westerly 50 feet of the easterly 120 feet of the westerly 180 feet of the easterly half of Lot 17, Tract No. 1000, as per map recorded in Book 19, Pages 1 to 34, inclusive, of Maps, in the office of the County Recorder of Los Angeles Granted for: Description: County, (said southerly 25 feet being northerly of and contiguous to the northerly line of Victory Boulevard, 50 feet wide). Accepted by City of Los Angeles, October 7, 1952 Copied Dec. 8, 1952. Recorded in Book 40055 Page 448, 0.R., October 10, 1952; #3708 James H. Alley and Grace V. Alley, h/w Grantor: <u>City of Los Angeles</u> Conveyance: Permanent Easement Grantee: Nature of Conveyance: Nature of Conveyance: Permanent Easement Date of Conveyance: August 22, 1952 Granted for: <u>Public Street Purposes</u> Description: The southerly 25 feet of the westerly 60 feet of the easterly half of Lot 17, Tract No. 1000, as per map recorded in Book 19, Pages 1 to 34, inclusive, of Maps, in the office of the County Recorder of Los Angeles County; ALSO, The southerly 25 feet of the easterly 30 feet of the westerly half of said Lot 17, (said 25 foot strips being northerly of and contiguous to the northerly line of Victory Boulevard. 50 feet wide). Boulevard, 50 feet wide). Accepted by City of Los Angeles, October 7, 1952 Copied Dec. 8, 1952. Recorded in Book 40057 Page 18, O.R., October 10, 1952; #3709 Grantor: Harry H. Wolff and Filomena A. Wolff, hfw Grantee: <u>City of Los Angeles</u> Nature of Conveyance: Permanent Easement Date of Conveyance: August 27, 1952 Granted for: <u>Public Street Purposes</u> Description: The northerly 25 feet (measured southerly from and contiguous to the southerly line of that portion of Victory Boulevard shown as Seventh Street on map of Tract No. 1000, recorded in Book 19, Pages 1 to 34, inclusive, of Maps, in the office of the County Re-corder of Los Angeles County) of the easterly 170 feet of the westerly 390 feet of Lot 32 in said Tract No. 1000. Accepted by City of Los Angeles, October 7, 1952 Copied Dec. 8, 1952. Recorded in Book 40057 Page 39, O.R., October 10, 1952; #3710 Grantor: David W. Kenyon and Frances E. Kenyon, his wife Grantee: <u>City of Los Angeles</u> Nature of Conveyance: Permanent Easement Date of Conveyance: August 20, 1952 Granted for: <u>Public Street Purposes</u> Description: The northerly 25 feet (measured southerly from and contiguous to the southerly line of that portion of Victory Boulevard shown as Seventh Street on map of Tract No. 1000, recorded in Book 19, Pages 1 to 34, inclusive, of Maps, in the office of the County Re-corder of Los Angeles County) of the westerly 60 feet of the easter-ly 90 feet of Lot 32 in said Tract No. 1000. Accepted by City of Los Angeles. October 7. 1952 (12-8-52) E-122

-13

1-22

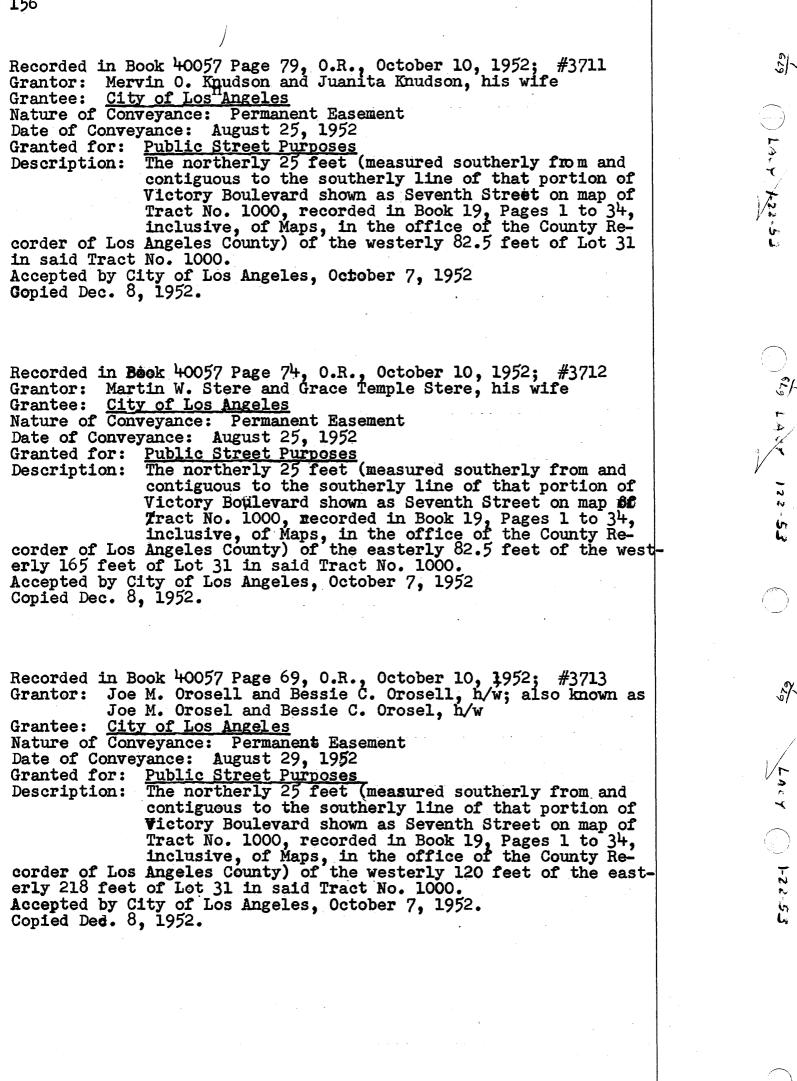
LACY

LACY 1-22-53

14. Y 1.22.53 672

613

14.4 122 SI



-162

Recorded in Book 40078 page 69, O.R., October 15, 1952; #2791 **RESOLUTION** 

WHEREAS, Lot 53, Tract No. 14311, recorded in Book 298, pages 41 and 42, and Lot 129 to 132, inclusive, Tract No. 17372, re-corded in Book 426, pages 3,4, and 5, all of Maps, Records of Los Angeles County, were offered for dedication for public use for street purposes by said Tracts, the dedications to be com-pleted at such time as the Council shall accept same for public

street purposes; and NOW THEREFORE BE IT RESOLVED, that the former actions of the City Council in rejecting said offers to dedicate are hereby rescinded and that the City of Los Angeles hereby accepts as public street, the westerly 15 feet of the easterly 45 feet of said Lot 53 to be known as Strathern Street, the easterly 30 feet of the easterly 45 feet of said Lot 53, and said Lots 131 and 132 to be known as Shirley Avenue, and said Lots 129 and 130 to be known as Aura Avenue; and

BE IT FURTHER RESOLVED, that the Director of the Bureau of Right of Way and Land of the City of Los Angeles is hereby directed to record a certified copy of this resolution in the office of the County Recorder of Los Angeles County, State of California. I HEREBY CERTIFY that the foregoing resolution was adopted by the Council of the City of Los Angeles at its meeting of September 26, 1952.

WALTER C. PETERSON, CITY CLERK By J. F. Schwartzlose, Deputy

Copied, Dec. 11, 1952

**ኦ** ጠ

100

5 7

ŕ

5 M 2323

LACY

Recorded in Book 40078 page 70, 0.R., October 15, 1952; #2792 RESOLUTION

WHEREAS, Lot 38, Tract No. 17771, recorded in Book 440, pages 19 and 20 of Maps, Records of Los Angeles County, was offered for dedication for public use for street purposes by said Tract, the dedication to be completed at such time as the Council shall accept

dedication to be completed at such time as the council shall accept the same for public street purposes; and NOW THEREFORE BE IT RESOLVED, that the former action of the City Council in rejecting said offer to dedicate is hereby rescinded and that the City of Los Angeles hereby accepts the northerly 489.38 feet of said Lot 38, Tract No. 17771, as public street, to be known as Hayvenhurst Avenue, and BE IT FURTHER RESOLVED, that the Director of the Bureau of Right of Way and Land of the City of Los Angeles is hereby directed to re-cord a certified copy of this resolution in the office of the County Recorder of Los Angeles County. State of California.

County Recorder of Los Angeles County, State of California. T HEREBY CERTIFY that the foregoing resolution was adopted by the Council of the City of Los Angeles at its meeting of September 30, 1952.

WALTER C. PETERSON, CITY CLERK By A. M. Morris, Deputy

Copied, Dec. 11, 1952

Recorded in Book 40078 page 72, 0.R., October 15, 1952; #2793 RESOLUTION

WHEREAS, The westerly portions of Lots 1, 42, 43, 44 and 45, Tract No. 11351, recorded in Book 207, pages 15 and 16 of Maps, Records of Los Angeles County, were offered for dedication for public use for street purposes by said Tract, the dedication to be com-pleted at such time as the Council shall accept the same for public street purposes; and

NOW THEREFORE BE IT RESOLVED, that the former action of the City Council in rejecting said offer to dedicate is hereby rescinded and that the City of Los Angeles hereby accepts said westerly portions of Lots 1, 42, 43, 44 and 45, Tract No. 11351, as public street to be known as Laurelgrove Avenue, and BE IT FURTHER RESOLVED, that the Director of the Bureau of Right of Way and Land of the City of Los Angeles is hereby directed to record a certified copy of this resolution in the office of the County Recorder of Los Angeles County, State of California. I HEREBY CERTIFY that the foregoing resolution was adopted by the Council of the City of Los Angeles at its meeting of September 30, 1952. WALTER C. PETERSON. CITY CLER

WALTER C. PETERSON, CITY CLERK By A. M. Morris, Deputy

Ъ С

4

N

LACY 1-23-53

Copied, Dec. 11, 1952

Recorded in Book 40079 page 54, 0.R., October 15, 1952; #3958

RESOLUTION

WHEREAS, Lots 53, 54 and 55, Tract No. 15394, recorded in Book 440, pages 48, 49 and 50 of Maps, Records of Los Angeles County were offered for dedication for public use for street purposes by said Tract, the dedication to be completed at such time as the Council shall accept the same for public street purposes; and NOW, THEREFORE BE IT RESOLVED, that the former action of the City Council in rejecting said offer to dedicate is hereby rescinded and that the City of Los Angeles hereby accepts said Lots 53, 54 and 55, Tract No. 15394, as public street, said Lot 53 to be known as Foothill Boulevard and said Lots 54 and 55 to be known

as Cabanas Avenue, and BE IT FURTHER RESOLVED, that the Director of the Bureau of Right of Way and Land, of the City of Los Angeles is hereby directed to record a certified copy of this resolution in the office of the County Recorder of Los Angeles County, State of California. I HEREBY CERTIFY that the foregoing resolution was adopted by the Council of the City of Los Angeles at its meeting of September 24, 1952.

WALTER C. PETERSON, CITY CLERK By A. M. Morris, Deputy

Copied, Dec. 11, 1952

Recorded in Book 40079 page 55, O.R., October 15, 1952; #3959 RESOLUTION

WHEREAS, Lots 7 and 8, Tract No. 15306, recorded in Book 411, pages 39 and 40 of Maps, Records of Los Angeles County, were offered for dedication for public use for street purposes by said Tract, the dedication for public use for street purposes by said shall accept same for public street purposes; and NOW, THEREFORE BE IT RESOLVED, that the former action of the City Council in rejecting said offer to dedicate is hereby res-cinded and that the City of Los Angeles hereby accepts said Lots 7 and 8, Tract No. 15306, as public street, to be known as Bonnie Hill Drive: and

Bonnie Hill Drive; and BE IT FURTHER RESOLVED, that the Director of the Bureau of Right of Way and Land of the City of Los Angeles is hereby directed to record a certified copy of this resolution in the office of the County Recorder of Los Angeles County, State of California. I HEREBY CERTIFY that the foregoing resolution was adopted by the Council of the City of Los Angeles at its meeting of October 1,1952 WALTER C. PETERSON, CITY CLERK BY A. M. Morris, Deputy

Copied, Dec. 11, 1952

Recorded in Book 40079 page 56, O.R., October 15, 1952; #3960

#### **RESOLUTION**

WHEREAS, Lots 146, 147, 148 and 149 Tract No. 17545, recorded in Book 441, pages 4, 5, 6 and 7 of Maps, Records of Los Angeles County, were offered for dedication for public use for street purposes by said Tract, the dedication to be completed at such time as the Council shall accept the same for public street purposes; and NOW THEREFORE BE IT RESOLVED, that the former action of theCity Council in rejecting said offer to dedicate is hereby resuinded and that the City of Los Angeles hereby accepts said Lots 146, 147, 148 and 149, Tract No. 17545, as public street, to be known as

Mayall Street; and <u>BE IT FURTHER RESOLVED</u>, that the Director of the Bureau of Right of Way and Land of the City of LosAngeles is hereby directed to record a certified copy of this resolution in the office of the County Recorder of Los Angeles County, State of California. I HEREBY CERTIFY that the foregoing resolution was adopted by the Council of the City of Los Angeles at its meeting of September 2<sup>1</sup> Council of the City of Los Angeles, at its meeting of September 24, 1952. WALTER C. PETERSON, CITY CLERK

Copied, Dec. 11, 1952

237

Ň

3

2-4-53

LACY

101

Ŗ

1 Х

U Č

# By A. M. Morris

# Recorded in Book 40079 page 57, O.R., October 15, 1952; #3961 RESOLUTION

WHEREAS, Lots 22 and 23, Tract No. 17917, recorded in Book 434, pages 2 and 3 of Maps, Records of Los Angeles County, were offered for dedication for public use for street purposes by said Tract,

the dedication for public use for street purposes by said fract, the dedication to be completed at such time as the Council shall accept same for public street purposes; and NOW THEREFORE, BE IT RESOLVED, that the former action of the City Council in rejecting said offer to dedicate is hereby resvinded and that the City of Los Angeles hereby accepts said Lots 22 and 23 Tract No. 17917 as public street, to be known as Stansbury Avenue, BE IT FURTHER RESOLVED, that the Director of the Bureau of Right of Way and Land of the City of Los Angeles is hereby directed to record a certified copy of this resolution in the office of the County Recorder of Los Angeles County. State of California. County Recorder of Los Angeles County, State of California. I HEREBY CERTIFY, that the foregoing resolution was adopted by the Council of theCity of Los Angeles at its meeting of September 25, 1952. WALTER C. PETERSON, CITY CLERK

Copied, Dec. 11, 1952

By A. M. Morris, Deputy

Recorded in Book 40076 page 384, O.R., October 15, 1952; #3993 Grantors: Thurlow O. McCoye and Cora W. McCoye, hus/wife Grantee: <u>City of Los Angeles</u> Nature of Conveyance: Permanent Easement Date of Conveyance: August 27, 1952 Granted for: Public Street Purposes All that portion of that certain strip of land 60 Description: feet wide, in the Ramona S. de Machado 341.85095 Acre Allotment in the Ranch LaBallona as shown on map filed in District Court Case No. 2722, recorded in Book 3, pages 204 to 209 of Miscellaneous Records, in the office of the County Recorder of Los Angeles County, described in "Clause 1" in deed to the Los Angeles Pacific Company, recorded in Book 3805 page 107 of Deeds, in the office of said County Recorder, lying between the southeasterly prolongation of the south

159

westerly line of Lot 20, Block 2 of Playa Del Rey Townsite, as per map recorded in Book 2, pages 63 to 66 inclusive, of Maps, in the office of the County Recorder of Los Angeles County, and the south-easterly prolongation of the northeasterly line of Lot 20, Block 4 of said Playa Del Rey Townsite. Accepted by City of Los Angeles, October 10, 1952 Copied, Dec. 11, 1952

Recorded in Book 40079 page 60, O.R., October 15, 1952; #3962 Grantors: Robert B. Sidney and Idell Louisé Sidney, husband/wife City of Los Angeles Grantee:

LACY

Grantee: <u>City of Los Angeles</u> Nature of Conveyance: Permanent Easement See also Pages Date of Conveyance: September 10, 1952 161 to 165 Granted for: <u>Public Street Purposes</u> Description: All that portion of Block 299, The Maclay Rancho, as per map recorded in Book 37, pages 5 to 16, inclu-sive of Miscellaneous Records, in the office of the County Recorder of Los Angeles County, included in a strip of land, 60 feet wide, extending from the northeasterly line of Sharp Avenue, 60 feet wide, to the south-westerly line of that portion of Laurel Canyon Boulevard, 70 feet wide, shown as Sixteenth Street on said map of the Maclay Rancho (said Sharp Avenue being also shown as Seventeenth St. on said map), and lying 30 feet on each side of the following described center line: Beginning at a point in the center line of said Sharp Avenue, distant northwesterly thereon 359.75 feet from the center line of Filmore Street, 60 feet wide (shown as Fillmore Avenue on said map); thence northeasterly, in a direct line, to Avenue on said map); thence northeasterly, in a direct line, to a point in the center line of said portion of Laurel Canyon Boule-vard, former Sixteenth Street, 60 feet wide, distant northwesterly thereon 360.01 feet from said center line of Filmore Street. thereon 360.01 feet from said center line of Filmore Street. Also, All that portion of said Block 299, included in a strip of land, 60 feet wide lying 30 feet on each side of the following described center line: Commencing at a point in the center line of the hereinabove described strip of land, 60 feet wide, distant thereon South 48° 30' 00" West 660 feet from said center line in Laurel Canyon Boulevard; thence South 41° 29' 49" East 75 feet to the TRUE POIN OF BEGINNING; thence North 41° 29' 49" West 150 feet; excepting from said last mentioned strip of land that portion included in the first hereindescribed strip of land. By the execution of the within deed the grantors herein grant the above easement only insofar as grantors' fee title is included in said easement, it being understood however, that the grantors consent to the establishment of the easement as it is above described in its entirety and hereby subordinate to said

above described in its entirety and hereby subordinate to said easement any private rights of ingress, egress and/or public utilities that grantors may own or enjoy therein. Accepted by City of Los Angeles, October 10, 1952 Copied, December 11, 1952

Recorded in Book 40079 page 63, O.R., October 15, 1952; #3963 Grantors: Leonard A. Duncan and Irene K. Duncan, husband and wife City of Los Angeles Grantee: -Nature of Conveyance: Permanent Easem Date of Conveyance: September 10, 1952 Permanent Easement Public Street Purposes Same as Document No. 3962, recorded in Book 40079 Granted for: Description: page 60 of Official Records, October 15, 1952; copied on Page 160. Accepted by City of Los Angeles, October 10, 1952 Copied, Dec. 11, 1952 Recorded in Book 40079 page 66, O.R., October 15, 1952; #3964 Grantors: Fred D. Thomas and Lela M. Thomas, husband and wife Grantee: <u>City of Los Angeles</u> Nature of Conveyance: Permanent Easement Date of Conveyance: September 10, 1952 Granted for: <u>Public Street Purposes</u> Description: Same as Document No. 3962, recorded in Book 40079 page 60 of Official Records, October 15, 1952; copied on page 160. Accepted by City of Los Angeles, October 10, 1992 Copied, Dec. 11, 1952 Recorded in Book 40079 page 69, O.R., October 15, 1952; #3965 Grantors: Carl LeRoy Conrad and Maxine M. Conrad, hus/wife City of Los Angeles Grantee: Nature of Conveyance: Permanent Easement Date of Conveyance: September 10, 1952 Granted for: Public Street Purposes Same as Document No. 3962, recorded in Book 40079, page 60 of Official Records, October 15, 1952; Description: copied on page 160. Accepted by City of Los Angeles, October 10, 1952 Copied, Dec. 11, 1952 Recorded in Book 40079 page 72, O.R., October 15, 1952; #3966 Grantor: Doris A. Owens, a married woman, as her separate property Grantee: <u>City of Los Angeles</u> Nature of Conveyance: **Perma**nent Easement -Date of Conveyance: September 12, 1952 Public Street Purposés Same as Document No. 3962, recorded in Book 40079, Granted for: Descriptin: page 60 of Official Records, October 15, 1952; copied on Page 160. Accepted by City of Los Angeles, October 10, 1952 Copied, Dec. 11, 1952 Recorded in Book 40079 page 75, O.R., October 15, 1952; #3967 Grantors: Frank Radogna and Teresa Radogna, husband and wife Grantee: <u>City of Los Angeles</u> Nature of Conveyance: Permanent Easement Date of Conveyance: September 18, 1952 Granted for: <u>Public Street Purposes</u> Same as Document No. 3962, recorded in Book 40079, Description: page 60 of Official Records, October 15, 1952; Copied on Page 160. Accepted by City of Los Angeles, October 10, 1952 Copied, Dec. 11, 1952 E-122

2

۹ 6

5

1

B

LAL

162 S) Recorded in Book 40079 page 78, O.R., October 15, 1952; #3968 Grantors: Walter Plam and Bertha Plam, husband and wife City of Los Argeles Grantee: -Nature of Conveyance: Permanent Easement Date of Conveyance: September 12, 1952 Granted for: <u>Public Street Purposes</u> Description: Same as Document No. 3962, recorded in Book 40079, page 60 of Official Records, October 15, 1952; Copied on page 160. Accepted by City of Los Angeles, October 10, 1952 Copied, Dec. 11, 1952 2 Recorded in Book 40079 page 81, O.R., October 15, 1952; #3969 Grantors: Arthur Keil and Vertle A. Keil, husband and wife Grantee: City of Los Angeles 1 Nature of Conveyance: Permanent Easement Date of Conveyance: September 10, 1952 Public Street Purposes Same as Document No. 3962, recorded in Book 40079, Granted for: Description: page 60 of Official Records, October 15, 1952; Copied on Page 160. Accepted by City of Los Angeles, October 10, 1952 Copied, Dec. 11, 1952 Recorded in Book 40079 page 84, O.R., October 15, 1952; #3970 Grantors: Laurence F. Smith and Olive R. Smith, husband and wife S 1.29. City of Los Angeles Grantee: Nature of Conveyance: Permanent Easement Date of Conveyance: September 10, 1952 Granted for: <u>Public Street Purposes</u> Description: Same as Document No. 3962, recorded in Book 40079 page 60 of Official Records, October 15, 1952; Copied on Page 160. Accepted by City of Los Angeles, October 10, 1952 Copied, Dec. 11, 1952 Recorded in Book 40079 page 87, O.R., October 15, 1952; Grantors: Walter L. Kelly and Helen W. Kelly, his wife #3971 Grantee: <u>City of Los Angeles</u> Nature of Conveyance: Permanent Easement 2 Date of Conveyance: September 10, 1952 Public Street Purposes Same as Document No. 3962, recorded in Book 40079 page 60 of Official Records, October 15, 1952, Granted for: Description: copied on page 160. Accepted by City of Los Angeles, October 10, 1952 Copied, Dec. 11, 1952 Recorded in Book 40079 page 90, O.R., October 15, 1952; #3972 Grantors: Reginald James Smith and Odell GladysSmith, hus/wife City of Los Angeles Grantee: íл) Nature of Conveyance: Permanent Easement Date of Conveyance: September 10, 1952 Granted for: <u>Public Street Purposes</u> Description: Same as Document No. 3962, recorded in Book 40079 page 60 of Official Records, October 15, 1952, copied on page 160. Accepted by City of LosAngeles, October 10, 1952 Copied, Dec. 11, 1952

163 Recorded in Book 40079 page 93, O.R., October 15, 1952; #3973 Grantors: Miguel S. Corralejo and Margaret Corralejo, h/w Grantee: <u>City of Los Angeles</u> Nature of Conveyance: Permanent Easement Date of Conveyance: September 10, 1952 Granted for: <u>Public Street Purposes</u> Description: Same as Document No. 3962, recorded in Book 40079, page 60 of Official Records, October 15, 1952; Copied on Page 160. Accepted by City of Los Angeles, October 10, 1952 Copied, Dec. 11, 1952 Recorded in Book 40079 page 96, O.R., October 15, 1952; #3974 Grantors: George Masanobu Tamura and Miyeko Tamura, hus/wife City of Los Angeles Grantee: Nature of Conveyance: Permanent Easement Date of Conveyance: September 10, 1952 Public Street Purposes Granted for: Same as Document No. 3962, recorded in Book 40079 page 60 of Official Records, October 15, 1952; Copied on Page 160. Description: Accepted by City of Los Angeles, October 10, 1952 Copied, Dec. 11, 1952 Recorded in Book 40079 page 99, O.R., October 15, 1952; #3975 Grantors: John Anthony Graham and Jane E. Graham, his wife Grantee: <u>City of Los Angeles</u> Nature of Conveyance: Permanent Easement Date of Conveyance: September 10, 1952 Granted for: <u>Public Street Purposes</u> Description: Same as Document No. 3962, recorded in Book 40079, page 60 of Official Records, October 15, 1952; Copied on Page 160. Accepted by City of Los Angeles, October 10, 1952 Copied, Dec. 11, 1952 Recorded in Book 40076 page 230, O.R., October 15, 1952; #3976 Grantors: Leonard Corpening and Evelyn Corpening, husband/wife Grantee: <u>City of Los Angeles</u> Nature of Conveyance: Permanent Easement Date of Conveyance: September 10, 1952 Granted for: Public Street Purposes Same as Document No. 3962, recorded in Book 40079 page 60 of Official Records, October 15, 1952; Description: Copied on Page 160. ני ל Accepted by City of Los Angeles, October 10, 1952 Copied, Dec. 11, 1952 Recorded in Book 40076 page 241, O.R., October 15, 1952; #3977 Grantor: Lorena Zoe Roberts, a widow City of Los Angeles Grantee: Nature of Conveyance: Permanent Easement 5 Date of Conveyance: September 12, 1952 Granted for: Public Street Purposes Granted for: <u>Public Street Purposes</u> Description: Same as Document No. 3962, recorded in Book 40079 page 60 of Official Records, October 15, 1952; Copied on Page 160. Accepted by City of Los Angeles, October 10, 1952 4 Copied, Dec. 11, 1952 E-122

164 Recorded in Book 40076 page 266, O.R., October 15, 1952; #3978 Grantors: Joseph Douglas La Munyon, Jr. and Leora E. La Munyon, h/w Grantee: <u>City of Los Angeles</u> Nature of Conveyance: Permanent Easement Date of Conveyance: September 10, 1952 Granted for: <u>Public Street Purposes</u> Description: Same as Document No. 3962, recorded in Book 40079, page 60 of Official Records, October 15, 1952; Copied on Page 160. Accepted by City of Los Angeles, October 10, 1952 Copied, Dec. 12, 1952 Recorded in Book 40076 page 251, O.R., October 15, 1952; #3979 Grantors: John Olesh and Julia Olesh, his wife ŝ Grantee: <u>City of Los Angeles</u> Nature of Conveyance: Permanent Easement Date of Conveyance: September 19, 1952 Granted for: <u>Public Street Purposes</u> Description: <u>Same as Document No. 3962</u>, recorded in Book 40079 page 60 of Official Records, October 15, 1952; Copied on Page 160. Accepted by City of Los Angeles, October 10, 1952 Copied, Dec. 12, 1952 Recorded in Book 40076 page 260, 0.R., October 15, 1952; #3980 Grantors: Roy A. Redd and Martha L. Redd, husband and wife Grantee: <u>City of Los Angeles</u> Nature of Conveyance: Permanent Easement Date of Conveyance: September 15, 1952 Granted for: Public Street Purposes Description: Same as Document No. 3962, recorded in Book 40079, page 60 of Official Records, October 15, 1952; Copied on Page 160. Accepted by City of Los Angeles, October 10, 1952 Copied, Dec. 12, 1952 Recorded in Book 40076 page 263, O.R., October 15, 1952; #3981 Grantors: Peter G. Gomez and Kathryn M. Gomez, his wife Grantee: <u>City of Los Angeles</u> Nature of Conveyance: Permanent Easement 13 Date of Conveyance: September 10, 1952 Granted for: <u>Public Street Purposes</u> Description: Same as Document No. 3962, recorded in Book 40079 page 60 of Official Records, October 15, 1952; Ġ Copied on Page 160. Accepted by City of Los Angeles, October 10, 1952 Copied, Dec. 12, 1952 Recorded in Book 40076 page 275, O.R., October 15, 1952; #3982 Grantor: Alma M. Whipple, an unmarried woman Grantee: <u>City of Los Angeles</u> Nature of Conveyance: Permanent Easement Date of Conveyance: September 10, 1952 Public Street Purposes Same as Document No. 3962, recorded in Book 40079, page 60 of Official Records, October 15, 1952; Granted for: Description: Copied on Page 160. Accepted by City of Los Angeles, October 10, 1952 Copied, Dec. 12, 1952 190

Recorded in Book 40076 page 285, O.R., October 15, 1952; #3983 Grantors: William C. Tucker and Mildred L. Tucker, hus/wife Grantee: <u>City of Los Angeles</u> Nature of Conveyance: Permanent Easement Date of Conveyance: September 10, 1952 Granted for: Public Street Purposes Same as Document No. 3962, recorded in Book 40 page 60 of Official Records, October 15, 1952; recorded in Book 40079 Description: Copied on Page 160. Accepted by City of Los Angeles, October 10, 1952 Copied, Dec. 12, 1952 Recorded in Book 40076 page 306, O.R., October 15, 1952; Granters: A. C. Jones and Signe Jones, husband and wife #3984 <u>City of Los Angeles</u> onveyance: Permanent Easement Grantee: Nature of Conveyance: Date of Conveyance: September 12, 1952 granted for: Public Street Purposes Same as Document No. 3962, recorded in Book 40079 page 60 of Official Records, October 15, 1952; Copied on Page 160. Description: Accepted by City of Los Angeles, October 10, 1952 Copied, Dec. 12, 1952 Recorded in Book 40080 page 125, O.R., October 15, 1952; #4047 Grantors: James K. MaGouirk and Eleyce A. McGouirk, husband/wife City of Los Angeles Conveyance: Permanent Easement Grantee: Nature of Conveyance: Date of Conveyance: September 16, 1952 Granted for: <u>Public Street Purposes</u> Description: Same as Document No. 3962, recorded in Book 40079 page 60 of Official Records, October 15, 1952; Copied on Page 160. Accepted by City of Los Angeles, October 10, 1952 Copied, Dec. 12, 1952 Torrens Doc. 18450-U, Entered on Cert. BP-23988, October 6, 1952 C. Arthur Doan and Agnes E. Doan, h/w Grantor: City of Los Angeles Grantee: Nature of Conveyance: Permanent Easement Date of Conveyance: August 11, 1952 Public Street Purposes Granted for: All those portions of Lots 116 and 117, Tract No. 3484, as per map recorded in Book 51, Pages 93 and 94 of Maps, in the office of the County Recorder of Los Description: Angeles County, lying Southerly of the Easterly pro-longation of the Southerly line of Lot 118 in said Tract No. 3484 Accepted by City of Los Angeles, September 18, 1952 Copied. Dec. 19, 1952. **E-122** 

Ň

in

å

Ę

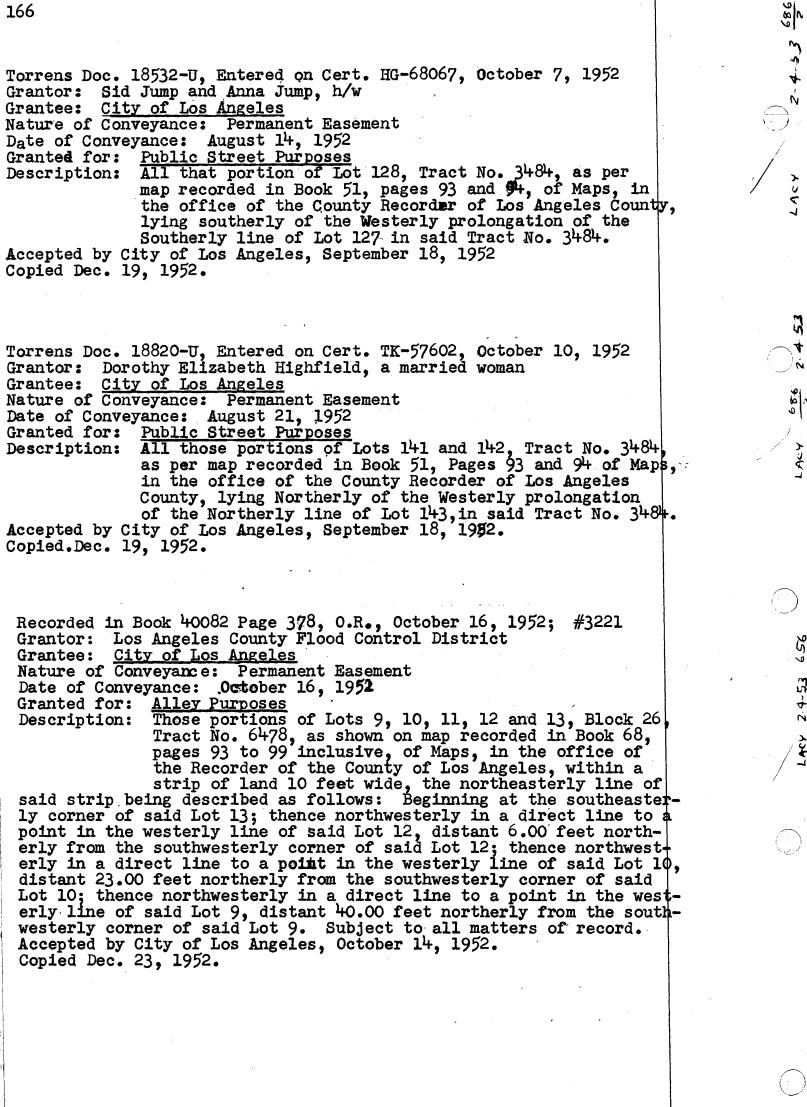
i,

3

7

ri,

8/1



Recorded in Book 40101 Page 410, 0.R., October 17, 199 Grantor: Earl E. Goodrum and Lola Belle Goodrum, h/w October 17, 1952; #3934 City of Los Angeles Grantee: Nature of Conveyance: Quitclaim Deed Date of Conveyance: September 19, 1952 Granted for: All that portion of the easterly half of the westerly 165 feet of Lot 44, Tract No. 1000, in the City and County of Los Angeles, recorded in Book 19 Page 1 of Maps, records of said County, included within a strip Description: of land 30 feet wide, lying northerly of and contigu-ous to the northerly line of Tract No. 13893, recorded in Book 330 Page 31 of Maps, records of said County. Accepted by City of Los Angeles, October 17, 1952 Copied Dec. 23, 1952. Recorded in Book 40094 Page 61, O.R., October 17, 1952; #425 Grantor: John W. Lane and Lucille G. Lane, h/w Grantee: <u>City of Los Angeles</u> Nature of Conveyance: Permanent Easement Nature of Conveyance: Permanent Easement Date of Conveyance: June 13, 1949 Granted for: <u>Public Street Purposes</u> Description: All that portion of Lot 26, Tract No. 3898, as per map recorded in Book 44, Page 22 of Maps, in the office of the County Recorder of Los Angeles County, described in Parcel 1 of deed, recorded in Book 21005, Page 304, Official Records, in the office of the County Recorder of said County, lying southeasterly of the following described line: Beginning at the point of intersection of the southwesterly line of Stillwell Avenue, 60 feet wide, (formerly Stilwell Avenue, 60 feet wide), with the northwesterly line of Huntington Drive North, 50 feet wide, as said point of intersection is shown on map of said Tract No. 3898; thence southwesterly along said northwesterly line of Huntington Drive North 809.66 feet; thence southwesterly along a curve, concave to the Northwest, tangent at its point of beginning to said northwesterly line, and having a radius of 1138.39 feet, an arc distant of 693.27 feet to a point of tangency in the northerly line of said Huntington Drive North. line of said Huntington Drive North. Accepted by City of Los Angeles, July 11, 1949 Copied Dec. 23, 1952. Recorded in Book 40101 page 406, O.R., Oct. 17, 1952; #3933 Grantors: Earl E. Goodrum and Lola Belle Goodrum, hus/wife Grantee: <u>City of Los Angeles</u> Nature of Conveyance; Permanent Easement Date of Conveyance: September 19, 1952 Granted for: <u>Public Street Purposes</u> Description: All that portion of the easterly 82.5 feet of the westerly 247.5 feet of Lot 44, Tract No. 1000 as per map recorded in Book 19, pages 1 to 34 inclusive of Maps, in the office of the County Recorder of Los Angeles County, included within a strip of land 30 feet wide, lying northerly of and contiguous to the northerly line of Tract No. 13893, as per map recorded in Book 330, pages 31 to 32 of Maps, in the office of said County Recorder, Accepted by City of Los Angeles, October 17, 1952. Copied, Dec. 29, 1952

61/

23-611

イドイン

्**ग** ्रो

LACY 1-23-53

167

Recorded in Book 40096 page 151, O.R., Oct. 17, 1952; #435 Grantors: W. M. Erwin and Addie G. Erwin, husband and wife Grantee: <u>City of Los Angeles</u> Nature of Conveyance: Permanent Easement Date of Conveyance: February 4, 1951 Granted for: <u>Public Street Purposes</u> Description: All that portion of Lot 26, Tract No. 3898, as per map recorded in Book 44, page 22 of Maps, in the office of the County Recorder of Los Angelés County, described in Parcel 1 of deed recorded in Book 23312, page 375, and in Book 27763, page 181, both of Official Records, in the office of the County Recorder of said County, lying southeasterly of the following described linw: Beginning at the point of intersection of the southwesterly line of Stillwell Avenue, 60 feet wide, (formerly Stilwell Avenue, 60 feet wide), with the northwesterly line of Huntington Drive North, 50 feet wide, as said point of intersection is shown on map of said Tract No. 3898; thence southwesterly along said northwesterly line of Huntington Drive North, 809.66 feet; thence southwesterly along a curve, concave to the northwest, tangent southwesterly along a curve, concave to the northwest, tangent at its point of beginning to said northwesterly line, and having a radius of 1138.39 feet, an arc distance of 693.27 feet to a point of tangency in the northerly line of said Huntington Drive North. Accepted by City of Los Angeles, April 15, 1952 Copied, Dec. 29, 1952 Recorded in Book 40101 page 397, O.R., Oct. 17, 1952; #3931 Grantors:; Charles Horn and Betty Lynn Horn, husband and wife Grantee: <u>City of Los Angeles</u> Nature of Conveyance: Permanent Easement Date of Conveyance: September 24, 1952 Granted for: <u>Public Street Purposes</u> Description: The Southerly 30 feet of the west 60 feet of the east 195 feet of Lot 13 of Tract No. 1532, as per map recorded in Book 22, pages 130 and 131 of Maps in the office of the County Recorder of Los Angeles County. Accepted by City of Los Angeles, October 17, 1952. Copied, Dec. 29, 1952 Recorded in Book 40113 page 396, O.R., Oct. 20, 1952; #3051 RESOLUTION RESOLUTION WHEREAS, Lots 9 and 10, Tract No. 17282, recorded in Book 451, pages 35 and 36 of Maps, Records of Los Angeles County, were offered for dedication for public use for street purposes by said Tract, the dedication to be completed at such time as the Council shall accept the same for public street purposes; and NOW THEREFORE BE IT RESOLVED, that the former action of the City Council in rejecting said offer to dedicate is hereby rescinded and that the City of Los Angeles hereby accepts said Lots 9 and 10, Tract No. 17282, as public street, to be known as Coy Brivet BE IT FUTHER RESOLVED, that the Director of the Bureau of Right of Way and Land of the City of Los Angeles is hereby directed to record a certified copy of this Resolution in the office of to record a certified copy of this Resolution in the office of the County Recorder of Los Angeles County, State of California; I HEREBY CERTIFY that the foregoing resolution was adopted by the Council of the City of Los Angeles at its meeting of October 3, 1952. WALTER C. PETERSON, CITY CLERK Copied, Dec. 30, 1952 By A. M. Morris, Deputy

ر بر

<u>s</u> 2

927 LAN

2-18.

3

2-19-

LACY

Recorded in Book 40113 page 271, O.R., Oct. 20, 1952; #3052

#### **RESOLUTION**

WHEREAS, Lots 6 and 7, Tract No. 15356, recorded in Book 404, page 50 of Maps, in the office of the County Recorder of Los Angeles County, State of California, were offered for dedication for public use for street purposes by said Tract, the dedication to be completed at such time as the Council shall accept the same for public street purposes; and NOW THEREFORE BE IT RESOLVED, that the former action of the City Council in rejecting said offers to dedicate is hereby rescinded and that the City of Los Angeles hereby accepts said Lots 6 and Tract No. 15356 as public street to be known as Fielding Street; BE IT FURTHER RESOLVED, that the Director of the Bureau of Right of Way and Land of the City of Los Angeles is hereby directed to record a certified copy of this Resolution in the office of the County Recorder of Los Angeles County, State of California. I HEREBY CERTIFY that the foregoing resolution was adopted by the Council of the City of Los Angeles at its meeting of October 3,1952 WALTER C. PETERSON, CITY CLERK Copied, Dec. 30, 1952 By A. M. Morris, DEPUTY

**ر**ت م ŋ

Ť

\* m

5-91-

Ň

という

#### Recorded in Book 40113 page 272, O.R., Oct. 20, 1952; #3053

#### RESOLUTION

WHEREAS, Lot 53, Tract No. 14311, recorded in Book 298, pages 41 and 42, and Lots 126, 127, 128 and 129, Tract No. 17374, recorded in Book 426, pages 22 to 24, and Lot 161 and Lots 165 to 171, inclusive, Tract No. 17373, recorded in Book 451, pages 21, 22, 23, all of Maps, Records of Los Angeles County were offered for dedi-cation for public use for street purposes by said Tracts, the dedi-cations to be completed at such time as the Council shall accept the same for public street purposes: and

cations to be completed at such time as the Conncil shall accept the same for public street purposes; and NOW, THEREFORE BE IT RESOLVED, that the former actions of the City Council in rejecting said offers to dedicate are hereby rescanded and that the City of Los Angeles hereby accepts said Lot 53, except the easterly 45 feet thereof, Tract No. <u>14311</u>, and said Lots 126, 127 128 and 129, Tract No. <u>17374</u>, and said Lot 161 and Lots 165 to 171, inclusive, Tract No. <u>17373</u>, as public streets, said Lot 53, except the easterly 45 feet thereof, to be known as Strathern <u>Street</u>; said Lots 126 and 127 to be known as Bothwell Road; and said Lots 128 and 129 to be known as Melvin Avenue; and said Lots said Lots 128 and 129 to be known as Melvin Avenue; and said Lots 165 and 166 to be known as Blythe Street; and said Lots 167 and 168 to be known as <u>Hemmingway Street</u>; and said Lots 169 and 170 to be known as <u>Arminta Street</u>; and said Lots 161 and 171 to be known as <u>Elkwood Street</u>, and BE IT FURTHER MESOLVED, that the Director of the Bureau of Right of Way and Lond of the City of Los Angeles is bereby directed to

of Way and Land of the City of Los Angeles is hereby directed to record a certified copy of this resolution in the office of the County Recorder of Los Angeles County, State of California. I HEREBY CERTIFY that the foregoing resolution was adopted by the Council of the City of Los Angeles at its meeting of October 1,1952 WALTER C. PETERSON, CITY CLERK By A. M. Morris, Deputy

Copied, Dec. 30, 1952

53 13 6 and a second and a s I have a second and a I have a second and a

## Recorded in Book 40113 page 395, 0.R., Oct. 20, 1952; #3054

#### RESOLUTION

WHEREAS, Lot 3, Tract No. 14576, recorded in Book 377, page 32, and Lots 66 and 67, Tract No. 15868, recorded in Book 419, pages 36, 37 and 38, all of Maps, Records of Los Angeles, County, were offered for dedication for public use for street purposes by said Tract, the dedication to be completed at such time as the Conncil shall accept same for public street purposes; and NOW THEREFORE BE IT RESDLVED, that the former actions of the City Council in rejecting said offers to dedicate are hereby rescinded and that the City of Los Angeles hereby accepts said Lot 3, Tract No. 14576, and said Lots 66 and 67, Tract No.15868 as public street, to be known as Hatteras Street, and BE IT FURTHER RESOLVED, that the Director of the Bureau of Right of Way and Land of the City of Los Angeles is hereby directed to record a certified copy of this resolution in the office of the County Recorder of Los Angeles County, State of California. I HEREBY CERTIFY that the foregoing resolution was adopted by the Council of the City of Los Angeles at its meeting of October 2,1952 WALTER C. PETERSON, CITY CLERK Copied, Dec. 30, 1952 By A. M. Morris, Deputy

25:5

Ń

ŧŊ

n j(

Recorded in Book 40136 page 171, O.R., Oct. 22, 1952; #2483 Grantor: Mary T. Capdeville, a widow Grantee: <u>City of Los Angeles</u> Nature of Conveyance: Quitclaim Deed Date of Conveyance: October 15, 1952 (notarized date) Granted for: <u>Public Street Purposes</u> Description: All rights, title and interest in and to a permanent easement for public street purposes over all that

portion of Lot 9, Block 29, Los Angeles Land and Water Co's. Subdivision of a part of Maclay Rancho as per map recorded in Book 3, pages 17 and 18 of Maps, in the office of the County Recorder of Los Angeles County bounded and described as follows: Beginning at the intersection of the northeasterly line of the land described in deed to Mike J. Kunkel and wife, recorded in Book 1656, page 204 of Official Records in the office of said County Recorder, with the southeasterly line of the strip of land, 20 feet wide, described in deed to the City of Los Angeles for public street purposes, recorded in Book 6184, page 45 of said Official Records; thence northeasterly along said southeasterly line to the southwesterly line of the land described in deed to Charles A. Bridge and wife, recorded in Book 11452, page 309 of said Official Records; thence southeasterly along said southwesterly line to a line parallel with and distant 40 feet southeasterly, measured at right angles from said southeasterly line; thence southwesterly along said northeasterly line; thence northwesterly slong said northeasterly line to the point of beginning.

easterly line; thence northwesterly slong said northeasterly line to the point of beginning. Also, All that portion of said Lot 9, included between the northeasterly prolongations of the southeasterly line and of the Center line, of that portion of Sunland Bottleward, 80 feet wide, shown as Tomah Avenue on map of Tract No. 6929 as per map recorded in Book 74, pages 51 and 52 of Maps, in the office of the County Recorder of Los Angeles County, and lying southwesterly of the southwesterly line of the land described in said deed to Mike J. Kunkel and wife; Except that portion within the lines of any public street. Accepted by City of Los Angeles, Oct. 22, 1952

Recorded in Book 40136 page 175, O.R., Oct. 22, 1952; #2484 Lina Kofler, a widow City of Los Angeles Grantor: Grantee: Nature of Conveyance: Quitclaim Deed Date of Conveyance: September 29, 1952 Granted for: <u>Public Street Purposes</u> Description: All right, title and interest in and to a permanent easement and right of way for public street purposes being acquired by the City of Los Angeles over the southerly 25 feet of the westerly 50 feet of the easterly 330 feet of Lot 19, Tract No. 1000, as per map recorded in Book 19 pages 1 to 34 of Maps, in the office of the County Recorder of Los Angeles County, (said southerly 25 feet being measured from the northerly line of Victory Boulevard, 50 feet wide.) Accepted by City of Los Angeles, Oct. 22, 1952 Copied, Jan. 6, 1953 Recorded in Book 40136 page 179, O.R., Oct. 22, 1952; #2485 Grantor: Michele A. Ferrara, a single man, also known as Michael A. Grantee: <u>City of Los Angeles</u> Ferrara Nature of Conveyance: Permanent Easement Date of Conveyance: September 7, 1952 Public Street Purposes Grated for: All that portion of Lot 30, Tract No. 1000, as per map recorded in Book 19, pages 1 to 34 of Maps, in the office of the County Recorder of Los Angeles County, included in a strip of land 25 feet wide, lying Description: southerly of and contiguous to the southerly line of Victory Boulevard, 50 feet wide, said strip of land extending from the easterly line of the West 2 acres of the north 12 acres (said areas being computed to the centers of the adjoining streets) of said Lot 30, to the easterly line of said Lot. Accepted by City of Los Angeles, October 22, 1952 Copied, Jan. 6, 1953 Recorded in Book 40136 page 183, O.R., Oct. 22, 1952; #2486 Grantors: George W. Dean and Edna M. Dean, his wife City of Los Angeles Grantee: Nature of Conveyance: Permanent Easement Date of Conveyance: September 29, 1952 Public Street Purposes Granted for: The northerly 25 feet (measured southerly from and Description: contiguous to the southerly line of that portion of Victory Boulevard shown as Seventh Street on map of Tract No. 1000, recorded in Book 19, pages 1 to 34, inclusive of Maps, in the office of the County Re-corder of Los Angeles County) of the westerly 120 feet of the easterly 338 feet of Lot 31 in said Tract No. 1000. Accepted by City of Los Angeles, October 22, 1952 Copied, Jan. 6, 1953

5

1~1

4047

619

LACY 1-23-53

619

1-28-53

LACY

E-122

Recorded in Book 40161 page 427, O.R., Oct. 27, 1952; #1489 Grantors: Joseph W. Rector and Veronica M. Rector, husband/wife-Grantee: <u>City of Los Angeles</u> Nature of Conveyance: Grant Deed C.S. 8575 Date of Conveyance: July 31, 1952 Granted for: All those portions of Lots 167 and 196, Tract No. Description: 1719, as per map recorded in Book 21, pages 162 et seq, of Maps, in the office of the County Recorder of Los Angeles County, lying northwesterly of a line parallel with and distant 10 feet southeasterly, measured at right angles from the northwesterly line of said Lot 167, and the northeasterly and southwesterly prolongations of said northwesterly line. Accepted by City of Los Angeles, October 23, 1952 opied, Jan. 7, 1953 Recorded in Book 40167 page 341, O.R., Oct. 27, 1952; #2238 Grantor: Los Angeles Transit Lines, a corp. formerly Los Angeles Railway Corporation Grantee: <u>City of Los Angeles</u> Nature of Conveyance: Easement Date of Conveyance: June 27, 1949 Granted for: Highway All those portions of Lots 1 and 2, Power Plant Tract No. 1, as per map recorded in Book 9, page 75 of Maps, in the office of the County Recorder of Los Description: Angeles County, included within a parcel of land bounded and described as follows: Beginning at the point of intersection of the southwesterly line of said Lot 2 with the westerly line of said Lot 2; thenee northerly along the wester-ly lines of said Lots 2 and 1 a distance of 280.04 feet to the most northerly corner of said Lot 1; thence southeasterly along the northeasterly line of said Lot 1 a distance of 23.66 feet; thenee southerly inea direct line 268.43 feet to the point of beginning. Conditions not copied This instrument is subject to all valid and existing contracts leases, liens or encumbrances which may affect said property, and the word grant, used herein, shall not be construed as a covenant against the existence of any thereof. Accepted by City of Los Angeles, October 27, 1952 Copied, Jan. 7, 1953 Recorded in Book 40202 Page 107, O.R., October 30, 1952; #3309 Grantor: Howard W. Wheeler, unmarried man Grantee: <u>City of Los Angeles</u> Nature of Conveyance: Permanent Easement Date of Conveyance: September 24, 1952 Granted for: <u>Public Street Purposes</u> Description: All that portion of Lot 29, Tract No. 1000, in the City and County of Los Angeles, recorded in Book 19, City and County of Los Angeles, recorded in Book 19, page 1 of Maps, recorded in the office of the County Recorder of Los Angeles County, included in a strip of land 25 feet wide, lying southerly of and contigu-ous to the southerly line of Victory Boulevard, (shown as the South-erly line of Seventh Street, 50 feet wide, on said map), said strip of land extending from the westerly line of Tract No. 14193, record-ed in Book 289 Page 37 of Maps, of said County, to the westerly line of the westerly 82-1/2 feet of the easterly 165 feet of the westerly 660 feet of said lot 660 feet of said lot. Accepted by City of Los Angeles, October 30, 1952 Copied Jan. 7, 1953.

580

1454 2.5-53

2

2 6-53

イッダイ

LACY 1-25-53

173 Recorded in Book 40202 Page 110, O.R., October 30, 1952; #3310 Grantor: Arsen A. Nazarian, a single man, and Suren G. Nazarian and Alma Ruth Nazarian, his wife Grantee: <u>City of Los Angeles</u> Nature of Conveyance: Permanent Easement Date of Conveyance: September 24, 1952 <u>Public Street Purposes</u> The southerly 25 feet of that portion of Lot 18, Tract No. 1000, in the City and County of Los Angeles, recorded in Book 19 Page 1 of Maps, in the office of Granted for: Description: the Recorder of said County, bounded and described as follows: Beginning at a point in the southerly line of said lot, said point being distant West 116 feet from the south-east corner of said Lot; thence North parallel with the easterly line of said lot, 294 feet; thence West parallel with the southerly line of said lot, 95 feet; thence South parallel with the easterly line of said lot, 294 feet to a point in the southerly line of said lot; thence along said southerly line, East 95 feet to the point of beginning. Accepted by City of Los Angeles, October 30, 1952 Copied Jan. 7, 1953. Recorded in Book 40202 Page 114, O.R., October 30, 1952; Grantor: O. S. Upshall and Constance Upshall, his wife #3311 Grantee: <u>City of Los Angeles</u> Nature of Conveyance: Permanent Easement Date of Conveyance: October 1, 1952 Granted for: <u>Public Street Purposes</u> Description: The northerly 25 feet (measured southerly from and contiguous to the southerly line of that portion of Victory Boulevard, shown as Seventh Street on map of Tract No. 1000, Los Mageles County, California, City of Los Angeles, recorded in Book 19 page 1 of Maps, in the office of the Recorder of Los Angeles County) of the westerly 132 feet of the easterly 470 feet of Lot 31 in said Tract No. 1000. Accepted by City of Los Angeles, by Ordinance passed Aug. 14, 1952 Copied Jan. 7, 1953. Recorded in Book 40179 page 72, O.R., Oct. 28, 1952; #2701 Grantors: R. G. Hascall and Mary P. Mascall, husband and wife City of Los Angeles Grantee: Nature of Conveyance: Permanent Easement Date of Conveyance: September 25, 1952 Granted for: <u>Public Street Purposes</u> The Southerly 30 feet of the West 100 feet of the East 135 feet of Lot 13, Tract No. 1532, as per map recorded in Book 22, pages 130 and 131 of Maps, in Description: the office of the County Recorder of Los Angeles County. Accepted by City of Los Angeles, October 28, 1952 Copied, Jan. 7, 1953 E-122

679

ŝ

51 74 7

1-1-Y

623

1464 1-29-53

2 18-53

LACY

Recorded in Book 40182 page 30, O.R., Oct. 28, 1952; #3692 Entered in Judgment Book 2452 page 62, October 24, 1952 THE CITY OF LOS ANGELES, a municipal corporation, NO. 589-065 ) <u>FINAL ORDER OF CONDEMNATION</u> )(Parcels 28-A, 42-A, 58-A, 59-A, ) 62-A, 93-A, 28-B, 42-B, 58-B, 59-B ) 62-B, 93-B, 28-C, 42-C, 62-C, 93-C Plaintiff, -vs-ALTO L. SPANN, et al. Defendants.

NOW, THEREFORE, IT IS HEREBY ORDERED, ADJUDGED AND DECREED that the easements for public street purposes required for the widening and laying out of Imperial Highway, a public street of The City of Los Angeles, between Wadsworth Avenue and Main Street, in The City of Los Angeles, County of Los Angeles, State of California, as set forth in Paragraph X of the complaint on file herein, in and upon Parcels 28-A, 42-A, 58-A, 59-A, 62-A and 93-A, as designated and described in Paragraph XV of the said complaint, together with the right to improve, construct and maintain Imperial Highway and Imperial Highway as proposed to be widened and laid out between Wadsworth Avenue and Main Street, as set forth in Paragraph XI of the said complaint, contiguous to and abutting upon the real pro-perties designated and described in Paragraph XV of the said complaint as Parcels 28-B, 42-B, 58-B, 59-B, 62-B and 93-B, together with the easements for public street purposes for the extension of the slopes of cuts and fills as set forth in Paragraph XII of the said complaint in and upon the real prosaid complaint in and upon the real properties designated and described in Paragraph XV of the said complaint as Parcels 28-C, 42-C 62-C and 93-C be and the same are hereby condemned to the use of Plaintiff THE CITY OF LOS ANGELES, a municipal corporation, and to the use of the public for public street purposes of the City of 59-A, Los Angeles.

That the said Parcels 28-A, 42-A, 58-A, 62-A and 93-A are located in the City of Los Angeles, County of Los Angeles, State of California, and are more particularly described as follows; to wit: <u>PARCEL 28-A</u>: The northerly 25 feet of the easterly 50 feet of <u>PARCEL 28-A</u>: The northerly 25 feet of the easterly 50 feet of Lot 12, Tract No. 3598 as per map recorded in Book 40, page 23 of Maps, in the office of the Recorder of Los Angeles County. <u>PARCEL 42-A</u>: The southerly 25 feet of Lots 25 and 26, Tract No. 3598, as per map recorded in Book 40, page 23 of Maps, in the office of the County Recorder of Los Angeles County. <u>PARCEL 58-A</u>: A strip of land in Lot 35, Tract No. 3598 as per map recorded in Book 40, page 23 of Maps, in the office of the County Recorder of Los Angeles County, lying between a line parallel with and distant 55 feet westerly measured at right angles from the east-erly line of said Lot and the following described line: Beginning at a point in that certain course in Lot 35, said Tract No. 3598. at a point in that certain course in Lot 35, said Tract No. 3598, shown on map of said Tract as having a bearing of North 68° 38' 00" East and a length of 264.64 feet, distant on said course 46.58 feet southwesterly from the northeasterly terminus of said course; thence southerly in a direct line to a point in the southerly line of said Lot distant thereon 43 feet westerly from the southeasterly corner of said Lot.

Except that portion of said Lot lying southerly of the westerly prolongation of a line parallel with and distant 25 feet southerly measured at right angles from the northerly line of Lot 34,

measured at right angles from the northerly fine of lot 3., said Tract No. 3598. <u>PARCEL 59-A</u>: That portion of Lot 35, Tract No. 3598 as per map re-corded in Book 40, page 23 of Maps, in the office of the County Re-corner of Los Angeles County, lying northerly of the westerly pro-longation of a line parallel with and distant 25 feet southerly measured at right angles from the northerly line of Lot 34, said Tract No. 3598.

Except the easterly 55 feet of said Lot 35.

PARCEL 62-A: The southerly 25 feet of the easterly 42 feet of Lot 151, Tract No. 3754, as per map recorded in Book 41, page 7 of Maps, in the office of the County Recorder of Los Angeles County. PARCEL 93-A: The southerly 25 feet of the easterly 45 feet of the westerly 90 feet of Lot 141, Tract No. 3754, as per map recorded in Book 41, page 7 of Maps, in the office of the County Recorder of Los Angeles County. That the said Parcels 28-B, 42-B, 58-B 59-B, 62-B and 93-B are located in The City of Los Angeles, County of Los Angeles, State of California, and are more particularly described as follows; to wit: PARCEL 28-B: The easterly 50 feet of the northerly 125 feet of Lot
 12, Tract No. 3598, as per map recorded in Book 40, page 23 of Maps
 in the office of the County Recorder of Los Angeles County.
 Except the northerly 25 feet of said Lot.
 PARCEL 42-B: Lots 25 and 26, Tract No. 3598 as per map recorded
 in Book 40, page 23 of Maps, in the office of the County Recorder
 of Los Angeles County.

of Los Angeles County. Except the southerly 25 feet of said lots. <u>PARCEL 58-B</u>: The easterly 55 feet of Lot 35, Tract No. 3598 as per map recorded in Book 40, page 23 of Maps, in the office of the County Recorder of Los Angeles County. Exdept that portion of said Lot 35 described as follows: Beginning at the northeast corner of said Lot thence South 89° 26' 30" West along the northerly line of said Lot 8.42 feet to an angle point therein; thence South 68° 38' 00" West 46.58 feet; thence southerly in a direct line to a point in the southerly line of said Lot distant thereon 43 feet westerly from the southeasterly corner of said Lot; thence easterly along said southerly line 43 feet to said southeasterly corner; thence southerly line 43 feet to said southeasterly corner; thence northerly along the easterly line of said Lot to the point of be-ginning. Also, except that portion described in Par. 58-A hereof. <u>PARCEL 59-B</u>: Lot 35, Tract No. 3598, as per map recorded in Book 40, page 23 of Maps, in the office of the County Recorder of Los Angeles County, Except the easterly 55 feet of said Lot. Also, except the westerly 120 feet of said Lot. Also, except that portion described in Parcel 59-A hereof. <u>PARCEL 62-B</u>: The easterly 42 feet of Lot 151, Tract No. 3754, as per map recorded in Book 41, page 7 of Maps, in the office of the County Recorder of Los Angeles County. Except the southerly 25 feet of said lot.

County Recorder of Los Angeles County. Except the southerly 25 feet of said lot. <u>PARCEL 93-B</u>: The easterly 45 feet of the westerly 90 feet of Lot 141, Tract No. 3754 as per map recorded in Book 41, page 7 of Maps in the office of the County Recorder of Los Angeles County. Except the southerly 25 feet of said Lot. That the said Parcels 28-C, 42-C, 62-C and 93-C are located in the City of Los Angeles, County of Los Angeles, State of California, and are more particularly described as follows: <u>PARCEL 28-C</u>: The southerly 3 feet of the northerly 28 feet of the easterly 50 feet of Lot 12, Tract No. 3598 as per map recorded in Book 40, page 23 of Maps, in the office of the County Recorder of Los Angeles County.

Los Angeles County.

PARCEL 42-C: The northerly 3 feet of the southerly 28 feet of Lots 25 and 26, Tract No. 3598, as per map recorded in Book 40, page 23 of Maps, in the office of the County Recorder of Los Angeles County.

PARCEL 62-C: The northerly 5 feet of the southerly 30 feet of the easterly 42 fest of Lot 151, Tract No. 3754 as per map recorded in Book 41, page 7 of Maps, in the office of the County Recorder of Los Angeles County.

PARCEL 93-C: The northerly 4 feet of the southerly 29 feet of the easterly 45 feet of the westerly 90 feet of Lot 141, Tract No.3754 as per map recorded in Book 41, page 7 of Maps, in the office of the County Recorder of Los Angeles County. DATED this 22nd day of October, 1952

Barnes PRESIDING JUDGE OF THE SUPERIOR COURT

Copied, Jan. 7, 1953

Recorded in Book 40191 page 319, 0.R.,Oct. 29, 1952; #3169 Entered in Judgment Book 2452 page 310, October 27, 1952 THE CITY OF LOS ANGELES, a ) municipal corporation, ) No. 593,876 Plaintiff, ) -vs- )<u>FINAL ORDER OF CONDEMANTION</u> Max L. Appel, et al., ) (Parcels 3-A, 3-B and 3-C) Defendants ) tining Maria di

NOW, THEREFORE, IT IS HEREBY ORDERED, ADJUDGED AND DECREED; That the easement for public street purposes in and upon the real properties set forth and described in Paragraph VII of plaintiff's complaint as Parcel 3-A, and more particularly described in Paragraph XIII of Plaintiff's complaint, and the right to improve, construct and maintain the portions of the public street referred to in Paragraph VIII, contiguous to Parcel 3-B, described in the complaint on file herein, in accordance with, to the grades, in the manner, and within the limits shown on Special Plans and Profiles numbered P-13394 and P-13395 on file in the office of the City Engineer of the City of Los Angeles, together with the easement sought to be condemned herein in and upon and real property described in plaintiff's complaint on file herein as Parcel 3-C for the-extension of slopes of cuts necessary to improve, construct and maintain and laterally and vertically support the portions of public streets hereinabove referred to, which said easement for the extension of slopes of cuts shall expire ninety days after the date of acceptance by the Board of Public Works of the City of Los Angeles of the completed improvement as in Ordinance No. 97,936 proposed, be and same are hereby condemned to the use of the plaintiff, The City of Los Angeles, a municipal corporation, and to the use of the public and dedicated to such public use for public street purposes of said City; That the real property in and upon which said easement for public street purposes is hereby condemned is loated in the City of Los Angeles, County of Los Angeles, State of California and is more particularly described as follows, to-wit: <u>PARCEL 3-A</u>: The southerly 16 feet of Lot 81, Griffith's Subdivision of the southern slope of the Rancho Los Feliz and of Lots 15 and 17 Lick Tract, as per map recorded in Book 31, pages 77, 78, 79 and 80 of Miscellaneous Records, in the office of the County Recorder of

Los Angeles County. Except any portion of said lot lying westerly of the easterly line of Tract No. 3164, as per map recorded in Book 32, page 86 of Maps, in the office of the County Recorder of Los Angeles County. That the right condemned herein is as follows: The right to

That the right condemned herein is as follows: The right to improve, construct and maintain the portions of the public street referred to in Paragraph VIII of the complaint on file herein, in accordance with, to the grades, in the manner, and within the limits designated and shown on Special Plans and Profiles numbered P-13394 and P-13395 on file in the office of the City Engineer of said City hereinabove referred to, all as contemplated by Ordinance No. 97,936 of the City of Los Angeles, contiguous to certain real property, which said real property is located in the City of Los Angeles, County of Los Angeles, State of California, and is designated as Parcel 3-B, and is more particularly described as follows, towit:

follows, towit: <u>PARCEL 3-B</u>: That portion of Kot 81, Griffith's Subdivision of the southern slope of the Rancho Los Feliz and Lots 15 and 17, Lick Tract as per map recorded in Book 31, pages 77, 78, 79 and 80 of Miscellaneous Records, in the office of the County Recorder of Los Angeles County, and Lot 17, West portion of the Lick Tract, as per map recorded in Book 7, page 92 of Miscellaneous Records, in the office of the County Recorder of said County, and Lot 1, Tract No. 5257, Sheets 1 and 2 as per map recorded in Book 58, pages 87 and 88 of Maps, in the office of the County Recorder of said County,lying easterly of Tract No. 3164, as per map recorded in Book 32, page 86 of Maps, in the office of the County Recorder of said County. Except those portions included within the lines of Lots 11 and 18, Tract No. 5491, as per map recorded in Book 94, pages 35 and 36 of Maps, in the office of the County Recorder of said County. ALSO Except that portion condemned by the City of Los Angeles for the extension of Western Avenue entrance to Griffith Park in case No. 88921 of the Superior Court of the State of California, in and for the County of Los Angeles, by final decree of condemna-tion recorded in Book 6036 page 265 of Deeds in the office of the

County Recorder of said County. ALSO except Lot 1, Tract No. 5257, Sheets 1 and 2, as per map re-corded in Book 58, pages 87 and 88 of Maps, in the office of the County Recorder of said County.

ALSO except that portion described in Parcel 3-A hereof.

Subject to an easement for public street purposes over those portions of said Lot 81, fincluded within the lines of Live Oak Drive as shown on map of Tract No. 5257, Sheets 1 and 2, pages 87 and 88 of Maps, in the office of the County Recorder of said County and Tryon Road as shown on map of Tract No. 5491, recorded in Book 94, pages 35 and 36 of Maps, in the office of the County Recorder of said County.

That the easement condemned herein, in and upon certain real property set forth in Paragraph X, and more particularly described in Paragraph XIII of the complaint on file herein and designated as Parcel 3-C for the extension of slopes and of cuts necessary to improve, construct, maintain, and laterally and vertically support the portions of the public streets described in Paragraph VII of the complaint on file herein, in accordance with, to the grades, in the manner, and within the limits shown on Special Plans and Profiles numbered P-13394 and P-13395 on file in the office of the City Engineer of the City of Los Angeles which said easement shall expire ninety days after the date of acceptance by the Board of Public Works of the completed improvement as hereinabove proposed and as set forth in Ordinance No. 97,936, is in and upon that certain real property located in the City of Los Angeles, County of Los Angeles, State of California, and is more particularly described as follows, to-wit:

<u>PARCEL 3-C</u>; That portion of Lot 81, Griffith's Subdivision of the southern slope of the Rancho Los Feliz and of Lots 15 and 17 Lick Tract, as per map recorded in Book 31, pages 77, 78, 79 and 80 of Miscellaneous Records, in the office of the County Recorder of Los Angeles County, described as follows: Beginning at the intersection of the easterly line of said Lot 81 with a line parallel with and distant 16 feet northerly measured at right angles from the southerly line of said Lot; thence westerly in a direct line 10.20 feet to a point distant 18 feet northerly measured at right angles from the southerly line of said Lot; thence westerly in a direct line 40.01 feet to a point distant 19 feet northerly measured at right angles from said southerly line; thence westerly in a direct line 100 feet to a point in a line parallel with and distant 20 feet northerly measured at right angles from said southerly line thence westerly along said parallel line 200 feet; thence westerly in a direct line 50.04 feet to a point distant 18 feet northerly measured at right angles from said southerly line; thence westerly in a direct line to a point in the easterly line of Tract No. 3164 as per map recorded in Book 32, page 86 of Maps, in the office of the County Recorder of Los Angeles County, distant on said last mention-ed easterly line 19 feet northerly from said southerly line of Lot 81; thence southerly along said last mentioned easterly line 3 feet to a line parallel with and distant 16 feet northerly measured at right angles from the southerly line of said Lot 81; thence easterly along said parallel line to the point of beginning. DATED this 24 day of October, 1952

Copied, Jan. 7, 1953

Barnes PRESIDING JUDGE OF THE SUPERIOR COURT

178 Recorded in Book 40212 page 248, 0.R., Oct. 31, 1952; #3676 Grantor: City of Los Angeles Title Insurance and Trust Company, a corporation Grantee: Nature of Conveyance: Quitclaim Deed Date of Conveyance: October 6, 1952 Granted for: All that certain easement and right of way for storm drain purposes in the southeast 1/4 of Section 7, Township 1 South, Range 14 West, S.B.M., shown on plat thereof, filed in the Public Survey Office of the Bureau of Land Management of the United States, described in deed to the City of Los Angeles, recorded in Book 10721, page 19 of Official Records, in the office of the County Recorder of Los Angeles County. Copied, Jan. 8, 1953 Recorded in Book 40216 page 445, O.R., November 3, 1952; #1849 Grantors: Paul L. Combs and Marilyn W. Combs, husband and wife Grantee: <u>City of Los Angeles</u> Nature of Conveyance: Permanent Easement Nature of Conveyance: Fermanent Laborate Date of Conveyance: September 16, 1952 Granted for: <u>Public Street Purposes</u> Description: All those portions of a strip of land, 3 feet wide, in Lot 1 and in Lot 2, Block 21 of Tract No. 2032, as per map recorded in Book 21, page 101 of Maps, in the office of the County Recorder of Los Angeles County, lying southwesterly of and contiguous to that certain course described in Parcel H, of deed to the City of Los Angeles for public street purposes, recorded in Book 9397, page 224 of Official Records, in the office of the County Recorder of said County, as having a bearing of N. 21° 43' West and a length of 106.79 feet and, also lying southwesterly of and contiguous to the northwesterly and southeasterly prolongations of said certain course: Excepting therefrom, those portions lying within the lines of any public street the lines of any public street. Accepted by City of Los Angeles, October 30, 1952 Copied, Jan. 8, 1953 Recorded in Book 40247 Page 143, O.R., November 6, 1952; #2719 RESOLUTION WHEREAS, Lot 6, Tract No. 14648, recorded in Book 401, Pages 48 and 49 of Maps, Records of Los Angeles County, was offered for dedication for public use for street purposes by said Tract, the dedication to be completed at such time as the Council shall accept the same for public street purposes; NOW, THEREFORE BE IT RESOLVED, that the former action of the City Council in rejecting said offer to dedicate is hereby rescinded and that the City of Los Angeles hereby accepts said Lot 6, Tract No. 14648, as public street to be known as Weddington Street, BE IT FURTHER RESOLVED, that the Director of the Bureau of Right of Way and Land of the City of Los Angeles is hereby directed to record a certified copy of this resolution in the office of the County Re-corder of Los Angeles County, State of California. Adopted by Council of the City of Los Angeles, October 9, 1952 Copied Jan. 13, 1953.

Ś Å

Recorded in Book 40557 Page 416, O.R., December 18, 1952; #2788 Grantor: Los Angeles County Flood Control District Grantee:

City of Los Angeles Conveyance: Permanent Easement C = S = B - 2019 - 8Nature of Conveyance:

Level - Sal

Grantee: City of Los Angeles Nature of Conveyance: Permanent Easement Conference of Conveyance: October 7, 1952 Granted for: Public Street Purposes/CSB-2019-8 Description<u>HorPARCEL NO. 2761-Athose</u> portions of Lot 214 in Tract No. 1000, as shown on map recorded in Book 19, pages 1 to 34, inclusive, of Maps in the office of the Re-corder of the County of Los Angeles, of Lot 1 in Tract No. 1368, as shown on map recorded in Book 18, page 76, of Maps in the office of said Recorder, acquired by the Los Angeles County Flood Control District by Decree in Final Judgment recorded in Book 35565, page 321, of Official Records in the office of said Recorder, EXCEPTING therefrom those portions described in easements for streets recorded in Book 769, page 357, Book 7086, page 79, and Book 7715, page 336, all of Official Records in the office of said Recorder. PALSO, EXCEPTING therefrom that portion described in ease-ment for river channel recorded in Book 7091, page 4, of said Official Records. <u>AMSO, EXCEPTING</u> therefrom that portion of said Cortice and the south by the northerly line of the portions described in said easements recorded in Book 7086, page 79, and Book 7715, page 336, of said Official Records, and bounded on the north by the following described line: Beginning at a point in the east-erly line of the westerly 25.00 feet of Whitsett Avenue, as shown 65.00 feet wide on map of Tract No. 6891 recorded in Book 75, pages 61 and 62, of Maps in the office of said Recorder, distant N. 0° OI' OI'W. thereon 53.31 feet from its intersection with the southwest-erly prolongation of the center line of Valleyheart Drive, shown as "Valleyheart Drive North", 50.00 feet wide on said map of Tract No. 6891, said point of beginning being also on a curve concave to the north and having a radius of 586.74 feet, a radial line of said curve through said curve 99.30 feet, more or Less, to its inter-section with said northerly line. *CSB-2019-56* <u>Por PARCEL NO. 1303:</u> That portion of Lot 6 in Ijams Tract as shown on map recorded i

Por PARCEL NO. 1303: That portion of Lot 6 in Ijams Tract as shown on map recorded in Book 11, page 32, of Maps in the office of the Recorder of the County of Los Angeles, lying within the following described boundaries: Beginning at the intersection of the westerly line of the easterly 50.00 feet of Laurel Canyon Boule-vard, shown as "Pacoima Avenue" on map of Tract No. 10132, recorded in Book 144, pages 68 and 69, of Maps in the office of said Recorder, as said westerly line is established by the City Engineer of the City of Los Angeles and shown in said Engineer's Field Book 14306, pages 11, 17, 18 and 19, with the southwesterly prolongation of the center line of Valleyheart Drive, shown as "Valley Heart Drive North" on said map of Tract No. 10132, as said last mentioned center line is established by said Engineer and shown on pages 11 and 17 of said Field Book 14306; thence, from said intersection and along said westerly line, and southerly prolongation thereof, of the easterly 50.00 feet of Laurel Canyon Boulevard, S. 17° 21' 06" E. 274.20 feet; thence S. 31° 53' 31" W. 33.00 feet, more or less, to a point on the northerly prolongation of the easterly line of Lot 17, Tract No. 4541 as shown on map recorded in Book 49, page 33 of Maps in the office of said Recorder, this point being the true point of begin-ning; thence S. 31° 53' 31" W. 33.01 feet, more or less, to a point in a line parallel with and 50.00 feet westerly, measured at right angles, from the southerly prolongation of the above mentioned west-erly line of the easterly 50.00 feet of Laurel Canyon Boulevard; thence N. 17° 21' 06" W. along said parallel line to the southeast-erly line of Tract No. 7578 as shown on map recorded in Book 83, pages 19, 20 and 21, of Maps in the office of said Recorder; thence northeasterly along said southeasterly line to the aforementioned northerly prolongation of the easterly line of Lot 17 of Tract No. 4541; thence S. 17° 21' 06" E. along said last mentioned prolongation to the true point of beginning. Field Book 14306; thence, from said intersection and along said to the true point of beginning.

### C.S.B-2019-6

Partion PARCEL NO. 1310: Those portions of Lots 326, 393, 394, 395 and 396 in Tract No. 7578, as shown on map recorded in Book 83, pages 19, 20, and 21, of Maps in the office of the Recorder of the County of Los Angeles, lying southeasterly of the following described line: Beginning at the intersection of a line in Valleyheart Drive, shown Beginning at the intersection of a line in Valleyheart Drive, shown as "Valleyheart Drive North" on said map, which lies 25.00 feet easterly, measured at right angles from the westerly line of said Drive adjoining Lots 390 and 391 in said Tract, with the southwest-erly prolongation of the center line of Valleyheart Drive shown as "Valley Heart Drive North", 50.00 feet wide and adjoining Lots 92 and 93 as shown on map of Tract No. 10132, recorded in Book 144, pages 68 and 69, of Maps in the office of said Recorder, said inter-section being established by the City Engineer of the City of Los Angeles and shown in said Engineer's Field Book 14302, page 52; thence , from said point of beginning and along said line, and the southerly prolongation thereof, which lies 25.00 feet easterly from the easterly line of said Lots 390 and 391, S. 3° 51' 44" W. 131.30 feet; thence N. 86° 08' 16" W. 25.00 feet to a point in the easterly line of Lot 393 in said Tract No. 7578, said last mentioned point being the beginning of a curve concave to the northwest, said curve having a radius of 140.00 feet and being tangent to the easterly line of said Lot 393; thence, from said beginning of curve, south-westerly along said curve, 64.32 feet; thence, tangent to said curve, S. 30° 11' 03" W. 87.88 feet to the beginning of a tangent curve concave to the northwest and having a radius of 533.41 feet; thence, southwesterly along said last mentioned curve, 155.12 feet to the common point of tangency at the northeasterly terminus of that curve in the southeasterly boundary of Lot 326 in said Tract No. 7578 in the southeasterly boundary of Lot 326 in said Tract No. 7578 which has a radius of "208.98 feet", radial lines of said 533.41-foot radius and 208.98-foot radius curves through said common point of tangency bear N. 43° 09' 14" W. <u>PARCEL NO. 1397</u>: That portion of Lot 32 in Tract No. 10132, as shown on map recorded in Book 144, pages 68 and 69, of Maps in the office of the Recorder of the County of Los Angeles, lying southerly of the following described line: Beginning at a point in the east-erly line of said Lot 32 distant northerly thereon 0.96 feet from the southeasterly corner of said Lot; thence, westerly in a direct soline, 92.83 feet, more or less, to a point in that curve in the southwesterly line of said Lot which is concave to the southwest, and has a radius of "430.00 feet" and a length of "51.51 feet", as shown on said map, said last mentioned point being distant north-westerly, along said curve, 2.96 from the southeasterly extremity of said curve. PARCEL NO. 1398: Those portions of Lots 41 and 42 in Tract No. PARCEL NO. 1398: Those portions of Lots 41 and 42 in Tract No. 10074, as shown on map recorded in Book 143, pages 82, 83 and 84, of Maps in the office of the Recorder of the County of Los Angeles, lying northwesterly of the following described line: Beginning at a point in the westerly line of said Lot 41, distant thereon N. 17° 21' 06" W. 27.51 feet, more or less, from the most southerly corner of said Lot 41, said point of beginning also being the beginning of a curve tangent to the westerly line of said Lot 41, said curve being concave to the southeast, having a radius of 39.00 feet and of also being tangent to a line which is parallel to and 35.00 feet southeasterly, measured at right angles, from that course described

o southeasterly, measured at right angles, from that course described as having a bearing and length of "S. 33° 39' 10" W. 204.97 feet" as having a bearing and length of "D. D. D. D. T. ". Louis, Louis, No. N in "PARCEL 273" of a Decree in Final Judgment recorded in Book a 31686, page 342, of Official Records in the office of said Recorder; thence, from said point of beginning and beginning of curve, north-U easterly along said curve 34.72 feet to said point of tangency with said parallel line; thence, along said parallel line, N. 33° 39' 10" E. 127.01 feet, more or less, to the most westerly corner of Lot 43 in said Tract No. 10074. <u>PARCEL NO. 1400:</u> Those portions of Lots 228, 229 and 230, in Tract No. 7578, as shown on map recorded in Book 83, pages 19, 20 and 21, of Maps in the office of the Recorder of the County of Los Angeles, lying southerly of the following described line:

lying southerly of the following described line:

Beginning at a point in the center line of Bellingham Avenue, as shown 60.00 feet wide on said map, as said center line is established by the City Engineer of the City of Los Angeles and shown in said Engineer's Field Book 14302, pages 19 and 50, said point of beginning being distant along said center line, and the southerly prolongation thereof, N. 0° 01' 26" W. 51.26 feet from that 2-inch stake Shown on said page 50 of said Field Book as being at the intersection of the southerly prolongation of said center line with intersection of the southerly prolongation of said center line with that course in said Engineer's transit line in Valleyheart Drive, Shown as "Valleyheart Drive North" 50.00 feet wide on said map, Which extends "133.49 feet" southeasterly from said intersection to Nan angle point in said transit line; thence, from said point of Descipning 5 80° 581 34" W. 30.00 feet to a point in the easterly Nan angle point in said transit line; thence, from said point of Deginning, S. 89° 58' 34" W. 30.00 feet to a point in the easterly Oline of Lot 230 in said Tract No. 7578, said last mentioned point Deing the beginning of a curve concave to the northwest, said curve having a radius of 15.00 feet and being tangent, at said beginning of curve, to said easterly line of Lot 230; thence, from said beginning of curve, southwesterly along said curve, 25.46 feet; thence, tangent to said curve, N. 82° 47' 20" W. 82.12 feet to the point of tangency with the curve in the southerly boundary of Lots 228 and 126 in said Tract No. 7578 shown on said map as being con-cave to the south and having a radius of 309.27 feet. PARCEL NO. 1403: Those portions of Lots 231, 232, 233 and 321 in said curve <u>PARCEL NO. 1403</u>: Those portions of Lots 231, 232, 233 and 321 in Tract No. 7578, as shown on map recorded in Book 83, pages 19, 20 and 21, of Maps in the office of the Recorder of the County of Los Angeles, lying southerly of the following described line: Begin-ning at a point in the center line of Bellingham Avenue, as shown 60,00 feet wide on said map, as said center line is established by the City Engineer of the City of Los Angeles and shown in said Engineer's Field Book 14302, pages 19 and 50, said point of begin-ning being distant along said center line, and the southerly pro-longation thereof, N. 0° 01' 26" W. 38.03 feet from that 2-inch by stake shown on said page 50 of said Field Book as being at the intersection of the southerly prolongation of said center line with Pthat course in said Engineer's transit line in Valleyheart Drive, Shown as "Valleyheart Drive North" 50.00 feet wide on said map, Which extends "133.49 feet" southeasterly from said intersection to Swhich extends "133.49 feet" southeasterly from said intersection to an angle point in said transit line; thence, from said point of beginning, N. 89° 58' 34" E. 30.00 feet to a point in the westerly line of said Lot 231, said last mentioned point being the beginning of a curve concave to the northeast, said curve having a radius of 15.00 feet and being tangent, at said beginning of curve, to said westerly line of Lot 231; thence, from said beginning of curve, southeasterly along said curve 21.05 feet; thence, tangent to said curve, S. 80° 25' 40" E. 50.50 feet to the beginning of a tangent curve concave to the north and having a radius of 420.50 feet: curve concave to the north and having a radius of 420.50 feet; thence, easterly along said last mentioned curve, 116.07 feet to the common point of tangency with the curve in the southerly bound-ary of Lot 321 in said Tract which is concave to the north and has a radius of "571.50 feet", radial lines of said 420.50-foot radius and 571.50-foot radius curves through said common point of tangency bear N. 6° 14' 34" W. PARCEL NO. 1496: Tha

<u>PARCEL NO. 1406</u>: That portion of Lot 323 in Tract No. 7578, as shown on map recorded in Book 83, pages 19, 20 and 21, of Maps in the office of the Recorder of the County of Los Angeles, lying southerly of the following described line: Beginning at a point in the center line of Vantage Avenue, as shown 60.00 feet wide on said map, as said center line is established by the City Engineer of the City of Los Angeles and shown in said Engineer's Field Book 14302, pages 20 and 51, said point of beginning being distant along said center line, and the southerly prolongation thereof, N. 0° 01' 34" W. 28.61 feet from that 2-inch by 2-inch stake shown on said page of 1 of said Field Book as being at the intersection of the southerly prolongation of the southerly North" 50.00 feet wide on said map, which extends "80.76 feet"

E-122

westerly from said last mentioned intersection to an angle point in said transit line; thence, from said point of beginning, S. 89° 58' 26" W. 30.00 feet to a point in the easterly line of said Lot 323, said last mentioned point being the beginning of a curve concave to the northwest, said curve having a radius of 15.00 feet and being tangent, at said beginning of curve, to said easterly line of Lot 323; thence, from said beginning of curve, southwesterly along said curve 19.50 feet to the common point of tangency with the curve in curve 19.50 feet to the common point of tangency with the curve in the southerly boundary of said Lot 323 which is concave to the north and has a radius of "571.50 feet", radial lines of said 15.00-foot radius and 571.50 foot radius curves through said common point of tangency bear N. 15° 33' 26" W. PARCEL NO. 1407:, That portion of Lot 324 in Tract No. 7578, as shown on map recorded in Book 83, pages 19, 20 and 21, of Maps in the office of the Recorder of the County of Los Angeles, lying southerly of the following described line: Beginning at a point in the center line of Vantage Avenue,/Shown 60.00 feet wide on said map, as said center line is established by the City Engineer of the City of Los Angeles and shown in said Engineer's Field Book 14302, pages 20 and 51, said point of beginning being distant along said center line, and the southerly prolongation thereof, N. 0° 01' 34" W. 54.99 feet from that 2-inch by 2-inch stake shown on said page 51 of said Field Book as being at the intersection of the southerly & prolongation of said center line with that course in said Engineer's "transit line in Valleyheart Drive, shown as "Valleyheart Drive "North" 50.00 feet wide on said map, which extends "80.76 feet" west "Overly from said last mentioned intersection to an angle point in said transit line; thence, from said point of beginning, N. 89° 58' 26" E. 30.00 feet to a point in the westerly line of said Lot 324, 26" E. 30.00 feet to a point in the westerly line of said Lot 324, said last mentioned point being the beginning of a curve concave to the northeast, said curve having a radius of 15.00 feet and being tangent, at said beginning of curve, to said westerly line of Lot 324; thence, from said beginning of curve, southeasterly along said curve 28.55 feet to the common point of tangency with the curve in the southeasterly boundary of said Lot 324 which is concave to the northwest and has a radius of "208.98 feet", radial lines of said 15.00-foot radius and 208.98-foot radius curves through said common northwest and has a radius of "208.98 feet", radial lines of said 15.00-foot radius and 208.98-foot radius curves through said common point of tangency bear N. 19° 05' 23" W. <u>PARCEL NO. 1414</u>: That portion of Lot 1 in Tract No. 7578, as shown on map recorded in Book 83, pages 19, 20 and 21, of Maps in the office of the Recorder of the County of Los Angeles, lying south-owesterly of the following described line: Beginning at a point in the southeasterly line of said Lot 1, distant Northeasterly thereon N20.06 feet from the most southerly corner of said Lot; thence, in orthwesterly in a direct line 13.09 feet, more or less, to a point of in the westerly line of said Lot distant northerly, along said west-uerly line of Lot, 19.96 feet from said most southerly corner of Lot L <u>PARCEL NO. 1427</u>: Those portions of Lots 19 to 24, inclusive, in Block H in Tract No. 6891, as shown on map recorded in Book 75, pages 61 and 62, of Maps in the office of the Recorder of the County of Los Angeles, lying southerly of the following described line: Beginning at a point in a line established by the City Engineer of the City of Los Angeles as being parallel to and 40.00 feet westerly, Beginning at a point in a line established by the City Engineer of the City of Los Angeles as being parallel to and 40.00 feet westerly, measured at right angles, from the easterly line of Whitsett Avenue as shown 65.00 feet wide on said map, said parallel line being shown in said Engineer's Field Book 14302, pages 39, 42 and 46, said point of beginning being distant along said line established by said Engineer, N. 0° 01' 01" W. 100.46 feet from its intersection with the southwesterly prolongation of the center line of Valleyheart Drive, shown as "Valleyheart Drive North" on said map, said inter-section and center line of Drive being established by said Engineer and shown on pages 39, 46 and 47 of said Field Book; thence, from Said point of beginning, N. 89° 58' 59" E. 40.00 feet to the inter-section with said easterly line of Whitsett Avenue, said last mention-de intersection being the beginning of a curve concave to the north-east, having a radius of 15.00 feet and being tangent, at said beginning of curve, to said easterly line of Whitsett Avenue; thence, from said beginning of curve, southeasterly along said curve 23.47 from said beginning of curve, southeasterly along said curve 23.47 feet to the beginning of a tangent curve concave to the north and E-122

having a radius of 558.91 feet, radial lines of said 15.00-foot radius curve and said 558.91-foot radius curve bear N. 0° 19' 25" E. from the common point of tangency of said curves; thence, from said beginning of said 558.91-foot radius curve, easterly along said last mentioned curve 57.83 feet; thence, tangent to said last mentioned curve, N. 84° 23' 44" E. 165.18 feet to the beginning of a tangent curve concave to the northwest and having a radius of 15.00 feet; thence, northeasterly along said last mentioned curve 22.10 feet to its point of tangency with the westerly line of Wilkinson Avenue, 60.00 feet wide, as shown on said map; thence N. 89° 58' 10" E. 30.00 feet to the intersection with the center line of said Wilkinson Avenue, as said last mentioned center line is established by said Engineer and shown on pages 17 and 47 of said Field Book, said last mentioned intersection being distant along said last mentioned center line, and southerly prolongation thereof, N. 0° Ol' 50" W. 44.53 feet from its intersection with said center line of Valleyheart Drive. EXCEPTING from the above those portions of said Lots 19, 20 and 21 lying southerly of the following described line: Beginning at a point in said line established by the City Engineer 40.00 feetwesterly of the easterly line of Whitsett Avenue, distant thereon N. 0° 01' 01" W. 53.31 feet from its intersection with said southwesterly prolongation of the center line of Valleyheart Drive, said point of beginning being also the beginning of a curve, concave to the north, having a radius of 593.91 feet and being concentric with the curve before mentioned as having a radius of "558.91 feet", a radial line through said beginning of the 593.91-foot radius curve bears N. 5° 36' 36" E.; thence easterly along said last mentioned curve 116.25 feet, more or less, to its point of tangency with a line which is parallel to and 35.00 feet southerly, measured at right angles, from the line mentioned above as having a bearing of right angles, from the line mentioned above as having a bearing o "N. 84° 23' 44" E.;" thence, along said parallel line, N. 84° 23' 44" E. 100,00 feet. C.S.B-2019-7 PARCEL NO. 1428: That portion of Lot 18 in Block G in Tract No. 6891, as shown on map recorded in Book 75, pages 61 and 62, of Maps in the office of the Recorder of the County of Los Angeles, lying southerly of the following described line: Beginning at a point in the center line of Wilkinson Avenue, as shown 60.00 feet wide on said map, as said center line is established by the City Engineer of the City of Los Angeles and shown in said Engineer's Field Book 14302, pages 17 and 47, distant along said center line, and the southerly prolongation thereof, N. 0° Ol' 50" W. 53.31 feet from its intersection with the center line of Valleyheart Drive, shown as "Valleyheart Drive North" 50.00 feet wide on said map, as said last mentioned intersection and center line are established by said Engineer and shown on page 47 of said Field Book; thence, from said point of beginning, N. 89° 58' 10" E. 30.00 feet to the intersection with the easterly line of said Wilkinson Avenue, said last mentioned intersection being the beginning of a curve concave to the northeast, having a radius of 15.00 feet and being tangent, at said beginning of curve, to said easterly line of Wilkinson Avenue; thence, from said beginning of curve, southeasterly along said curve 25.02 feet to its point of tangency with the westerly prolongation of the southerly line of Lot 20 in said Block G; thence, from said last mentioned point of tangency, along said last mentioned westerly prolongation and southerly line, N. 84° 23' 44" E. to the southeasterly corner of said Lot 20. PARCEL NO. 1429: That portion of Lot 19 in Block G in Tract No.

PARCEL NO. 1429: That portion of Lot 19 in Block G in Tract No. 6891, as shown on map recorded in Book 75, pages 61 and 62, of Maps in the office of the Recorder of the County of Los Angeles, lying southerly of the westerly prolongation of the southerly line of Lot 20, in Block G in said Tract,

PARCEL NO. 1430: That portion of Lot 23 in Block G in Tract No. 6891, as shown on map recorded in Book 75, pages 61 and 62, of Maps in the office of the Recorder of the County of Los Angeles, lying southerly of the following described line:

C.S.B-2019-7-

E**-1**22

Beginning at a point in the center line of Rhodes Avenue, as shown 60.00 feet wide on said map, as said center line is established by the City Engineer of the City of Los Angeles and shown in said Engineer's Field Book 14302, pages 17, 45 and 47, distant along said center line N. 0° 00' 46" W. 35.78 feet from its intersection with the center line of Valleyheart Drive, shown as "Valleyheart Drive North" 50.00 feet wide on said map, as said last mentioned center North" 50.00 feet wide on said map, as said last mentioned center line is established by said Engineer and shown on pages 47 and 48 of said Field Book; thence, from said point of beginning, S. 89° 59' 14" W. 30.00 feet to the intersection with the westerly line of said. Rhodes Avenue, said last mentioned intersection being the beginning of a curve concave to the northwest, having a radius of 15.00 feet and being tangent, at said beginning of curve, to said westerly line of Rhodes Avenue; thence, from said beginning of curve, southwesterly along said curve 22.10 feet to its point of tangency with the south-erly line of said Lot 23. C.S.B-2019-7 <u>PARCEL NO. 1431:</u> Those portions of Lots 17, 18, 19, 20, 21 and 22 in Block F in Tract No. 6891, as shown on map recorded in Book 75, pages 61 and 62, of Maps in the office of the Recorder of the County of Los Angeles, lying within the following described boundaries: Beginning at a point in the center line of Shadyglade Avenue, 60.00 feet wide as shown on said map, as said center line is established by the City Engineer of the City of Los Angeles and shown in said Engineer's Field Book 14302, pages 18 and 48, distant thereon S. 0° Engineer's Field Book 14302, pages 18 and 48, distant thereon S. 0° Ol' 13" E. 935.53 feet from the center line of Valley Spring Lane, 60,00 feet wide, shown as "Valleyspring Lane" on said map, as said last mentioned center line is established by said Engineer and shown on pages 17 and 18 of said Field Book; thence, from said point of beginning, S. 89° 58' 47" W. 30.00 feet to the intersection with the westerly line of said Shadyglade Avenue, said last mentioned intersection being the beginning of a curve concave to the northwest, having a radius of 15.00 feet and being tangent at its point of beginning to said westerly line of Shadyglade Avenue; thence, from said beginning of curve, southwesterly along said curve 21.84 feet; thence,, tangent to said curve, S. 83° 23' 06" W. 91.25 feet to the intersection with the easterly prolongation of the southerly line of Lot 17 in said Block F: thence, from said last mentioned intersection intersection with the easterly prolongation of the southerly line of Lot 17 in said Block F; thence, from said last mentioned intersection and along said prolongation and southerly line of Lot 17, S. 84° 23' 44" W. 160.65 feet (said southerly line of Lot 17, being the northerly line of said Valleyheart Drive, 50.00 feet wide, the center line of said Valleyheart Drive being established by said Engineer and shown on pages 47 and 48 of said Field Book,) to the beginning of a tangent curve concave to the northeast and having a radius of 15.00 feet; thence northwesterly along said curve 25.03 feet to its point of tangency with the westerly line of said Lot 17; thence S. 89° 59' 14" W. 30.00 feet to a point in the center line of Rhodes Avenue, 60,00 feet wide. as said center line is established by the City Engineer feet wide, as said center line is established by the City Engineer of said City and shown in said Engineer's Field Book 14302, pages 17 and 47; thence S. 0° 00' 46" E. along said center line 44.59 feet to the intersection with the center line of Valleyheart Drive, 50.00 feet wide as said last mentioned center line and intersection are established by said Engineer and shown on pages 47 and 48 of said Field Book; thence continuing S. 0° 00' 46" E. along said center line 10.05 feet to the intersection with a line which is parallel to and 35.00 feet southerly, measured at right angles, from the above mentioned southerly line of Lot 17; thence along said parallel line N. 84° 23' 44" E. 211.07 feet to a point; thence N. 83° 23' 06" E. 131.08 feet to a point in said center line of Shadyglade Avenue; thence N. 0° Ol' 13" W. along said center line to the point of beginning. C.S.B-2019-7 PARCEL NO. 1437: Those portions of Lots 18, 19, 20, 21, 22 and 23 in Block E in Tract No. 6891, as shown on map recorded in Book 75, pages 61 and 62, of Maps in the office of the Recorder of the County of Los Appelos, lying within the following dependent of the County

of Los Angeles, lying within the following described boundaries:

Beginning at a point in the easterly line of Laurelgrove Avenue, as shown 30.00 feet wide on said map, as said easterly line is estab-lished by the City Engineer of the City of Los Angeles and shown as being the center line of a 60.00-foot street in said Engineer's Field Book 14302, pages 18 and 49, distant thereon N. 0° 00' 51" W. 60.88 feet from the intersection with the northeasterly prolongation of the center line of Valleyheart Drive, shown as "Valleyheart Drive North" 50.00 feet wide on said map, as said last mentioned center line and intersection are established by said Engineer and shown on pages 48 and 49 of said Field Book; thence, from said point of beginning, S. 89° 59' 09" W. 30.00 feet to the intersection with the westerly line of said 30.00-foot wide Laurelgrove Avenue, said last mentioned intersection being the beginning of a curve concave to the northwest, having a radius of 15.00 feet and being tangent at its point of beginning to sail westerly street line; thence, southwest-erly along said curve, 16.63 feet to the beginning of a tangent curve concave to the northwest and having a radius of 324.00 feet, radial lines of said 15.00-foot radius curve and said 324.00-foot radius curve bear N. 26° 29' 27" W. from the common point of tangency of said curves; thence, from said beginning of said 324.00-foot radius curve, southwesterly along said last mentioned curve, 21.55 feet to the beginning of a tangent curve concave to the north and having a radius of 690.75 feet, radial lines of said 324.00-foot radius curve and said 690.75-foot radius curve bear N. 22<sup>a</sup> 40' 46" W. from the common point of tangency of the two curves last mention-ed; thence, from said beginning of said 690.75-foot radius curve, westerly along said last mentioned curve 193.67 feet; thence, tan-gent to said last mentioned curve, S. 83° 23' 06" W. 28.58 feet to the beginning of a tangent curve concave to the northeast and having the beginning of a tangent curve concave to the northeast and having a radius of 15.00 feet; thence, northwesterly along said last men-tioned curve 25.29 feet to its point of tangency with the easterly line of Shadyglade Avenue, as shown 60.00 feet wide on said map, as said Shadyglade Avenue is located by said Engineer and the center line thereof shown on pages 18 and 48 of said Field Book; thence, from said last mentioned point of tangency, S.89° 58' 47" W. 30.00 feet to the intersection with said center line of Shadyglade Avenue distant thereon S. 0° 01' 13" E. 925.13 feet from its intersection with the center line of Valley Spring Lane, 60.00 feet wide, shown as "Valleyspring Lane" on said map, as said last mentioned center line is established by said Engineer and shown on pages 17 and 18 of line is established by said Engineer and shown on pages 17 and 18 of said Field Book; thence S. 0° 01' 13" E. along said center line of Shadyglade Avenue 55.53 feet to its intersection with a line which is parallel to and 35.00 feet southerly, measured at right angles, from that course described above as having a bearing and length of "S. 83° 23' 06" W. 28.58 feet"; thence along said parallel line N. 83° 23' 06" E. 79.65 feet to the beginning of a tangent curve con-cave to the north and having a radius of 725.75 feet; thence east-erly along said last mentioned curve 203.48 feet to the common point tangency with a curve concave to the northwest and having a radius of 359.00 feet, the common radial line of said 725.75-foot radius and 359.00-foot radius curves through said common point of tangency bears N. 22° 40' 46" W.; thence from said common point of tangency and northeasterly along said 359.00-foot radius curve 49.73 feet to its intersection with said center line of Laurelgrove Avenue; thence N. 0° 00' 51'W. along said center line 32.40 feet to the point of beginning. Said 725.75-foot radius and 359.00-foot radius curves are respectively concentric with the 690.75-foot and 324.00foot radius curves mentioned above. Accepted by City of Los Angeles, Copied Jan. 14, 1953.

185

Grantor:

City of Los Angeles Grantee: Nature of Conveyance: Permanent Easement Date of Conveyance: October 7, 1952 Granted for: Public Street Purposes Description: Those portions of Lots 34 and 35, Tract No. 6530, as per map recorded in Book 76, page 66 of Maps, in the office of the County Recorder of Los Angeles County, and those portions of Lots 127, 128, 129, 130, 131, and 121 in Tract No. 7730, as per map recorded in Book 86, pages 55 and 56 of Maps, in the office of the County Recorder of said County, lying southerly of the following described line: Beginning County, lying southerly of the following described line: Beginning at a point in the line which is common to the southerly boundary of Lot 35 in said Tract No. 6530 and to the northerly side line of Valleyheart Drive North, now Valleyheart Drive, as said Lot 35, Tract No. 6530 and Drive are shown on map recorded in Book 76, page 66 of Maps, in the office of the County Recorder of said County, said point of beginning being distant along said northerly side line of Drive South 82° 01' 15" West 96.13 feet from the westerly end of the 585.00 foot radius curve forming part of the southerly boundary of Lot 36 in said Tract No. 6530, the center line of Valleyheart Drive as shown on said map of Tract No. 7730 and of Valleyheart Drive shown as Valleyheart Drive North on said map of Tract No. 6530, being as established by the City Engineer of the City of Los Angeles and shown established by the City Engineer of the City of Los Angeles and shown in said Engineer's Field Book 14307, pages 25 to 30, inclusive, said point of beginning also being the beginning of a curve concave to the northeast, having a radius of 456.00 feet and being tangent at its point of beginning to said northerly side line of Drive; thence, from said point of beginning and northwesterly along said 456.00 foot radius curve 403.78 feet; thence, tangent to said last mentioned curve North 47° 14' 40" West 200.41 feet; thence South 42° 45' 20" West 26.67 feet to the intersection with the northwesterly prolongation of that part of the center line of said Valleyheart Drive which lies parallel to the southwesterly boundary of Lot 121 in said Tract No. 7730, said last mentioned intersection being distant along said last mentioned prolongation of center line of Drive, North 46° 16' 19" West 33.31 feet from its intersection with the radial line ex-tending South 43° 43' 41" West from the southeasterly end of the 646.23 foot radius curve in the southwesterly boundary of Lot 120 in said Tract No. 7730; ALSO, That portion of Lot 120 in said Tract No. 7730 lying within the following described boundary: Beginning at the most southerly corner of said Lot 120; thence along the southwesterly boundary of said Lot 120, North 46° 16' 19" West 67.07 feet to the beginning of a tangent curve in said southwesterly boundary of Lot 120 which is concave to the southwest and has a radius of 646.23 feet; thence northwesterly along said curve and boundary of Lot 120, a distance of 71.09 feet to its common point of tangency with a reverse curve in the boundary of said Lot 120, said last mentioned curve being concave to the East and having a radius of 13.12 feet; thence, from said common point of tangency with a curve in the boundary of said Lot 120, said last mentioned curve being concave to the southeast and having a radius of 178.00 feet; thence, from said last mentioned curve being concave to the southeast and having a radius of 178.00 feet; thence, from said last mentioned common point of tangency with a curve in the boundary of said Lot 120, said last mentioned curve being said 13.12.00 foot radius curve, 6.96 feet to the common point of tangency with a curve concave to the East and having a radius of 178.00 feet; thence, from said last mentioned common point of tangency and northeasterly along said 178.00 foot radius curve, 6.96 feet to the common point of tangency with a curve concave to the East and having a radius of 15.00 feet, radial lines ALSO, That portion of Lot 120 in said Tract No. 7730 lying within the concave to the East and having a radius of 15.00 feet, radial lines of said 178.00 foot radius and said 15.00 foot radius curves through said last mentioned common point of tangency bearing South 32° 43' 2' East; thence, from said last mentioned common point of tangency and southerly along said 15.00 foot radius curve, 28.21 feet to the common point of tangency with a reverse curve concave to the south-west and having a radius of 606 50 feet. radial lines of said 15.00 west and having a radius of 606.50 feet; radial lines of said 15.00 foot radius and said 606.50 foot radius curves through said last mentioned pommon point of tangency bear North 39° 30' 22" East and South 39° 30' 22" West respectively; thence from said last mentioned common point of tangency and southeasterly along said 606.50 foot radius curve, 34.40 feet; thence, tangent to said last mentioned E-122

Recorded in Book 40555 Page 316, O.R., December 18, 1952; #2790

Los Angeles County Flood Control District

curve, South 47° 14' 40" East 97.70 feet, more or less, to the intersection with the easterly boundary of said Lot 120; thence along said easterly boundary South 0° 01' 28" West 4.58 feet, more or less, to said point of beginning; ALSO, Those portions of Lots 101 to 119, inclusive, all in said Tract No. 7730, lying southerly of the following described line: Beginning at the point of intersection of the westerly line of the easterly 40.00 feet of Fulton Avenue, as shown 65.00 feet wide on said map and as said westerly line is established by the City Engâneer of the City of Los Angeles and shown in said Engineer's Field Books 14309, page 14 and 14307, pages 8 and 25, with a line which is parallel to and 15.00 feet southwesterly, measured at right angles from the northwesterly prolongation of the center line of Valleyheart Drive as shown 50 feet wide on said map, and as said center line of Drive is established by said Engineer and shown on pages 25 to 29, inclusive, of said Field Book 14307; thence, from said point of beginning and along said parallel line, South 42° 31' 46" East 423.04 feet; thence North 46° 37' 05" East 40.00 feet to a point in the southwesterly boundary of Lot 119 in said Tract No. 7730; thence South 44' 14' 04" East 95.65 feet; thence southeasterly along a tangent curve concave to the northeast and having a radius of 385.00 feet, an arc distance of 342.88 feet; thence, tangent to said curve North 84' 44' 15" East 172.50 feet; thence easterly along a tangent curve concave to the south and having a radius of 606.50 feet, an arc distance of 337.64 feet to its common point of tangency with a curve strongh said common point of tangency bear South 30° 13' 28" West and North 30° 13' 28" East, respectively; thence, from said common point of tangency and southeasterly along said 15.00 foot radius curve, 8.67 feet more or less, to its common point of tangency with the 58.43 foot radius curve in the southerly boundary of Lot 101 in said Tract No. 7730, said last mentioned common point of tangency being

Recorded in Book 40258 Page 248, O.R., November 7, 1952; #2569 Grantor: Frederick J. Kneeland and Grace D. Kneeland, h/w Grantee: <u>City of Los Angeles</u> Nature of Conveyance: Permanent Easement Date of Conveyance: September 24, 1952 Granted for: <u>Public Street Purposes</u> Description: All that portion of Block 299, The Maclay Rancho, as per map recorded in Book 37, Pages 5 to 16, inclusive, of Miscellaneous Records, in the office of the County

5-50

N

1 204

of Miscellaneous Records, in the office of the County Recorder of Los Angeles County, included in a strip of land, 60 feet wide, extending from the northeasterly line of Sharp Avenue, 60 feet wide, to the southwesterly line of that portion of Laurel Canyon Boulevard, 70 feet wide, shown as Sixteenth Street on said map of the Maclay Rancho (said Sharp Avenue being also shown as Seventeenth Street on said map), and lying 30 feet on each side of the following described center line: Beginning at a point in the center line of said Sharp Avenue, distant northwesterly thereon 359.75 feet from the center line of Filmore Street, 60 feet wide (shown as Fillmore Avenue on said map); thence northeasterly, in a direct line, to a point in the center line of said portion of Laurel Canyon Boulevard, formerly Sixteenth Street, 60 feet wide, distant northwesterly thereon 360.01 feet from said center line of Filmore Street.

E-122

ALSO, All that portion of said Block 299 included in a strip of land, 60 feet wide lying 30 feet on each side of the following described center line: Commencing at a point in the center line of the here-inabove described strip of land, 60 feet wide, distant thereon South 48° 30' 00" West 660 feet from said center line in Laurel Canyon Boulevard; thence South 41° 29' 49" East 75 feet to the TRUE POINT OF BEGINNING; thence North 41° 29' 49" West 150 feet; excepting from said last mentioned strip of land that portion included in the first herein described strip of land. By the execution of the within deed the grantors herein grant the above easement only insofar as grantors' fee title is included in said easement, it being understood however, that the grantors con-sent to the establishment of the easement as it is above described in its entirety and hereby subordinate to said easement any private rights of ingress, egress and/or public utilities that grantors may own or enjoy therein. Accepted by City of Los Angeles, November 7, 1952 Copied Jan. 14, 1953. Recorded in Book 40258 Page 262, O.R., November 7, 1952; #2570 Grantor: George W. Shippee and Leslie Shippee, h/w City of Los Angeles Grantee Nature of Conveyance: Permanent Easement Date of Conveyance: October 11, 1952 Public Street Purposes Same as 0.R., 40258 Page 248, November 7, 1952; #2569, Copied on Page 187. Granted for: Description: Accepted by City of Los Angeles, November 7, 1952 Copied Jan. 14, 1953. Recorded in Book 40258 Page 283, O.R., November 7, 1952; #2571 Grantor: Amy W. Sanborn, a single woman Grantee: <u>City of Los Angeles</u> Nature of Conveyance: Permanent Easement Date of Conveyance: September 24, 1952 Public Street Purposes Same as O.R. 40258 Page 248, November 7, 1952; #2569, Granted for: Description: Copied on Page 187. Accepted by City of Los Angeles, November 7, 1952 Copied Jan. 14, 1953. Recorded in Book 40258 Page 287, O.R., November 7, 1952; Grantor: James K. Ma Gouirk and Eleyce A. Ma Gouirk, h/w #2572 City of Los Angeles Grantee: Nature of Conveyance: Permanent Easement Date of Conveyance: September 26, 1952 Granted for: <u>Public Street Purposes</u> Description: Same as O.R. 40258 Page 248, November 7, 1952; #2569, Copied on Page 187. Accepted by City of Los Angeles, November 7, 1952 Copied Jan. 14, 1953.

Ŋ

Acy

Ń

Ś

Recorded in Book 40258 Page 291, O.R., November 7, 1952; #2573 Grantor: James B. Ross and Josie Ross, h/w Grantee: <u>City of Los Angeles</u> Nature of Conveyance: Permanent Easement Date of Conveyance: October 15, 1952 Granted for: <u>Public Street Purposes</u> Description: Same as O.R., 40258 Page 248, November 7, 1952; #2569, Copied on Page 187. Accepted by City of Los Angeles, November 7, 1952 Copied Jan. 14, 1953.

с Ü

\$

m 40

2-19.

LACY

2.5.53

939

rs 5.2

Recorded in Book 40273 Page 417, O.R., November 10, 1952; #2307

### RESOLUTION

WHEREAS, Lots 38 and 39, Tract No. 15952, recorded in Book 361, Pages 47 and 48 and Lots 50, 51 and 52, Tract No. 17118, recorded in Book 400, Pages 42 and 43 of Maps, Records of Los Angeles County, were offered for dedication for public use for street purposes by said Tracts, the dedication to be completed at such time as the Council shall accept the same for public street purposes; and NOW THEREFORE BE IT RESOLVED, that the former action of the City Council in rejecting said offers to dedicate are hereby rescinded and that the City of Los Angeles hereby accepts said Lots 38 and 39, Tract No. 15952, as public street to be known as Noble Avenue, and said Lots 50 and 51, Tract No. 17118 as public street to be known as Burnet Avenue and said Lot 52, Tract No. 17118 as public street to be known as Noble Avenue. Adopted by the :Council of the City of Los Angeles, October 10, 1952 Copied Jan. 15, 1953.

Recorded in Book 40273 Page 418, O.R., November 10, 1952; #2308

### RESOLUTION

WHEREAS, Lots 20, 21 and 22, Tract No. 13743, recorded in Book 366, Pages 30, 31, 32 and 33 of Maps, Records of Los Angeles County, were offered for dedication for public use for alley purposes by said Tract, the dedication to be completed at such time as the Council shall accept the same for public street purposes, NOW THEREFORE BE IT RESOLVED, that the former action of the City Council in rejecting said offer to dedicate is hereby rescinded and that the City of Los Angeles hereby accepts said Lots 20, 21 and 22, Tract No. 13743, <u>as public alley</u>. Adopted by the Council of the City of Los Angeles, October 10, 1952 Copied Jan. 15, 1953.

Recorded in Book 40273 Page 419, O.R., November 10, 1952; #2309

### RESOLUTION

WHEREAS, Lot 59, Tract No. 12338, recorded in Book 231, Pages 39, 40 and 41 of Maps, Records of Los Angeles County, was offered for dedication for public use for street purposes by said Tract, the dedication to be completed at such time as the Council shall accept the same for public street purposes. NOW THEREFORE BE IT RESOLVED, that the former action of the City Council in rejecting said offer to dedicate is hereby rescinded and that the City of Los Angeles hereby accepts said Lot 59, Tract 12338, as public street, to be known as Zelzah Avenue. Adopted by the Council of the City of Los Angeles, October 10, 1952 Copied Jan. 15, 1953.

189

# Recorded in Book 40273 Page 420, O.R., November 10, 1952; #2310 RESOLUTION WHEREAS, Lot 18, Tract No. 16838, recorded in Book 416, Pages 24 and 25, of Maps, Records of Los Angeles County, was offered for dedication for public use for street purposes by said Tract, the dedication to be completed at such time as the Council shall accept the same for public street purposes. NOW THEREFORE BE IT RESOLVED, that the former action of the City Council in rejecting said offer to dedicate is hereby rescinded and the the City of Los Angeles hereby accepts said Lot 18. Tract the the City of Los Angeles hereby accepts said Lot 18, Tract 16838, as public street to be known as Norwich Avenue. Adopted by the Council of the City of Los Angeles, October 21, 1952 Copied Jan. 15, 1953. Recorded in Book 40282 Page 215, 0.R., November 12, 1952; #3275 Grantor: City of Los Angeles Paul Oman and Helen Oman, h/w as j/t Grantee: Nature of Conveyance: Quitclaim Deed Date of Conveyance: October 24, 1952 Granted for: An undivided 19/20 interest in Lot 89, Tract No. 7798 as per map recorded in Book 101, Page 13 of Maps, Description: Records of Los Angeles County. Copied Jan. 19, 1953. Recorded in Book 40278 Page 274, O.R., November 12, 1952; #1379 Grantor: Samuel J. McNeill and Martha June McNeill, h/w City of Los Angeles Grantee: Grantee: <u>City of Los</u> Nature of Conveyance: Grant Deed Date of Conveyance: November 6, 1952 Granted for: The Northerly one-half of Lot 1 of Tract 7728, as per map recorded in Book 85, Pages 49 and 50 of Maps, in the Description: office of the county recorder of said county. SUBJECT fiscal year 1952-1953. Covenants, conditions, restrict-copied Jan. 19, 1953. TO: General and special county and city taxes for the Recorded in Book 40288 Page 327, O.R., November 13, 1952; #2332 Grantor: Rudolph Castro and Elfrida Castro, h/w and Orlando Castro and Matilda Castro, h/w <u>City of Los Angeles</u> Grantee: Nature of Conveyance: Permanent Easement Date of Conveyance: September 26, 1952 Granted for: <u>Public Street Purposes</u> Description: The southerly 30 feet of the East 314 feet of Lot 13 of Tract No. 1532, as per map recorded in Book 22, Pages 130 and 131, of Maps, in the office of the County Becorder of Los Angeles County EXCEPTING therefore Recorder of Los Angeles County. the east 195 feet of said land. EXCEPTING therefrom

Accepted by City of Los Angeles, November 13, 1952. Copied Jan. 21, 1953. 2-19-5.

404

5

В

5-2

LACY

613

50

-61

N

LACY

9

LACY

Recorded in Book 40300 page 424, O.R., Nov. 14, 1952; #3403

N

် ရ

5-10

5.7

546

<u>ي</u> ک

5

よっとて

2

しんし

~2-5-53

140

#### **RESOLUTION**

WHEREAS, certain portions of Lots 17, 18 and 19, Tract No. 17295, as per map recorded in Book 430, pages 4, 5 and 6 of Maps, in the office of the County Recorder of Los Angeles County, were offered for dedication for public use for street purposes, the dedication to be completed at such time as the Council shall accept the same for public street purposes. NOW THEREFORE BE IT RESOLVED, that the former action of the Council is rejecting said offer of dedication is rescinded insofar as it affects the following described portions of said lots, and that the City of Los Angeles hereby accepts as public street the northeasterly 5 feet of those portions of said Lots 17, 18 and 19 in Tract No. 17295 shown as <u>FUTURE STREET</u> on map of said Tract. Adopted by the Council of the City of Los Angeles, October 27, 1952 Copied, Jan. 21, 1953 Recorded in Book 40341 page 102, O.R., Nov. 19, 1952; #3308 Grantors: Isaac Morales and Maurilla Morales, husband/wife Grantee: <u>City of Los Angeles</u> Nature of Conveyance: Permanent Easement Date of Conveyance: October 17, 1952 Public Street Purposes Same as O.R. 40258 page 248, November 7, 1952; #2569 Granted for: Description: Copied on Page 187. Accepted by City of Los Angeles, Nov. 19, 1952 Copied, Jan. 23, 1953 Recorded in Book 40341 page 220, O.R., Nov. 19, 1952; #3309 Grantor: Victor C. Suardini, an unmarried man Grantee: <u>City of Los Angeles</u> Nature of Conveyance: Permanent Easement Date of Conveyance: October 22, 1952 Public Street Purposes Granted for: Same as O.R. 40258, page 248, November 7, 1952; #2569 Description: Copied on Page 187. Accepted by City of Los Angeles, Nov. 19, 1952 Copied, Jan. 23, 1953 Recorded in Book 40341 page 293, O.R., Nov. 19, 1952; #3310 Grantor: Lessie H. Maher, a widow Grantee: <u>City of Los Angeles</u> Nature of Conveyance: Permanent Easement Date of Conveyance: October 14, 1952 Public Street Purposes Same as O.R., 40258 page 248, November 7, 1952; #2569 Granted for: Description: Copied on Page 187. Accepted by City of Los Angales, Nov. 19, 1952 Copied, Jan. 23, 1953

191

192 Recorded in Book 40340 page 305, 0.R., Nov. 19, 1952; #155 Shell Oil Company, a corporation Grantor: Grantee: City of Los Angeles Nature of Conveyance: Grant Deed Date of Conveyance: May 29, 1952 -Granted for: <u>Public Street Purposes</u> Description: The southerly 8 feet of Lot 8, of Leibold & Bird Tract, as per map recorded in Book 9, page 171, Maps in the office of the County Recorder of Los Angeles County Recorder of Los Angeles TO BE USED FOR PUBLIC STREET PURPOSES County. Accepted by City of Los Angeles, Nov. 14, 1952 Copied, Jan. 23, 1953 65 Recorded in Book 40341 page 96, O.R., Nov. 19, 1952; #3307 Grantors: Felipe Vargas and Petra Vargas, h/w Grantee: <u>City of Los Angeles</u> Nature of Conveyance: Permanent Easement Date of Conveyance: October 20, 1952 Date of Conveyance: October 20, 1952 Granted for: <u>Public Street Purposes</u> Description: All that portion of the southwesterly half of Widney Street, 60 feet wide, shown on map of the Porter Land & Water Co's Resurvey of the Town of San Fernando, as per map\_recorded in Book 34, pages 65 and 66 of Miscellaneous Records, in the office of the County Recorder of Los Angeles County, and vacated by ordinance of the Board of Supervisors of said County, dated August 14, 1911, and **filted** in the office of said Board, lying between the northeasterly prolongation of the southeasterly line of Lot 15 and the north-easterly prolongation of the northwesterly line of Lot 16. Block easterly prolongation of the northwesterly line of Lot 16, Block 116, in said Porter Land & Water Co's. Resurvey of the Town of San Fernando. Accepted by City of Los Angeles, Nov. 19, 1952 Copied, Jan. 23, 1953 Recorded in Book 40340 page 404, O.R., Nov. 19, 1952; #3311 Grantors: Douglas R. Clark and Mary L. Clark, husband and wife Grantee: <u>City of Los Angeles</u> Nature of Conveyance: Permanent Easement 687 ា Date of Conveyance: September 11, 1952 10 <u>Public Street Purposes</u> The westerly 10 feet of the northerly half of Lot 338 Los Terrenitos Tract, Sheet No. 3 as per map re-corded in **Back** 24, page 81 of Maps, in the office of Granted for: N Description: of the County Recorder of Los Angeles County. Accepted by City of Los Angeles, Nov. 19, 1952 Copied, Jan. 23, 1953 Recorded in Book 40340 page 409, O.R., Nov. 19, 1952; #3312 Grantors: Paul Selig and Nola Selig, husband and wife m 20 N C Grantors: Faul Borles Grantee: <u>City of Los Amples</u> Nature of Conveyance: Permanent Easement Date of Conveyance: August 19, 1952 81.7 LACY ( Public Street Purposes The westerly 10 feet of the southerly half of Lot 338 Granted for: Description: Los Terrenitos Tract, Sheet No. 3, as per map recorded in Book 24, page 81 of Maps, in the office of the County Recorder of Los Angeles County. Accepted by City of Los Angeles, Nov. 19, 1952 Copied, Jan. 23, 1953

Recorded in Book 40340 page 414, O.R., Nov. 19, 1952; #3313 Grantorsi I. Shalom Ravetch and Sylvia Ravetch, h/w Grantee: <u>City of Los Angeles</u> Nature of Conveyance: Permanent Easement Date of Conveyance: August 28, 1952 Gganted for: <u>Public Street Purposes</u> All that portion of Lot 1, Zachau Tract, as per map recorded in Book 47, pages 11 and 12 of Maps, in the office of the County Recorder of Los Angeles County lying southerly of a line extending from a point in Description: the southwesterly line of said lot, distant north-westerly along said southwesterly line 83.62 feet from the easterly line of said lot, to a point in said easterly line distant northerly thereon 83.62 feet from said southwesterly line. Accepted by City of Los Angeles, Nov. 19, 1952 Copied, Jan. 23, 1953 Recorded in Book 40340 page 422, O.R., Nov. 19, 1952; #3315 Grantor: Teachers Insurance and Annuity Association of America, a New York corporation City of Los Angeles Grantee: Nature of Conveyance: Permanent Easement Date of Conveyance: October 6, 1952 Granted for: <u>Public Street Purposes</u> Description: All that portion of that certain parcel of land in Lot 108, Property of the Lankershim Ranch Land & Water Co., as per map recorded in Book 31, pages 39 to 44, inclusive of Miscellaneous Records, in the office of the County Recorder of Los Angeles County described in Parcel 1 of deed to S. H. Alexander, recorded in Book 34713 page 385, of Official Records in the office of said County Recorder, included within a strip of land 25 feet wide, lying southerly of and contiguous to the southerly line of that portion of Victory Boulevard, 75 feetwide, shown on map of Tract No. 15405, recorded in Book 375, pages 11 and 12 of Maps, in the office of said County Recorder. Accepted by City of Los Angeles, Nov. 19, 1952 Copied, Jan. 23, 1953 Recorded in Book 40333 page 310, O.R., Nov. 19, 1952; #3458 Entered in Judgment Book 2463 page 65, November 18, 1952 THE CITY OF LOS ANGELES, a THE CITI or in. municipal corporation, Plaintiff,) No. 588,546 FINAL ORDER OF CONDEMNATION JAMES M. FIDLER, et al., <u>Defendants</u>) (Parcels 11-A and 11-B) NOW, THEREFORE, IT IS HEREBY ORDERED, ADJUDGED, AND DECREED that the easement for public street purposes in and upon the real properties set forth and described in Paragraph XIV of the plaintiff's complaint as Parcel 11-A and the right to improve, construct and maintain the public improvements mentioned in plaintiff's complaint, contiguous to Parcel 11-B, described in the plaintiff's complaint, be, and the same is hereby condemned to the use of the plaintiff, The City of Los Angeles, a municipal corporation, and to the use of the public and dedicated to such public use for public street purposes of said City: That the real property in and upon which said easement for public street purposes is hereby condemned is located in the City of Los Angeles County of Los Angeles State of California and is of Los Angeles, County of Los Angeles, State of California, and is more particularly described as follows:

5 N

E-122

194

<u>PARCEL 11-A:</u> That portion of the southerly 125 feet of Lot 29, Del Mar Tract, as per map recorded in Book 6, page 154 of Maps, in the office of the County Recorder of Los Angeles County, lying easterly of a line parallel with and distant 30 feet westerly measured at right angles from the easterly line of said Lot 29.

That the right and easement condemned herein is as follows: The right to improve, construct and maintain the portions of the public street and alley referred to in Paragraph X of the complaint on file herein in accordance with, to the grades, in the manner, and within the limits shown on Special Plans and Profiles Nos. P-12858 and P-13371 on file in the office of the City Engineer of said City, hereinabove referred to, all as contemplated by Ordinance No. 97,624 as amended by Ordinance No. 98,172 of the City of Los Angeles, contiguous to certain real property which said real property is located in the City of Los Angeles, County of Los Angeles, State of California, and is designated as Parcel 11-B, and is more particularly described as follows, to-wit: <u>PARCEL 11-B</u>: The southerly 125 feet of Lot 29, Del Mar Tract, as per map recorded in Book 6, page 154 of Maps, in the office of the County Becorder of Los Angeles County.

County Recorder of Los Angeles County. Except the easterly 30 feet of said Lot. DATED this 14th day of November, 1952.

Barnes Presiding Judge of the Superior Court

7,

h

3/4

Copied, Jan. 23, 1953

Recorded in Book 40362 page 284, O.R., Nov. 21, 1952; #2313 Grantors: Howard W. Hanson and Winnifred D. Hanson, his wife Grantee: <u>City of Los Angeles</u> Nature of Conveyance: Permanent Easement Date of Conveyance: October 28, 1952 Granted for: <u>Public Street Purposes</u> Description: The northerly 25 feet (measured southerly from and contiguous to the southerly line of that portion of

Victory Boulevard shown as Seventh Street on map of Tract No. 1000, recorded in Book 19, pages 1 to 34 inclusive, of Maps, in the office of the County Recorder of Los Angeles County) of the westerly 180 feet of the easterly 270 feet of Lot 32 in said Tract No. 1000 Accepted by City of Los Angeles, November 21, 1952 Copied, Jan. 28, 1953

Recorded in Book 40367 page 430, O.R., Nov. 24, 1952; #2017

#### RESOLUTION

WHEREAS, Lot 12, Tract No. 14486, recorded in Book 328, pages 16 and 17 of Maps, in the office of the County Recorder of Los Angeles County, State of California, was offered for dedication for public use for street purposes by said Tract, the dedication to be completed at such time as the Council shall accept the same for public street purposes; and

NOW THEREFORE BE IT RESOLVED, that the former action of the City Council in rejecting said offer to dedicate is hereby rescinded and that the City of Los Angeles hereby accepts the westerly 120 feet of the easterly 240 feet of said Lot 12, Tract No.14486, as public street, to be known as Hartland Street, and, etc. Adopted by the Council of the City of Los Angeles, October 29, 1952 Copied, Jan. 28, 1953 Recorded in Book 40367 page 431, O.R., Nov. 24, 1952; #2018

12

0N

286

### **RESOLUTION**

WHEREAS, Lots 85 and 86, Tract No. 15292, recorded in Book 346 page 36, 37 and 38 of Maps, in the office of the County Recorder of Los Angeles County, State of California, were offered for dedication for public use for street purposes by said Tract, the dedication to be completed at such time as the Council shall accept the same for public street purposes; NOW THEREFORE BE IT RESOLVED that the former attion of the City

Council in rejecting said offer to dedicate is hereby rescinded and that the City of Los Angeles hereby accepts the westerly 40.94 feet of Lot 85 and the easterly 558.02 feet of Lot 86 of said Tract No. 15292, as public streets to be known as Morrison Street. Adopted by the Council of the City of Los Angeles, October 29, 1952 Copied, Jan. 28, 1953

### Recorded in Book 40367 page 432, O.R., Nov. 24, 1952; #2019

### **RESOLUTION**

WHEREAS, Lot 35, Tract No. 17806 recorded in Book 447 pages 28, 29 and 30 of Maps, Records of Los Angeles County, was offered for dedication for public use for street purposes by said Tract, the dedication to be completed at such time as the Council shall accept the same for public street purposes; and NOW THEREFORE BE IT RESOLVED, that the former action of the City Council in rejecting said offer to dedicate is hereby rescinded and that the City of Los Angeles hereby accepts said Lot 35, Tract No. 17806 as public street to be known as Ranchito Avenue. Adopted by the Council of the City of Los Angeles, Oct. 28, 1952 Copied, Jan. 28, 1953

Recorded in Book 40367 page 433, O.R., Nov. 24, 1952; #2020 RESOLUTION

WHEREAS, Lots 98, 99 and 100, Tract No. 16552, recorded in Book 392 pages 10, 11 and 12 and 13 of Maps, in the office of the County Recorder of Los Angeles County, State of California, were offered for dedication for public use for street purposes by said Tract, the dedication to be completed at such time as the Council shall accept the same for public street purposes; and

the same for public street at such time as the council shall accept the same for public street purposes; and NOW THEREFORE BE IT RESOLVED, that the former action of the City Council in rejecting said offers to dedicate is hereby rescinded and that the City of Los Angeles hereby accepts said Lot 98 except the northerly 43 feet thereof and Lots 99 and 100, said Tract No. 16552, as public streets, to be known as Beckford Avenue. Adopted by City Council of the City of L.A., October 30, 1952

Recorded in Book 40367 page 434, O.R., Nov. 24, 1952; **#2021** RESOLUTION

WHEREAS, Lots 57 and 58, Tract No. 18531, recorded in Book 454, pages 38 to 41 inclusive of Maps, in the office of the County Re corder of Los Angeles County, State of California, were offered for dedication for public use for street purposes by said Tract, the dedication to be completed at such time as the Council shall accept the same for public street purposes; and

NOW THEREFORE BE IT RESOLVED, that the former action of the City Council in rejecting said offers to dedicate is hereby rescinded and that the City of Los Angeles hereby accepts said Lots 57 and 58, Tract No. 18531 as public street, to be known as Oldham Street. Adopted by the Council of the City of Los Angeles, October 30, 1952 Copied, Jan. 28, 1953 Recorded in Book 40369 page 414, O.R., Nov. 24, 1952; #2924 Entered in Judgment Book 2458 page 315, November 12, 1952 THE CITY OF LOS ANGELES, a municipal corp.) Plaintiff, ) No. 579,550 )FINAL ORDER OF CONDEMNA<sup>4</sup> -vs-PACIFIC ELECTRIC RAILWAY COMPANY, a corp. TION )Parcels 1-A, 2-A, 3-A,4-A Defendants. et al. NOW, THEREFORE, IT IS HEREBY ORDERED, ADJUDGED AND DECREED that the easements required for public street purposes for the widening and laying out of Venice Boulevard between Second Avenue and Sixth Avenue, in the City of Los Angeles, County of Los Angeles, State of California, as set forth in Paragraph VI of the First Amended Complaint, in, upon, along and across Parcels 1-A, 2-A, 3-A and 4-A, as set forth in Paragraph IX of said First Amended Complaint, 4-A, as set forth in Paragraph IX of said First Amended Complaint, be, and the same are hereby, condemned to the use of the Plaintiff the City of Los Angeles, a municipal corporation, and to the use of the public for public street purposes of the City of Los Angeles That Parcels 1-A, 2-A, 3-A and 4-A hereinbefore referred to are described as follows, to-wit: <u>PARCEL 1-A:</u> Lot 2, Tract No. 3186 as per map recorded in Book 33, pages 98 and 99 of Maps, in the office of the County Recorder of Los Angeles County, except any portion thereof included within any public street. any public street. PARCEL 2-A: Lot 3, Tract No. 3186 as per map recorded in Book 33, pages 98 and 99 of Maps, in the office of the County Recorder of Los Angeles County, except any portion thereof included within any public street. PARCEL 3-A: Lot 4, Tract No. 3186 as per map recorded in Book 33, pages 98 and 99 of Maps, in the office of the County Recorder of Los Angeles County, except any portion thereof included within any public street. PARCEL 4-A: Lot 5, Tract No. 3186 as per map recorded in Book 33, pages 98 and 99 of Maps, in the office of the CountyRecorder of Los Angeles County, except any portion thereof included within any public street. DATED this 7th day of November, 1952. Barnes Presiding Judge of the Superior Ct. Copied, Jan. 28, 1953 Recorded in Book 40382 Page 387, O.R., November 25, 1952; #2867 Grantor: Helen S. Splane and Paul R. Splane, H/W City of Los Angeles Grantee: Nature of Conveyance: **Fer**manent Easement Date of Conveyance: Determinent Dasement Date of Conveyance: October 15, 1952 Granted for: <u>Public Street Purposes</u> Description: The southerly 30 feet of the westerly 80 feet of the easterly 339 feet of Lot 71, Tract No. 1081, as per map recorded in Book 17, Pages 130 and 131, of Maps, in the office of the County Recorder of Los Angeles County. Accepted by City of Los Angeles, November 25, 1952. Copied Jan. 29, 1953.

'n

Recorded in Book 40382 Page 437, O.R., November 25, 1952; #2872 Grantor: Los Angeles City School District City of Los Angeles Grantee: Nature of Conveyance: Easement Date of Conveyance: October 10, 1952 <u>Public Street Purposes</u> Lots 2 and 3 of Tract No. 15643, as per map recorded in Book 350, Pages 22 and 23 of Maps, in the office of the County Recorder of Los Angeles County. Granted for: Description: Accepted by City of Los Angeles, November 25, 1952 Copied Jan. 29, 1953. Recorded in Book 40382 Page 441, O.R., November 25, 1952; #2873 Grantor: Los Angeles City School District Grantee: <u>City of Los Angeles</u> Nature of Conveyance: Easement Date of Conveyance: October 3, 1952 <u>Public Street Purposes</u> Lots 2, 3, 4, and 5, of Tract No. 16165, as per map recorded in Book 396, Pages 37 and 38 of Maps, in the office of the County Recorder of Los Angeles County. Granted for: Description: Accepted by City of Los Angeles, November 25, 1952 Copied Jan. 29, 1953. Recorded in Book 40379 Page 206, O.R., November 25, 1952; #3496 RESOLUTION WHEREAS, Lots 607 to 611, inclusive, Tract No. 17450, recorded in Book 427, Pages 27 to 33, inclusive, of Maps, Records of **Los** Angeles County, were offered for dedication for public use for street purposes by said Tract, the dedications to be completed at such time as the Council shall accept the same for public street purposes; NOW THEREFORE BE IT RESOLVED, that the former action of the City Council in rejecting said offer to dedicate is hereby rescinded and that the City of Los Angeles hereby accepts said Lots 607 to 611, inclusive, Tract No. 17450 as public street, said Lots 607, 608 and 609 to be known as Maplewood Avenue, and said Lots 610 and 611 to be known as Morningside Way; Adopted by the Council of the City of Los Angeles, October 27, 1952. Copied Jan. 29, 1953. Recorded in Book 40379 Page 207, O.R., November 25, 1952; #3497 RESOLUTION WHEREAS, Lots 8 and 9, Tract No. 17585, recorded in Book 447, Page 9 to 12, inclusive, and Lots 31 and 32, Tract No. 17771, recorded in Book 440, Pages 19 and 20, and Lots 102, 103, 104, and 105, Tract No. 17772, recorded in Book 447, Pages 31 to 35, inclusive, all of Maps, Records of Los Angeles County, were offered for dedication for public use for street purposes by said Tracts, the dedications to be completed at such time as the Council shall accept the same for public street purposes; NOW THEREFORE BE IT RESOLVED, that the former actions of the City Council in rejecting said offer to dedicate ; is hereby rescinded and that the City of Los Angeles hereby accepts Lots 8 and 9, Tract No. 17585, as public street to be known as Hayvenhurst Avenue; and Lots 31 and 32, Tract No. 17771, as public street to be known as Escalon Street: and Lots 102, 103, 104 and 105, Tract No. 17772, as public street to be known as Escalon Drive. Adopted by the Council of the City of Los Angeles, Oct. 27, 1952 Copied Jan. 29, 1953.

8

386

285

3 6

198 Recorded in Book 40382 Page 322, O.R., November 25, 1952; #2860 Grantor: Los Angeles County Flood Control District Grantee: <u>City of Los Angeles</u> Nature of Conveyance; Quitclaim De Date of Conveyance: June 10, 1952 Quitclaim Deed Granted for: Those portions of those parcels of land in Lots 238, 240, 279 and 280 of "Plat showing Dividing Line between the Land of J. B. Lankershim and Lots 234, 235, 236, 237, and 238 of the Lankershim Ranch-Land and Water Co.," Description: as shown on map recorded in Book 83, pages 11 and 12, of Miscellaneous Records, in the office of the Recorder of the county of Los Angeles, described in easement deeds to Los Angeles County Flood Control District, recorded in Book 8158, page 257 and Book 7356, page 398, both of Official Records, in the office of said Recorder. EXCEPTING therefrom that portion lying northerly of the Southerly side line and the Mesterly prolongation of said side line Southerly side line and the westerly prolongation of said side line of that 280-foot wide strip of land described in "Parcel 279" in a Final Judgment had in Superior Court Case No. 539872, recorded in Book 34731, page 385, of said Official Records.ALSO EXCEPTING there-from any portion lying northerly of the southerly line and the easterly continuation thereof, of that 60-foot wide strip of land des-cribed in "Parcel 1368" in a Final Judgment had in said Superior Court Case, recorded in Book 29888, page 334, of said Official Records. Subject to all matters of record. Accepted by City of Los Angeles, September 22, 1952 Copied Jan. 29, 1953. Re-recorded in Book 40826 Page 211, O.R., January 27, 1953; #2702 Recorded in Book 40379 Page 447, 0.R., November 25, 1952; Grantor: Charles R. Spink, Jr., and Cloris M. Spink, h/w Grantee: <u>City of Los Angeles</u> Nature of Conveyance: Grant Deed #2879 Date of Conveyance: August 28, 1952 Granted for: The westerly 1 foot of that portion of that certain parcel of land in Lot 411, Tract No. 1000, as per map recorded in Book 19, Pages 1 to 34 of Maps, in the office of the County Recorder of Los Angeles County, Description: described in deed to Charles R. Spink, Jr., and Cloris M. Spink, recorded in Book 35378, Page 114, of Official Records in the office of said County Recorder, included in a strip of land, 30 feet wide, lying northerly of and contiguous to the westerly prolon-gation of the northerly line of Lot 12, Block 3, Tract No. 5526, as per map recorded in Book 94, Pages 87 and 88 of Maps, in the office of the County Recorder of said County. of the County Recorder of said County. Accepted by City of Los Angeles, November 25, 1952; Copied Jan. 29, 1953. Recorded in Book 40386 Page 97, O.R., November 25, 1952; #2875 Grantor: Title Insurance and Trust Company, a corp. <u>City of Los Angeles</u> Conveyance: Quitclaim Deed Grantee: Nature of Conveyance: Date of Conveyance: September 24, 1952 Granted for: Granted for: Description: All right, title and interest in and to that certain easement for canals, ditches, etc. as reserved by Title Insurance and Trust Company, a corporation in deed recorded in Book 6466, Page 178, and in deed re-corded in Book 2576, Pages 256, Official Records, in the office of the County Recorder of Los Angeles County, insofar as said easement may affect a permanent easement and right of way for public street purposes being acquired by the City of Los Angeles over, all that real property in the City of Los Angeles, County of Los Angeles, State of California, described as: E-122

8

WALL &

212

LACY 2-19-53

284

2.19

The southerly 10 feet of Lot 21, Tract No. 1875, as per map recorded in Book 19, Page 38 of Maps, in the office of the County Recorder of Los Angeles County; ALSO, The northerly 35 feet of the southerly 45 feet of the westerly 10 feet of said lot; ALSO, The northerly 40 feet of the southerly 50 feet of the easterly 10 feet of said Lot. Accepted by City of Los Angeles, November 25, 1952 Copied Jan. 29, 1953. Re-recorded in Book 40826 Page 207, O.R., January 27, 1953; #2701 Recorded in Book 40386 Page 146, O.R., November 25, 1952; Grantor: Charles R. Spink, Jr., and Cloris M. Spink, h/w Grantee: <u>City of Los Angeles</u> Nature of Conveyance: Permanent Easement #2880 Date of Conveyance: August 28, 1952 Public Street Purposes Granted for: Description: All that portion of that certain parcel of land in Lot 411, Tract No. 1000, as per map recorded in Book 19, Pages 1 to 34 of Maps, in the office of the County Re-corder of Los Angeles County, described in deed to Charles R. Spink, Jr., and Cloris M. Spink, recorded in Book 35378, Page 114, of Official Records in the office of said County Recorder, included in a strip of land, 30 feet wide, lying northerly of and contiguous to the westerly prolongation of the northerly line of Lot 12, Block 3, Tract No. 5526, as per map record-ed in Book 94, Pages 87 and 88 of Maps, in the office of said County Recorder; EXCEPTING therefrom, the westerly 1 foot. Accepted by City of Los Angeles, November 25, 1952; Copied Jan. 29, 1953. Description: All that portion of that certain parcel of land in Lot Re-recorded in Book 40824 Page 383, O.R., January 27, 1953; #2700 Recorded in Book 40386 Page 143, O.R., November 25, 1952; #2881 Grantor: Robert B. Yeager and Jacqueline Yeager, h/w <u>City of Los Angeles</u> Conveyance: Grant Deed Grantee: Nature of Conveyance: Date of Conveyance: September 2, 1952 Granted for: Description: The westerly 1 foot of that portion of that certain parcel of land in Lot 411, Tract No. 1000, as per map recorded in Book 19, Pages 1 to 34 of Maps, in the office of the County Recorder of Los Angeles County, described in deed to Robert B. Yeager, recorded in Book 28040, Page 66 of Official Records in the office of said County Recorder, included in a strip of land, 30 feet wide, lying southerly of and contiguous to the westerly prolongation of the southerly line of Lot 11, Block 1, Tract No. 5526, as per map recorded in Book 94, Pages 87 and 88 of Maps, in the office of said County Recorder. Accepted by City of Los Angeles, November 25, 1952 Copied Jan. 29, 1953. Recorded in Book 40382 Page 347, O.R., November 25, 1952; #2865 Grantor: Winston Miller and Beatrix Miller, also known as Beatrix Busch Miller, h/w, who acquired title as Winston Miller, a single man and Beatrix Busch, a single woman Grantee: <u>City of Los Angeles</u> Nature of Conveyance: Permanent Easement Nature of Conveyance: Fermanent Hasement Date of Conveyance: October 2, 1952 Granted for: <u>Public Street Purposes</u> Description: The southerly 30 feet of the easterly 109 feet of the westerly 629 feet of Lot 71, Tract No. 1081, as per map recorded in Book 17, Pages 130 and 131 of Maps, in the office of the County Recorder of Los Angeles County Accepted by Caty of Los Angeles, November 25, 1952 Copied Jan. 29, 1953. E-122

2.19.53

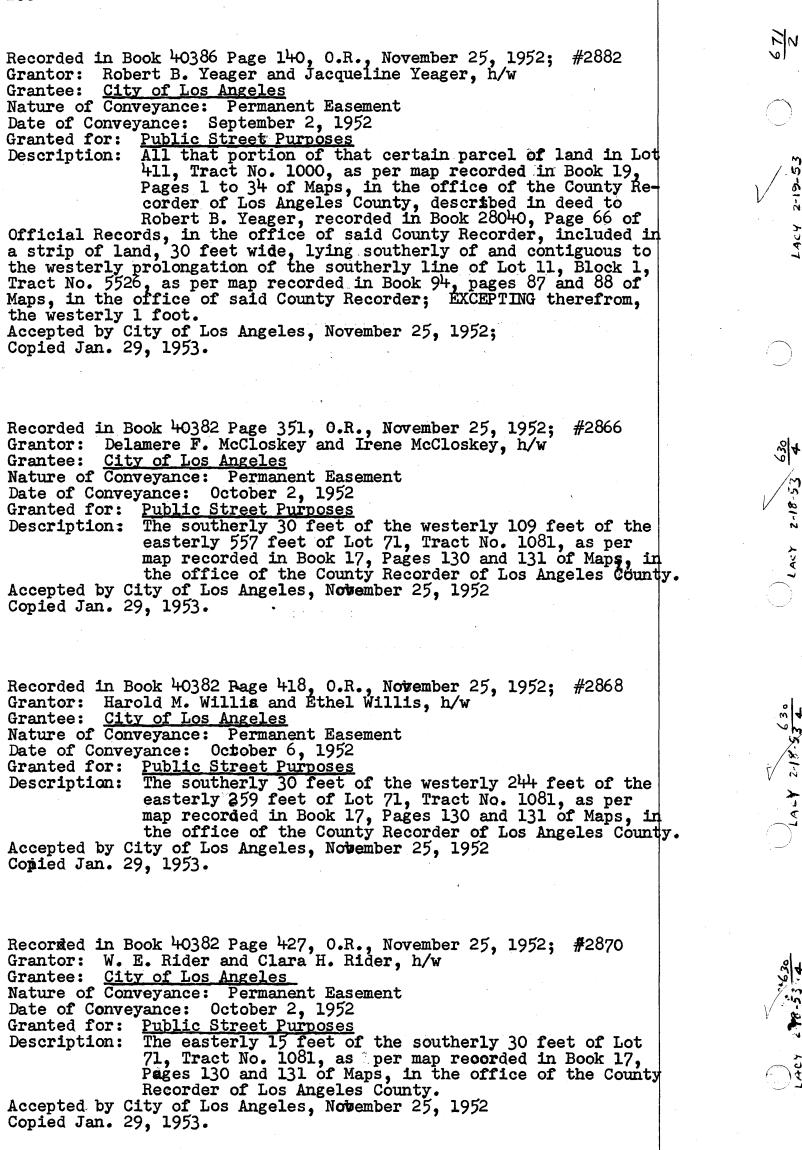
どっそ 7

1414 2-17-53

5430

8-2

224



2-19-5.

LACY

Recorded in Book 40382 Page 445, O.R., November 25, 1952; #2874 Grantor: Glenn A. Perry and Corabell Perry, h/w City of Los Angeles Grantee: Nature of Conveyance: Permanent Easement Nature of Conveyance: Permanent Easement
Date of Conveyance: October 13, 1952
Granted for: Public Street Purposes
Description: The southerly 30 feet of the easterly 100 feet of the
westerly 887 feet of Lot 21, Tract No. 1875, as per
map recorded in Book 19, Page 38 of Maps, in the
office of the County Recorder of Los Angeles County.
Accepted by City of Los Angeles, November 25, 1952.
Copied Jan. 29, 1953. Copied Jan. 29, 1953. Recorded in Book 40387 Page 89, O.R., November 26, 1952; #156 Grantor: Peter K. Okada and Mutsuko Mary Okada, his wife Grantee: <u>City of Los Angeles</u> Nature of Conveyance: Grant Deed Date of Conveyance: December 21, 1951 Granted for: <u>Public Street Purposes</u> Purposes All that portion of the Southeast one quarter of the Northeast one quarter of Section 35, Township 1 South, Range 14 West, S.B.M., according to the official plat thereof on file in the bureau of Land Management of the United States, bounded and described as follows: Description: Beginning at the Northwest corner of Lot 15, Strong and Dickinson's West Washington Street Tract, in the County of Los Angeles, recorded in Book 6 Page 74 of Maps, in the office of the Recorder of said County; thence Westerly along the westerly prolongation of the north-erly line of said Lot 15, a distance of 30 feet to the easterly line of Angelus Vista, per map recorded in Book 2 Page 73 of Maps, of said County; thence Northerly along said Easterly line 30 feet to the southerly line of Tract No. 13392, as per map recorded in Book 271 Page 16 of Maps of said County: thence Easterly along said southerly Page 16 of Maps of said County; thence Easterly along said southerly line to that certain course in the Westerly line of said Tract No. 13392, extending Northerly from the Northeasterly corner of said Lot 15, Strong and Dickinson's West Washington Street Tract; thence southerly along said westerly line 30 feet to the northeasterly cor-ner of said Lot 15; thence Westerly along the Northerly line of said Lot 15, a distance of 135.34 feet to the point of beginning. To be used for PUBLIC STREET PURPOSES. Accepted by City of Los Angeles, November 24, 1952 Copied Jan. 30, 1953. Recorded in Book 40405 Page 260, O.R., November 28, 1952; #3465 RESOLUTION WHEREAS, Lots 19, 20 and 21, Tract No. 17618, recorded in Book 424, Pages 29 and 30 of Maps, Records of Los Angeles County, were offered for dedication for public use for street purposes by said Tract, the dedication to be completed at such time as the Council shall accept dedication to be completed at such time as the council shall accept the same for public street purposes; NOW THEREFORE BE IT RESOLVED, that the former action of the City Council in rejecting said offer to dedicate is hereby rescinded and that the City of Los Angeles hereby accepts said Lots 19 and 20, Tract No. 17618 as public street, to be known as Crewe Street, and Lot 21, Tract No. 17618 as public street to be known as Dehougne Street Adopted by the Council of the City of Los Angeles, October 25, 1952 Copied Jan. 30, 1953.

oo N

25

E-122

### Recorded in Book 40405 Page 261, 0.R., November 28, 1952; #3466

### RESOLUTION

WHEREAS, Lots 253 and 254, Tract No. 13589, recorded in Book 358, Pages 26 and 27, of Maps, Records of Los Angeles County, were offered for dedication for public use for street purposes by said Tract, the dedication to be completed at such time as the Council shall accept same for public street purposes; NOW THEREFORE BE IT RESOLVED, that the former action of the City Council in rejecting said offer to dedicate is hereby rescinded and

the dedication to be completed at such time as the Council shall accept same for public street purposes; NOW THEREFARE BE IT RESOLVED, that the former action of the City Council in rejecting said offer to dedicate is hereby rescinded and that the City of Los Angeles hereby accepts the westerly 153 feet of said hot 253, and the easterly 8 feet of said Lot 254, Tract No. 13589, as public street to be known as Gault Street; Adopted by the Council of the City of Los Angeles, November 13, 1952 Copied Jan. 30, 1953.

Recorded in Book 40390 Page 420, O.R., November 26, 1952; #2346

### RESOLUTION

WHEREAS, Lots 43 and 44, Tract No. 14905, as per map recorded in Book 407, Pages 23 and 24 of Maps, in the office of the County Recorder of Los Angeles County, were offered for dedication for public use for street purposes by said Tract, the dedication to be completed at such time as the Council shall accept the same for public street purposes;

purposes; NOW THEREFORE BE IT RESOLVED, that the former action of the City Council in rejecting said offer of dedication is hereby rescinded, and that the City of Los Angeles hereby accepts said Lot 44 and the northerly 39 feet of said Lot 43, Tract No. 14905, <u>as a public street</u>; Adopted by the Council of the City of Los Angeles, Uctober 23, 1952. Copied Jan. 30, 1953.

Recorded in Book 40394 Page 254, O.R., November 26, 1952; #1714 Grantor: Rex A. Shreves and Carolyn C. Shreves, h/w as j/t Grantee: <u>City of Los Angeles</u> Nature of Conveyance: Permanent Easement Date of Conveyance: March 10, 1952 Granted for: <u>Public Street Purposes</u> Description: The southerly 20 feet of Lot 13, Block C, Tract No. 1200, as per map recorded in Book 19, Page 35, of Maps, in the office of the County Recorder of Los Angeles County. Accepted by City of Los Angeles, November 25, 1952 Copied Jan. 30, 1953.

(ن) دربا

012

LAS

5.61

ż

Recorded in Book 40397 Page 79, O.R., November 26, 1952; #1718 Grantor: Delamart, Inc., a corp, which corporation is also referred to as The Delamart Co. Grantee: <u>City of Los Angeles</u> Nature of Conveyance: Wuitclaim Deed Date of Conveyance: November 10, 1952 *cs8 2039* Granted for: Description: All right, title, and interest in and to the southerly 20 feet of Lot 13, Block C, Tract No. 1200, as per map recorded in Book 19, Page 35, of Maps, in the office of the County Recorder of Los Angeles County. Accepted by City of Los Angeles, November 25, 1952 Copied Jan. 30, 1953.

Recorded in Book 40412 Page 276, O.R., December 1, 1952; #2148 Grantor: Los Angeles City High School District <u>City of Los Angeles</u> Conveyance: Easement Grantee: Nature of Conveyance: Date of Conveyance: June 27, 1952 Granted for: <u>Public Street Purposes</u> An easement and right of way for public street pur-poses in, over, along, upon and across all that parcel of land situate and lying in the City of Los Angeles, County of Los Angeles, State of California, described as follows; to-wit: Lots 2, 3, 4, and 5, Tract No. 14304, as per map recorded in Book 372, Pages 15 and 16 of Maps, in the office of the County Recorder of Los Angeles County. Accepted by City of Los Angeles, December 1, 1952 Copied Feb. 2, 1953. Description: An easement and right of way for public street pur-Recorded in Book 40412 Page 312, O.R., December 1, 1952; #2149 Grantor: Los Angeles City High School District Grantee: <u>City of Los Angeles</u> Nature of Conveyance: Easement Date of Conveyance: June 27, 1952 Granted for: <u>Public Street Purposes</u> An easement and wight of way for public street pur-Description: poses in, over, along, upon and across all that parcel of land situate and lying in the City of Los Angeles, County of Los Angeles, State of California, described as follows, to-wit: Lot 6, Tract No. 14304, as per map recorded in Book 372, Pages 15 and 16 of maps, in the office of the County Recorder of Los Angeles County. Accepted by City of Los Angeles, December 1, 1952 Copied Feb. 2, 1953. Recorded in Book 40412 Page 304, O.R., December 1, 1952; #2147 Grantor: Louis Jasper and Gussie Jasper, his wife Grantee: <u>City of Los Angeles</u> Nature of Conveyance: Permanent Easement Date of Conveyance: September 4, 1952 Public Street Purposes That portion of Lot 60, West End Terrace, as per map Granted for: Description: recorded in Book 22, Page 33 of Miscellaneous Records, in the office of the County Recorder of Los Angeles County, bounded and described as follows: Beginning at the intersection of the northwesterly line of said Lot 60, with the northeasterly line of the land described in Final Judgment had in Case No. 211967 of the Superior Court of the State of California, in and for the County of Los Angeles, said northeast-erly line being the northeasterly line of Eighth Street (a certified copy of said Final Judgment is recorded in Book 9359, page 354, of Official Records, in the office of said County Recorder); thence southeasterly along said northeasterly line 10 feet; thence norther-ly in a direct line 14.41 feet to a point in said northwesterly line of said Lot 60, distant northeasterly along said northwesterly line 10.37 feet from the point of beginning; thence southwesterly along said last mentioned northwesterly line 10.37 feet to the point of beginning. Accepted by City of Los Angeles, December 1, 1952 Copied Feb. 2, 1953.

g

E-122

Grantee:

Nature of Conveyance:

Date of Conveyance: October 22, 1952 Granted for: <u>Public Street Purposes</u> Granted for: <u>Public Street Purposes</u> Description: All that portion of Block 299, The Maclay Rancho, as per map recorded in Book 37, pages 5 to 16, inclusive of Miscellaneous Records, in the office of the County Recorder of Los Angeles, County, included in a strip of land, 60 feet wide, extending from the northeasterly line of Sharp Avenue, 60 feet wide, to the southwesterly line of that portion of Laurel Canyon Boulevard, 70 feet wide, shown as Sixteenth Street on said map of the Maclay Rancho (said Sharp Avenue being also shown as Seventeenth St., on said map), and lying 30 feet on each side of the following described center line: Beginning at a point in the center line of said Sharp Avenue, distant northwesterly thereon 359.75 feet from the center line of Filmore Street, 60 feet wide, (shown as Fillmore Avenue on said map); thence northeasterly, in a direct line, to a point in the center line of said portion of Laurel Canyon Boulevard, formerly Sixteenth Street, 60 feet wide, distant northwesterly thereon 360.01 feet from said center line of Filmore Street. Filmore Street. ALSO, All that portion of said Block 299 included in a strip of land, 60 feet wide lying 30 feet on each side of the following described center line: Commencing at a point in the center line of the hereinabove described strip of land, 60 feet wide, destant there on South 48° 30' 00" West 660 feet from said center line in Laurel Canyon Boulevard; thence South 41° 29' 49" East 75 feet to the TRUE POINT OF BEGINNING: thence North 41° 29' 49" West 150 feet; excepting from said last mentioned strip of land that portion included in the first herein/strip of land. By the execution of the within deed the grantors herein grant the above easement only insofar as grantors' fee title is included in said easement, it being understood however, that the grantors' consent to the establishment of the easement as it is above described in its entirety and hereby subordinate to said easement any provate rights of ingress, egress and/or public utilities that grantor may own or enjoy therein. Accepted by City of Los Angeles, December 1, 1952 Copied Feb. 2, 1953. Torrens Doc. 22912-U, Entered on Cert. UE-63763, Dec. 16, 1952 Grantor: State of California Grantee: <u>City of Los Angeles</u> Nature of Conveyance: Easement Date of Conveyance: April 8, 1952 Granted for: <u>Public Alley Purposes</u> Description: That portion of Lot 3 of J. N. Griffin's Subdivision of Block 10, Beaudry's Tract No. 2, in the City and County of Los Angeles, described as follows: Beginning at the intersection of the northwesterly line of said Lot 3 with the southeasterly prolongation of the south-westerly line of Lot 8 of said U. N. Griffin's Subdivision; thence South 47° 41' 14" East along said southeasterly prolongation a distance of 113.32 feet to the northwesterly line of that portion of Figueroa Street condemned in a certain action by the City of Los Angeles, a certified copy of the Final Decree therefor having been recorded in Book 13193 Page 390, Official Records; thence southwest-erly along said northwesterly line of Figueroa Street, 20.83 feet to a line parallel with and distant 20.00 feet southwesterly, measured at right angles, from said southeasterly prolongation of said south-westerly line of Lot 8; thence along said parallel line, North 47° 41' 14" West a distance of 103.20 feet; thence South 79° 30' 04" W. a distance of 11.97 feet to a point on said northwesterly line of Lot 3, distant thereon 30.86 feet southwesterly from said point of beginning, thence North 26° 14' 49""East along said northwesterly line, a distance of 30.86 feet to said point of beginning E-122 Copied Feb. 2, 1953. E-122

Recorded in Book 40416 Page 219, O.R., December 1, 1952; #2151 Grantor: Superior Construction Co., a copp.

Permanent Easement

<u>City of Los Angeles</u>

Torrens Doc. 22910-U, Entered on Cert. RX-45949, Dec. 16, 1952 Grantor: Aileen P. Munson, a widow Grantee: <u>City of Los Angeles</u> Nature of Conveyance: Permanent Easement Date of Conveyance: August 15, 1952 Granted for: <u>Public Street Purposes</u> Description: All that portion of Lot 150, Tract 3484, in the City and County of Los Angeles, recorded in Book 51 page 93 of Maps, in the office of the Recorder of said County, lying northerly of the westerly prohongation of the northerly line of Lot 151 in said Tract 3484. Accepted by City of Los Angeles, September 18, 1952. Copied Feb. 2, 1953. Recorded in Book 40451 Page 97, O.R., December 4, 1952; #3242 Grantor: Charles E. Bundy and Ruth M. Bundy, h/w Grantee: <u>City of Los Angeles</u> Nature of Conveyance: Permanent Easement Date of Conveyance: October 21, 1952 Granted for: <u>Public Street Purposes</u> Description: The easterly 30 feet of the northerly 165 feet of Lot 116, property of the Lankershim Ranch Land and Water Company, as per map recorded in Book 31, Page 39 to 44, inclusive, of Miscellaneous Records, in the office of the County Recorder of Los Angeles County, EXCEPT-ING therefrom, that portion conveyed to The City of Los Angeles by deed recorded in Book 39516, Page 337 of Official Records, in the office of said County Recorder office of said County Recorder. Accepted by City of Los Angeles, December 4, 1952 Copied Feb. 4, 1953. Recorded in Book 40451 Page 93, O.R., December 4, 1952; #3243 Grantor: Mary Demichelis, a married woman, as her sole and separate <u>City of Los Angéles</u> Conveyance: Permanent Easement Grantee: property/ Nature of Conveyance: Date of Conveyance: October 27, 1952 Public Street Purposes Granted for: The easterly 30 feet of the southerly 165 feet of the North half of the East half of the North half of the East half of Lot 116, property of the Lankershim Ranch Land and Water Company, as per map recorded in Book 31, Pages 39 to 44, inclusive of Miscellaneous Records, in Description: the office of the County Recorder of Los Angeles County. Accepted by City of Los Angeles, December 4, 1952 Copied Feb. 4, 1953. Recorded in Book 40451 Page 89, O.R., December 4, 1952; #3244 Grantor: Benjamin Elisewitz Ellis and Ada Ellis, h/w City of Los Angeles Grantee: Nature of Conveyance: Permanent Easement Date of Conveyance: November, 12, 1952 Granted for: <u>Public Street Purposes</u> Description: The easterly 30 feet of the southerly  $67\frac{1}{2}$  feet of the North half of the South half of the North half of Lot 116, property of the Lankershim Ranch Land and Water Company, as per map recorded in Book 31, Pages 39 to 44, inclusive of Miscellaneous Records, in the office of the County Recorder of Los Angeles County. Accepted by City of Los Angeles, December 4, 1952 Copied Feb. 4, 1953. E-122

289

675

523

67

Recorded in Book 40451 Page 85, O.R., December 4, 1952; #3245 Grantor: Frank C. Belfils and Anna Belfils, h/w City of Los Angeles Grantee: Grantee: <u>City of Los</u> Nature of Conveyance: Granted for: <u>Public Street Purposes</u> Description: The easterly 30 feet of the North 50 feet of the South 117.50 feet of the North half of the South half of the North half of Lot 116, property of the Lanker-shim Ranch Land and Water Company, as per map recorded in Bobk 31, pages 39 to 44, inclusive of Miscellaneous Records, in the office of the County Recorder of Los Angeles County. Accepted by City of Los Angeles, December 4, 1952 Copied Feb. 4, 1953. Permanent Easement October 20, 1952 Recorded in Book 40451 Page 81, O.R., Decamber 4, 1952; #3246 Grantor: Louis B. Nadel and Ida Nadel, hww Grantor: <u>City of Los Angeles</u> Nature of Conveyance: Permanent Easement Date of Conveyance: October 20, 1952 Public Street Purposes The easterly 30 feet of the North half of the South half of the North half of Lot 116, property of the Lankershim Ranch Land and Water Company, as per map recorded in Book 31, pages 39 to 44, inclusive of Miscellaneous Records, in the office of the County Re-Granted for: Description: corder of Los Angeles County; EXCEPTING therefrom, the southerly 117.50 feet. Accepted by City of Los Angeles, December 4, 1952 Copied Feb. 4, 1953. Recorded in Book 40451 Page 78, 0.R., Decmeber 4, 1952; #3247 Grantor: Sun Valley Community Methodist Church, a corp., which acquired title as Roscoe Methodist Episcopal Church, a religious corporation Grantee: <u>City of Los Angeles</u> Nature of Conveyance: Permanent Easement Date of Conveyance: August 27, 1952 Granted for: <u>Public Street Purposes</u> Description: All that portion of the westerly 5 feet of Lot 21, Tract No. 5483, as per map recorded in Book 87, pages 42 and 43 of Maps, in the office of the County Record-er of Los Angeles County, lying northerly of a line drawn at right angles to the westerly line of said Lot 21 and passing through a point in the easterly line of the westerly 5 feet of said Lot 21, distant along said easterly line of the west-from said northerly line of Lot 21. Accepted by City of Los Angeles, December 4, 1952 Copied Feb. 4, 1953. Recorded in Book 40449 Page 445, O.R., December 4, 1952; #3259 Grantor: Luke J. Wood and Edna H. Wood, h/w; Glen J. Wood and Della M. Wood, h/w Grantee: <u>City of Los Angeles</u> Nature of Conveyance: Permanent Easement Date of Conveyance: November 13, 1952 Public Street Purposes Grant ed for: Description: The southerly 25 feet of the westerly 50 feet of the easterly 240.5 feet of Lot 3, Tract No. 1336, as per map recorded in Book 18, Pages 146 and 147 of Maps, in the office of the County Recorder of Los Angeles County E-122 Accepted by City of Los Angeles, Dec. 4, 1952 Copied 2-4-53

675

539

612

(Y)

207 Recorded in Book 40451 Page 332, O.R., December 4, 1952; #3260 John D. Jensen and Lena H. Jensen, hydr Grantor: Grantee: Nature of Conveyance: Permanent Easement Date of Conveyance: November 15, 1952 Public Street Purposes Granted for: The southerly 25 feet of the westerly 77 feet of the Description: easterly 317.50 feet of Lot 3, Tract No. 1336, as per map recorded in Book 18, pages 146 and 147 of Maps, in the office of the County Recorder of Los Angelés County. Accepted by City of Los Angeles, December 4, 1952 Copied Deb. 4, 1953. Recorded in Book 40451 Page 346, O.R., December 4, 1952; #3262 Grantor: Albertina Capretta Donadio, a married woman, who acquired title as Albertina Capretta, a widow, and Louis Capretta, a single man City of Los Angeles Grantee: Nature of Conveyance: Permanent Easement Date of Conveyance: Fermanent Easement Date of Conveyance: November 13, 1952 Granted for: <u>Public Street Purposes</u> Description: The southerly 25 feet of the easterly 55 feet of the westerly 250 feet of Lot 19, Tract No. 1000, as per map recorded in Book 19, pages 1 to 34, inclusive, of Maps, in the office of the County Recorder of Los Angeles (the southerly line of seid lot being the Angeles, in the office of the County Recorder of Los Angeles, (the southerly line of said lot being the northerly line of Victory Boulevard, 50 feet wide). Accepted by City of Los Angeles, December 4, 1952 Copied Feb. 4, 1953. Recorded in Book 40452 Page 171, O.R., December 4, 1952; #3263 Grantor: Harold D. Cates and Elvera Cates, h/w City of Los Angeles Grantee: Nature of Conveyance: Permanent Easement Date of Conveyance: October 31, 1952 Granted for: <u>Public Street Purposes</u> Description: The southerly 25 feet of the westerly 132 feet of Lot 18, Tract No. 1000, as per map recorded in Book 19, Pages 1 to 34, inclusive, of Maps, in the office of the County Recorder of Los Angeles County (said southerly 25 feet being northerly of and contiguous to the northerly line of Victory Boulevard, 50 feet wide); EXCEPT that portion described in deed to the City of Los Angeles for public street purposes recorded in Book 35999, Page 357, of Official Records, in the office of said County Recorder. Accept ed by City of Los Angeles, December 4, 1952 Copied Feb. 4, 1953. E-122

679

629

3-612

トレット

LACY 2-19-53

RESOLUTION WHEREAS, Lot 3, Tract No. 15732, recorded in Book 424, page 31 of WHEREAS, Lot 3, Tract No. 19732, recorded in BOOK 424, page 51 of Maps, Records of Los Angeles County, was offered for dedication for public use for street purposes by said Tract, the dedication to be completed at such time as the Council shall accept the same for public street purposes; NOW THEREFORE BE IT RESOLVED, that the former action of the City Council in rejecting said offer to dedicate is hereby rescinded and that the City of Los Angeles hereby accepts said Lot 3, Tract No. 15732 as public street to be known as Greenbush Avenue. Adopted by the Council of the City of Los Angeles, November 19, 1952 Copied, Feb. 5, 1953 Recorded in Book 40478 page 437, O.R., Dec. 9, 1952; #2442 Grantors: Benjamin R. Brown and Verna L. Brown, h/w City of Los Angeles Grantee: Nature of Conveyance: Permanent Easement Date of Conveyance: Permanent Easement Date of Conveyance: September 24, 1952 Granted for: <u>Public Street Purposes</u> Description: The southerly 30 feet of the easterly 108 feet of the westerly 995 feet of Lot 21, Tract No. 1875 as per map recorded in Book 19, page 38 of Maps, in the office of the County Recorder of Los Angeles County. Accepted by City of Los Angeles, Dec. 9, 1952 Copied, Feb. 5, 1953 Recorded in Book 40478 page 434, O.R., Dec. 9, 1952; #2443 Grantor: Los Angeles County Flood Control District Grantee: <u>City of Los Angeles</u> Nature of Conveyance: Quitclaim Deed Date of Conveyance: September 23, 1952 Granted for: Description: All right, title and interest in and to the Northerly 5 feet of that portion of Lot 83, Tract No. 1212 as per map recorded in Book 18, pages 126 and 127 of Maps, in the office of the County Recorder of Los Angeles County, lying westerly of the northwesterly line of Tujunga Wash Channel 200 feet wide as described in final Judgment had in Case No. 505078 of the Superior Court of the State of California in and for the County of Los Angeles. California in and for the County of Los Angdes. Accepted by City of Los Angeles, December 9, 1952 Copied, Feb. 5, 1953 Recorded in Book 40486 Page 202, O.R., December 10, 1952; #2273 RESOLUTION RESOLVING that the former action of the City Council in rejecting offer to dedicate Lots 20 and 21, Tract No. 15003, in the County of Los Angeles, recorded in Book 374 page 44, of Maps, Records of Los Angeles County, is hereby rescinded and said City of Los Angeles hereby accepts Lots 20 and 21, Tract No. 15003, as a public street, to be known as Santa Cruz Street. Adopted by the Council of the City of Los Angeles, Nov. 28, 1952 Copied Feb. 9, 1953.

2-19-5

÷

582

Recorded in Book 40470 page 356, 0.R., Dec. 8, 1952; #2989

Recorded in Book 40486 Page 190, O.R., December 10, 1952; #2267

#### RESOLUTION

RESOLVING that the former action of the City Council in rejecting offers to dedicate is hereby rescinded and that the City of Los Angeles hereby accepts the southerly 3 feet of Lot 107 and all of Lot 108, Tract No. 12317, in the County of Los Angeles, recorded in Book 396 Page 45 of Maps, records of said county, and all of Lot 27, except the easterly 1 foot thereof, Tract No. 17509, in the County of Los Angeles, recorded in Book 424 Page 38 of Maps, Records of said County, for public street purposes, said Lots 107 and 108, Tract No. 12317, to be known as Covello Street, and said Lot 27, Tract No. 17509, to be known as Cohasset Street. Adopted by the Council of the City of Los Angeles, Nov. 26, 1952. Copied Feb. 9, 1953.

Recorded in Book 40486 Page 189, O.R., December 10, 1952; #2268

RESOLUTION

RESOLVING that the former action of the City Council in rejecting offer to dedicate Lots 91, 92, 93 and 94, Tract No. 17722, in the County of Los Angeles, recorded in Book 447 Page 31 of Maps, Records of said County, is hereby rescinded and said City of Los Angeles hereby accepts said Lots 91, 92, 93 and 94, Tract No. 17722, as public streets; said Lots 91 and 92 to be known as Empress Avenue, and said Lots 93 and 94 to be known as Mooncrest Drive. Adopted by the Council of the City of Los Angeles, Nov. 26, 1952 Copied Feb. 9, 1953.

Recorded in Book 40486 Page 200, O.R., December 10, 1952; #2272

RESOLUTION

RESOLVING that the former action of the City Council in rejecting offer to dedicate Lots 19 and 20, Tract No. 15375, in the County of Los Angeles, recorded in Book 346 Page 32, of Maps, Records of said County, and Lot 10, Tract No. 17470, recorded in Book 436 Page 21, of Maps, Records of said County, is hereby rescinded and said City of Los Angeles hereby accepts Lots 19 and 20, Tract No. 15375, as public street, to be known as Homewood Road, and Lot 10, Tract No. 17470, as public street, to be known as Kenter Avenue. Adopted by the Council of the City of Los Angeles, Nov. 26, 1952 Copied Feb. 9, 1953.

Recorded in Book 40486 Page 191, O.R., December 10, 1952; #2269

RESOLUTION

15675

-17772

RESOLVING that the former action of the City Council in rejecting offer to dedicate Lots 454 and 455, Tract No. (15674) in the County of Los Angeles, recorded in Book 367 Page 8, of Maps, is hereby rescinded and said City of Los Angeles, hereby accepts Lots 454 and 455, Tract No. 15675, as public street, to be known as Rosita Street. Adopted by the Council of the City of Los Angeles, Nov. 24, 1952 Copied Feb. 9, 1953.

## Recorded in Book 40486 Page 192, O.R., December 10, 1952; #2270

### RESOLUTION

132 Wor

Woll 3/20

630

24

RESOLVING that the former action of the City Council in rejecting offer to dedicate Lot 53, Tract No. 16694, in the County of Los Angeles, recorded in Book 396 Page 2 of Maps, Records of said County, is hereby rescinded and said City of Los Angeles hereby accepts the southwesterly 450 feet of the northeasterly 600 feet of said Lot 53, Tract No. 16694, as public street, to be known as Kelowna Street. Adopted by the Council of the City of Los Angeles, Nov. 24, 1952 Conjed Feb. 9, 1953. Copied Feb. 9, 1953.

### Recorded in Book 40486 Page 201, O.R., December 10, 1952; #2271

### RESOLUTION

RESOLVING that the former action of the City Council in rejecting offer to dedicate Lot 29, Tract No. 13699, in the County of Los Angeles, recorded in Book 297 Page 11 of Maps, records of said County, is hereby rescinded and said City of Los Angeles hereby accepts Lot 29, Tract No. 13699, as public streets, the westerly 25 feet of said Lot 29, Tract No. 13699, to be known as Woodman Avenue, and the east-erly 276 feet of said Lot 29, to be known as Wyandotte Street. Adopted by the Council of the City of Los Angeles, Nov. 24, 1952 Conjed Feb. 9, 1953. Copied Feb. 9, 1953.

Recorded in Book 40534 Page 418, O.R., December 16, 1952; Grantor: Edwin Drucker and Miriam B. Drucker, h/w Grantee: <u>City of Los Angeles</u> #3315 Nature of Conveyance: Permanent Easement Date of Conveyance: November 28, 1952 <u>Public Street Purposes</u> The easterly 30 feet of the South half of the South half of the East half of the North half of the East half of Lot 116, property of the Lankershim Ranch Land Granted for: Description:

and Water Company, as per map recorded in Book 31, Pages 39 to 44, inclusive of Miscellaneous Records, in the office of the County Recorder of Los Angeles County. Accepted by City of Los Angeles, December 16, 1952 Copied Feb. 11, 1953.

Recorded in Book 40534 Page 441, O.R., December 16, 1952; #3322 Grantor: Department of Veterans Affairs of the State of California, and Paul R. Splane and Helen S. Splane, h/w Grantee: <u>City of Los Angeles</u> Nature of Conveyance: Permanent Easement Date of Conveyance: Permanent Easement Date of Conveyance: November 5, 1952 Granted for: <u>Public Street Purposes</u> Description: The southerly 30 feet of the westerly 109 feet of the easterly 448 feet of Lot 71, Tract No. 1081, as per map recorded in Book 17, Pages 130 and 131 of Maps, in the office of the County Recorder of Los Angeles County. Accented by City of Los Angeles December 16, 1952

Accepted by City of Los Angeles, December 16, 1952 Copied Feb. 11, 1953.

211 Recorded in Book 40534 Page 437, O.R., December 16, 1952; #3321 Grantor: Los Angeles City School District City of Los Angeles Grantee: Nature of Conveyance: Easement Date of Conveyance: November 10, 1952 Granted for: <u>Public Street Purposes</u> Description: Lots 2, 3, and 4, of Tract No. 14571, as per map re-corded in Book 400, Page 41, of Maps, in the office of the County Recorder of Los Angeles County. Accepted by City of Los Angeles, December 16, 1952 Copied Feb. 11, 1953. Recorded in Book 40536 Page 387, O.R., December 16, 1952; #3325 Grantor: Los Angeles City School District Grantee: <u>City of Los Angeles</u> Nature of Conveyance: Easement Date of Conveyance: November 10, 1952 <u>Public Street Purposes</u> Lots 2, 3, and 4, of Tract No. 16543, as per map re-corded in Book 396, Page 48, of Maps, in the office of the County Recorder of Los Angeles County. Granted for: Description: Accepted by City of Los Angeles, December 16, 1952 Copied Feb. 11, 1953. Recorded in Book 40534 Page 421, O.R., December 16, 1952; #3316 Grantor: Jerry C. House and Jean A. House, h/w City of Los Angeles Grantee: Nature of Conveyance: Permanent Easement Date of Conveyance: November 12, 1952 Granted for: <u>Public Street Purposes</u> Description:: All that portion of Lot 18, Tract No. 3558, as per map recorded in Book 42, Pages 9 and 10 of Maps, in the office of the County Recorder of Los Angeles, County, bounded and described as follows: Beginning at a point in the southerly line of said Lot 18, said point being distant 605.35 feet easterly, measured along said south-erly line from the southwest corner of said Lot 18; thence northerly along a line parallel with the easterly line of said Lot 18 to a line parallel with and distant 30 feet northerly measured at right angles from said southerly line; thence easterly along said last mentioned parallel line to said easterly line; thence southerly along said easterly line to said southerly line; thence westerly along said southerly line to the point of beginning. By the execution of the within deed, the grantors herein grant the above easement only insofar as grantors' fee title is included in said easement, it being understood however, that the grantors' consent to the establishment of the easement as it is above described in its entirety and hereby subordinate to said easement any private rights of ingress, egress and/or public utilities that grantors may own or enjoy therein. Accepted by City of Los Angeles, December 16, 1952 Copied Feb. 11, 1953. E-122

2 135

<u>260</u>

212 Recorded in Book 40534 Page 424, O.R., December 16, 1952; #3317 Irving C. Boyle and Josephine C. Boyle, h/w Grantor: Grantee: <u>City of Los Angeles</u> Nature of Conveyance: Permanent Easement Date of Conveyance: November 12, 1952 Public Street Purposes Same as O.R. 40534 Page 421, December 16, 1952; #3316 Granted for: Description: Copied on Page 211. Accepted by City of Los Angeles, December 16, 1952. Copied Feb. 11, 1953. Recorded in Book 40534 Page 427, O.R., December 16, 1952; Grantor: George C. Schock and Florence Schock, his wife Grantee: <u>City of Los Angeles</u> Nature of Conveyance: Permanent Easement #3318 Date of Conveyance: November 6, 1952 Public Street Purposes Same as O.R., 40534 Page 421, December 16, 1952; #3316 Copied on Page 211. Granted for: Description: Accepted by City of Los Angeles, December 16, 1952 Copied Feb. 11, 1953. Recorded in Book 40534 Page 430, O.R., December 16, 1952; Grantor: John L. Coburn and Caroline M. Coburn, h/w Grantee: <u>City of Los Angeles</u> #3319 Nature of Conveyance: Permanent Easer Date of Conveyance: November 7, 1952 Permanent Easement Granted for: <u>Public Street Purposes</u> Description: Same as O.R. 40534 Page 421, December 16, 1952; #3316 Copied on Page 211. Accepted by City of Los Angeles, December 16, 1952 Copied Feb. 11, 1953. Recorded in Book 40541 page 342, O.R., Dec. 17, 1952; #2020 Grantor: Los Angeles County Flood Control District Grantee: <u>City of Los Angeles</u> Nature of Conveyance: Permanet Easement vance: December 4, 1951 Public Street Purposes Date of Conveyance: Granted for: Those portions of Lots 1, 2, 3 and 4, Block 5, Tract No. 8294 as shown on map recorded in Book 92 pages 19 Description: and 20 of Maps, in the office of the Recorder of the County of Los Angeles, within the following described boundary: Beginning at the point of intersection of the- City Engineer's center lines of Sylmar Avenue, 60 feet wide, and the- City Engineer's center lines of Sylmar Avenue, 60 feet wide, an Riverside Drive, 100 feet wide, as said intersection and center lines are shown in Field Book 9571 pages 99 et seq. on file in the office of the Los Angeles City Engineer; thence at right angles to said center line of Riverside Drive, S. 0° Ol' 28" W. 50.00 feet to a point in the northerly line of said lot 1; thence along said northerly line, N. 89° 58' 32" W. 51.05 feet to the true point of beginning, said true point of beginning being the beginning of a tangent curve, concave to the southeast, having a radius of 15.00 feet; thence southerly along said curve 37.52 feet, more or less, to a point in a tangent line, said line being tangent to that curve in the southerly line of Lot 4, Block 5, of said Tract No. 8294 having a radius of 400.00 feet; thence along said tangent line, S. 53° 17' 32" East 301.74 feet, more or less, to the point of tangency with said curve in said southerly line of Lot 4; thence northwester. to with said curve in said southerly line of Lot 4; thence northwesterly northerly and easterly along the boundary of said Block 5 to the true point of beginning.

Also that portion of Lot 18 of said Block 5 within the following described boundary: Beginning at the easterly extremity of that curve, in the southwesterly line of said Lot 18, having a radius of 300.00 feet and a length of 33.55 feet; thence southeasterly 147.48 feet, more or less, along a curve concave to the northeast, tangent to the last mentioned curve and having a radius northeast, tangent to the last mentioned curve and having a radius of 640.00 feet to the beginning of a compound curve having a radius of 15.00 feet and being tangent to the easterly line of said Lot 18 thence northeasterly along said curve, 27.65 feet, more or less to the point of tangency of said curve with the easterly line of said Lot 18, said point being S. 0° 01' 48" West 489.69 feet, more or less from the northeast corner of said Block 5; thence in a general southerly and westerly direction, along the boundary line of said Lot 18, to the point of beginning.

Subject to all matters of record. Accepted by City of Los Angeles, December 17, 1952 Copied, Feb. 11, 1953

Recorded in Book 40541 page 357, O.R., Dec. 17, 1952; #2021 Grantors: H. L. Willingham and Alberta W. Willingham, h/w City of Los Angeles Grantee: Permanent Easement Nature of Conveyance: Date of Conveyance: November 12, 1952 Granted for: <u>Public Street Purposes</u> Description: The southerly 25 feet of the easterly 70 feet of the westerly 180 feet of the easterly half of Lot 17, Tract No. 1000 as per map recorded in Book 19, pages 1 to 34 inclusive of Maps, in the office of the County Recorder of Los Angeles County, (said southerly 25 feet being northerly of and contiguous to the northerly line of Victory Boulevard, 50 feet wide). Accepted by City of Los Angeles, December 17, 1952

Copied, Feb. 11, 1953

ጜ

2 1 9

У Г

Recorded in Book 40541 page 353, O.R., Dec. 17, 1952; #2022 Carl E. Blackburn, a married man, as his separate property Grantor: City of Los Angeles Conveyance: Permanent Easement Grantee: Nature of Conveyance: Permanent Easement Date of Conveyance: November 26, 1952 Granted for: <u>Public Street Purposes</u> Description: The southerly 30 feet of the easterly 150 feet of the westerly 387 feet of Lot 21, Tract No. 1875 as per map recorded in Book 19, page 38 of Maps, in the office of the County Recorder of Los Angeles County. Accepted by City of Los Angeles, December 17, 1952 Copied, Feb. 11, 1953 Nature of Conveyance:

213

Recorded in Book 40541 page 349, O.R., Dec. 17, 1952; #2023 Grantors: Sanford B. Schulhofer and Anne Schulhofer-, h/w, Philip S. Eisendrath and Malvina L. Eisendrath, h/w and L. M. Halper and Birdie Halper, husband and wife

Grantee: <u>City of Los Angeles</u> Nature of Conveyance: Permanent Easement

Date of Conveyance: November 13, 1952 Granted for: <u>Public Street Purposes</u> Description: All that portion of Block 1, Tract No. 2758 as per map recorded in Book 28 page 86 of Maps, in the office of the County Recorder of Los Angeles County, included within a strip of land, 20 feet wide, lying northMa

within a strip of land, 20 feet wide, lying north-easterly of and contiguous to the northeasterly line of Woodman Avenue, 80 feet wide, and extending from the southwesterly prolongation of the northwesterly line of Lot 1, Tract No. 16524 as per map recorded in Book 415, pages 14 and 15 of Maps, in the office of said County Recorder, to that certain course in the southeasterly line of Tract No. 16983 as per map recorded in Book 401 pages 38 to 42 inclusive of Maps, in the office of the County Recorder of said County, shown on said map as having a bearing of North 48° 44' 05<sup>m</sup> East and a length of 20 feet.

Also, All that portion of said Block 1, bounded and described as follows: Beginning at the northeasterly terminus of that certain as follows: Beginning at the northeasterly terminus of that certain course in the northwesterly line of said Tract No. 16983 shown on said map as having a bearing of North 58° 00' 36" East and a length of 18.95 feet; thence northwesterly in a direct line 320.20 feet to the most southerly corner of Lot 3, Tract No. 16773 as per map re-corded in Book 416, pages 30 and 31 of Maps, in the office of said County Recorder; thence southwesterly along the southeasterly line of said Tract No. 16773, 15.36 feet to the northeasterly line of Woodman Avenue; thence southeasterly along said northeasterly line of Woodman Avenue 317.74 feet to the southwesterly terminus of said certain course herein described as having a bearing of North 58° 00' 36" East and a length of 18.95 feet; thence North 58° 00' 36" East 18.95 feet to the point of beginning. East 18.95 feet to the point of beginning. Accepted by State-of City of Los Angeles, December 17, 1952 Copied, Feb. 11, 1953

Recorded in Book 40546 page 318, O.R., Dec. 17, 1952; #2423 Grantor: Aileen P. Munson, a widow <u>City of Los Angeles</u> Grantee: Nature of Conveyance: Permanent Easement Nature of Conveyance: rermanent masement Date of Conveyance: August 15, 1952 Granted for: <u>Public Street Purposes</u> Description: All that portion of Lot 150 Tract No. 3484 as per map recorded in Book 51 pages 93 and 94 of Maps, in the office of the County Recorder of Los Angeles County, Inter nontherly of the Westerly prolongation of the lying northerly of the westerly prolongation of the northerly line of Lot 151 in said Tract No. 3484 Accepted by City of Los Angeles, September 18, 1952 Copied, Feb. 11, 1953

Recorded in Book 40555 Page 348, O.R., December 18, 1952; #2794 Grantor: Glick Brothers Lumber Company, a corp. Grantee: <u>City of Los Angeles</u> Nature of Conveyance: Permanent Easement

Date of Conveyance: November 18, 1952

Public Street Purposes Granted for:

All that portion of Block 299, The Maclay Rancho, as per map recorded in Book 37, Pages 5 to 16, inclusive of Miscellaneous Records, in the office of the County Recorder of Los Angeles County, included in a strip of land, 60 feet wide, extending from the northeasterly Description:

line of Sharp Avenue, 60 feet wide, extending from the mortheasterly that portion of Laurel Canyon Boulevard, 70 feet wide, shown as Sixteenth Street on said map of the Maclay Rancho (said Sharp Avenue being also shown as Seventeenth St., on said map), and lying 30 feet on each side of the following described center line: Beginning at a point in the center line of said Sharp Avenue, distant northwesterly thereon 359.75 feet from the center line of Filmore Street, 60 feet wide, (shown as Fillmore Avenue on said map); thence northeasterly, in a direct line, to a point in the center line of said portion of Laurel Canyon Boulevard, formerly Sixteenth Street, 60 feet wide, distant northwesterly thereon 360.01 feet from said center line of Filmore Street. ALSO, All that portion of said Block 299 included in a strip of land, 60 feet wide lying 30 feet on each side of the following described center line: Commencing at a point in the center line of the hereinabove described strip of land,,60 feet wide, dis-tant thereon South 48° 30' 00" West 660 feet from said center line in Laurel Canyon Boulevard; thence South 41° 29' 49" East 75 feet to the TRUE POINT OF BEGINNING; thence North 41° 29' 49" West 150 feet, excepting from said last mentioned strip of land that portion included in the first herein described strip of land.

By the execution of the within deed the grantors herein grant the above easement only insofar as grantors' fee title is included in said easement, it being understood however, that the grantors' consent to the establishment of the easement as it is above described in its entirety and hereby subordinate to said easement any private rights of ingress, egress and/or public utilities that grantor may own or enjoy therein. Accepted by City of Los Angeles, December 18, 1952 Copied Feb. 13, 1953.

Recorded in Book 40555 Page 356, O.R., December 18, 1952; #2795

### RESOLUTION

WHEREAS, Lot 24, Tract No. 15637, as per map recorded in Book 374, Pages 1 and 2 of Maps, in the office of the County recorder of Los Angeles County, was offered for dedication for public street purposes by said Tract No. 15637, the dedication to be completed at such time as the City Council shall accept the same for public street purposes; NOW THEREFORE BE IT RESOLVED, that the former action of the Council in rejecting said offer of dedication is hereby rescinded and that in rejecting said offer of dedication is hereby rescinded and that the City of Los Angeles hereby accepts said Lot 24, Tract No. 15637 as public street, to be known as Erwin Street. Adopted by the Council of the City of Los Angeles, December 5, 1952 Copied Feb. 13, 1953.

Recorded in Book 40555 Page 311, O.R., December 18, 1952; #2789 Grantor: Harbor Homes, a limited partnership Grantee: <u>City of Los Angeles</u> Nature of Conveyance: Permanent Easement Date of Conveyance: October 21, 1952 Public Alley Purposes The easterly 20 feet of Lot "B", Tract No. 2372, as per map recorded in Book 26, Page 22, of Maps, in the office of the County Recorder of Los Angeles County. Granted for: Description: Accepted by City of Los Angeles, December 18, 1952 Copied Feb. 13, 1953. Recorded in Book 40565 Page 298, O.R., December 19, 1952; #2492 Grantor: William E. Case, an unmarried man, who acquired title as a married man, as his separate property Grantee: <u>City of Los Angeles</u> Nature of Conveyance: Permanent Easement October 9, 1952 Date of Conveyance <u>Public Street Purposes</u> The easterly 10 feet of Lot 5, Block 5, South Los Angeles, as per map recorded in Book 21, Page 78 of Miscellaneous Records, in the office of the County Granted for: Description: Recorder of Los Angeles County. Accepted by City of Los Angeles, December 19, 1952. Copied Feb. 16, 1953. Recorded in Book 40590 page 130, 0. R., Dec. 23, 1952; Grantors: John Biasi and Mary Biasi, husband and wife #3119 City of Los Angeles Grantee: Nature of Conveyance: Permanent Easement Date of Conveyance: November 3, 1952 Public Street Purposes All that portion of Widney Street, 60 feet wide, included between the northeasterly prolongations of the northwesterly and southeasterly line of Block Granted for: Description: 117, Porter Land & Water Co's Resurvey of The Town of San Fernando, as per map recorded in Book 34, pages 65 and 66 of Miscellaneous Records, in the office of the County Re-corder of Los Angeles County; also, the northwesterly 24 feet of the common intersection of Widney Street and Carlisle Street, as said streets are shown on said map and vacated by order of the Board of Supervisors of said County on August 14, 1911 on file in s aid Supervisors' office. By the execution of the within deed, the grantors herein grant the above easement only in so far as grantors' fee title is included in said easement; it being understood, however, that the grantors consent to the establishment of the easement, as it is above described in its entirety and hereby subordinates to said easement any private rights of ingress, egress and/or public utilities that grantors may own or enjoy therein. Accepted by City of Los Angeles, December 23, 1952 Copied, Feb. 18, 1953

Recorded in Book 40590 page 295, O.R., Dec. 23, 1952; #3120 Grantors: Tomas Gasca and Luz Gasca, husband and wife Grantee: <u>City of Los Angeles</u> Nature of Conveyance: Quitclaim Deed - Permanent Easement

Date of Conveyance: November 17, 1952 Public Street Purposes Granted for:

Description: All right, title and interest in and to a permanent easement and right of way for public street purposes in, over, along, upon and across all that portion of Widney Street, 60 feet wide, included between the

northeasterly prolongations of the northwesterly and southeasterly line of Block 117, Porter Land & Water Co's Resurvey of The Town of San Fernando, as per map recorded in Book 34, pages 65 and 66 of Miscellaneous Records, in the office of the County Recorder of Los Angeles County; ALSO, the northwesterly 24 feet of the common intersection of Widney Street and Carlisle Street, as said streets are shown on said map and vacated by order of the Board of Supervisors of said County on August 14, 1911 on file in said Supervisors' office.

By the execution of the within deed, the grantors consent to the establishment of the easement, as it is above described in its entirety and hereby subordinate to said easement any private rights of ingress, egress and/or public utilities that grantor may own or enjoy therein. Accepted by City of Los Angeles, Dec. 23, 1952 Copied, Feb. 18, 1953

Recorded in Book 40590 page 289, O.R., Dec. 23, 1952; #3121 Morris Negri and Sarah Negri, husband and wife Grantors: <u>City of Los Angeles</u> Conveyance: Permanent Easement Grantee: Nature of Conveyance: Date of Conveyance: October 29, 1952 Granted for: <u>Public Street Purposes</u>

Description: All that portion of Widney Street, 60 feet wide, included between the northeasterly prolongations of

Included between the northeasterly prolongations of the northwesterly and southeasterly line of Block 117 Porter Land & Water Co's Resurvey of The Town of San Fernando, as per map recorded in Book 34, pages 65 and 66 of Miscellaneous Records, in the office of the County Recorder of Los Angeles County; ALSO, the northwesterly 24 feet of the common intersection of Widney Street and Carlisle Street, as said streets are shown on said map and vacated by order of the Board of Supervisors of said County, on August 14, 1911 on file in said Supervisors of said County, on August 14, 1911 on file in said Supervisors' office.

By the execution of the within deed, the grantor herein grants the above easement only in so far as grantor's fee title is included in said easement; it being understood, however, that the grantor consents to the establishment of the easement, as it is above described in its entirety and hereby subordinates to said easement any private rights of ingress, egress and/or public utilities that

grantor may own or enjoy therein. Accepted by Sity of Los Angeles, December 23, 1952 Copfed, Feb. 18, 1953

Grantor:

Jose Arroyo, a single man City of Los Angeles Grantee: Nature of Conveyance: Permanent Easement Date of Conveyance: November 3, 1952 Granted for: <u>Public Street Purposes</u> Description: All that portion of Widney Street, 60 feet wide, included between the northeasterly prolongations of the northwesterly and southeasterly line of Block 117 of Porter Land & Water Co's Resurvey of The Town of San Fernando, as per map recorded in Book 34, pages 65 and 66 of Miscellaneous Records, in the office of the County Re-corder of Los Angeles County; ALSO, the northwesterly 24 feet of the common intersection of Widney Street and Carlisle Street, as said streets are shown on said map and vacated by order of the Board of Supervisors of said County on August 14, 1911 on file in sadd Supervisors' office. By the execution of the within deed, the grantor herein grants the above easement only in so far as grantor's fee title is included in said easement; it being understood, however, that the grantor consents to the establishment of the easement, as it is above des-cribed in its entirety and hereby subordinates to said easement any private rights of ingress, egress and/or public utilities that grantor may own or enjoy therein. Accepted by City of Los Angeles, December 23, 1952 Copied, Feb. 18, 1953 Recorded in Book 40590 page 196, O.R., Dec. 23, 1952; #3125 Grantors: Gilbert M. Portillo and Viola M. Portillo, h/w City of Los Angeles Grantee: Nature of Coneyance: Permanent Easement Date of Conveyance: November 10, 1952 Granted for: <u>Public Street Purposes</u> All that portion of Widney Street, 60 feet wide, included between the northeasterly prolongations of Description: the northwesterly and southeasterly prolongations of the northwesterly and southeasterly lines of Block 117, Porter Land & Water Co's Resurvey of The Town of San Fernando, as per map recorded in Book 34, pages 65 and 66 of Miscellaneous Records, in the office of the County Recorder of Los Angeles County; ALSO, the northwesterly 24 feet of the common intersection of Widney Street and Carlisle Street, as said streets are shown on said map and vacated by order of the Board of Supervisors of said County on August 14, 1911 on file in said Supervisors' office. By the execution of the within deed, the grantors herein grant the above easement only insofar as grantors' fee title is included in said easement; it being understood, however, that the grantors consent to the establishment of the easement, as it is above described in its entirety, and hereby subordinate to said easement any private rights of ingress, egress and/or public utilities that grantors may own or enjoy therein. Accepted by City of Los Angeles, December 23, 1952 Copied, Feb. 18, 1953

Recorded in Book 40590 page 274, O.R., Dec. 23, 1952; #3122

Recorded in Book 40590 page 177, O.R., Dec. 23, 1952; #3128

### **RESOLUTION**

WHEREAS, Lots 12 and 13, Tract No. 16511 as per map recorded in Book 389 pages 20 and 21 of Maps, in the office of the County Recorder of Los Angeles County, were offered for dedication for public use for street purposes by said Tract No. 16511 the dedication to be for street purposes by said fract No. 10911 the dedication to be completed at such time as the City Council of the City of Los Angeles shall accept the same for public street purposes; NOW THEREFORE BE IN RESOLVED, that the former action of the City Council in rejecting said offer to dedicate is hereby rescinded and that the City of Los Angeles hereby accepts the westerly 29.67 feet of said Lot 12 and all of Lot 13, said Tract No. 16511 as public street, to be known as Killion Street. Adopted by the Council of the City of Los Angeles, Dec. 9, 1952 Conjed. Feb. 18, 1953 Copied, Feb. 18, 1953

Recorded in Book 40677 page 94, O.R., January 7, 1953; #2419 Grantor: Pearl Robertson, a married woman, as per separate property Grantee: <u>City of Los Angéles</u> Nature of <sup>C</sup>onveyance: Quitclaim Deed Date of Conveyance: June 24, 1952 Granted for: All those portions of Lot 119, Western Empire Tract, Description:

Sheet No. 1, as per map recorded in Book 18, pages 150 and 151 of Maps, in the office of the County Recorder of Los Angeles County, described as follows: A strip of land, 40 feet wide, lying easterly of and contiguous to the northerly prolongation of the westerly line of that portion to the northerly prolongation of the westerly line of that portion of Leolang Avenue, 40 feet wide, shown as Valley View Avenue on map of Tract No. 3683, recorded in Book 53 page 60 of Maps, in the office of the county Recorder of said County, said strip of land extending from the northerly line of said Tract No. 3683 to a line parallel with and distant 200 feet northerly of said northerly line, measured along said northerly prolongation; ALSO, A strip of land 40 feet wide, lying 20 feet on each side of the following described center line: Beginning at the intersection of the northerly described center line: Beginning at the intersection of the norther ly line of said Tract No. 3683 with the center line of Whitegate Avenue, 40 feet wide, (shown as Yucca Street on said map of Tract No. 3683); thence northerly along the northerly prolongation of said center line a distance of 117.50 feet; thence northerly along a curve concave to the west having a radius of 450 feet and being tangent to said last mentioned course an arc distance of 82.50 feet. ALSO, the easterly 20 feet of the southerly 200 feet of Lot 118, Western Empire Tract, Sheet No. 1, as per map recorded in Book 18 pages 150 and 151 of Maps, in the office of the County Recorder of Los Angeles County. Accepted by City of Los Angeles, January 7, 1953

Copied, Feb. 25, 1953

220 Recorded in Book 40677 page 310, 0.R., January 7, 1953; #2420 Grantors: Louis Ellenbogen and Julia Ellenbogen, h/w City of Los Angeles Grantee: Nature of Conveyance: Quitclaim Deed Date of Conveyance: November 9, 1951 Granted for: Description: The easterly 20 feet of the southerly 200 feet of Lot 118, Western Empire Tract, Sheet No. 1, as per map recorded in Book 18 pages 150 and 151 of Maps, in the office of the County Recorder of Los Angeles County. Accepted by City of Los Angeles, January 7, 1953 Copied, Feb. 25519533 Recorded in Book 40677 page 100, O.R., January 7, 1953; #2422 Grantors: Sigurd Lofthus and Helen Lofthus, h/w and Ray D. Robinson Hazel I. Robinson, h/w Grantee: <u>City of Los Angeles</u> Nature of Conveyance: Permanent Easement C.S.8079 Date of Conveyance: November 18, 1952 Granted for: Public Street Purposes 603 Description: The easterly 10 feet of Lot 2, Block E, Moneta Avenue Home Tract, as per map recorded in Book 11, page 58 of Maps, in the office of the County Recorder of Los Maps, in the of Angeles County. Accepted by City of Los Angeles, January 7, 1953 Copied, Feb. 25, 1953 Recorded in Book 40678 page 310, O.R., January 7, 1953; #2423 Grantors: Ted R. Cooper, and Lois N. Cooper, h/w City of Los Angeles Grantee: Nature of Conveyance: Permanent Easement Date of Conveyance: October 20, 1952 Granted for: <u>Public Street Purposes</u> Description: The westerly 25 feet of that portion of Lot 51, Property of The Lankershim Ranch Land & Water Co., as per map recorded in Book 31, pages 39 to 44 of Miscellaneous Records, in the office of the County Recorder of Los Angeles County, described in deed to Ted R. Cooper, recorded in Book 37448 page 118, of Official Records in the office of said County Recorder. Accepted by City of Los Angeles, January 7, 1953 Copied, Feb. 25, 1953 Recorded in Book 40677 page 92, O.R., RESOLUTION January 7, 1953; #2425 WHEREAS, Lots 66 and 67, Tract No. 16254, recorded in Book 388, pages 23 to 25, inclusive of Maps, records of Los Angeles County, were offered for dedication for public use for street purposes by said Tract, the dedication to be completed at such time as the Council shall accept the same for public street purposes; NOW THEREFORE BE IT RESOLVED, that the former action of the City Council in rejecting said offer to dedicate is hereby rescinded and that the City of Los Angeles hereby accepts said Lots 66 and 67 Tract No. 16254 as public street, to be known as Rose Avenue. Adopted by the Council of the City of Los Afingeles, December 15, 1952 Copied, Feb. 25, 1953

Recorded in Book 40678 page 305, O.R., January 7, 1953; #2424 Bendix Aviation Corporation Grantor: City of Los Angeles Grantee: Nature of Conveyance: Permanent Easement Date of Conveyance: October 3, 1952 Granted for: <u>Public Street Purposes</u> Description: The westerly 25 feet of that portion of Lot 51, Property of The Lankershim Ranch Land & Water Company as per map recorded in Book 31 pages 39 to 44 of Miscellaneous Records in the office of the County Recorder of Los Angeles County, described in deed to Bendix Aviation Corporation, recorded in Book 37448 page 113 of Official Records in the office of the County Recorder of Los Angeles County. Accepted by City of Los Angeles, January 7, 1953 Copied, Feb. 25, 1953 Recorded in Book 40710 page 21, 0.R., January 12, 1953; #2370 Grantor: County of Los Angeles City of Los Angeles Grantee: Nature of Conveyance: Quitclaim Deed Date of Conveyance: July 17, 1951 Granted for: Description: Beginning at the intersection of the northeasterly line of Sunset Boulevard, 100 feet wide, with the northwesterly line of Castelar Street, 80 feet wide thence northwesterly along said northeasterly line of Sunset Bouleward 80 feet to a point; thence north-easterly parallel with said northwesterly line of Castelar Street to a point in the southwesterly line of Property of Mrs. Angela Blanco, as per map recorded in Book 6, page 191 of Maps, Records of Los Angeles Connty; thence southeasterly along said southwesterly line of the Property of Mrs. Angela Blanco to said northwesterly line of Castelar Street; thence southwesterly along said northwesterly line of Castelar Street to the point of beginning; being a part of City Lands of Los Angeles, as per map recorded in Book 2 pages 504 and 505 of Miscellaneous Records in the office of the County Recorder of Los Angeles, County. Accepted by City of Los Angeles, Copied, Feb. 25, 1953 Recorded in Book 40712 page 38, O.R., January 12, 1953; #2371 Grantor: City of Los Angeles and Department of Water & Power of L.A. Board of Public Works of the City of Los Angeles Grantee: Nature of Conveyance: Grant Deed Date of Conveyance:;October 24, 1952 Granted for: Public Street and Highway The right to open, construct, improve and maintain a Description: public street and highway on, over and across that certain/property situate in the County of Los Angeles certain/property situate in the County of Los Angeles State of California, more particularly described as follows: All those parts of the portions of the North 1/2 of the West 1/2 of Lot 95, Property of the Lankershim Ranch Land and Water Company, as per map thereof recorded in Book 31 pages 39 to 44 inclusive Miscellaneous Records, of Los Angeles County, conveyed to the City of Los Angeles, by deeds recorded in Book 37700 page 190 and Book 16712 page 119, both of Official Records of said County, lying northerly of the northerly line, and its easterly prolongation of Lot 1, Tract No. 12122, as per map thereof recorded in Book 231 page 11 of Maps, Records of said County. E-122

916 T 221

EXCEPTING therefrom, and reserving unto the Department of Water and Power, the right to use said property and also said public street and highway for all public utility purposes not inconsistent with the use thereof for public street and highway purposes.

The said right is granted upon and subject to the following conditions: (a) That the right so granted shall be irrevocable so long as said property shall be continuously used and maintained as a public street or highway; (b) That in the event said property shall not be so opened or so continuously used and maintained, the said right shall thereupon forever cease and terminate; Other Conditions Not Copied

Accepted by Bd. of Public Wks. of the City of L.A., December 29, 1952 Copied, Feb. 27, 1953

## Recorded in Book 40722 page 208, O.R., January 13, 1953; #3464

#### RES OLUTION

WHEREAS, Lot 58, Tract No. 13778, recorded in Book 454, pages1 and 2 of Maps, Records of Los Angeles County, was offered for dedication for public use for street purposes by said Tract, the dedication to be completed at such time as the Council shall accept the same for public street purposes.

public street purposes. NOW THEREFORE BE IT RESOLVED, that the former action of the City Council in rejecting said offer to dedicate is hereby rescinded and that the City of Los Angeles hereby accepts said Lot 58, Tract No. 13778 as public street to be known as De Garmo Avenue. Adopted by the Council of the City of Los Angeles, December 17, 1952 Copied, Feb. 27, 1953

Recorded in Book 40722 page 209, 0.R., January 13, 1953; #3465

#### RESOLUTION

WHEREAS, Lots 10, 11 and 12, Tract No. 17857 recorded in Book 438 pages 28 and 29 of Maps, in the office of the County Recorder of Los Angeles County, State of California, were offered for dedication for public use for street purposes by said Tract, the dedication to be completed at such times the Council shall accept the same for public street purposes.

786

for public street purposes. NOW THEREFORE BE IT RESOLVED, that the former action of the City Council in rejecting said offer to dedicate is hereby rescinded and that the City of Los Angeles hereby accepts said Lots 10, 11 and 12 Tract No. 17857 as public streets to be known as KILLION Street. Adopted by the Council of the City of Los Angeles, December 17, 1952 Copied, Feb. 27, 1953 Recorded in Book 40722 page 210, 0.R., January 13, 1953; #3466

#### RESOLUTION

WHEREAS, Lot 25, Tract No. 15405 as per map recorded in Book 375 pages 11 and 12 of Maps, in the office of the County Recorder of Los Angeles County, was offered for dedication for public street purposes by said Tract, the dedication to be completed at such time as the City Council shall accept same for public street purposes. NOW THEREFORE BE IT RESOLVED, that the former action of the City Council in Principal and offer to dedicate is benchy presended. Council in rejecting said offer to dedicate is hereby rescinded and that the City of Los Angeles hereby accepts the southerly 25 feet of said Lot 25, Tract No. 15405 as public street to be known as Victory Boulevard. Adopted by the Council of the City of Los Angeles, December 30, 1952

Copied, Feb. 27, 1953

Recorded in Book 40803 Page 410, O.R., January 23, 1953; #2726 Grantor: Pedro Camarillo and Laura Camarillo, h/w <u>City of Los Angeles</u> Conveyance: Quitclaim Deed Grantee: Nature of Conveyance: Date of Conveyance: December 8, 1952

Granted for: Public Street Purposes

All right, title, and interest in and to all that real-property in the City of Los Angeles, County of Los Angeles, State of California, described as: A perman-ent easement and right of way for public street pur-Description: poses in, over, along, upon and across All that por-tion of Widney Street, 60 feet wide, included between the northeast-erly prolongations of the northwesterly and southeasterly line of Block 117, Porter Land & Water Co's Resurvey of The Town of San Fernando, as per map recorded in Book 34, pages 65 and 66 of Mis-cellaneous Records, in the office of the County Recorder of Los Angeles County; ALSO, the northwesterly 24 feet of the common intersection of Widney Street and Carlisle Street, as said streets are shown on said map and vacated by order of the Board of Supervisors of said County on August 14, 1911, on file in said Supervisors' office.

By the execution of the within deed, the grantors consent to the establishment of the easement, as it is above described in its entirety, and hereby subordinate to said easement any private rights of ingress, egress and/or public utilities that grantors may own or enjoy therein.

Accepted by City of Los Angeles, January 23, 1953 Copied March 4, 1953.

554

Recorded in Book 40803 Page 419, O.R., January 23, 1953; #2728 Grantor: Ramon Mesa and Ermy Mesa, also known as Ermila Mesa, h/w Ira J. Kaplan and Fradene G. Kaplan, h/w City of Los Angeles Grantee: Nature of Conveyance: Quitclaim Deed Date of Conveyance: December 9, 1952 Public Street Purposes Granted for: Same as O.R., 40803 Page 410, January 23, 1953; #2726 Description: Copied above. Accepted by City of Los Angeles, January 23, 1953 Copied March 4, 1953.

223

224 Recorded in Book 40803 Page 427, O.R., January 23, 1953; #2730 Grantor: Domingo Arronte and Irene C. Arronte, h/w Grantee: <u>City of Los Angeles</u> Nature of Conveyance: Quitclaim Deed Date of Conveyance: December 8, 1952 Public Street Purposes Same as O.R. 40803 Page 410, January 23, 1953; #2726 Granted for: Description: Copied on Page 223. Accepted by City of Los Angeles, January 23, 1953 Copied March 4, 1953. Recorded in Book 40803 Page 305, O.R., January 23, 1953; #2720 Herman Sklar and Mildred Sklar, h/w Grantor: Grantee: <u>City of Los Angeles</u> Nature of Conveyance: Permanent Easement Date of Conveyance: December 4, 1952 Granted for: Public Street Purposes Description: All that portion of that certain parcel of land in Lot Description: All that portion of the Certain parcel of fand in Los 140, Property of the Lankershim Ranch Land and Water Co., as per map recorded in Book 31, Pages 39 to 44, inclusive, of Miscellaneous Records, in the office of the County Recorder of Los Angeles County, conveyed to Herman Sklar and Mildred Sklar by deed recorded in Book 28402, Page 168 of Official Records, in the office of the County Recorder of said County, lying easterly of a line parallel with and distant 30 feet westerly measured at right angles from the westerly line, and its northerly prolongation, of Satsuma Avenue, 30 feet wide, as said Satsuma Avenue is shown on map of Tract No. 12193, recorded in Book 227, Page 14 of Maps, in the office of the County Recorder of said County. Accepted by City of Los Angeles, January 23, 1953 Copied March 4, 1953. Recorded in Book 40803 Page 310, O.R., January 23, 1953; #2721 Grantor: Frank Mattillo and Victoria Mattillo, h/w City of Los Angeles Grantee: Nature of Conveyance: Permanent Easement Date of Conveyance: December 4, 1952 Public Street Purposes Granted for: All that portion of that certain parcel of land in Lot 140, Property of the Lankershim Ranch Land & Water Co. Description: 140, Property of the Lankershim Ranch Land & Water Co. as per map recorded in Book **31**, pages 39 to <sup>144</sup>, inclu-sive, of Miscellaneous Records, in the office of the County Recorder of Los Angeles County, Conveyed to Frank Mattillo and Victoria Mattillo, by deed recorded in Book 31263, Page 388, Official Records, in the office of the County Re-corder of said County, lying easterly of a line parallel with and distant 30 feet westerly measured at right angles from the westerly line and its portherly prolongation of Satsuma Avenue 30 feet line, and its northerly prolongation, of Satsuma Avenue, 30 feet wide, as said Satsuma Avenue is shown on map of Tract No. 12193, recorded in Book 227, page 14 of Maps, in the office of the County Recorder of said County. Accepted by City of Los Angeles, January 23, 1953 Copied March 4, 1953.

Recorded in Book 40803 Page\_330, 0.R., January 23, 1953; #2722 Joe Carriero and Filamena Carriero, h/w Grantor: Grantee: <u>City of Los Angeles</u> Nature of Conveyance: Permanent Easement Date of Conveyance: December 5, 1952 Public Street Purposes Granted for: All that portion of that certain parcel of land in Lot 140, Property of the Lankershim Ranch Land & Water Co., Description: as per map recorded in Book 31, Pages 39 to 44, inclu-sive, of Miscellaneous Records, in the office of the County Recorder of Los Angeles County, conveyed to Joe Carriero and Filamena Carriero by deed recorded in Book 31263, Page 326, of Official Records, in the office of the County Recorder of said County lying easterly of a line percelled with and distort 20 said County, lying easterly of a line parallel with and distant 30 feet westerly measured at right angles from the westerly line, and its northerly prolongation, of Satsuma Avenue, 30 feet wide, as said Satsuma Avenue is shown on map of Tract No. 12193, recorded in Book 227, Page 14, of Maps, in the office of the County Recorder of said County. Accepted by City of Los Angeles, January 23, 1953 Copied March 4, 1953. Recorded in Book 40803 Page 336, O.R., January 23, 1953; #2723 Grantor: General P. Byrd and Bird Byrd, h/w Grantee: <u>City of Los Angeles</u> Nature of Conveyance: Permanent Easement Date of Conveyance: December 4, 1952 Granted for: <u>Public Street Purposes</u> Description: All that portion of that certain parcel of land in Lot 140, Property of the Lankershim Ranch Land & Water Co., as per map recorded in Book 31, Pages 39 to 44, inclu-sive, of Miscellaneous Records, in the office of the County Recorder of Los Angeles County, conveyed to General P. Byrd and Bird Byrd, by deed recorded in Book 24258, Page 244 of Official Records, in the office of the County Recorder of said County, lying easterly of a line parallel with and distant 30 feet westerly measured at right angles from the westerly line, and its northerly prolongation of Satsuma Avenue, 30 feet wide, as said Satsuma Avenue is shown on map of Tract No. 12193, recorded in Book 227, Page 14, of Maps, in the office of the County Recorder of said County. Granted for: Public Street Purposes County. Accepted by City of Los Angeles, January 23, 1953 Copied March 4, 1953. Recorded in Book 40803 Page 344, 0.R., January 23, 1953; #2724 Ambra Wood Mercer, a widow Grantor: <u>City of Los Angelés.</u> Conveyance: Permanent Easement Grantee: Nature of Conveyance: Date of Conveyance: December 5, 1952 Granted for: <u>Public Street Purposes</u> Description: All that portion of that certain parcel of land in Lot 140, Property of the Lankershim Ranch Land & Water Co., as per map recorded in Book 31, Pages 39 to 44, inclu-sive, of Miscellaneous Records, in the office of the County Recorder of Los Angeles County, conveyed to Ambra Wood Mercer, by deed recorded in Book 36239, Page 103, Official Records, in the office of the County Recorder of said County, lying easterly of a line parallel with and distant 30 feet westerly measur-ed at right angles from the westerly line, and its northerly prolonga-tion, of Satsuma Avenue, 30 feet wide, as said Satsuma Avenue is shown on map of Tract No. 12193, recorded in Book 227, Page 14 of Mans. in the office of the County Recorder of said County. Granted for: Public Street Purposes Maps, in the office of the County Recorder of said County. Accepted by City of Los Angeles, January 23, 1953. Copied March 4, 1953. E-122

225

## Recorded in Book 40824 Page 344, 0.R., January 27, 1953; #2685

## RESOLUTION

WHEREAS, Lot 12, Tract No. 17023, recorded in Book 396, pages 18 and 19, of Maps, in the office of the County Recorder of Los Angeles County, and Lot 25, Tract No. 16137, recorded in Book 381, pages 48 and 49, of Maps, Records of said County, were offered for dedication for public use for street purposes by said Tracts, the dedications to be completed at such time as the Council shall accept the same

for public street purposes; NOW THEREFORE BE IT RESOLVED, that the former actions of the City Council in rejecting said offers to dedicate are hereby rescinded and that the City of Los Angeles hereby accepts said Lot 12, Tract No. 17023, and said Lot 25, Tract No. 16137, as public street to be known as Wyandotte Street, Adopted by the Council of the City of Los Angeles, January 15, 1953 Conied March 5, 1953.

Copied March 5, 1953.

Recorded in Book 40824 Page 345, O.R., January 27, 1953; #2686

#### RESOLUTION

WHEREAS, Lots 21, 22 and 24, Tract No. 16611, recorded in Book 398, Pages 44 and 45, and Lots 11, 12 and 13, Tract No. 17623, recorded in Book 432, Pages 21 and 22, all of Maps, Records of Los Angeles County, State of California, were offered for dedication for public use for street purposes by said Tracts, the dedication to be com-pleted at such time as the Council shall accept the same for public

street purposes, NOW THEREFORE BE IT RESOLVED, that the former action of the City Council in rejecting said offersto dedicate is hereby rescinded and that the City of Los Angeles hereby accepts said Lots 21 and 22 and the westerly 18 feet of Lot 24, Tract No. 16611 and Lots 11 and 13 and the easterly 19 feet of Lot 12, Tract No. 17623, as public street to be known as Babcock Avenue. Adopted by the Council of the City of Los Angeles, January 16, 1953

Copied March 5, 1953.

Recorded in Book 40824 Page 401, O.R., January 27, 1953; #2699 Grantor: Robert B. Yeager and Jacqueline Yeager, h/w Grantee: <u>City of Los Angeles</u> Nature of Conveyance: Permanent Easement

Nature of Conveyance: Permanent Easement Date of Conveyance: September 2, 1952 Granted for: <u>Public Street Purposes</u> Description: All that portion of that certain parcel of land in Lot 411, Tract No. 1000, as per map recorded in Book 19, Pages 1 to 34 of Maps, in the office of the County Re-corder of Los Angeles County, described in deed to Robert B. Yeager, recorded in Book 28040, page 66 of Official Records, in the office of said County Recorder, included in a strip of land, 30 feet wide, lying southerly of and contiguous to the westerly prolongation of the southerly line of Lot 11, Block 1, Tract No. 5526, as per map recorded in Book 94, pages 87 and 88 of Maps, in the office of said County Recorder; EXCEPTING therefrom, the westerly 1 foot. Accepted by City of Los Angeles, November 25, 1952 Copied March 3, 1953.

Recorded in Book 40839 page 341, O.R., January 28, 1953; Entered in Judgment Book 2494 page 297, January 23, 1953 #3402 THE CITY OF LOS ANGLES, a THE CITI OF LOL municipal corporation, Plaintiff, No. 600,966

HATTIE P. WILDER, et al. Defendants.)

-VS-

Parcels 74-A and 74-B

FINAL ORDER OF CONDEMNATION

NOW, THEREFORE, IT IS HEREBY ORDERED, ADJUDGED AND DECREED that the easement required for the widening and laying out of Normandie Avenue adjacent to the westerly side thereof from Florence Avenue to a line approximately 107 feet northerly thereof, as set forth in Paragraph VIII of the complaint, in and upon Parcel 74-A, to-In Paragraph VIII of the complaint, in and upon Parcel 74-A, to-gether with the right to improve, construct, and maintain Normandie Avenue as proposed to be widened and laid out adjacent to the westerly **side** thereof from Florence Avenue to a line approximately 107 feet northerly thereof as set forth in Paragraphs IX and X of the complaint on file herein, contiguous to Parcel 74-B be and the same are hereby condemned to the use of the Plaintiff. The City of Los Angeles, a municipal corporation and to the use of the public for public street purposes of the City of Los Angeles. That the real property in and upon which said easement for public street purposes is hereby condemned is located in the City of

That the real property in and upon which said easement for public street purposes is hereby condemned is located in the City of Les Angeles, County of Los Angeles, State of California, and is more particularly described as follows, to-wit: <u>PARCEL 74-A:</u> The easterly 20 feet of Lot 273, Tract No. 4580 as per map recorded in Book 50 page 49 of Maps in the office of the County Recorder of Los Angeles County. EXCEPT the southerly 20 feet of said Lot. That the right and easement condemned herein is as follows: The

That the right and easement condemned herein is as follows: The right to improve, construct and maintain the portions of the public street referred to in Paragraph IX of the complaint on file herein in accordance with, to the grades, in the manner, and within the limits designated and shown on Special Plan and Profile numbered P-12249 on file in the office of the City Engineer of the City of P-12249 on file in the office of the City Engineer of the City of Los Angeles, all as contemplated by Ordinance No. 99,498 of the City of Los Angeles, contiguous to certain real property, which said real property is located in the City of Los Angeles, County of Los Angeles, State of California, and is designated as Parcel 74-B and is more particularly described as follows, to-wit: PARCEL 74-B: Lot 273, Tract No. 4580 as per map recorded in Book 50 page 49 of Maps in the office of the County Recorder of Los Angeles County.

EXCEPT the easterly 20 feet of said Lot. southerly 20 feet of said Lot. DATED this 22 day of January, 1953 ALSO, EXCEPT the

Copied, Mar. 6, 1953

420

Barnes Presiding Judge of the Superior Court

Recorded in Book 40833 page 288, O.R., January 28, 1953; #2200 Grantor: State of California City of Los Angeles Conveyance: Easement Grantee: Nature of Conveyance: Date of Conveyance: Granted for: <u>Alley</u> April 8, 1952 Alley Purposes

Description: An easement for alley purposes upon, over and across all that certain real property situate, lying and

being in the City of Los Angeles, County of Los Angeles State of California, described as follows, to-wit: That portion of Lot 3 of J. N. Griffin's Subdivision of Block 10, Beaudry Tract No. 2, as per map recorded in Book 9 page 60 of Miscellaneous-Records of said County, described as follows: Beginning at the intersection of the northwesterly line of said Lot 3 with the southeasterly prolongation of the southwesterly line of Lot 8 of said J.N. Griffin's Subdivision; thence S. 47° 41' 14" E. along said southeasterly prolongation a distance of 113.32 feet to the northwesterly line of that portion of Figueroa Street condemned in a certain action by the City of Los Angeles, a certified copy of the Final Decree therefor having been recorded in Book 13193 page 390 of Official Records of said County; thence south-westerly along said northwesterly line of Figueroa Street 20.83 feet to a line parallel with and distant 20.00 feet southwesterly, reet to a line parallel with and distant 20.00 reet southwestery, measured at right angless from said southeasterly prolongation of said southwesterly line of Lot 8; thence along said parallel line, N. 47° 41' 14" W., a distance of 103.20 feet; thence S. 79° 30' O4" W., a distance of 11.97 feet to a point on said northwesterly line of Lot 3, distant thereon 30.86 feet southwesterly from said point of beginning; thence N. 26° 14' 49" E., along said northwesterly line, a distance of 30.86 feet to said point of beginning. AND BE IT FURTHER KNOWN: FIRST, the Director of Public Works has heretofore found and determined and does hereby find and determine that the said lands were acquired for the purpose of conveying an that the said lands were æquired for the purpose of conveying an , easement-thereon to said City of Los Angeles for the relocation of a portion of an alley closed by reason of freeway location and construction. Accepted by City of Los Angeles, December 16, 1952 Copied, Ma. 6, 1953

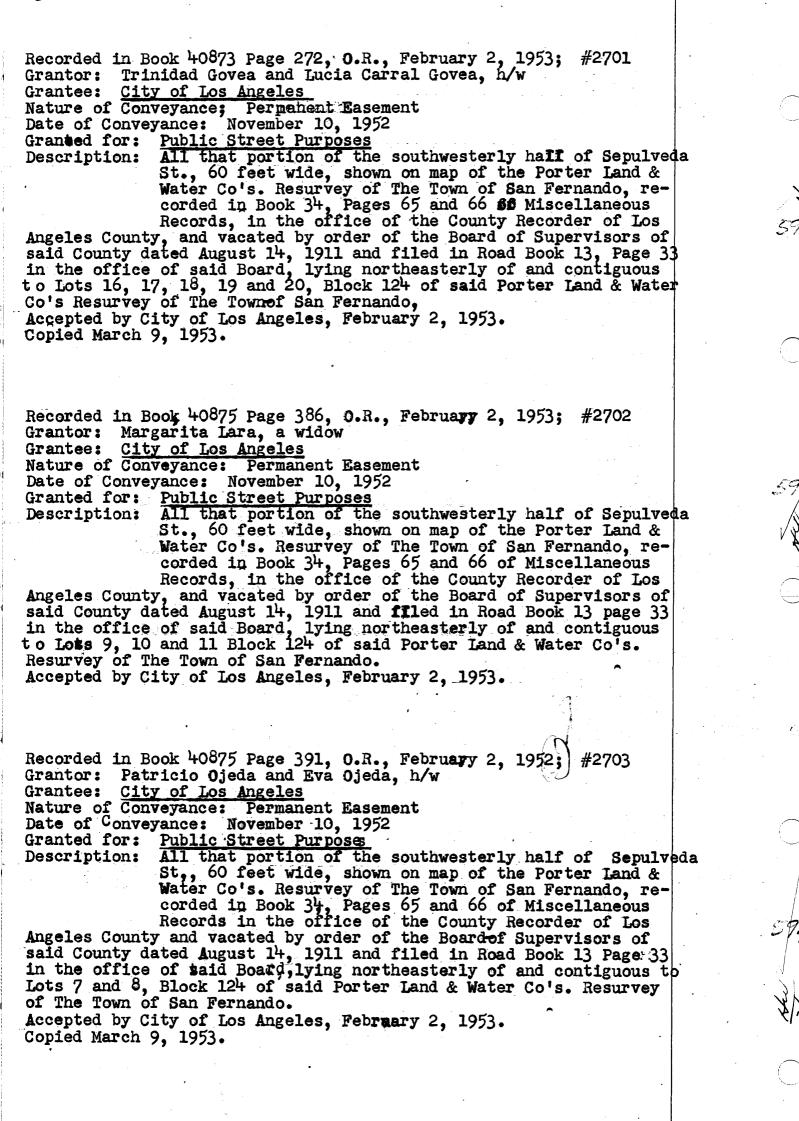
Recorded in Book 40833 page 359, O.R., January 28, 1953; #2199 Grantor: Los Angdes City School District Grantee: <u>City of Los Angeles</u> Nature of Conveyance: Easement Date of Conveyance: October 3, 1952 Date of Conveyance: October 3, 1992 Granted for: <u>Public Street Purposes</u> Description: Lots 2 and 3, Tract No. 15332 as per map recorded in Book 405 pages 11 to 13 of Maps in the office of the County Recorder of Los Angeles County; EXCEPT those portions of said Lot 2 included in the southerly 11

feet of Lots 53 and 70, Tract No. 13903 as per map re-corded in Book 277 pages 16 and 17 of Maps in the office of said County Recorder; EXCEPTING also those portions of said Lot 3 included within the lines of Lots 130 and 149 Tract No. 13941 as per map recorded in Book 277 pages 14 and 15 of said Maps. Accepted by City of Los Angeles, January 28, 1953 Copied, Mar. 6, 1953

Recorded in Book 40870 Page 423, O.R., February 2, 1953; #2697 Grantor: Morris Negri and Sarah Negri, h/w Grantee: <u>City of Los Angeles</u> Nature **65** Conveyance: Permanent Easement Date of Conveyance: November 3, 1952 Granted for: <u>Public Street Purposes</u> All those portions of the northeasterly half of Sepulveda St., 60 feet wide and of the northeasterly half of the common intersection of said Sepulveda St. Description: and Carlisle St., as shown on map of the Porter Land & Water Co's. Resurvey of The Town of San Fernando, recorded in Book 34, Pages 65 and 66 of Miscellaneous Records, in the office of the County Recorder of Los Angeles County, and as vacated by order of the Board of Supervisors of said County dated August 14, 1911, and filed in Road Book 13, Page 33, in the office of said Board, lying between the southwesterly prolongation of the northwesterly line of Block 117 as shown on said map, and the south-westerly prolongation of the northwesterly line of Lot 9, Tract No. 4025, as per map recorded in Book 43, pages 97 and 98 of Maps, in the office of said County Recorder. By the execution of the within deed the grantor herein grants the above easement only insofar as grantor's feed title is included in said easement, it being understood however, that the grantor con-sents to the establishment of the easement as it is above described in its entirety and hereby subordinates to said easement any prevate rights of ingress, egress and/or public utilities that grantor may own or enjoy therein. Accepted by City of Los Angeles, February 2, 1953. Copied March 9, 1953. Recorded in Book 40870 Page 444, O.R., February 2, 1953; #2698 Grantor: Nofre M. Valenzuela and Matilde C. Valenzuela, h/w Grantee: <u>Gity of Los Angeles</u> Nature of Conveyance: Permanent Easement Date of Conveyance: November 10, 1952 Granted for: Public Street Purposes Description: Same as O.R. 40870 Page 423, February 2, 1953; #2697 Copied above. Accepted by City of Los Angeles, February 2, 1953. Copied March 9, 1953. Recorded in Book 40875 Page 401, O.R., Bebruary 2, 1953; #2705 Joe A. Negrete, Jr. and Esperanza R. Negrete, h/w Grantor: Grantee: City of Los Angeles Nature of Conveyance: Permanent Easement Date of Conveyance: November 10, 1952 Granted for: <u>Public Street Purposes</u> Description: All that portion of the southwesterly half of Sepulveda St., 60 feet wide, shown on map of the Porter Land & Water Co's. Resurvey of The Town of San Fernando, re-corded in Book 34, pages 65 and 66 of Miscellaneous Records, in the office of the County Recorder of Los Angeles County, and vacated by order of the Board of Supervisors of said County dated August 14, 1911, and filed in Road Book 13, page 33 **M** the office of said Board, lying northeasterly of and contigu-ous to Lots 3 and 4, Block 124 of said Porter Land & Water Co's. Resurvey of The Town of San Fernando. Accepted by City of Los Angeles, February 2, 1953. Copied March 9, 1953.

229

**E=122** 



Recorded in Book 40875 Page 396, O.R., February 2, 1953; Grantor: Pedro R. Beltran and Juana Z. Beltran, his wife Grantee: <u>City of Los Angeles</u> Nature of Conveyance: Permanent Easement #2704 Date of Conveyance: November 10, 1952 Public Street Purpose Granted for: Description: All that portion of the southwesterly half of Sepulveda St., 60 feet wide, shown on map of the Porter Land & Water Co's. Resurvey of The Town of San Fernando, re-corded in Book 34, Pages 65 and 66 of Miscellaneous Records, in the Office of the County Recorder of Los Angeles County, and vacated by order of the Board of Supervisors of said County dated August 14, 1911, and filed in Road Book 13, Page 33 in the office of said Board, bying northeasterly of and contiguous to Lots 5 and 6, Block 124 of said Porter Land & Water Co's. Resurvey of The Town of San Fernando. Accepted by City of Los Angeles, February 2, 1953. Capied March 9, 1953. Recorded in Book 40881 Page 274, 0.R., February 3, 1953; #2380 RES OLUTION WHEREAS, Lots 19 and 20, Tract No. 17346, recorded in Book 426, Pages 27 and 28, and Lot 25, Tract No. 17890, recorded in Book 445, Pages 31 and 32, all of Maps, Records of Los Angeles County, were offered for dedication for public use for street purposes by said offered for dedication for public use for street purposes by said Tracts, the dedication to be completed at such time as the Council shall accept the same for public street purposes; NOW THEREFORE BE IT RESOLVED, that the former actions of the City Council in rejecting said offers to dedicate are hereby rescinded and that the City of Los Angeles hereby accepts said Lots 19 and 20, Tract No. 17346, and the easterly 166.02 feet of Lot 25, Tract No. 17890, as public street, said Lot 20, Tract No. 17346, to be known as Haynes Street; and said Lot 19, Tract No. 17346, and the easterly 166.02 feet of Lot 25, Tract No. 17890, to be known as Hamlin Street, Adopted by the Council of the City of Los Angeles, January 21, 1953 Copied March 9. 1953. Copied March 9, 1953.

594

594

Recorded in Book 40870 page 414, O.R., February 2, 1953; #2695 Grantors: John Biasi and Mary Biasi, h/w and Maria Biasi Grantee: <u>City of Los Angeles</u> Nature of Conveyance: Permanent Easement Date of Conveyance: November 3, 1952 Granted for: <u>Public Street Purposes</u> Description: A permanent Easement and right of way for public

street purposes in, over, along, upon and across all that parcel of land situated in the City of Los Angeles County of Los Angeles, State of California, described as follows: All those portions of the northeasterly 1/2 of Sepulveda Street, 60 feet wide, and of the northeasterly 1/2 of the Common intersection of said Sepulveda Street, and Carlisle Street as shown on map of the Porter Land & Water Co's Resurvey of the Town of San Fernando recorded in Book 34 page 65 of Miscellaneous Records in the office of the County Recorder of said County, and as vacated by order of the Board of Supervisors of said County, dated August 14, 1911 and filed in Road Book 13 page 33 in the office of said Board, lying between the southwesterly prolongation of the northwesterly line of Block 117 as shown on said map, and the south-

Conditions Not Copied Accepted by City of Los Angeles, Copied, March 10, 1953 Recorded in Book 40906 page 194, O.R., February 5, 1953; #2079 Grantors: William L. Karn and Thelma Gill Karn, h/w Grantee: <u>City of Los Angeles</u> Nature of Conveyance: Permanent Easement Date of Conveyance: January 6, 1953 Granted for: <u>Public Street Purposes</u> Description: The northerly 25 feet of the westerly 133 feet of the easterly 532.07 feet of Lot 88, Tract No. 1000 as per map recorded in Book 19 pages 1 to 34 inclusive of Maps, in the office of the County Recorder of Los Angeles County, said northerly strip of land 25 feet wide, lying southerly of and contiguous to the southerly line of Burbark Bouleverd, shown as Central Avenue 50 feet wide, on said mat Date of Conveyance: January 6, 1953 Burbank Boulevard, shown as Central Avenue 50 feet wide, on said map. Accepted by City of Los Angeles, February 5, 1953 Copied, March 12, 1953 Recorded in Book 40906 page 423, O.R., February 5, 1953; #2080 Nathan Dayan Granter: <u>City of Los Angeles</u> Conveyance: Permanent Easement Grantee: Nature of Conveyance: Date of Conveyance: December 16, 1952 Public Street Purposes The northeasterly 10 feet of that certain parcel of land in Block 299 the Maclay Rancho, as per map re-corded in Book 37 pages 5 to 16 inclusive of Misce-llaneous Records in the office of the County Recorder Granted for: Description: of Los Angeles County, described in deed to Victor J. Tonelli and Ida M. Tonelli, recorded in Book 23731 page 8 of Official Records in the office of said County Recorder; EXCEPTING therefrom those portions included in the land described in deed to Louis Mares and Susan Soto, recorded in Book 33112 page 273 of Official Records in the office of said County Recorder Records in the office of said County Recorder, and in deed to Jack O. Huffman and Victoria Huffman, recorded in Book 28985 page 358 of Official Records in the office of said County Recorder. Accepted by City of Los Angeles, February 5, 1953 Copied, March 12, 1953 Recorded in Book 40906 page 198, O.R., February 5, 1953; #2081 Grantor: Agnes M. Sheridan, a single woman Grantee: <u>City of Los Angeles</u> Nature of Conveyance: Quitclaim Deed Date of Conveyance: December 30, 1952 Granted for: All right, title and interest in and to All that portion of Block 299 the Maclay Rancho as per map recorded in Description: Book 37 pages 5 to 16 of Miscellaneous Records in the office of the County Recorder of Los Angeles County, bounded and described as follows: Beginning at a point E-122

we sterly prolongation of the northwesterly line of Lot 9, Tract 4025 as per map recorded in Book 43 page 97 of Maps in the office of said County Recorder. in the northeasterly line of said Block, distant northwesterly thereon 480 feet from the southeasterly line of said Block; thence southwesterly at right angles to said northeasterly line 10 feet; thence southeasterly at right angles to said last mentioned course 60 feet; thence northeasterly & right angles to said last mentioned course 10 feet to said northeasterly line; thence northwesterly along said northeasterly line 60 feet to the point of beginning. Accepted by City of Los Angeles, February 5, 1953 Copied, March 12, 1953

Recorded in Book 40942 Page 310, O.R., February 10, 1953; #3337 Grantor: Southern Pacific Railroad Company, a corp., and its Lessee Southern Pacific Company, a corp.

Grantee: <u>City of Los Angeles</u> Nature of Conveyance: Easement Date of Conveyance: December 20, 1951 Granted for: <u>Public Highway</u>

Granted for: <u>Public Highway</u> Description: The right to construct and maintain a highway upon and across that certain parcel of land situated in the City of Los Angeles, County of Los Angeles, State of California, and lying within the railroad right of way

of first party, and described as follows, to-wit: All that portion of that certain right of way of the Southern Pacific Mailtway Eight Dr, Way on Emap Worts works 6000 in Feborated in Book 86, Pages 34 to 39, inclusive, of Maps, in the office of the County Recorder of Los Angeles County, bounded and described as follows: Beginning at the southeasterly corner of Lot 62, said Tract No. 6900; thence North 76° 05' 50" East along the easterly prolongation of the southerly line of said lot 62 a distance of 128.47 feet to a point of tangency in a curve concave to the Northwest, having a radius of 143.91 feet, and being tangent at its point of ending to the curved southeasterly line of the above described right of way; thence northeasterly along said tangent curve an arc distance of 85.81 feet to said point of tangency in said southeasterly line; thence southwesterly along said southeasterly line, the same being a curve, concave to the Southeast, and having a radius of 5679.65 feet, an arc distance of 13.74 feet to that certain curve in the northwesterly line of Valley Boulevard (formerly Alhambra Avenue) described as being concave to the Northwest and having a radius of 167.37 feet in deed to the City of Los Angeles, recorded in Book 13050, Page 37 of Official Refords, in the office of the County Recorder of said County; thence southwesterly along said last mentioned curve an arc distance of 100.20 feet to a point of tangency in that certain course in the northeig line of said Valley Boulevard described as having a bearing of North 76° 05' 50" East and a length of 172.11 feet in deed to the City of Los Angeles, recorded in Book 11672, page 178, of Official Records, in the office of the County Recorder of said County; thence South 76° 05' 50" West along said northerly line 120.05 feet to the curved northwesterly line of said right of way of the Southern Pacific Railroad Company; thence northeasterly along said northwesterly line an arc distance of 20.34 feet to the point of the Sou

Conditions not copied. This instrument is subject to all valid and existing contracts, leases, liens or encumbrances which may affect the said property, and the word grant as used herein shall not be construed as a covenant against the existence of any thereof. Accepted by City of Los Angeles, February 10, 1953. Copied March 13, 1953.

233

234 Recorded in Book 40942 Page 380, O.R., February 10, 1953; #3328 Joseph Raio and Josephine Raio, h/w Grantor: Grantee: <u>City of Los Angeles</u> Nature of Conveyance: Permanent Easement Date of Conveyance: November 20, 1952 Public Street Purposes Granted for: All that portion of Lot 18, Tract No. 3558, as per map recorded in Book 42, Pages 9 and 10 of Maps, in the office of the County Recorder of Los Angeles County, Description: bounded and described as follows: Beginning at a point in the southerly line of said Lot 18, said point being distant 605.35 feet easterly, measured along said southerly line from the southwest corner of said Lot 18; thence northerly along a line parallel with the easterly line of said Lot 18 to a line parallel with and distant 30 feet northerly measured at right angles from said southerly line; thence easterly along said last mentioned parallel line to said easterly line; thence southerly along said easterly line to said southerly line; thence westerly along said southerly line to the point of beginning. By the execu-tion of the within deed, the grantors herein grant the above eastment only insofar as grantors' fee title is included in said eastment, it being understood however, that the grantors' consent to the establishment of the eastment as it is above described in its entirety and hereby subordinate to said easement any private rights of ingress, egress and/or public utilities that grantors may own or enjoy therein. Accepted by City of Los Angeles, February 10, 1953 Copied March 13, 1953. Recorded in Book 40966 Page 122, O.R., February 13, 1953; #2762 Lambert Housing Corporation, a corp. <u>City of Los Angeles</u> Conveyance: Permanent Easement Grantor: Grantee: Nature of Conveyance: Nature of Conveyance: Permanent Easement Date of Conveyance: September 9, 1952 Granted for: <u>Public Street Purposes</u> Description: All those portions of Lot 3, Tract No. 15332, as per map recorded in Book 405, Pages 11 to 13 of Maps, in the office of the County Recorder of Los Angeles County, included in Lots 130 and 149, Tract No. 13941, as per map recorded in Book 277, pages 14 and 15 of Maps, in the office of said County Recorder. the office of said County Recorder. Accepted by City of Los Angeles, February 13, 1953 Copied March 17, 1953. Recorded in Book 41017 Page 386, O.R., February 19, 1953; #1690 Grantor: Stewart L. Vaughan, a widower Grantee: City of Los Angeles Nature of Conveyance: Grant Deed Date of Conveyance: July 2, 1952 Granted for: <u>Public Street Purposes</u> Description: The northerly 20 feet of the easterly 50 feet of Lot 12, Block 4, Tract No. 1200, as per map recorded in Book 19, page 35, of Maps, in the office of the County Recorder of Los Angeles County. TO BE USED FOR PUBLIC STREET PURPOSES. TO BE USED FOR PUBLIC STREET PURPOSES. Accepted by City of Los Angeles, February 18, 1953. Copied March 17, 1953.

Recorded in Book 41021 Page 140, O.R., February 19, 1953; #2835 Grantor: Paulino Perez and Maria Perez, h/w, Eddie Montanez and Lupe Montanez, h/w City of Los Angeles Grantee: Nature of Conveyance: Quitclaim Deed-PermanentiEasement Date of Conveyance: December 8, 1952 Granted for: Public Street Purposes public Description: A permanent easement and right of way for/street purposes in, over, along, upon and across: All that portion of Widney Street, 60 feet wide, included between the northeasterly prolongations of the northe westerly and southeasterly line of Block 117, Porter Land & Water Co's Resurvey of The Town of San Fernando, as per map recorded in Book 34, pages 65 and 66 of Miscellaneous Records, in the office of the County Recorder of Los Angeles County; ALSO, the northwesterly 24 feet of the common intersection of Widney Street and Carlisle Streat, as said streets are shown on said map and vacated by order of the Board of Supervisors of said County on August 14, 1911, on file in said Supervisors' office. By the execution of the within deed, the grantors consent to the establishment of the easement, as it is above described in its entirety, and hereby subordinate to said easement any private rights of ingress, egress and/or public utilities that grantors may own or of ingress, egress and/or public utilities that grantors may own or enjoy therein. Accepted by City of Los Angeles, February 19, 1953 Copied March 17, 1953. Recorded in Book 41016 Page 316, O.R., February 19, 1953; #2836 Grantor: Santiago C. Lemus and Isabel Lemus, h/w, Nestor Castruita, a married man and Lupe Castruita, a married woman Grantee: <u>City of Los Angeles</u> Nature of Conveyance: Quitclaim Deed-Permanent Easement Date of Conveyance: December 9, 1952 Granted for: <u>Public Street Purposes</u> Same as 0.R., 41021 Page 140, February 19, 1953; #2835 Description: Copiled above. Accepted by City of Los Angeles, February 19, 1953; Copied March 17, 1953. Recorded in Book 41017 Page 267, O.R., February 19, 1953; #1693 Grantor: George W. Clemson, as Successor Trustee Grantee: <u>City of Los Angeles</u> Nature of Conveyance: Quitclaim Deed Date of Conveyance: August 28, 1952 Granted for: The northerly 20 feet of the easterly 50 feet of Lot 12, Block 4, Tract No. 1200, as per map recorded in Book 19, page 35, of Maps, in the office of the County Recorder of Los Angeles County. Description: Accepted by City of Los Angeles, February 18, 1953 Copied March 17,1953.

astration of the

235

Recorded in Book 41016 Page 313, O.R., February 19, 1953; #2833 Grantor: Bernard Granz and Rose Granz, his wife Grantee: <u>Sity of Los Angeles</u> Nature of Conveyance: Permanent Easement Nature of Conveyance: Permanent Easement Date of Conveyance: January 24, 1953 Granted for: <u>Public Street Purposes</u> Description: All that portion of Block 299, The Maclay Rancho, as per map recorded in Book 37, pages 5 to 16 inclusive, of Miscellaneous Records, in the office of the County Recorder of Los Angeles County, included in a strip of land, 60 feet wide, extending from the northeasterly line of Sharp Avenue, 60 feet wide, to the southwesterly line of that portion of Laurel Canyon Boulevard, 70 feet wide, shown as Sixteenth Street on said map of the Maclay Rancho (said Sharp Avenue being also shown as Seventeenth Street on said map), and lying 30 Sixteenth Street on said map of the Maclay Rancho (said Sharp Avenue being also shown as Seventeenth Street on said map), and lying 30 feet on each side of the following described center line: Beginning at a point in the center line of said Sharp Avenue, distant north-westerly thereon 359.75 feet from the center line of Filmore Street, 60 feet wide, (shown as Fillmore Avenue on said map); thence North-easterly, in a direct line, to a point in the center line of said portion of Laurel Canyon Boulevard, formerly Sixteenth Street, 60 feet wide, distant northwesterly thereon 360.01 feet from said center line of Filmore Street. ALSO, All that portion of said Block 299 included in a strip of land, 60 feet wide, lying 30 feet on each side of the following described center line: Commencing at a point in the center line of the hereinabove described strip of land, 60 feet wide, distant thereon South 48° 30' 00" West 660 feet from said center line in Laurel Canyon Boulevard; thence South 41° 29' 49" East 75 feet to the TRUE POINT OF BEGINNING; thence North 41° 29' 49" West 150 feet; excepting from said last mentioned strip of land that por-tion included in the first herein described strip of land. tion included in the first herein described strip of land. By the execution of the within deed, the grantors herein grant the above easement only insofar as grantors' feettitle is included in said easement, it being understood however, that the grantors consent to the establishment of the easement as it is above described in its entirety and hereby subordinate to said easement any private rights of ingress, egress and/or public utilities that grantors may own or enjoy there in. Accepted by City of Los Angeles, February 19, 1953 Copied March 18, 1953.

Recorded in Book 41030 page 187, 0.R., February 20, 1953; #2662 Los Angeles City School District Grantor: City of Los Angeles Grantee: Nature of Conveyance: Easement Date of Conveyance: January 20, 1953 Granted for: <u>Public Street Purposes</u> Description: An easement and right of way for public street purposes in over, along upon and across all that parcel of land described as follows: Lot 6, Tract No. 14033 as per map recorded in Book 341, pages 13 and 14 of Maps, in the office of the County Recorder of Los Angeles County. Accepted by City of Los Angeles, February 20, 1953

Copied, March 18, 1953

Torrens Doc.2311-V, Entered on Cert.2AA-117177, February 4,1953 Grantor: Blanche Allen, a widow City of Los Angeles Grantee: Nature of Conveyance: Permanent Easement Date of Conveyance: August 14, 1952 Granted for: <u>Public Street Purposes</u> Description: **A**ll that portion of Lot 129, Tract No.3484, as per map recorded in Book 51, Pages 93 and 94 of Maps, in the office of the County Recorder of Los Angeles County, lying Southerly of the Easterly prolongation of the Southerly line of Lot 130, in said Tract No.3484 Accepted by City of Los Angeles, February 4, 1953 Copied March 25, 1953 Recorded in Book 41091 Page 242, O. R., March 2, 1953; #173 Grantor: Lloyd Jack Gilmer, as the duly appointed, qualified, and acting administrator of the estate of Lucile Ellsworth, deceased. Grantee: City of Los Angeles Nature of Conveyance: Grant Deed F.M. 20075-2 Date of Conveyance: January 30, 1953 Granted for: Description: All that portion of Lot 26, Hansen Heights, as per map recorded in Book 13, Page 142 and 143 of Maps, in the office of the County Recorder of Los Angeles County, described in deed to Lucile Ellsworth recorded in Book 31093, Page 179 of Official Records in the office of the County Recorder of Los Angeles County. Accepted by City of Los Angeles, February 26, 1953 Accepted by City of Los Angeles, February 26, 1953 Copied March 26, 1953 Recorded in Book 41114 Page 364, O. R., March 3, 1953; #3908 RESOLUTION WHEREAS, Lots 75, 76 and 77, Tract No. 15729, recorded in Book 386, Pages 36, 37 and 38, of Maps, Records of Los Angeles County, were offered for dedication for public use for street purposes by said Tract, the dedication to be completed at such time as the Council shall accept the same for public street purposes; and NOW THEREFORE BE IT RESOLVED, that the former action of the City Council in rejecting said offer to dedicate is hereby rescinded and that the City of Los Angeles hereby accepts said Lots 75, 76 and 77, Tract No. 15729 to beknown as Peach Avenue; and Adopted by the Souncil of the City of LosAngeles, January 22, 1953 Copied March 30, 1953 Recorded in Book 41114 Page 365, O. R., March 3, 1953; #3909 RESOLUTION WHEREAS, Lots 98 to 100, inclusive, Tract No. 16857, recorded in Book 408, Pages 21 and 22, of Maps, Records of Los Angeles County, and Lot 23, Tract No. 14407 recorded in Book 318, Pages 38 and 39 of Maps, records of said County, were offered for dedication for public use for street purposes by said Tracts, the dedication to be completed at such time as the Council shall accept same for public street purposes; and

96

237

NOW THEREFORE BE IT RESOLVED, that the former action of the City Council in rejecting said offers to dedicate are hereby rescinded and that the City of Los Angeles hereby accepts said Lots 98 to 100, inclusive, Tract No. 16857, and the easterly 129.19 feet of said Lot 23, Tract No. 14407, as public streets, said Lots 98 and 99 to be known as Cantlay Street, and said Lots 100 and 23 to be known as Valerio Street, and Adopted by the Council of the City of Los Angeles, January 22, 1953 Conted Marab 30, 1953 Copied March 30, 1953

### Recorded in Book 41114 Page 366, O. R., March 3, 1953; #3910

#### RESOLUTION

WHEREAS, Lots 603 and 604, Tract No. 17450, recorded in Book 427, Pages 27 to 33, inclusive, of Maps, Records of Los Angeles County, were offered for dedication **for public** for public use for street purposes by said Tract, the dedication to be completed at such time as the Council shall accept the same for public street purposes; and NOW THEREFORE BE IT RESOLVED, that the former action of the

City Council in rejecting said offer to dedicate is hereby rescinded and that the City of Los Angeles hereby accepts the southerly 210.96 feet of said Lot 603 and the northerly 15.67 feet of said Lot 604, Tract No. 17450, as public street, the northerly 15.67 feet of Lot 604 and the southerly 27 feet of Lot 603 to be known as Brooklake Lot 604 and the southerly 27 feet of Lot 603 to be known as Brooklake Street, the remainder to be known as Meier Street; and Adopted by the Council of the City of Los Angeles, January 26, 1953 Copied March 30, 1953.

Recorded in Book 41114 Page 367, O. R., March 3, 1953; #3911

### RESOLUTION

WHEREAS, Lots 238 to 243, inclusive, Tract No. 16774, recorded in Book 437, Pages 44 to 47, inclusive, of Maps, Records of Los Angeles County, were offered for dedication for public use for street purposes by said Tract, the dedication to be completed at such time as the Council shall accept the same for public street

purposes; and NOW THEREFORE BE IT RESOLVED, that the former action of the City Council in rejecting said offer to dedicate is hereby rescinded and that the City of Los Angeles hereby accepts said Lots 238 to 243, inclusive, Tract No. 16774, as public streets, the northerly 30 feet of Lot 238 to be known as Roscoe Boulevard, the remainder of Lot 238 and Lots 239 to 243, inclusive, to be known as Amestoy Avenue, and Adopted by the Council of the City of Los Angeles, January 27, 1953

Copied March 30, 1953

Recorded in Book 41114 Page 368, O. R., March 3, 1953; #3912

#### RESOLUTION

WHEREAS, Lot 2, Tract No. 15102, recorded in Book 425, Pages 10 and 11, and Lots 104 and 105, Tract No. 14270, recorded in Book 359, Pages 33 and 34, all of Maps, Records of Los Angeles County, were offered for dedication for public use for street purposes by said Tracts, the dedication to be completed at such time as the Council shall accept the same for public street purposes; and

purposes; and NOW THEREFORE BE IT RESOLVED, that the former actions of the City Council in rejecting said offers to dedicate are hereby rescinded and that the City of LosAngeles hereby accepts said Lot 2, Tract No. 15102, and all of Lot 104 and the westerly 104 feet of Lot 105, Tract No. 14270, as public street, to be known as Cantara Street, and Adopted by the Council of the City of Los Angeles, January 27, 1953

Adopted by the Council of the City of Los Angeles, January 27, 1953 Copied March 30, 1953

## Recorded in Book 41114 Page 369, 0. R., March 3, 1953; #3913

A. A.

#### RESOLUTION

WHEREAS, Lot 33, Tract No. 13194, recorded in Book 330, Pages 33 and 34, and Lot 105, Tract No. 14270, recorded in Book 359, Pages 33 and 34, all of Maps, Records of Los Angeles County, State of California, were offered for dedication for public use for street purposes by said Tracts, the dedication to be completed at such time as the Council shall accept the same for public street purposes; and

purposes; and NOW THEREFORE BE IT RESOLVED, that the former actions of the City Council in rejecting said offers to dedicate are hereby rescinded and that the City of LosAngeles hereby accepts said Lot 33, Tract No. 13194 and the easterly 55 feet of Lot 105, Tract No. 14270, as public street to be known as Cantara Street, and Adopted by the Council of the City of Los Angeles, Manuary 27, 1953 copied March 30, 1953

Recorded in Book 41114 Page 370, 0. R., March 3, 1953; #3914

#### RESOLUTION

WHEREAS, Lots 49, 50, 51 and 54, Tract No. 13128, recorded in Book 355, Pages 47 and 48, and Lots 8 and 9, Tract No. 16269, recorded in Book 382, Page 32, all of Maps, Records of Los Angeles County, State of California, were offered for dedication for public use for street purposes by said Tracts, the dedication to be completed at such time as the Council shall accept thesame for public Street purposes; and

# Recorded in Book 41114 Page 371, 0. R., March 3, 1953; #3915

RESOLUTION

WHEREAS, Lot 36, Tract No. 17429, recorded in Book 440, Pages 22 and 23, of Maps, Records of Los Angeles County, was offered for dedication for public use for street purposes by said Tract, the dedication to be completed at such time as the Council shall accept same for public street purposes; and NOW THEREFORE BE IT RESOLVED, that the former action of the

NOW THEREFORE BE IT RESOLVED, that the former action of the City Council in rejecting said offer to dedicate is hereby rescinded and that the City of Los Angeles hereby accepts said Lot 36, Tract No. 17429, as public street, to be known as Bluebell Avenue, and Adopted by the Council of the City of Los Angeles, January 27, 1953 Copied March 31, 1953

Recorded in Book 41114 Page 372, O. R., March 3, 1953; #3916

#### RESOLUTION

WHEREAS, Lots 31 and 32, Tract No. 18266, recorded in Book 453, Pages 31 and 32, of Maps, Records of Los Angeles County, were offered for dedication for public use for street purposes by said Tract, the dedication to be completed at such time as the Council shall accept the same for public street purposes; and NOW THEREFORE BE IT RESOLVED, that the former action of the

City Council in rejecting said offer to dedicate is hereby rescinded and that the City of Los Angeles hereby accepts said Lots 31 and 32, Tract No. 18266, as public streets, to be known as Tribune Street; and Adopted by the Council of the City of Los Angeles, January 28, 1953

Adopted by the Council of the City of Los Angeles, January 20, 1953 Copied March 31, 1953

Recorded in Book 41114 Page 373, O. R., March 3, 1953; #3917

RESOLUTION

WHEREAS, Lot 39, Tract No. 17800, recorded in Book 445, Pages 40 to 45, inclusive, of Maps, Records of Los Angeles County was offered for dedication for public use for street purposes by said Tract, the dedication to be completed at such time as the Council shall accept the same for public street purposes; and NOW THEREFORE BE IT RESOLVED, that the former action of the

NOW THEREFORE BE IT RESOLVED, that the former action of the City Council in rejecting said offer to dedicate is hereby rescinded and that the City of Los Angeles hereby accepts said Lot 39, Tract No. 17800, aspublic street, to be known as Allenford Avenue; and Adopted by the Council of the City of Los Angeles, January 29, 1953 Copied March 31, 1953

Recorded in Book 41114 Page 374, O. R., March 3, 1953; #3918

RESOLUTION

WHEREAS, Lots 22 and 23, Tract No. 12576, recorded in Book-369, Pages 42 and 43, of Maps, Records of Los Angeles County, were offered for dedication for public use for street purposes by said Tradt, the dedication to be completed at such time as the Council shall accept the same for public street purposes; and NOW THEREFORE BE IT RESOLVED, that the former action of the

City Council in rejecting said offer to dedicate is hereby rescinded and that the City of Los Angeles hereby accepts the easterly 52 feet of said Lot 22 and the westerly 130 feet of said Lot 23, Tract No. 12576, as public street, to be known as Lemay Street; and Adopted by the Council of the City of Los Angeles, February 2, 1953 Copied March 31, 1953

## Recorded in Book 41114 Page 375, O. R., March 3, 1953; #3919

#### RESOLUTION

WHEREAS, Lots 20 and 21, Tract No. 17498, recorded in Book 431, Pages 49 and 50, of Maps, Records of Los Angeles County, were offered for dedication for public use for street purposes by said tract, the dedication to be completed at such time as the Council shall accept the same for public street purposes; and - NOW THEREFORE BE IT RESOLVED, that the former action of the

City Council in rejecting said offer to dedicate is hereby rescinded and that the City of Les Angeles hereby accepts said Lots 20 and 21, Tract No. 17498, as public street to be known as Hartsook Street; and

Adopted by the Council of the City of Los Angeles, February 3,1953 Copied March 31, 1953

Recorded in Book 41148 Page 21, 0. R., March 6, 1953; #2590

671 671

630

#### RESOLUTION

WHEREAS, Lots 34 and 35, Tract No. 15481, as per map recorded in Book 365, Pages 5 and 6 of Maps, in the office of the County Recorder of Los Angeles County, and Lots 75 and 76, Tract No. 16551, as per map recorded in Book 384, Pages 9, 10, and 11 of Maps, in the office of the said County Recorder, were offered for dedication for public use for street purposes by said tracts, the dedication to be completed at such time as the City Council shall accept the same for public street purposes. and

shall accept the same for public street purposes; and NOW THEREFORE BE IT RESOLVED, that the former action of the City Council in rejecting said offer to dedicate is hereby rescinded and that the City of Los Angeles hereby accepts said Lot 35, except the westerly 271.67 feet thereof, said Lot 34, said Lot 75, and said Lot 76, as a public street to be known as Boscop Boulevard: and Roscor Boulevard; and Adopted by the Council of the City of Los Angeles, January 30, 1953.

Copied April 3, 1953

Recorded in Book 41148 Page 14, 0. R., March 6, 1953; #2591

#### RESOLUTION

WHEREAS, Lot 14, Tract No. 14249, recorded in Book 296, Pages 24 and 25 of Maps, Records of Los Angeles County, was offered for dedication for public use for street purposes by said Tract, the dedication to be completed at such time as the Council shall accept the same for public street purposes; and NOW THEREFORE BE IT RESOLVED, that the former action of the City Council in rejecting said offer to dedicate is hereby

rescinded and that the City of Los Angeles hereby accepts the easterly 213.64 feet of said Lot 14, Tract No. 14249, as public street, to be known as Valerio Street; and Adopted by the Council of the City of Los Angeles, February 5, 1953 Copied April 3, 1953

MAR

667

HAR.

## Recorded in Book 41148 Page 23, 0. R., March 6, 1953; #2592 RESOLUTION

WHEREAS, Lots 5, 6 and 7, Tract No. 17778, recorded in Book 463, Pages 36 and 37, of Maps, Records of Los Angèles County, were offered for dedication for public use for street purposes by said Tract, the dedication to be completed at such time as the Council shall accept the same for public street purposes; and NOW THEREFORE BE IT RESOLVED, that the former action of the City Council in rejecting said offer to dedicate is hereby re-scinded and that the City of Los Angeles hereby accepts said Lots 5, 6, and 7, Tract No. 17778, as public street, to be known as San Ysidro Drive, and Adopted by the Council of the City of Los Angeles, February 5, 1953 Copied April 3. 1953

Copied April 3, 1953

## Recorded in Book 41148 Page 27, 0. R., March 6, 1953; #2593 RESOLUTION

WHEREAS, Lot 58, Tract No. 12338, recorded in Book 231, Pages 39, 40 and 41, of Maps, in the office of the County Recorder of Los Angeles County, State of California, was offered for dedication for public use for street purposes by said Tract, the dedication to be completed at such time as the Council shall accept the same

to be completed at such time as the council shall accept the same for public street purposes; and NOW THEREFORE BE IT RESOLVED, that the former action of the City Council in rejecting said offer to dedicate is hereby re--scinded and that the City of Los Angeles hereby accepts the northerly 650.02 feet of said Lot 58, Tract No. 12338, as public street to be known as Zelzah Avenue; and Adopted by the Council of the City of Los Angeles, February 9, 1953 Copied April 3, 1953

Recorded in Book 41151 Page,408, O.R., March 9, 1953; #2631 Grantor: Vernon R. O'Connor and Gladys O'Connor, h/w Grantee: <u>City of Los Angeles</u> Nature of Conveyance: Permanent Easement Date of Conveyance: January 5; 1953 Granted for: <u>Public Street Purposes</u> Description: All that portion of Block 299, The Maclay Rancho, as per map recorded in Book 37, Pages 5 to 16, inclusive, of Miscellaneous Records, in the office of the County Recorder of Los Angeles County, in-cluded in a strip of land, 60 feet wide, extending from the northeasterly line of Sharp Avenue, 60 feet wide, to the southwesterly line of that portion of Laurel Canyon Boulevard, 70 feet wide, shown as Sixteenth Street on said map of the Maclay Rancho (said Sharp Avenue being also shown as Seventeenth St., on said map), and lying 30 feet on each side of the following

described center line:

Beginning at a point in the center line of said Sharp Avenue, distant northwesterly thereon 359.75 feet from the center line of Filmore Street, 60 feet wide (shown as Fillmore Avenue on said map); thence northeasterly, in a direct line, to a point in the center line of said portion of Laurel Canyon Boulevard, formerly Sixteenth Street, 60 feet wide, distant northwesterly theron 360.01 feet from said center line of Filmore Street.

Also, All that portion of said Block 299 included in a strip of land, 60 feet wide lying 30 feet on easch side of the following described center line:

Commencing at a point in the center line of the hereinabove described strip of land, 60 feet wide, distant thereon South 48°30'00" West 660 feet from said center line in Laurel Canyon Boulevard; thence South 41°29(49" East 75 feet to the TRUE POINT OF BEGINNING; thence North 41°29'49" West 150 feet; excepting from said last mentioned strip of land that portion included in the first herein described strip of land.

By the execution of the within deed the grantor herein grants the above easement only insofar as grantor's fee title is included in said easement, it being understood however, that the grantor consents to the establishment of the easement as it is above described in its entirety and hereby subordinates to said easement any private rights of ingress, egress and/or public utilities that grantor may own or enjoy therein.

Accepted by City of Los Angeles, March 9, 1953 Copied April 7, 1953

Recorded in Book 41151 Page 413, O.R., March 9, 1953; #2632 Grantor: W. L. Wallace, a married woman, doing business as

Grantee:

Oakwood Development Company <u>City of Los Angeles</u> Conveyance: Quitclaim Deed Nature of Conveyance: Date of Conveyance: October 30, 1952 Granted for: <u>Public Street Purposes</u> Description: <u>All right</u> +i+1

945

Granted for: <u>Public Street Purposes</u> Description: All right, title and interest in and to that certain easement and right of way as granted to .W. L. Wallace, a, married woman, doing business as Oakwood Development Company, by deed recorded in Book 18551, Page 238, Official Records, in the office of the County Recorder of Los Angeles County, insofar as same may affect a permanent easement and right of way for public street purposes being acquired by the City of Los Angeles over, All that portion of Block 299, The Maclay Rancho, as per map recorded in Book 37, Pages 5 to 16, inclusive, of Mis-cellaneous Records, in the office of the County Recorder of Los Angeles County, included in a strip of land, 60 feet wide, extending from the northeasterly line of Sharp Avenue, 60 feet wide, to the southwesterly line of that portion of Laurel wide, to the southwesterly line of that portion of Laurel

wide, to the southwesterly line of that portion of Laurel Canyon Boulevard, 70 feet wide, shown as Sixteenth Street on said map of the Maclay Rancho (said Sharp Avenue being also shown as Seventheenth St., on said map), and lying 30 feet on each side of the following described center line: Beginning at a point in the center line of said Sharp Avenue, distant northwesterly thereon 359.75 feet from the center line of Filmore Street, 60 feet wide, (shown as Fillmore Avenue on said map); thence northeasterly, in a direct line, to a point in the center line of said portion of Laurel Canyon Boulevard, formerly Sixteenth Street 60 feet wide, distant north-westerly thereon 360.01 feet from said center line of Filmore

E-122 -

Street.

Also, All that portion of said Block 299 included in a strip of land, 60 feet wide lying 30 feet on each side of the following described center line:

Commencing at a point in the center line of the herein-above described strip of land, 60 feet wide, distant thereon South 48°30'00" West 660 feet from said center line in Laurel Canyon Boulevard; thence South 41°29'49" East 75 feet to the TRUE POINT OF BEGINNING; thence North 41°29'49" West 150 feet; excepting from said last mentioned strip of land that portion included in the first herein described strip of land.

By the execution of the within deed, the grantor consents to the establishment of the easement as it is above described in its entirety and hereby subordinates to said easement any private rights of ingress, egress and/or public utilities that grantor may own or enjoy therein. Accepted by City of Los'Angeles, March 9, 1953

Copied April 7, 1953

Recorded in Book 41151 Page 418, O.R., March 9, 1953: #2633 Melchor Mendoza and Petra Mendoza, also known as Petra Grantor: A. Mendoza, h/w <u>City of Los Angeles</u>

Grantee: Nature of Conveyance: Quitclaim Deed

Date of Conveyance: January 30, 1953 Granted for: <u>Public Street Purposes</u> Description: All right, title, and interest in and to A permanent easement and right of way for public street

HRR

HRR

794

permanent easement and right of way for public street purposes in, over, along, upon and across. All that portion of Widney Street, 60 feet wide, included between the northeasterly prolongations of the northwesterly and southeasterly line of Block 117, Porter Land & Water Co's Resurvey of The Town of San Fernando, as per map recorded in Book 3<sup>4</sup>, Pages 65 and 66 of Miscellaneous Records, in the office of the County Recorder of Los Angeles County; ALSO, the northwesterly 2<sup>4</sup> feet of the common inter section of Widney Street and Carlisle Street, as said streets are shown on said map and vacated by order of the Board of Supervisors of said County on August 1<sup>4</sup>, 1911, on file in said Supervisors' office. By the execution of the within deed, the grantor consents to the establishment of the easement, as it is above described in its entirety, and hereby subordinates to said easement any private rights of ingress, egress and/or public utilities that grantor may own or enjoy therein. Accepted by City of Los Angeles, March 9, 1953 Copied April 7, 1953

Copied April 7, 1953

Recorded in Book 41151 Page 422, O.R., March 9, 1953; #2634 Grantor: David R. Garcia and Linda Garcia, h/w City of Los Angeles Grantee: Nature of Conveyance: Quitclaim Deed Date of Conveyance: February 3, 1953 Granted for: <u>Public Street Purposes</u> Description: A permanent, easement and right of way for public street purposes in, over, along upon and across all that parcel of land described as follows: All that portion of Widney Street, 60 feet wide, included between the northeasterly prolongations of the northwesterly and southeasterly line of Block 117, Porter Land & Water Co's Resurvey of The Town of San Fernando, as per map recorded in Book 34, Pages 65 and 66 of Miscellaneous Records, in the office of the County Recorder of Los Angeles County;

County; Also, the northwesterly 24 feet of the common intersection of Widney Street and Carlisle Street, as said streets are shown on said map and vacated by order of the Board of Supervisors of said County on August 14, 1911, on file in said Supervisors' office.

By the execution of the within deed the grantor consents to the establishment of the easement as it is above described in its entirety and hereby subordinates to said easement any private rights of ingress, egress and/or public utilities that grantor may own or enjoy therein. Accepted by City of Los Angeles, March 9, 1953 Copied April 8, 1953

Recorded in Book 41151 Page 425, 0.R., March 9, 1953; #2638

#### RESOLUTION

WHEREAS, Lot 22, Tract No. 14397, as per map recorded in Book 301, Pages 8 and 9 of Maps, in the office of the County Recorder of Los Angeles County, was offered for dedication for public use for street purposes by said tract, the dedication to be completed at such time as the City Council shall accept the same for public street purposes; and, NCW THEREFORE BE IT RESOLVED that the former action of

905

NOW THEREFORE BE IT RESOLVED that the former action of the City Council in rejecting said offer to dedicate is hereby rescinded, and that the City of Lot Angeles hereby accepts said northerly 45 feet of Los 22, Tract No. 14397 as public street to be known as Noble Avenue; and Adopted by the City of Los Angeles, February 3, 1953. Copied April 8, 1953

Recorded in Book 41162 Page 4, O.R., March 9, 1953; #2637

#### **RESOLUTION**

WHEREAS, the southerly 30.15 feet of Lot 4, Tract No. 11307, as per map recorded in Book 203, Pages 23 and 24 of Maps, in the office of the County Recorder of Los Angeles County, was offered for dedication for public street purposes by said Tract, the dedication to be completed at such time as the City Council shall accept the same; and,

dedication to be completed at such time as the City Council shall accept the same; and, NOW THEREFORE BE IT RESOLVED, that the former action of the City Council in rejecting said offer of dedication is rescinded in part and that the City of Los Angeles hereby accepts as a public street the southerly 30.15 feet of said Lot 4, excepting the easterly 1 foot thereof, and also, excepting the southerly 1 foot of that portion lying between the westerly line of said easterly 1 foot and the easterly line of the westerly 69 feet of said Lot 4, to be known as Gilmore Street; Adopted by the Council of the City of Los Angeles, Feb. 11, 1953. Copied April 8, 1953.

246 Recorded in Book 41153 Page 224, O.R., March 9, 1953; #1104 Grantor: General Title Clearing Company, a corp. and Sunset Business Properties, Inc., a corp. Grantee: <u>City of Los Angeles</u> Nature of Conveyance: Permanent Easement Date of Conveyance: December 16, 1952 Granted for: <u>Public Walk Purposes</u> Description: All that portion of Lot H. Tract Number 22, as per map recorded in Book 13, Pages 54 and 55 of Maps, in the office of the County Recorder of Los Angeles County, lying northwesterly of the northwesterly line of Cato Street, 30 feet wide. Except any portion thereof lying within the lines of any public street. Accepted by City of Los Angeles, January 21, 1953 Copied April 8, 1953 Recorded in Book 41153 Page 212, O.R., March 9, 1953; #1105 Grantor: Jessie Beck, a widow City of Los Angeles Grantee: Nature of Conveyance: Quitclaim Deed Date of Conveyance: December 30, 1952 Granted for: All that portion of Lot H, Tract Number 22, as per map recorded in Book 13, Pages 54 and 55 of Maps, in the office of the County Recorder of Los Angeles Description: 538 County, lying northwesterly of the northwesterly line of Cato Street, 30 feet wide. Except any portion thereof lying within the lines of any public street. Accepted by City of Los Angeles, January 21, 1953 Copied April 8, 1953 Recorded in Book 41176 Page 107, O. R., March 10, 1953; Entered in Judgment Book 2512 Page 346, March 5, 1953 THE CITY OF LOS ANGELES, #3973 a municipal corporation, NO. 603,262 Plaintiff, **V**8 FINAL ORDER OF CONDEMNATION PIETRO CAVALLARO, et\_al., Defendants,) NOW, THEREFORE, IT IS HEREBY ORDERED, ADJUDGED AND DECREED that the easement required for the widening and laying out of Avenue Twenty adjacent to the southwesterly side thereof from Mozart Street to approximately 92 feet northwesterly thereof, in The City of Los Angeles, County of Los Angeles, State of California, as set forth in Paragraph IV of the complaint, in and upon Parcel 1-A, together with the right to improve, construct and maintain Avenue Twenty and Avenue Twenty as proposed to be widened and laid out adjacent to the southwesterly side thereof/Mozart Street to approximately 92 feet northwesterly thereof, as set forth in Paragraphs V and VI of the complaint on file herein, contiguous to and abutting on Parcel 1-B, be and the same are hereby condemned to the use of the plaintiff, The City of Los Angeles, a municipal corporation, and to the use of the public for public street purposes of The City of Los Angeles. That Parcel 1-A hereinbefore referred to is described as follows, to wit: PARCEL 1-A: All of that portion of Lot 20, Block 7, Chavez Tract, as per map recorded in Book 5, Page 289, of Miscellaneous Records, in the office of the County Recorder of Los Angeles County, lying

easterly of the following described line: Beginning at a point in the southwesterly line of Avenue Twenty, 60 feet wide, shown as Walnut St. on map of said Chavez Tract, distant northwesterly on said southwesterly line 92 feet from the northwesterly line of Mozart Street, variable width; thence southerly, in a direct line, to a point in said northwesterly line of Mozart Street distant southwesterly thereon 54.10 feet from said southwesterly line of Avenue Twenty.

That Parcel 1-B hereinbefore referred to is described as

follows, to wit: <u>PARCEL 1-B</u>: Lot 20, Block 7, Chavez Tract, as per map recorded in Book 5, Page 289, of Miscellaneous Records, in the office of the County Recorder of Los Angeles County.

Except the southwesterly 73 feet.

Also,

630

594

Except that portion described in Parcel 1-A hereof. Dated this 3rd day of March, 1953.

Copied April 9, 1953

## Barnes

Presiding Judge of the Superior Court

Recorded in Book 41190 Page 446, O. R., March 12, 1953; Grantor: Sam Houston Allen and Ferne Allen, h/w #2511 Grantee: <u>City of Los Angeles</u> Nature of Conveyance: Permanent Easement Date of Conveyance: January 28, 1953 Granted for: Public Street Purposes The southerly 30 feet of the westerly 109 feet of the easterly 666 feet of Lot 71, Tract No. 1081, as per map recorded in Book 17, Pages 130 and 131 of Maps, in the office of the County Recorder of Los Angeles Description: County.

Accepted by City of Los Angeles, March 12, 1953 Copied April 13, 1953

Recorded in Book 41195 Page 382, O. R., March 12, 1953, #2512 Edward H. Zender, a widower Grantor: City of Los Angeles Grantee: Juicolaim Deeu Nature of Conveyance: Juitclaim Deeu Date of Conveyance: January 24, 1953 Grantee: Date of Description: The southerly 10 feet of the westerly 629 feet of Lot 71, Tract No. 1081, as per map recorded in Book 17, Pages 130 and 131 of Maps, in the office of the County Recorder of Los Angeles County. Accepted by City of Los Angeles, March 12, 1953

Copied April 13, 1953

Recorded in Book 41195, Page 402, O. R., March 12, 1953; #2517 Grantor: Henry P. Campos and Catalina A. Campos, aka Catalina Acuña Campos, h/w, Robert Gonzales, a single man.

Grantee: <u>City of Los Angeles</u> Nature of Conveyance: Permanent Easement Date of Conveyance: November 10, 1952 Granted for: <u>Public Street Purposes</u> All that portion of the southwesterly half of Description: Sepulveda St., 60 feet wide, shown on map of the Porter Land & Water Co's. Resurvey of The Town of Man Fernando, recorded in Book 34, Pages 65 and 66 of

Miscellaneous Records, in the office of the County Recorder of Los Angeles County, and vacated by order of the Board of Supervisors of said County dated August 14, 1911 and filed in Road Book 13, Page 33 in the office of said Board, lying northeasterly of and contiguous to Lots 1, 2, 12 and 13, Block 124 of said Porter Land & Water Co<sup>\*</sup>s. Resurvey of The Town of San Fernando.

Also,

All that portion of the southwesterly half of the common intersection of said Sepulveda St. and Carlisle St. as shown on said map of the Porter Land & Water Co's. Resurvey of The Town of San Fernando and vacated by said order of the Board of Supervisors of said County, lying northwesterly of the northwesterly line of Tract No. 4025 as per map recorded in Book 43 Pages 97 and 98 of Maps, in the office of said County Recorder.

The Granters herein convey only that portion of the above described property in which they own an interest. Accepted by City of Los Angeles, March 12, 1953 Copied April 13, 1953

Recorded in Book 41195 Page 412, O. R., March 12, 1953; #2518 Grantor: Gordon P. Saunders and May Elizabeth Saunders, h/w, and Frank B. O'Brien and Viola V. O'Brien, h/w Grantee: <u>City of Los Angeles</u> Nature of Conveyance: Permanent Easement

Date of Conveyance: February 10, 1953 Granted for: Description:

Public Street Purposes The easterly 30 feet of that portion of Lot 2, Tract No. 1336, as per map recorded in Book 18, Pages 146 and 147 of Maps, in the office of the County Recorder of Los Angeles County, shown as Parcel 12 of Licensed Surveyor's Map filed in Book 15, Page 2 of Record of

15

Surveys, in the office of said County Recorder. "By the execution of the within deed the grantor herein consents to the establishment of a public street easement over the North 15 feet, the East 30 feet and the South 30 feet of the North half of the East half of Lot 2 of said Tract No. 1336 and hereby subordinates to said public street easement any private rights of ingress, egress and/or public utilities that grantor may own or enjoy therein. Accepted by City of Los Angeles, March 12, 1953 Copied April 13, 1953

Recorded in Book 41195 Page 426, O. R., March 12, 1953; 2519 Grantor: Jack Baptiste and JErry Baptiste, h/w, Ralph T. Viot and Stella Mae Viot, h/w

City of Los Angeles Grantee: Nature of Conveyance: Permanent Easement

Date of Conveyance: February 3, 1953

Granted for:

Public Street Purposes The easterly 30 feet of the northerly 50 feet of that portion of Lot 2, Tract No. 1336, as per map recorded in Book 18, Pages 146 and 147 of Maps, in the office of Description:

the County Recorder of Los Angeles County, shown as Parcel 13 on Licensed Surveyor's Map filed in Book 15, Page 2 of Record of Surveys, in the office of said County Recorder. "By the execution of the within deed the grantor herein consents to the establishment of a public street easement over the North 15 feet, the East 30 feet and the South 30 feet of the North half of the East half of Lot 2 of said Tract No. 1336 and hereby subordinates to said public street easement any private rights of ingress, egress and/or public utilities that granter may own or enjoy therein." Accepted by City of Los Angeles, March 12, 1953 Copied April 13, 1953

Recorded in Book 41195 Page 430, 0. R., March 12, 1953; #2520 Grantor: Charles W. Gale and Edith May Gale, h/w City of Los Angeles Conveyance: Permanent Easement Grantee:

Nature of Conveyance:

Date of Conveyance: January 21, 1953 Granted for:

Description:

68

Public Street Purposes The easterly 30 feet of that portion of Lot 2, Tract No. 1336, as per map recorded in Book 18, Pages 146 and 147 of Maps, in the office of the County Recorder of Los Angeles County, shown as Parcel 25 on Licensed Surveyor's Map filed in Book 15, Page 2 of Record of

Surveys, in the office of said County Recorder. "By the execution of the within deed, the grantor herein consents to the establishment of a public street easement over the North 15 feet, the East 30 feet and the South 30 feet of the North half of the East half of Lot 2 of said Tract No. 1336 and hereby subordinates to said public street easement any private rights of

ingress, egress and/or public utilities that grantor may own or enjoy therein."

Accepted by City of Los Angeles, March 12, 1953 Gopied April 13, 1953

Recorded in Book 41207 Page 36, 0.R., March 13, 1953;#2611 James Dale Dilworth and Beatrice Dilworth, h/w, and Grantor: Albert E. Eicke and Esther E. Eicke, h/w

Grantee: <u>City of Los Angeles</u> Nature of Conveyance: Permanent Easement Date of Conveyance: January 15, 1953 Granted for: Description:

Public Street Purposes The southwesterly 30 feet of Lot 27, Block 11, Los Angeles Land and Water Co's Subsivision of a part of Maclay Rancho, as per map recorded in Book 3, Pages 17 and 18 of Maps, in the office of the County Recorder of Los Angeles County.

Also, all that portion of said Lot 27, bounded and described, as follows:

Beginning at the intersection of the southeasterly line of Beginning at the intersection of the southeasterly line of said Lot 27, with the northeasterly line of said southwesterly 30 feet of Lot 27; thence northwesterly along said northeasterly line, 25.01 feet to a point of tangency in a curve concave to the North, having a radius of 15 feet and being tangent at its point of ending to the northwesterly line of the southeasterly 10 feet of said Lot 27; thence easterly along said curve to said point of ending an arc distance of 23.57 feet; thence southeasterly at right angles to said northwesterly line 10 feet to said southeasterly line; thence southwesterly along said southeasterly line 15.01 feet to the point of beginning.

By the execution of the within deed the grantor herein grants the above easement only insofar as grantor's fee title is included in said easement, it being understood however, that the granter consents to the establishment of the easement as it is above described in its entirety and hereby subordinates to said easement any private rights of ingress, egress and/or public utilities that grantor may own or enjoy therein. Accepted by City of Los Angeles, March 13, 1953 Copied April 14, 1953

Recorded in Book 41207 Page 369; O.R., March 13, 1953; #2612 Grantor: Ralph W. Sands and Florence Irene Sands, h/w Grante: <u>City of Los Angeles</u> Nature of Conveyance: Permanent Easement Date of Conveyance: February 13, 1953 Granted for: <u>Public Street Purposes</u> Description: The northeasterly 30 feet of Lot 26, Block 11, Los Angeles Land and Water Co's Subdivision of a part of Maclay Rancho, as per map recorded in Book 3, Pages 17 and 18 of Maps, in the office of the County Recorder of Los Angeles County, and the northeasterly 30 feet of that portion of Lot 12 in said Block 11, conveyed to Hattie Sands by deed recorded in Book 9132, Page 28 of Official Records, in the office of said County Recorder; also all that portion of said Lot 26, bounded and described as follows: Beginning at the intersection of the southeasterly 100 said Lot 26, with the southwesterly line of the northeasterly line 24,99 feet to a point of tangency in a curve concave to the West, having a radius of 15 feet and being tangent at its point of ending an arc distance of 23.55 feet; thence southeasterly 10 feet of said Lot 26; thence southerly along said southeasterly line; thence northwesterly line 10 feet to said southeasterly line; thence northwesterly along said southeasterly line; thence northwesterly line 10 feet to said southeasterly line; thence northwesterly along said southeasterly line; thence northeasterly along said southeasterly line 14.99 feet to the point of beginning. By the execution of the within deed the grantor herein grants the above easement only insofar as grantor's fee title is included in said easement, it being understood however, that the grantor consents to the establishment of the easement as it is above de- scribed in its entirety andhereby subordinates to said easement any private rights of ingress, egress and/or public utilities that grantor may own or enjoy therein. Accepted by City of Los Angeles, March 13, 1953 Copied April 14, 1953	
Recorded in Book 41205 Page 222, O.R., March 13, 1953; #2613 Grantor: Coleman B. House, a married man, who acquired title as a single man, and Lou Cinda House; h/w Grantee; <u>City of Los Angeles</u> Nature of Conveyance: Permanent Easement Date of Conveyance: January 30, 1953	
Granted for: <u>Public Street Purposes</u> Description: The northeasterly 30 feet of Lot 26, Block 11, Los Angeles Land and Water Co's Subdivision of a part of Maclay Rancho, as per map recorded in Book 3, Pages 17 and 18 of Maps, in the office of the County Re-	
corder of Los Angéles County, and the northeasterly 30 feet of that portion of Lot 12 in said Block 11, conveyed to Hattie Sands by deed recorded in Book 9132, Page 28 of Official Records, in the Office of said County Recorder; also all that portion of said Lot 26, bounded and described as follows:	
Beginning at the intersection of the southeasterly line of said Lot 26, with the southwesterly line of the northeasterly 30 feet of said Lot 26; thence northwesterly along said southwesterly line 24.99 feet to a point of tangency in a curve concave to the West, having a radius of 15 feet and being tangent at its point of ending to the northwesterly line of the southeasterly 10 feet of said Lot 26; thence southerly along said curve to said point of ending an arc distance of 23.55 feet; thence southeasterly at	

( Sarety)

1RR M7 0 88/4

HRR

<u>681</u> 4

(A)

RN

right angles to said northwesterly line 10 feet to said southeasterly line; thence northeasterly along said southeasterly line 14.99 feet to the point of beginning. By the execution of the within deed the grantor consents to the establishment of the easement as it is above described

in its entirety and hereby subordinates to said easement any private rights of ingress, egress and/or public utilities that grantor may own or enjoy therein. Accepted by City of Los Angeles, March 13, 1953 Copied April 14, 1953

68

্

(....

Recorded in Book 41205 Page 114, O.R., March 13, 1953; #2614 Grantor: Charles A. Carroll and Margaret J. Carroll, h/w Grantee: <u>City of Los Angeles</u> Nature of Conveyance: Permanent Easement Date of Conveyance: January 30, 1953 Granted for: <u>Public Street Purposes</u>

The northeasterly 30 feet of Lot 26, Block 11, Los Description:

Angeles Land and Water Co's Subdivision of a part

Angeles Land and Water Co's Subdivision of a part of Maclay Rancho, as per map recorded in Book 3, Pages 17 and 18 of Maps, in the office of the County Recorder of Los Angeles County, and the northeasterly 30 feet of that portion of Lot 12 in said Block 11, conveyed to Hattie Sands by deed recorded in Book 9132, Page 28 of Official Records, in the Office of said County Recorder; also all that portion of said Lot 26, bounded and described as follows: Beginning at the intersection of the southeasterly line of said Lot 26, with the southwesterly line of the northeasterly 30

Beginning at the intersection of the southeasterly line of said Lot 26, with the southwesterly line of the northeasterly 30 feet of said Lot 26; thence northwesterly along said southwesterly line 24.99 feet to a point of tangency in a curve concave to the West, having a radius of 15 feet and being tangent at its point of ending to the northwesterly line of the southeasterly 10 feet of said Lot 26; thence southerly along said curve to said point of ending, an arc distance of 23.55 feet; thence southeasterly at right angles to said northwesterly line 10 feet to said south-easterly line: thence northeasterly along said southeasterly line easterly line; thence northeasterly along said southeasterly line 14.99 feet to the point of beginning. By the execution of the within deed the grantor herein grants

the above easement only in sofar as grantor's fee title is included in said easement, it being understood however, the grantor consents to the establishment of the easement as it is above de-scribed in its entirety and hereby subordinates to said easement any private rights of ingress, egress and/or public utilities that grantor may own or enjoy therein. Accepted by City of Los Angeles, March 13, 1953 Copied April 14, 1953

Recorded in Book 41221 Page 298, O. R., March 16, 1953; Entered in Judgment Book 2514 Page 223, March 10, 1953 #3787 THE CITY OF LOS ANGELES,

No. 586,989

THE ROMAN CATHOLIC ARCHBISHOP ) FINAL ORDER OF CONDEMNATION OF LOS ANGELES, et al., Defendants,

Plaintiff,

NOW, THEREFORE, IT IS HEREBY ORDERED, ADJUDGED AND DEGREED that the real property set forth and described in Paragraph VII of the complaint on file herein and hereinafter described, be and the same is hereby, condemned in fee to the use of the plaintiff, The City of Los Angeles, a municipal corporation, and to the use

That the real property condemned herein in fee for the afore-said use is located in The City of Los Angeles, County of Los Angeles, State of California, and is more particularly described as follows, to wit: Lots 11 and 12, Block 3, Yorba & Paige Tract, as per map recorded in Book 24, Page 56 of Miscellaneous Records, in the office of the County Recorder of Los Angeles County. Dated: March 6th, 1953. Barnes Copied April 15, 1953 Judge of the Superior Court Recorded in Book 41234 Page 50, O.R., March 17, 1953; #3516 Grantor: Maxwell Price and Flora R. Price, h/w Grantee: <u>City of Los Angeles</u> Nature of Conveyance: Permanent Easement Date of Conveyance: January 16, 1953 Granted for: <u>Public Street Purposes</u> Description: The westerly 20 feet of Lot 24, Tract No. 482, as per map recorded in Book 15, Pages 86 and 87 of Maps, in the office of the County Recorder of Los Angeles County; Also, All that portion of said Lot 24 bounded and described as follows: Beginning at the intersection of the northerly line of said lot with the easterly line of the westerly 20 feet of said lot; lot with the easterly line of the westerly 20 feet of said lot; thence southerly along said easterly line to a point of tangency in a curve concave to the southeast, having a radius of 20 feet and being tangent at its point of ending to the southerly line of the northerly 10 feet of said lot; thence northeasterly along said curve an arc distance of 34.26 feet to said point of ending in said southerly line; thence northerly, at right angles to said southerly line\_10 feet to said northerly line; thence westerly a long said northerly line to the point of beginning. Accepted by City of Los Angeles, February 9, 1953 Copied April 17, 1953 Recorded in Book 41234 Page 54, O.R., March 17, 1953; #3517 Grantor: Fred Jacobsen and Elizabeth Jacobsen, his wife, as joint tenants as to an undivided 2/3rd interest and Alfred W. Keat and Clara P. Keat, his wife, as joint tenants as to undivided 1/3rd interest. Grantee: <u>City of Los Angeles</u> Nature jof Conveyance: Permapent Facement Nature jof Conveyance: Permanent Easement F.M. 20075-1 Date of Conveyance: January 29, 1953 Granted for: <u>Public Street Purposes</u> Description: The westerly 20 feet of Lot 49, Tract No. 482, as per map recorded in Book 15, Pages 86 and 87 of Maps, in the office of the County Recorder of Los Angeles County; Also, All those portions of said Lot 49 bounded and described as follows: Beginning at the intersection of the northerly line of said lot with the easterly line of the westerly 20 feet of said lot; thence southerly along said easterly line to a point of tangency E-122

of the public and dedicated to such public use for public playground

ms

LIPIC

5/12/2/9/5

227

and recreation purposes of said City, located southerly of and adjacent to Mercury Avenue and extending from Galena Street to a line approximately 150 feet southeasterly measured at right angles

from the southeasterly line thereof.

in a curve concave to the southeast, having a radius of 20 feet and being tangent at its point of ending to the southerly line of the northerly 10 feet of said lot; thence northeasterly a along said curve an arc distance of 34.27 feet to said point of ending in said southerly line; thence northerly, at right angles to said southerly line, 10 feet to said northerly line; thence westerly along said northerly line to the point of beginning; Also.

Beginning at the intersection of the southerly line of said lot with the easterly line of the westerly 20 feet of said lot; thence northerly along said easterly line to a point of tangency in a curve concave to the northeast having a radius of 20 feet and being tangent at its point of ending, to the northerly line of the southerly 30 feet of said lot; thence southeasterly along said curve an arc distance of 28.57 feet to said point of ending in said northerly line; thence southerly, at right angles to said northerly line, 30 feet to said southerly line; thence westerly along said southerly line to the point of beginning. Accepted by City of Los Angeles, March 17, 1953 Copied April 16, 1953

Recorded in Book 41234 Page 58, O.R., March 17, 1953; #3518 Grantor: Catterino Basso and Mary Basso, h/w Grantee: <u>City of Los Angeles</u> Nature of Conveyance: Permanent Easement Date of Conveyance: January 7, 1953 Granted for: <u>Public Street Purposes</u> Description: All that portion of that certain parcel of land in Lot 9, Block 29, Los Angeles Land and Water Co's Subdivision of a part of Maclay Rancho, as per map recorded in Book 3, Pages 17 and 18 of Maps, in the office of the County Recorder of Los Angeles County, described in deed to Mary Basso, recorded in Book 11396, Page 275 of Official Records, in the office of said County Recorder, included in a strip of land 100 feet wide, lying 50 feet on each side of the northeasterly prolongation of the center line of that portion of Sunland Boulevard shown as Tomah Avenue, 80 feet wide, on map of Tract No. 6929, recorded in Book 74, Pages 51 and 52 of Maps, in the office of said County Recorder; Except that portion within the lines of Sunland Boulevard as described in deed to The City of Los Angeles, recorded in Boulevard

HKX

581 F

681 HRX Except that portion within the lines of Sunland Boulevard as described in deed to The City of Los Angeles, recorded in Book 2926, Page 21 of Official Records, in the office of said County Recorder. Accepted by City of Los Angeles, March 17, 1953 Copied April 17, 1953

Copied April 17, 1953

Recorded in Book 41234 Page 66, O.R., March 17, 1953; #3519 Grantor: S. Larsen, a single man Grantee: <u>City of Los Angeles</u> Nature of Conveyance: Permanent Easement Date of Conveyance: January 24, 1953 Granted for: <u>Public Street Purposes</u> Description: The southeasterly 10 feet of Lot 20, Block 2, Tract No. 6929, as per map recorded in Book 74, Pages 51 and 52 of Maps, in the office of the County Recorder of Los Angeles County. Accepted by City of Los Angeles, March 17, 1953 Copied April 17, 1953

254 Recorded in Book 41234 Page 139, O.R., March 17, 1953; #3520 Grantor: Arthur J. King and Lettie L. King, his wife. City of Los Angeles Grantee: Nature of Conveyance: Permanent Easement Date of Conveyance: February 3, 1953 Granted for: <u>Public Street Purposes</u> Description: The southeasterly 10 feet of Lot 15, Block 2, Tract No. 6929, as per map recorded in Book 74, Pages 51 and 52 of Maps, in the office of the County Recorder of Los Angeles County. Accepted by City of Los Angeles, March 17, 1953 Copied April 17, 1953 Recorded in Book 41234 Page 205, O.R. March 17, 1953; #3521 Grantor: Zan W. Gorden and Samma M. Gorden, his wife, Grantee: <u>City of Los Angeles</u> Nature of Conveyance: Permanent Easement 681 T HIRR Date of Conveyance: January 21, 1953 Granted for: <u>Public Street Purposes</u> The southeasterly 10 feet of Lot 13, Block 2, Tract No. 6929, as per map recorded in Book 74, Pages 51 and 52 of Maps, in the office of the County Recorder of Los Angeles County. Description: Accepted by City of Los Angeles, March 17, 1953 Copied April 16, 1953 Recorded in Book 41234 Page 209, O.R., March 17, 1953; #3522 Grantor: Fred Jacobsen and Elizabeth Jacobsen, h/w Grantee: <u>City of Los Angeles</u> Nature of Conveyance: Permanent Easement Date of Conveyance: January 29, 1953 Granted for: <u>Public Street Purposes</u> The southeasterly 10 feet of Lots 9, 10, 11 and 12, Block 2, Tract No. 6929, as per map recorded in Book 74, Pages 51 and 52 of Maps, in the office of the County Recorder of Los Angeles County. Description: <u>681</u> 1 1 1 1 1 1 1 8 1 Also, All that portion of said Lot 9, bounded and described as follows: Beginning at the intersection of the southwesterly line of said lot with the northwesterly line of the southeasterly 10 feet of said lot; thence northwesterly along said southwesterly line 12 feet; thence easterly in a direct line 16.97 feet to a point in said northwesterly line, distant northeasterly thereon 12 feet from the point of beginning; thence southwesterly along said north-westerly line to the point of beginning. Accepted by City of Los Angeles, March 17, 1953 Copied April 17, 1953

Recorded in Book 41234 Page 265, O.R., March 17, 1953; #3523 Grantor: Fred Jacobsen and Elizabeth Jacobsen, h/w City of Los Angeles Grantee: Nature of Conveyance: Permanent Easement Date of Conveyance: January 29, 1953 Granted for: <u>Public Street Purposes</u> Description: The northwesterly 10 feet of Lot 3, Block 4, Tract No. 6929, as per map recorded in Book 74, Pages 51 52 of Maps, in the office of the County Recorder of Los Angeles County. Accepted by City of Los Angeles, March 17, 1953 Copied April 16, 1953 Recorded in Book 41234 Page 271, O.R., March 17, 1953; #3524 Grantor: Fred Jacobsen and Elizabeth Jacobsen, h/w City of Los Angeles Grantee: Nature of Conveyance: Permanent Easement Date of Conveyance: January 29, 1953 Granted for: <u>Public Street Purposes</u> Description: The northwesterly 10 feet of Lots 7 and 8, Block 4, Tract No. 6929, as per map recorded in Book 74, Pages 51 and 52 of Maps, in the office of the County Recorder of Los Angeles County. Accepted by City of Los Angeles, March 17, 1953 Copied April 16, 1953 Recorded in Book 41234 Page 277, O.R., March 17, 1953; #3525 Grantor: Roy Erickson and Louise Erickson, his wife Grantee: <u>City of Los Angeles</u> Nature of Conveyance: Permanent Easement Date of Conveyance: January 12, 1953 Granted for: <u>Public</u> Street Purposes Description: The northwesterly 10 feet of Lots 11 and 12, Block 4, Tract No. 6929, as per map recorded in Book 74, Pages 51 and 52 of Maps, in the office of the County Recorder of Los Angeles County; Also All that portion of said Lot 12 bounded and described as follows: Beginning at the intersection of the northerly line of said Lot with the southeasterly line of the northwesterly 10 feet of said lot; thence easterly line of the northwesterly 10 feet; thence southwesterly, in a direct line 21.19 feet to a point in said southeasterly line, distant southwesterly thereon 12 feet from the point of beginning; thence northeasterly along said southeasterly line 12 feet to the point of beginning. Accepted by City of Los Angeles, March 17, 1953 Copied April 16, 1953

19 (Je)

\$ \$

Sect (

255

256 Recorded in Book 41233 Page 358, O.R., March 17, 1953; #3526 Grantor: Merle J. Kucera and Yolande A. Kucera, h/w Grantee: <u>City of Los Angeles</u> Nature of Conveyance: Permanent Easement Nature of Conveyance: Permanent Easement Date of Conveyance: Janurary 14, 1953 Granted for: <u>Public Street Purposes</u> Description: The northwesterly 10 feet of Lot 6, Block 3, Tract No. 6929, as per map recorded in Book 74, Pages 51 and 52 of Maps, in the office of the County Recorder of Los Angeles County. Accepted by City of Los Angeles, March 17, 1953 Copied April 17, 1953 1/ Recorded in Book 41233 Page 363, O.R., March 17, 1953; #3527 Grantor: Joseph L. Cousins and Majorie G. Cousins, his wife, also known as Marjorie G. Cousins Grantee: <u>City of Los Angeles</u> Nature of Conveyance: Permanent Easement Nature of Conveyance: Permanent Easement Date of Conveyance: January 9, 1953 Granted for: <u>Public Street Purposes</u> Description: The northwesterly 10 feet of Lot 8, Block 3, Tract No. 6929, as per map recorded in Book 74, Pages 51 and 52 of Maps, in the office of the County Recorder of Los Angeles County. Accepted by City of Los Angeles, March 17, 1953 Copied April 17, 1953 180 Recorded in Book 41243 Fage 293, O.R., March 18, 1953; #2529 Grantor: George Knight and Ella Knight, h/w Grantee: <u>City of Ios Angeles</u> Nature of Conveyance: Permanent Easement Date of Conveyance: August 18, 1952 Granted for: <u>Public Street Purposes</u> C.S. 7155 Granted for: <u>Public Street Purposes</u> Description: All that portion of Section 19, Township 1 South, Range 12 West, S.B.M., included in a strip of land, 12 feet wide, lying northerly of and contiguous to the northerly line of the land described in deed for public street purposes to the City of Los Angeles, recorded in Book-9268, Page 236 of Official Records, in the office of the County Recorder of Los Angeles County, said strip of land extending from the westerly line of Tract No. 6837, as per map re-corded in Book 76, Pages 32 and 33 of Maps, in the office of said County Recorder, to the easterly line of Tract No. 12323, as per map recorded in Book 231, Pages 31 to 34 of said Maps. Accepted by City of Los Angeles, March 18, 1953 Copied April 20, 1953 Recorded in Book 41245 Page 288, O.R., March 18, 1953;;#3430 Entered in Judgment Book 2517, Page 1, March 12, 1953 THE CITY OF LOS ANGELES, a municipal corporation, No. 599,433 Platted on C.F. 1388-2. Plaintiff, FINAL ORDER OF CONDEMNATION PAUL W. PENCE, et al., Defendants.)AS TO PARCELS 6-A AND 6-B NOW, THEREFORE, IT IS HEREBY CRDERED, ADJUDGED AND DECREED: that the easement for public street purposes required for the widen-E-122

ing and laying out of Franklin Avenue adjacent to the northerly side thereof between Franklin Circle and Cahuenga Boulevard as set forth in Faragraph VII of the complaint, in and upon Parcel set forth in Faragraph VII of the complaint, in and upon Parcel 6-A, together with the right to improve, construct, and maintain Franklin Avenue as proposed to be widened and laid out adjacent to the northerly side thereof between Franklin Circle and Cahuenga Boulevard, as set forth in Paragraphs VIII and IX of the complaint on file herein, contiguous to Parcel 6--B, be and the same is hereby condemned to the use of the plaintiff, The City of Los Angeles, a municipal corporation, and to the use of the public for public street purposes of The City of Los Angeles. That the real property in and upon which the easement for public street purposes is hereby condemned is located in the City

public street purposes is hereby condemned is located in the City

public street purposes is hereby condemned is located in the ci-of Los Angeles, County of Los Angeles, State of California, and is more particularly described as follows, to wit: <u>PARCEL 6-A</u> That portion of Lot 33, Hollywood Park Place, as per map recorded in Book 7, Pages 62 and 63 of Maps, in the office of the County Recorder of Los Angeles County, described as follows:

Beginning at the intersection of the easterly line of said Lot 33 with a line parallel with and distant 20 feet northerly measured at right angles from the southerly line of said Lot 33; thence westerly along said parallel line to a point distant on said parallel line 5 feet easterly from the northeasterly line of said parallel line 5 feet easterly from the northeasterly line of Cahuenga Boulevard as established by final judgment had in Case No. 202,550 of the Superior Court of the State of California, in and for the County of Los Angeles; thence northwesterly in a direct line to a point in said northeasterly line of Cahuenga Boulevard distant along said northeasterly line 5 feet north-westerly from the westerly prolongation of said parallel line; thence southeasterly along said northeasterly line of Cahuenga Boulevard to the southerly line of said Lot 33; thence easterly along said southerly line to the easterly line of said Lot 33; along said southerly line to the easterly line of said Lot 33; thence northerly along said easterly line to the point of beginning.

That the right and easement condemned herein is as follows: The right to improve, construct, and maintain the portions of the public street referred to in Paragraph VIII of the complaint on file herein, in accordance with, to the grades, in the manner, and within the limits shown on Special Plan and Profile numbered P-13865 on file in the office of the City Engineer of The City of Los Angeles, contiguous to certain real property, which said property is located in the City of Los Angeles, County County

of Los Angeles, State of California, and is designated as Parcel 6-B, and is more particularly described as follows, to wit: <u>PARCEL 6-B</u> Lot 33 and the easterly 66.41 feet of Lots 31 and 32, Hollywood Park Place, as per map recorded in Book 7, Pages 62 and 63 of Maps, in the office of the County Recorder of Los Angeles County.

Except that portion of said Lot 33 described in Parcel 6-A hereof. Also,

Except any portion of said Lot 33 lying within the lines of any public street.

This 10th day of March, 1953. DATED:

Copied April 20, 1953

9.00

Barnes PRESIDING JUDGE OF THE SUPERION/ COURT

Recorded in Book 41269 Page 183, O.R., March 20, 1953; #3337 Grantor: Miles E. Davis and Ella M. Davis, h/w Grantee: <u>City</u> of Los <u>Angeles</u> Nature of Conveyance: Permanent Easement Date of Conveyance: February 24, 1953 Granted for: <u>Public Street purposes</u> Public Street purposes The easterly 30 feet of that portion of Lot 2, Tract No. 1336, as per map recorded in Book 18, Pages 146 and 147 of Maps, in the office of the County Recorder of Los Angeles County, shown as Parcel 24 on Licensed Surveyor's Map filed in Book 15, Page 2 of Record of Description: Surveys, in the office of said County Recorder. "By the exection of the within deed the grantor herein consents to the establishment of a public street easement over the North 15 feet, the East 30 feet and the South 30 feet of the North half of the East half of Lot 2 of said Tract No. 1336 and hereby subordinates to said public street easement any private rights of ingress, egress and/or public utilities that grantor may own or enjoy therein". Accepted by City of Los Angeles, March 20, 1953 Copied April 30, 1953 Recorded in Book 41269 Page 189, O.R., March 20, 1953: #3338 Grantor: James P. Bremner and Eleanor A. Bremner, his wife. City of Los Angeles Conveyance: Permanent Easement Grantee: Nature of Conveyance: Date of Conveyance; February 24, 1953 Granted for: <u>Public Street Purposes</u> Description: The easterly 30 feet of that portion of Lot 2, Tract No. 1336, as per map recorded in Book 18, Pages 146 and 147 of Maps, in the office of the County Recorder of Los Angeles County, shown as Parcel 2 on Licensed Surveyor's Map filed in Book 15, Page 1, of Record of Surveys, in the office of said County Recorder. "By the execution of the within deed, the grantors bergin consort t "By the execution of the within deed, the grantors herein consent to the establishment of a public street easement over the North 30 feet and the East 30 feet of the North 662.29 feet of the East half of the South half of Lot 2 of said Tract No. 1336, and hereby subordinate to said public street easement any private rights of ingress, egress and/or public utilities that grantors may own on enjoy therein. Accepted by City of Los Angeles, March 20, 1953 Copied April 30, 1953 Recorded in Book 41269 Page 203, O.R., March 20, 1953; #3340 Grantor: Cliff W. Lyons and Betty H. Lyons, h/w Grantor: Cliff W. Lyons and Detty R. Lyons, Hym Grantee: <u>City of Los Angeles</u> Nature of Conveyance: Permanent Easement Date of Conveyance: February 4, 1953 Granted for: <u>Public Street Purposes</u> Description: The southerly 30 feet of the easterly 109 feet of the westerly 520 feet of Lot 71, Tract No. 1081, as per map recorded in Book 17, Pages 130 and 131 of Maps, in the office of the County Recorder of Los Angeles County. County. Accepted by City of Los Angeles, March 20, 1953 Copied April 30, 1953

Recorded in Book 41269 Page 396, O.R., March 20, 1953; #3341 Grantor: Los Angeles City School District Grantee: <u>City of Los Angeles</u> Nature of Conveyance: Easement Nature of Conveyance: Easement Date of Conveyance: February 3, 1953 Granted for: <u>Public Street Purposes</u> Description: Lots 2 and 3 of Tract No. 11334, as per map recorded in Book 259, Pages 19 and 20 of Maps, in the office of the County Recorder of Los Angeles County. In the event grantee ceases to use said real property for the purposes described herein then all rights of grantee herein shall cease and the above-described property shall of grantee herein shall cease and the above-described property shall revert to grantor free and clear of the easement or estate hereby granted, and grantor may reenter and retake full possession of said premises; it being an essential part of the consideration here-of that use by grantee of said premises for the purpose described herein is a condition for the continuing of grantee's easement or estate hereunder. Accepted by City of Los Angeles, March 20, 1953 Copied April 30, 1953 Recorded in Book 41279 Page 150, O.R., March 23, 1953; #2995 Grantor: Herman P. Baca and Maurine C. Baca, h/w <u>City of Los Angeles</u> Conveyance: Permanent Easement Grantee: Grantee: 0405 Service: Permanent Easen Nature of Conveyance: January 11, 1953 Granted for: <u>Public Street Purposes</u> All that portion of the northeasterly 190.26 feet of the southwesterly 630.26 feet of the southeasterly 79 feet of the northwesterly 165 feet of Block 261, Description: The Maclay Rancho, as per map recorded in Book 37, Pages 5 to 16, inclusive, of Miscellaneous Records, in the office of the County Recorder of Los Angeles County, included in a strip of land, 60 feet wide, lying 30 feet on each side of the northwesterly prolongation of the center line of that portion of El Dorado Avenue, 60 feet wide, shown as Kalmia Street on map of Tract No. 10013, recorded in Book 140, Page 72 and 73 of Maps, in the office of said County Recorder. Accepted by City of Los Angeles, March 23, 1953 Copied May 4, 1953 Recorded in Book 41279 Page 49, 0.R., March 23, 1953; #2990 RESOLUTION WHEREAS, Lots 43, 44 and 45, Tract No. 18814, recorded in Book 462, Pages 39 and 40, of Maps, Records of Los Angeles County, were offered for dedication for public use for street purposes by said tract, the dedication to be compledted at such time as the Council shall accept the same for public street purposes; and NOW THEREFORE BE IT RESOLVED, that the former action of the City Council in refecting said offer to dedicate is hereby rescinded and that the City of Los Angeles hereby accepts said Lots 43, 44 and 45, Tract No. 18814, as public street, the southerly 30 feet of said Lot 43 to be known as Devonshire Street, said Lots 44 and 45 and the remainder of said Lot 43 to be known as Montgomery Avenue; and. and. Adopted by the Council of the City of Los Angeles, February 26, 1953. Copied May 4, 1953

1) A 68/2

164 764

E-122

259

# Recorded in Book 41279 Page 50, 0.R., March 23, 1953; #3000

# RESOLUTION

WHEREAS, Lots 63 and 64, Tract No. 16425, recorded in Book 378, Pages 31 and 32, of Maps, Records of Los Angeles County, were offered for dedication for public use for street purposes by said offered for dedication for public use for street purposes by said Tract, the dedication to be completed at such time as the Council shall accept the same for public street purposes; and NOW THEREFORE BE IT RESOLVED, that the former action of the City Council in rejecting aaid offer to dedicate is hereby rescinded and that the City of Los Angeles hereby accepts said Lot 63 and the westerly 245.06 feet of said Lot 64, Tract No. 16425, as public street, said Lot 63 and the westerly 27 feet of said Lot 64 to be known as Newcastle Avenue, the remainder to be known as Archwood Street, and Street, and Adopted by the Council of the City of Los Angeles, Feb. 25, 1953. Copied May 4, 1953

Recorded in Book 41279 Page 45, 0.R, March 23, 1953; #2998

## RESOLUTION

WHEREAS, Lots 41 and 42, Tract No. 14562, recorded in Book 423, Pages 8, 9, and 10, of Maps, Records of Los Angeles County, were offered for dedication for public use for street purposes by said Tract, the dedication for public use for screet purposes by said shall accept the same for public street purposes; and NOW THEREFORE BE IT RESOLVED, that the former action of the City Council in rejecting said offer to dedicate is hereby rescinded and that the City of Los Angeles hereby accepts said Lots 41 and 42, Tract No. 14562, as public street, to be known as Stone Canvon Avenue: and <u>Avenue</u>; and Adopted by the Council of the City of Los Angeles, Feb. 26, 1953 Copied May 4, 1953

Recorded in Book 41278 Page 356, 0.R., March 23, 1953; #3001

## RESOLUTION

WHEREAS, Lots 50, 51 and 52, Tract No. 16694, recorded in Book 396, Pages 2 and 3, and Lot 29, Tract No. 18053, recorded in Book 449, Pages 42 and 43, all of Maps, Records of Los Angeles County, were offered for dedication for public use for street purposes by said Tracts, the dedications to be completed at such time as the Council shall eccept the some for public street purposes and Tracts, the dedications to be completed at such time as the Council shall accept the same for public street purposes; and NOW THEREFORE BE IT RESOLVED, that the former actions of the City Council in rejecting said offers to dedicate are hereby rescinded and that the City of Los Angeles hereby accepts said Lots 50, 51 and 52, Tract No. 16694, and said Lot 29, Tract No. 18053, as public streets, said Lots 51 and 52, Tract No. 16694 to be known as 0 Melveny Street; the southeasterly 27 feet of said Lot 29, Tract No. 18053, to be known as Stenburst Street, and said Lot 50, Tract No. 16694, and the remainder of said Lot 29, Tract No. 18053, to be known as Amboy Avenue, and Amboy Avenue, and Adopted by the Council of the City of Los Angeles, Feb. 24, 1953 Copied May 4, 1953

260

Recorded in Book 41278 Page 360, O.R., March 23, 1953; #3002

### RESOLUTION

WHEREAS, Lot 53, Tract No. 16484, recorded in Book 410, Page 33 and 34, and Lots 8 and 9, Tract No. 16777, recorded in Book 418, Pages 4 and 5, all of Maps, Records of Los Angeles County, were offered for dedication for public use for street purposes by said Tracts, the dedications to be completed at such time as the Council shall accept the same for public street purposes of shall accept the same for public street purposes; and NOW THEREFORE BE IT RESOLVED, that the former actions of the City Council in rejecting said offers to dedicate are hereby rescinded and that the City of Los Angeles hereby accepts said Lot 53, Tract No. 16484 and said Lots 8 and 9, Tract No. 16777, to be known as <u>McCormick Street</u>, and Adopted by the Council of the City of Los Angeles, Feb. 24, 1953 Copied May 4, 1953

Recorded in Book 41278 Page 378, O.R., March 23, 1953; #3003

### **RESOLUTION**

RESOLUTION WHEREAS, Lots 23, 24 and 25, Tract No. 13743, recorded in Book 366, Pages 30 to 33, inclusive, of Maps, Records of Los Angeles County, were offered for dedication for public use for alley purposes by said Tract, the dedication to be completed at such time as the Council shall accept the same for public street purposes; and NOW THEREFORE BE IT RESOLVED, that the former action of the City Council in rejecting said offer to dedicate is hereby rescinded and that the City of Los Angeles hereby accepts said Lot 23, and 24 and 25, Tract No. 13743, as public alley, and Adopted by the Council of the City of Los Angeles, Feb. 26, 1953 Copied May 4, 1953 Copied May 4, 1953

Recorded in Book 41279 Page 445, O.R., March 23, 1953; #2996 Grantor: Maurine C. Baca and Herman P. Baca, h/w Betty J. Collins

U 14/16 283 7

Grantor: Maurine C. Baca and Herman P. Baca, h/w Betty J. Collin a single women Grantee: <u>City of Los Angeles</u> Nature of Conveyance: Perhanent Easement Date of Conveyance: January 17, 1953 Granted for: <u>Public Street Purposes</u> right of Wall Description: A permanent easement and <del>railway</del> for public street purposes, in over along, upon and across all that parcel of land situated and lying in the city of Los Angeles, County of Los Angeles, describes as follows: All thet portion of the porthwest  $\frac{1}{2}$  of the southeast 165 fee

All that portion of the northwest  $\frac{1}{2}$  of the southeast 165 feet of the northwest 330 feet of the northeast 330 feet of the 630.26 feet of Block 261, the Madlay Ranch, recorded in Book 37 Page 5 of Miscellaneous Records in the office of the County of Los Angeles, included in a strip of 161, 60 feet wide, lying 30 feet on each side of the northwesterly prolongation of the center line of that portion of El Dorado Avenue, 60 feet wide, shown as Kalmia Street on map of Tract No. 10013, as per map recorded in Book 140, Page 72 of maps in the office of said recorder. Conditions not conjed.

Conditions not copied. Accepted by the City of Los Angeles, March 23, 1953 Copied May 5, 1953

# Recorded in Book 41291 Page 87, 0.R., March 24, 1953; #2876

### RESOLUTION

WHEREAS, Lots 42, 43 and 44, Tract No. 14633, recorded in Book 423, Pages 37 and 38, of Maps, Records of Los Angeles County, were offered for dedication for public use for street purposes by said tract, the dedication to be completed at such time as the Council shall accept the same for public street purposes; and NOW THEREFORE BE IT RESOLVED, that the former action of the City Now THEREFORE BE IT RESOLVED, that the former action of the City Council in rejecting said offer to dedicate is hereby rescinded and that the City of Los Angeles hereby accepts said Lots 42, 43 and the southerly 10 feet of said Lot 44, Tract No. 14633, as public street, said Lot 42, Tract No. 14633 to be known as Osborne <u>Street</u>; said Lot 43 and the southerly 10 feet of said Lot 44, Tract No. 14633, to be known as <u>Sunburst Street</u>, and Adopted by the Council of the City of Los Angeles, Feb. 26, 1953 Conjed May 5, 1953 Copied May 5, 1953

591

676

1861

981

Recorded in Book 41291 Page 88, O.R., March 24, 1953; #2877

#### RESOLUTION

WHEREAS, Lot 20, Tract No. 14817, recorded in Book 340, Pages 46 and 47, and Lot 45, Tract No. 16289, recorded in Book 378, Pages 5 and 6, all of Maps, Records of Los Angeles County, State of California, were offered for dedication for public use for street purposes by said Tracts, the dedications to be completed at such time as the Council shall accept the same for public street purposes; and

and NOW THEREFORE BE IT RESOLVED, that the former actions of the City Council in rejecting said offers to dedicate are hereby rescinded and that the City of Los Angeles hereby accepts said Lot 45, Tract No. 16289, and the easterly 164.96 feet of said Lot 20, Tract No. 14817, as public street to be known as Sylvan Street: and Adopted by the Council of the City of Los Angeles, Feb. 26, 1953 Copied May 5, 1953

Recorded in Book 41317 Page 441, O.R., March 26, 1953; #3470 Grantor: Grace Breitenstein, a single woman Grantee: <u>City of Los Angeles</u> Nature of Conveyance: Permanent Easement Date of Conveyance: February 27, 1953 <u>Public Street Purposes</u> The southeasterly 10 feet of Lot 16, Block 2, Tract No. 6929, as per map recorded in Book 74, Pages 51 and 52 of Maps, in the office of the County Recorder of Los Angeles County. Granted for: Description: Accepted by City of Los Angeles, March 26, 1953 Copied May 7, 1953

Recorded in Book 41314 Page 378, 0.R., March 26, 1953; #4183

### RESOLUTION

WHEREAS, Lots 55 and 56, Tract No. 18545, recorded in Book 462, Pages 32 and 33, of Maps, Records of Los Angeles County, were

offered for dedication for public use for street purposes by said Tract, the dedication to be completed at such time as the Council shall accept the same for public street purposes; and NOW THEREFORE BE IT RESOLVED, that the former action of the City Council in rejecting said offer to dedicate is hereby rescinded and that the City of Los Angeles hereby accepts said Lots 55 and 56, Tract No. 18545, as public street, to be known as Jersey Street; and 56, and Adopted by the Council of the City of Los Angeles, Feb. 9, 1953. Copied May 7, 1953

Recorded in Book 41319 Page 138, O.R., March 26, 1953; #4184

981

1916

#### RESOLUTION

WHEREAS, Lot 30, Tract No. 15936, recorded in Book 376, Pages 18 and 19, of Maps, Records of Los Angeles County, was offered for dedication for public use for street purposes by said Tract, the dedication to be completed at such time as the Council shall accept the same for public street purposes; and NOW THEREFORE BE IT RESOLVED, that the former action of the City Council in rejecting said offer to dedicate is hereby rescinded

Council in rejecting said offer to dedicate is hereby rescinded and that the City of Los Angeles hereby accepts the westerly 165 feet of said Lot 30, Tract No. 15936, as public street, to be known as Blythe Street; and Adopted by the Council of the City of Los Angeles, Feb. 19, 1953. Copied May 7, 1953

Recorded in Book 41314 Page 384, O.R., March 26, 1953; #4185

#### RESOLUTION

WHEREAS, Lots 17 and 18, Tract No. 17618, recorded in Book 424, Pages 29 and 30, of Maps, Records of Los Angeles County, were offered for dedication for public use for street purposes by said Tract, the dedication for public use for street purposes by said Tract, the dedication to be completed at such time as the Council shall accept the same for public street purposes; and NOW THEREFORE BE IT RESOLVED, that the former action of the City Council in rejecting said offer to dedicate is hereby rescinded and that the City of Los Angeles hereby accepts said Lots 17 and 18, Tract No. 17618, as public street, to be known as Grewe Street, and

Adopted by the Council of the City of Los Angeles, Feb. 26, 1953 Copied May 7, 1953

Recorded in Book 41314 Page 388, O.R., March 26, 1953; #4186

### RESOLUTION

WHEREAS, Lots 32 and 33, Tract No. 14409, recorded in Book 416, Pages 43 and 44, of Maps, Records of Los Angeles County, were offered for dedication for public use for street purposes by said Tract, the dedication to be completed at such time as the Council shall accept the same for public street purposes;

NOW THEREFORE BE IT RESOLVED, that the former action of the City Council in rejecting said offer to dedicate is hereby rescinded and that the City of Los Angeles hereby accepts said Lots 32 and 33, Tract No. 14409, as public street, to be known as Wheatland Avenue; and Adopted by the Council of the City of Los Angeles, Feb. 26, 1953 Copied May 7, 1953

# Recorded in Book41330 Page 430, 0.R., March 27, 1953; #3674

## RESOLUTION

WHEREAS, Lots 102 and 103, Tract No. 14706, recorded in Book 379, Pages 3 and 4 of Maps, Records of Los Angeles County, were offered for dedication for public use for street purposes by said Tract, the dedication to be completed at such time as the Council shall accept the same for public street purposes:

dedication to be completed at such time as the Council shall accept the same for public street purposes: NOW THEREFORE BE IT RESOLVED, that the former action of the City Council in rejecting said offer to dedicate is hereby rescinded and that the City of Los Angeles hereby accepts said Lots 102 and 103, Tract No. 14706, as public street, to be known as Sunburst Street;

Street; Adopted by the Council of the City of Los Angeles, Feb. 10, 1953 Copied May 8, 1953

Recorded in Book 41330 Page 431, 0.R., March 27, 1953; #3675

### RESOLUTION

WHEREAS, Lot 8, Tract No. 16442, recorded in Book 415, Page 22 of Maps, Records of Los Angeles County, was offered for dedication for public use for street purposes by said Tract, the dedication to be completed at such time as the Council shall accept the same for public street purposes; and

for public street purposes; and NOW THEREFORE BE IT RESOLVED, that the former action of the City Council in rejecting said offer to dedicate is hereby rescinded and that the City of Los Angeles hereby accepts the easterly 269 feet of said Lot 8, Tract No. 16442, as public street, to be known as <u>Blythe Street</u>, and

Blythe Street, and Adopted by the Council of the City of Los Angeles, Feb. 16, 1953 Copied May 8, 1953

## Recorded in Book 41330 Page 308, 0.R., March 27, 1953; #3676

#### RESOLUTION

93)

77

WHEREAS, Lots 63, 64 and 65, Tract No. 17407, recorded in Book 433, Pages 7 and 8, and Lot 42, Tract No. 18012, recorded in Book 455, Pages 32 and 33, all of Maps, Records of Los Angeles County, State of California, were offered for dedication for public use for street purposes by said Tracts, the dedication to be completed at such time as the Council shall accept the same for public street purposes; and NOW THEREFORE BE IT RESOLVED, that the former actions of the City Council in rejecting said offers to dedicate are hereby rescinded and that the City of Los Angeles hereby accepts said Lots 63, 64 and 65, Tract No. 17407, and said Lot 42, Tract No. 18012, as public street, said Lot 42, Tract No. 18012, and the southerly 30 feet of said Lot 63, Tract No. 17407, to be known as Rayen <u>Street</u>, the remainder of said Lot 63 and the southerly 370 feet of said Lot 64, Tract No. 17407 to be known as Shoshone Avenue, and the remainder of said Lot 64 and Lot 65, Tract No. 17407 to <u>be known as Sumburst Street</u>; and Adopted by the Council of the City of Los Angeles, Feb. 16, 1953 Copied May 8, 1953

# Recorded in Book 41330 Page 309, 0.R. March 27, 1953; #3677

## RESOLUTION

WHEREAS, Lot 45, Tract No. 14193, recorded in Book 289, Pages 37 and 38, and Lot 26, Tract No. 17401, recorded in Book 432, Pages 27, 28 and 29, all of Maps, Records of Los Angeles County, State of California, were offered for dedication for public use for street purposes by said Tracts, the dedications to be completed at such time as the Council shall accept the same for public street

such time as the council purposes; and NOW THEREFORE BE IT RESOLVED, that the former actions of the City Council in rejecting said offers to dedicate is hereby rescinded and that the City of Los Angeles hereby accepts the westerly 330 feet of said Lot 45, Tract No. 14193, and the easterly 242 feet of said Lot 26, Tract No. 17401, as public street to be known as Sulver Street: and

Sylvan Street; and Adopted by the Council of the City of Los Angeles, Feb. 18, 1953 Copied May 8, 1953

# Recorded in Book 41330 Page 310, 0.R., March 27, 1953 #3678

679

111072

#### RESOLUTION

WHEREAS, Lots 41, 42 and 43, Tract No. 14729, recorded in Book 398, Page 9 to 12, inclusive, of Maps, Records of Los Angeles County, were offered for dedication for public use for street purposes by said Tract, the dedication to be completed at such time as the Council shall accept the same for public street purposes NOW THEREFORE BE IT RESOLVED, that the former action of the City Council in rejecting said offer to dedicate is hereby rescinded and that the City of Los Angeles hereby accepts said Lots 41, 42 and 43, Tract No. 14729, as public street, to be known as La Maida Street; and

<u>Street</u>; and Adopted by the Council of the City of Los Angeles, March 18, 1953 Copied May 8, 1953

Recorded in Book 41331 Page 108, O.R., March 27, 1953 #3494 COUNTY OF LOS ANGELES) SS STATE OF CALIFORNIA )

L. Lee Scott being duly sworn, deposes and says; That he is the surveyor under whose supervision, (in association with Mark A. Robin, desceased) were made the survey and map of Tract No. 14944 as recorded May 16, 1949, in Book 346, Pages 39 to 45 in-clusive of Maps, Records of Los Angeles County, and that due to clerical inaccuracy in the preparation of said map, the following errors appear therein: The frontage of Lot 56 shown as 63.07 feet should be changed to 56.07 feet. Sub. & sworn to before me this 20th Copied May 8, 1953 day of March, 1953. E. Lee Scott, L. S. 2379 E. Lee Scott being duly sworn, deposes and says Lucill A. Hunt

Notary Public

266 Recorded in Book 41356, Page 344, O.R., March 31, 1953; #3193 Grantor: Edward George Salzer Jr. and Bonnie Lee Salzer, h/w Grantee: <u>City of Los Angeles</u> Nature of Conveyance: Permanent Easement Date of Conveyance: Permanent Easement Date of Conveyance: March 3, 1953 Granted for: -Public Street Purposes Description: All that portion of Lot 7, Tract No. 428, as per map recorded in Book 16, Page 65 of Maps, in the office of the County Recorder of Los Angeles County, bounded and described as follows: Boginning at the most easterly corner of said lot. Beginning at the most easterly corner of said lot; thence southwesterly along the southeasterly line thereof 90 feet to the southwesterly line of said lot; thence northwesterly along said southwesterly line 4.38 feet; thence northeasterly, in a direct line, to a point in the northeasterly line of said lot, distant northwesterly thereon 7.98 feet from the point of beginning; thence southeastweily along said northeasterly line to the point of beginning. Accepted by City of Los Angeles, March 31, 1953 Copied May 12, 1953 Recorded in Book 41356 Page 347, O.R., March 31, 1953; #3194 Grantor: W. D. Beatty and Elizabeth Beatty, h/w Grantee: <u>City of Los Angeles</u> Nature of Conveyance: Permanent Easement Date of Conveyance: February 27, 1953 Granted for: <u>Public Street Purposes</u> Description: All that portion of Lot 8, Tract No. 428, as per map recorded in Book 16, Page 65 of Maps, in the office of the County Recorder of Los Angeles County, bounded and described as follows: Beginning at the most easterly corner of said lot; thence southwesterly along the southeasterly line thereof 50 feet; thence northeasterly in a direct line to a point in the northeasterly line of said lot, distant northwesterly thereon 4.38 feet from the point of beginning; thence southeasterly along said northeasterly line to the point of beginning. Accepted by City of Los Angeles, March 31, 1953 Copied May 12, 1953 Public Street Purposes Granted for: 299 Recorded in Book 41356, Page 332, O.R., March 31, 1953; #3189 Grantor: Bernard Etcheverry and Marie Etcheverry, wife. Grantee: <u>Citv of Los Angeles</u> Nature of Conveyance: Easement (Perment) Nature of Conveyance: Easement (Perment) Date of Conveyance: February 24, 1953 Granted for: <u>Public Street Purposes</u> Description: All right, titles and interest in and to all that real property in the City of Los Angeles, County of Los Angeles, State of California, described as follows: A Perment easement and right of way for public street purposes over and across the northerly 30 feet of lot 26 Block 11 of Los angeles land and Water Co's Subdivision of a part of the Maclay Bancho, recorded in Book 3 Page 17 of mans, and the of the Maclay Rancho, recorded in Book 3 Page 17 of maps, and the northerly 30 feet of that portion of lot 12 in said Block 11, conveyed to Hattie Sands by Deeds rec orded in Book 9132 page 28 in the Official Records of the County of Los Angeles. Also all that portion of said lot 26, bounded and described as follows: Beginning at the intersection of the southerly line of said Lot 26, with the southwesterly line of the northerly 30 feet of

said Lot 26; thence northwesterly along said southwesterly line 24.99 feet to a point of tangency in a curve concave to the west having a radius of 15 feet and being tangent at its point of ending to the northwesterly line of the southeasterly 10 feet of said Lot 26 thence southerly along said curve to said point of ending an arc distant of 23.55 feet; thence southeasterly at right angles to said northwesterly line 10 feet to said southeasterly line; thence northeasterly along said northeasterly line 14.99 feet to a point of beginning. Conditions not copied. Accepted by City of Los Angeles. copied May 13, 1953

Recorded in Book 41366 Page 289, O.R., April 1, 1953; #3719

#### RESOLUTION

05/01 2 N/2

1 2

6Z4

WHEREAS, Lots 7, 8 and 9, Tract No. 16000, recorded in Book 417, Page 40, of Maps, Records of Los Angeles County, were offered for dedication for public use for street purposes by said Tract, the dedication to be completed at such time as the Council shall accept dedication to be completed at such time as the Council shall accept the same for public street purposes; and NOW THEREFORE BE IT RESOLVED, that the former action of the City Council in rejecting said offer to dedicate is hereby rescinded and that the City of Los Angeles hereby accepts said Lots 7,8 and 9, Tract No. 16000, as public street, Lots 7 and 8, Tract No. 16000, to be known as 156th Street, and said Lot 9, Tract No. 16000, to be known as 156th Street; and Adopted by the Council of the City of Los Angeles, March 12, 1953 Copied May 15, 1953

# Recorded in Book 41366 Page 291, O.R., April 1, 1953; #3720

#### RESOLUTION

WHEREAS, Lot 605, Tract No. 17450, recorded in Book 427, Pages 27 to 33, inclusive, of Maps, Records of Los Angeles County, was offered for dedication for public use for street purposes by said Tract, the dedication to be completed at such time as the Council shall accept the same for public street purposes; and NOW THEREFORE BE IT RESOLVED, that the former action of the City Council in rejecting said offer to dedicate is hereby rescinded and that the City of Los Angeles hereby accepts the northerly 17.78 feet of said Lot 605, Tract No. 17450, to be known as <u>Appleton Way</u>, and

Adopted by the Council of the City of Los Angeles, March 16, 1953 Copied May 15, 1953

Recorded in Book 41366 Page 292, O.R., April 1, 1953; #3721

## RESOLUTION

WHEREAS, Lot 23, Tract No. 15637, recorded in Book 374, Pages 1 and 2, and Lot 5, Tract No. 16732, recorded in Book 389, Page 25, of Maps, Records of Los Angeles County, were offered for dedication for public use for street purposes by said Tracts, the dedication to be completed at such time as the Council shall accept the same

for public street purposes; and NOW THEREFORE BE IT RESOLVED, that the former actions of the City Council in rejecting said offers to dedicate are hereby rescinded and that the City of Los Angeles hereby accepts said Lot 23, Tract No. 15637, and Lot 5, Tract No. 15637, and Lot 5, Tract No. 16732, as public street, to be known as Klump Avenue; and Adopted by the Council of the City of Los Angeles, March 16, 1953 \_Copied May 15, 1953

# Recorded in Book 41366 Page 293, O.R., April 1, 1953; #3722

# RESOLUTION

WHEREAS, Lots 18, 19 and 20, Tract No. 17022, recorded in Book 400, Pages 30 and 31, of Maps, Records of Los Angeles County, were offered for dedication for public use for street purposes by said Tract, the dedication to be completed at such time as the Council shall accept the same for public street purposes; NOW THEREFORE BE IT RESOLVED, that the former action of the City Council in rejecting said offer to dedicate is hereby rescinded and that the City of Los Angeles hereby accepts said Lots 18, 19 and 20, Tract No. 17022, as public street, to be known as Cantaloupe Avenue: and Adopted by the Council of the City of Los Angeles, March 16, 1953 Copied May 15, 1953

Recorded in Book 5195 Page 3, O.R., Sept. 2, 1925; #1194 Grantor: Mabel Cooper Zinn, a widow, Kenyon C. Zinn, a single man, Wm. R. Myers Co., a/c Grantee: <u>City of Los Angeles</u> Nature of Conveyance: Easement Data of Conveyance: March 27, 1925

Date of Conveyance: March 27, 1925 Granted for: <u>Public Street Purposes</u>

220

Granted for: <u>Public Street Púrposes</u> Description: All that portion of Lot 380, Tract 1504, as per map recorded in Book 23, pages 150-151 of Maps, Records of Los Angeles County, described as follows: Beginning at the intersection of the Southerly line of saidlote 380 and the Westerly line of Manola Way; thence Easterly along the said Southerly line of Lot 380° a distant of 24.80 feet; thence Northerly at right angles to the said South-erly line of Lot 380° a distant of 8.58 feet to the Southwesterly line of Graciosa Dr; thence Northwesterly along the said Southwesterly line of Graciosa Dr. to its intersection with the Northerly line of said Lot 380; thence Westerly along the said Northerly line of Lot 380° a distant of 21.42 feet; thence Southerly a distant of 10.03 feet to the point of beginning. to the point of beginning. ALSO that portion of Lot 306, said Tract 1504, described as

follows:

Beginning at the intersection of the Southerly line of said Lot 306 and the Southerly line of Gracisoa Dr.; thence Westerly along the Southerly line of said Lot 306 a distant of 21.42 feet; thence Northerly a distant of 43.98 feet to a point in the Westerly line of Graciesa Dr.; thence Southerly along the Westerly line of Graciosa Dr., a distant of 46.86 feet; them e Southwesterly a distant of 5 feet to the point of beginning. Accepted by City of Los Angeles, Aug. 28, 1925 Copied May 20, 1953 Recorded in Book 41400 Page 201, O.R., April 6, 1953; #2214 Grantor: State of Galifornia Grantee: <u>City of Los Angeles</u> Nature of Conveyance: Director's Deed (Quitolaim)

Nature of Conveyance: Director's Deed (Quitclaim) Date of Conveyance: March 28, 1953 Granted for:

Description: Those portions of Lots 47 and 48 in Block 13 of Trace No. 7260, as per map recorded in Book 78, Pages 64 and 65 of Maps, in the office of the County Recorder of said County, described as follows: Beginning at a point on the Northeasterly line of

said Lot 48, distant thereon, 31.05 feet Southeasterly from the most Northerly corner thereof; thence Southeasterly along said Northeasterly line, a distant of 22.05 feet; thence Southwesterly in a direct line, a distance of 45.09 feet to a point on the Southwesterly line of said Lot 48, distant thereon, 65.36 feet Southeasterly from the most Westerly corner of said Lot 48; thence Northwesterly along said Southwesterly line, a distance of 5.01 feet to a point distant thereon, 60.35 feet Southeasterly from the most Northerly corner of said Lot 47; thence Southwesterly in a direct line, a distance of 47.21 feet to a point on the Southwesterly line of said Lot 47, distant thereon, 72.59 feet Southeasterly from the most Westerly corner of said Lot 47; thence Northwesterly along said Southwesterly line of Lot 47, a distance of 17.04 feet; thence Northeasterly in a direct line, a distance of 47.21 feet to a point on the Northeasterly line of said Lot 47, distant thereon, 43.31 feet from said most Northerly corner of Lot 47; thence Northeasterly in a direct line, a distance of 47.21 feet to the point of beginning.

AND BE IT FURTHER KNOWN:

FIRST, the Director of Public Works has heretofore found and determined and does hereby find and determine, that the said lands were acquired for State highway purposes and are no longer necessary, and are not now being used for highway uses or purposes; Accepted by Gity of Los Angeles, April 6, 1953 VII-LA-173-LA(D 192) Copied by Remey June 9, 1953; Cross referenced by

Recorded in Book 41420 Page 410, O.R., April 8, 1953; #2468

RESOLUTION

WHEREAS, Lot 93, Tract No.13358 recorded in Book 345 Page 21 of Maps, Records of Los Angeles County, were offered for dedication for public use for street purposes by said Tract, the dedication to be completed at such time as the Council shall accept the same for public street purposes;

for public street purposes; NOW THEREFORE BE IT RESOLVED, That the former action of the City Council in rejecting said offer to dedicate is hereby rescinded and that the City of Los Angeles, hereby accept, The Westerly 251.51 feet of the easterly 258.03 feet of said Lot 93, Tract 13358 as public Street.

To be known as Gault Street

Adopted by the Council of the City of Los Angeles, March 25, 1953 Copied by Remey June 9, 1953; Cross referenced by

**E** 122

# Recorded in Book 41420 Page 409, O.R., April 8, 1953; #2467

#### RESOLUTION

WHEREAS, Lots 13, 14 and 15, Tract No. 15378 recorded in Book 433 Page 25 of Maps, Records of Los Angeles County, were offered for dedication for public use for street purposes by said Tract, the dedication to be completed at such time as the Council shall accept the same for public street purposes; NOW THEREFORE BE IT RESOLVED, that the former action of the

Gity Council in rejecting said offer to dedicate is hereby rescinded and that the City of Los Angeles, hereby accept, The Lots 13, 14, & 15, Tract 15378, as public Street. <u>To be known as Lemona Avenue</u> Adopted by the Council of the City of Los Angeles March 25, 1953

Copied by Remey June 9, 1953; Cross referenced by

Recorded in Book 41507 Page 86, 0.R., April 17, 1953; #3387

## RESOLUTION

WHEREAS, Lot 31, Tract No. 18590, recorded in Book 465, Pages 14 and 15, of Maps, Records of Los Angeles County, was offered for dedication for public use for street purposes by said Tract, the dedication to be completed at such time as the Council shall accept

the same for public street purposes; and NOW THEREFORE BE IT RESOLVED, that the former action of the City Council in rejecting said offer to dedicate is hereby rescinded and that the City of Los Angeles hereby accepts the westerly 421 feet of said Lot 31, Tract No. 18590 as public street, to be known as <u>Debby Street</u>; and Adopted by the Council of the City of Los Angeles, March 30, 1953 Copied by Rodriguez, June 10, 1953; Cross Referenced by

Recorded in Book 41520 Page 354, O.R., April 20, 1953; #2307 Grantor: Joseph P. Cotney and Gertrude E. Cotney, h/w Grantee: <u>City of Los Angeles</u> Nature of Conveyance: Permanent Easement

Nature of Conveyance: Permanent Easement Date of Conveyance: March 23, 1953 Granted for: <u>Public Street Purposes</u> Description: All that portion of that certain parcel of land in Lot 71, Tract No. 1000, as per map recorded in Book 19, Pages 1 to 34, inclusive, of Maps, in the office of the County Recorder of Los Angeles County, conveyed to Joseph P. Cotney and Gertrude E. Cotney by deed re-corded in Book 23566, Page 103 of Official Records, in the office of said County Recorder, included within a strip of land, 30 feet wide, lying easterly of and contiguous to the easterly line of Tract No. 9821, as per map recorded in Book 145, Pages 11 and 12 of Maps, in the office of said County Recorder, and extending from the north-erly line of said Lot 71 to the northerly line of the southerly 660 feet of said Lot 71. Accepted by City of Los Angeles, April 20, 1953 Copied by Rodriguez, June 11, 1953; Cross Referenced by

#### **RESOLUTION**

WHEREAS, Lot 22, Tract No. 12576, recorded in Book 369, Page 42 of Maps, Lot 22 & 23, Tract No. 14722, recorded in Book 417, Page 47 of Maps, Lots 22 & 23, Tract No. 16408, recorded in Book 406, Page 21 of Maps, Lot 2, Tract No. 18510 recorded in Book 463, Page 44 of Maps, Records of Los Angeles County, were offered for de-dication for public use for street purposes by said Tract, the dedication to be completed at such time as the Council shall accept the same for public street purposes; NOW THEREFORE BE IT RESOLVED, that the former action of the City Council in rejecting said offer to dedicate is hereby rescinded and that the City of Los Angeles hereby accepts, the Westerly 113 feet of Lot 22, Tract 12576, said Lots 22 and 23, Tract No. 14722, Lots 22 and 23, Tract No. 16408, Lot 2 Tract No. 18510, as public street.

street.

<u>To be known as Lemay Street</u> Adopted by the Council of the City of Los Angeles, March 25, 1953 Copied by Rodriguez, June 1, 1953; Cross Referenced by

Recorded in Book 41446 Page 431, O.R., April 10, 1953; #3286 Grantor: Carl O. Williams, a widower Grantee: <u>City of Los Angeles</u> Nature of Conveyance: Permanent Easement

Date of Conveyance: March 11, 1953

Date of Conveyance: March 11, 1993 Granted for: <u>Public Street Purposes</u> Description: The southerly 25 feet of that portion of Lot 19, Tract No. 1000, as per map recorded in Book 19, Pages 1 to 34, inclusive, of Maps, in the office of the County Recorder of Los Angeles County, (said southerly 25 feet being northerly of and contiguous to the north-erly line of Victory Boulevard, 50 feet wide), lying west of a line drawn parallel with the west line of said lot through a point in the south line distant westerly 883.37 feet from the southeast corner of said lot:

of said lot; Except the westerly 250 feet thereof. Accepted by City of Los Angeles, April 10, 1953 Copied by Rodriguez, June 2, 1953; Cross Referenced by

Recoreded in Book 41455 Page 273, O.R., April 13, 1953; #2667 Grantor: Vinson A Soderberg, a married man, who acquired title as, Vinson A. Soderberg, an unmarried man, and Pauline Pastell

- Soderberg, h/w

H ~/.

Soderberg, h/w Grantee: <u>City of Los Angeles</u> Nature of Conveyance: Permanent Easement Date of Conveyance: January 27, 1953 Granted for: <u>Public Street Purposes</u> Description: All that portion of Lot 193, Tract No. 1000, as per map recorded in Book 19, Pages 1 to 34, inclusive, of Maps, in the office of the County Recorder of Los Angeles County, included within a strip of land, 30 feet wide, lying southerly of and contiguous to the northerly line of said Lot 193, and extending from a line parallel with anddistant 207 feet easterly, measured along said northerly line from the westerly line of said Lot 193, to a line parallel with and distant 315.60 feet easterly, measured along said northerly line from the westerly line of said Lot 193. Accepted by City of Los Angeles, April 13, 1953 Accepted by City of Los Angeles, April 13, 1953 Copied by Rodriguez, June 3, 1953; Cross Referenced by

271

272 Recorded in Book 41455 Page 355, O.R., April 13, 1953; #2668 Grantor: Louis Benvenuto and Hilda Benvenuto, h/w Grantee: <u>City of Los Angeles</u> Nature of Conveyance: Permanent Easement Nature of conveyance: rermanent Easement Date of Conveyance: January 27, 1953 Granted for: <u>Public Street Purposes</u> Description: The northerly 30 feet of the easterly 100 feet of the westerly 415.60 feet of Lot 193, Tract No. 1000, as per map recorded in Book 19, Pages 1 to 34, inclusive of Maps, in the office of the County Recorder of Los Angeles County. Accepted by City of Los Angeles, April 13, 1953 Copied by Rodriguez, June 3, 1953; Cross Referenced by Recorded in Book 41455 Page 385, O.R., April 13, 1953; #2669 Grantor: Robert Lee Williams and Gladys Williams, h/w City of Los Angeles Grantee: Nature of Conveyance: Permanent Easement Nature of Conveyance: Permanent Easement Date of Conveyance: January 27, 1953 Granted for: <u>Public Street Purposes</u> Description: All that portion of Lot 193, Tract No. 1000, as per map recorded in Book 19, Pages 1 to 34, inclusive, of Maps, in the office of the County Recorder of Los Angeles County, included within a strip of land, 30 feet wide, lying southerly of and contiguous to the northerly line of said Lot 193, and extending from a line parallel with and distant 415.60 feet easterly, measured along said northerly line, from the westerly line of said Lot 193 to a line parallel with and distant 100 feet westerly, measured along said northerly line, from the southerly prolongationof the westerly line of Lot 7, Tract No. 10930, as per map recorded in Book 194, Pages 16 and 17 of Maps, in the office of said County Recorder. Accepted by City of Los Angeles, April 13, 1953 Accepted by City of Los Angeles, April 13, 1953 Copied by Rodriguez, June 3, 1953; Cross Referenced by Recorded in Book 41455 Page 362, O.R., April 13, 1953; #2670 Grantor: Albert H. Held and Janice Shields Held, h/w City of Los Angeles Grantee: Nature of Conveyance: Permanent Easement Nature of Conveyance: Permanent Easement Date of Conveyance: January 27, 1953; Granted for: <u>Public Street Purposes</u> Description: The northerly 30 feet of the easterly 100 feet of that portion of Lot 193, Tract No. 1000, as per map record-ed in Book 19, Pages 1 to 34, inclusive, of Maps, in the office of the County Recorder of Los Angeles County, lying westerly of the southerly prolongation of the westerly line of Lot 7, Tract No. 10930, as per map recorded in Book 194, Pages 16 and 17 of Maps, in the office of said County Recorder. Recorder. Accepted by City of Los Angeles, April 13, 1953 Copied by Rodriguez, June 3, 1953; Cross Referenced by

Recorded in Book 41455 Page 380, O.R., April 13, 1953; #2671 Grantor: Onofrio Yacovone and Grace Yacovone, h/w Grantee: <u>City of Los Angeles</u> Nature of Conveyance: Permanent Easement Date of Conveyance: January 27, 1953 Public Street Purposes The northerly 30 feet of the westerly 70 feet of that portion of Lot 193, Tract No. 1000, as per map re-corded in Book 19, Pages 1 to 34, inclusive, of Maps, in the office of the County Recorder of Los Angeles Granted for: Description: County, lying easterly of the southerly prolongation of the westerly line of Lot 7, Tract No. 10930, as per map recorded in Book 194, Pages 16 and 17 of Maps, in the office of said County Recorder. Accepted by City of Los Angeles, April 13, 1953 Copied by Rodriguez, June 3, 1953; Cross Referenced by Recorded in Book 41455 Page 375, O.R., April 13, 1953; #2672 Grantor: Arthur J. Leon and Katharine Leon, h/w City of Los Angeles Grantee: Nature of Conveyance: Permanent Easement Nature of Conveyance: Permanent Easement Date of Conveyance: January 27, 1953 Granted for: <u>Public Street Purposes</u> Description: All that portion of Lot 193, Tract No. 1000, as per map recorded in Book 19, Pages 1 to 34, inclusive, of Maps, in the office of the County Recorder of Los Angeles County, included within a strip of land, 30 feet wide, lying southerly of and contiguous to the northerly line of said Lot 193, and extending from a line parallel with and distant 70 feet easterly, measured at right angles from the southerly prolongation of the westerly line of Lot 7, Tract No. 10930, as per map recorded in Book 194, Pages 16 and 17 of Maps, in the office of said County Recorder, to a line parallel with and distant 483.79 feet westerly, measured along said northerly line, distant 483.79 feet westerly, measured along said northerly line, from the easterly line of said Lot 193. Accepted by City of Los Angeles, April 13, 1953 Copied by Rodriguez, June 3, 1953; Cross Referenced by Recorded in Book 41455 Page 370, O.R., April 13, 1953; #2673 Grantor: Richard M. Weed and Mildred Weed, h/w Grantee: <u>City of Los Angeles</u> Nature of Conveyance: Permanent Easement Nature of Conveyance: Permanent Easement Date of Conveyance: January 27, 1953 Granted for: <u>Public Street Purposes</u> Description: All that portion of Lot 193, Tract No. 1000, as per Map recorded in Book 19, Pages 1 to 34, inclusive, of Maps, in the office of the County Recorder of Los Angeles County, included within a strip of land, 30 feet wide, lying southerly of and contiguous to the northerly line of said Lot 193, and extending from a line parallel with and distant 483.79 feet westerly, measured along said northerly line, from the easterly line of said Lot 193 to a lineparallel with and distant 430.03 feet westerly, measured alongsaid northerly line, from said easterly line of Lot 193. Accepted by City of Los Angeles, April 13, 1953 Copied by Rodriguez, June 3, 1953; Cross Referenced by

E-122

273

274 Recorded in Book 41486 Page 185, O.R., April 15, 1953; #3111 Grantor: H. Clark Smith and Viola M. Smith, h/w Grantee: <u>City of Los Angeles</u> Nature of Conveyance: Permanent Easement Nature of Conveyance: Permanent Easement Date of Conveyance: March 3, 1953 Granted for: <u>Public Street Purposes</u> Description: The northerly 5 feet of that portion of the southerly half of Manzanita Avenue, 60 feet wide, shown on map of Sunland Villa Tract, recorded in Book 10, Page 32, of Maps, in the office of the County Recorder of Los Angeles County, and vacated by order of the Board of Supervisors of Los Angeles County, on file in Road Book 13, Page 280, in the office of said Board of Supervisors, extending from the westerly line of the land conveyed to William Conrad Hornickel and Agnes Hornickel by deed recorded in Book 36344. Page 34. of Official westerly line of the land conveyed to William Conrad Hornickel and Agnes Hornickel by deed recorded in Book 36344, Page 34, of Official Records, in the office of said County Recorder, to the easterly line of the land conveyed to Donald W. Greissinger and Theresa Greissenger by deed recorded in Book 40450, Page 275, of Official Records, in the office of said County Recorder. Accepted by City of Los Angeles, April 15, 1953 Copied by Rodriguez, June 9, 1953; Cross Referenced by Recorded in Book 41486 Page 166, O.R., April 15, 1953; #3112 Grantor: Donald W. Greissinger and Theresa Greissinger, h/w Grantee: <u>City of Los Angeles</u> Nature of Conveyance: Permanent Easement Nature of Conveyance: Permanent Easement Date of Conveyance: March 3, 1953 Granted for: <u>Public Street Purposes</u> Description: The northerly 5 feet of that portion of the southerly half of Manzanita Avenue, 60 feet wide, shown on map of Sunland Villa Tract, recorded in Book 10, Page 32, of Maps, in the office of the County Recorder of Los Angeles County, and vacated by order of the Board of Supervisors of Los Angeles County, on file in Road Book 13, Page 280, in the office of said Board of Supervisors, conveyed to Donald W. Greissinger and Theresa Greissinger by deed recorded in Book 40450, Page 275, of Official Records, in the office of said County Recorder. Page 275, of Official Records, in the office of said County Recorder. Accepted by City of Los Angeles, April 15, 1953 Copied by Rodriguez, June 9, 1953; Cross Referenced by Recorded in Book 41492 Page 442, O.R., April 16, 1953; #3147 Grantor: Albert E. Cowan, Jr., and Mary Jane Cowan, hiswife <u>City of Los Angeles</u> Grantee: Nature of Conveyance: Permanent Easement Date of Conveyance: March 16, 1953 Granted for: <u>Public Street Purposes</u> Granted for: Granted for: <u>Public Street Purposes</u> Description: All that portion of Block 299, The Maclay Rancho, as per map recorded in Book 37, Pages 5 to 16, inclusive, of Miscellaneous Records, in the office of the County Recorder of Los Angeles County, included in a strip of land, 60 feet wide, extending from the northeasterly line of Sharp Avenue, 60 feet wide, to the southwesterly line of that portion of Laurel Canyon Boulevard, 70 feet wide, shown as Sixteenth Street on said map of the Maclay Rancho (said Sharp Avenue being also shown as Seventeenth St., on said map), and lying 30 feet on each side of the following described center line: Beginning at a point in the center line of said Sharp Avenue, distant northwesterly thereon 359.75 feet from the center line of Filmore Street, 60 feet wide, (shown as Fillmore Avenue on said map); thence northeasterly, in a direct line, to a point in the center line of said portion of Laurel Canyon Boulevard, formerly Sixteenth Street, 60 feet wide, distant northwesterly thereon 360.01 feet from said center line of Filmore Street.

Also, All that portion of said Block 299 included in a strip of feet on each side of the following land, 60 feet wide, lying 30 feet on each side of the following described center line:

Commencing at a point in the center line of the hereinabove described strip of land, 60 feet wide, distant thereon South 48°30' OO" West 660 feet from said center line in Laurel Canyon Boulevard; thence South 41°29'49" East 75 feet to the TRUE POINT OF BEGINNING; thence North 41°29'49" West 150 feet; excepting from said last mentioned strip of land that portion included in the first herein described strip of land.

Conditions not copied.

Accepted by City of Los Angeles, April 16, 1953 Copied by Rodriguez, June 10, 1953; Cross Referenced by

Recorded in Book 41507 Page 85, 0.R., April 17, 1953; #3386

#### RESOLUTION

WHEREAS, Lot 118, Tract No. 17881, recorded in Book 461, Pages 9 to 12, inclusive, of Maps, Records of Los Angeles County, was offered for dedication for public use for street purposes by said Tract, the dedication to be completed at such time as the Council

shall accept the same for public street purposes; and NOW THEREFORE BE IT RESOLVED, that the former action of the City Council in rejecting said offer to dedicate is hereby rescinded and that the City of Los Angeles hereby accepts the northerly 323.76 feet of said Lot 118, Tract No. 17881, as public street, the northerly 30 feet to be known as Barbara Ann Street and remainder to be known as Babcook Avenue: and

to be known as Babcock Avenue; and Adopted by Council of the City of Los Angeles, March 27, 1953 Copied by Rodriguez, June 10, 1953; Cross Referenced by

Recorded in Book 41520 Page 382, O.R., April 20, 1953; #2308 Grantor: Russell Allen and Ruth A. Allen, his wife. Grantee: <u>City of Los Angeles</u> Nature of Conveyance: Permanent Easement

Date of Conveyance: January 16, 1953 Granted for: <u>Public Street Purposes</u> Description: All that portion of that certain parcel of land in Lot 71, Tract No. 1000; as per map recorded in Book 19, Pages 1 to 34, inclusive, of Maps, in the office of the

County Recorder of Los Angeles County, conveyed to Russell Allen and Ruth A. Allen by deed recorded in Book 27190, Page 101 of Official Records, in the office of said County Recorder, included within a strip of land 30 feet wide, lyin easterly of and contiguous to the easterly line of Tract No. 9821, lying as per map recorded in Book 145, Pages 11 and 12 of Maps, in the office of said County Recorder, and extending from the northerly line of said Lot 71 to the northerly line of the southerly 660 feet of said Lot 71. Accepted by City of Los Angeles, April 20, 1953 Copied by Rodriguez, June 11, 1953; Cross Referenced by

276			
Recorded in Boo Grantor: Charl	ok 41530 Page 393, O.R., April 21, 1953; les Horowitz and Sally Horowitz, h/w	#3117	· · ·
Nature of Conve	<u>of Los Angeles</u> eyance: Permanent Easement ance: January 5, 1953		$\bigcirc$
Granted for: H	Public Street Purposes	<b>n</b> ,	
Ĩ	All that portion of Lot 95, property of T Ranch Land & Water Co., as per map record Pages 39 to 44, inclusiv e of Miscellaned	led in Book 31 ous Records, i	<b>n</b> 1)
1 <u>/</u> 1	the office of the County Recorder of Los bounded and described as follows:	Angeles Count	7-23
95 (said wester	at the intersection of the westerly line rly line being in the easterly line of Tu rallel with and distant 30 feet southerly	ijunga Avenue)	
right angles fi recorded in Boo	rom the southerly line of Tract No. 12122 ok 231, Page 11 of Maps, in the office of	2, as per map f said County	
point of tanger	ce easterly along said parallel line 36.9 ncy in a curve concave to the southeast h being tangent at its point of ending to	having a radiu	
with and distant westerly line;	nt 17 feet easterly measured at right ang thence southwesterly along said curve ar	gles from said n arc distance	
tosaid last mer	o said point of ending; thence westerly a ntioned parallel line 17 feet to said wes ly along said westerly line 19.98 feet to	sterly line;	
beginning. Accepted by Cit	ty of Los Angeles, Calif. April 21, 1953	-	
copied by Rodr.	iguez, June 16, 1953; Cross Referenced 1	by	
		ŕ	
Recorded in Boo Grantor: Irwin	ok 41531 Page 342, O.R., April 21, 1953; n Estrin and Mary P. Estrin, h/w	#3118	
Nature of Conve	<u>of Los Angeles</u> eyance: Permanent Easement ance: December 10, 1952		
Granted for: 1 Description:	<u>Public Street Purposes</u> All that portion of Lot 95, Property of 1	The Lankershim	7-22
I	Ranch Land & Water Co., as per map record Pages 39 to 44, inclusive, of Miscellaned the office of the County Recorder of Los	ous Records, i	ň /
included within ntiguous to the	n a strip of land, 30 feet wide, lying so e westerly prolongation of the northerly	outherly and c line of Tract	0-
in the office of	per map recorded in Book 243, Pages 39 au of said County Recorder, and extending fr aid Tract No. 12105 to a line parallel w	rom the west-	
165 feet easte: Tujunga Avenue	rly measured at right angles from the eas as shown on said map recorded in Book 3: of Miscellaneous Records, in the office	sterly line of 1, Pages 39 to	
County Recorde:		or sard	
	iguez, June 16, 1953; Cross Referenced 1	by	
		·	
Grantor: Lee (	ok 41531, Page 372, O.R., April 21, 1953; Churchin, and Elinore Churchin, h/w	; #3119	
Nature of Conv	<u>of Los Angeles</u> eyance: Permanent Easement ance: January 2, 1953		
Granted for: 1 Description:	Public Street Purposes The southerly 30 feet of the westerly 50	feet of that	) M
I	portion of the North 1/2 of the West 1/2 Property of The Lankershim Ranch Land & W as per map recorded in Book 31, Pages 39	to 44, in-	
na standarda († 1940) 1970 - Alexandra († 1940) 1970 - Alexandra († 1940)	clusive, of Miscellaneous Records, in the	e office of	

277 the County Recorder of Los Angeles County, lying easterly of the easterly line of Tract No. 12122, as per map recorded in Book 231, Page 11 of Maps, in the office of said County Recorder. Accepted by City of Los Angeles, April 21, 1953 Copied by Rodriguez, June 16, 1953; Cross Referenced by Recorded in Book 41534 Page 267, O.R., April 21, 1953; #3121 Grantor: Fred C. Stave and Mary Stave, h/w Grantee: <u>City of Los Angeles</u> Nature of Conveyance: Permanent Easement Date of Conveyance: December 4, 1952 Public Street Purposes The southerly 30 feet of the easterly 50 feet of the Granted for: Description: westerly 100 feet of the portion of the North 1/2 of the west 1/2 of Lot 95, property of The Lankershim Ranch Land & Water Co., as per map recorded in Book 31, Pages 39 to 44, inclusive, of Miscellaneous Re-cords, in the office of the County Recorder of Los Angeles County, lying easterly of the easterly line of Tract No. 12122, as per map recorded in Book 231, Page 11 of Maps, in the office of said County Recorder Recorder. Accepted by City of Los Angeles, April 21, 1953 Copied by Rodriguez, June 16, 1953; Cross Referenced by Recorded in Book41534 Page 278, O.R., April 21, 1953; #3122 Grantor: Louis D. Simon and Juliet V. Simon, h/w Grantee: <u>City of Los Angeles</u> Nature of Conveyance: Permanent Easement Date of Conveyance: December 3, 1952 Date of Conveyance: December 3, 1952 Granted for: <u>Public Street Purposes</u> Description: The southerly 30 feet of the easterly 50 feet of the westerly 150 feet of that portion of the North 1/2 of the West 1/2 of Lot 95, Property of The Lankershim Ranch Land & Water Co., as per map recorded in Book 31, Pages 39 to 44, inclusive, of Miscellaneous Re-cords, in the office of the County Recorder of Los Angeles County, lying easterly of the easterly line of Tract No. 12122, as per map recorded in Book 231, Page 11 of Maps, in the office of said County Recorder. Recorder Accepted by City of Los Angeles, April 21, 1953 Copied by Rodriguez, June 16, 1953; Cross Referenced by Recorded in Book 41534 Page 283, O.R., April 21, 1953; #3123 Grantor: Hazel H. Montgomery, as her separate property City of Los Angeles Grantee: Nature of Conveyance: Permanent Easement Date of Conveyance: December 10, 1952 Granted for: <u>Public Street Purposes</u> Description: The southerly 30 feet of the easterly 50 feet of the westerly 200 feet of that portion of the North 1/2 westerly 200 feet of that portion of the North 1/2 of the West 1/2 of Lot 95, Property of the Lankershim Ranch Land & Water Co., as per map recorded in Book 31, Pages 39 to 44, inclusive of Miscellaneous Records, in the office of the County Recorder of Los Angeles County, lying east-erly of the easterly line of Tract No. 12122, as per map recorded in Book 231, page 11 of Maps, in the office of said County Recorder. Accepted by City of Los Angeles, April 21, 1953 Copied by Rodriguez, June 16, 1953; Cross Referenced by E-122

A) VP

Recorded in Book 41534 Page 288, O.R., April 21, 1953; #3124 Samuel Shambrum and Mary Shambrum, h/w Grantor: Grantee: <u>City of Los Angeles</u>, Nature of Conveyance: Permanent Easement

Date of Conveyance: March 14, 1953

Date of Conveyance: March 14, 1993 Granted for: <u>Public Street Purposes</u> Description: The southerly 30 feet of the easterly 65 feet of the westerly 265 feet of that portion of the North 1/2 of the West 1/2 of Lot 95, Property of the Lankershim Ranch Land & Water Co., as per map recorded in Book 31, Pages 39 to 44, inclusive, of Miscellaneous Re-cords, in the office of the County Recorder of Los Angeles County, lying easterly of the easterly line of Tract No. 12122, as per map recorded in Book 231, Page 11 of Maps, in the office of said County Becorder. Recorder.

Accepted by City of Los Angeles, April 21, 1953 Copied by Rodriguez, June 16, 1953; Cross Referenced by

Recorded in Book 41533 Page 181, O.R., April 21, 1953; #3613

# **RESOLUTION**

WHEREAS, Lots 231 and 232, Tract No. 17173, recorded in Book 400, Pages 24 to 27, inclusive, of Maps, Records of Los Angeles County, were offered for dedication for public use for street pur-poses by said Tract, the dedication to be completed at such time as the Council shall accept the same for public street purposes; NOW THEREFORE BE IT RESOLVED, that the former action of the City Council in rejecting said offer to dedicate is hereby rescinded and that the City of Los Angeles hereby accepts the southerly 30 feet of said Lot 232 to be known as Lull Street, the northerly 30 feet of said Lot 232 and the westerly 242.50 feet of said Lot 231 to be known as Keswick Street. and the remainder of said Lot 232 to be known as Keswick Street, and the remainder of said Lot 232 to be known as St. Clair Avenue; and Adopted by Council of the City of Los Angeles, March 31, 1953 Copied by Rodriguez, June 16, 1953; Cross Referenced by

Recorded in Book 41533 Page 182, O.R., April 21, 1953; #3614

# RESOLUTION

WHEREAS, Lot 62, tract No. 16484, recorded in Book 410, Pages 38 and 34, and Lot 11, Tract No. 17549, recorded in Book 438, Pages 23 and 24, all of Maps, Records of Los Angeles County, were offered for dedication for public use for street purposes by said Tract, the dedication to be completed at such time as the Council shall accept the same for public street purposes; and NOW THEREFORE BE IT RESOLVED, that the former actions of the

City Council in rejecting said offers to dedicate are hereby rescind-ed and that the City of Los Angeles hereby accepts the southerly 164.99 feet of said Lot 62, Tract No. 16484, and the westerly 16 feet of said Lot 11, Tract No. 17549, to be known as Ethel Avenue, the remainder of said Lot 11, Tract No. 17549 to be known as Weddington Street; and Adopted by the Council of the City of Los Angeles, April 1, 1953 Copied by Rodriguez, June 16, 1953; Cross Referenced by

Recorded in Book 41533 Page 183, 0.R., April 21, 1953; #3615

### RESOLUTION

WHEREAS, Lots 21 and 24, Tract No. 14722, recorded in Book 417, Pages 47 and 48, of Maps, Records of Los Angeles County, were offered for dedication for public use for street purposes by said Tract, the dedication to be completed at such time as the Council shall accept the same for public street purposes; and NOW THEREFORE BE IT RESOLVED, that the former action of the City Council in rejecting said offer to dedicate is hereby rescinded and that the City of Los Angeles hereby accepts said Lot 21, Tract No 14722 to be known as Lemay Street, and said Lot 24, Tract No. 14722 to be known as Kittridge Street, and Adopted by the Council of the City of Los Angeles, April 3, 1953 Copied by Rodriguez, June 16, 1953; Cross Referenced by Recorded in Book 41553 Page 89, O.R., April 23, 1953; #2423 Grantor: Sidney Stamler, a single man City of Los Angeles Grantee: Nature of Conveyance: Quitclaim Deed Date of Conveyance: March 13, 1953 Granted for: (Purposes not stated) The northerly 15 feet of the westerly 19.98 feet of the easterly 49.98 feet of Lot 2, Tract No. 1336, as per map recorded in Book 18, Pages 146 and 147 of Maps, in the office of the County Recorder of Los Angeles Description: County; Also, The easterly 30 feet of the northerly half of said Lot 2, except the southerly 45 feet thereof. Accepted by City of Los Angeles, April 23, 1953 Copied by Rodriguez, June 18, 1953; Cross Referenced by Recorded in Book 41553 Page 97, O.R., April 23, 1953; #2424 Grantor: Bluford L. Givan and Thelma T. Givan, h/w City of Los Angeles Grantee: Nature of Conveyance: Permanent Easement Date of Conveyance: March 21, 1953 Granted for: <u>Public Street Purposes</u> Description: The easterly 30 feet of that portion of Lot 2, Tract No. 1336, as per map recorded in Book18, Pages 146 147 of Maps, in the office of the County Recorder of Los Angeles County, shown as Parcel 9 on Licensed Surveyor's Map, filed in Book 15, Page 2 of Record of Surveys, in the office of said County Recorder. "By the execution of the within deed the grantor herein consents

to the establisment of a public street easement over the North 15 feet, the East 30 feet and the South 30 feet of the North half of the East half of Lot 2 of said Tract No. 1336 and hereby subordinates to said public street easement any private rights of ingress, egress and/or public utilities that grantor may own or enjoy therein."

Accepted by City of Los Angeles, April 23, 1953 Copied by Rodriguez, June 18, 1953; Cross Referenced by

279

E-122

Recorded in Book+1553Page 106, O.R., April 23, 1953; #2425 Grantor: Arvin F. Cash and Grace M. Cash, his wife. Grantee: <u>City of Los Angeles</u> Nature of Conveyance: Nature of Conveyance: Permanent Easement Date of Conveyance: March 27, 1953 Granted for: <u>Public Street Purposes</u> Description: The easterly 30 feet of that portion of Lot 2, Tract No. 1336, as per map recorded in Book 18, Pages 146 and 147 of Maps, in the office of the County Recorder of Los Angeles County, shown as Parcel 17 on Licensed Surveyor's Map filed in Book 15, Page 2 of Record of Surveys, in the office of said County Recorder. "By the execution of the within deed, the grantor herein con-sents to the establishment of a public street easement over the North 15 feet, the East 30 feet and the South 30 feet of the North half of the East half of Lot 2 of said Tract No. 1336 and hereby subordinates to said public street easement any private rights of ingress, egress Permanent Easement to said public street easement any private rights of ingress, egress and/or public utilities that grantor may own or enjoy therein." Accepted by City of Los Angeles, April 23, 1953 Copied by Rodriguez, June 18, 1953 Recorded in Book 41552 Page 155, O.R., April 23, 1953; #2426 Grantor: Robert D. Jenson and Miriam N, 17W City of Los Angeles Grantee: Nature of Conveyance: Permanent Easement Date of Conveyance: March 23, 1953 Public Street Purposes The easterly 30 feet of the southerly 53 feet of that portion of Lot 2, Tract No. 1336, as per map recorded in Book 18, Pages 146 and 147 of Maps, in the office of the County Recorder of Los Angeles County, shown as Parcel 21 on Licensed Surveyor's Map filed in 2 of Becord of Surveys in the office of said County Granted for: Description: Book 15, Page 2 of Record of Surveys, in the office of said County Recorder. "By the execution of the within deed the grantor herein con-sents to the establishment of a public street easement over the North 15 feet, the East 30 feet and the South 30 feet of the North half of the East half of Lot 2 of said Tract No. 1336 and hereby subordinates to said public street easement any private rights of ingress, egress and/or public utilities that grantor may own or enjoy therein." Accepted by City of Los Angeles, April 23, 1953 Copied by Rodriguez, June 18, 1953; Cross Referenced by Recorded in Book 41552 Page 158, O.R., April 23, 1953; #2427 Grantor: Cecil J. Howk, an unmarried man Grantee: <u>City of Los Angeles</u> Nature of Conveyance: Permanent Easement Date of Conveyance: February 27, 1953 Granted for: <u>Public Street Purposes</u> Description: The easterly 30 feet of that portion of Lot 2, Tract No. 1336, as per map recorded in Book 18, Pages 146 and 147 of Maps, in the office of the County Recorder of Los Angeles County, shown as Parcel 29 on Licensed Surveyor's Map filed in Book 15, Page 2 of Record of Surveys, in the office of said County Recorder. "By the execution of the within deed the grantor herein consents to the establishment of a public street easement over the North 15 feet, the East 30 feet and the South 30 feet of the North half of the East half of Lot 2 of said Tract No. 1336 and hereby subordinates to said public street easement any private rights of ingress, egress and/or public utilities that grantor may own or enjoy therein.

Accepted by City of Los Angeles, April 23, 1953 Copied by Rodriguez, June 18, 1953; Cross Referenced by

Recorded in Book 41552 Page 240, O.R., April 23, 1953; #2428 Grantor: Donald M. Gardner and Ramona H. Gardner, h/w Grantee: <u>City of Los Angeles</u> Nature of Conveyance: Permanent Easement

Nature of Conveyance: Permanent masement Date of Conveyance: March 22, 1953 Granted for: <u>Public Street Purposes</u> Description: The easterly 30 feet of that portion of Lot 2, tract No. 1336, as per map recorded in Book 18, Pages 146 and 147 of Maps, in the office of the County Recorder of Los Angeles County, shown as Parcel 5 on Licensed Surveyor's Map filed in book 15, Page 1 of Record of Surveyor's the said County Recorder.

Surveys, in the office of the said County Recorder. By the execution of the within deed, the grantor herein con-

sents to the establishment of a public street easement over the North 30 feet and the East 30 feet of the North 662.29 feet of the East half of the South half of Lot 2 of said Tract No. 1336 and hereby subordinates to said public street easement any private rights of ingress, egress and/or public utilities that grantor may own or enjoy therein.

Accepted by City of Los Angeles, April 23, 1953 Copied by Rodriguez, June 18, 1953; Cross Referenced by

Recorded in Book 41552 Page 224, O.R., April 23, 1953; #2429 Grantor: John C. Skeehan and Edith D. Skeehan, h/w Grantee: <u>City of Los Angeles</u> Nature of Conveyance: Permanent Easement Date of Conveyance: March 10, 1953

Granted for:

Public Street Purposes The easterly 30 feet of that portion of Lot 2, Tract No. 1336, as per map recorded in Book 18, Pages 146 and 147 of Maps, in the office of the County Recorder of Los Angeles County, shown as Parcel 6, on Licensed Surveyor's Map filed in Book 15, Page 1 of Record of Description:

Surveys, in the office of said County Recorder. By the execution of the within deed, the grantor herein con-sents to the establishment of a public street easement over the North 30 feet and the East 30 feet of the North 662.29 feet of the East half of the South half of Lot 2 of said Tract No. 1336 and hereby subordinates to said public street easement any private rights of ingress, egress and/or public utilities that grantor may own or enjoy therein.

Accepted by City of Los Angeles, April 23, 1953 Copied by Rodriguez, June 18, 1953; Cross Referenced by

Recorded in Book 41587 Page 443, O.R., April 28, 1953; #3632 RESOLUTION WHEREAS, Lots 47, 48 and 49, Tract No. 17855, recorded in Book Pages 40 and 41, of Maps, Records of Los Angeles County, were offered for dedication for public use for street purposes by said Tract, the dedication to be completed at such time as the Council shall accept the same forpublic street purposes: NOW THEREFORE BE IT RESOLVED, that the former action of the City Council in rejecting said offer to dedicate is hereby rescinded and that the City of Los Angeles hereby accepts said lots 47, 48 and 49, Tract No. 17855, as public street, to be known as Varna Avenue; and 449 and Adopted by the Council of the City of Los Angeles, April 10, 1953. Copied by Rodriguez, June 24, 1953; Cross Referenced by Recorded in Book 41590 Page 283, O.R., April 28, 1953; #3633 Grantor: Inez Kendall Wallace, as Administratrix of the Estate of Richard G. Wallace, also known as R. G. Wallace, deceased Grantee: <u>City of Los Angeles</u> Nature of Conveyance: Easement (Permanent) Date of Conveyance: November 24, 1952 Granted for: <u>Public Street Purposes</u> Description: The North 30 feet of the West 94 feet of the East 497 feet of Lot 3 in Block 27 of Tract No. 2955, as per map recorded in Book 31, Pages 62 to 70, inclusive of Maps. Conditions not copied. Accepted by City of Los Angeles, April 28, 1953 Copied by Rodriguez, June 24, 1953; Cross Referenced by Recorded in Book 41599 Page 109, 0.R., April 29, 1953; #2679 RESOLUTION WHEREAS, Lot 1, Tract No. 13097, recorded in Book 306, Pages 44 and 45 of Maps, Records of Los Angeles County, was offered for dedication for public use for street purposes by said Tract, the dedication to be completed at such time as the Council shall accept the same for public street purposes; and NOW THEREFORE BE IT RESOLVED, that the former action of the City Council in rejecting said offer to dedicate is hereby rescinded and that the City of Los Angeles hereby accepts Lot 1, Tract No. 13097, as public street, the southerly 160 feet of said Lot be known as Cartwright Avenue, and the northerly 25 feet of said Lot to be known as <u>Victory Boulevard</u>, and Adopted by the Council of the City of Los Angeles, April 14, 1953 Recorded in Book 41599 Page 110, O.R., April 29, 1953; #2680 RESOLUTION WHEREAS, Lots 70 and 71, Tract No. 17464, recorded in Book 465, Pages 44 and 45, and Lots 137 and 138, Tract No. 17770, re-corded in Book 456, Pages 18 to 21, inclusive, all of Maps, records

of Los Angeles County, were offered for dedication to be completed at such time as the Council shall accept the same for public street

purposes; and NOW THEREFORE BE IT RESOLVED, that the former actions of the NOW THEREFORE BE IT RESOLVED, that the former actions of the City Council in rejecting said offers to dedicate are hereby re-scinded and that the City of Los Angeles hereby accepts said Lots 70 and 71, Tract No. 17464, and said Lots 137 and 138, Tract No. 17770, as public streets, said Lot 70 and the northerly 30 feet of said Lot 71, Tract No. 17464 to be known as Ratner Street, and the remainder of said Lot 71, Tract No. 17464 and said Lots 137 and 138, Tract No. 17770 to be known as Teesdale Avenue; and Adopted by the Council of the City of Los Angeles, April 14, 1953 Copied by Rodriguez, June 24, 1953; # Cross Referenced by

Recorded in Book 41601 Page 434, O.R., April 29, 1953; #3012 Grantor: Margaret F. Collins, a widow, and Joseph M. Jenson and Doris H. Jenson, h/w and Rowena H. Jenson, an unmarried woman

Grantee: City of Los Angeles Nature of Conveyance: Permanent Easement

Nature of Conveyance: Permanent Easement Date of Conveyance: March 18, 1953 Granted for: <u>Public Street Purposes</u> Description: All that portion of the northwesterly half of Wolf-skill Street, 60 feet wide, shown on map of the Porter Land & Water Co's Resurvey of the Town of San Fernando, recorded in Book 34, Pages 65 and 66 of Miscellaneous Records, in the office of the County Recorder of Los Angeles County, and vacated by order of the Board of Supervisors of said County, dated August 14, 1911, and filed in Road Book 13, Pages 33 in the office of said Board, lying between the southeasterly prolongations of the southwesterly line of Lot 1 in Block 119 and the northeasterly line of Lot 4 in Block 119 in said Porter Land & Water Co's Resurvey of the Town of San Fernando; said Porter Land & Water Co's Resurvey of the Town of San Fernando; Also,

. The northwesterly half of the southwesterly half of the common intersection of said Wolfskill Street, 60 feet wide, and Widney Street, 60 feet wide, as said common intersection is shown on said map and vacated by said order of the Board of Supervisors of said County. April Accepted by City of Los Angeles/29, 1953; Copied by Rodriguez, June 25, 1953; Cros

Cross Referenced by

Recorded in Book 41602 Page 423, 0.R., April 30, 1953; #1072 Harper & Reynolds Corporation, a/c Grantor: Grantee: <u>City of Los Angeles</u> Nature of Conveyance: Grant Deed Date of Conveyance: March 12, 1953 Granted for: (Public Purposes)

Parcel 1 Å parcel of land in the City of Los Angeles, County of Los Angeles, State of California, bounded Description: and described as follows:

Beginning at the most northerly corner of the land de-scribed in deed to the City of Los Angeles, recorded in Book 32728, Page 241 of Official Records, in the office of the County Recorder of Los Angeles County, being a point in the south-easterly line of North Main Street as shown on map of Tract No. 10769, recorded in Book 254, Pages 12 and 13 of Maps, in the office of said County Recorder; thence southeasterly along the north-

easterly line of said land described in deed to the City of Los Angeles, and along the northeasterly line of the land described in deed to the City of Los Angeles, recorded in Book 30738, Page 199 of Official Records, in the office of said County Recorder, to the north-westerly line of the land described in deed to the City of Los Angeles recorded in Book 30638, Page 254 of Official Records, in the office of said County Recorder; thence northeasterly and southeasterly along the northwesterly and northeasterly lines of said land de-scribed in deed recorded in Book 30638, Page 254, of Official Records, in the office of said County Recorder, to a point in the northwesterly line of Los Angeles Street; thence northeasterly along said last mentioned northwesterly line to the southwesterly line of the land mentioned northwesterly line to the southwesterly line of the land described in deed to Joseph Mesmer Company, recorded in Book 16791, Page 108 of Official Records, in the office of said County Recorder; thence northwesterly along said southwesterly line and continuing in thence northwesterly along said southwesterly line and continuing in a general westerly direction along the line described in said deed recorded in Book 16791, Page 108, Official Records, in the office said deed recorded in Book 16791, Page 108, Official Records, in the office of said County Recorder, to the southeasterly line of the land conveyed in deed to Howard Kwan and Mary Kwan, recorded in Book 32067, Page 276, of Official Records, in the office of said County Recorder; thence southwesterly and northwesterly along the south-easterly and southwesterly lines of said land of Howard and Mary Kwan, to the southeasterly line of North Main Street; thence south-westerly along said last mentioned southeasterly line to the point of beginning.

Westerly along said last mentioned southeasterly line to the point of beginning. <u>Parcel 2:</u> All those portions of Lots 1 to 6, inclusive, Block 4, Subdivision of The Pryor Tract of Land, as per map recorded in Book 2, Page 634 of Miscellaneous Records, in the office of the County Recorder of Los Angeles County, described in deed to Harper & Reynolds Corporation, recorded in Book 7205, Page 336 of Official Records, in the office of said County Recorder. Accepted by City of Los Angeles, April 28, 1953 Copied by Rodriguez, June 26, 1953; Cross Referenced by

## Recorded in Book 41610 Page 168, O.R., April 30, 1953; #3116

#### RESOLUTION

WHEREAS, Lots 127, 128 and 129, Tract No. 15577, recorded in Book 369, Pages 4, 5 and 6, of Maps, Records of Los Angeles County, were offered for dedication for public use for street purposes by said Tract, the dedication to be completed at such time as the Council shall accept the same for public street purposes; and NOW THEREFORE BE IT RESOLVED, that the former action of the City Council in rejecting said offer to dedicate is hereby rescinded and

Council in rejecting said offer to dedicate is hereby rescinded and that the City of Los Angeles hereby accepts said Lot 128, the south-erly 188.65 feet of said Lot 127 and the northerly 132.50 feet of said Lot 129, Tract No. 15577, as public street, to be known as Ostrom Avenue, and

Adopted by Council of the City of Los Angeles, April 13, 1953 Copied by Rodriguez, June 26, 1953; Cross Referenced by

Recorded in Bock 41636 Page 423, O.R., May 4, 1953; #2832

# RESOLUTION

WHEREAS, Lots 23 and 24, Tract No. 17428, recorded in Bock 444, Pages 18 and 19 of Maps, Records of Los Angeles County, were offered for dedication for public use for street purposes by said Tract, the dedication to be completed at such time as the Council shall accept

the same for public street purposes; and NOW THEREFORE BE IT RESOLVED, that the former action of the City Council in rejecting said offer to dedicate is hereby rescinded and that the City of Los Angeles hereby accepts said Lots 23 and 24, Tract No. 17428, as public street, to be known as Sunburst Street, and

Adopted by the Council of the City of Los Angeles, April 13, 1953 Copied by Rodriguez, June 30, 1953; Cross Referenced by

Recorded in Book 41636 Page 443, O.R., May 4, 1953; #2833 Grantor: Robert J. Ganey, a married man, who acquired title as a single man, and Lucille F. Ganey, a married woman, as

tenants in common

Grantee: <u>City of Los Angeles</u> Nature of Conveyance: Permanent Easement

Date of Conveyance: April 13, 1953 Granted for: <u>Public Alley Purposes</u> Description: The southeasterly 20 feet of Lot 93, Tract No. 6903, as per map recorded in Book 80, Page 40 of Maps, in the office of the County Recorder of Los Angeles County, excepting therefrom, that portion thereof described in deed recorded in Book, 40176, Page 236 of Official Records, in the office of said County Recorder. Accepted by City of Los Angeles, May 4, 1953 Copied by Rodriguez, June 30, 1953; Cross Referenced by

Recorded in Book 41636 Page 430, 0.R., May 4, 1953; #2834 Dorothy Paonessa, a married woman, as her separate property <u>City of Los Angeles</u> Grantor:

Grantee: Nature of Conveyance: Permanent Easement

Nature of Conveyance: Permanent Easement Date of Conveyance: April 2, 1953 Granted for: <u>Public Alley Purposes</u> Description: All that portion of that certain parcel of land in Lot 93, Tract No. 6903, as per map recorded in Book 80, Page 40 of Maps, in the office of the County Re-corder of Los Angeles County, described in deed re-corded in Fook 40176, Page 236 of Official Records, in the office of said County Recorder, included within the south-easterly 20 feet of said Lot 93; also the southeasterly 20 feet of Lot 94, of said Tract No. 6903.

Lot 94, of said Tract No. 6903.

Accepted by City of Los Angeles, May 4, 1953 Copied by Rodriguez, June 30, 1953; Cross Referenced by

E-122-

EOC	
	<b>x</b> (2)
Recorded in Bock 41636 Fage 435, O.R., May 4, 1953; #2835 Grantor: Earl Malmrose and Dorothy E. Malmrose, h/w	
Grantee: <u>City of Los Angeles</u> Nature of Conveyance: Permanent Easement Date of Conveyanc e: April 2, 1953	
Granted for: Public Alley Purposes	
Decerintion. The southeasterly 20 feet of Lot 95. Tract No. 0903.	
as per map recorded in Book 30, page 40 of Maps, in the office of the County Recorder of Los Angeles County.	
Accented by City of Los Angeles, May 4, 1953	H Star
Copied by Rodriguez, June 30, 1953; Cross Referenced by	Y'a
	N.
Recorded in Book 41636 Page 439, O.R., May 4, 1953; #2836	
Grantor: Max Aaronson and Lillian Aaronson, h/w Grantee: <u>City of Los Angeles</u>	
Nature of Conveyance: Permanent Easement	
Date of Conveyance: April 11, 1953	
Granted for: Public Alley Purposes	
Description: The southeasterly 20 feet of Lot 97 Tract No. 6903, as per map recorded in Eook 80, Page 40 of Maps, in the	V
office of the County Recorder of Los Angeles County.	
Accepted by City of Los Angeles. May 4, 1953	
Accepted by City of Los Angeles, May 4, 1953 Copied by Rodriguez, June 30, 1953; Cross Referenced by	
	7.4
	N N
Recorded in Book 41638 Page 356, 0.R., May 4, 1953; #2837	
Grantor: Leland L. Pickering and Elwood E. Pickering	
Grantee: <u>City of Los Angeles</u> Nature of Conveyance: Permanent Easement	
Date of Conveyance: April 5, 1953	
Granted for: Public Street Purposes	
Description: A permanent easement and right of way for public stre	₽Û-
purposes in, over, along, upon and across all that parcel of land situate and lying in the city and	t
county of Los Angeles.	
Described as follows, to wit:	
All that portion of Lot 21 Tract 1875, in the city of Los Ange	les,
County of Los Angeles as recorded in book 19 page 38 of maps. Bounded and described as follows:	
Beginning at the southeasterly corner of said Lot; thence west	201
erly along the southerly line of said Lot a distant of 270 feet mor	
or less to the easterly line of the westerly 995 feet of said Lot;	
thence northerly along said easterly line to the northerly line of	
the southerly 30 feet of said Lot; thence easterly along said north erly line 225 feetmore or less to a point of tangency in a curve	Ţ
concave to the northwest, having a radius of 20 feet and being tang	ent 🗸
at its point of ending to the westerly line of the easterly 25 feet	V
of said Lot; thence northeasterly along said curve and arc distance of 31.42 feet to said point of ending in said westerly line; thence	۰. ۲
easterly at right angles to said westerly line a distant of 25 feet	
to said easterly line of Lot 21; thence southerly along said easter	Ly
line 50 feet more or less to the point of beginning.	
Conditions not copied. Accepted by City of Los Angeles, May 4, 1953	
Copied by Rodriguez, June 30, 1953; Cross Referenced by	
	$\sim$
	$\bigcirc$

; ;

Recorded in Book 41638 Page 399, O.R., May 4, 1953; #2843 Grantor: Jack M. Christopher and Edith G. Christopher, h/w Grantee: <u>City of Los Angeles</u> Nature of Conveyance: Permanent Easement F.M. 20075-1 Date of Conveyance: March 10, 1953 Granted for: <u>Public Street Purposes</u> Granted for: <u>Public Street Purposes</u> Description: All that portion of that certain parcel of land in Lot 9, Block 29, Los Angeles Land and Water Co's sub-division of a part of Maclay Rancho, as per map re-corded in Book 3, Pages 17 and 18 of Maps, in the office of the County Recorder of Los Angeles County, conveyed to Jack M. Christopher and Edith G. Christopher by deed recorded in Book 25729, Page 136, of Official Records, in the office of said County Recorder, included in a strip of land, 100 feet wide, lying 50 feet on each side of the northeasterly prolongation of the center line of that portion of Sunland Boulevard, shown as Tomah Avenue, 80 feet wide, on map of Tract No. 6929, recorded in Book 74, Pages 51 and 52 of Maps, in the office of said County Recorder; Except any portion within the lines of any public street. Accepted by City of Los Angeles, May 4, 1953 Copied by Rodriguez, June 30, 1953; Cross Referenced by Recorded in Book 41638 Page 413, O.R., May 4, 1953; #2844 Grantor: Evan S. Tobey, a single man, and Dian Kent, a married woman Grantee: <u>City of Los Angeles</u> Nature of Conveyance: Permanent Easement Date of Conveyance: January 8, 1953 Granted for: <u>Public Street Purposes</u> Description: The Easterly 15 feet of that portion of Lot 155, Property of the Lankershim Ranch Land & Water Co as per map recorded in Book 31, Pages 39 to 44, in-clusive, of Miscellaneous Records, in the office of the County Recorder of Los Angeles County, described in deed to Evan S. Tobey and Dian Kent, recorded in Book 14098, Page 242, of Official Records, in the office of the County Recorder of said County. Accepted by City of Los Angeles, May 4, 1953 Copied by Rodriguez, June 30, 1953; Cross Referenced by Recorded in Book 41650 Page 344, 0.R., May 5, 1953; #3489 RESOLUTION WHEREAS, Lots 64, 65 and 66, Tract No. 17845, recorded in Book 439, Pages 24 and 25, of Maps, Records of Los Angeles County, were offered for dedication for public use for street purposes by said Tract, the dedication to be completed at such time as the Council shall accept the same for public street purposes; and NOW THEREFORE BE IT RESOLVED, that the former action of the Now THEREFORE RE IT RESOLVED, that the former action of the City Council in rejecting said offer to dedicate is hereby rescinded and that the City of Los Angeles hereby accepts said Lots 64, 65 and 66, Tract No. 17845, as public street, said Lots 64 and 65, Tract No. 17845, to be known as Bevis Avenue, said Lot 66, Tract No. 17845, to be known as Kester Avenue; and Adopted by Council of the City of Los Angeles, April 17, 1953. Copied by Rodriguez, July 1, 1953; Cross Referenced by E-122

287

288 Recorded in Book 41651 Page 256, C.R., May 5, 1953; #3491 Grantor: John C. Uglow and Fay Uglow, h/w Grantee: <u>City of Los Angeles</u> Nature of Conveyance: Permanent Easement Nature of Conveyance: Permanent Easement Date of Conveyance: March 27, 1953 Granted for: <u>Public Street Purposes</u> Description: All that portion of the southerly 20 feet of the north-erly 66C feet of Lot 193, Tract No. 1000, Sheet 3, as per map recorded in Bock 19, Page 3 of Maps, in the office of the County Recorder of Los Angeles County, lying westerly of a line parallel with and distant 207 feet easterly, measured along the north**erly** line of said lot, from the westerly line of said lot. Accepted by City of Los Angeles, May 5, 1953 Copied by Rodriguez, July 1, 1953; Cross Referenced by Recorded in Book 41651 Page 288, O.R., May 5, 1953; #3493 Grantor: Vinson A. Soderberg, a married man, who acquired title as Vinson A. Soderberg, an unmarried man, and Pauline P. Soderberg, h/w Grantee: <u>City of Los Angeles</u> Nature of Conveyance: February 25, 1953 Granted for: <u>Public Street Purposes</u> Description: The southerly 30 feet of the northerly 660 feet of the easterly 108.60 feet of that portion of Lot 193, Tract No. 1000, Sheet 3, as permap recorded in Bock 19, Page 3 of Maps, in the office of the County Recorder of Los Angeles County lying westerly of a line parallel with and distant 315.60 feet easterly, measured along the northerly line of said lot, from the westerly line of said lot. Accepted by City of Los Angeles, May 5, 1953 Copied by Rodriguez, July 1, 1953; Cross Referenced by Soderberg, h/w Recorded in Book 41651 Page 292, O.R., May 5, 1953; #3494 Grantor: Louis Benvenuto and Hilda Benvenuto, h/w Grantor: Louis Benvenuto and Hilda Benvenuto, h/w Grantee: <u>City of Los Angeles</u> Nature of Conveyance: Permanent Easement Date of Conveyance: January 29, 1953 Granted for: <u>Public Street Purposes</u> Description: The southerly 30 feet of the easterly 100 feet of the westerly 415.60 feet of the northerly 660 feet of Lot 193, Tract No. 1000, Sheet 3, as per map recorded in Book 19, Page 3 of Maps, in the office of the County Recorder of Los Angeles County. Accepted by City of Los Angeles, May 5, 1953 Copied by Rodriguez, July 1, 1953; Cross Referenced by Recorded in Book 41651 Page 324, O.R., May 5, 1953; Grantor: Robert Lee Williams and Gladys Williams, Grantee: City of Los Angeles 1953; #3495 h/wCity of Los Angeles Grantee: Nature of Conveyance: Permanent Easement Date of Conveyance: February 6, 1953 Granted for: <u>Public Street Purposes</u> Description: The southerly 30 feet of the northerly 660 feet of that portion of Lot 193, Tract No. 1000, Sheet 3, as

per map recorded in Book 19, Page 3 of Maps, in the office of the County Recorder of Los Angeles County, lying westerly of the southerly prolongation of the westerly line of Lot 7, Tract No. 10930, as per map recorded in Book 194, Pages 16 and 17 of Maps, in the office of said County Recorder, and easterly of a line parallel with and distant 315.60 feet easterly, measured along the northerly line of said lot. 193 feet easterly, measured along the northerly line of said lot, 193 from the westerly line of said lot 193; Excepting therefrom, the westerly 100 feet and the easterly 100 feet thereof. Accepted by City of Los Angeles, May 5, 1953 Copied by Rodriguez, July 1, 1953; Cross Referenced by Recorded in Book 41651 Page 335, O.R., May 5, 1953; #3496 Grantor: Gabriel F. Spinelli and Audrey F. Spinelli, h/w Grantee: <u>City of Los Angeles</u> Nature of Conveyance: Permanent Easement Nature of Conveyance: Permanent Easement Date of Conveyance: February 5, 1953 Granted for: <u>Public Street Purposes</u> Description: The southerly 30 feet of the northerly 660 feet of the easterly 100 feet of that portion of Lot 193, Tract No. 1000, Sheet 3, as per map recorded in Book 19, Page 3 of maps, in the office of the County Recorder of Los Angeles County; lying westerly of the southerly prolongation of the westerly line of Lot 7, Tract No. 10930, as per map recorded in Book 194, Pages 16 and 17 of Maps, in the office of said County Recorder. Accented by City of Los Angeles. May 5, 1953 Accepted by City of Los Angeles, May 5, 1953 Copied by Rodriguez, July 1, 1953; Cross Referenced by Recorded in Book 41651 Page 340, O.R., May 5, 1953; #3497 Grantor: Lloyd Clark and Mary Clark, h/w Grantee: <u>City of Los Angeles</u> Nature of Conveyance: Permanent Easement Nature of Conveyance: Permanent Easement Date of Conveyance: March 31, 1953 Granted for: <u>Public Street Purposes</u> Description: The southerly 30 feet of the northerly 660 feet of the westerly 93 feet of that portion of Lot 193, Tract No. 1000, Sheet 3, as per map recorded in Book 19, Page 3 of Maps, in the office of the County Recorder of Los Angeles County, lying easterly of the southerly prolongation of the westerly line of Lot 7, Tract No. 10930, as per map recorded in Book 194, Pages 16 and 17 of Maps, in the office of said County Recorder. said County Recorder. Accepted by City of Los Angeles, May 5, 1953 Copied by Rodriguez, July 1, 1953; Cross Referenced by Recorded in Book 41651 Page 354, O.R., May 5, 1953; #3499 Grantor: Milton Hoisch and Ida Hoisch, h/w Grantee: <u>City of Los Angeles</u> Nature of Conveyance: Permanent Easement Date of Conveyance: February 4, 1953 Granted for: <u>Public Street Purposes</u> Description: The southerly 30 feet of the easterly 93 feet of the westerly 186 feet of the northerly 660 feet of thet portion of Lot 193, Tract No. 1000, Sheet 3, as per E-122

map recorded in Book 19, Page 3 of Maps, in the office of the County Recorder of Los Angeles County, lying easterly of the southerly prolongation of the westerly line of Lot 7, Tract No. 10930, **as** per map recorded in Book 194, Pages 16 and 17 of Maps, in the office of said County Recorder. Accepted by City of Los Angeles, May 5, 1953 Copied by Rodriguez, July 1, 1953; Cross Referenced by Recorded in Book 41651 Page 386, O.R., May 5, 1953; #3500 Grantor: Gene Porter, a single woman Grantee: <u>City of Los Angeles</u> Nature of Conveyence: Percent Federert Nature of Conveyance: Permanent Easement Nature of Conveyance: Permanent Easement Date of Conveyance: April 10, 1953 Granted for: <u>Public Street Purposes</u> Description: The southerly 30 feet of the northerly 660 feet of that portion of Lot 193, Tract No. 1000, Sheet 3, as per map recorded in Book 19, Page 3 of Maps, in the office of the County Recorder of Los Angeles County, lying easterly of a line parallel with and distant 186 feet easterly, measured at right angles from the southerly prolongation of the westerly line of Lot 7, Tract No. 10930, as per map recorded in Book 194, Pages 16 and 17 of Maps, in the office of said County Recorder; Recorder; Excepting therefrom, those portions included in the land de-scribed in deeds to Jacob Orwitz, recorded in Book 3487, Page 304, and in Book 3831, Page 182 of Official Records, in the office of said County Recorder. Accepted by City of Los Angeles, May 5, 1953 Copied by Rodriguez, July 1, 1953; Cross Referenced by Recorded in Book 41647 Page 419, O.R., May 5, 1953; #3501 Grantor: Harry Holtzman and Ethel Holtzman, h/w <u>City of Los Angeles</u> Grantee: Grantee: <u>City Of Dos America</u> Nature of Conveyance: Permanent Easement Date of Conveyance: February 5, 1953 Granted for: <u>Public Street Purposes</u> Description: All that portion of Lot 193, Tract No. 1000, Sheet 3, as per map recorded in Book 19, Page 3 of Maps, in the office of the County Recorder of Los Angeles County, bounded and described as follows: bounded and described as follows: Beginning at the intersection of the easterly line of said lot (shown as the westerly line of Encino Avenue, 50 feet wide on said map), with the southerly line of the northerly 630 feet of said lot; thence westerly along said southerly line to a point of tangency in a curve concave to the northwest having a radius of 20 feet and being tangent at its point of ending to a line parallel with and distant 15 feet vesterly measured at right angles from said easterly line; thence northeasterly along said curve, an arc distance easterly line; thence northeasterly along said curve, an arc distance of 31.46 feet to said point of ending in said parallel line; thence easterly at right angles to said parallel line 15 feet to said east-erly line; thence southerly along said easterly line to the point of beginning. Accepted by City of Los Angeles, May 5, 1953 Copied by Rodriguez, July 1, 1953; Cross Referenced by

Recorded in Book 41647 Page 425, O.R., May 5, 1953; #3502 Grantor: Olaf G. Johnson and Helen M. Johnson, h/w Grantee: <u>City of Los Angeles</u> Nature of Conveyance: Permanent Easement Date of Conveyance: March 16, 1953 Granted for: <u>Public Street Purposes</u> Description: The southerly 30 feet of the northerly 690 feet of Lot 193, Tract No. 1000, Sheet 3, as per map recorded in Book 19, Page 3 of Maps, in the office of the County Recorder of Los Angeles County; Except, that portion lying easterly of the westerly line of the land described in deed to Jacob Orwitz, recorded in Book 3487, Page 304, of Official Records, in the office of said. County Recorder. Conditions not conicd Conditions not copied. Accepted by City of Los Angeles, May 5, 1953 Copied by Rodriguez, July 1, 1953; Cross Referenced by Recorded in Book 41650 Page 210, O.R., May 5, 1953; #3503 Grantor: Frank M. Thomas Jr. and Mary Ellen Thomas, h/w Grantee: <u>City of Los Angeles</u> Nature of Conveyance: Permanent Easement Nature of Conveyance: Fermanent Easement Date of Conveyance: February 19, 1953 Granted for: <u>Public Street Purposes</u>e Description: The southerly 30 feet of the northerly 690 feet of Lot 193, Tract No. 1000, Sheet 3, as per map recorded in Book 19, Page 3 of Maps, in the office of the County Recorder of Los Angeles County; Except, that portion lying easterly of the westerly line of the land described in deed to Jacob Orwitz, recorded in Book 3437, Page 304, of Official Records, in the office of said County Recorder. Conditions not conied. Conditions not copied. Accepted by City of Los Angeles, May 5, 1953 Copied by Rodriguez, July 1, 1953; Cross Referenced by Recorded in Book 41650 Page 256, C.R., May 5, 1953; #3504 Grantor: Frank L. Chabot and Adelaide B. Chabot, h/w Grantee: <u>City of Los Angeles</u> Grantee: Grantee: <u>City of Los Angeles</u> Nature of Conveyance: Permanent Easement Date of Conveyance: February 9, 1953 Granted for: <u>Public Street Purposes</u> Description: The southerly 30 feet of the northerly 690 feet of Lot 193, Tract No. 1000, Sheet 3, as per map recorded in Book 19, Page 3 of Maps, in the office of the County Recorder of Los Angeles County; Except, that portion lying easterly of the westerly line of the land described in deed to Jacob Crwitz, recorded in Book 3487, Page 304, of Official Records, in the office of said County Recorder. Recorder. Conditions not copied. Accepted by City of Los Angeles, May 5, 1953 Copied by Rodriguez, July 1, 1953; Cross Referenced by E-122

292 Recorded in Book 41650 Page 262, C.R., May 5, 1953; #3505 Grantor: Marshall E. Chabot and Martha H. Chabot, h/w Grantes: <u>City of Los Angeles</u> Nature of Conveyance: Permanent Easement Date of Conveyance: February 5, 1953 Granted for: <u>Public Street Purposes</u> Description: The scutherly 30 feet of the northerly 690 feet of Lot 193, Tract No. 1000, Sheet 3, as per map recorded in Book 19, Page 3 of Maps, in the office of the County Recorder of Los Angeles County; Except, that portion lying easterly of the Westerly line of the Land described in deed to Jacob Crwitz, recorded in Book 3487, Page 304, of Official Records, in the office of said County Recorder. Conditions not copied. Conditions not copied. Accepted by City of Los Angeles, May 5, 1953 Copied by Rodriguez, July 1, 1953; Cross Referenced by Recorded in Book 41650 Page 266, O.R., May 5, 1953; #3506 Grantor: John Francis Foley and Grace Foley, h/w City of Los Angeles Grantee: Nature of Conveyance: Permanent Easement Nature of Conveyance: Permanent Easement Date of Conveyance: March 31, 1953 Granted for: <u>Public Street Purposes</u> Description: The southerly 30 feet of the northerly 690 feet of Lot 193, Tract No. 1000, Sheet 3, as per map recorded in Book 19, Page 3 of Maps, in the office of the County Recorder of Los Angeles County; Except, that portion lying easterly of the westerly line of the land described in deed to Jacob Orwitz, recorded in Book 3487, Page 304, of Official Records, in the office of said County Recorder. Conditions not conied. Conditions net copied. Accepted by City of Los Angeles, May 5, 1953; Cross Referenced by Copied by Rodriguez, July 1, 1953; Cross Referenced by Recorded in Book 41650 Page 399, O.R., May 5, 1953; #3507 Grantor: Betty Grant Stone, a widow, who acquired title as Betty Grant Strickland, an unmarried woman Grantee: <u>Citu of Los Angeles</u> Nature of Conveyance: Permanent Easement Date of Conveyance: March 31, 1953 Granted for: <u>Public Street Purposes</u> Description: The southerly 30 feet of the northerly 690 feet of Lot 193. Tract No. 1000. Sheet 3. as per man recorded in Description: The southerly 30 feet of the northerly 690 feet of how 193, Tract No. 1000, Sheet 3, as per map recorded in Book 19, Page 3 of Map's, in the office of the County Recorder of Los Angeles County; Except, that portion lying easterly of the westerly line of the land described in deed to Jacob Crwitz, recorded in Book 3487, Page 304, of Official Records, in the office of said County Recorder. Conditions not copied. Accepted by City of Los Angeles, May 5, 1953 Copied by Rodriguez, July 1, 1953; Cross Referenced by

Recorded in Book 41650 Page 406, O.R., May 5, 1953; #3508 Grantor: Norman J. Bose, a single man Grantee: <u>City of Los Angeles</u> Nature of Conveyance: Permanent Easement Nature of Conveyance: Permanent Easement Date of Conveyance: February 18, 1953 Granted for: <u>Public Street Purposes</u> Description: The southerly 30 feet of the northerly 690 feet of Lot 193, Tract No. 1000, Sheet 3, as per map recorded in Book 19, Page 3 of Maps, in the office of the County Pagender of Los Angelos County Lin BOOK 19, Page 3 of Maps, in the office of the County Recorder of Los Angeles County; Except, that portion lying easterly of the westerly line of the land described in deed to Jacob Orwitz, recorded in Book 3487, Page 304, of Official Records, in the office of said County Recorder. Conditions not copied. Accepted by City of Los Angeles, May 5, 1953; Copied by Rodriguez, July 1, 1953; Cross Referenced by Recorded in Book 41650 Page 411, O.R., May 5, 1953; #3509 Grantor: George C. Hrach and Dorothy R. Hrach, h/w <u>City of Los Angeles</u> Grantée: Nature of Conveyance: Permanent Easement Nature of Conveyance: Permanent Hasement Date of Conveyance: February 5, 1953 Granted for: <u>Public Street Purposes</u> Description: The southerly 30 feet of the northerly 690 feet of Lot 193, Tract No. 1000, Sheet 3, as per map recorded in Book 19, Page 3 of Maps, in the office of the County Recorder of Los Angeles County; Except, that portion lying easterly of the westerly line of the land described in deed to Jacob Orwitz, recorded in Book 3487 Page 301 of Official Becords in the office of said Book 3487, Page 304, of Official Records, in the office of said County Recorder. Conditions not copied. Accepted by City of Los Angeles, May 5, 1953 Copied by Rodriguez, July 1, 1953; Cross Referenced by Recorded in Book 41672 Page 61, O.R., May 7, 1953; #2926 Grantor: Charles Peter Horan, a widower Grantee: <u>City of Los Angeles</u> Nature of Conveyance: Permanent Easement Nature of Conveyance: Permanent Hagement Date of Conveyance: March 21, 1953 Oranted for: <u>Public Street Purposes</u> Description: The easterly 30 feet of that portion of Lot 2, Tract No. 1336, as per map recorded in Book 18, Pages 146 and 147 of Maps, in the office of the County Recorder of Los Angeles County, shown as Parcel 8 on Licensed Surveyor's Map filed in Book 15, Page 2 of Record of Surveys, in the office of said County Recorder; Surveys, in the office of said County Recorder; Also, All that portion of said Lot 2, bounded and described as follows Beginning at the intersection of the northerly line of said lot with the westerly line of the easterly 30 feet of said lot; thence southerly along said westerly line 36.98 feet to a point of tangency in a curve concave to the southwest having a radius of 20 feet and being tangent at its point of ending to the southerly line of the northerly 17 feet of said lot; thence northwesterly along said curve an arc distance of 31.41 feet to said point of ending in said southerly line; thence northerly at right angles to said southerly E-122

Al T.

Description:

line 17 feet to said northerly line of Lot 2; thence easterly along said northerly line19.98 feet to the point of beginning. "By the execution of the within deed, the grantor herein con-sents to the establishment of a public street easement over the North 15 feet, the East 30 feet and the South 30 feet of the North half of the East half of Lot 2 of said Tract No. 1336 and hereby sub ordinates to said public street easement any private rights of ingress, egress and/or public utilities that grantor may own or enjoy therein." Accepted by City of Los Angeles, May 7, 1953 Copied by Rodriguez, July 3, 1953; Cross Referenced by

Recorded in Book 41672 Page 79, O.R., May 7, 1953; #2929 Grantor: Clarence F. Matthews, an unmarried man, and Kathryn J.

Wilder, a widow Grantee: <u>City of Los Angeles</u> Nature of Conveyance: Permanent Easement Granted for:

Date of Conveyance: April 15, 1953 Granted for: <u>Public Street Purposes</u> Description: All that portion of that certain parcel of land in Lot 71, Tract No. 1000, as per map recorded in Book 19, Pages 1 to 34, inclusive, of Maps, in the office of the County Recorder of Los Angeles County, conveyed

to Betty Jane Carruth by deed recorded in Book 24388, Page 404 of Official Records, in the office of said County Recorder, included within a strip of land, 30 feet wide, lying easterly of and contiguous to the easterly line of Tract No. 9821, as per map re-corded in Book 145, Pages 11 and 12 of Maps, in the office of said County Recorder, and extending from the northerly line of said Lot 71 to the northerly line of the southerly 660 feet of said Lot 71. Accepted by City of Los Angeles, May 7, 1953; Copied by Rodriguez, July 3, 1953; Cross Referenced by

Torrens Doc. 7304-V, Entered on Cert. MW-6847, May 7, 1953 Recorded in Book 41665 Page 368, O.R., May 7, 1953; #2925 Grantor: Los Angeles City High School District of Los Angeles City of Los Angeles Grantee: Nature of Conveyance: Easement.

Date of Conveyance: February 3, 1953. Granted for: <u>Public Street Purposes</u> Description: Lot 3 of Tract No. 11432, as per map recorded in Book 224, Pages 33 and 34 of Maps, in the office of the County Recorder of Los Angeles County.

Also, Lot 4 of Tract No. 11432, as per map.recorded in Book 224, Pages 33 and 34 of Maps, in the office of the County Recorder bf Los Angeles County.

Said Lot 3 above described is registered under the provisions of the Land Title Act.

Accepted by City of Los Angeles, April 16, 1953 Copied by Rodriguez, July 3, 1953; Cross Referenced by

Recorded in Book 41690 Page 333, O.R., May 11, 1953; #2401

## RESOLUTION

WHEREAS, Lots 165, 166 and 167, Tract No. 16913, recorded in Book 408, Pages 32, 33 and 34, of Maps, Records of Los Angeles County, were offered for dedication for public use for street pur-poses by said Tract, the dedication to be completed at such time as the Council shall accept the same for public street purposes: NOW THEREFORE BE IT RESOLVED, that the former action of the City Council in rejecting said offer to dedicate is hereby rescinded and that the City of Los Angeles hereby accepts said Lots 165, 166 and the westerly 348.20 feet of said Lot 167, Tract No. 16913, as public street, to be known as Hart Street; and Adopted by the Council of the City of Los Angeles, April 22,1953 Copied by Rodriguez, July 7, 1953; Cross Referenced by

# Recorded in Book 41690 Page 334, O.R., May 11, 1953; #2402

### RESOLUTION

WHEREAS, Lots 313 to 323, inclusive, Tract No. 18031, recorded in Book 471, Pages 6 to 12, inclusive, of Maps, Records of Los Angeles County, were offered for dedication for public use for street purposes by said Tract, the dedication to be completed at such time as the Council shall accept the same for public street such time as the Council shall accept the same for public street purposes; and

NOW, THEREFORE BE IT RESOLVED, that the former action of the City Council in rejecting said offer to dedicate is hereby rescinded and that the City of Los Angeles hereby acceptssaid Lots 313 to 323, inclusive, Tract. No. 18031, as public street, said Lot 313 to be known as Hart Street and said Lots 314 to 323, inclusive, to be known as Delco Avenue; and Adopted by Council of the City of Los Angeles, April 22, 1953. Copied by Rodriguez, July 7, 1953; Cross Referenced by

Recorded in Book 41690 Page 337, O.R., May 11, 1953; #2403

#### RESOLUTION

WHEREAS, that certain parcel of land, being part of Lots 4 and 5, Tract No. 12827, recorded in Book 250, Pages 41 and 42, of Maps, Records of Los Angeles County, and designated as "Future Street" thereon, was offered for dedication for public use for street pur-poses by said Tract, the dedication to be completed at such time as the Council shall accept the same for public street purposes; and NOW THEREFORE BE: IT RESOLVED, that the former action of the City Council in rejecting said offer to dedicate is hereby rescinded and that the City of Los Angeles hereby accepts said certain parcel of land in Lots 4 and 5 designated as "Future Street" on map of said Tract No. 12827 as a public street, to be known as Jalmia Way, and Adopted by the Council of the City of Los Angeles, April 23, 1953. Copied by Rodriguez, July 7, 1953; Cross Referenced by Copied by Rodriguez, July 7, 1953; Cross Referenced by

Recorded in Book 41690 Page 396, O.R., May 11, 1953; #2404 Grantor:, Earl M. Hibbott and Genevieve M. Hibbott, h/w Grantee: City of Los Angeles Nature of Conveyance: Permanent Easement Date of Conveyance: April 10, 1953 Granted for: Public Street Purposes Description: All that portion of Lot 18, Tract No. 3558, as per map recorded in Book 42, Pages 9 and 10 of Maps, in the office of the County Recorder of Los Angeles County, bounded and described as follows:

Beginning at a point in the southerly line of said Lot 18, said point being distant 605.35 feet easterly, measured along said southerly line from the southwest corner of said Lot 18; thence northerly along a line parallel with the easterly line of said Lot 18 to a line parallel with and distant 30 feet northerly measured at right angles from said southerly line; thence easterly along said last mentioned parallel line to said easterly line; thence southerly along said easterly line to said southerly line; thence westerly along said southerly line to the point of beginning. Conditions not copied.

Accepted by City of Los Angeles, May 11, 1953 Copied by Rodriguez, July 7, 1953; Cross Referenced by

Recorded in Book 41690 Page 380, O.R., May 11, 1953; #2405 Grantor: Barbara Jo. Allen Morrell, a married woman, who acquired title as Barbara Jo. Allen, an unmarried woman

City of Los Angeles Grantee:

Nature of Conveyance: Permanent Easement Date of Conveyance: April 2, 1953 Granted for: Public Street Purposes

Description:

All that portion of Lot 18, Tract No. 3558, as per map recorded in Book 42, Pages 9 and 10 of Maps, in the office of the County Recorder of Los Angeles County, bounded and described as follows:

Beginning at a point in the southerly line of said Lot 18, said point being distant 605.35 feet easterly, measured along said southerly line from the southwest corner of said Lot 18; thence northerly along a line parallel with the easterly line of said Lot 18 to a line parallel with and distant 30 feet northerly measured at right angles from said southerly line; thence easterly along said last mentioned parallel line to said easterly line; thence southerly along said easterly line to said southerly line; thence westerly along said southerly line to the point of beginning. Accepted by City of Los Angeles, May 11, 1953 Copied by Rodriguez, July 7, 1953; Cross Referenced by.

Recorded in Book 41700 Page 443, O.R., May 12, 1953; #2713 Grantor: Los Angeles City School District Grantee: City of Los Angeles Nature of Conveyance: Easement Date of Conveyance: February 3, 1953 Granted for: Public Street Purposes Description: The easterly 5 feet of the East 1/2 of Lot 4316, Tract No. 3916, as per map recorded in Book 39, Page 64 of Maps, in the office of the County Recorder of Los Angeles County, said easterly 5 feet being also that portion of Lot 5, Tract No. 13637, as per map recorded in Book 328, Pages 14 and 15 of Maps, in the office of said county Recorder, lying northerly of the southerly 40 feet of said Lot 5; Also,

Also,

The easterly 5 feet of the East 1/2 of Lot 4317, said Tract No. 3916, said last mentioned easterly 5 feet being also the southerly 40 feet of Lot 5 in said Tract No. 13637;

Also, Lot 6 in said Tract No. 13637.

<u>Note:</u> The northerly portion of said Lot 5 was acquired by deed filed as Instrument No. 1667 J. Certificate No. T-298 in the office of the Registrar of Titles of said County.

The southerly portion of said Lot 5 was acquired by deed filed as Instrument No: 14922 I, Certificate No. 0-182. Accepted by City of Los Angeles, April 16, 1953 Copied by Rodriguez, July 8, 1953; Cross Referenced by

## Recorded in Book 41715 Page 187, O.R., May 13, 1953; #3264

#### RESOLUTION

WHEREAS, Lot 38, Tract No. 15676, recorded in Book 429, Pages 28 and 29, of Maps, Records of Los Angeles County, was offered for dedication for public use for street purposes by said Tract, the dedication to be completed at such time as the Council shall accept the same for public street purposes; and NOW THEREFORE BE IT RESOLVED, that the former action of the

NOW THEREFORE HE IT RESOLVED, that the former action of the City Council in rejecting said offer to dedicate is hereby rescinded and that the City of Los Angeles hereby accepts the westerly 267.07 feet of said Lot 38, Tract No. 15676 to be known as Clymer Street, and

Adopted by the Council of the City of Los Angeles, April 22, 1953. Copied by Rodriguez, July 9, 1953; Cross Referenced by

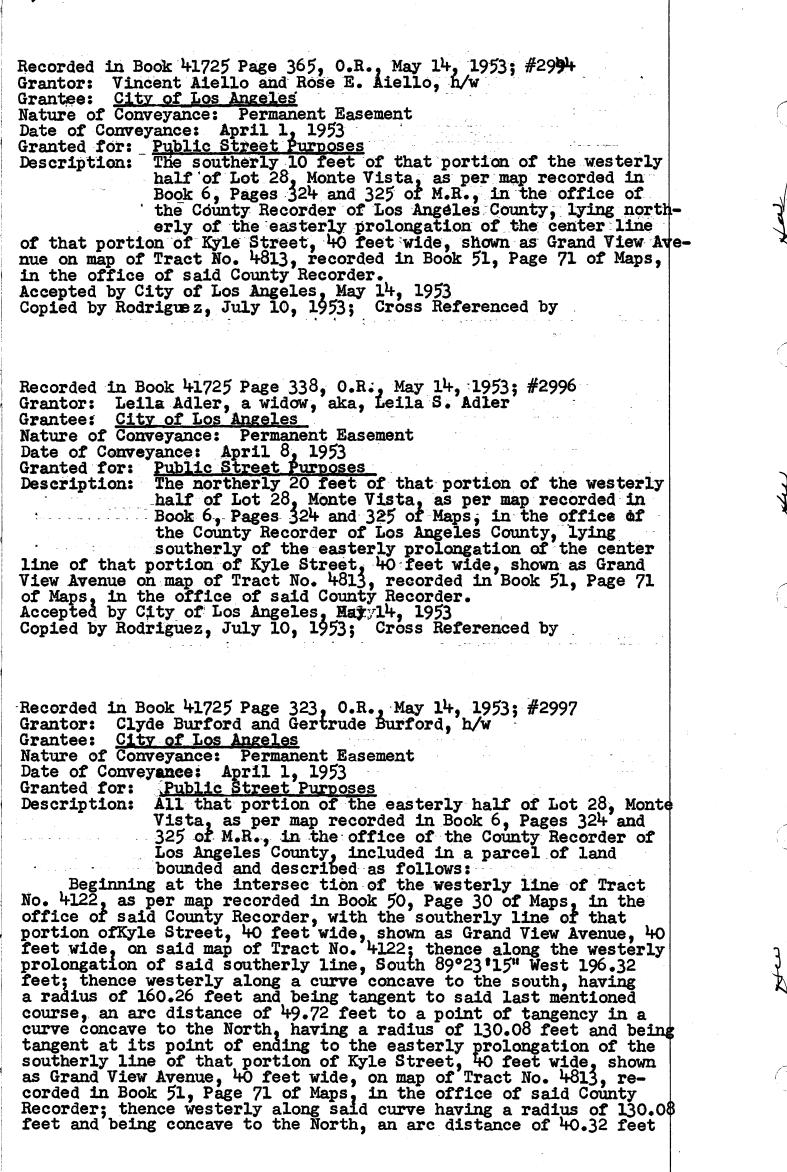
Recorded in Book 41715 Page 188, O.R., May 13, 1953; #3265

resolution

WHEREAS, Lots 23 and 24, Tract No. 17247, recorded in Book 463, Pages 47 and 48, of Maps, Records of Los Angeles County, were offered for dedication for public use for street purposes by said Tract, the dedication to be completed at such time as the Council shall accept the same for public street purposes; and

Tract, the dedication for public use for screet purposes by said shall accept the same for public street purposes; and NGW THEREFORE BE IT RESOLVED, that the former action of the City Council in rejecting said offer to dedicate is hereby rescinded and that the City of Los Angeles hereby accepts said Lots 23 and 24, Tract No. 17247, as public street, to be known as San Ysidro Drive; and

Adopted by the Council of the City of Los Angeles, April 24, 1953. Copied by Rodriguez, July 9, 1953; Cross Referenced by



to said point of ending in said easterly prolongation of the southerly line of Kyle Street; thence along said easterly prolongation South 89°22'17" West 351.93 feet to the westerly line of said Lot 28, Monte Vista; thence northerly along said westerly line 30 feet to a line parallel with and distant 30 feet northerly, measured at right angles from said easterly prolongation of the southerly line of Kyle Street; thence along said parallel line North 89°22'17" East 320.04 feet; thence easterly along a curve concave to the North having a radius of 200 feet and being tangent to said last mentioned course an arc distance of 61.99 feet to a point of tangency in a curve concave to the South having a radius of 300 feet and being tangent at its point of ending, to the westerly prolong-ation of the northerly line of that portion of Kyle Street shown as Grand View Avnue on said map of Tract No. 4122; thence easterly as Grand View Avnue on said map of Tract No. 4122; thence easterly along said curve having a radius of 300 feet and being concave to the South, an arc distance of 93.07 feet to said point of ending in said westerly prolongation of the northerly line of Kyle Street; thence along said westerly prolongation North 89°23'15" East 164.35 feet to said westerly line of Tract No. 4122; thence along said westerly line South 0°35'55" East 40 feet to the point of beginning. Accepted by City of Los Angeles, May 14, 1953; Copied by Rodriguez, July 10, 1953; Cross Referenced by

Recorded in Book 41748 Page 430, O.R., May 18, 1953; #2804 Grantor: Shirley W. Preston and Bertha S. Preston, h/w Grantee: <u>City of Los Angeles</u> Nature of Conveyance: Permanent Easement Date of Conveyance: April 14, 1953 Granted for: Description:

<u>Public Street Purposes</u> The westerly 20 feet of the northerly 15 feet of the southerly 164.45 feet of Lot 42, Tract No. 482, as per map recorded in Book 15, Pages 86 and 87 of Maps, in the office of the County Recorder of Los Angeles County. Accepted by City of Los Angeles, May18, 1953 Copied by Rodriguez, July 14, 1953; Cross Referenced by

Torrens Doc. 7303-V, Entered on Cert. T-298 & 0-182, April 16, 1953 Grantor: Los Angeles City School District Grantee: <u>City of Los Angeles</u> Nature of Conveynce: Easement

Date of Conveyance: February 3, 1953

Granted for: <u>Public Street Purpeses</u> Description: The easterly 5 feet of the East 1/2 of Lot 4316, Tract No. 3916, as per map recorded in Book 39, Page 64 of Maps, in the office of the County Recorder of Los Angeles County, said easterly 5 feet being also that portion of Lot 5, Tract No. 13637, as per map recorded in Book 328, Pages 14 and 15 of Maps, in the office of said County Recorder, lying northerly of the southerly 40 feet of said Lot 5;

Also, The easterly 5 feet of the East 1/2 of Lot 4317, said Tract No. 3916, said last mentioned easterly 5 feet being also the south-erly 40 feet of Lot 5 in said Tract No. 13637; Also, Lot 6 in said Tract No. 13637.

Note: The northerly portion of said Lot 5 was acquired by deed filed as Instrument No. 1667 J, Certificate No. T-298 in the office of the Registrar of Titles of said county.

The southerly poriton of said Lot 5 was acquired by deed filed as Instrument No. 14922 I, Certificate No. 0-182. Cond. not copied. Accepted by City of Los Angeles, April 16,1953

Copied by Rodriguez, July 17, 1953; Cross Referenced by

299

E-122

# Recorded in Book 41761 Page 363, O.R., May 19, 1953; #3657

## RESOLUTION

WHEREAS, Lots 33 to 37, inclusive, Tract No. 16006, recorded in Book 353, Page 17, of Maps, Records of Los Angeles County, were effered for dedication for public use for street or alley purposes effered for dedication for public use for street or alley purposes
by said Tract, the dedication to be completed at such time as the
Council shall accept the same for public street or alley purposes;
NOW THEREFORE BE IT RESOLVED, that the former action of the
City Council in rejecting said offer to dedicate ishereby rescinded
and that the City of Los Angeles hereby accepts said Lots 33 and 34.
Tract No. 16006, as public alley, and Lots 35, 36 and 37, Tract No.
16006, as public streets, said Lots 35 and 36 to be known as Morehart
Avenue; and said Lot 37 to be known as Remick Avenue.
Adopted by the Council of the City of Los Angeles, April 24, 1953
Copied by Rodriguez, July 22, 1953; Cross Referenced by

## Recorded in Book 41760 Page 191, 0.R., May 19, 1953; #3658

#### RESOLUTION

WHEREAS, Lots 104, 105 and 106, Tract No. 17301, recorded in Book 428, Pages 11 and 12, of Maps, Records of Los Angeles County, were offered for dedication for public use for street purposes by said Tract, the dedication to be completed at such time as the Council shall accept the same for public street purposes; NOW THEREFORE BE IT RESOLVED, that the former action of the City Council in rejecting said offer to dedicate is hereby rescinded and that the City of Los Angeles hereby accepts said Lots 104, 105 and the northerly 16.95 feet of Lot 106, Tract No. 17301, as public street, the easterly 270 feet of said Lot 104 to be known as Vintage Street, the remainder of said Lot 104, Lot 105 and the northerly 16.95 feet of said Lot 106 to be known as Langdon Avenue: <u>Street</u>, the remainder of said Lot 104, Lot 105 and the northerly 16.95 feet of said Lot 106 to be known as Langdon Avenue: Adopted by the Council of the City of Los Angeles, April 27, 1953 Copied by Rodriguez, July 22, 1953; Cross Referenced by

Recorded in Book 41767 Page 236, O.R., May 20, 1953; #243 Grantor: Joe H. Capeloto and Becky Capeloto, h/w Grantee: <u>City of Los Angeles</u> Nature of Conveyance: Grant Deed Date of Conveyance: Grant Deed Date of Conveyance: February 3, 1953 Granted for: <u>Public Street Purposes</u> Description: All those portions of Lots 7 and 8, Resubdivision of Block 24, Hollywood, as per map recorded in Book 5, Page 14 of Maps, in the office of the County Recorder of Los Angeles County, lying northerly of the following described line: Beginning at a point in the westerly line of said Lot 8 distant

described line: Beginning at a point in the westerly line of said Lot 8, distant southerly thereon 34.99 feet from the northwesterly corner of said lot; thence northeasterly in a direct line 7.07 feet to a point in a line parallel with and distant 30 feet southerly, measured at right angles from the northerly lines of said Lots 7 and 8, said point being distant easterly thereon 5 feet from said westerly line of Lot 8; thence easterly along said parallel line 126.16 feet to a point distant westerly along said parallel line 5 feet from the southwesterly line of that portion of Cahuenga Boulevard described in Final Decree in Condemnation had in Case No. 202.550 in the southwesterly line of that portion of Cahuenga Boulevard described in Final Decree in Condemnation had in Case No. 202,550 in the Superior Court of the State of California in and for the County of Los Angeles (a certified copy of said decree is recorded in Book 9421, Page 173 of Official Records, in the office of said County Re-corder); thence southeasterly, in a direct line, 8.55 feet to a point in said southwesterly line distant southeasterly thereon 5 feet from said parallel line; Except those portions within the lines of any public street. Accepted by City of Los Angeles, May 15, 1953 E-122