Recorded in Book 42981 Page 392, 0.R., Oct. 22, 1953; #2984 Ruchti Oil Company, Incorporated Grantor:

Grantee: <u>State of California</u>

Nature of Conveyance: Quitclaim De Date of Conveyance: July 20, 1953 CSB 1279 Quitclaim Deed C.F. 1980 Granted for:

Freeway All right, title and interest in and to all that Description: Description: All Fight, title and interest in and to all that real property in the City of Los Angeles County of Los Angeles, State of California, described as: <u>PARCEL 1</u>: Lots 19, 20 and 21 of Tract No. 5605 as per map recorded in Book 170, Pages 16 and 17 of Maps, in the office of the County Recorder of said County. <u>PARCEL 2</u>: Those portions of Lots 22 and 24 of said Tract No. 5605 lying South of the south line of Roosevelt Highway (now known as Pacific Const Highway) as described in the deed to the

known as Pacific Coast Highway) as described in the deed to the City of Los Angeles, recorded in Book 12934, Page 269, of Official Records in said office, and lying Southwest and Northwest of the following described lines:

Beginning at the northwesterly corner of Lot 15 of said Tract; thence Northerly in a direct line to a point distant Southerly thereon 10.0 feet from the intersection of said direct line with the southerly line of said Roosevelt Highway, said intersection being Easterly along said southerly line of Roosevelt Highway 151.0 feet from the intersection thereof with the northerly prolongation of the easterly line of Lot 21 of said Tract; thence from said point in aforesaid direct line Northeasterly to a point in said southerly line of Roosevelt Highway distant 10.0 feet in said southerly line of Roosevelt Highway, distant 10.0 feet Easterly thereon from the point of intersection of said direct line with said southerly line of Roosevelt Highway.

PARCEL 3: Lot 16 and those portions of Lots 15 and 17 of said Tract No. 5605, described as a whole as follows:

said Tract No. 5605, described as a whole as follows: Beginning at the northwesterly corner of said Lot 15; thence Southerly in a direct line to a point in the southerly line of said Lot 15, distant Easterly thereon 23.0 feet from the southwesterly corner of said lot; thence Westerly along the southerly line of said Lots 15, 16, and 17 to a point, hereinafter referred to as Point "A", distant Easterly thereon 35.0 feet from the south-westerly corner of said Lot 17; thence Northerly in a direct line to a point in the northerly line of said Lot 17, distant Easterly thereon 12.0 feet from the northwesterly corner of said Lot 17; thence Easterly along the northerly line of Lots 17 and 16 to the said point of beginning. said point of beginning.

This Quitclaim Deed is made for the purposes of a freeway. Conditions not copied.

Accepted by State of California, August 5, 1953 VII-LA-165-LA-1 (7009-A, 7009, 7012, 7013 and 7015) Copied by Willett, January 13, 1954; Cross Referen Cross Referenced by Garcia 2-16-54

Recorded in Book 42981 Page 396, O.R., Oct. 22, 1953; #2985 Grantor: William M. Stogdill and Violet Stogdill, also known as

Violet V. Stogdill, h/w State of California Grantee: Nature of Conveyance: Grant Deed Date of Conveyance: August 13, 1953

Date of Conveyance: August 13, 1993 Granted for: <u>Public Highway Purposes</u> Description: <u>PARCEL 1</u>: The westerly 25 feet of the northerly 70 feet of the southerly 330 feet of Lot 32 of Tract No. 3458, as per map recorded in Book 37, Page 95 of Maps, in the office of the County Recorder of said County. <u>PARCEL 2</u>: An easement for public highway slopes upon, over and across the easterly 10 feet of the westerly 35 feet of said northerly 70 feet of the southerly 330 feet of said

CSB-1668

Lot 32. The grantor hereby further grants to grantee all trees, growths (growing or that may hereafter grow), and road building materials

**E-133** 

within said easement, together with the right to use the same in such manner and at such locations as said grantee may deem proper, needful or necessary, in the construction, reconstruction, improvement or maintenance of said highway slopes. The grantor further understands that the present intention of

the grantee is to construct and maintain a public highway on the land hereinabove described. Conditions not copied.

Accepted by the State of California, September 14, 1953 VII-LA-164-TOR (255) E/side Hawthorne Ave. Sta. 168#30 to 169#00 (Approx.)

Copied by Willett, January 13, 1954; Cross Referenced by Garcio 2-16-54

Recorded in Book 42981 Page 411, O.R., Oct. 22, 1953; #2987 Grantor: Archie R. Drever and Charlotte Drever, also known as Charlotte Eleanor Drever, h/w

Grantee: <u>State of California</u> Nature of Conveyance: **Brant Deed** Date of Conveyance: August 31, 1953 Granted for: Description:

(FM. 11786-1)

Freeway That portion of the northwesterly 88.00 feet of the southeasterly 526.00 feet of Lot 43 of Tract No. 718 as shown on map recorded in Book 17, Page 17 of Maps, in the office of the County Recorder of said County, described as follows:

described as follows: Beginning at the intersection of the northerly line of Garvey Avenue, 100.00 feet wide, as described in deed recorded in Book 11607, page 289, of Official Records, in the office of said County Recorder, with the southeasterly line of said northwesterly 88.00 feet; thence along said northerly line, S. 80° 18" W., 130.67 feet to the northwesterly line of said southeasterly 526.00 feet; thence along said northwesterly line, N. 38° 30' 07" E., 11.84 feet; thence N. 78° 17'37" E., 137.50 feet to said southeasterly line; thence along said southeasterly line, S. 38° 30' 07" W., 20.90 feet to said point of beginning. to said point of beginning. This conveyance is made for the purposes of a freeway.

Conditions not copied.

Accepted by the State of California, September 22, 1953 VII-LA-26-B (648) E. of Fairgrove Copied by Willett, January 13, 1954; Cross Referenced by

IWAMOTO 7-13-55

Recorded in Book 42981 Page 424, O.R.; Oct. 22, 1953; #2988 Charlotte A. Cooper, an unmarried woman State of California Grantor: Grantee: Nature of Conveyance: Grant Deed (MM. 195)

Nature of Conveyance: Grant Deed (MM 195) Date of Conveyance: August 29, 1953 Granted for: (Purpose not stated) Description: The southwesterly 50 feet of the northeasterly 150 feet of Lot 1571, Tract No. 6170, as per map recorded in Book 75, pages 6 to 11 inclusive, of Maps, in the office of the County Recorder of said County. Accepted by State of California, Septer 22, 1953 VII-LA-2-LA-1 (1613) S'ly side Del Valle St. Bet. Ponce Ave. & Sale

Ave.

Copied by Willett, January 13, 1954; Cross Referenced by IWAMOTO 7-13-55

Recorded in Book 43012 Page 241, 0.R., Oct. 26, 1953; #2943 Grantor: Earl T. Roberts and Ethel L. Roberts, h/w State of California Grantee: Nature of Conveyance: Grant Deed Nature of Conveyance: June 3, 1953 Date of Conveyance: June 3, 1953 Granted for: <u>Public Highway Purposes</u> Description: That portion of Section 18, T. 4 S., R. 11 W., in Description: That portion of Section 18, T. 4 S., R. 11 W., in Description: That portion of Section 18, T. 4 S., R. 11 W., in the Rancho Los Coyotes, shown as Parcels 404, 405, 429, 430, 431 and 432, on Licensed Surveyor's Map filed in Book 17, page 2, Record of Surveys of said County, included within a strip of land 56.00 feet wide, the northerly line of said strip of land being described as 1 follows: Beginning at the northeast corner of Section 13, T. 4 S., R. 12 W., in said Rancho, as said corner is shown on map of Tract No. 9265, recorded in Book 176, pages 31 to 35 inclusive, of Maps, of said County; thence Easterly along the easterly prolongation of the north line of said Section 13, as said north line is shown on said map of Tract No. 9265, a distance of 3200.00 feet. The grantor further understands that the present intention of the grantee is to construct and maintain a public highway on the ۰. ٠. ł the grantee is to construct and maintain a public highway on the lands hereby conveyed in fee. Conditions not copied. Accepted by State of California, Sept. 16, 1953 VII-LA-178-A (83) Copied by Rodriguez, January 14, 1954; Cross Referenced by Recorded in Book 43012 Page 61, C.R., Cct. 26, 1953; #2944 Grantor: Chowlan Lew and Suey Woon Lew, h/w <u>State of California</u> Grantee: Nature of Conveyance: Grant Deed · · · , Date of Conveyance: August 18, 1953 Granted for: Freeway Purposes Freeway Purposes That portion of Lot 14 in Block 11 of Zobelein's Description: Main Street Tract, as shown on map recorded in Book 6, page 133 of Maps, in the office of the County Re-corder of said County, lying Westerly of a line drawn from a point in the southwesterly line of said Lot 14, distant 70.0 feet Northwesterly thereon from the most southerly corner of said lot, to the most northerly corner of Lot 12 of said Block and Tract. This conveyance is made for the purposes of a freeway. Conditions not copied. Accepted by State of California, Sept. 14, 1953 VII-LA-165-LA-4(3093) W.S.Sof Hill St., of 39th St. Copied by Rodriguez, January 14, 1954; Cross Referenced by Garcia 4-29-54 Recorded in Book 43012 Page 100, C.R., Oct. 26, 1953; #2946 Edna J. Westerland, a widow Grantor: State of California Grantee: Nature of Conveyance: Grant Deed Date of Conveyance: August 27, 1953 Granted for: (Purposes not stated) Description: Lot 94 of Winton & McLeod's Figueroa Street TRact No. 5, as shown on map recorded in Book 9, page 68 of Maps, in the office of the County Recorder of of said County. Accepted by State of California, Sept. 14, 1953 VII-LA-165-LA-3 (4257) N.S. 66th St., E. of Figueroa Street. Copied by Rodriguez, January 14, 1954; Cross Referenced by Garcia 3-9-54 E- 133

4 Recorded in Book 43012 Page 231, 0.R., Cct. 26, 1953; #2947 Christena Leggio, who acquired title as Christina Leggio, as Grantor: her separate property as to an undivided one-half interest, and Anthony Leggio, as his separate property as to an un-divided one-half interest, wife and husband State of California Grantee: Nature of Conveyance: Grant Deed Date of Conveyance: Sept. 16, 1953 Granted for: (Purposes not stated) (Purposes not stated) Lots 44 and 45 of Lennox Figueroa Street Tract, as shown Description: on map recorded in Book 6, Page 140 of Maps, in the office of the County Recorder of said County. Accepted by State of California, Sept. 28, 1953 VII-LA-165-LA-3 (3527) S.S. of 48th St., E. of Figueroa Gopied by Rodriguez, January 14, 1954; Cross Referenced by Garcia 3-9-54 Recorded in Book 43012 Page 227, O.R., Oct. 26, 1953; #2949 Grantor: Catherine Omahoney, a widow <u>State of California</u> Grantee: Nature of Conveyance: Grant Deed Date of Conveyance: August 6, 1953 Granted for: (Purposes not stated) (Purposes not stated) Lot 205 of Walnut Park as shown on map recorded in Book 8, Page 80 of Maps, in the office of the County Description: Recorder of said County. Accepted by State of California, Sept. 18, 1953 VII-LA-165-LA-3 (3481) S.S. of 47th St., E. of Figueroa Copied by Rodriguez, January 14, 1954; Cross Referenced by Garcia 3-9-54 Recorded in Book 43012 Page 41, O.R., Oct. 26, 1953; #2950 Grantor: Zader Standifer, a married woman dealing with my separate property Grantee: <u>State of California</u> Nature of Conveyance: Grant Deed Date of Conveyance: Sept. 15, 1953 Granted for: (Purposes not stated) Lots 116 and 117 of Walnut Park, as shown on map re-Description: corded in Book 8, Page 80 of Maps, in the office of the County Recorder of said County. Accepted by State of California, Sept. 22, 1953 VII-LA-165-LA-3 (3408) S.S. Vernon Ave., É. of Figueroa Copied by Rodriguez, January 14, 1954; Cross Referenced by Garcia 3-9-54 Recorded in Book 43010 Page 189, O.R., Oct. 26, 1953; #2951 Grantor: Elrie Stotler, a single man Grantee:. <u>State of California</u> Nature of Conveyance: Grant Deed Date of Conveyance: Sept. 14, 1953 Granted for: (Purposes not stated) Description: Lot 43 of Lennex Figueroa Street Tract, as shown on map recorded in Book 6, Page 140 of Maps, in the office of the County Recorder of said County. Accepted by State of California, Sept. 28, 1953 VII-LA-165-LA-3 (3526) S.S. of 48th St., E. of Figueroa Copied by Rodriguez, January 14, 1954; Cross Referenced by Garcia 3-9-54 • **E-1**33

Recorded in Book 43010 Page 193, 0.R., Oct. 26, 1953; #2952° Grantor: Matthew A. McIntosh and Lupe McIntosh, h/w, Grantee: <u>State of California</u> Nature of Conveyance: Grant Deed Date of Conveyance: Sept. 14, 195 Sept. 14, 1953 Date of Conveyance: Sept. 17, 1775 Granted for: (Purposes not stated) Description: Lot 41 of Lennex Figueroa Street Tract, as shown on map recorded in Book 6, Page 140 of Maps, in the office of the County Recorder of said County. Accepted by State of California, Sept. 28, 1953 VII-LA-165-LA-3 (3524) S.S. of 48th St., E. of Figueroa Conied by Bodriguez January 14, 1954: Cross Referenced by Copied by Rodriguez, January 14, 1954; Cross Referenced by Garcig 3-9-54 Recorded in Book 43010 Page 261, 0.R., Oct. 26, 1953; #2953 Grantor: John M. Wright and Martha D. Wright, h/w State of California Grantee: Nature of Conveyance: Grant Deed Date of Conveyance: Sept. 1, 1953 Granted for: (Purposes not stated) Description: Lot 91 of Winton & McLeod's Figueroa Street Tract No. 5, as shown on map recorded in Book 9, page 68 of Maps, in the office of the County Recorded of said County. Accepted by State of California, Sept. 18, 1953 VII-LA-165-LA-3 (4254) N.S. 66th St., E. of Figueroa Street Copied by Rodriguez, January 14, 1954; Cross Referenced by Garcia 3-9-54 Recorded in Book 43010 Page 409, C.R., Cct. 26, 1953; #2954 Grantor: Hiram J. Hamer and June V. Hamer, h/w and J. A. Thompson and Helen M. Thompson, h/w Grantee: <u>State of California</u> Nature of Conveyance: Grant Deed (MM. 179)(MM. 180) Date of Conveyance: Sept. 4, 1953 Granted for: Freeway and Adjacent Frontage Road Description: Those portions of the Rancho San Vicente y Santa Monica, described as follows: <u>PARCEL 1:</u> That portion there Monica, described as follows: <u>PARCEL 1:</u> That portion thereof lying easterly of Sepulveda Boulevard, 66 feet wide as described in deeds to said City, recorded in Books 6639 and 10334, pages 59 and 8, respectively, Official Records, in the office of the County Recorder of said County, and westerly of the following described line: Beginning at a point in the northeasterly line of said boulevard, distant thereon S. 75°59'30" E., 435.55 feet from a point radially opposite the southeasterly terminus of a curve on the center line of said boulevard described as concave Northeasterly having a radius of 489.14 feet, and an arc length of 800.27 feet; thence along the following courses: having a radius of 489.14 feet, and an arc length of 800.27 feet; thence along the following courses: (1) N. 32°11'00" W., 370.76 feet; (2) N. 2°56'16" E., 294.60 feet; (3) N. 13°08'13" W., 79.68 feet; (4) N. 63°49'59" W., 264.68 feet; (5) N. 10°08'22" W., 271.68 feet; (6) N. 49°50'12" E., 72.22 Feet; (7) N. 9°57'11" E., 397.78 feet; (8) N. 60°09'33" E., 205.18 feet; (9) N. 5°49'26" E., 101.98 feet; (10) N. 16°33'20" W., 180.28 feet; (11) N. 10°41'19" E., 280.10 feet; (12) N. 7°58'21" W., 170.62 feet; (13) N. 14°03'53" E., 170.90 feet; (14) N. 23°52'36" H., 174.43 feet; (15) N. 17°37'47" W., 270.03 feet; (16) N. 5°04'54" E., 180.12 feet; (17)N. 62°21'32" W., 136.18 feet; (18) N. 25°58'30" W/. 200.06 feet; (19) N. 2°44'32" W., 136.18 feet; (20) N. 10°49'04" W., 488.86 feet; (21) N. 58°04'29" W., 119.48 feet; (22) N. 38°37'38" W., 95.51 feet; (23) N. 35°07'42" W., 516.87 feet; (24) N. 38°51'08" W., 673.58 feet; (25) N. 15°23'20" W., 275.10 feet; (26) N. 30°53'48" W., 94.14 feet; (27) N. 35°04'01" E., 129.85 feet; (28) N. 8°23'16" E., 174.22 feet; (29( N. 22°11'20" W., 414.33 feet; (30) N. 1°08'26" W., 400.28 feet; (21) N. 14°30'09" E., 257.10 feet; (32) N. 48°44'00" E., 148.66 fect; (31) N. 14°30'09" E., 257.10 feet; (32) N. 48°44'00" E., 148.66 fect; (31) N. 14°30'09" E., 257.10 feet; (32) N. 48°44'00" E., 148.66 fect; **E-133** 

(33) N. 3017151" E., 250.20 feet; (34) H. 39°21127" W., 262.49 feet; (35) N. 235040" E., 30,12 feet; (36) N. 21°21'01" E., 257.69 feet; (37) N. 52°1713" W., 118.70 feet; (38) N. 53°26'47" E., 312.91 feet; (39) N. 6%6506" E., 99,42 feet; (40) N. 12°05'45" W., 242.70 feet; (41) N. 57°02103" E., 511.99 feet; (42) N. 76°51102" E., 198.50 feet; (45) N. 78°5146" E., 128.05 feet; (42) N. 76°51102" E., 198.50 feet; (47) N. 78°5746" E., 128.05 feet; (42) N. 72°574" M. 47.55 feet; (47) N. 78°5746" E., 128.05 feet; (50) N. 72°574" E., 128.06 feet; (51) N. 63°09108" E., 196.79 feet; (50) N. 72°574" E., 128.06 feet; (53) N. 10°5510" E., 79.70 feet to a point in the southeasterly line of said boulevard distant 3. 49°09'40" W., 117.97 feet from a point radially opposite the more Southerly terminus of a ourve on the center line of said boulevard distant Northerly thereon, an aux length of 157.54 feet from a point radially opposite the southeasterly informed as a reverse curve concave to the east, having a radius of 50.18 feet, and a length of 515.22 feet; thence N. 62208108" E. 128.36 feet; thence M. 20°8'32" E., 207.91 feet; thence M. 622'08108" E. 128.36 feet; thence M. 20°8'32" E., 207.91 feet; thence M. 622'08108" E. 128.36 feet; thence M. 20°8'32" E., 207.91 feet; thence M. 622'08108" E. 128.36 feet; thence M. 20°8'32" E., 207.91 feet; thence M. 622'08108" E. 128.36 feet; thence M. 20°8'32" E., 207.91 feet; thence M. 622'08108" E. 128.36 feet; thence M. 20°8'32" E., 207.91 feet; thence M. 622'08108" E. 128.36 feet; thence M. 20°8'32" E. 207.91 feet; thence M. 62'08108" E. 128.36 feet; thence M. 20°8'149" we also having a radius of 50.18 feet on a point in the southeasterly line of said boulevard doulevard distant therean K. 37°4'0'01" E., 126.04 feet from a point radially opposite the routheasterly targene manner length of 59.72 feet from a point radially opposite the Southerly terminus of a concentric curve in the center line of said boulevard described as a reverse curve conceve to the easth having a radius of 50.18

point of beginning; thence Southerly along said curve westerly line to said point of beginning. <u>PARCEL 3:</u> That portion of said Rancho lying within Lot 5, Region 36, Division 1, as shown on map recorded in Book 1, page 80, Official Maps, in said office, described as follows: Beginning at a point on curve in the easterly boundary of said lot concave Southeasterly, having a radius of 333 feet and a length of 379.45 feet, distant Westerly thereon an arc length of 60.69 feet from the easterly terminus of said curve; thence Northeasterly, Northerly and SouthWesterly along the various curves and courses of from the easterly terminus of said curve; thence Northeasterly, Northerly and SouthWesterly along the various curves and courses of said easterly boundary, coincident with the various curves and courses in the westerly line of said boulevard as described in deed to said City, recorded in Book 6639, page 59, of said Official Records, a distance of 1528.79 feet to a point distant S. 55°24\*19" W. (shown on said map as S. 55°23\*13" W:), 131.75 feet from the more northerly terminus of a curve in said boundary described as concave Southwesterly having a radius of 154 feet; thence S. 30°13\*31" W., 201.00 feet; thence S. 42° W:, 190:54 feet; thence S. 30°13\*31" W., 201.00 feet; thence S. 35°56\*11" W., 407.67 feet to said point of beginning. <u>PARCEL 4</u>: Beginning at a point in the southeasterly line of said boulevard radially opposite the more southerly terminus of a curve in the center line of said boulevard described as concave South-westerly, having a radius of 187 feet and a length of 567.11 feet, westerly, having a radius of 187 feet and a length of 567.11 feet, from which a tangent to said curve bears S. 49°09'40" W.; thence Northeasterly, Northerly, and Northwesterly along the curved south-easterly, easterly, and northeasterly line of said boulevard, con-

E-133

centric with said curve in center line, an arc length of 499.27 feet to a point from which a tangent to said curved line bears N. 80°52'00" W.; thence leaving said boulevard N. 35°56'06" E., 106.68 feet to the point of tangency with a curve, concave Nor thwesterly, having a radius of 1890 feet; thence Northeasterly along said curve an arc distance of 636.83 feet; thence N. 44'T00" E., 189.81 feet; thence N. 13°57'13"E., 375.71 feet; thence N. 44'T00" E., 189.81 feet; thence N. 13°57'13"E., 375.71 feet; thence N. 47°58' 22 W., 236.34 feet; (thence N. 31°38'39" E., 246.30 feet to a point on curve in the southerly line of Mulholland Highway, 200 feet wide, concave Northerly, having a radius of 350 feet, as described in deed to said City, recorded in Book 3003, page 265, of mid Official Records, from which a tangent to said curve bears N. 62°55'27" W.; thence Easterly along said southeily line, coincident with said curve, an arc distance of 366.17 feet to a point of reverve-curve in said southerly line, concave Southeasterly, having a radius of 500 feet, from which a tangent common to said curves bears N. 57° 08'01" E.; thence Easterly along said southerly line, ccincident with said last-mentioned curve, an arc distance of 379.52 feet to a point from which a tangent thereto bears S. 79°22'37" E.; thence Leaving said southerly line, S. 20'0'36" E., 297.24 feet; thence S. 31°25'57" W., 1161.16 feet; thence S. 0°13'36" E., 212.01 feet; thence S. 19°03'20" E., 41.16 feet; lthence S. 11°52'04" W., 244.34 feet; thence S. 29°50'11" W., 203.32 feet; thence S. 57°44'16" W., 269.26 feet; thence N. 54°03'50" W., 69.55 feet to a point in said southeasterly line of said boulevard, distant thereon, S. 49°09'40" W., 12.39 feet from said point of beginning; thence Northeasterly along said southeasterly line to said point of beginning. PARCEL 5: All those portions of mid Sepulveda Boulevard, 66 feet wide, and said Muholland Highway. 200 feet wide, adjoining above described parcels, in and to Mide grantors have some right, title

10

1

÷ţ.

This conveyance is made for the purposes of a freeway and adjacent frontage road. Conditions not copied. Accepted by State of California, Sept. 22, 1953 VII-LA-158-LA-1 (1238)

Copied by Rodriguez, January 14, 1954; Cross Referenced by IWAMOTO 8-15-55

Recorded in Book 43010 Page 391, 0.R., Oct. 26, 1953; #2955 Grantor: Laverne H. Morse and Margaret I. Morse, h/w Grantee: <u>State of California</u> Nature of Conveyance: Grant Deed <u>C.S.B-190</u> Date of Conveyance: April 6, 1953 Granted for: <u>Public Highway Purposes</u> Description: That portion of Lot 16 in the Los Robles de Santa

1: That portion of Lot 16 in the Los Robles de Santa Anita Tract, as shown on map recorded in Book 33, page 20, of Maps of said County, described as follows Beginning at the intersection of the westerly line of said lot with a line parallel with and distant 5 00 feet measured at right angles from the portherly

E-133

Southerly 15.00 feet, measured at right angles, from the northerly line of said lot; thence Easterly along said parallel line, 20.00 feet; thence Southwesterly, in a direct line to a point in said westerly line, distant Southerly thereon 20.00 feet from said point of beginning; thence Northerly, along said westerly line, 20.00 feet to said point of beginning.

The grantor further understands that the present intention of the grantee is to construct and maintain a public highway on the lands hereby conveyed in fee. Accepted by State of California, Sep. 1, 1953 VII-LA-9-Ada (1000) At Michillinda

Copied by Rodriguez, January 15, 1954; Cross Referenced by KAHL 9-1-55

Recorded in Book 43010 Page 272, 0.R., Oct. 26, 1953; #2956 Grantor: Melvin S. Wood and Nellie B. Wood, h/w Grantee: <u>State of California</u> Nature of Conveyance: Grant Deed (MM.195) Date of Conveyance: Sept. 21, 1953 Granted for: (Purposes not stated) (Purposes not stated)
(Purposes not stated)
The westerly 50 feet of the easterly 200 feet of Lot
40, said 50 feet and said 200 feet being measured at right angles from the easterly line of said lot, of Tract No. 7222, as per map recorded in Bock 85, pages 72 to 74 inclusive of Maps, in the office of the County coid County Description: Recorder of said County. Accepted by State of California, Sept. 29, 1953 VII-LA-2-LA-1 (1572) S. side of Del ValleSt. E. of Rigoletto St. Copied by Rodriguez, January 15, 1954; Cross Referenced by IWAMOTO 7-13-55 Recorded in Book 43010 Page 349, 0.R., Oct. 26, 1953; #2967 Grantor: Albert J. McNeil, an unmarried man-Grantee: State of California Nature of Conveyance: Grant Deed Date of Conveyance: August 13, 1953 (Purposes not stated) Lot 11 of Walnut Park, as shown on map recorded in Book 7, Page 48 of Maps, in the office of the County Granted for: Description: Recorder of said County. The grantor herein also quitclaims all right, title and interest in and to an easement for community driveway purposes, over and across the easterly 5 feet of Lot 143 of Walnut Park, as per map recorded in Book 8, Page 80, of said Maps. Accepted by State of California, Sept. 1, 1953 VII-LA-165-LA-3 (3414) N.S. 45th St., E. of Figueroa Street Copied by Rodriguez, January 15, 1954; Cross Referenced by Garcia 3-9-54 Recorded in Book 43010 Page 353, O.R., Oct. 26, 1953; #2968 Grantor: Bradie T. Avery, a widow, and Katherine A. Moore, a married woman who acquired title as Katherine A. Valenzuela as her separate property, as j/t as her separate property, as jet Grantee: <u>State of California</u> Nature of Conveyance: Grant Deed Date of Conveyance: Sept. 15, 1953 Granted for: (Furposes not stated) Description: Lot 262 of Winton & McLeod's Figuerca Street Tract No. 5 as shown on map recorded in Book 9, Fage 68, of Maps, in the office of the County Recorder of said Maps, in the office of the County Recorder of sa County. Accepted by State of California, Sept. 28, 1953 VII-LA-165-LA-3 (4297) N.S. 68th Street E. of Figueroa Street Conted by Podmicucz January 15, 1954; Cross Referenced by Copied by Rodriguez, January 15, 1954; Cross Referenced by Garcia 3-9-54 Recorded in Book 43010 Page 357, 0.R., Oct. 26, 1953; #2969 Grantor: James E. Burch and Martha A. Burch, h/w Grantee: <u>State of California</u> Nature of Conveyance: Grant Deed Date of Conveyance: Sept. 14, 1951 Granted for: (Furposes not stated) Description: The west 45 feet of Lot 18, measured along the north Line of said bot, the east line thereof being parallel with the west line of said lot, of Gus Hillman's Moneta Ave. Tract as shown on map recorded in Bock 8, page 9 of Maps, in the office of the County Recorder of said County. Accepted, by the state of Calif. Sept. 22, 1953 S.S. of 47th Pl., E. of Figueroa E-133 VII-LA-165-LA-3 (2502) Copied byn Rodriguez, Cross Referenced by

Recorded in Book 43010 Page 357, O.R., Oct. 26, 1953; #2969 Grantor: James E. Eurch and Martha A. Burch, h/w Grantee: <u>State of California</u> Nature of Conveyance: Grant Deed Date of Conveyance: Grant Deed Date of Conveyance: Sept. 14, 1953 Granted for: (Purposes not stated) Description: The west 45 feet of Lot 18, measured along the north line of said lot, the east line thereof being parallel with the west line of said lot, of Gus Hillman's Moneta Ave. Tract, as shown on map recorded in Book 8, page 9 of Maps, in the office of the County Recorder of said County. Accepted by State of California, Sept. 28, 1953 VII-LA-165 LA-3 (3502) S.S. of 47th Pl., E. of Figuerca Copied by Rodriguez, January 15, 1954; Cross Referenced by Garcia 3-9-54 Recordédin Book 43010 Page 361, 0.R., Oct. 26, 1953; #2970 Grantor: Brina Gorenfeld, a widow State of California Grantee: Nature of Conveyance: Grant Deed Nature of Conveyance: Grant Deed Date of Conveyance: August 26, 1953 Granted for: (Purposes not stated) Description: Lot 203 of Walnut Park as shown on map recorded in Book 8, Fage 80 of Maps, in the office of the County Recorder of said County. Accepted by State of California, Sept. 28, 1953 VII-LA-165-LA-3 (3483) S.S. of 47th St., E. of Figueroa Copied by Rodriguez, January 15, 1954; Cross Referenced by Gurcia 3-9-54 Recorded in Book 43010 Page 365, 0.R., Oct. 26, 1953; #2971 Grantor: Amanda Guzman, a single woman Grantee: <u>State of California</u> Nature of Conveyance: Grant Deed Date of Conveyance: Sept. 10, 1953 Granted for: (Purposes not stated) Description: Lot 115 of Walnut Park, as shown on map recorded in Book 8, Page 80 of Maps, in the office of the County Recorder of said County. Accepted by **EXXXX** State of California, Sept. 28, 1953 VII-LA-165-LA-3 (3410) S.S. of Vernon Ave., E. of Figueroa Street Copied by Rodriguez, January 15, 1954; Cross Referenced by Garcia 3-9-54 Recorded in Book 43010 <sup>P</sup>age 369, 0.R., Oct. 26, 1953; #2972 Grantor: Ben Fort Johnson and Josephine P. Johnson, h/w . Grantor: Grantee: <u>State of California</u> Nature of Conveyance: Grant Deed Date of Conveyance: August 19, 1953 Granted for: (Purposes not stated) Description: Lot 73 of Walnut Park, as shown on map recorded in Book 7, page 48 of Maps, in the office of the County Recorder of said County. Accepted by State of California, Sept4, 1953 VII-LA-165-LA-3 (3466) N.S. of 47th St. E. of Figueroa Street Copied by Rodriguez, January 15, 1954; Cross Referenced by Garcia 3-9-54 State of California Grantee:

9

Recorded in Book 43010 Page 373; C.R., Oct. 26, 1953; #2973 Grantor: Pattie B. Ruckman an unmarried woman and Patty Hackett, a married woman, as her separate property, as j/t <u>State of California</u> Grantee: Nature of Conveyance: Grant Deed Date of Conveyance: July 21, 1953 Granted for: (Puposes not stated) The east 60 feet of Lot 20 of Tract No. 4602 as shown on map recorded in Book 51, page 40 of Maps, in the office of the County Recorder of said County. Description: Conditions not copied. Accepted by State of California, Sept. 22, 1953 VII-LA-165-LA-1 (7028) S. S. cf "M" St., E. of Figueroa Copied by Rodriguez, January 15, 1954; Cross Referenced by IWAMOTO 7-13-55 Recorded in Book 43010 Page 427, O.R., Oct. 26, 1953; #2974 Grantor: Amy E. Arnold, a widow and Robert L. Deines, a married man as his separate property, and Kenneth L. Deines, an unmarried man Grantee: State of California Nature of Conveyance: Grant Deed Date of Conveyance: Sept. 3, 1954 Granted for: Freeway Purposes That portion of Let 30 of Tract No. 3612, as shown on map recorded in Book 40, pages 5 and 6, of Maps, in the office of the County Recorder of said County, described Description: as follows: Beginning at a point in the west line of said lot, distant thereon S. 0°04'14" E., 132 feet from the northwest cormer of said lot; thence along said west line S. 0°04'14" E., 132.00 feet; thence parallel with the north line of said lot N. 89°45'18" E., 69.56 feet; thence N. 3°06'42" W., 132.17 feet; thence parallel with said north line S. 89°45'18".W., 62.55 feet to the point of beginning. This conveyance is made for the purposes of a freeway. Conditions not copded. Accepted by State of California, Sept. 18, 1953 VII-LA-165-A (6577) Sta. 559+39 - 560+71 Copied by Rodriguez, January 15, 1954; Cross Referenced by IWAMOTO 7-13-55 Recorded in Book 43010 Page 377, O.R., October 26,1953; #2976 Grantor: Audrey L.Kinley, a widow and Mrs.Della M.Lovell, a widow State of California Grantee: Nature of Conveyance: Grant Deed (MM. 188) Date of Conveyance: September 1,1953 Granted for: (Purpose not stated) Description: Lot 26 of Myers and Kulli's Rock View Tract, as per map Accepted by State of California, September 22, 1953 VII\_LA\_161\_LA\_(955) Copied by Remey January 15, 1954; Cross referenced by IWAMOTO 7-25-55

Recorded in Book 43010 Page 381, O.R., October 26, 1953; #2977 Grantor: Gertrude Goehring, a single woman aka Gertrude M.Goehring Grantee: State of California Nature of Conveyance: Grant Deed (MM.195) August 28,1953 Date of Conveyance: Granted for: (Purpose not stated) Description: The southwesterly 50 feet of the northeasterly 250 feet of Lot 1569, of Tract No.6170, as per map re-corded in Book 75, pages 10 and 11 of Maps, in the office of the County Recorder of said County. Said 50 feet and said 250 feet being measured at right angles to the northeasterly line of said lot. Accepted by State of California, September 18,1953 VII-LA-2-LA-1 (1637) S. side Del Valle St. Bet. Sale Ave. & Shoup Ave. Copied by Remey January 15,1954; Cross referenced by WAMOTO 7-13-55 Recorded in Book 43010 Page 386, O.R., October 26,1953; #2978 Harmon Enterprises, Grantor: Inc. State of California Grantee: Nature of Conveyance: Grant Deed Date of Conveyance: August 25,1953 Granted for: (Purpose not stated) The easterly 50 feet of the westerly 150 feet of Lot 43, said 50 feet and said 150 feet being measured at right angles to the westerly line of said lot, of Description: Tract No. 7222, as per map recorded in Book 85, pages 72 to 74 inclusive, of Maps, in the office of the County Recorder of said County. Accepted by State of California, September 22, 1953 VII\_LA\_2\_ LA\_1 (1530) S.side of Del Valle St. W.of Gomeres Rd. Copied by Remey January 15,1954; Cross referenced by IWAMOTO 7-13-55 Recorded in Book 43010 Fage 396, O.R., October 26, 1953; #2975 Mary H. Kopsho, a widow Grantor: <u>State of California</u> onveyance: Grant Deed Grantee: (FM: 12400-1) Naturear Conveyance: Date of Conveyance: September 21953 Public Highway <u>PARCEL 1</u>: The westerly 25 feet of the southerly 190 feet of Lot 32 of Tract No.3458, as per map recorded in Book 37, page 95, of Maps, in the office of the County Recorder of said County. EXCEPT the southerly Granted for: Description: 25 feet thereof. PARCEL 2: That portion of said Lot 32 described as follows: Begin-ning at the southeasterly corner of Parcel 1 above; thence North-erly along the easterly line of said Parcel 1 a distance of 10 feet; thence Southeasterly in a direct line to a point on the easterly prolongation of the southerly line of said Parcel 1 distant East-erly thereon 10 feet from said point of beginning; thence Westerly along said southerly line 10 feet to said point of beginning. PARCEL 3: An essement for public highway slopes upon over and PARCEL 3: An easement for public highway slopes upon, over and across that portion of said Lot 32 described as follows: A strip of land 5 feet wide the westerly line of which is coincident with the easterly line of Parcel 1 above and which extands Southerly from the Easterly prolongation of the northerly line of Parcel 1 to that certain course described in Parcel 2 above as being a direct line. CONDITIONS NOT COPIED. The grantor understands that the present intention of the grantee is to construct and maintain a public highway on the land hereinabove described. CONDITIONS NOT COPIED. Accepted by State of California, October 7,1953 VII-LA-164-Tor- (253) N.E.Corner Garnet St. and Hawthorne Ave. Copied by Remey January 15,1953; Cross referenced by WAMOTO 7-26-55 **E-133** 

12 Recorded in Book 43021 Page 402, O.R., October 27, 1953; #3000 Grantor: Claude J.Alsup and Iva Ethel Alsup, h/w State of California Grantee: Nature of Conveyance: Grant Deed M.M. 192 Date of Conveyance: September 22,1953 Granted for: (Purpose not stated) Lot 186 of Tract No. 5135 as per map recorded in Book Description: 54 at pages 29 and 30 of Maps, in the office of the County Recorder of said county. Accepted by State of California, October 7,1953 VII-LA-167-C- (2520) Copied by Remey January 15,1954; Cross referenced by Ehnes 6-10-55 Recorded in Book 43024 Page 437, O.R., October 27, 1953; #3003 Grantor: Ivan D.Love and Joan P.Love, h/w Grantee: State of California Nature of Conveyance: OrtolatmdDeed Date of Conveyance: September 5,1953 (MM. 195) Granted for: (Purpose not stated) The southwesterly 50 feet of the northeasterly 150 feet of Lot 1571, Tract No. 6170, as per map recorded in Description: Book 75, pages 6 to 11 inclusive, of Maps, in the office of the County Recorder of said County. Accepted by State of California, September 22,1953 VII\_LA\_2\_LA\_1 (1613\_C) Copied by Remey January 15,1954; Cross referenced by IWAMOTO 7-13-55 Recorded in Book 43022 Bage 314, C.R., October 27, 1953; #3001 Grantor: Max L. Hoffenberg and Elsie H. Hoffenberg, h/w State of California Grantee: Nature of Conveyance: Nature of Conveyance: March 19, 1953 Date of Conveyance: March 19, 1953 Granted for: <u>Public Highway Purposes</u> Description: <u>PARCEL 1</u>: That portion of Lot 16 in Block 1 of Tract No. 7519, as per map recorded in Book 84, pages 56 and 57, of Maps, records of said County, described as follows: Beginning at the northwesterly corner of said lot; thence Easterly along the northerly line of said lot. thence Easterly, along the northerly line of said lot, to a line parallel with and distant Easterly 5.00 feet, measured at right angles, from the westerly line of said lot; thence Southerly along said parallel line to a point distant Northerly thereon 15.00 feet from the intersection of said parallel line with the southerly line of said lot. thence Southerstord's in a direct line to a point line of said lot; thence Southeasterly in a direct line to a point in saidsoutherly line of said lot, distant Easterly thereon, 15.00 feet from said intersection; thence Westerly, along said southerly line, to the southwesterly corner of said lot; thence Northerly, along the westerly line of said lot to the point of beginning. <u>PARCEL 2:</u> An easement for public highway slope purposes over and across that portion of said lot 16, described as follows: Beginning at the northeasterly corner of Parcel 1 above; thence Easterly along the northerly line of said lot, to a line parallel with and distant Easterly 10 feet, measured at right angles, from the worterly line of said lot: thence Southerly along said receild the westerly line of said lot; thence Southerly along said parallel line to that certain direct line in Parcel 1 above; thence Northwest-erly along said direct line to the easterly line of Parcel 1 above; thence Northerly along said easterly line to the point of beginning. Conditions not copied. The grantor further understands that the present intention of the grantee is to construct and maintain a public highway on the land hereinabove described. Accepted by State of Calif. April 16, 1953 VII-LA-164-Tor (152) NE corner 249th St. & & Hawthorne Ave.

E-133

Copied by Rodriguez, January 15, 1954; Cross Referenced by

Recorded in Book 43031 Page 203, O.R., October 28,1953; #3227 James B. Stroud and Emma Stroud, h/w as joint tenants Grantor: Grantee: State of California Nature of Conveyance: Grant Deed Date of Conveyance: August 11,1953 Granted for: (Purpose not stated) (Purpose not stated) Lot 177 of Walnut Park as shown on map recorded in Book 8, Page 80 of Maps, in the office of the County Description: Recorder of said County. The grantor herein ALSO 1 quitclaims to the State of California all right, title and interest in and to the westerly 4 feet of Lot 176 of said Walnut Park. Accepted by State of California, August 27, 1953 VII-LA-165-LA-3 (3456) S.S. of 46th St., E. of Figueroa Copied by Remey January 18,1954; Cross referenced by Garcia 3-9-54 Recorded in Book 43031 Page 206, O.R., October 28,1953; #3228 Grantor: Virginia Marengo Midgett, a married woman, who acquired title as Virginia Marengo, a married woman, dealing with my separate property State of California Conveyance: Grant Deed Grantee: Nature of Conveyance: Date of Conveyance: August 27,1953 Granted for: (Purpose not stated) Description: Lot 37 of Tract No. 2653 as shown on map recorded in Book 31, Pages 95 and 96 of Maps, in the office of the County Recorder of said County. Accepted by State of California, September 14,2953 VII-LA-165-LA-3 (4214) S.S.64th St., E. of Figueroa Street Copied by Remey January 18,1954; Cross referenced by Garcia 3-9-54 Recorded in Book 43031 Page 259, O.R., October 28,1953; #3229 Grantor: Torrance Unified School District-Successor to Perry Sch.Die Grantee: State of California (FM. 12400-1) (FM. 12400-1) Nature of Sonveyance: Grant Deed Date of Conveyance: September 2,1953 Granted for: <u>Public Highway</u> Description: <u>PARCEL 1</u>: That PARCEL 1: That portion of the northerly 9 acres of that portion of Lot 10 of the McDonald Tract, as shown on map recorded in Book 15, pages 21 and 22 of Miscellaneous Records, of said County, lying North-easterly of the land described in the deed to Santa Fe Land Improvement Company, recorded in Book 1345, page 369, of Official Records of said County, included within a strip of land 94.00 feet wide, the easterly line of which is the center line of Hawthorne Ave., 60.00 feet wide, shown as an unnamed street on said map of the McDonald Tract. <u>PARCEL 2</u>: An easement for highway <u>slopess</u> and <u>drainage</u> purposes, upon, over and across that portion of said northerly 9 Acres, lying South of the south line of 186th **Ser**ect, 60 feet wide, per deed to the County of Los Angeles, recorded in Book 12256, page 260 of said Official Records, included within a strip of land 5.00 feet wide, the easterly line of which is the westerly line of Parcel 1 above. The southerly line of said northerly 9 acres is a line parallel with the northerly line of said Lot 10. The grantor further understands that the present intention of the grantee is to construct and maintain a public highway on the lands hereby conveyed in fee. CONDITIONS NOT COPIED Accepted by State of California, September 18, 1953 VII\_LA\_164\_ A (89) W/S Sta.231+47 to Sta.234+57 (Approx.) Copied by Remey January 18,1954; Cross referenced by WAMOTO 8-29-55

13

Recorded in Book 43031 Page 210, C.R., October 28,1953; #3230 Allie C. Sappington, a widow Grantor: State of California Grantee: Nature of Conveyance: (MM. 155) Grant Deed Date of Conveyance: September 15,1953 Granted for: (Purpose not stated) All that real property in the City of El Monte, Description: County of Los Angeles, State of California, described as: Lot 31 of Tract No.4880 as shown on map recorded in Book 117, pages 91 to 93 inclusive of Maps, in the office of the County Recorder of said County. Accepted by State of California, September 28,1953 VII..LA\_26-EMte (1423) Copied by Remey January 18,1954; Cross referenced by WAMOTO 8-3-55. Recorded in Book 43031 Page 212, O.R., October 28,1953; #3231 Grantor: Eddie D.Marquez and Patsy O.Marquez, h/w State of California Grantee: Nature of Conveyance: Quitclaim Deed (FM. 11786-1) Date of Conveyance: August 12,195 Granted for: (Purpose not stated) August 12,1953 That portion of Lot 29 of El Monte Walnut Place, as shown on map recorded in Book 6, page 104, of Maps, in the office of the County Recorder of said County, Description: described as follows: Beginning at a point in the southeasterly line of said lot; distant N.41°16'42" southeasterly line of said lot; distant N.41°16'42" E., 160.87 feet from the most southerly corner of said lot; thence, at right angles, N.48°43'18" W., 77.98 to a point in a line parallel with and distant Southerly, 148.00 feet, measured at right angles, from the southerly line of Garvey Boulevard, as described in deed recorded in Book 11646, page 134, of Official Records, in the office of said County Recorder, said point being the True Point of Beginning of this description; thence continuing N. 48°43'18" W., 29.83 feet to a line parallel with and distant Southerly, 125.00 feet, measured at right angles, from said southerly line: thence along said last at right angles, from said southerly line; thence along said last described parallel line, S.80°50'18" W., 33.27 feet to a line paral-lel with and distant Northwesterly, 129.00 feet, measured at right angles, from said southeasterly line; thence along said last de-scribed parallel line, S.41°16'42" W., 24.35 feet to a line which passes, at right angles, through said southeasterly line at a point distant N.41°16<sup>1</sup>42" E., 110.87 feet from said most southerly corner; thence along said last described line, S.48°43'18" E., 9.72 feet to said first described parallel line; thence along said first described parallel line, N.80°50'18" E., 64.85 feet to said True Point of Beginning. VII\_LA\_26\_B (505-0)Copied by Remey January 18,1954; Cross referenced by IWAMOTO 8-10-55 Recorded in Book 43031 Page 215, O.R., October 28,1953; #3232. Grantor: Walter H. Smith and Alice M. Smith, h/w Grantee: Duave Nature of Conveyance: Grant Deeu Conveyance: July 29,1953 (FM. 11786-1) Freeway Granted for: That portion of Lot 29 of El Monte Walnut Place, as shown on map recorded in Book 6, page 104, of Maps, Description: in the office of the County Recorder of said County, described as follows: Beginning at a point in the southeasterly line of said lot; distant N.41°16442" E., 160.87 feet from the most southerly corner of said lot; - thence,

at right angles, N.48°43'18" W., 77.98 feet to a point in a line parallel with and distant Southerly, 148.00 feet, measured at right angles, from the southerly line of Garvey Boulevard, as described in deed recorded in Book 11646, page 134, of Official Records, in the office of said County Recorder, said point being the True Point of Beginning of this description; thence continuing N.48°43'18" W., 29.83 feet to a line parallel with and distant Southerly, 125.00 feet, measured at right angles, from said southerly line; thence along said last described parallel line, S.80°50'18" W., 33.27 feet to a line parallel with and distant Northwesterly, 129.00 feet, measured at right angles, from said southeasterly line; thence along said last described parallel line. S.80°50'18" W., 33.27 feet to a line parallel with and distant Northwesterly, 129.00 feet, measured at right angles, from said southeasterly line; thence along said last described parallel line. S.41°16'42" W., 24.35 feet measured at right angles, from said southeasterly, 129.00 feet, along said last described parallel line, S.41°16'42" W., 24.35 feet to a line which passes, at right angles, through said southeasterly line at a point distant N.41°16'42" E., 110.87 feet from said most southerly corner; thence along said last described line, S.48°43'18" E., 9.72 feet to said first described parallel line; thence along said first described parallel line, N.80°50'18" E., 64.85 feet to said True Point of Beginning. This conveyance is made for the purposes of a freeway. CONDITIONS NOT COPIED purposes of a freeway. CONDITIONS NOT COPIED Accepted by State of California, September 22, 1953 VII\_LA-26-B (505) On Vineland Copied by Remey January 18,1954; Cross referenced by IWAMOTO 8-10-55 Recorded in Book 43047 Page 107, O.R., October 29,1953; #2609 George John Kletke, an unmarried man, and Mary Grantor: Elette, a widow State of California Grantee: Nature of Conveyance: Grant Deed Date of Conveyance: August 19,1953 Granted for: (Furpose not stated) Description: Lot 17 of Tract No.8032 as shown on map recorded in Book 119, Pages 17 to 19, incl., of Maps, in the office of the County Recorder of said County. Accepted by State of California, September 14,1953 VII-LA-165- LA-3 (4153) S.S.Gage Ave., E.of Figueroa Street Copied by Remey January 18,1954; Cross referenced by arcia 3-9-64 Recorded in Book 43043 Page 369, O.R., October 29,1953; #2610 Grantor: Richard Beringer, a widower Grantee: <u>State of California</u> Nature of Conveyance: Grant Deed (FM,11786-1) Date of Conveyance: August 12,1953 (Purpose not stated) Granted for: The northwesterly 50.00 feet of Lot 24, in Block B of Tract No. 11007, as shown on map recorded in Book 193, pages 22 and 23, of Maps, in the office of the County Recorder of said County.CONDITIONS NOT COPIED Description: Accepted by State of California, September 18,1953 VII\_LA\_26\_B (628) On Waco Copied by Remey January 18,1954; Cross referenced by IWAMOTO 8-10-55.

15

10					
				1 ·	
				ĺ	
and a second second					
Personal in P.	1120 CT Dame 010		an and links		
Recorded II B	ook 43057 Page 313,	U.R., October	30,1953; #3413	1	
Grantor: Man	zell Flournoy and R	eginal A.Flourn	noy, his wife		
8.8	joint tenants			1	
Grantee: Sta	te of California			1	
	veyance: Grant Deed		. · · · · · · · · · · · · · · · · · · ·	1	
				1	
Date of Oblive	yance: September 17	1955			
Granted for:	(Purpose not stated	1)		1	
Description:	Lot 18 of Lennox Fi	lgueroa Street	Tract, as shown on	ł	
× , ×	map recorded in Boo	ok 7, Page 88 c	of Maps, in the off	Lce	
· ·	of the County Recon	der of said Co	untv.		
Accepted by St	tate of California;	Sentember 29.1	953		
VTT_1.A-165_1.A	-3 (3516) N.S. of 48	b St E of Fa		ĺ	
Conied by Bon	ey January 18,1954;		gueroa	l i	
oopied by memo	sy vanuary 10,1934;	Garcia 3-9	iceu by	1	
1	، ب <b>ب</b> ر الج		07		
· · · · · ·			<ul> <li>A set of a set of the figure of the set of</li></ul>		
	• • • • • • • • • • • • • • • • • • •	· · · · ·	· · · · · · · · · · · · · · · · · · ·	· ·	
· · · · · · · · · · · · · · · · · · ·		n an an			
Recorded in Ba	ook 43057 Page 320,	O.R. October	30.1953: #3414		
Grantor: Welt	ter Richter and Hedy	rig Bichton h			
	te of California			د ا	
	veyance: Grant Deed				
Date of Convey	yance: September 1	<b>1953</b>			
Granted for	(Purpose not stated	L)			
Description:	Lot 227 of Winton &	McLeod's Figu	ieroa Street Tract 1	lo. ·	
-	5 as shown on map r	recorded in Boo	T 9. Page 68. of		
	Maps, in the office	of the County	Beconder of gaid		
•	County.	s of the obtilly	mecorder of Bard		
Accented bir di			0.50		
	tate of California,	September 20,1	.953	· •	
VII-165- 14	1_3 (4285) S.S.67th	Street L. of F1	gueroa Street	[	
Copied by Reme	y January 18,1954;	Cross referen	iced by		
		Garcia 3-9-5	<b>4</b> ••••••••••••••••••••••••••••••••••••		
		ن ۲۰۰۰ م ر		· .	
				:	
		· · · ·	•	•	
Beconded in Be	or Hanfo Dogo 58	P October 3	0 1052 Halize		
	ook 43060 Page 58, 0		,1955; #3415		
	Lie A. Underwood, a s	single man			
	te of California	с.			
Nature of Conv	reyance: Grant Deed	FM.Z	0031	, I	
Date of Convey	ance: August 28,19	53			
Granted for:					
	That portion of Lot	20 of Theat M	a 2672 or chown or	•	
pescription.	That portion of Lot	JU DI IPaci I	and C of Mong in	1	
	map recorded in Boo	k 40, pages 5	and 0, 01 Maps, 11		
	the office of the C			•	
•	described as follow				
	west line of said 1	ot, distant th	lereon S. 0°04'14"	ţ	
E 264 feet f	rom the northwest c	orner of said	lot: thence along		
said west line	, S. 0°04'14" E., 19	8.00 feet. the	nce parallel with	}	,
the north line	of said lot N.8994	51781 E 90 h	7 foot thomas N	ļ	
2006 1101 W	.98.23 feet: thence	J 10 He 10010	data nonth Tima a		
09°45 10° W., C	59.56 feet to the po	int of beginni	ng. This conveyand	e	
is made for th	le purposes of a fre	eway. CONDITI	UNS NOT COPLED		
Accepted by St	ate of California,	September 14,1	953		
VII_LA_165_ A	(6578) Sta. 557+41	- 559+39 Rt.			÷
Copied by Reme	y January 19,1954;	Cross referen	ced by		
			TO 8-16-55 -		
	• آميد برمين جانب				
Recorded in Ba	ok 43060 Page 82, 0	.R., October 3	0,1953: #3416		
	Albert Fiesel and				
	te of California				
Noture of Con-	Cont Dead				
Data and Conv	veyance: Grant Deed vance: September 14	M.R	.52-3		Đế chiến thể thế
Date of Convey	ance: September 14	,1733 FM.20	0031.		
Granted for:					
Description:	That portion of Lot				
• • • • • •	of Lot 8 of the 750				
	Rocha in Rancho San			n	
	Book 52, Page 3 of				
	office of the Count	A BOUNNY			
	orreg or and count	A TECOLORI, OL	said County, descri	bed	

as follows: Beginning at the northwesterly corner of said lot; thence along the north line of said lot, S. 89°43'55" E., 205.46 feet; thence S. 3°01'19" W., 1122.45 feet; thence S. 2°52' E., 203.45 feet to the south line of said lot; thence along said south line N.89°50'56" W., 164.89 feet to the southwest corner of said lot; thence along the west line of said lot; N.0°20'30" E., 1324.00 feet to the point of beginning. This conveyance is made for the purposes of a freeway. CONDITIONS NOT COPIED Accepted by State of California, September 29,1953 VII-LA-165-A (6627) Sta.496 -509+50 Copied by Remey January 19,1954: Cross referenced by KAHL 9-1-55 Copied by Remey January 19,1954; Cross referenced by KAHL 9-1-55 Recorded in Book 43060 Page 71, O.R., October 30,1953; #3417 Grantor: James Jirsa and Mae E.Jirsa, h/w State of California Grantee: Nature of Conveyance: (FM.11786-1) Grant Deed Date of Conveyance: September 14,1953 Granted for: (Purpose not stated) Description: Lots 10 and 11 in Block C of Tract No.11007 as shown on map recorded in Book 193, pages 22 and 23, of Maps, in the office of the County Recorder of said County. CONDITIONS NOT COPIED Accepted by State of California, September 28,1953 VII.LA\_26-B (653) W.of Baldwin Park Blvd. Copied by Remey January 19,1954; Cross referenced by IWAMOTO 8-12-55 Recorded in Book 43057 Page 322, O.R., October 30,1953; #3419 Grantor: Marion A.De Suza and Ethel E. De Suza, h/w State of California Conveyance: Grant Deed Grantee: Nature of Conveyance: (MM. 195) Date of Conveyance: August 19,1953 Granted for: (Furpose not stated) Description: Lot 1321 of Tract No. 6170, as per map recorded in Book 70, pages 50 to 53, of Maps, in the office of the County Recorder of said County. Accepted by State of California, September 14,1953 VILLA\_2\_LA\_1 (1671) N.side Del Valle St. Betw.Shoup Ave.& CostansoSS Conted by Barey January 19 1954. Group referenced by WALKOTO Balsafe Copied by Remey January 19,1954; Cross referenced by IWAMOTO 8-15-55 Recorded in Book 43059 Page 333, O.R., October 30, 1953; #3941 Grantor: State of California Grantee: <u>O. H. Churchill Company, a/c</u> Nature of Conveyance: Grant Deed M.M. 158 Date of Conveyance: September 24, 1953 Granted for: Lot 9 of the Ellis Tract, in the County of Los Angeles, State of California, as per map recorded in Book 10, page 39 of Miscellaneous Records, in the office of the county recorder of said county. Description: EXCEPT therefrom that portion thereof described as follows: Beginning at the most easterly corner of said Lot 9; \_ thence southwesterly, along the southeasterly line of said lot, a distance of 50 feet; thence northerly in a direct line, to a point on the northeasterly line of said lot, distant thereon, 30 feet northwesterly from said most easterly corner; thence southeasterly, along said northeasterly line, a distance of 30 feet to the point of beginning.

ſ

E-133

The Director of Public Works has heretofore found and determined and does hereby find and determine, that the said lands were acquired for State Highway Purposes and are no longer necessary, and are not now being used for highway uses or purposes Copied by Willett, January 19, 1954; Cross Referenced by

Ehnes 5-20-55

ノミーア

Recorded in Book 43070 Page 182, 0.R., November 2, 1953; #3207 Grantor: State of California

Grantor: State of California Grantee: Jacob Glouberman, a married man Nature of Conveyance: Grant Deed Date of Conveyance: October 28, 1953 Granted for: (Purpose not stated) Description: Lot 3 of Chadwick Subdivision of Blocks 1, 2 and 12, Woolen Mill Tract, as per map recorded in Book 16, page 59, of Miscellaneous Records, in the office of the County Recorder of said County. EXCEPTING THEREFROM that portion thereof included

within the lines of Lot 3 in Block 12 of Subdivision of Lots 500, 501, 502, and 503 of the Reservoir Lands commonly known as the Woolen Mill Tract, as per map recorded in Book 42, page 409, of Deeds, in the office of the County Recorder of said County. Deeds, in the office of the county necorder of casements of SUBJECT to restrictions, reservations and easements of record.

AND BE IT FURTHER KNOWN: FIRST, the Director of Public Works has heretofore found and determined and does hereby find and determine, that the said lands were acquired for State highway purposes and are no longer necessary, and are not now being used for highway uses or purposes.

CONDITIONS NOT SOPIED. VII-LA-165-LA-5 (D-668)

Copied by Willett, January 20, 1954; Cross Referenced by Garcia 4-26-54

Recorded in Book 43070 Page 168, O.R., November 2, 1953; #3208 Grantor: Hazel Kirk Sphar, also known as H. Kirk Sphar, a widow Grantee: <u>State of California</u> Nature of Conveyance: Grant Deed Date of Conveyance: August 31, 1953

Granted for: (Purpose not stated) Description: <u>PARCEL 1:</u> Lot 10 and the north 31 feet of Lot 11 in Block 13 of Zobelein's Grand Avenue and Figueroa Street Tract, as shown on map recorded in Book 9, page 41 of Maps, in the office of the County Recorder

page 41 of maps, in the office of the county meconet. of said County. <u>PARCEL 2:</u> That part of Lot 4 in said Block 13, described as follows: Beginning at a point in the westerly line of said Lot 4, N. 0° 08' 30" W., 11.11 feet from the most southerly corner of said Lot 4; thence along the west line of said lot, N. 0° 08' 30" W., to the northeast corner of Lot 10 in said Block; thence Easterly along the easterly prolongation of the north line of said Lot 10 to the northwest line of Hope Street; thence Southwest along said northwest line to a point N. 89° 32' 30" E., 5.98 feet from the point of beginning; thence S. 89° 32' 30" W., 5.98 feet to the said point of beginning.

Accepted by State of California, September 28, 1953 VII-LA-165-LA-4 (3035) E.S. of Flower Drive, S. of 38th St. Copied by Willett, January 20, 1954; Cross Referenced by Garcia 4-26-54 Recorded in Book 43070 Page 193, O.R., November 2, 1953; #3209 Grantor: George J. Emmert and Ida Emmert, h/w Grantee: <u>State of California</u> Nature of Conveyance: Grant Deed Nature of Conveyance: Grant Deed Date of Conveyance: September 15, 1953 Granted for: (Purpose not stated) Description: Lot 31 of Tract No. 8347 as shown on map recorded in Book 95, Pages 72 and 73, of Maps, in the office of the County Recorder of said County. Accepted by State of California, September 29, 1953 VII-LA-165-LA-3 (4183) S.S. 63rd Place E. of Figueroa Street Conied by Willett, January 20, 1954: Cross Referenced by Garcia 44 Copied by Willett, January 20, 1954; Cross Referenced by Garcia 4-26-54 Recorded in Book 43070 Page 170, 0.R., November 2, 1953; #3210 Marie Calcaterra, as her separate property Grantor: <u>State of California</u> Grantee: Nature of Conveyance: Grant Deed Date of Conveyance: September 17, 1953 Granted for: (Purpose not stated) Description: Lot 17 of Lennox Figueroa Street Tract, as shown on map recorded in Book 7, page 88 of Maps, in the office of the County Recorder of said County. Accepted by State of California, September 29, 1953 VII-LA-165-LA-3 (3515) N.S. of 48th St., E. of Figueroa Copied by Willett, January 20, 1954; Cross Referenced by Garcia 4-26-54 #3211 Recorded in Book 43070 Page 172, O.R., November 2, 1953; Hugo Herman Hoffman and Frances A. Hoffman, h/w Grantor: Grantee: <u>State of California</u> Nature of Conveyance: Grant Deed (MM. 188) Date of Conveyance: September 15, 1953 Granted for: (Purpose not stated) Description: Lot 35 of Tract 1083, as per map recorded in Book 17, page 84, of Maps, of said County. Accepted by State of California, October 9, 1953 VII-LA-161-LA (903) Copied by Willett, January 20, 1954; Cross Referenced by IWAMOTO 7-25-55 Recorded in Book 43080 Page 243, 0.R., November 3, 1953; #3124 Mary Jane Mehaffey, a widow Grantor: State of California Grantee: (MM. 212) Nature of Conveyance: Grant Deed Yance: June 8, 1953 <u>Public Highway Purposes</u> All that real property in the City of Alhambra, County of Los Angeles, State of California, described as: The west 15 feet of Lot 58 of Tract No. 4376 as shown on map recorded in Book 48, pages 86 and 87 of Maps of said County. The grantor further understands out intention of the grantee is to construct and Date of Conveyance: Granted for: Description: that the present intention of the grantee is to construct and maintain a public highway on the lands hereby conveyed in fee. Conditions not copied. Accepted by the State of California, September 28, 1953 VII-LA-167-Alh (2444) Sta. 62#96 to 63#46 Rt. Approx. Copied by Willett, January 20, 1954; Cross Referenced by IWAMOTO 8-16-55

19

Recorded in Book 43079 Page 210, O.R., November 3, 1953; #3136 Grantor: John Walsh Russell, a widower Grantee: <u>State of California</u> Nature of Conveyance: Grant Deed Date of Conveyance: September 15, Granted for: (Purpose not stated) 1953 All that real property in the City of Los Angeles, County of Los Angeles, State of California, described as: Lot 7 in Block 13 of Zobelein's Grand Description: described as: Lot 7 in Block 13 of Zobelein's Grand Avenue and Figueroa Street Tract, as shown on map recorded in Book 9, page 41 of Maps, in the office of the County Recorder of said County. SUBJECT TO general and special County and City Taxes for the fiscal year 1953-54, a lien not yet payable, and to covenants, conditions, restrictions, and reservations of record, if any. Accepted by State of California, October 5, 1953 VII-LA-165-LA-4 (3032) E.S. of Flower Drive S. of 38th St. Copied by Willett, January 20, 1954; Cross Referenced by Garcia 4-26-54 Recorded in Book 43079 Page 247, O.R., November 3, 1953; #3137 Grantor: Willie Swanigan and Helen L. Swanigan, h/w Grantee: <u>State of California</u> Nature of Conveyance: Grant Deed Date of Conveyance: September 8, Granted for: (Purpose not stated 1953 (Purpose not stated) All that real property in the City of Los Angeles, County of Los Angeles, State of California, described as: Lot 55 of Winton & McLeod's Figueroa Street Tract No. 5 as shown on map recorded in Book 9, Page 68 of Maps, in the office of the County Recorder Description: of said County. Accepted by State of California, September 22, 1953 Copied by Willett, January 20, 1954; Cross Referenced by VII-LA-165-LA-3 (4240) S.S. 65th St., E. of Figueroa Street Garcia 4-26-54 Recorded in Book 43079 Page 249, O.R., November 3, 1953; #3138 Grantor: Marguerite Moseley, an unmarried woman, who acquired title as Marguerite Moseley, a married woman, as her sole and separate property Grantee: <u>State of California</u> Nature of Conveyance: Grant Deed Date of Conveyance: September 11, 1953 Granted for: (Purpose not stated) All that real property in the City of Los Angeles, County of Los Angeles, State of California, described as: Lot 10 of Ware Moneta Avenue and Figueroa Street Tract, as shown on map recorded in Book 7, Page 81 of Maps, in the office of the County Recorder of Description: said County. Accepted by State of California, September 29, 1953 VII-LA-165-LA-3 (3587) N.S. 51st St., E. of Figueroa St. Copied by Willett, January 20, 1954; Cross Referenced by Garcia 4-26-54

Recorded in Book 43079 Page 226, O.R., November 3, 1953; #3139 Grantor: Benjamin Greenstein and Esther Greenstein, h/w, also known as Benjamin Green and Esther Green Grantee: <u>State of California</u> Nature of Conveyance: Grant Deed Date of Conveyance: September 15, Granted for: (Purpose not stated) 1953 Lot 195 of Walnut Park as shown on map recorded in Book 8, Page 80 of Maps, in the office of the County Description: Recorder of said County. Accepted by State of California, September 28, 1953 VII-LA-165-LA-3 N.S. of 47th St., E. of Figueroa (3473) Copied by Willett, January 21, 1954; Cross Referenced by Jarcia 4-26-54 Recorded in Book 43079 Page 224, O.R., November 3, 1953; #3141 Grantor: King W. Vidor and Elizabeth Hill Vidor, h/w Grantee: <u>State of California</u> Nature of Conveyance: <u>Easement</u> Date of Conveyance: August 31, 1953 Granted for: <u>Public Highway Slopes</u> Description: That portion of Rancho Topanga Milibu Sequit as per Patent recorded in Book 1, page 407, et seq., of Patents, records of said County, conveyed to King W. Vidor and Elizabeth Hill Vidor, husband and wife, by by deed recorded in Book 23206, page 168, of Official Records of said County, included within a strip of land 10 feet wide, the northerly line of said strip being coincident with the southerly line of the 100-foot strip of land described in deed to said State recorded in Book 20716, page 385, of said Official Records. SUBJECT TO: General<sup>6</sup> special County and City Taxes; Covenants conditions restrictions reservations rights and Covenants, conditions, restrictions, reservations, rights and rights-of-way of record, if any; Easements or rights-of way over said land for utility or street purposes, if any.CONDITIONS NOT COPIEN Accepted by State of California, September 28, 1953; VII-LA-60-A Sta. 180+62-181+87 Rt. (129) Copied by Willett, January 21, 1954; Cross Referenced by O.K. L.J.E. 8-4-55 Recorded in Book 43079 Page 238, O.R., November 3, 1953; #3142 State of California James D'Angelo and Margaret D'Angelo, h/w, as joint Grantor: Grantee: tenants Nature of Conveyance: Grant Deed (MM. 149) Date of Conveyance: September 24, 1953 Granted for: (Purpose not stated) Those portions of Lots 20 and 21 of Grand View Description: Boulevard Tract, as per map recorded in Book 7, page 122 of Maps, in the office of the County Recorder of said County, described as a whole as follows: Beginning at the northeasterly corner of the southerly 50 feet of said Lot 21; thence Northerly along the easterly lines of said Lots 21 and 20, a distance of 62 feet; thence Westerly along a line parallel with the southerly line of said Lot 20, a distance of 174.75 feet to the easterly line of Argyle Avenue as condemned in a certain action by the City of Los Angeles, a certified copy of the Final Decree therefor having been recorded in Book 13142, page 285 of Official Records of said County; thence Southerly along said easterly line of Argyle Avenue a distance 62 feet to the north-westerly corner of said southerly 50 feet of Lot 21; thence Easterly along the northerly line of said southerly 50 feet of Lot 21, a distance of 174.75 feet to the point of beginning. EXCEPTING AND RESERVING unto the State of California any and all rights of ingress to or egress from the land herein conveyed over E-133

and across the northerly line thereof.

It is the purpose of the foregoing exception and reservation to provide that no easement of access to the Hollywood Freeway shall attach or be appurtenant to the property hereby conveyed. SUBJECT to restrictions, reservations and easements of

record BE IT FURTHER KNOWN: FIRST, the Director of Public Works has heretofore found and determined and does hereby find and determine, that the said lands were acquired for State highway purposes and are no longer necessary, and are not now being used for highway uses or purposes; CONDITIONS NOT COPIED. VII: DA-2-DA-4 (D-1049)

Copied by Willett, January 21, 1954; Cross Referenced by IWAMOTO 8-16-55

Recorded in Book 43079 Page 228, O.R., November 3, 1953; #3143 Grantor: State of California

Samuel C. Elkin, a single man Grantee: Nature of Conveyance: Grant Deed Date of Conveyance: September 24, 1953 (Purpose not stated) Granted for: Description:

Those portions of Lots 1, 2, 3 and 4 of Tract No. 597, as per map recorded in Book 15, page 76 of Maps, records of said County; and that portion of Lot 42 of Tract No. 833 as per map recorded in Book 17, page 57 of Maps, records of said County, described as a

M.M. 148

whole as follows: Beginning at the southeasterly corner of said Lot 42; thence Westerly, along the southerly line of said Lot 42, a distance of Westerly, along the southerly line of said Lot 42, a distance of 97.55 feet to the southwesterly corner thereof; thence Southerly, along the easterly line of said Lots 3, 2 and 1, a distance of 117.80 feet to the southeasterly corner of said Lot 1; thence Westerly, along the southerly line of said Lot 1, a distance of 50 feet; thence N. 0° 11' 41" W., along a line parallel with the easterly line of said Lots 1 and 2, a distance of 85 feet; thence N. 50° 15' 35" W., a distance of 154.09 feet; thence S. 81° 44' 00" E., in a direct line, a distance of 258.64 feet to a point distant thereon 10 feet Westerly from the intersection of the easterly prolongation of said direct line with the easterly line of said Lot 42; thence Southeasterly in a direct line, a distance of 15.14 feet to a point on said easterly line of Lot 42, distant thereon, 16.03 feet Northerly from said southeasterly corner of Lot 42; thence Southerly, along said easterly line of Lot 42, a distance of 16.03 feet to the point of beginning. EXCEPTING AND RESERVING unto the State of California any and

EXCEPTING AND RESERVING unto the State of California any and all rights of vehicular access to or from the land herein conveyed

over and across the westerly and southwesterly lines thereof. It is the purpose of the foregoing exception and reservation to provide that no easement of vehicular access over and across said westerly and southwesterly lines shall attach or be appurtenant to the property hereby conveyed.

SUBJECT to restrictions, reservations and easements of record. AND BE IT FURTHER KNOWN: FIRST, the Director of Public Works has heretofore found and determined and does hereby find and determine, that the said lands were acquired for State highway purposes and are no longer necessary and are not now being used for highway uses or purposes.

Conditions not copied. VII-LA-2-LA-4 (D-215)

Copied by Willett, January 21, 1954; Cross Referenced by Ehnes 5-20-22 Recorded in Book 43102 Page 325, O.R., Nov. 5, 1953; #3065 Grantor: George H. Taylor and Bella P. Taylor, h/w Grantee: State of California Nature of Conveyance: (CS, B-613-4)Grant Deed Date of Conveyance: April 16, 1953 Granted for: Public Highway Purposes That portion of the northeast quarter of the northeast quarter of Section 18, T. 4 S., R. 11 W., in the Rancho Los Coyotes, in said County, described as Description:

follows:

follows: Beginning at a point in the north line of said Section 18, distant thereon S. 89°22°58" W., 895.47 feet from the northeast corner of said section; thence S. 0°20°22" E., 30.00 feet to the True Point of Beginning; thence S. 0°20°22" E., 4.91 feet to a curve concave southerly and having a radius of 19,947 feet; thence Westerly along said curve, from a tangent that bears S. 88°06°41" W., through an angle of 0°09'28", a distance of 54.93 feet to a line parallel with and distant S. 89°22°58" W., 54.93 feet from the course above described as "S. 0°20°22" E., 4.91 feet"; thence along said parallel line, N. 0°20°22" W., 6.21 feet to the south line of the north 30 feet of said section; thence along said south line, N. 89°22°58" E., 54.93 feet to the True Point of Beginning. The grantor further understands that the present intention of the grantee is to construct and maintain a public highway on the lands hereby conveyed in fee.

the lands hereby conveyed in fee. Accepted by State of California, Sept. 28, 1953 VII-LA-178-A (117)

Copied by Rodriguez, January 21, 1954; Cross Referenced by IWAMOTO 8-16-55

Recorded in Book 43102 Page 332, 0.R., Nov. 5, 1953; #3066 Grantor: Quan F. Thout, a married woman, as her separate property State of California Grantee: Nature of Conveyance:- Grant Deed Date of Conveyance: Sept. 3, 1953 Granted for: (Purposes not stated) Description: Lot 147 of Walnut Park as shown on map recorded in

Book 8, Page 80 of Maps, in the office of the County Recorder of said County. Accepted by State of California, Sept. 29, 1953 VII-LA-165-LA-3 (3431) S.S. of 45th St., E. of Figueroa Copied by Rodriguez, January 21, 1954; Cross Referenced by

Garcia 4-26-54

Recorded in Book 43103 Page 337, 0.R., Nov. 5, 1953; #3067 - -Grantor: Stacey Washington also known as Stacy Washington, and Goldie Washiggton, his wife, as joint tenants State of California Grantee: Nature of Conveyance: Grant Deed Date of Conveyance: August 10, 1953 Granted for: (Purposes not stated) Nature of Conveyance:

Lot 200 of Walnut Park as shown on map recorded in Description: Book 8, Page 80 of Maps, in the office of the County Recorder of said County.

Accepted by State of California, Sept. 1, 1953 VII-LA-165-LA-3 (3468) N.S. of 47th St., E. of Figueroa Copied by Rodriguez, January 21, 1954; Cross Referenced by

Garcia 4-26-54

Recorded in Book 43102 Page 329; 0.R., Nov. 5, 1953; #3068; #	
Grantor: Eldesso Craven and Josephine Craven, h/w Grantee: State of Califrnia	1
Nature of Conveyance: Grant Deed	-
Date of Conveyance: Sept. 15, 1953	
Granted for: (Purposes not stated) Description: Lot 174 of Winton & McLeod's Figueroa Street Tract	
No. 5 as shown on map recorded in Book 9, Page 68, of	
Maps, in the office of the County Recorder of said	
County. Accepted by State of California, Sept. 28, 1953	• * 2
VII-LA-165-LA-3 (4269) S.S. 66th Street E. of Figueroa Street	-
Copied by Rodriguez, January 21, 1954; Cross Referenced by	
	$\sim$
Recorded in Book 43102 Page 436, 0.R., Nov. 5, 1953; #3069	
Grantor: William Robert Wenzel, also known as William R. Wenzel, and Nina May Wenzel, h/w	х. Х.
Grantee: State of California (MM. 155)	
Nature of Conveyance: Grant Deed	•
Date of Conveyance: Sept. 14, 1953 Granted for: (Purposes not stated)	<u>.</u>
Description: All that real property in the City of El Monte, County	7
of Los Angeles; State of California, described as:	
The westerly 45.00 feet of the easterly 135.00 feet of Lot 1 of Tract No. 13021 as shown on map recorded	
in Book 252, page 28, of Maps, in the office of the	. ·
County Recorder of said County.	*
Accepted by State of California, Sept. 28, 1953 VII-LA-26-EMte (1475) W. of Meeker	
Copied by Rodriguez, Jan. 21, 1954; Cross Referenced by	•
IWAMOTO 8-3-55.	
	•
Recorded in Book 43102 Page 296, 0.R., Nov. 5, 1953; #3070 Grantor: Fay M. Wiegel and Florence L. Wiegel, h/w	1
Grantee: <u>State of California</u> (FM 11786-1)	2. 1953
Nature of Conveyance: Grant Deed1953 Date of Conveyance: Sept. 1	- / - / / / /
Nature of Conveyance: Grant Deed1953 Date of Conveyance: Sept. 12 Granted for: (Purposes not stated)	
Nature of Conveyance: Grant Deed1953 Date of Conveyance: Sept. 12 Granted for: (Purposes not stated) Description: The northwesterly 74 feet of Lots 17 and 18 in Block I Tract No. 11007, as shown on map recorded in Book 193	3 of
Nature of Conveyance: Grant Deed1953 Date of Conveyance: Sept. 12 Granted for: (Purposes not stated) Description: The northwesterly 74 feet of Lots 17 and 18 in Block Tract No. 11007, as shown on map recorded in Book 193 22 and 23, of Maps, in the office of the County Re-	3 of
Nature of Conveyance: Grant Deed1953 Date of Conveyance: Sept. 12 Granted for: (Purposes not stated) Description: The northwesterly 74 feet of Lots 17 and 18 in Block Tract No. 11007, as shown on map recorded in Book 193 22 and 23, of Maps, in the office of the County Re- corder of said County.	3 of
Nature of Conveyance: Grant Deed1953 Date of Conveyance: Sept. 12 Granted for: (Purposes not stated) Description: The northwesterly 74 feet of Lots 17 and 18 in Block I Tract No. 11007, as shown on map recorded in Book 193 22 and 23, of Maps, in the office of the County Re- corder of said County. Conditions not copied. Accepted by State of California, Sept. 28, 1953	3 of
Nature of Conveyance: Grant Deed1953 Date of Conveyance: Sept. 12 Granted for: (Purposes not stated) Description: The northwesterly 74 feet of Lots 17 and 18 in Block I Tract No. 11007, as shown on map recorded in Book 193 22 and 23, of Maps, in the office of the County Re- corder of said County. Conditions not copied. Accepted by State of California, Sept. 28, 1953 VII-LA-26-B (639) On Baldwin Park Blvd.	3 of
Nature of Conveyance: Grant Deed1953 Date of Conveyance: Sept. 12 Granted for: (Purposes not stated) Description: The northwesterly 74 feet of Lots 17 and 18 in Block I Tract No. 11007, as shown on map recorded in Book 193 22 and 23, of Maps, in the office of the County Re- corder of said County. Conditions not copied. Accepted by State of California, Sept. 28, 1953 VII-LA-26-B (639) On Baldwin Park Blvd. Copied by Rodriguez, Jan. 21, 1954; Cross Referenced by	3 of
Nature of Conveyance: Grant Deed1953 Date of Conveyance: Sept. 12 Granted for: (Purposes not stated) Description: The northwesterly 74 feet of Lots 17 and 18 in Block I Tract No. 11007, as shown on map recorded in Book 193 22 and 23, of Maps, in the office of the County Re- corder of said County. Conditions not copied. Accepted by State of California, Sept. 28, 1953 VII-LA-26-B (639) On Baldwin Park Blvd.	3 of
Nature of Conveyance: Grant Deed1953 Date of Conveyance: Sept. 12 Granted for: (Purposes not stated) Description: The northwesterly 74 feet of Lots 17 and 18 in Block I Tract No. 11007, as shown on map recorded in Book 193 22 and 23, of Maps, in the office of the County Re- corder of said County. Conditions not copied. Accepted by State of California, Sept. 28, 1953 VII-LA-26-B (639) On Baldwin Park Blvd. Copied by Rodriguez, Jan. 21, 1954; Cross Referenced by WAMOTO 8-10-55	3 of
Nature of Conveyance: Grant Deed1953 Date of Conveyance: Sept. 12 Granted for: (Purposes not stated) Description: The northwesterly 74 feet of Lots 17 and 18 in Block I Tract No. 11007, as shown on map recorded in Book 193 22 and 23, of Maps, in the office of the County Re- corder of said County. Conditions not copied. Accepted by State of California, Sept. 28, 1953 VII-LA-26-B (639) On Baldwin Park Blvd. Copied by Rodriguez, Jan. 21, 1954; Cross Referenced by WAMOTO 8-10-55	3 of
Nature of Conveyance: Grant Deed1953 Date of Conveyance: Sept. 12 Granted for: (Purposes not stated) Description: The northwesterly 74 feet of Lots 17 and 18 in Block 1 Tract No. 11007, as shown on map recorded in Book 193 22 and 23, of Maps, in the office of the County Re- corder of said County. Conditions not copied. Accepted by State of California, Sept. 28, 1953 VII-LA-26-B (639) On Baldwin Park Blvd. Copied by Rodriguez, Jan. 21, 1954; Cross Referenced by WAMOTO 8-10-55 Recorded in Book 43102 Page 420, O.R., Nov. 5, 1953; #3071 Grantor: Robert C. Symonds and Gladys E. Symonds, h/w	3 of
Nature of Conveyance: Grant Deed 953 Date of Conveyance: Sept. 12 Granted for: (Purposes not stated) Description: The northwesterly 74 feet of Lots 17 and 18 in Block 1 Tract No. 11007, as shown on map recorded in Book 193 22 and 23, of Maps, in the office of the County Re- corder of said County. Conditions not copied. Accepted by State of California, Sept. 28, 1953 VII-LA-26-B (639) On Baldwin Park Blvd. Copied by Rodriguez, Jan. 21, 1954; Cross Referenced by WAMOTO 8-10-55 Recorded in Book 43102 Page 420, O.R., Nov. 5, 1953; #3071 Grantor: Robert C. Symonds and Gladys E. Symonds, h/w Grantee: State of California Nature of Conveyance: Grant Deed (MM. 237)	3 of
Nature of Conveyance: Grant Deed1953 Date of Conveyance: Sept. 12 Granted for: (Purposes not stated) Description: The northwesterly 74 feet of Lots 17 and 18 in Block I Tract No. 11007, as shown on map recorded in Book 193 22 and 23, of Maps, in the office of the County Re- corder of said County. Conditions not copied. Accepted by State of California, Sept. 28, 1953 VII-LA-26-B (639) On Baldwin Park Blvd. Copied by Rodriguez, Jan. 21, 1954; Cross Referenced by WAMOTO 8-10-55 Recorded in Book 43102 Page 420, O.R., Nov. 5, 1953; #3071 Grantor: Robert C. Symonds and Gladys E. Symonds, h/w Grantee: State of California Nature of Conveyance: Grant Deed (MM. 237) Date of Conveyance: October 23, 1953	3 of
Nature of Conveyance: Grant Deed 953 Date of Conveyance: Sept. 12 Granted for: (Purposes not stated) Description: The northwesterly 74 feet of Lots 17 and 18 in Block I Tract No. 11007, as shown on map recorded in Book 193 22 and 23, of Maps, in the office of the County Re- corder of said County. Conditions not copied. Accepted by State of California, Sept. 28, 1953 VII-LA-26-B (639) On Baldwin Park Blvd. Copied by Rodriguez, Jan. 21, 1954; Cross Referenced by WAMOTO 8-10-55 Recorded in Book 43102 Page 420, O.R., Nov. 5, 1953; #3071 Grantor: Robert C. Symonds and Gladys E. Symonds, h/w Grantee: State of California Nature of Conveyance: Grant Deed (MM. 237) Date of Conveyance: October 23, 1953 Granted for: Freeway Purposes	3 of
<ul> <li>Nature of Conveyance: Grant Deed 953 Date of Conveyance: Sept. 12 Granted for: (Purposes not stated)</li> <li>Description: The northwesterly 74 feet of Lots 17 and 18 in Block 1 Tract No. 11007, as shown on map recorded in Book 193, 22 and 23, of Maps, in the office of the County Re- corder of said County. Conditions not copied.</li> <li>Accepted by State of California, Sept. 28, 1953</li> <li>VII-LA-26-B (639) On Baldwin Park Blvd.</li> <li>Copied by Rodriguez, Jan. 21, 1954; Cross Referenced by WAMOTO 8-10-55</li> <li>Recorded in Book 43102 Page 420, O.R., Nov. 5, 1953; #3071</li> <li>Grantor: Robert C. Symonds and Gladys E. Symonds, h/w</li> <li>Grantee: State of California Nature of Conveyance: Grant Deed (MM. 237)</li> <li>Date of Conveyance: October 23, 1953</li> <li>Granted for: Freeway Purposes</li> <li>Description: PARCEL 1: That portion of Block 181 of Los Angeles Olive Growers association Lands, in the City of Los</li> </ul>	3 of
<ul> <li>Nature of Conveyance: Grant Deed 953 Date of Conveyance: Sept. 12 Granted for: (Purposes not stated)</li> <li>Description: The northwesterly 74 feet of Lots 17 and 18 in Block 1 Tract No. 11007, as shown on map recorded in Book 193, 22 and 23, of Maps, in the office of the County Re- corder of said County. Conditions not copied.</li> <li>Accepted by State of California, Sept. 28, 1953</li> <li>VII-LA-26-B (639) On Baldwin Park Blvd.</li> <li>Copied by Rodriguez, Jan. 21, 1954; Cross Referenced by WAMOTO 8-10-55</li> <li>Recorded in Book 43102 Page 420, O.R., Nov. 5, 1953; #3071</li> <li>Grantor: Robert C. Symonds and Gladys E. Symonds, h/w</li> <li>Grantee: State of California Nature of Conveyance: Grant Deed (MM. 237)</li> <li>Date of Conveyance: October 23, 1953</li> <li>Granted for: Freeway Purposes</li> <li>Description: PARCEL 1: That portion of Block 181 of Los Angeles Olive Growers association Lands, in the City of Los Angeles. County of Los Angeles. as per map recorded</li> </ul>	3 of
<ul> <li>Nature of Conveyance: Grant Deed 953 Date of Conveyance: Sept. 12 Granted for: (Purposes not stated)</li> <li>Description: The northwesterly 74 feet of Lots 17 and 18 in Block 1 Tract No. 11007, as shown on map recorded in Book 193, 22 and 23, of Maps, in the office of the County Re- corder of said County. Conditions not copied.</li> <li>Accepted by State of California, Sept. 28, 1953</li> <li>VII-LA-26-B (639) On Baldwin Park Blvd.</li> <li>Copied by Rodriguez, Jan. 21, 1954; Cross Referenced by WAMOTO 8-10-55</li> <li>Recorded in Book 43102 Page 420, O.R., Nov. 5, 1953; #3071</li> <li>Grantor: Robert C. Symonds and Gladys E. Symonds, h/w</li> <li>Grantee: State of California Nature of Conveyance: Grant Deed (MM. 237)</li> <li>Date of Conveyance: October 23, 1953</li> <li>Granted for: Freeway Purposes</li> <li>Description: PARCEL 1: That portion of Block 181 of Los Angeles Olive Growers association Lands, in the City of Los</li> </ul>	3 of
<ul> <li>Nature of Conveyance: Grant Deed 53 Date of Conveyance: Sept. 12 Granted for: (Purposes not stated)</li> <li>Description: The northwesterly 74 feet of Lots 17 and 18 in Block 1 Tract No. 11007, as shown on map recorded in Book 193 22 and 23, of Maps, in the office of the County Re- corder of said County. Conditions not copied.</li> <li>Accepted by State of California, Sept. 28, 1953</li> <li>VII-LA-26-B (639) On Baldwin Park Blvd.</li> <li>Copied by Rodriguez, Jan. 21, 1954; Cross Referenced by WWAMOTO 8-10-55</li> <li>Recorded in Book 43102 Page 420, O.R., Nov. 5, 1953; #3071</li> <li>Grantor: Robert C. Symonds and Gladys E. Symonds, h/w</li> <li>Grantee: State of California Nature of Conveyance: Grant Deed (MM. 237)</li> <li>Date of Conveyance: October 23, 1953</li> <li>Granted for: Freeway Purposes</li> <li>Description: PARCEL 1: That portion of Block 181 of Los Angeles Olive Growers association Lands, in the City of Los Angeles, County of Los Angeles, as per map recorded in Book 53, page 27 of Miscellaneous Records in the</li> </ul>	3 of
<ul> <li>Nature of Conveyance: Grant Deed 53 Date of Conveyance: Sept. 13 Granted for: (Purposes not stated)</li> <li>Description: The northwesterly 74 feet of Lots 17 and 18 in Block 17 Tract No. 11007, as shown on map recorded in Book 193 22 and 23, of Maps, in the office of the County Recorder of said County. Conditions not copied.</li> <li>Accepted by State of California, Sept. 28, 1953</li> <li>VII-LA-26-B (639) On Baldwin Park Blvd.</li> <li>Copied by Rodriguez, Jan. 21, 1954; Cross Referenced by INMAMOTO 8-10-55</li> <li>Recorded in Book 43102 Page 420, O.R., Nov. 5, 1953; #3071</li> <li>Grantor: Robert C. Symonds and Gladys E. Symonds, h/w</li> <li>Grantee: State of California</li> <li>Nature of Conveyance: Grant Deed (MM. 237)</li> <li>Date of Conveyance: October 23, 1953</li> <li>Granted for: Freeway Purposes</li> <li>Description: PARCEL 1: That portion of Block 181 of Los Angeles Olive Growers association Lands, in the City of Los Angeles, County of Los Angeles, as per map recorded in Book 53, page 27 of Miscellaneous Records in the office of the Recorder of said County, described as</li> </ul>	3 of

•

Beginning at the intersection of the westerly line of Filbert Street, (lying between said Block 181 and Block 182 of said Los Angeles Olive Growers Association Lands), 60.00 feet wide with the easterly prolongation of the southerly line of that portion of Foothill Boulevard, 100.00 feet wide, the center line course of which is described as S. 88°31<sup>14</sup>9" E., 358.09 feet in deed to said City recorded in Book 12621, page 253 of Official Records of said County; thence along said prolongation, N. 88°34<sup>13</sup>8" W., 184.56 feet to the point of tangency thereof with a curve in said southerly line, concave Northwesterly, having a radius of 850.00 feet said point of tangency being 50.00 feet Southerly from the easterly terminus of said center line course, measured at right angles from said course: thence Easterly along said curve in said southerly

said course; thence Easterly along said curve in said southerly line, to said westerly line of Filbert Street; thence Southerly along said westerly line to the point of beginning. PARCEL 2: Those portions of Blocks 181 and 217 and of the vacated street 60.00 feet wide lying between said blocks, of Los Angeles Olive Growers Association Lands, in the City of Los Angeles, County of Los Angeles, as per map recorded in Book 53, page 27 of Miscellaneous Records in the office of the Recorder of said County, described as follows:

Mesceriateous hecords in the office of the Recorder of said county, described as follows: Beginning at the intersection of the westerly line of Filbert Street (lying between said Block 217 and Block 218 of said Los Angeles Olive Growers Association Lands), 60.00 feet wide, with the northerly line of the Southern Pacific Railroad Company right of way; thence Westerly along said northerly line to the easterly line of Gilford Street, 60.00 feet wide, said street being shown as Adams Avenue on map of The Maclay Rancho Ex-Mission of San Fernando recorded in Book 37, pages 5, et seq., df said Miscellaneous Records; thence along said easterly line, N. 11°20°31° E., 385.83 feet; thence S. 38°38°07″ E., 155.85 feet; thence S. 84° 41°24″ E., 557.06 feet to the point of intersection with the line common to Lots 5 and 7 of said Block 217, being also the beginning of a curve, concave Northwesterly, having a radius of 570 feet, from which a tangent to said curve bears N. 66°03°30″ E.; thence Northeasterly along said curve an arc distance of 284.28 feet; thence tangent to said curve N. 37°29°00″ E., 101.34 feet; thence N. 43°15″46″ E., 99.32 feet; thence N. 37°29°00″ E., 976.10 feet to the westerly line of said Filbert Street; thence Southerly along the westerly lines of said Filbert Street and the westerly line of said vacated street to the point of beginning. Conditions not copied.

This conveyance is made for the purposes of a freeway. Accepted by State of California, November 3, 1953 VII-LA-4-LA-(502)

Copied by Rodriguez, January 21, 1954; Cross Referenced by -

Recorded in Book 43095 Page 395, O.R., Nov. 5, 1953; #3080 Grantor: Richard S. Bulger and Olive Bulger, h/w Grantee: <u>State of California</u> Nature of Conveyance: Grant Deed (MM.166) Date of Conveyance: Sept. 22, 1953 Granted for: (Purposes not stated) Description: Lot 34 in Block 3 of Tract No. 11858, as shown on map recorded in Book 220, Pages 43 and 44 of Maps,

in the office of the County Recorder of said County. Accepted by State of California, Sept. 29, 1953 VII-LA-167-A (1464) Rosecrans - El Segundo Blvds. Copied by Rodriguez, January 21, 1953; Cross Referenced by -

WAMOTO 8-18-55

WAMOTO 8-17-55

/ 26 Recorded in Book 43095 Page 389, O.R., Nov. 5, 1953; #3081 Cremolia Johnson, a widow Grantor: <u>State of California</u> Grantee: Nature of Conveyance: Grant Deed Date of Conveyance: August 11, 1953 Granted for: (Purposes not stated) Description: Lot 176 of Walnut Park as shown on map recorded in Book 8, Page 80 of Maps, in the office of the County Recorder of said County. The grantor herein ALSO quitclaims to the State of California all right, title and interest in and to the easterly 4 feet of Lot 177 of said Walnut Park. Accepted by State of California, Sept. 1, 1953 VII-LA-165-LA-3 (3457) S.S. 46th St., E. of Figueroa Copied by Rodriguez, January 21, 1954; Cross Referenced by Garcia 4-26-54 Recorded in Book 43095 Page 386, O.R., Nov. 5, 1953; #3082 Grantor: Rafael V. Andrade and Aurelia Andrade, h/w Grantee: <u>State of California</u> Nature of Conveyance: Grant Deed Date of Conveyance: Sept. 16, 195 Granted for: (Purposes not stated) Description: Let 40 of Lennox Figueroa Street Tract, as shown on map recorded in Book 6, Page 140 of Maps, in the office of the County Recorder of said County. Accepted by State of California, Sept. 29, 1953 VII-LA-165-LA-3 (3523) S.S. of 48th St., E. of Figueroa Copied by Rodriguez, January 22, 1954; Cross Referenced by Garcia 4-26-54 Recorded in Book 43095 Page 383, 0.R., Nov. 5, 1953; #3084 Grantor: Willard Enders, a single man, and Bert E. Enders and Virginia Enders, h/w State of California Grantee: State of California Nature of Conveyance: Grant Deed Date of Conveyance: August 18, 1953 Granted for: (Purposes not stated) Grantee: M. M. 133 Description: Lot 66 of Washington Park as per map recorded in Book 11 at pages 74 and 75 of Maps, of said County. Accepted by State of California, Sept. 22, 1953 VII-LA-162-LA-(255) Crestmoore Place So. of Marguerite St. Copied by Rodriguez, January 22, 1954; Cross Referenced by Ehnes 4-28-55 Recorded in Book 43095 Page 380, 0.R., Nov. 5, 1953; #3085 Grantor: Agnes E. Feick and Harry Feick, w/h Grantee: <u>State of California</u> Nature of Conveyance: Grant Deed (MM.) (MM. 166) Date of Conveyance: Sept. 14, 1953 (Purposes not stated) Lot 33 of Tract No. 11488, as shown on map recorded in Book 208, Pages 49 and 50, of Maps, in the office of the County Recorder of said County. Granted for: Description: Accepted by State of California, Sept. 29, 1953 VII-LA-158-LA-3 (3093) Sta. 87+70 to 89+00 Lt. Copied by Rodriguez, January 22, 1954; Cross Referenced by IWAMOTO 8-18-55

Recorded in Book 42691 Page 397, 0.R., Sept. 15, 1953; #3497 State of California Grantor:

Keith Spalding, a married man as his separate property Grantee: Nature of Conveyance: Grant Deed Date of Conveyance: Aug. 25, 1953 Granted for: (Purposes not stated) (MM. 226) Description:

That portion of Lot 3 of a Subdivision of a portion of the Rancho La Canada, County of LosAageles, as per map recorded in Book 4 Page 351, of Miscellaneous Records, described as follows: Beginning at the southerly term of that certain E1125-13 -

course (11) in deed to the State of California, Recorder Dec. 18, 1952 in Book 40554 Page 374 of Official Records; thence N. 10°07<sup>4</sup> 22" W. along said course a distance of 96.24 feet, to the northerly term therefrom; thence N. 0°05\*24" E. along course (10) as de-scribed in said deed to the State of California, a distance of 127.43 feet, thence S. 16°42\*10" W. a distance of 91.10 feet, thence S. 17°38\*22" E. a distance of 141.57 feet to the point of beginning. beginning.

The Director of Public Works has heretofore found and determined and does hereby find and determine, that the said lands were acquired for State highway purposes and are no longer necessary and are not now being used for highway uses or purposes. Conditions not copied.

Copied by Rodriguez, January 21, 1954; Cross Referenced by IWAMOTO 8-18-55

Recorded in Book 43095 Page 392, O.R., Nov. 545, 1953; #3086 Grantor: J. H. Jenkins and Julia May Jenkins, h/w Grantee: State of California Nature of Conveyance: Easement (Hwy slopes, No Ref.) Date of Conveyance: Sept. 22, 1953 Granted for: <u>Highway slope purposes</u> Description: That portion of Lot 2, in Block "N" of Crescenta

Canada as per map recorded in Book 5, pages 574, et seq., of Miscellaneous Records of said County, described as follows:

Beginning at a point on the southwesterly line of Foothill Blvd., 100.00 feet wide, the southwesterly 17.00 feet of which is described in deed to the State of California, recorded in Book 11834, page 353 of Official Records of County, said point being distant along said southwesterly line and the northwesterly prolongation thereof, S. 53°14°04" E., 334.48 feet from the in-tersection thereof with the center line of Lowell Ave., 66.00 feet wide, shown on said map as an unnamed street lying along the west line of said Lot 2; thence along said southwesterly line, S. 53° 14°04" E., 200.00 feet; thence, at right angles, S. 36°45°56" W., 5.00 feet to a line parallel with and distant 5.00 feet Southwest-erly, measured at right angles, from said southwesterly line; thence along said parallel line, N. 53°14°04" W., 200.00 feet; thence, at right angles, N. 36°45°56" E., 5.00 feet to the point of be-ginning. ginning.

Conditions not copied. Accepted by State of California, Sept. 29, 1953 VII-LA-9-A (605) SW/s Sta. 552 to Sta. 554 Copied by Rodriguez, January 21, 1954;

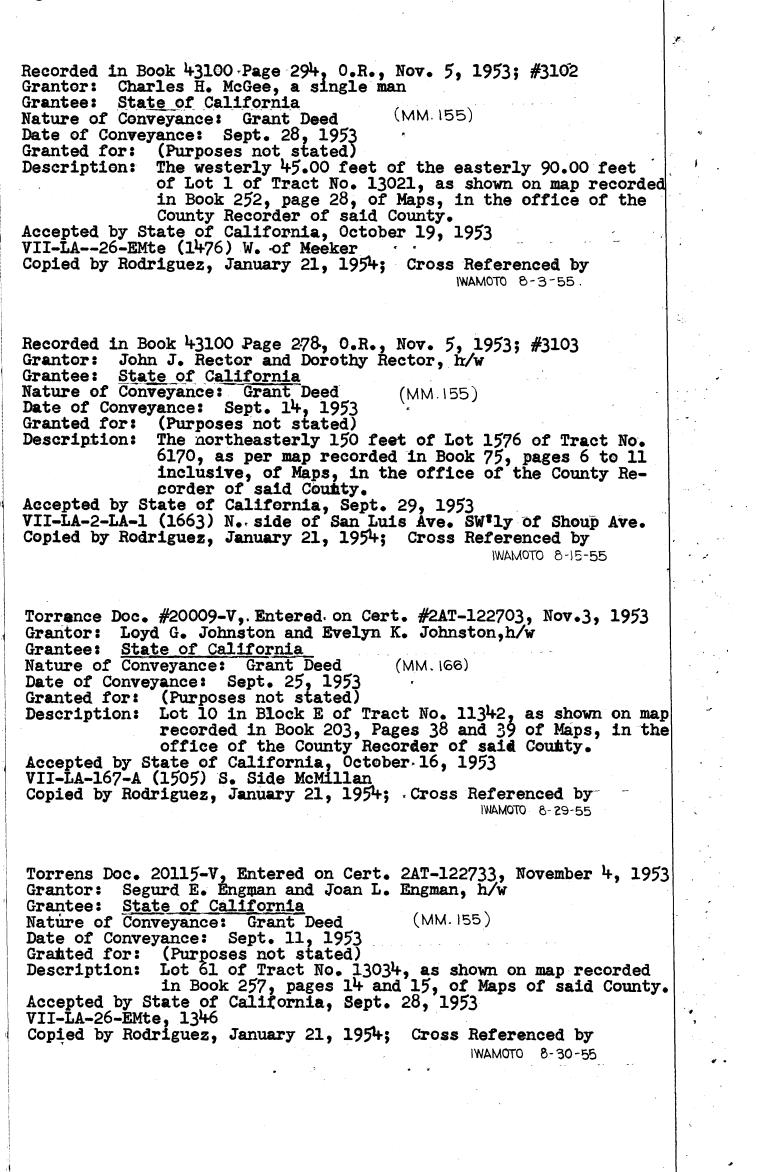
Cross Referenced by IWAMOTO 8-18-55

	л 1
Recorded in Book 43095 Page 398, O.R., Nov. 5, 1953; #3087 Grantor: Leo J. Beck and Myrtle A. Beck, h/w	
Grantee: State of Calfornia F.M. 10575	•
Nature of Conveyance: Grant Deed	
Date of Conveyance: Sept. 30, 1953 Granted for: (Purposes not stated)	
Description: That portion of Lot 1 in Block "G" of Crescenta Canada	<b>,</b>
as per map recorded in Book 5, pages 574 and 575 of Miscellaneous Records of said County, described as	
follows:	•
Commencing at a point in the northeasterly line of	•
said lot, distant 246.312 feet Southeasterly from the northwest corn thereof; thence parallel with the west line of said Lot, S. 0°14*11"	er
$W_{\bullet}$ , to the point of intersection thereof with a line parallel with	-
and distant Northeasterly 50.00 feet, measured at right angles, from the center line of Foothill Boulevard (formerly Michigan Avenue)	L
66.00 feet wide. said point being the TRUE POINT OF BEGINNING of thi	S
description: thence continuing along said first mentioned parallel	l
line, S. 0°14*11" W., 62.22 feet to said center line of Foothill Boulevard: thence along said center line, S. 53°14*04" E., 164.208	1
Boulevard; thence along said center line, S. 53°14"04" E., 164.208 feet; thence parallel with said west lot line N. 0°14"11" E., 62.22	Ι.
feet to said second mentioned parallel line; thence along said parallel line, N. 53°14°04" W., 164.208 feet to said TRUE POINT OF	<b>`</b> .
BEGINNING.	
EXCEPTING therefrom that portion thereof included insaid Foothi	11
Boulevard. Accepted by State of California, Oct. 9, 1953	ι.
VII-LA-9-A (644) NE/S Sta. 624+75 to Sta. 626+40 (Approx.)	
Copied by Rodriguez, January 21, 1954; Cross Referenced by Ehnes	
8-5-55	
n an	
Recorded in Book 43095 Page 371, O.R., Nov. 5, 1953; #3088	•
Grantor: Chester A. Dodge and Elizabeth D. Dodge, h/w	
Grantee: <u>State of California</u> Nature of Conveyance: Grant Deed (MM.195)	
Date of Conveyance: August 28, 1953	
Granted for: (Purposes not stated)	•
Description: All of Lot 1567, except the northeasterly 200 feet; said 200 feet being measured at right angles from the	
northeasterly line of said lot, of Tract No. 6170, as	,
per map recorded in Book 75, pages 6 to 11 inclusive, of Maps, in the office of the County Recorder of said	
County.	
Accepted by State of California, Sept. 29, 1953 VII-LA-2-LA 1 (1647) S <sup>a</sup> ly side Del Valle St. Bet. Sale & Shoup Ave.	
Copied by Rodriguez, January 21, 1954; Cross Referenced by	
IWAMOTO 8-15-55	
Beconded in Deale 10005 Bree 2000 0 D Winner 5 2000 Macon	
Recorded in Book 43095 Page 377, 0.R., November 5, 1953; #3097 Grantor: Aldine Spitzer and Viola B. Spitzer, h/w	1997 <del>-</del>
Grantee: State of California	
Nature of Conveyance: Grant-Deed (MM. 166) Date of Conveyance: Sept. 23, 1953	1
Granted for: (Purposes not stated)	
Description: Lot 10 in Block 3 of Tract No. 11858, as shown on map	•
recorded in Book 220, Pages 43 and 44 of Maps, in the office of the County Recorder of said County.	
Accepted by State of California, Oct. 7, 1953	
VII-LA-167-A (1478) S. Side Summerdale Copied by Rodriguez, January 21, 1954; Cross Referenced by	1
WAMOTO 8-18-55	•

d

Recorded in Book 43095 Page 374, O.R., Nov. 5, 1953; #3098 Grantor: William Montcalm Pruitt and Ora Pruitt, h/w Grantee: <u>State of California</u> Nature of Conveyance: Grant Deed Nature of Conveyance: Sept. 1, 1953 Granted for: (Purposes not stated) Description: Lot 17 in Block 2 of the Mason Tract, as shown on map recorded in Book 52, Pages 33 to 35 inclusive, of Miscellaneous Records, in the office of the County Recorder of said County. Accepted by State of California, Sept. 18, 1953 VII-LA-165-LA-4 (2011) S.S. 33rd S.., E. of Flower St. Copied by Rodriguez, January 21, 1954; Cross Referenced by -cia 4-26-54 Recorded in Book 43095 Page 367, O.R., Nov. 5, 1953; #3099 Grantor: Chester J. Monroe and Ethel Monroe, h/w <u>State of California</u> Grantee: Nature of Conveyance: Grant Deed Date of Conveyance: Sept. 16, 1953 (Purpeses not stated) Granted for: The west one-half of Lot 78 and the east one-half of Description: Lot 79 of Lennox Figueroa Street Tract, as shown on map recorded in Book 7, Page 88 of Maps, in the office of the County Recorder of said County. ) \_ Accepted by State of California, Wept. 29, 1953 VII-LA-165-LA-3 (3540) N.S. of 49th St., E. of Figueroa Copied by Rodriguez, January 21, 1954; Cross Referenced by Garcia 4-26-54 Recorded in Book 43095 Page 369, O.R., Nov. 5, 1953; #3100 Grantor: Steve S. Majdiak and Anna Majdiak, h/w Grantee: <u>State of California</u> Nature of Conveyance: Grant Deed 1 Date of Conveyance: Sept. 16, 1953 (Purposes not stated) Lot 228 of Winton & McLeod's Figueroa Street Tract Granted for: Description: No. 5 as shown on map recorded in Book 9, page 68, of Maps, in the office of the County Recorder of said County. 7 ', Accepted by State of California, Sept. 29, 1953 VII-LA-165-LA-3 (4286) S.S. 67th Street E. of Figueroa Street × Copied by Rodriguez, January 21, 1954; Cross Referenced by Garcia 4-26-54 Recorded in Book 43100 Page 360, 0.R., Nov. 5, 1953; #3101 Grantor: Zara Beatrice McDonald, a married woman, and Ralph A. McDonald, her husband State of California Grantee: Nature of Conveyance: Grant Deed Date of Conveyance: July 30, 1953 Granted for: (Purposes not stated) Description: Lots 24 and 26 of Tract No. 8347, as shown on map recorded in Book 95, pages 72 and 73, of Maps, in the office of the County Recorder of said County. Accepted by State of California, August 14, 1953 VII-LA-165-LA-3 (4169) N.S. 63rd Place E. of Figueroa Street Copied by Rodriguez, January 21, 1954; Cross Referenced by

29



Torrens Doc. 20394-V, Entered on Cert. 2AT-122813, Nov.9, 1953 Grantor: Emma B. Parson, a widow (MM. 163) State of California Grantee2 Nature of Conveyance: Grant Deed Date of Conveyance: Sept. 17, 1953 Granted for: (Purposes not stated) Description: The south 39.00 feet of the east 80.00 feet of Lot 16 in Block 1 of Tract No. 10765 as per map recorded ,Description: in Book 184 at pages 49 and 50 of Maps of said County Said south 39.00 feet and east 80.00 are measured northerly and westerly, respectively, at right angles from the southerly and easterly lines of said lot; Accepted by State of California, Sept. 28, 1953 VII-LA-167-B (1936) W. side Bell Garden at Lubec Copied by Rodriguez, January 21, 1954; Cross Referenced by IWAMOTO 8-30-55 Torrens Doc. 20567-V, Entered on Cert. 2AT-122860, Nov.12,1953 Grantor: Glenn E. Shultz and Ellen I. Shultz, h/w Grantee: <u>State of California</u> Nature of Conveyance: Grant Deed MM 165 Date of Conveyance: Sept. 15, 1953 Granted for: (Purposes not stated) Description: Lot 19 in Block D of Tract No. 11342, as shown on map recorded in Book 203, pages 38 and 39 of Maps, in the office of the County Recorder of said County. Accepted by State of California, October 5, 1953 VII-LA-167-A (1521) N. Side McMillan Copied by Rodriguez, January 21, 1954; Cross Referenced by FUNG 8-26-55 Torrens Doc. 20570-V, Entered on Cert. 2AT-122861, Nov.12,1953 Grantor: John A. Price and Joy B. Price, h/w State of California Grantee: Nature of Conveyance: Grant Deed (MM. 166) Date of Conveyance: Sept.17, 1953 (Purposes not stated) Lot 13 in Block E of Tract No. 11342, as shown on map recorded in Book 203, Pages 38 and 39 d Maps, in the office of the County Recorder of said County. Granted for: Description: Accepted by State of California, October 5, 1953 VII-LA-167-A (1508) S. Side McMillan Copied by Rodriguez, January 21, 1954; Cross Referenced by IWAMOTO 8-29-55 Torrens Doc. 20572-V, Entered on Cert. 2AT-122862, Nov.12,1953 Grantor: Willard T. Hogue and Minnie F. Hogue, h/w State of California Grantee: Nature of Conveyance: Grant Deed (MM.166) Date of Conveyance: October 1, 1953 Granted for: (Purposes not stated) Description: Lot 9 in Block E of Tract No. 11342, as shown on map recorded in the office of the County Recorder of said County. ÷. Accepted by State of California, Oct VII-LA-167-A (1504) S. Side McMillan October 9, 1953 Copied by Rodriguez, January 21, 1954; Cross Referenced by IWAMOTO 8-29-55

31

Torrens Doc. 20576-V, Entered on Cert. 2AT-122863, Nov. 12, 1953 Grantor: Jesse R. McCown and Ethel G. McCown, h/w State of California Grantee: Nature of Conveyance: Grant Deed Date of Conveyance: Sept. 15, 1953 MM 165 Granted for: (Purposes not stated) Description: Lot 20 in Block D of Tract No. 11342, as shown on map recorded in Book 203, pages 38 and 39 of Maps, in the office of the County Recorder of said County. Accepted by State of California, October 5, 1953 VII-LA-167-A (1522) N. side McMillan Granted for: (Purposes not stated) Copied by Rodriguez, January 21, 1954; Cross Referenced by FUNG 8-26-55 Torrens Doc. 20753-V, Entered on Cert. 2AT-122915, Nov. 16, 1953 Grantpr: Glenn H. Harris and Ida M. Harris, h/w Grantee: <u>State of California</u> (MM. 202) (MM. 202) Nature of Conveyance: Grant Deed Date of Conveyance: October 15, 1953 Granted for: Freeway and Adjacent Frontage Road That portion of Lot 3 in Block F of Maxson's Subdivision Description: of the McLain Estate, as shown on map recorded in Book 31, page 50, of Miscellaneous Records, in the office of the County Recorder of said County, described as follows: Beginning at the southeasterly corner of said lot; thence along the southwesterly line of said lot, N. 67°23°23" W., 245.00 along the southwesterly line of said lot, N. 67°23°23" W., 245.00 feet to the southeasterly line of the northwesterly 85.00 feet of the southeasterly 330.00 feet of said lot; thence along said south-easterly line, N. 22°39°26" E., 168.41 feet; thence S. 77°25°03" E., 183.06 feet; thence N. 72°08°09" E., 19.43 feet to a line parallel with and distant 50.00 feet Northwesterly measured at right angles, from the southeasterly line of said lot; thence along said parallel line, N. 22°39°26" E., 117.11 feet to Southwesterly line of the Northeasterly 330.00 feet of said lot; thence along said last mentioned Southwesterly line, S. 67°23°23" E., 50.00 feet to the southeasterly line of said lot; thence along said southeasterly line of said lot; thence along said southeasterly line, S. 22°39°26" W., 330.00 feet to said point of beginning. This conveyance is made for the purposes of a freeway and adjacent frontage road. adjacent frontage road. Conditions not copied. Accepted by State of California, October 27, 1953 VII-LA-26-E (1660) On Durfee Copied by Rodriguez, January 21, 1954; Cross Referenced by IWAMOTO 8-30-55 Torrens Doc. 20819-V, Entered on Cert. 2AT-122937, Nov. 16, 1953 Grantor: Marvin E. Williams and Dorothy J. Willisms, h/w State of California Grantee: Nature of Conveyance: Grant Deed MMI65 Date of Conveyance: Sept. 14, 1953 Granted for: (Purposes not stated) Description: Lot 21 in Block D of Tract No. 11342, as shown on map recorded in Book 203, pages 38 and 39 of Maps, in the office of the County Recorder of said County. Accepted by State of California, Sept. 28, 1953 VII-LA-167-A (1523) N. Stade McMillan Copied by Rodriguez, January 21, 1953; Cross Referenced by FUNG 8-26-55

Torrens Doc. 21031-V, Entered on Cert. 2AT-122989, Nov. 20, 1953 Grantor: James Frederick Jordan and Thelma L. Jordan, h/w State of Califernia Grantee: Nature of Conveyance: Grant Deed MM 165 Date of Conveyance: Sept. 24, 1953 Granted for: (Purposes not stated) All that real property in the County of Los Angeles, State of California, described as follows: Lot 15 in Block "E" of Tract No. 11342 in the county Description: of Los Angeles, recorded in Book 203, Page 38 of Maps. Accepted by State of California, October 9, 1953 Copied by Rodriguez, January 21, 1954; Cross Referenced by FUNG 8-26-55 Torrens Doc. 21110-V, Entered on Cert. 2AU-123027, Nov. 23, 1953 Johnie Francis and Joyce Francis, h/w Grantor: <u>State of California</u> Grantee: (MM. 166) Nature of Conveyance: Nature of Conveyance: Grant Deed Date of Conveyance: Sept. 28, 1953 (Purposes not stated) Granted for: Description: All that real property in the County of Los Angeles, State of California, described as follows: Lot 12 in Block "E" of Tract 11342 in the county of Los Angeles, recorded in Book 203, Page 38 of Maps. Accepted by State of California, October 16, 1953 Copied by Rodriguez, January 21, 1954; Cross Ref Cross Referenced by IWAMOTO 8-30-55 Terrens Doc. 21113-V, Entered on Cert. 2AU-123028, Nov. 23, 1953 Grantor: James R. Vaughn, Executor of the Estate of James Roy Gillilan, Deceased Stateof California Grantee: (MM. 163) Nature of Conveyance: Grant deed Date of Conveyance: July 24, 1953 Granted for: (Purposes not stated) All of Lot 3 and the east 28.5 feet of Lot 2 in Block 5 of Tract No. 10765, as shown on map recorded in Book 184, pages 49 and 50 of Maps, in the office Description: of the County Recorder of said County. Conditions not copied. Accepted by State of California, Sept. 29, 1953 VII-LA-167-B (1858) Florence-East of Bell Gardens Copied by Rodriguz, January 21, 1954; Cross Referenced by IWAMOTO 8-30-55 E-133

34 Recorded in Book 43112 Page 346, O.R., Nov. 6, 1953; #3220 Grantor: Mrs. Dan A. Friedman, who acquired title as Virginia Poulson Grantee: <u>State of California</u> Nature of Conveyance: Quitclaim Deed Date of Conveyance: October 10, 1953 Granted for: (Purpose not stated) Description: All that certain real property in the City of Los Angeles, County of Los Angeles, State of California, described as: Lot 25 of Tract No. 8347 as per map recorded in Book 95, Pages 72 and 73, of Maps, in the office of the County Recorder of said County. Accepted by the State of California, October 9, 1953 VII-LA-165-LA-3 (4186-A) Conjed by Willett Lorwary 25, 1054. Copied by Willett, January 25, 1954; Cross Referenced by Garcia 4-26-54 Recorded in Book 43114 Page 115, O.R., Nov. 6, 1953; #3221 Grantor: Zara Beatrice McDonald and Ralph A. McDonald, wife and husband. <u>State of California</u> Grantee: Nature of Conveyance: Grant Deed Date of Conveyance: July 30, 1953 Granted for: (Purpose not stated) Description: All that real property in the City of Los Angeles, County of Los Angeles, State of California, described as: Lot 25 of Tract No. 8347 as shown on map recorded in Book 95, Pages 72 and 73, of Maps, in the office of the County Recorder of said County. Accepted by the State of California, August 14, 1953 VII-LA-165-LA-3 (4186) S.S. 63rd Place E. of Figueroa Street Copied by Willett, January 25, 1954; Cross Referenced by Garcia 4-26-54 Garcia 4-26-54 Torrens Doc. 21682-V, Entered on Cert. 2AU-123186, Dec. 3, 1953 Grantor: Odie Lee Kirbo and Daisy Violet Kirbo, h/w State of California Grantee: Nature of Conveyance: Grant Deed (MM: 166) Date of Conveyance: Oct. 5, 1953 Granted for: (Purposes not stated) Description: Lot 16 in Block E of Tract No. 11342, as shown on map recorded in Book 203, Pages 38 and 39 of Maps, in the office of the County Recorder of said County. Accepted by the State of California, Oct. 22, 1953 VII-LA-167-A (1511) S. Side McMillan Copied by Rodriguez, January 26, 1954; Cross Referenced by IWAMOTO 8-30-55 Torrens Doc. 21685-V, Entered on Cert. 2AU-123187, Dec. 3, 1953 Grantor: Robert L. Griffiths and Doris J. Griffiths, h/w State of California Grantee: Nature of Conveyance: Grant Deed (MM. 165) Date of Conveyance: Sept. 16, 1953 Granted for: (Purposes not stated) Description: Lot 18 in Block D of Træct No. 11342, as shown on map recorded in Book 203, Pages 38 and 39 of Maps, in the office of the County Recorder of said County. Accepted by State of California, Sept. 29, 1953 VII-LA-167-A (1520) N. Side McMillan Copied by Rodriguez, January 26, 1954; Cross Referenced by IWAMOTO 8-30-55

Torrens Doc. 21864-V, Entered on Cert. 2AU-123228, Dec. 7, 1953 Grantor: Michel Dunia and Alta May Dunia, h/w Grantee: <u>State of California</u> Nature of Conveyance: Grant Deed

(FM.12011)

Date of Conveyance: Feburary 19, 1958 Granted for: Public Highway Purposes Description:

A strip of land 17 feet wide, being the southwesterly 17 feet of Lot H of Tract No. 9942, shown on map thereof recorded in Book 140 of Maps at pages 20 and 21, in the office of the County Recorder of said

County. Also that portion of Lot I (eye) of said Tract No. 9942 lying Southwesterly of the Southeasterly prolonat-Also that portion of Lot I (eye) of said ion of the northeasterly line of the above described 17-foot strip of lend.

The grantor further understands that the present intention of the goantee is to construct and maintain a public highway on the lands hereby conveyed in fee.

Accepted by State of California, June 23, 1978 VII--LA-77-A (36) N/S Sta. 14+14 to Sta. 17+83

Copied by Rodriguez, January 26, 1954; Cross Referenced by

IWAMOTO 8-30-55

Torrens Doc. 21865-V, Entered on Cert. 2AU-123229, Dec. 7, 1953 Grantor: Michel Dunia and Alta May Dunia, h/w State of California Grantee: (MM. 196) Nature of Conveyance: Nature of Conveyance: Grant Deed Date of Conveyance: October 14, 1953 Granted for: Freeway Purposes Those portions of Lots H and I of Tract No. 9942, Description:

as shown on map recorded in Book 140, pages 20 and21, of Maps, in the office of the County Recorder of said County, described as follows: Beginning at a point in the northwesterly line of

Tract No. 10882, as shown on map recorded in Book 188, pages 49 and 50, of said Maps, distant thereon, S. 38°18\*21" W., 15.67 feet 1 from the most northerly corner of Lot 7 in Block A of said Tract No. 10882; thence N. 83°31\*37" W., 58.36 feet to the sutheasterly line of said Lot I and the True Point of Beginning of this deseription; thence continuing N. 83°31°37" W., 58.36 feet to the southeasterly line of said Lot I and the True Point of Beginning of this description: thence continuing N. 83°31°37" W., 76.97 feet; thence S. 88°38°21" W., 424.72 feet to the northwesterly line of said Lot H; thence along said northwesterly line, N. 41° 28°26" E., 616.30 feet to the most northerly com er of said Lot H; thence along the northeasterly line of said Lots H and I, S. 50° 39°34" E., 378.98 feet to the most easterly corner of said Lot I; thence along said southeasterly line of said Lot I, S. 42°17°07" W., 297.57 feet to said True Point of Beginning.

This conveyance is made for the purposes of a freeway.-Conditions not copied.

Accepted by State of California, Nov. 16, 1953 VII-LA-26-E (1532) Copied by Rodriguez, January 26, 1954; Cross Referenced by

IWAMOTO 8-30-55

Torrens Doc. 22026-V, Entered on Cert. 2AU-123276, Dec. 9, 1953 Grantor: Ammis M. Crudgington, a widow State of California Grantee: (MM. 166) Nature of Conveyance: Grant Deed Date of Conveyance: Oct. 7, 1953 Granted for: (Purposes not stated) Description: Lot 17 in Block E of Tract No. 11342, as shown on map recorded in Book 203, Pages 38 and 39 of Maps, in the County Recorder of said County. Accepted by State of California, Oct. 27, 1953 VII-LA-167-A (1512) S. Side McMillan -Copied by Rodriguez, January 26, 1954; Cross Referenced by IWAMOTO 8-30-55 Torrens Doc. 22228-V, Entered on Cert. 2AV-123324, Dec. 14, 1953 Brantor: Everett R. Beale and Wanda M. Beale, h/w, also known as Everett Rex Beale and Wanda Maxine Beale State of California Grantee: (MM. 166) Nature of Conveyance: Grant Deed Date of Conveyance: Oct. 7, 1953 Granted for: (Purposes not stated) Description: Lot 11 in Block E of Tract No. 11342, as shown on map recorded in Book 203, Pages 38 and 39 of Maps, in the office of the County Recorder of said County. Accepted by State of California, Nov. 6, 1953 VII-LA-167-A (1506) S. Side McMillan Copied by Rodriguez, January 26, 1954; Cross Referenced by IWAMOTO 8-30-55 Torrens Doc. 22244-V, Entered on Cert. 2AV-23329, Dec. 14, 1953 Grantor: Victor E. Johnason and Margaret Johnason, h/w as j/t Grantee: State of California Nature of Conveyance: Grant Deed (FM. 11979-6) Nature of Conveyance: Sept. 28, 1953 Granted for: (Purposes not stated) Description: That portion of Lot 37 of Tract No. 14703 as per map recorded in Book 321 at pages 9 to 11 of Maps, in the office of the County Recorder of said County, the office of the County Recorder of said County, described as follows: Beginning at a point on the north line of said lot, distant Westerly thereon 46.37 feet from the northeast corner of said lot; thence Easterly along said north line 46.37 feet to said north-east corner; thence Southwesterly along the southeasterly line of said lot a distance of 7.33 feet; thence Westerly in a direct line, 42.33 feet to the point of beginning. Accepted by State of California, Nov. 6, 1953 VII-LA-167-LBch (308) W. of Atlantic Drive at Edison R/W Copied by Rodriguez, January 26, 1954; Cross Referenced by IWAMOTO 8-30-55

Torrens Doc. 22529-V, Entered on Cert. 2AV-123416, Dec. 18, 1953 Grantor: Alfred Van Winkle and Edith Van Winkle, h/w Grantee:. <u>State of California</u> Nature of Conveyance: Grant Deed (MM.165) Date of Conveyance: Oct. 27, 1953 Granted for: (Purposes not stated (Purposes not stated) Lot 2 in Block B of Tract No. 11342, as shown on Description: map recorded in Book 203, Page 38 and 39 of Maps, in the office of the County Recorder of said County. Accepted by State of California, Nov. 5, 1953 VII-LA-167-A (1542) N. Side Fertile - E. of Edgebrook= Conied by Rodniguez January 26 1954. Cross Performented by Copied by Rodriguez, January 26, 1954; Cross Referenced by IWAMOTO 8-30-55 Torrens Doc. 22603-V, Entered on Cert. 2AV-123439, December 21, 1993 Grantor: Ross Carl Ridenour and Margaret Murray Ridenbur, h/w State of California Grantee: Nature of Conveyance: Gran Deed (MM. 155) Date of Conveyance: Oct. 26, 1953 Granted for: (Purposes not stated) PARCEL 1: All that real property in the City of El Description: Monte County of Los Angeles State of California, Monte County of Los Angeles State of California, described as: That portion of Lot A of Tract No. 10509, as per map recorded in Book 157, pages 3 and 4 of Maps, in the office of the County Recorder of said County, described as follows: Beginning at the intersection of the easterly line of said Lot A with the westerlyppolongation of the northerly line of Lot 29 of said Tract No. 10509; thencealong said westerly prolongation N. 81°41°30" W., 91.16 feet to a line garallel with and distant 4 feet Easterly, measured at right angles, from the westerly line of N. 81°41°30" W., 91.16 feet to a line parallel with and distant 4 feet Easterly, measured at right angles, from the westerly line of said Lot A; thence S. 7°35°40" W., along said parallel line, 50.01 feet to the westerly prolongation of the southerly line of said Lot 29; thence along said last mentioned prolongation S. 81°41°30" E., 98.26 feet to the southwest corner of said Lot 29; thence N. 0°28° 00" W., along the easterly line of said Lot A, which is also the westerly line of said Lot 29, 50.60 feet to the point of beginning. <u>#ARCEL 2:</u> Lot 29 of said Tract No. 10509. Accepted by State of California, Nov. 16, 1953 VII-LA-26-EMte (1385) On Lexington Copied by Rodriguez, January 26, 1954; Cross Referenced by Copied by Rodriguez, January 26, 1954; Cross Referenced by IWAMOTO 8-15-55 Torzens Doc. 22648-V, Entered on Cert. HY-73252, Dec. 22, 1953 Southern California Edison Company, a/c Grantor: Grantee: <u>State of California</u> Nature of Conveyance: Easement Easement (FM. 12038) Date of Conveyance: July 7, 1953 <u>Artesia Avenue</u> The Northerly 20 feet of Lot 9, in Block 2 of Tract No. 5023, as per map recorded in Book 58, page 1, of Maps, records of said County, and the Northerly 20 feet of the Easterly 45 feet of Lot 8, in Block 2 Granted for: Description: of of said Tract. T<u>o be known as Artesia Avenue.</u> Conditions not copied.

Accepted by State of California, October 91953 Copied by Rodriguez, January 26, 1954; cross referenced by IWAMOTO 8-30-55

Torrens Doc. 22334-V, Entered on Cert. 2AV-123362, Dec. 15, 1953 Granor: John F. Fifield and Verna E. Fifield, h/w State of California Grantee: Nature of Conveyance: Grant Deed (MM. 201) Date of Conveyance: Oct. 23, 1953 Granted for: freeway Purposes That portion of Lot 9 of Tract No. 10843, as shown on map recorded in Book 189, page 37, of Maps, in the office of the County Recorder of said County, described Description: as follows: Commencing at a point in the center line of Cogswell Road, as shown on said map, distant thereon, S. 22°38'18" W., 278.08 feet from the center line of Exline Street (shown on said map as Olive Street); thence S. 68°32'43" E., to the northwesterly line of said lot and the True Point of Beginning of this description; thence continuing S. 68°32'43" E., 100.02 feet to the southeasterly line of said lot; thence Northeasterly, along said southeasterly line, 46,00 feet to the most easterly corner of said lot; thence Northwesterly, along the northeasterly line of said lot to the most northerly corner of said lot; thence Southwesterly, along the northwesterly line of said lot, 48.00 feet to the True Point of Beginning. Commencing at a point in the center line of Cogswell Beginning. This conveyance is made for the purposes of a freeway. Conditions not copied. Accepted by State of California, Nov. 10, 1953 VII-LA-26-E (1594) E. of Cogswell Copied by Rodriguez, January 26, 1954; Cross Referenced by WAMOTO 8-30-55 Recorded in Book 43122 Page 221, O.R. November 9,1953; #3054 Grantor: Lawrence Manuel and Edora Alice Manuel, h/w Grantee: State of California Nature of Conveyance: Grant-Deed Date of Conveyance: September 24,1953 (Purpose not stated) Granted for: Lot 202 of Winton & McLeod's Figueroa Street Tract No. Description: 5 as shown on map recorded in Book 9, Page 68, of Mans, in the office of the County Recorder of said County. Accepted by State of California, October 9,1953 VII-LA-165-LA-3 (4275) N.S.67th Street E.of Figueroa Street Copied by Remey January 27,1954; Cross referenced by Garcia 4-26-54 Recorded in Book 43125 Page 169, O.R., November 9,1953; #3055 John W. Haffey and Mary F. Haffey, h/w Grantor: Grantee: <u>State of California</u> Nature of Conveyance: Grant Deed Date of Conveyance: September 25,1953 Granted for: (Purpose not stated) Lot 265 of Winton & McLeod's Figueroa Street Tract No. 5 as shown on map recorded in Book 9, Page 68, of Maps, In the office of the County Reforder of said County. Accepted by State of California, October 7,1953 VII-LA-165-LA-3 (4300) N.S.68th Street E.of Figueroa Street Description: Copied by Remey January 27,1954; Cross referenced by Garcia 4-26-54

Recorded in Book 43125 Page 183, O.R., November 9,1953; #3056 Senora Allen, a single woman Grantor: State of California Grantee: Nature of Conveyance: Grant Deed Date of Conveyance: September 21,1953 Granted for: (Purpose not stated) Description: Lot 20 of Lennox Figueroa Street Tract, as shown on map recorded in Book 7, Page 88 of Maps, in the office of the County Recorder of said County. Accepted by Staté of California, September 29,1953 VII-LA-165-LA-3 (3518) N.S. of 48th St., E. of Figueroa Copied by Remey January 27,1954; Cross referenced by Garcia 4 Recorded in Book 43125 Page 173, O.R., November 9,1953; #3057 Grantor: Kenneth O.Gillham and Irene J.Gillham, h/w State of California Grantee: (MM 155) Nature of Conveyance: Grant Deed Date of Conveyance: September 29,1953 Granted for: (Purpose not stated) Lot 12 of Tract No.13021, as shown on map recorded in Book 252, page 28 of Maps, in the office of the County Description: Recorder of said County. Accepted by State of California, October 16, 1953 VII\_LA\_26-EMte (1494) W. of Meeker Copied by Remey January 27,1954; Cross referenced by IWAMOTO 8-3-55 Recorded in Book 43122 Page 237, O.R., November 9,1953; #3058 Grantor: Gertrude T.Brock and Fred. G.Brock, h/w Grantee: <u>State of California</u> Nature of Conveyance: Grant Deed (MM.195) Date of Conveyance: August 25,1953 Granted for: (Purpose not stated) All of Lot 55, except the westerly 50 feet, said 50 feet feet being measured at right angles from the westerly Description: Accepted by State of California, September 14,1953 VII-LA-2-LA-1 (1565) S. side San Luis Ave. W. of Rigoletto St. Copied by Remey January 27,1954; Cross referenced by IWAMOTO : 8-15-55 Recorded in Book 43132 Page 442, O.R., November 10,1953; #2656 Grantor: Barbara C.LeMoine and Wells LeMoine, h/w State of California Grantee: Nature of Conveyance: Grant Deed Date of Conveyance: September 14,1953 Granted for: (Purpose not stated) Lot 35 of Tract No.8347, as shown on map recorded in Book 95, Pages 72 and 73, of Maps, in the office of Description: the County Recorder of said County. Accepted by State of California, September 29,1953 VII-LA-I65-LA-3 (4181) S.S.63rd Place E. of Figueroa Street Copied by Remey January 27,1954; Cross referenced by Garcia 4-26-54

E-133

40 Recorded in Book 43132 Page 428, O.R., November 10,1953; #2657 Grantor: Clifton V.Lanier and Charleen M.Lanier, h/w State of California Grantee: Nature of Conveyance: Grant Deed Date of Conveyance: September 5,1953 Granted for: (Purpose not stated) Description: Lot 35 of Tract No. 2653 as shown on map recorded in Book 31, Pages 95 and 96 of Maps, in the office of the County Recorder of said County. Accepted by State of California, September 28,1953 VII-DA-165-LA-3 (4212) S.S.64th St., E. of Figueroa Street Copied by Remey January 27,1954; Cross referenced by Gappin 4-26-54 Recorded in Book 43132 Page 375, O.R., November 10,1953; #2658 Grantor: Arthur E. Isensee and Maurine Isensee, his wife State of California Grantee: Nature of Conveyance: (MM : 188) Easement Date of Conveyance: September 22,1953 Granted for: <u>Public Highway Slopes</u> Public Highway Slopes An easement for public highway slopes upon, over and Description: across that certain real property in the City of Los Angeles, County of Los Angeles, State of California, described as follows: That portion of Lot 1 of Tract No.7172, as per map recorded in Book 108, page 43, of Maps of said County, lying Southwesterly of a line extending Southeasterly from a point in the northwesterly line of said lot distant Northeasterly thereon 7 feet from the intersection thereof with the northeasterly line of Kipling Avenue, 50 feet wide, to a point in said northeasterly line distant Southeasterly thereon 16 feet from said intersection. Accepted by State of California, October 9,1953 VII-LA-161-LA (879) Copied by Remey January 27,1954; Cross referenced by : IWAMOTO 7-25-55 Recorded in Book 43132 Page 439, O.R., November 10,1953; #2659 Grantor: Arthur Gilbert and Rosalinde Gilbert, h/w State of California Grantee: Nature of Conveyance: Grant Deed (MM. 188) Date of Conveyance: September 17,1953 Granted for: (Purpose not stated) Lots 38,39 and 40 of Tract No.1083, as per map recorded in Book 17, page 84, or said County. Accepted by State of California, October 7,1953 Description: VII\_LA\_161\_LA (907) VII-LA-161-LA (907) Copied by Remey January 27,1954; Cross referenced by IWAMOTO 7-25-55 Recorded in Book 43134 Page 446, O.R., November 10,1953; #2660 Lucile I. Schinker, who acquired title as Lucile I. Ford, Grantor: an unmarried woman, as her separate property Grantee: State of California Nature of Conveyance: Grant Deed Date of Conveyance: September 16,1953 Granted for: (Purpose not stated) (MM. 188) Description: Lots 36 and 37 of Tract 1083, as per map recorded in Book 17, page 84, of Maps, of said County. Accepted by State of California, October 9,1953 VII-LA-161-LA (905) Copied by Remey January 27,1954; Cross referenced by IWAMOTO 7-25-55

J.

Recorded in Book 43132 Page 446, O.R., November 10,1953; #2661 Grantor: John M. Taylor and Opal Taylor, h/w Grantee: State of California Nature of Conveyance: (MM 155) Grant Deed Date of Conveyance: September 14,1953 Granted for: (Purpose not stated) The southerly 40 feet of the northerly 80 feet of Lot 29 of Tract No. 6246 as shown on map recorded in Book 66, page 76 of Maps, in the office of the County Bescription: Recorder of said County. Accepted by State of California, September 28,1953 VII-LA-26-EMte- (1456) Copied by Remey January 27,1954; Cross referenced by IWAMOTO 8-30-55 Recorded in Book 43132 Page 299, O.R., November 10,1953; #2662 Grantor: Harry E. Tomlin and Martha E. Tomlin, h/w Grantee: State of California Nature of Conveyance: Grant Deed (FM 11786-1) ance: September 14,1953 Public Highway Date of Conveyance: Granted for F Public The southeasterly 10.00 feet of the northwesterly 60.00 feet of Lot 24 in Block B of Tract No.11007 Description: 88 shown on map recorded in Book 193, pages 22 and 23, of Maps, in the office of the County Recorder of said County. EXCEPT THEREFROM the precious metals and ores thereof as excepted from the partition between John Rowland, Sr. and William Workman, in the partition deed recorded in Book 39, page 10 of Deeds, in the office of said County Recorder. The granderstands that the present intention of the grantee is to con-The granton struct and maintain a public highway on the lands hereby conveyed in fee. CONDITIONS NOT COPIED Accepted by State of California, September 29,1953 VII-LA-26-B- (629) On Waco Copied by Remey January 28,1954; Cross referenced by IWAMOTO 8-10-55 Recorded in Book 43132 Page 301, O.R., November 10,1953; #2663 Grantor: Frank J.Hilfinger and Josephine R.Hilfinger, h/w State of California Grantee: Nature of Conveyance: (FM. 10575) Grant Deed September 30,1953 Date of Conveyance: Public Highway Granted for: That portion of Parcel 1 as shown on a Licensed Surveyor's Map filed in Book 15, page 4 of Record of Surveys, records of said County, described as follows: Beginning at the intersection of the westerly line of Description: Dunsmore Avenue, 66.00 feet wide, as shown on said map, with the northeasterly line of the 17-foot strip of land de-scribed in deed to the State of California, recorded in Book 11562, page 280, of Official Records, of said County; thence Northerly along said westerly line, 10.00 feet; thence Southwesterly in a direct line to a point on said northeasterly line, distant Northdirect line to a point on said northeasterly line, distant North-westerly thereon, 10.00 feet from said point of beginning; thence Southeasterly along said northeasterly line, 10.00 feet to the point of beginning. The grantor further understands that the present in-tention of the grantee is to construct and maintain a public high-way on the lands hereby conveyed in fee. CONDITIONS NOT COPIED Accepted by State of California, October 9,1953 VII-LA-9-A (615) NW corner Dunsmore Ave. and Foothill Blvd. Copied by Remey January 28,1954; Cross referenced by IWAMOTO 7-29-55. E-133

Recorded in Book 43132 Page 432, O.RE November 10,1953; #2664 Eston A. Stewart and Victory K. Stewart, h/w Grantor: Grantee: State of California Nature of Conveyance: (MM. 195) Grant Deed Date of Conveyance: September 16,1953 Granted for: (Purpose not stated) Description: Let 4 of Tract No.8460, as per map recorded in Book 122, pages 47 to 49 inclusive, of Maps, in the office of the County Recorder of said County. EXCEPT the northeast erly 150 feet thereof. Accepted by State of California, October 7,1953 VII-LA-2-LA-1 (1596) NE\*ly Cor.Fallbrook Ave. and San Luis Ave. Copied by Remey January 28,1954; Cross referenced by IWAMOTO 8-16-55 Recorded in Book 43132 Page 444, O.R., November 10,1953; #2671 Grantor: Byron C. Hadtrath and Dorothy L. Hadtrath, h/w State of California Grantee: Nature of Conveyance: (MM. 166) Grant Deed Date of Conveyance: September 23,1953 Granted for: (Purpose not stated) Lot 2 in Block 3 of Tract No.11858, as shown on map recorded in Book 220, Pages 43 and 44 of Maps, in the off-Description: ice of the County Recorder of said County. Accepted by State of California, October 7,1953 VII-LA-167-A (1486) S. Side Summerdale Copied by Remey January 28,1954; Cross referenced by IWAMOTO 8-18-55 Recorded in Book 43125 Page 336, O.R., November 10,1953; #2691 THE PEOPLE OF THE STATE OF CALIFORNIA, ) acting by and through the Department of No. 617432 Public Works, Plaintiff, FINAL ORDER OF CONDEMNATION **VS.** HAZEL B. THEARD, et al., Parcel 22 Defendants. M.M. 159 NOW, THEREFORE, IT IS HEREBY ORDERED, ADJUDGED AND DECREED that the following described parcel of real property be, and it is hereby, condemned in fee to become the property of plaintiff for the use and purposes set forth in said complaint, to wit, for a State highway for freeway purposes, the said real property being situate in the County of Los Angeles, State of California, and more particularly described as follows: Parcel 22 Lot 26 in Block 11 of Zobelein's Grand Avenue and Figueroa Street Tract, in the City of Los Angeles, County of Los Angeles, as shown on map recorded in Book 9, page 41 of Maps in the office of the County Recorder of said County. Containing 7250 square feet. AND IT IS FURTHER ORDERED that the total sum paid into court pursuant to judgment as to the parcel of real property described in plaintiff's complaint as Parcel 22, to wit the sum of Twenty-one Thousand and 00/100 Dollars (\$21,000.00) shall be paid to defendants Weather Melikian. Fourteen Thousand Five as follows: Hachadoor and Nactar Melikian, Fourteen Thousand Five Hundred and 00/100 Dollars (\$14,500.00) D.C.Palmer, Six Thousand Five Hundred and 00/100 Dollars (\$6,500.00) and the Clerk and Auditor are hereby directed to cause warrants to be drawn on the County Treasurer for said sums, and the Treasurer is directed to pay the same. AND IT IS FURTHER ORDERED that a copy of this order and judg-

ment be filed in the office of the County Recorder of the County of Los Angeles, State of California, and thereupon the real property hereinabove described together with any and all improvements thereon

pertaining to the realty and the title thereto shall vest in plaintiff in fee, and shall terminate, cancel and extinguish the lien or charge of that certain deed of trust dated March 3,1949, executed by Hachadoor Melikian and Nactar Melikian to Security First Nation-al Bank of Los Angeles, a corporation, trustee, in favor of D. C. Palmer, a widower, recorded March 24, 1949, in Book 29660, page 372 of Official Records of the County of Los Angeles, State of California, and shall terminate, cancel and extinguish all liens, leaseholds and encumbrances on said Parcel 22. Dated: November 5,1953. Richards Judge of the Superior Court Copied by Remey January 28,1954; Cross referenced by Ehnes 5-20-55

Recorded in Book 43137 Page 181, O.R., November 12, 1953; #3102 Grantor: Joe Ferrero and Anna Ferrero, h/w State of California Grantee:

Nature of Conveyance: Grant Deed Date of Conveyance: September 14, 1953 Granted for: <u>Public Highway</u> Description: That portion of the S. 1/2 of the S. 1/2 of the S.W. 1/4 of the N.W. 1/4 of Section 21, T. 3 S., R. 11W.,

in the Rancho Los Coyotes, as shown upon map made by Charles T. Healey, upon survey by him about 1870 for the Stearns Ranchos Company, in said County, described as follows:

Commencing at the southwest corner of said northwest quarter; Commencing at the southwest corner of said northwest quarter; thence along the south line of said Section 21, N. 89°28'05" E., 30.00 feet; thence N. 0° 21' 52" W., 15.00 feet to the north line of Excelsior Drive, 30.00 feet wide, the <u>TRUE POINT OF BEGINNING</u>: thence along said north line N. 89° 28' 05" E., 20.00 feet; thence Northwesterly in a direct line to the east line of Carmenita Road, 60.00 feet wide, distant thereon N. 0° 21' 52" W., 20.00 feet from the true point of beginning; thence Southerly along said east line, S. 0° 21' 52" E., 20.00 feet to said TRUE POINT OF BEGINNING. BEG INNING.

The grantor further understands that the present intention of the grantee is to construct and maintain a public highway on the land herein conveyed in fee. Conditions not copied.

Accepted by the State of California, September 22, 1953-VII-LA-174-B (1014) N.E. Cor. Carmenita & Elcelsior Drive Copied by Willett, January 29, 1954; Cross Referenced by KAHL 9/1/45

Recorded in Book 43137 Page 183, O.R., November 12, 1953; #3103 Wilma J. Wilson, an unmarried woman, who acquired title Grantor: as Wilma Wilson Grantee: <u>State of California</u> Nature of Conveyance: Grant Deed

Nature of Conveyance: Grant Deed Date of Conveyance: September 15, 1953 Granted for: (Purpose not stated) Description: Lot 229 of Winton & McLeod's Figueroa Street Tract No. 5 as shown on map recorded in Book 9, Page 68, of Maps, in the office of the County Recorder of said County.

Accepted by the State of California, October 5, 1953 VII-LA-165-LA-3 (4287) S.S. 67th Street E. of Figueroa Street Copied by Willett, January 29, 1954; Cross Referenced by Garcia 4-29-54

E-133

Recorded in Book 43137 Page 187, O.R., November 12, 1953; #3104 Grantor: James Mayfield and Sammie Lee Mayfield, h/w Grantee: <u>State of California</u> Nature of Conveyance: Grant Deed Date of Conveyance: September 15, 1953 Granted for: (Purpose not stated) Description: Lot 232 of Winton & McLeod's Figueroa Street Tract No. 5 as shown on map recorded in Book 9, Page 68, of Maps, in the office of the County Recorder of said County. Accepted by the State of California, September 29, 1953 VII-LA-165-LA-3 (4290) S.S. 67th Street E. of Figueroa Street Copied by Willett, January 29, 1954; Cross Referenced by Garcia 4-29-54 Recorded in Book 43137 Page 191, O.R., November 12, 1953; #3105 Grantor: Laura G. Lewis, a widow Grantee: <u>State of California</u> Nature of Conveyance: Grant Deed Date of Conveyance: September 15, 1953 Granted for: (Purpose not stated) Granted for: (Purpose not stated) Description: Lot 15 of Tract No. 2653 as shown on map recorded in Book 31, Pages 95 and 96, of Maps, in the office of the County Recorder of said County. Accepted by the State of California, September 29, 1953 VII-LA-165-LA-3 (4198) N.S. 64th St., E. of Figueroa Street Copied by Willett, January 29, 1954; Cross Referenced by Garcia 4-25-54 Recorded in Book 43137 Page 195, O.R., November 12, 1953; #3106 Grantor: Homer F. Hodges and Carrie Hodges, h/w Grantee: <u>State of California</u> Nature of Conveyance: Grant Deed Date of Conveyance: September 21, 1953 Granted for: (Purpose not stated) The West half of Lot 74 and the east half of Lot 75 Description: of Lennox Figueroa Street Tract, as shown on map recorded in Book 7, Page 88 of Maps, in the office of the County Recorder of said County. Accepted by the State of California, October 9, 1953 VII-LA-165-LA-3 (3536) N.S. of 49th St., E. of Figueroa Copied by Willett, January 29, 1954; Cross Referenced by Garcia 4-29-54 Recorded in Book 43137 Page 198, O.R., November 12, 1953; #3107 Grantor: Eleanor F. Hamilton, as my separate property Grantee: <u>State of California</u> Nature of Conveyance: Grant Deed Date of Conveyance: September 17, 1953 Granted for: (Purpose not stated) Description: Lot 169 of Walnut Park as shown on map recorded in Book 8, page 80 of Maps, in the office of the County Recorder of said County. Accepted by the State of California, September 29, 1953 VII-LA-165-LA-3 (344) N.S. of 46th St., E. of Figueroa Copied by Willett, January 29, 1954; Cross Referenced by Garcia 4-29-54

Recorded in Book 43137 Page 200, O.R., November 12, 1953; #3108 Grantor: Gladys A. Hubbord, an unmarried woman Grantee: <u>State of California</u> Nature of Conveyance: Grant Deed <u>M.M.172</u> Date of Conveyance: September 10, 1953 (Purpose not stated) Lot 58 of Winton & McLeod's Figueroa Street Tract No. 5, as shown on map recorded in Book 9, page 68 of Maps, in the office of the County Recorder of Granted for: Description: said County. Accepted by the State of California, September 28, 1953 VII-LA-165-LA-3 (4243) S.S. 65th St., E. of Figueroa Street Copied by Willett, January 29, 1954; Cross Referenced by Garcia 4-29-54 Recorded in Book 43137 Page 185, O.R., November 12, 1953; #3117. Grantor: Harold S. Shaw Grantee: <u>State of California</u> Nature of Conveyance: Grant Deed F.M. 11960 Date of Conveyance: June 20, 1953 Granted for: (Accepted for public purposes) Description: Lot 21 of Tract No. 3299 as shown on map recorded in Book 36, Page 17 of Maps, in the office of the County Recorder of said County. Accepted by the State of California, July 20, 1953 VII-LA-165-LA-1 (7224)(b) Copied by Willett, January 29, 1954; Cross Referenced by KAHL 9-1-55 Recorded in Book 43137 Page 193, O.R., November 12, 1953; #3119 Grantor: Mabel I. Stein, also known as Mabel Isabel Stein Grantee: <u>State of California</u> F.M.11960 Grantee: <u>State of California</u> Nature of Conveyance: Grant Deed Date of C onveyance: June 20, 1953 Granted for: <u>(Accepted for public purposes)</u> Description: Lot 21 of Tract No. 3299 as shown on map recorded in Book 36, Page 17 of Maps, in the office of the County Recorder of said county. Accepted by the State of California, July 20, 1953 WTT-IA-165-IA-1 (7224) (a) VII-LA-165-LA-1 (7224) (a) Copied by Willett, January 29, 1954; Cross Referenced by KAHL 9-1-55 Recorded in Book 43137 Page 205, O.R., November 12, 1953; #3121 Grantor: Harriet Shaw, also known as Harriet J. Shaw and as Harriet Jane Shaw, widow of William E. Shaw and sole heir to his estate State of California: Grantee: F.M.11960 Nature of Conveyance: Grant Deed Nature of Conveyance: June 1, 1953 Date of Conveyance: June 1, 1953 Granted for: (<u>Accepted for public purposes</u>) Description: Lot 21 of Tract No. 3299 as shown on map recorded Description: Lot 21 of Tract No. 3299 as shown on map recorded in Book 36, Page 17 of Maps, in the office of the County Recorder of said County. Accepted by the State of California, July 20, 1953 VII-LA-165-LA-1 (7224) Copied by Willett, January 29, 1954; Cross Referenced by KAHL 9-1-55

/----)

E-133

Recorded in Book 43137 Page 207, O.R., November 12, 1953; #3122 Grantor: Bert Herzog and Anna Herzog, h/w Grantee: <u>State of California</u> Nature of Conveyance: Grant Deed M.M. 182 Date of Conveyance: October 8, 1953 Granted for: (Purpose not stated) Description: Lots 13 and 14 in Block 3 of Athens, as shown on map recorded in Book 8, pages 146 and 147 of Maps, in the office of the County Recorder of said County. EXCEPTING the East 20 feet thereof. Accepted by the State of California, October 22, 1953 VII-LA-165-A (5588) Copied by Willett, January 29, 1954; Cross Referenced by KAHL 9-1-55 L Recorded in Book 43137 Page 209, O.R., November 12, 1953; #3123 Grantor: Sidney T. Challacombe and Christina Challacombe, his wife Grantee: <u>State of California</u> Nature of Conveyance: Easement (FM. 12400-1) Date of Conveyance: August 17, 1953 Granted for: <u>Public highway slopes</u> Description: The easterly 10 feet of the westerly 35 feet of the southerly 70 feet of the northerly 260 feet of Lot 17 of Tract No. 3458 as per map recorded in Book 37, page 95, of Maps, in the office of the County Recorder of said County. 95, of Maps, said County. Conditions not copied. Accepted by the State of California, October 7, 1953 VII-LA-164-Tor (251) E/side Hawthorne Ave. Sta. 163#00 to Sta. 163470 (Approx.) Copied by Willett, January 29, 1954; Cross Referenced by IWAMOTO 7-26-55 Recorded in Book 43137 Page 218, O.R., November 12, 1953; #3124 Grantor: Herbert E. Knighton and Mary I. Knighton, h/w, as joint tenants Grantee: <u>State of California</u> Nature of Conveyance: Grant Deed (MM. 188) Date of Conveyance: September 14, 1953 Granted for: (Purpose not stated) Description: Lot 6 of Myers and Kulli's Eagle Rock Tract, as per map recorded in Book 9, page 63 of Maps of said County. Accepted by the State of California, October 9, 1953 VII-LA-161-LA (933) Copied by Willett, January 29, 1954; Cross Referenced by IWAMOTO 7-25-55. Recorded in Book 43137 Page 214, O.R. November 12, 1953; Grantor: Robert Theodore Sanabria and Emma Sanabria, h/w #3125 Grantee: <u>State of California</u> Nature of Conveyance: Grant Deed FM11786-3 Date of Conveyance: September 5, 1953 Granted for: (Purpose not stated) Description: Lot 84 of Tract No. 16472, as shown on map recorded in Book 381, pages 14 to 16 inclusive, of Maps, in the office of the County Recorder of said County. Accepted by the State of California, September 28, 1953 VII-LA-26-WCov. (1007) On Azusa Copied by Willett, January 29, 1954; Cross Referenced by M. J. Pogguore 1-21-54

Recorded in Book 43143 Page 401, O.R., November 12, 1953; #3126

City of Pasadena, a municipal corporation <u>State of California</u> Grantor: Grantee: Nature of Conveyance: Grant Deed M.R. 4-549 Date of Conveyance: September 3, 1953

Granted for: (Purpose not stated) Description: All that real property partly within and partly without the City of Pasadena, in the County of

without the City of Pasadena, in the County of Los Angeles, State of California, described as: That portion of Block"B" of the Subdivision of Lands belonging to J. H. Painter and B. F. Ball, as per map recorded in Book 4, page 549 of Miscellaneous Records of said County included within that certain strip of land 30.00 feet wide described in deed to Padadena Railway Company, recorded in Book 737, page 51 of Deeds, records of said County, lying between the northerly line of Montana Street, 50.00 feet wide and the southerly line of Atlanta Street, 60.00 feet wide, and that portion of Block "B" of said subdivision included within that certain strip of land 30.00 feet wide, thirdly described in the deed to Pasadena Railway Company, recorded in Book 603, page 303 of Deeds, records of said County.

of Deeds, records of said County. Accepted by State of California, October 5, 1953 VII-LA-9-B,Pas (955) E. of Windsor Betw. Atlanta St. and Montana Ave. Copied by Willett, January 29, 1954; Cross Referenced by KAHL 9-1-43

Recorded in Book 43143 Page 404, O.R., November 12, 1953; #3127 Grantor: Peter Prescott and Sons, Inc., a corporation State of California Grantee:

Nature of Conveyance: Easement

F.M. 10575

47

Date of Conveyance: <u>September 30, 1953</u> Granted for: <u>Public highway drainage structure</u> Description: An easement for the construction and maintenance of a public highway drainage structure upon, over and across that certain real property in the County of

Los Angeles, State of California, described as follows: A strip of land 10 feet wide being the northeasterly 10 feet of the following described parcel: That portion of Lot 2, Block "J" of Crescenta Canada, as per map recorded in Book 5, pages 574 and 575 of Miscellaneous Records of said County described as follows: Beginning at a point in the southerly line of Forthill

Beginning at a point in the southerly line of Foothill Boulevard, 100 feet wide, as now established, distant S. 53°14'04" E., along said line 362.8 feet from its intersection with the east L., along said line 302.0 feet from its intersection with the eas line of Dunsmore Avenue, 66 feet wide; thence at right angles to said southerly line of Foothill Boulevard, S. 36° 45' 56" W., a distance of 110.00 feet; thence Southeasterly parallel with said southerly line, a distance of 25.00 feet; thence at right angles to said last mentioned line, N. 36°45'56" E., 110.00 feet to said southerly line; thence Northwesterly along said southerly line 25.00 feet to the point of beginning line 25.00 feet to the point of beginning. Conditions not copied.

Accepted by the State of California, October 16, 1953 VII-LA-9-A (617) Sta. 585+70+ to Sta 585+95 (Approx.) S'Wly side Copied by Willett, January 29, 1954; Cross Referenced by Ehnes Ehnes

8-5-55

Recorded in Book 43143 Page 406, O.R., Nov. 12, 1953; #3128 Grantor: Sibyl V. Williams and Chas. B. Williams, h/w, Charlotte E. Petrie, a married woman, formerly Charlotte E. Williams, dealing with her separate property Grantee: State of California Nature of Conveyance: Grant Deed F.M. 10575 Nature of Conveyance: Grant Deed Date of Conveyance: September 28, 1953 Granted for: <u>Public highway and Drainage purposes</u> Description: That portion of Lot 1, Block "I" of Crescenta Canada, <u>PARCEL 1:</u> as per map recorded in Book 5, page 574 of Miscellaneous Records of said County, described as follows: <u>Peripring at the intersection of a line parallel with</u> Records of said County, described as follows: Beginning at the intersection of a line parallel with D:23-252 and distant 25.00 feet Easterly, measured at right angles, from the westerly line of said Lot 1, with the southwesterly line of the parcel of land described in deed to the State of California, recorded In>Book 11355, page 331, records of said County; thence Southeasterly along said southwesterly line 10.00 feet; thence Southwesterly in a direct line to a point on said **purallel line** distant Southerly thereon 10.00 feet from the point of beginning; thence Northerly along said parallel line 10.00 feet to the point of beginning. feet to the point of beginning. <u>PARCEL 2:</u> An easement for public highway slope and drainage purposes over and across that portion of said Lot 1, delineated as Parcel 1 on Licensed Surveyor's map filed in Book 22, page 25, of Record of Surveys of said County, described as follows: A strip of land 5.00 feet in width being the southwesterly 5.00 feet of the northeasterly 22.00 feet of said delineated Parcel 1, excepting therefrom, that portion thereof, contained within Parcel 1 above describéd. The grantor further understands that the present intention of the grantee is to construct and maintain a public highway on the lands hereby conveyed in fee. Conditions not copied. Accepted by the State of Californ a, October 7, 1953 VII-LA--9-A (635) SE Corner Maryland St. and Foothill Blvd. Copied by Willett, January 29, 1954; Cross Referenced by Ehnes 8-5-55 Recorded in Book 43143 Page 409, O.R., Nov. 12, 1953; #3129 Grantor: J. H. Jenkins and Julia May Jenkins, h/w Grantee: <u>State of California</u> Nature of Conveyance: Grant Deed Date of Conveyance: September 30, 1953 Granted for: <u>Public highway</u> Description: That portion of Lot 1, Block "H" of Crescenta Canada as per map recorded in Book 5, pages 574 and 575 of Miscellaneous Records of said County, described as F.M. 10575 follows: Beginning at the intersection of the northeasterly line of Foothill Boulevard (100 feet wide) with the westerly line of Pennsylvania Avenue (66 feet wide) as said boulevard and avenue are shown on the map of Tract No. 14209, recorded in Book 320, page 10 of Maps, records of said County; thence Northerly along said westerly line 10.00 feet; thence Southwesterly in a direct line to a point on said northeasterly line distant Northwesterly thereon 10.00 feet from the point of beginning; thence South-easterly along said northeasterly line 10.00 feet to the point of beginning. The grantor further understands that the present beginning. The grantor further understands that the present intention of the grantee is to construct and maintain a public highway on the lands hereby conveyed in fee. Accepted by the State of California October 9, 1953 VII-LA-9-A (\$37) NW corner Pennsylvania Ave. and Foothill Blvd. Copied by Willett, January 29, 1954; Cross Referenced by Ehnes 8-5-55 E-133

Recorded in Book 43143 Page 411, O.R. November 12, 1953; #3130 Grantor: Robert C. Symonds and Gladys E. Symonds, h/w Grantee: <u>State of California</u> Nature of Conveyance: Grant Deed <u>M.M.237</u>

Date of Conveyance: October 6, 1953 Granted for: Description:

Freeway That portion of Lot 10 in Block 182 of Los Angeles Olive Growers Association Lands, in the City of Los

Angeles, County of Los Angeles, as per map recorded in Book 53, page 27 of Miscellaneous Records in the office of the Recorder of said County, described as follows: Beginning at the point of intersection of the easterly line of Filbert Street, (lying between said Block 182 and Block 181 of said Los Angeles Olive Growers Association Lands), 60.00 feet wide with a curve conceve Warthwesterly having a radius of feet wide, with a curve concave Northwesterly, having a radius of 850.00 feet and coincident with the southeasterly line of Foothill Boulevard, 100.00 feet wide, as described in deed to City, recorded in Book 12621, page 253 of Official Records of said County, from which point a tangent to said curve bears N. 74° 09' 55" E.; thence Northeasterly along said southeasterly line of said Boulevard an arc distance of 384.83 feet to the point of tangency chence wortneasteriy along said southeasterly line of said Boulevard an arc distance of 384.83 feet to the point of tangency thereof with a course in said southeasterly line which bears S. 48° 13'31" W.; thence along the Southwesterly prolongation of last said course, S. 48° 13'31" W., 159.11 feet; thence S. 39°24'02" W., 233.46 feet; thence S. 43°09'21" W., 145.66 feet; thence S. 35° 35' 33" W., 23.28 feet to said easterly line of Filbert Street; thence Northerly along said line to the point of beginning. Conditions not copied.

This conveyance is made for the purpose of a freeway and the grantor hereby releases and relinquishes to the grantee any all abutter's rights including access rights appurtenant to the remaining portion of the property of which the above described parcel is a part, in and to the adjoining freeway, over and across the southeasterly line of said parcel and also over and across that portion of said southeasterly line of Foothill Boulevard described as follows: Beginning at the most northerly corner of the above described parcel of land; thence along said southeasterly line N. 48° 13' 31" E., to the easterly line of said Lot 10, and also over and across the southwesterly prolongation of that certain course described above as having a bearing of S. 35° 35' 33" W., to the westerly line of said Filbert Street. Accepted by the State of California, October 22, 1953 VII-LA-4-La (514)

Copied by Willett, January 29, 1954; Cross Referenced by KAHL 9-1-55

Recorded in Book 43161 Page 140, 0.R., Nov. 13, 1953; #3186 Benjamin Harrison Sheldon and Gertrude M. Sheldon, h/w Grantor: State of California Grantee: F.M. 11539-1

Nature of Conveyance: Grant Deed

Date of Conveyance: Sept. 1, 1953 Granted for: <u>Public Highway and Slope and Drainage Structures</u> Description: <u>PARCEL 1:</u> Those portions of Lots 1 and 2 of Map of Part of the San Pedro Rancho, as shown on map record-ed in Book 59, page 15, of Miscellaneous Records, in the office of the County Recorder of said County, con-veyed to Benjamin Harrison Sheldon by deed recorded in Book 59222 in said Becorderis Office included within con-

in Book 416799, page 222, in said Recorder's Office, included within a strip of land 110 feet wide, being 55 feet on each side of the following described center line:

Beginning at the point of intersection of the center line of Vermont Ave., 80 feet wide, with the center line of Gould Avenue, now 174th Street, as said center lines are shown on County Surveyor Map No. B-638 on file in the office of the Surveyor of said County, which point of intersection is distant along said center line of

- **E-1**33

50 -

Vermont Ave., N. 2°50'15" W., 628.42 feet from the intersection thereof with the Westerly prolongation of the northerly line of Lot 3 of the Property of Southern California Edison Company, Ltd., Map No. 6, filed in Book 1, pages 72 to 75 inclusive, of Official Maps, in the office of said Recorder; thence from said point of be-ginning, along said center line of Gould Avenue, S. 89°26'35" E., 2808.49 feet to a point in the center line of Figueroa Street formerly Olive Avenue, 50 feet wide, as shown on said County Survey formerly Olive Avenue, 50 feet wide, as shown on said County Surveyor's map, distant thereon, S. 0°26'50" E., 130.17 feet from a nail marking the intersection thereof with the center line of Walnut Street as shown on said County Surveyor's map.

EXCEPTING therefrom that portion thereof lying Easterly of a line parallel with and distant Westerly 350 feet, measured at right angles, from the westerly line of that certain 100-foot strip of land described in deed to the City of Los Angeles, recorded in Book 28536, page 273, in said Recorder's Office. Do Not Work PARCEL 2: An essement for public bisbury clones and described PARCEL 2: An easement for public highway slopes and drainage structures and incidents thereto, over and across that portion of said portions of Lots 1 and 2 conveyed to Sheldon, included within the following described lines:

Beginning at the intersection of said center line of Vermont Avenue with a line parallel with and distant northerly 30 feet, Avenue with a line parallel with and distant northerly 30 feet, measured at right angles, from the northerly line of the 110 foot strip of land set firth in the description of Parcel 1 above; thence along said parallel line, S. 89°26'35" E., 352.59 feet; thence S. 0°33'25" W., 12.00 feet to a line parallel with and distant northerly 18 feet, measured at right angles, from said northerly line; thence along last said parallel line, S. 89°26'35" E., 300.00 feet; thence easterly in a direct line to a point in said parallel line distant westerly 350 feet, measured at right angles, from the westerly line of said certain 100-foot strip of land described in said deed to the City of Los Angeles, said point being distant said deed to the City of Los Angeles, said point being disant northerly thereon, 13.00 feet from said northerly line; thence southerly along last parallel line, 13.00 feet to said northerly line; thence along said northerly line, N. 89°26'35" W., to said center line of Vermont Avenue; thence along said center line, N. 2°50'15" W., to the point of beginning.

Conditions not copied.

The grantor understands that the present intention of the grantee is to construct and maintain a public highway on Parcel 1. hereinabove described.

Accepted by State of California, Oct. 7, 1953 VII-LA-175-LA-(755) N. Side Gould Ave. W. of Figueroa St. Copied by Rodriguez, Feb. 1, 1954; Cross Referenced by KAHL 9-12-55

Recorded in Book 43161 Page 151, O.R., Nov. 13, 1953; 3187 Grantor: H. Millinton Miller and Anna <sup>L</sup>. Miller, h/w, as j/t State of California Conveyance: Grant Deed Grantee: Nature of Conveyance: F.M. 12029-3

vance: Sept. 3, 1953 Public Highway Purposes Date of Conveyance: Granted for:

Public Highway Purposes That portion of the southwest quarter of the southwest quarter of Section12, Township 3 South, Range 12 West, in the Rancho Santa Gertrudes, as shown on map recorded in Book 1, page 502, of Miscellaneous Records, in the office of the County Recorder of said County, described

as follows:

Description:

Beginning at the intersection of the easterly line of said southwest quarter of the southwest quarter of said Section 12, with the northeasterly line of Firestone Boulevard, 80.00 feet wide; thence along said northeasterly line, N. 57°10'01" W., to the most southerly corner of the land described in deed to Southern Pacific Railroad Company, recorded April 4, 1950, in Book 32752, page 273, of Official

Records, in the office of said County Recorder; thence along the easterly line of said land, N. 22°47°30" E., 65.83 feet; thence S. 53°50°14" E., to said first mentioned easterly line; thence Southerly along said easterly line to said point of beginning.

The grantor further understands that the present intention of the grantee is to construct and maintain a public highway on the lands hereby conveyed in fee. Conditions not copied. Accepted by State & California, Sept. 28, 1953 VII-LA-174-B (610) W. of Imperial

Copied by Rodriguez, February 1, 1954; Cross Referenced by KAHL 9-6-55

Recorded in Book 43161 Page 154, O.R., Nov. 13, 1953; #3189 Grantor: Cecelia N. Sutton, a widow Grantee: <u>State of California</u> Nature of Conveyance: Grant Deed Date of Conveyance: October 15, 1953 M.M. 159

Granted for: Public Highway Purposes Description:

That portion of Lot 23 in Block 10 of Zobelein's Main Street Tract as shown on map recorded in Bokk 6, Page 133 of Maps, in the office of the County Re-corder of said County, described as follows: Beginning at the most westerly corner of said Lot

23; thence along the southwesterly line of said lot, S. 61°50'20" E., 10.49 feet to a curve, comcave to the East, having a radius of 190.00 feet; thence Northerly along said curve, from a tangent bearing N. 7°03<sup>14</sup>7" E., through an angle of 12°34'21", an arc dis-tance of 41.69 feet to the northwesterly line of said lot; thence along said northwesterly line, S. 27°57'25" W., 40.23 feet to the said point of beginning. said point of beginning. The grantor further understands that the present intention

of the grantee is to construct and maintain a public highway on the lands hereby conveyed in fee.

Accepted by State of California, Oct. 27, 1953 VII-LA-165-LA-4 (3110) E.S. Hill St., N. of Santa Barbara Ave. Copied by Rodriguez, February 1, 1954; Cross Referenced by Ehnes

5-20-55

51

Recorded in Book 43161 Page 156, O.R., Nov. 13, 1953; #3190 Grantor: Benjamin Harrison Sheldon and Gertrude M. Sheldon, hw/ <u>State of California</u> Grantee: Nature of Conveyance: Grant Deed EM +1539-1

Date of Conveyance: July 22, 1953 Granted for: Freeway Purposes

Freeway Purposes Those portions of Lots 1 and 2 of Map of Part of the Description:

M.M. 254

San Pedro Rancho, as shown on map recorded in Book 59, page 15 of Miscellaneous Records, in the office of the County Recorder of said County, described in deeds to Arthur Davies et ux, recorded in Books 22887 and 22891 at pages 99 and 99 respectively, of Official Records of said County, included within a strip of land 350 feet wide, the center line of which being parallel with and distant Westerly 175 feet measured at right angles from the Westerly line of that feet, measured at right angles, from the Westerly line of that certain 100-foot strip of land described in deed to the City of Los Angeles, recorded in Book 28536, page 273, official Records of said County. E: 90-1-

This conveyance is made for the purpose of a freeway. Conditions not copied.

Accepted by State of California, Oct. 7, 1953 VII-LA-165-LA-2 (5921 & 5925)

Copied by Rodriguez, February 1, 1954; Cross Referenced by

KAHL 9-12-55

Grantee: <u>State of California</u> Nature of Conveyance: Grant Deed Date of Conveyance: August 21, 1953 Freeway and Adjacent Frontage Road <u>PARCEL 1:</u> Lot 7 of Mar Vista Tract, as shown on map recorded in Book 7, page 40 of Maps, in the office of the County Recorder of said County. <u>PARCEL 2:</u> That portion of Lot 6 of said Mar Vista Tract. described as follows: Granted for: Description: Tract, described as follows:: Beginning at the northeast corner of said Lot 6; thence Westerly along the northerly line of said lot a distance of 5.0 feet; thence Southerly, parallel with the easterly line of said lot, a distance of 10.0 feet to the southerly line of the Northerly 10.0 feet of said lot; thence Southeasterly in a direct line to a point in said easterly line, distant Southerly thereon 15.0 feet from said northeasterly corner; thence Northerly along said easterly line 15.0 feet to the said point of beginning. This conveyance is made for the purposes of a freeway and adjacent frontage road. CONDITIONS NOT COPIED The grantor further understands that the present intention of the grantee is to construct and maintain a public highway on the lands hereby conveyed in fee. Accepted by State of California, October 7,1953 VII\_LA\_165-LA\_1 (7115) S.S. of Anaheim St., W. of Figueroa Copied by Remey, February 2,1954; Cross referenced by KAHL 9/2/55 Recorded in Book 43160 Page 127, O.R., November 13,1953; #3194 Grantor: Stephen A. Nyland, a wadower Grantee: <u>State of California</u> Nature of Conveyance: Grant Deed (FM. 12400-1) Date of Conveyance: September 29,1953 Public Highway PARCEL 1: The Granted for: PARCEL 1: The westerly 25 feet of the northerly 70 feet of the southerly 400 feet of Lot 32 of Tract No. 3458, as per map recorded in Book 37, Page 95, of Maps, in the office of the County Recorder of said County. Description: PARCEL 2: An easement for public highway slopes upon, over and across the easterly 10 feet of the westerly 35 feet of said northerly 70 feet of the southerly 400 feet of said Lot 32. CONDITIONS NOT COPIED The grantor understands that the present intention of the grantee is to construct and maintain a public highway on the land hereinabove described. Accepted by State of California, October 27,1953 VII-LA-164-TOR (256) E/side Hawthorne Ave. Sta.169+00 to 169+70(Approx.) Copied by Remey, February 2,1954; Cross referenced by IWAMOTO 7-26-55 Recorded in Book 43160 Page 177, O.R., November 13,1953; #3196 Grantor: Harry Furusho and Chigoko Furusho, h/w State of California Grantee: Nature of Conveyance: Grant Deed (FM. 12400-1) October 1,1953 Date of Conveyance: Public Highway PARCEL 1: The westerly 25 feet of the northerly fixx Granted for: Description: 70 feet of the southerly 260 feet of Lot 32 of Tract No. 3458, as per map recorded in Book 37, page 95, of Maps, in the office of the County Recorder of said County. PARCEL 2: An easement for public highway slopes upon, **E-133** 

Recorded in Book 43160 Page 69, 0.R., Nov. 13, 1953; #3192 Grantor: John Emil Anderson, a married man, individually and as

person, his wife.

Guardian of the Estate of Ellen G. Anderson, an incompetent

F.M. 11960

over and across that portion of said Lot 32 described as follows: A strip of land 5 feet wide the westerly line of which is coincident with the easterly line of Parcel 1 above and which extends Northerly from the Easterly prolongation of the southerly line of Parcel 1 to the Easterly prolongation of the northerly line of Parcel 1. CONDITIONS NOT COPIED The grantor understands that the present intention of the grantee is to construct and maintain a public highway on the land hereinabove described. Accepted by State of California, October 22,1953 VII-LA-I64-Tor (254) E/side Hawthorne Ave. Sta.167+50 to Sta.168+30 Copied by Remey, February 2,1954; Cross referenced by (Approx.) IWAMOTO 7-26-55 Recorded in Book 43161 Page 159, O.R., November 13,1953; #3195 Grantor: Kazuo Kita and Yoshiko R.Kita, h/w as to an undivided 1/3 interest, Isamu Kita and Yoshiko Kita, h/w as to an uninterest, Isamu Kita and Yoshiko Kita, h/w as to an un-divided 1/3 interest, and Tomio Kita, a single man, as to an undivided 1/3 interest State of California Grantee: Nature of Conveyance: Grant Deed C. S. B-1106 Date of Conveyance: September 1,1953 Granted for: Public Highway All that portion of the south 75.00 feet of Lot 20 of the Meadow Park Tract as per map recorded in Book 15, Description: page 60, of Miscellaneous Records, in the office of the County Recorder of said County, lying Easterly of a line parallel with and distant Westerly, 59.00 feet, measured at right angles, from the easterly line of said lot. EXCEPT any part included in Hawthorne Ave. CONDITIONS NOT COPIED The grantor further understands that the present intention of the grantee is to construct and maintain a public highway on the lands hereby conveyed in fee. Accepted by State of California, September 28,1953 VII-LA-164-Tor (182) W.side Sta.66+50 to Sta.67+25 (Approx.) Copied by Remey, February 2, 1954; Cross referenced by Garcia 8-24-54 Recorded in Book 43160 Page 206, O.R., November 13,1953; #3197 Grantor: Columbia Broadcasting System, Inc. Grantee: <u>State of California</u> Nature of Conveyance: Grant Deed (FM. 12400-1) Date of Conveyance: July 14,1953 Granted for: Public Highway Granted for: Public Highway That portion of Lot 18 of the McDonald Tract, as shown on map recorded in Book 15, pages 21 and 22 of Misc-ellaneous Records, of said County, described as Description: follows: Beginning at the northwest corner of said Lot 18; thence along the north line of said Lot 18, N. 89°54'59" E., to a line parallel with and distant 50.00 feet No 69°54°59" E., to a line parallel with and distant 50.00 feet Easterly, measured at right angles, from the west line of said Lot 18; thence along said parallel line, S.0°04°16" E., 341.10 feet to the point of tangency thereof with a curve concave Westerly, having a radius of 1761.53 feet; thence Southerly along said curve, through an angle of 1°59°56", an arc distance of 61.45 feet; thence tangent to said curve, S.1°55°40" W., 214.84 feet to the point of tangency of this course with a curve concave Westerly, having a radius of 932.15 feet; thence Southerly along said curve, through an angle of 15°15'58", an arc distance of 248.37 feet to the inter-section of said curve with the west line of said Lot 18; section of said curve **witht** with the west line of said Lot 18; thence along said west line, N.0°04'16" W., 860.65 feet to the point of beginning. For purposes of this description the west line of

gas and other hydrocarbon substances and minerals as reserved by M.B. Silberberg, individually, and M.B. Silberberg, as Trustee, in dee recorded in Book 15338, page 152 of Official Records of said County. CONDITIONS NOT COPÍED The grantor further understands that the present intention of the grantee is to construct and maintain a public highway on the lands hereby conveyed in fee. Accepted by State of California, October 22,1953 VII-LA-164 Tor (5) E/S Sta.227+55 to Sta.234+87 (approx.) Copied by Remey, February 2,1954; Cross referenced by WAMOTO 7-29-55 . Recorded in Book 43161 Page 168, O.R., November 13,1953; #3198 A. B. Steel, aka Arthur B.Steel, a widower, Mildred T. Wright, a single woman, Velma L.Morrell, a single woman Grantor: State of California Grantee: Nature of Conveyance: Grant Deed (FM. 12400-1) Date of Conveyance: September 28,1953 Granted for: <u>Public Highway</u> Description: <u>PARCEL 1</u>: The easterly 59 feet of Lot 33 of Tract No. 2895, as per map recorded in Book 33, page 94, of Maps, in the office of the County Recorder of said County. EXCEPT the southerly 200 feet thereof. <u>PARCEL 2</u>: That portion of said Lot 33 described as follows: Beginning at the northwesterly corner of Parcel 1 above; thence Westerly along the northerly line of said lot 10 feet; thence southeasterly in a direct line to a point on the westerly line of said Parcel 1, distant Southerly thereon 10 feet from said point of beginning; thence Northerly along said westerly line 10 feet to said point of beginning. PARCEL 3: An easement for public highway slopes and drainage struc ture upon, over and across that portion of said Lot 33, described as follows: Beginning at the southwesterly corner of Parcel 1 above; thence Westerly along the westerly prolongation of the southerly line thereof to a line parallel with and distant Westerly 20 feet, measured at right angles, from the westerly line of said Parcel 1; thence Northerly along said parallel line 242.09 feet; thence Easterly, at right angles, 10 feet; thence Northerly, at right angles, 183.35 feet to the northerly bine of said lot; thence Easterly, along said northerly line, to the northwesterly corner of said Parcel 1; thence Southerly along the westerly line thereof to said point of beginning. EXCEPTING therefrom the portion thereof included within CONDITIONS NOT COPIED Parcel 2 above. The grantor understands that the present intention of the grantee is to construct and maintain a public highway on the land hereinabove described. Sccepted by State of California, October 30,1953 VII-LA-164-A (220) SW corner Del Amo Blvd. and Hawthorne Ave. Copied by Remey, February 2,1954; Cross referenced by IWAMOTO 7-27-55 Recorded in Book 43161 Page 164, O.R., November 13,1953; #3199 Grantor: Odie C.Foster & Clara Foster, h/w Grantee: <u>State of California</u> Nature of Conveyance: Grant Deed Date of Conveyance: August 13,1953 C.S.B-2400-1 Granted for: <u>Public Highway</u> Description: <u>PARCEL 1</u>: That portion of Lot 32 of Tract No.2895, as per map recorded in Book 33, page 94, of Maps, in the office of the County Recorder of said County, de-scribed as follows: Beginning at a point in the easterly line of said Lot 32, distant N.0004#20" E., E-133

said Lot 18 is construed to be the center line of the un-named 60-foot,

cepting therefrom an undivided one-half interest in and to all oil,

Ex-

in deed

street, now known as Hawthorne Avenue, of the McDonald Tract.

160.42 feet from the southeasterly corner of said lot; thence along said easterly line N.0°04'20" E., 100 feet to a point in the easterly prolongation of the southerly line of a concrete sidewalk as described in deed recorded in Book 29720, page 347, of Official Records, in said Recorder's office; thence S.89°50'05" W., along said easterly prolongation, the southerly line of said concrete sidewalk and the westerly prolongation of said concrete sidewalk, to a line parallel with and distant Westerly 59 feet, measured at right angles, from the easterly line of said lot; thence along said parallel line, S.0°04'20" W., 100 feet; thence N.89°50'05" E., to said point of beginning.

PARCEL 2: An easement for public highway slopes upon, over and across that portion of said Lot 32, described as follows: A strip of land 5 feet wide the easterly line of which is coincident with the westerly line of Parcel 1 above and which extends Northerly 'from the Westerly prolongation of the southerly line of Parcel 1 to the Westerly prolongation of the northerly line of Parcel 1. CONDITIONS NOT COPIED

The grantor understands that the present intention of the grantee is to construct and maintain a public highway on the land hereinabove described.

Accepted by State of California, October 19,1953 VII\_LA\_164\_A (217) W/side Hawthorne Ave. Sta.174+10 to Sta.175+10 Copied by Remey, February 2,1954; Cross referenced by (approx.)) Garcia 7-8-54

Recorded in Book 43161 Page 234, O.R., November 13,1953; #4428 Grantor: Anne McCullochand Craig McCulloch, wife and husband Grantee: <u>State of California</u> Nature of Conveyance: Grant Deed (FM.12400-1) Date of Conveyance: September 8,1953

Granted for: Public Highway

Description: <u>PARCEL 1</u>: The easterly 59 feet of Lot 37 of Tract No. 3218, as per map recorded in Book 33, pages 48 and 49. of Maps, in the office of the County Recorder of said County.

PARCEL 2: That portion of said Lot 37 described as follows: Beginning at the northwesterly corner of Parcel 1 above; thence Westerly along the northerly line of said lot, 10 feet; thence South easterly in a direct line to a point on the westerly line of said Parcel 1, distant Southerly thereon, 10 feet from said northwesterly corner; thence Northerly along said westerly line to said point of beginning.

<u>PARCEL 3</u>: An easement for public highway <u>slope</u> purposes upon, over across that portion of said Lot 37, described as follows: Beginning at the southwesterly corner of Parcel 1 above; thence Westerly along the southerly line of said lot to a line parallel with and distant Westerly 15 feet, measured at right angles, from the westerly line of said Parcel 1; thence Northerly along said parallel line 437.26 feet; thence Easterly, at right angles, 5 feet; thence Northerly, at right angles, to the northerly line of said Lot 37; thence Easterly along said northerly line to the northwesterly corner of said Parcel 1; thence Southerly along said westerly line of Parcel 1 to said point of beginning. EXCEPTING therefrom that portion thereof included within Parcel 2 above. CONDITIONS NOT COPIED

This deed, and the conveyance hereby made, are subject to the following: (a) General and special County taxes for the fiscal year 1953-1954, a lien not yet payable. OTHER CONDITIONS NOT COPIED Accepted by State of California, October 27,1953 VII-LA-164-A (214) SW corner Spencer St. and Hawthorne Ave. Copied by Remey, February 2,1954; Cross Referenced by IWAMOTO 7-27-55

55

**E=1**33

56 Recorded in Book 43161 Page 244, O.R., November 13,1953; #4429 John M. Spencer, a single man Grantor: State of California Conveyance: Grant Deed Grantee: (FM. 12400-1) Nature of Conveyance: Date of Conveyance: August 7,1953 Public Highway <u>PARCEL 1</u>: The wasterly 59 feet of the southerly 40 feet of the northerly 260 feet of Lot 36 of Tract No.3218, as per map recorded in Book 33, pages 48 and 49, of Granted for: Description: Maps, in the office of the County Recorder of said County. PARCEL 2: An easement for public highway slopes upon, over and across that portion of said Lot 36, described as follows: A st A strip of land 5 feet wide, the easterly line of which is coincident with the westerly line of Parcel 1 above and which extends Northerly from the westerly prolongation of the southerly line of said Parcel 1 to the westerly prolongation of the northerly line of said Parcel 1. CONDITIONS NOT COPIED The grantor understands that the present intention of the grantee is to construct and maintain a public highway on the land hereinabove described. Accepted by State of California, September 28,1953 VII\_LA\_164\_A (211) W/side Hawthorne Ave. Sta.162+50 to Sta.163+00(approx.) Copied by Remey, February 2,1954; Cross referenced by IWAMOTO 7-27-55. Recorded in Book 43161 Page 256; O.R., November 13,1953; #4430 Winifred L. Strickler, a widow, formerly known as Winnie Ross Grantor: State of California Grantee: Nature of Conveyance: Grant Deed F.M. 12410 Date of Conveyance: Granted for: <u>Public</u> September 29,1953 Public Highway That portion of Lot 250 of Towner Terrace, as per map recorded in Book 8, page 25, of Maps, of said County, described as follows: Beginning at the most southerly Description: corner of said lot; thence along the southwesterly line of said lot N<sub>4</sub>44°45<sup>1</sup>50" W., 220.09 feet to the most southerly corner of that parcel of land conveyed to the State of California by deed recorded March 1, 1946 in Book 22862, page 206, of Official Records of said County; thence along the easterly line of said parcel of land, N.15°27'53" E., 12.05 feet; thence along the southeasterly line of said parcel from a tangent having a bearing of N.49°36'53" E., along a curve concave southeasterly having a radius of 1340 feet through an angle of dr 022712" an are distance of of 1340 feet, through an angle of 120037 and 1340 feet, through an angle of 120037 and 120037 and 120037 feet; thence S.  $1^{\circ}52^{\circ}25^{\circ}$  W., 20.50 feet to a line parallel with and distant 10 feet northeasterly measured at right angles, from said southwesterly line of said lot; thence along said parallel line, S.  $44^{\circ}45^{\circ}50^{\circ}$  E., 210.81 feet to the southeasterly line of said lot; thence along the southeasterly line of said Lot 250, S. $45^{\circ}15^{\circ}55^{\circ}$  W., 10 feet to the point of beginning. The grantor further understands that the present intention of the grantee is to construct ain a public highway on the lands hereby conveyed in fee. Accepted by State of California, October 22, 1953 VII-LA-60 SMca (100) Sta.0+60 - 2+90 Lt. (Approx.) and maint-

Copied by Remey, February 3,1954; Cooss referenced by KAHL 9-2-55 Recorded in Book 43161 Page 260, O.R., November 13,1953; #4431 Grantor: Sarah L.Johnson, a widow

Grantee: <u>State of California</u>

Description:

Nature of Conveyance: Grant Deed Date of Conveyance: July 2,1953 Granted for: Freeway

All that real property partly within the City of Pasadena and partly without, in the County of Los Angeles, State of California, described as: Those Portions of Linda Vista Avenue (50 feet wide) as shown on map of Tract No.6739, recorded in Book 101, pages

MM 227

96 et seq., records of said County, vacated by Ordinance No.2649 of the said City of Pasadena, a certified copy of which Ordinance is recorded in Book 7817, page 317, of Official Records of said County, and those portions of Lots 8 and 9 of said Tract No.6739, described as a whole as follows:

PARCEL 1: Beginning at a point in the center line of Highland Drive, 50.00 feet wide, as shown on said map of Tract No.6739, distant Northwesterly thereon 309.83 from the northwesterly terminus of that certain curve shown on said map as having a radius of 715.03 feet and a length of 99.84 feet; thence Southwesterly, at right angles, 25.00 feet to the southerly line of said Highland Drive being the TRUE POINT OF BEGINNING of this description; thence continuing TRUE POINT OF BEGINNING of this description; thence continuing Southwesterly at right angles 26.00 feet; thence S.63°15<sup>3</sup>35" E. 412.27 feet; thence N.86°41<sup>5</sup>55" E., 112.52 feet; thence S.76°17<sup>3</sup>2" E., 125.10 feet; thence S.33°07<sup>3</sup>7" E., 117.50 feet; thence S.71° 44<sup>4</sup>47" E., 142.16 feet; thence S.80°43<sup>5</sup>05" E., 172.07 feet; thence S.43°58<sup>5</sup>C6" E., 143.82 feet; thence S.10°21<sup>3</sup>37" E., 121.74 feet; thence S.34°36<sup>5</sup>34" E., 60.00 feet; thence S.60°04<sup>5</sup>22" E., 116.30 feet thence S.40°00<sup>4</sup>44" E., 135.60 feet; thence S.34°36<sup>3</sup>34"E., 95.64 feet to the southeasterly terminus of that certain curve described in said vacation of Linda Vista Avenue as being concave to the Northeast said vacation of Linda Vista Avenue as being concave to the Northeast and having a radius of 725.22 feet and an arc length of 190.75 feet; thence Northwesterly and Northerly along said curve and its tangent to the intersection thereof with the easterly line of said Lot 9; thence Northerly and Northwesterly along the easterly and northerly lines of said Lot 9 and Westerly and Northwesterly along the north-erly line of said Lot 8 to the TRUE POINT OF BEGINNING. PARCEL 2: That portion of said vacated Linda Vista Avenue last described in Section 1 of said Ordinance No. 2649. PARCEL 3: Those portions of Linda Vista Avenue and Highland Drive abutting said Lots 8 and 9, not included within the above described parcels, which would normally pass with a conveyance of the above described parcels. This conveyance is made for the purposes of a freeway. CONDITIONS NOT COPIED The grantor further understands that the present intention of the grantee is to construct and maintain a public highway on the lands hereby conveyed in fee: Accepted by State of California, October 16,1953 VII\_LA\_9-B,Pas (926) Highwand Ave.at Linda Vista Ave. Copied by Remey, February 3,1954; Cross referenced by OGAWA

12-9-54

Recorded in Book 43161 Page 247, O.R., November 13,1953; #4434 Grantor: L.W.Armstrong,Executor under the Will of Maude M.Johnson, Deceased

Grantee: State of California Nature of Conveyance: Quitclaim Deed Date of Conveyance: September 9,1953 Granted for: (Furpose not stated) Description: Lot 135 of Walnut Park,

on: Lot 135 of Walnut Park, as shown on map recorded in Book 8, Page 80 of Maps, in the office of the County Recorder of said County. Subject To: 1.General and special county and city taxes, if any, for the fiscal year 1953-54 and all special levies, if any, included

in and payable with the taxes; 2.Covenants, conditions, restrictions, reservations, easements, and rights or rights of way or record,

if any. CONDITIONS NOT COPIED Accepted by State of California, October 7,1953 VII-LA-165-LA-3 (3423) N.S.45th St., E.of Figueroa Street Copied by Remey, February 3,1954; Cross referenced by Garcia 4-29-54 Recorded in Book 43161 Page 251, O.R., November 13,1953; #4435 Martha Huelsman, a widow Grantor: State of California Grantee: Nature of Conveyance: Grant Deed Date of Conveyance: September 14,1953 Granted for: (Purpose not stated) Lot 15 of Lennox Figueroa Street Tract, as shown on Description: map recorded in Book 7, page 88 of Maps, in the office of the County Recorder of said County. Accepted by State of California, September 22,1953 VII-LA-165-LA-3 (3513) N.S. of 48th St., E. of Figueroa Copied by Remey, February 3,1954; Cross referenced by Garcia 4-29-54 Recorded in Book 43161 Page 258, 0.R., November 13,1953; #4436 Lillian M. Margozewitz and Theodore Margozewitz, aka Grantor: Theodore J. Margozewitz, wife and husband Grantee: <u>State of California</u> Nature of Conveyance: Grant Deed Date of Conveyance: September 10,1953 (Purppse not stated) Granted for: Lot 118 of Walnut Park, as shown on map recorded in Book 8, Page 80 of Maps, in the office of the County Description: Recorder of said County. Accepted by State of California, September 29,1953 VII-LA-165-LA-3 (3407) S.S.Vernon Ave., E.of Figueroa Copied by Remey, February 3,1954; Cross referenced by Garcia 4-29-54 Recorded in Book 43161 Page 253, OR, November 13,1953; #4437 Linkston Moore and Cardie Moore, h/w Grantor: State of California Grantee: Nature of Conveyance: Grant Deed Date of Conveyance: September 21,1953 Granted for: (Purpose not stated) M.M. 171 Description: The west half of Lot 77 and the east half of Lot\_78 of Lennox Figueroa Street Tract, as shown on map recorded in Book 7, page 88 of Maps, in the office of the County Recorder of said County. Accepted by State of California, October 7,1953 VII\_LA\_165\_LA\_3 (3539) N.S. of 49th St., E. of Figueroa Copied by Remey, February 3,1954; Cross referenced by Garcia 4-29-54

Recorded in Book 43161 Page 263, O.R., November 13,1953; #4438 Otto H. Dahl and Stephanie Dahl, h/w Granter: Grantee: State of California Nature of Conveyance: Grant Deed (MM. 155) Date of Conveyance: September 29,1953 Granted for: (Purpose not stated) Description: The Southerly 50.00 feet of Lot 2 of Tract No.10776, as shown on map recorded in Book 185, pages 47 and 48, of Maps, in the office of the County Recorder of said County. EXCEPTING therefrom the easterly 140.00 feet thereof. Accepted by State of California, October 9,1953 VII\_LA\_26\_EMte (1466) On Utah Copied by Remey, February 3,1954; Cross referenced by IWAMOTO 8-3-55 . Recorded in Book 43157 Page 118, O.R., November 13,1953; #3205 Grantor: Glen Hine and Theresa Hine, h/w Grantee: <u>State of California</u> Nature of Centeyance: Grant Deed F. M. 10575 Date of Conveyance: October 8,1953 Public Highway Granted for: That portion of Lot 13 of Tract No.5111 as per map re-corded in Book 68, page 74 of Maps, records of said County, described as follows: Beginning at the inter-Description: section of the northwesterly line of Briggs Avenue, 66.00 feet wide, as shown on said map, with the north-easterly line of the parcel of land described in deed to State of California, recorded in Book 11764, page 390 of Official Records of said County; thence Northeasterly along said northwesterly line 5.00 feet; thence Westerly in a direct line to a point on said northeasterly line, distant Northwesterly thereon 5.00 feet from the point of beginning; thence Southeasterly along said northeasterly line 5.00 feet to the point of beginning. The granter further understands that the present intention of the grantee is to construct and maintain a public highway on the lands hereby conveyed in fee. Accepted by State of California, October 19,1953 VII-LA-9-A (726). NW corner Briggs Ave.& Foothill Blvd. Copied by Remey, February 3,1954; Cross referenced by Ehnes 8-4-55 Recorded in Book 43161 Page 136, O.R., November 13,1953; #4423 S and L Manufacturing Company Grantor: State of California Grantee: Nature of Canveyance: Grant Deed C.S.B-638-2 Date of Conveyance: September 15,1953 Granted for: <u>Public Highway</u> Public Highway <u>PARCEL 1</u>: That portion of the northerly 17.98 acres of Lot 101 of the McDonald Tract as shown on map re-corded in Book 15, pages 21 and 22 of Miscellaneous Description: Records of said County, lying Northerly of a line par-allel with and distant Southerly 55.00 feet, measured at right angles, from the center line of 174th Street, 60 feet wide, shown on map of said tract as an unnamed street between Lots 100 and 101; and bounded on the West by the east line of the west 5 acres of said northerly 17.98 acres, conveyed to Clyde M. Church by deed recorded in Book 2147, page 45 of Official Records; and bounded on the East by a line parallel with and distant Westerly 15.00 feet, measured at right angles, from the west line of the 60-foot strap of land conveyed to California Pacific Railway Company by deed recorded in Book 1852, page 182 of Deeds. PARCEL 2: An easement for public highway slope purposes over and across that portion of said Lot 101, described as follows: E-133-

Southerly along the southerly prolongation of the easterly line of said parcel to a line parallel with and distant Southerly 16.00 feet, measured at right angles, from the southerly line of said parcel; thence Westerly along said parallel line 47.00 feet; thence Westerly in a direct line to a point on said southerly line, distant Westerly thereon 197.00 feet from the point of beginning; thence Easterly along said southerly line 197.00 feet to the point of beginning. CONDITIONS NOT COPIED It is further understood that the present intention of the State of California is to construct and maintain a public highway and appurtenances on the land and easement hereinabove described. Accepted by State of California, October 7,1953 VII-LA-175-A (722) S. of Sta. 240 Copied by Remey, February 3,1954; Cross referenced by KAHL 9-14-55 Recorded in Book 43161 Page 148, O.R., November 13,1953; #4425 Grantor: Edward Earl Mann and Genevieve Wanda Mann, h/w Grantee: <u>State of California</u> Nature of Conveyance: Grant Deed Date of Conveyance: **Eugenty**21,19 (FM. 11786-1) Rugues 121,1953 Granted for: Granted for: Freeway Description: That portion of Lot 43 of Tract No.718 as shown on map recorded in Book 17, page 17 of Maps, in the office of the County Recorder of said County, described as follows: Beginning at the intersection of the northeasterly line of Fairgrove Avenue, formerly Cameron Avenue, 40.00 feet wide, as described in deed recorded in Book 9895, page 95, of Official Records, in the office of said County Recorder, with the southeasterly line of said lot; thence along said northeasterly line, N. 51°31°29" W., 17.49 feet; thence N. 58°02°23"E., 7.80 feet; thence N. 33°22°54" E., 108.08 feet to the northeasterly line of the parcel of land described in deed recorded in Book 34232, page 378, of said Official Records; thence Freeway recorded in Book 34232, page 378, of said Official Records; thence along said last mentioned northeasterly line, S. 51°31°29" E., 24.53 feet to said southeasterly line; thence along said southeast-erly line, S. 38°30°07" W., 115.00 feet to said point of beginning. This conveyance is made for the purposes of a freeway. CONDITIONS The grantor further understands that the present NOT COPIED intention of the grantee is to construct and maintain a public highway on the lands hereby conveyed in fee. Accepted by State of California, September 28,1953 VII-LA-26-B ( 450) Fairgrove and Baldwin Park Gopied by Remey, February 3,1954; Cross referenced by IWAMOTO 8-12-55

A strip of land 5.00 feet wide, the northerly line of which is

longation of the westerly line of said Parcel 1.

coincident with the southerly line of Parcelxaxx. I described above, and which strip extends 49.00 feet Easterly from the southerly pro-

PARCEL 3: An easement for public highway slope purposes over and across that portion of said Lot 101, described as follows: Beginning at the southeasterly corner of Parcel 1 described above; thence Recorded in Book 43161 Page 161, O.R., November 13, 1953; #3200 Grantor: J. J. Caruso and Frances Caruso, h/w

Grantee: <u>State of California</u> Nature of Conveyance: Quite

Quitclaim Deed (FM.12400-1) Date of Conveyance: August 18, 1953 Granted for: Public Highway Description:

All right, title and interest in and to all that certain real property in the County of Los Angeles State of California, described as:

<u>PARCEL 1:</u> The easterly 59 feet of the northerly 85 feet of the southerly 155 feet of the northerly 460 feet of Lot 13 of Tract No. 3218, as per map recorded in Book 33, pages 48 and 49 of Maps, in the office of the County Recorder of said County.

<u>PARCEL 2</u>: An easement for public highway <u>slopes</u> upon, over and across that portion of said Lot 13 described as follows: A strip of land 5 feet in width and easterly line of which is coincidental with the westerly line of Parcel 1 above and which lies between the westerly prolongation of the northerly and southerly lines of said Parcel 1. Conditions not copied.

It is understood that the present intention of the State of California is to construct and maintain a public highway on the lands hereinabove described.

Accepted by the State of California, October 5, 1953 VII-LA-164-A (203-D)

Copied by Willett, February 2, 1954; Cross Referenced by IWAMOTO 7-27-55

Recorded in Book 43157 Page 278, O.R., November 13, 1953; Grantor: Stanley Keam Arthurs and Jean Gale Arthurs, h/w #3201 State of California Grantee: (FM. 12400-1) Nature of Conveyance: Grant Deed

Nature of Conveyance: Grant Deed (FM 12400-1) Date of Conveyance: August 25, 1953 Granted for: <u>Public Highway</u> Description: <u>PARCEL I</u>: The easterly 59 feet of the northerly 85 feet of the southerly 155 feet of the northerly 460 feet of Lot 13 of Tract No. 3218, as per map recorded in Book 33, pages 48 and 49 of Maps, in the office of the County Recorder of said County. Cond. not copied. <u>PARCEL 2:</u> An easement for public highway <u>slopes</u> upon, over and across that portion of said Lot 13 described as follows: A strip of land 5 feet in width the easterly line of which is coincident with the westerly line of Parcel 1 above and which lies between the westerly prolongation of the northerly and southerly lines of said Parcel 1. The grantor understands that the present intention of the

The grantor understands that the present intention of the grantee is to construct and maintain a public highway on the land hereinabove described. <sup>1</sup> Conditions not copied.

Accepted by the State of California, October 5, 1953 VII-LA-164-A (203) W/Side Sta. 155+00 to Sta. 155+85 (Approx.) Copied by Willett, February 2, 1954; Cross Referenced by IWAMOTO 7-25-55

Recorded in Book 43157 Page 116, O.R., November 13, 1953; #3202 Grantor: W. A. Sutton, an unmarried man Grantee: State of California Nature of Conveyance: Grant Deed Date of Conveyance: October 19, 1953 Granted for <u>Public Highway</u> Description: That portionoof Lot 17 of Tract No. 11815, as shown on map recorded in Book 215, page 6 of Maps of said County, described as follows:

County, described as follows:

Recorded in Book 43157 Page 116, O.R., November 13, 1953; #3202 Grantor: W. A. Sutton, an unmarried man Grantee: <u>State of California</u> Nature of Conveyance: Grant Deed (FM. 11786-1) Date of Conveyance: October 15, 1953 Public Highway Granted for: That portion of Lot 17 of Tract No. 11815, as shown on map recorded in Book 215, page 6 of Maps of said County, described as follows: Beginning at the most westerly corner of said lot; thence South-easterly along the southwesterly line of said lot to Description: the most southerly corner thereof; thence Northeasterly along the southeasterly line of said lot, 67.57 feet; thence Northwesterly in a direct line to a point in the northwesterly line of said lot distant Northeasterly thereon 16.10 feet from said point of beginning; thence Southwesterly along said northwesterly line 16.10 feet to said point of beginning. The grantor further understands that the present intention of the grantee is to construct and maintain a public highway on the lands hereby conveyed in fee. Accepted by State of California, October 30, 1953 VII-LA--26-B (698) N.S. Garvey and Francisquito Copied by Willett, February 2, 1954; Cross Referenced by IWAMOTO 8-12-55 Recorded in Book 43157 Page 146, O.R., November 13, 1953; #3203 Grantor: Lee Allen Rose and Helen E. Rose, h/w Grantee: <u>State of California</u> Nature of Conveyance: Grant Deed F.M. 10575 Date of Conveyance: October 21, 1953 Public Highway That portion of Lot 1 in Rancho Lot 26 of Beach's Addition to Crescenta Canada as per map recorded in Book 7, page 25 of Miscellaneous Records of said Granted for: Description: PARCEL 1: County, described as follows: Beginning at the intersection of the easterly line of the west 194.79 feet of Lot 2 of said Rancho Lot 2, with a line parallel with and distant Southwesterly 43.00 feet, measured at right angles, from the "original center line" of Foothill Boulevard (formerly Michigan Avenue) 66 00 feet wide fight angles, from the "original center line" of roothill boulevalue (formerly Michigan Avenue), 66.00 feet wide, as shown on County Surveyor's Map No. 7597, Sheet 2, on file in the office of the County Surveyor of said County; thence along said parallel line, N. 61° 32' 32" W., 201.21 feet; thence N. 72° 09' 43" W., 162.79 feet; thence N. 63° 13' 49" W., 178.94 feet; thence S. 58°59'30" W., 11.62 feet to a point on a line parallel with and distant 140.00 feet Fasterly measured at right angles. from the center line of W., 11.62 feet to a point on a line parallel with and distant 140.00 feet Easterly, measured at right angles, from the center line of Briggs Avenue, 66.00 feet wide, as shown on County Surveyor's Map No. 7597, Sheet 2, on file in the office of the County Surveyor of said County, said point being the TRUE POINT OF BEGINNIN; thence S. 58° 59' 30" W., 125.38 feet to the west line of said Lot 1; thence along said west line, N. 0° 24' 33" E., 185.00 feet to the northeasterly line of said Lot 1; thence along said northeasterly line, S. 61° 32' 32" E., to said line parallel with and distant 140.00 feet, Easterly from the center line of Briggs Avenue; thence along said parallel line, S. 0° 24' 33" W., to the TRUE POINT OF BEGINNING. BEG INN ING . PARCEL 2: An easement for public highway slope and drainage PARCEL 2: An easement for public highway slope and drainage purposes over and across that portion of said Lot 1 described as follows: Beginning at the True Point of Beginning of Parcel 1 above; thence along the easterly line of said Parcel 1, N. 0°24'33" E., 46.00 feet to the southerly line of that certain parcel of land described in deed to the State of California, recorded in Book 11499, page 325, Official Records of said County; thence along said southerly line, S. 56° 54' 32" E., 90.62 feet; thence S. 61°32'32" E., 18.95 feet to the easterly line of the land conveyed to Helen E. Rose, a married woman, by deed recorded in Book 21354, page 66

of Official Records of said County; thence along said easterly line S. 0° 24' 33" W., 23.27 feet to that certain course described in Parcel 1 above, as having a bearing of N. 63° 13' 49" W., and a length of 178.94 feet; thence along last mentioned course N. 63°13' 49" W., 92.73 feet to the point of beginning. The grantor further understands that the present intention of the grantee is to construct and maintain a public highway on

of the grantee is to construct and maintain a public highway on the lands hereinabove described. CONDITIONS NOT COPIED

Accepted by the State of California, October 30, 1953 VII-LA-9-A (727) SE corner Briggs Ave. & Foothill Blvd. Copied by Willett, February 2, 1954; Cross Referenced by Ehnes 8-4-55

Recorded in Book 43157 Page 133, O.R., November 13, 1953; Grantor: J. Henry Kramer and Frances G. Kramer, h/w Grantee: <u>State of California</u> Nature of Conveyance: Easement #3204

Nature of Conveyance: Easement Date of Conveyance: October 8, 1953 Granted for: <u>Public highway slopes and drainage purposes</u> Description: That portion of the west 100 feet, measured along the north line thereof, of Lot 17 of Tract No. 5111, as per map recorded in Book 68, page 74 of Maps, records of said County, described as follows: Beginning at the intersection of the northeasterly line of the parcel of land described in deed to State of California recorded in Book 11884, page 47 of Official Records of said County with the westerly line of said Lot 17; thence Southeasterly along said northeasterly line to the intersection with the easterly said northeasterly line to the intersection with the easterly line of said west 100 feet of Lot 17; thence Northerly along said easterly line to a line parallel with and distant Northeasterly 5.00 feet, measured at right angles, from said northeasterly line; thence Northwesterly along said parallel line to said westerly line of Lot 17; thence Southerly along said westerly line to the point of beginning.

Conditions not copied.

£ -

Accepted by the State of California, October 19, 1953 VII-LA-9-A (724) NW/S Sta. 672+60 to Sta. 673+90 (Approx.) Copied by Willett, February 2, 1954; Cross Referenced by

Recorded in Book 43189 Page 154, O.R., Nove 18, 1953;5#2189-25 Grantor: Laura A. Krueper, a widow, and Florence K. Mescher and Alois J. Mescher, w/h Grantee: State of California Nature of Conveyance: Grant Deed Date of Conveyance: Sept. 14, 1953 Granted for: (Purposes not stated) Description: Lots 17 and 18 of Gus Hillman's Moneta Ave. Tract, as shown on map recorded in Book 8, page 9 of Maps,

in the office of the County Recorder of said County. EXCEPT the west 45 feet of said Lot 18. Accepted by State of California, October 16, 1953 VII-LA-165-LA-3 (3503) S.S. of 47th Pl., E. of Figueroa Copied by Rodriguez, February 2, 1954; Cross Referenced by Garcia 4-30-54

**I-133** 

Recorded in Book 43189 Page 229, O.R., Nov. 18, 1953; #2190 Philip Kasse, also known as Phillip Kasse, and Etta Rose Grantor: Kasse, h/w State of California Grantee: Nature of Conveyance: Grant Deed Date of Conveyance: Oct. 8, 1953 Granted for: (Purposes not stated) Lot 224 of Walnut Park, as shown on map recorded in Book 8, Page 80 of Maps, in the office of the County Description: Recorder of said County. Accepted by State of California, Oct. 27, 1953 VII-LA-165-LA-3 (3497) N.S. of 47th Place E. of Figueroa Street Copied by Rodriguez, February 3, 1954; Cross Referenced by-Garcia 4-30-54 Recorded in Book 43189 Page 234, O.R., Nov. 18, 1953; #2191 Phillip M. Williams and Dorothy B. Williams, h/w Grantor: State of California Grantee: Nature of Conveyance: Grant Deed (MM.195) Date of Conveyance: Sept. 22, 1953 Granted for: (Purposes not stated) The northeasterly 50 feet of Lot 1574, Tract No. 6170, as per map recorded in Book 75, pages 10 and 11, of Maps, in the office of the County Recorder of said Description: County. Accepted by State of California, Oct. 7, 1953 VII-LA-2-LA-1 (1658) N'ly Side San Luis Ave. Bet. Sole Ave. & Shoup Ave. Copied by Rodriguez, February 3, 1954; Cross Referenced by IWAMOTO 8-16-55 Recorded in Book 43189 Page 239, O.R., Nov. 18, 1953; #2192 Kazue Honda, a single man, and Fusako Honda, a single Grantor: woman, as joint tenants <u>State of California</u> Grantee: Nature of Conveyane : Grant Deed vance: Sept. 4, 1953 (Purposes Not stated) Lot 138 of Walnut Park as shown on map recorded in Book 8, page 80 of Maps, in the office of the County Date of Conveyance: Granted for: (Purph Description: Recorder of said County. Accepted by State of Calfornia, Sept. 28, 1953 VII-LA-165-LA-3 (3420) N.S. of 45th St., E. of Figueroa Copied by Rodriguez, February 3, 1954; Cross Referenced by Garcia :4-30-54 Recorded in Book 43189 Page 241, O.R., Nov. 18, 1953; #2193 Grantor: Leon Burns, formerly Leon Bernstein, and Anna Burns, formerly Anna Berstein, h/w Grantee: <u>State of California</u> Nature of Conveyance: Grant Deed Date of Conveyance: Oct. 6, 1953 Granted for: (Purposes not stated) Description: Lot 164 and the westerly 5 feet of Lot 165 of Walnut Park, as shown on map recorded in Book 8, Page 80 of Maps, in the office of the County Recorder of said County. Accepted by State of California, Oct. 9, 1953 VII-LA-165-LA-3 (3449) N.S. of 46th st., E. of Figueroa Street Copied by Rodriguez, February 3, 1954; Cross Referenced by Garcia 4-30-54

E-133

Recorded in Book 43189 Page 308, O.R., Nov. 18, 1953; #2194 Grantor: William Howard Hancock and Leone Hancock, h/w Grantee: <u>State of California</u> Nature of Conveyance: Grant Deed Date of Conveyance: Oct. 14, 1953 Granted for: (Purposes not stated) <u>PARCEL 1:</u> Lot 8 of Tract No. 2653, as shown on map recorded in Book 31, pages 95 and 96, of Maps, in the office of the County Recorder of said County. <u>PARCEL 2:</u> An easement over the east 3 feet of Lot Description: 7 of said Tract. Accepted by State of California, Oct. 27, 1953 VII-LA-165-LA-3 (4205) N.S. 64th St. E. of Figueroa Street Copied by Rodriguez, February 3, 1954; Cross Referenced by Garcia 4-30-54 Recorded in Book 43189 Page 404, O.R., Nov. 18, 1953; #2195 Grantor: Hallie Bell, a widow, and Billie Pearl Butler, a single woman Grat ee: State of California Nature of Conveyance: Grant Deed Date of Conveyance: Aug. 17, 1953 Granted for: (Purposes not stated Granted for: (Purposes not stated) Description: Lot 43 of Walnut Park, as shownon map recorded in Book 7, page 48, of Maps, in the office of the County Recorder of said County, Accepted by State of Calfornia, Sept. 28, 1953 VII-LA-165-LA-3 (3440) N.S. of 46th St., E. of Figueroa STreet Copied by Rodriguez, February 3, 1954; Cross Referenced by Garcia 4-30-54 Recorded in Book 43189 Page 406, 0.R., Nov. 18, 1953; #2196 Grantor: Martin S. Cornman and Nellie ann Cornman, h/w State of California. Grat ee: Nature of Conveyance: (MM. 188) Grant Deed Date of Conveyance: Oct. 5, 1953 Granted for: (Purposes not stated) Description: Lot 20 of Myers and Kulli's Rock View Tract, as per map recorded in Book 9, page 86 of Maps of said County. Accepted by State of California, October 19, 1953 VII-LA-161-LA (943) Copied by Rodriguez, February 3, 1954; Cross Referenced by IWAMOTO 7-25-55. Recorded in Book 43189 Page 409, O.R., Nov. 18, 1953; #2197 Nathaniel L. Aberson and Sara B. Aberson, h/w, and Philip Grantor: V. Ames, a single man State of California Date of Conveyance: Grant Deed Date of Conveyance; August 24, 1953 Granted for: (Purposes not state) Grantee: M.B. 14-48 M.M. 236 The Southerly 150.00 feet of Lot 3 of Tract No. 130, as shown on map recorded in Book 14, page 48, of Maps, in the office of the County Recorder of said County. EXCEPTING the westerly 150.00 feet thereof. Description: Accepted by State of California, Sept. 28, 1953 VII-LA-159-LA-(365) At Oxnard Copied by Rodriguez, February 3, 1954; Cross Referenced by KAHL 9-2-55

65

Recorded in Book 43189 Page 139, 0.R., Nov. 18, 1953; #2198 Grantor: Leroy P. McArdle and Nora Belle McArdle, h/w Grantee: <u>State of California</u> Nature of Conveyance: Grant Deed F.M. 11786-2 Date of Conveyance: Sept. 28, 1953 Granted for: (Purposes not stated) That portion of Lot 4 of the W.R. Rowland Tract, as per map recorded in Book 42, page 45 of Miscellaneous Records, Description: in the office of the County Recorder of said County, described as follows: Beginning at the northeasterly corner of the land described in deed to A.L. Crites and Adaline Crites, his wife, as re-corded in Book 19964, page 195, Official Records; thence West in a direct line on the north line of the property described in said deed to the east line of the land described in deed to Phyllis Dolores Randall, as recorded in Book 17680, page 380, official Records; thence North along said east line, 200.33 feet to the northeasterly corner of the land described in said deed to Randall; thence South 89°31' East 228.36 feet, more or less, to the west line of Vincent Avenue; thence South on said west line to the point of beginning. Accepted by State of California, October 19, 1953 VII-LA-26-WCov (1089) On Vincent Copied by Rodriguez, February 3, 1954; Cross Referenced by KAHL 9-6-55 Recorded in Book 43193 Page 247, 0.R., Nov. 18, 1953; #2199 Grace A. McPhail, who acquired title as Grace A. Lampert, an unmarried woman, who acquired title as a married woman, as Grantor: her separate próperty. State of California Grantee: (MM. 155) Nature of Conveyance: Grant Deed Date of Conveyance: Sept. 30, 1953 Granted for: (Purposes not stated) Description: Lot 13 of Tract No. 13021 as shown on map recorded in Book 252, page 28, of Maps, in the office of the County Recorder of said County. Accepted by State of California, Oct. 9, 1953 VII-LA-26-EMte (1493) W. of Meeker Copied by Rodriguez, February 3, 1954; Cross Referenced by IWAMOTO 8-3-55. Recorded in Book 43190 Page 183, 0.R., Nov. 18, 1953; #2201 Grantor: Emil Gruna and Elsia Gruna, h/w State of California Grantee: (MM. 195) Nature of Conveyance: Grant Deed Date of Conveyance: Sept. 22, 1953 (Pnrposes not stated) Lot 1575, except the northeasterly 250 feet thereof, of Tract No, 6170, as per map recorded in Book 75, pages 10 and 11, of Maps, in the office of the County Recorder of said County. Granted for: Description: Accepted by State of California, October 9, 1953 VII-LA-2-LA-1 (1659) N<sup>\*</sup>ly side San Luis Ave. Bet. Sole Ave. & Shoup Ave. Copied by Rodriguez, February 3, 1954; Cross Referenced by IWAMOTO 7-29-55

Recorded in Book 43193 Page 250, 0.R., Nov. 18, 1953; #2200 Grantor: Edward R. Floyd and Lillian R. Floyd, h/w Grantee: <u>State of California</u> Nature of Conveyance: Grant (MM.195) Grant Deed Date of Conveyance: Sept. 16, 1953. Granted for: (Purposes not stated) The northeasterly 50 feet of Lot 1571 of Tract No. 6170, as per map recorded in Book 75, pages 10 and 11, of Maps, in the office of the County Recorder of Description: 11, said County Accepted by State of California, Oct. 9, 1953 VII-LA-2-LA-1 (1615) S. side Del Valle St.Bet. Ponce Ave. & Sale Ave Copied by Rodriguez, February 3, 1954; Cross Referenced by IWAMOTO 7-29-55. Recorded in Book 43190 Page 191, O.R., Nov. 18, 1953; #2202 Juanita M. Hodgkiss, á widow <u>State of California</u> Grantor: Grantee: (MM. 195) Nature of Conveyance: Grant Deed Date of Conveyance: Sept. 29, 1953 Granted for: (Purposes not stated) The southwesterly 50 feet of the northeasterly 225 feet of Lot 1573, said 50 feet and said 225 feet being measured at right angles to the northeasterly line of Description: said lot, of Tract No. 6170, as per map recorded in Book 75, pages 10 and 11 of Maps, in the office of the County Recorder of said County. Accepted by State of California, Oct. 9, 1953 VII-LA-2-LA-1 (1627) N. side San Luis Ave.Bet. Ponce Ave. & Sale Ave Copied by Rodriguez, February 3, 1954; Cross Referenced by IWAMOTO 8-16-55 Recorded in Book 43190 Page 185, 0.R., Nov. 18, 1953; #2203 Grantor: Effie G. Purdy, a single woman Grantee: <u>State of California</u> (MM 195) (MM. 195) Natureof Conveyance: Grant Deed. Date of Conveyance: Sept. 22, 1953 Granted for: (Purposes not stated) Description: The southwesterly 100 feet of the northeasterly 200 feet of Lot 1597 of Tract No. 6170, as per map re-corded in Book 75, pages 10 and 11, of Maps, in the office of the County Recorder of said County. Accepted by State of California, Oct. 9, 1953 VII-LA-2-LA-1 (1588) S.side Del Valle St. Bet. Fallbrook Ave.&Ponce Copied by Rodriguez, February 3, 1954; Cross Referencedby Ave. IWAMOTO 8-16-55 Recorded in Book 43190 Page 169, 0.R., Nov. 18, 1953; #2211 Grantor: Charles Marks and Benita M. Marks, h/w Grantee: <u>State of California</u> Nature of Conveyance: Grant Deed F.M. 11552-2 Date of Conveyance: Sept. 24, 1953 (Purposes not stated) Granted for: That portion of Lot 1 of Tract No. 681, as per map recorded in Book 15, page 133, of Maps, in the office of the County Recorder of sad County, described as Description: follows: Beginning at the northeasterly corner of said Lot 1;

67

thence along the easterly line of Lot 1, S. 0°07'40" W., 500.08 feet to the True Point of Beginning; thence along the southerly and southeasterly lines of Tract No. 18116, as per map recorded in Book 453, pages 35 and 36, of Maps, records of said County, N. 89°52'20" W., 20.00 feet, S. 34°55'20" W., 212.19 feet and S. 7°50'09" W., 346.47 feet to the most southerly corner of Lot 93 of said Tract No. 18116; thence along the southwesterly prolongation of said south-easterly line, S. 7°50'09" W., 127.63 feet, more or less, to the northeasterly line of Firestone Boulevard as shown on said map of Tract No. 18116; thence along said northeasterly line, S. 57°08'05" E., 185.00 feet, more or less, to an angle point therein; thence along the northwesterly line of said Firestone Boulevard, N. 65° 57'44" E., 49.30 feet to the easterly line of said Lot 1; thence 57 44" E., 49.30 feet to the easterly line of said Lot 1; thence along said easterly line, N. 0°07 40" E., 721.31 feet, more or less, to the True Point of Beginning. Conditions not copied. Accepted by State of California, Oct. 16, 1953 VII-LA-174-B (1005) Shoemaker. & Firestone Copied by Rodriguez, February 3, 1954; Cross Referenced by KAHL 9-6-55 Recorded in Book 43190 Page 188, O.R., Nov. 18, 1953; #2212 Grantor: Louis Tarr, as his separate Property Grantee: <u>State of California</u> Nature of Conveyance: Grant Deed Nature of Conveyance: Grant Deed Date of Conveyance: Oct. 6, 1953 Granted for: (Purposes not stated) Description: Lot 20 of Tract No. 8347, as shown on map recorded in Book 95, pages 72 and 73, of Maps, in the office of the County Recorder of said County. Accepted by State of California, Oct. 22, 1953 VII-LA-165-LA-3 (4167) N.S. 63rd Place Copied by Bodriguez, February 3, 1954: Cross Referenced by Copied by Rodriguez, February 3, 1953; Cross Referenced by Garcia 4-30-54 Recorded in Book 43190 Page 95, O.R., Nov. 18, 1953; #2335 Grantor: Gladys L. North, a widow, and Novella Schell, a widow State of California Grantee: Nature of Conveyance: Quitclaim Deed Date of Conveyance: August 3, 1953 Granted for: (Purposes not stated) Description: Lot 17 of Tract No. 8032, as per map recorded in Book 119, pages 17 to 19 inclusive, of Mapd, in the office of the County Recorder of said County. Accepted by State of California, Sept. 14, 1953 VII-LA-165-LA-3 (4153-A Copied by Podriguez February 2, 1954; Cross Peferenced by Copied by Rodriguez, February 3, 1954; Cross Referenced by Garcia 430.54 Recorded in Book 43216 Page 5, O.R., November 20,1953; #3553 Grantor: Southern Pacific Railroad Company, a corp. Southern Pacific Company, a corp. State of California Grantee: F.M. 12029-3 Nature of Conveyance: Grant Deed Date of Conveyance: July 20,1953 That portion of the southwest 1/4 of the Southwest 1/4 of Section 12, Township 3 South, Range 12 West, Rancho Santa Gertrudes, County of Los Angeles, as said Rancho is shown on map recorded in Book, 1 Page 502 of Granted port Miscellaneous Records, described as follows: Beginning at the intersection of the northeasterly line of Firestone Blvd.

80.00 feet wide, as granted to the County of Los Angeles, by deed recorded in book 12882 Page 43 of Official Records with the South line of the North 15.00 feet of said portion of Section 12; thence along said South line S. 89°54'09" West 194.99 feet to a line paral-lel with and distant 106.00 feet southwesterly measured at right angles from said nor theasterly line; thence along said parallel line S. 57°10'01" E., 434.37 feet to the west line of the east 5 acres of that portion of the southwest 1/4 of the southwest 1/4 of said section lying northeasterly of the northeasterly line of the 100-foot right of way of the Southern Pacific Railroad; thence along said west line N. 0°08'01" W. 126.35 feet to said northeasterly line; thence along said northeasterly line, N.57°10'01" W. 201.96 feet to the point of beginning. SUBJECT: to the rights of the public in and to that portion of the above described parcel of land lying within the limits of said Firestone Blvd. CONDITIONS NOT COPIED. Excepting and reserving unto 1st parties, their successors and assigns an easement for the construction, maintenance, and operation of railroad track or tracks and necessary facilities appurtenant thereto upon over and across the following described parcel of land. All that certain portion of the southwest 1/4 of the southwest 1/4 of section 12, Township 3 South, Range 12 West, S.B.B.& M., County of Los Angeles, more particularly described as follows: Beginning at a point of intersection of the southwesterly prolongation of the center line of the Southern Pacific Railroad right of way (50 feet wide) as shown on map of Tract 16767 recorded in Book 393 page 15 of Maps, with the northeasterly line of Fire-stone Boulevard (80 feet wide) as shown on said Tract-map; thence S. 57°10'01" E. along said northeasterly line 12.57 feet to a point; thence S. 40°13'03" W. 106.89 feet to a point in a line that is par-allel with and distant southwesterly 106.0 feet, at right angles from aforesaid northeasterly line of Firestone Boulevard; thence N. 57°10'01" W. along said parallel line 38.55 feet to a point; thence N. 40°13'03" E. 106.89 feet to a point in aforesaid north-easterly line of Firestone Boulevard; thence S. 57°10'01" E. along said last line 25.98 feet to the point of beginning. Containing an area of 4086 square feet, more or less. SUBJECT TO: that an area of 4086 square feet, more or less. SUBJECT TO: that certain mortgage from Southern Pacific Railroad Company to the Chase National Bank of City of New York, Trustee dated July 1,1945 being OTHER CONDITIONS NOT known as the 1st mortgage no assumption. COPIED

Accepted by State of California, September 1,1953 Copied by Remey, February 4,1954; Cross referenced by KAHL 9-6-55

Recorded in Book 43216 Page 12, O.R., November 20,1953; #3554 Grantor: Mabel Irene Parker, a married woman, who acquired title

as Mabel I.Gardner, a widow Grantee: <u>State of California</u> Nature of Conveyance: Easement (FM. 12400-1)

Ť

Date of Conveyance: September 30,1953 Granted for: <u>Public Highway slopes and Drainage Structure</u> Description: The right of way and incidents thereto for public

highway slopes and drainage structure upon, over and across that certain real property, in the City of Torrance, County of Los Angeles, State of California, described as: The easterly 10 feet of the westerly 35 feet of the southerly 70 feet of the northerly 330 feet of Lot 17 of Tract No.3458, as per map recorded in Book 37, page 95, of Maps, in the office of the County Recorder of said County. CONDITIONS NOT COPIED Accepted by State of California, October 22nd,1953

VII-LA-164-Tor (250) E/side Hawthorne Ave. fatx Sta. 162+40 to Sta. Copied by Remey, Feb. 4, 1954; Cross referenced by-163+00 (Approx) WAMOTO 7-28-55

**E-133** 

Recorded in Book 43216 Page 15, O.R., November 20,1953; #3556 Grantoretroseand Pottle and tells S. Petrie, h/w State of California Grantee: Nature of Conveyance: Grant Deed M.M. 171 Date of Conveyance: October 6,1953 Granted for: (Purpose not stated) Lot 208 of Walnut Park, as shown on map recorded in Book 8, Page 80 of Maps, in the office of the County Description: Recorder of said County. Accepted by State of California, October 27,1953 VII-LA-165-LA-3 (3478) S.S. of 47th St., E. of Figueroa Street Copied by Remey, February 4,1954; Cross referenced by EHNES 6-10-55 Recorded in Book 43216 Page 17, O.R., November 20,1953; #3557 Lydia Swelbinder, a singlememan Grantor: State of California Grantee: Nature of Conveyance: Grant Deed Date of Conveyance: October 9,1953 (Purpose not stated) Granted for: Lot 203 of Winton & McLeod's Figueroa Street Tract No. 5 Description: as shown on map recorded in Book 9, Page 68 of Maps, in the office of the County Recorder of said County. Accepted by State of California, October 27,1953 VII-LA-165-LA-3 (4274) N.S.67th Street E.of Figueroa Street Copied by Remey, February 4,1954; Cross referenced by Garcia 4-30-54 Recorded in Book 43216 Page 19, O.R., November 20,1953; #3558 Margaret McCalden, a widow State of California Grantor: Grantee: Nature of Conveyance: Grant Deed Date of Conveyance: October 7,1953 Granted for: (Purpose not stated) Lot 13 of Gus Hillmann's Moneta Ave. Tract, as shown on map recorded in Book 8, Page 9 of Maps, in the office of the County Recorder of said County. Description: Accepted by State of California, October 22,1953 VII\_LA\_165\_LA\_3 (3507) S.S. of 47th Place E. of Figueroa Street Copied by Remey, February 4,1954; Cross referenced by Garcia 4-30-54 Recorded in Book 43216 Page 36, O.R., November 20,1953; #3560 Isola H.Johnson, as administratrix of the estate of Asa Frank Holland, aka Asa F.Holland, aka A.F.Holland, Deceased Grantor: State of California Grantee: Nature of Conveyance: Grant Deed Date of Conveyance: October 6,1953 (Purpose not stated) Granted for: Lot 199 of Walnut Park as shown on map recorded in Book 8, Page 80 of Maps, in the office of the County Recorder of said County. CONDITIONS NOT COPIED Description: Recorder of said County. Accepted by State of California, October 22,1953 VII\_LA\_165\_LA\_3 (3469) N.S. of 47th St., E. of Figueroa Copied by Remey, February 4,1954; Cross referenced by Garcia 4= 30-54

Recorded in Book 43216 Page 23, DR., November 20,1953p #3561 Willie Hall and Eudora Lee Hall, h/w Grantor: State of California Grantee: Nature of Canveyance: Grant Deed September 24,1953 Date of Conveyance: Granted for: (Purpose not stated) Lot 172 of Winton & McLeod's Figueroa Street Tract Description: No.5 as shown on map recorded in Book 9, Page 68, of Maps, in the office of the County Recorder of said County. Accepted by State of California, October 9,1953 VII-LA-165-LA-3 (4271) S.S.66th Street E.of Figueroa Street Copied by Remey, February 4,1954; Cross referenced by Garcia 5-3-54 Recorded in Book 43216 Page 25, O.R., November 20,1953; #3562 Grantor: George A.Hackett and Patty Hackett, h/m and Shelah Shutan, a single woman Grantee: State of California Nature of Conveyance: Grant Deed F.M. 11279 Date of Conveyance: August 6,1953 Granted for: (Purpose not stated) Lot 20 of Tract No.4602, as shown on map recorded in Description: Book 51, page 40 of Maps, in the office of the County Recorder of said County. EXCEPT the east 60 feet thereof.CONDITIONS NOT COPIED Accepted by State of California, September 28,1953 VII-LA-165- LA-1 (7027) S.S. of "M" St., E. of Figueroa Copied by Remey, February 4,1954; Cross referenced by / KAHL 9-6-55 Recorded in Book 43216 Page 28, O.R., November 20,1953; #3563 James F. Jones and Essie Jones, h/w Grantor: State of California Grantee: Nature of Conveyance: Grant Deed (FM. 11786-1) Date of Conveyance: October 1,1953 (Purpose not stated) Granted for: That portion of Lot 29, El Monte Walnut Place, as Description: per map recorded in Book 6, page 104, of Maps, of said County, described as follows: Beginning at a point County, described as follows: Beginning at a point in the southwesterly line of said lot, distant there-on N.48°27'30" W., 129 feet from the most southerly corner of said lot; thence along said southwesterly line, N. 48° 27'30" W., 70 feet; thence parallel with the southeasterly line of said lot, N.41°32'55" E., 50.44 feetwax more or less, to the northerly line of the property described in the deed to W.E.Hanson, recorded on May 27, 1949 in Book 30189, page 131, of Official Records, of said Countyax being a line that is parallel with the southerly line of Garvey Boulevard as described in deed recorded southerly line of Garvey Boulevard as described in deed recorded in Book 11646, page 134, of said Official Records; thence along said parallel line, N.81°06'10" E., 109.91 feet, more or less, to a line that is parallel with the southeasterly line of said lot, and that passes through the point of beginning; thence along said parallel line, S.41°32'55" W., 135.17 feet, more or less, to the point of beginning. Accepted by State of California, October 27, 1953 VII-LA-26-B (498) S.of Garvey, E.of Francisquito Copied by Remey, February 4,1954; Cross referenced by IWAMOTO 8-10-55

71

72 4 Recorded in Book 43216 Page 34, O.R., November 20,1953; #3565 Edward R. Marquez and Charlotte A. Marquez, h/w Grantor: State of California Grantee: (FM.11786-1) Nature of Conveyance: Grant Deed Date of Conveyance: September 23,1953 Granted for: (Purpose not stated) Lot 10 of Tract No. 11465, as shown on map recorded in Book 285, pages 36 and 37 of Maps, in the office of the County Recorder of said County. CONDITIONS NOT COPIED Description: Accepted by State of California, October 9,1953 VII-LA-26-B ( 724) On Puente Copied by Remey, February 4,1954; Cross referenced by IWAMOTO 8-12-55 Recorded in Book 43216 Page 30, O.R., November 20,1953; #3566 Grantor: Lawrence H. Tolin and Ruby J. Tolin, h/w Grantee: <u>State of California</u> (MM. 195) (MM. 195) Nature of Conveyance: Grant Deed Date of Conveyance: September 25,1953 Granted for: (Purpose not stated) Description: The southwasterly 50 feet of the northeasterly 200 feet measured at right angles to the northeasterly line of Lot 1600 of Tract No. 6170 as per map recorded in Book 75, pages 6 to 11 inclusive, of Maps, In the office of the County Recorder of said County. CONDITIONS NOT COPIED Accepted by State of California, October 7,1953 VII-LA-2- LA-1 (1602) N. Side San Luis Ave. Bet. Fallbrook Ave & Ponce Ave. Copied by Remey, February 5,1954; Cross referenced by IWAMOTO 8-16-55 Recorded in Book 43216 Page 32, O.R., November 20,1953; #3567 Everett E.Parks and Sarah C.Parks, h/w Grantor: State of California Grantee: (MM.195) Nature of Conveyance: Grant Deed Date of Conveyance: September 29,1953 Granted for: (Purpose not stated) The northeasterly 100 feet of Lot 1568 of Tract No.6170, Description: as per map recorded in Book 75, pages 6 to 11 inclusive, of Maps, in the office of the County Recorder of said County. Accepted by State of California, October 16,1953 VII\_LA\_2\_ LA\_1 (1646) S'ly side Del Valle St. Bet. Sale Ave. & Shoup Ave. Copied by Remey, February 5,1954; Cross referenced by . IWAMOTO 8-16-55 Recorded in Book 43216 Page 42, O.R., November 20,1953; #3568 Leonard Berlin and Edith Berlin, h/w Ben Ettin and Edith Grantor: I. Ettin, h/w and Ben Greenblatt, who acquired title as and Blen Homes, Ben Greenblat and Doris Greenblatt, h/w a partnership (MM. 195) State of California Grantee: Nature of Conveyance: Grant Deed Date of Conveyance: September 30,1953 Granted for: (Purpose not stated) PARCEL 1: The easterly 50 feet of Lot 40, of Tract Description: No. 7222, as per map recorded in Book 85, pages 72 to 74 of Maps, in the office of the County Recorder of said County. The easterly 100 feet of Lot 52 of Tract PARCEL 2:

No.7222, as per map recorded in Book 85, pages 72 to 74 inclusive, of Maps, in the office of the County Recorder of said County. Accepted by State of California, October 19,1953 VII\_LA\_2\_LA\_1 (1575) W.side Fallbrook Ave.Bet.Del Valle St.& SanLuis 1 Copied by Remey, February 5,1954; Cross referenced by Ave. IWAMOTO 8-16-55 Recorded in Book 43225 Page 219, O.R., November 23,1953; #3650 Granter: Helen M. Holther, an unmarried woman State of California Grantee: Nature of Conveyance: Grant Deed Date of Conveyance; October 19,1953 Granted for: Frewer Purposes and adjacent frontage road Description: Lot 268 of Winton & McLeod's Figueroa Street Tract No. 5, as shown on map recorded in Book 9, page 68, of Maps, in the office of the County Recorder of said County. This conveyance is made for the purposes of a freeway and adjacent frontage road. CONDITIONS NOT COPIED. Accepted by State of California, October 27,1953 VII-LA-165-LA-3 (4303) N.S.68th Street E.of Figueroa Street Copied by Remey, February 5,1954; Cross referenced by Garcia 5-3-54 Recorded in Book 43226 Page 340, O.R., November 23,1953; #3651 Lula B. Johnson, a widow Grantor: State of California Grantee: Nature of Conveyance: Grant Deed Date of Conveyance: September 14,1953 Granted for: (Purpose not stated) Lot 19 of Lennox Figueroa Street Tract, as shown on Description: map recorded in Book 7, P age 88 of Maps, in the office of the County Recorder of said County. Accepted by State of Salifornia, September 28,1953 VII-LA-165-LA-3 (3517) N.S. of 48th St., E. of Figueroa Copied by Remey, February 5,1954; Cross referenced by Garcia 5-3-54 Recorded in Book 43226 Page 354, O.R., November 23, 1953; #3652 C.D.Rabb and Arlena Rabb, h/w State of California Grantor: Grantee: Nature of Conveyance: Grant Deed Date of Conveyance: September 24,1953 Granted for: (Purpose not stated) Lot 176 of Winton & McLeod's Figueroa Street Tract No. Description: 5 as shown on map recorded in Book 9, Page 68, of Maps, in the office of the County Recorder of said County. Accepted by State of California, October 9,1953 VII\_LA\_165\_LA\_3 (4267) S.S. 66th Street E.of Figueroa Street Copied by Remey, February 5,1954; Cross referenced by Gancia 5-3-54 Recorded in Book 43226 Page 356, O.R., November 23,1953; #3653 Union Oil Company of California Grantor: State of California Grantee: F.M. 12410 Nature of Conveyance: Quitclaim Deed August 31,1953 Date of Conveyance: Granted for: Public Highway Description: All right, title and interest in and to all that real

property in the City of Santa Monica, County of Los Angeles, State of California, described as: That portion of Lot 250 of Towner Terrace as per map recorded in Book 8, page 25 of Maps of said County, described as follows: Beginning at the most southerly County, described as follows: Beginning at the most southerly corner of said let; thence along the southwesterly line of said let N. 44°45'50" W., 220,09 feet to the most southerly corner of that parcel of land conveyed to the State of California by deed recorded March 1, 1946 in Book 22862, page 206, of Official Records of said County; thence along the easterly line of said parcel of land, N. 15°27'53" E., 12.05 feet; thence along the southeasterly line of said parcel from a tangent having a bearing of N.49°36'53" E., along a curve concave southeasterly having a radius of 1340 feet, through an angle of 0°37'12", an are distance of 14.50 feet; thence S.1°52'25" W., 20.50 feet to a line parallel with and distant 10 feet northeasterly, measured at right angles, from said southwesterly feet northeasterly, measured at right angles, from said southwesterly line of said lot; thence along said parallel line, S. 44°45'50" E., 210.81 feet to a point in the Southeasterly line of said lot; thence along the southeasterly line of said lot, S. 45°15'55" W., 10 feet to the point of beginning. EXCEPTING THEREFROM the Southeasterly 150 feet of above described land. It is understood that the present intention of the State of California is to construct and maintain a public highway on the lands hereinabove described. CONDITIONS NOT COPIED. Accepted by State of California, October 22m 1953 VII-LA-60-SMca (100-A) Copied by Remey, February 5, 5954; Cross referenced by KAHL 9-6-55 Recorded in Book 43226 Page 359, O.R., November 23,1953; #3654 Grantor: Mark F. Mariger and Louise Mariger, aka Louise M. Mariger, h/w Grantee: <u>State of California</u> Nature of Conveyance: Grant Deed Date of Conveyance: September 28,1953 Granted for: (Purpose not stated) (MM. 155) Granted for: (Purpose not stated) Description: The northerly 50.00 feet of the westerly 130.00 feet of the southerly 100.00 feet of the northerly 200.00 feet of Lot 3 of Tract No. 10776, as shown on map recorded in Book 185, Pages 47 and 48 of Maps, in the office of the County Recorder of said County. Accepted by State of California, October 16,1953 VII-LA\_26-ElMte (1468) On Utah Copied by Remey, February 5,1954; Cross referenced by NMAMOTO 8-3-55 IWAMOTO 8-3-55. Recorded in Book 43226 Page 200, O.R., November 23,1953; #3655 Grantor: Fannie Marie Mann, as her separate property Grantee: <u>State of California</u> Nature of Conveyance: Grant Deed M.M.155 Date of Conveyance: September 24,1953 Granted for: (Purpose not stated) Description: Lot 25 of Tract No. 6246, as shown on map recorded in Book 66, page 76, of Maps, in the office of the County Recorder of said County. Accepted by State of California, October 16, 1953 VII-LA-26-EMte (1451) On California Copied by Remey, February 5,1954; Cross referenced by KAHL 9-6-55

Recorded in Book 43226 Page 363, O.R., November 23, 1953; #3656 Master Craft Fence Company, a partnership, Edward N. Cover, Grantor: Emerson T. Perkins and Howard F. Hawkins, partners

Grantee: State of California Nature of Conveyance: Grant Deed Date of Conveyance: September 18,1953 (FM. 11786-1) Granted for: (Purpose not stated)

Description: The northeasterly 100 feet of the southwesterly 700 feet of the northwesterly 219.46 feet of Lot 23 of El Monte Walnut Place, as per map recorded in Book 6, page 104 of Maps, in the office of the County Recorder of said County. EXCEPTING that portion of said land lying Northeasterly of a line that is parallel with the southwesterly line of said northeasterly 100 feet and distant northeasterly 75 feet of said northeasterly 100 feet and distant northeasterly 75 feet, measured along the northerly line of Garvey Avenue, 100 feet wide, as described in deed recorded in Book 11479, page 324 of Official Records of said County, from said southwesterly line. Said landixx is a part of Parcel 5 as shown on Licensed Surveyor's Map filed in Book 21, page 48 of Record of Surveys, in the office of said County

Recorder. Accepted by State of California, October 19,1953 VII-LA-26-B (693) W. of Francisquito

Copied by Remey, February 5,1954; Cross referenced by IWAMOTO 8-10-55

Recorded in Book 43226 Page 361, O.R., November 23, 1953; #3658 Grantor: John J.Rector and Dorothy Rector, h/w State of California Grantee: Nature of Conveyance: Grant Deed (MM. 195) Date of Conveyance: September 14,1953

Granted for: (Purpose not stated) Description: Let 1577 in Tract No. 6170, as per map recorded in Book 75, pages 6 to 11 inclusive, of Maps, in the office of the County Recorder of said County. Accepted by State of California, October 7,1953

VII-LA-2-LA-1 ( 1664) N. side San Luis Ave. and Shoup Ave. Copied by Remey, February 5,1954; Cross referenced by IWAMOTO 8-16-55

Recorded in Book 43236 Page 191, O.R., November 24,1953; #3432 Granter: Harry Dunn, Sr. and Alice Ezzie Dunn, h/w Grantee: <u>State of Californaa</u> Nature of Conveyance: Grant Deed (MM. 166) Date of Conveyance: October 6,1953 Granted for: (Purpose not stated)

Description: Lot 16 in Block 3 of Tract No.11858, as shown on map recorded in Book 220, Pages 43 and 44 of Maps, in the office of the County Recorder of said County. Accepted by State of California, October 19,1953 VII-LA-167-A (1472) S. Side Summerdale

Copied by Remey, February 5,1954; Cross referenced by IWAMOTO 8-18-55

Recorded in Book 43236 Page 196, O.R., November 24,1953; #3433 Maudie Silva Brown, aka Maudie Brown, a married woman, Grantor: formerly Maudie Silva, a widow State of California Grantee:

Nature of Conveyance: M. M. 171 Grant Deed Date of Conveyance: October 2,1953 Granted for: (Purpose not stated)

Description: Lot 42 of Lennox Figueroa Street Tract, as shown on map recorded in Book 6, page 140 of Maps, in the office

of the County Recorder of said County. Accepted by State of California, October 27,1953 VII-LA-165-LA-3 (3525) S.S. of 48th St., E. of Figueroa Copied by Remey, February 5,1954; Cross referenced by Garcia 5-3-54 Recorded in Book 43236 Page 230, O.R., November 24,1953; #3434 Grantor: Blanch G.Duncan, aka Mrs.Blanch G.Duncan, a widow State of California Grantee: Nature of Conveyance: Grant Deed Date of Conveyance: October 7,1953 Granted for: (Purpose not stated) The west 40 feet of Lot 59 of Ware Moneta Avenue and Description: Figueroa Street Tract, as shown on map recorded in Book 13, Page 135 of Maps, in the office of the County Recorder of said County. Accepted by State of California, October 22,1953 VII-LA-165-LA-3 (3548) S.S.49th St., E. of Figueroa Copied by Remey, February 5,1954; Cross referenced by Garcia 5-3-54 Recorded in Book 43236 Page 236, O.R., November 24,1953; #3435 Grantor: Renato Colombano and Isabel A.Colombano, h/w as joint tenants Grantee: <u>State of California</u> Nature of Conveyance: Grant Deed Date of Conveyance: October 14,1953 (Purpose not stated) The east 40 feet of Lot 62 of Ware Moneta Avenue and Figueroa Street Tract, as shown on map recorded in Book 13, page 135 of Maps, in the office of the County Recorder of said County. Granted for: Description: Accepted by State of California, October 27,1953 VII-LA-165-LA-3 (3552) S.S.49th St., E.of Figueroa Copied by Remey, February 5,1954; Cross referenced by Garcia 5-3-54 Recorded in Book 43236 Page 247, O.R., November 24,1953; #3436 Grantor: Eloisa Alcala, a widow, Esther Guzman, Hortence A.Osuna, and Esperanza Robles, all married women, mother and daughters Grantee: State of California Nature of Conveyance: Grant Deed Date of Conveyance: October 13,1953 (Purpose not stated) Lot 39 of Ware Moneta Avenue and Figueroa Street Granted for: Description: Tract as shown on map recorded in Book 7, Page 81 of Maps, in the office of the County Recorder of County. Accepted by State of California, October 27, 1953 VII-LA-165-LA-3 (3573) S.S.50th St., E.of Figueroa Copied by Remew, February 5,1954; Cross referenced by Garcia 5-3-54 Recorded in Book 43236 Page 266, O.R., November 24,1953; #3437 Bertha E.Biegel, a widow Grantor: State of California Grantee: (MM. 188) Nature of Canveyance: Easement September 22,1953 Date of Conveyance: Granted for: Public Highway Slopes Description: An easement for public highway slopes upon, over and across that certain real property in the City of **E-1-33** 

Los Angeles, County of Los Angeles, State of California, described as follows: That portion of Lot 8 of Saginaw Heights, as per map recorded in Book 13, page 89 of Maps of said County, lying North-westerly of the following described line: Beginning at a point in the southwesterly line of said lot, distant Southeasterly thereon 6.25 feet from the most westerly corner of said lot; thence North-easterly 124.48 feet to a point in the northeasterly line of said lot, distant Southeasterly thereon 17.00 feet from the most northerly corner of said lot. Accepted by State of California, October 19,1953 . VII-LA-161-LA ( 897) I Copied by Remey, February 5,1954; Cross referenced by IWAMOTO 7-25-55 Recorded in Book 43236 Page 273, O.R., November 24,1953; #3438 Grantor: Frithiof A.Carlson and Edith O.Carlson, h/w Grantee: <u>State of California</u> Nature of Conveyance: Grant Deed (MM.195) Date of Conveyance: September 22,1953 Granted for: (Purpose not stated) Description: The southwesterly 50 feet of the northeasterly 130 feet of Lot 3, Tract No.8460, as per map recorded in Book 122, pages 47 to 49 inclusive, of Maps, in the office of the County Recorder of said County. Accepted by State of California; Octaber 9,1953 VII-LA-2-LA-1 (1579) S. side Del Valle St. E. of Fallbrook Ave. Copied by Remey, February 5,1954; Cross referenced by IWAMOTO 8-16-55 Recorded in Book 43236 Page 276, O.R., November 24,1953; #3439 Jerome G.Barnes and Sybil V.Barnes, h/w as joint tenants Grantor: Grantee: State of California Nature of Conveyance: (MM. 195) Grant Deed Date of Conveyance: September 29,1953 Granted for: (Purpose not stated) Description: The easterly 50 feet of Lot 1597 of Tract No.6170, as per map recorded in Book 75, pages 10 and 11, of Maps, in the office of the County Recorder of said County. Accepted by State of California, October 16,1953 VII\_LA\_2\_LA\_1 (1590) S.side Del Valle St.Bet.Fallbrook Ave.& Ponce Copied by Remey, February 5,1954; Cross referenced by Ave. IWAMOTO 8-16-55 Recorded in Book 43262 Page 361, O.R., November 27,1953; #3926 Grantor: Cecil J.Shaver and Marjorie R.Shaver; h/w Grantee: State of California. C.S.B-1649-6 Nature of Conveyance: Easement- Granted for: Public Highway October 15,1953 Date of Conveyance: The right of way and incidents thereto for a public Description: highway upon, over and across that certain real property, in the County of Los Angeles, State of California, described as: That portion of Lot 19 of Bixby's Subdivision of a part of the Rancho Los Cerritos, as shown on map recorded in Book 2, page 234 of Miscellaneous Records, in the office of the Recorder of said County, described as follows: Beginning at the intersection of the north-easterly line of Century Boulevard, 60,00 feet wide, and the westerly line of Lakewood Boulevard, 100.00 feet wide, as shown on Map B-1146 on file in the office of the County Surveyor of said E-133

County, said point being also the most Southerly corner of that county, seid point being also the most Southerly corner of that certain real property conveyed to Cecil J.Shaver and Marjorie R.Shaver, husband and wife, by deed recorded in Book 38514, page 88 of Official Records, in said office; thence along said westerly line, N.1°07'49" W., 34.99 feet to the point of tangency thereof with a curve, concave Northwesterly, having a radius of 20.00 feet; thence Southwesterly along said curve through an angle of 120°29'54", an arc distance of 21.03 feet to the point of tangency thereof with said northeasterly line of Century Boulevard; thence along said northeasterly line S. 60°37'55" E., 34.99 feet to the point of beginning. The grantor understands that the present intention of the grantee is to construct and maintain a public highway on the lands hereby conveyed in fee. and maintain a public highway on the lands hereby conveyed in fee. CONDITIONS NOT COPIED Accepted by State of California, October 27,1953 VII-LA-168-A (197) Century & Lakewood Copied by Remey, February 8,1954; Cross referenced by KAHL 9-12-55 Recorded in Book 43262 Page 364, O.R., November 27,1953; #3927 Mary E. Kent, a widow Grantor: Grantee: <u>State of California</u> Nature of Conveyance: Grant Deed Date of Conveyance: October 7,1953 (Purpose not stated) Granted for: Description: Lot 37 of Ware Moneta Avenue and Figueroa Street Tract, as shown on map recorded in Book 7, Page-81 of Maps, in the office of the County Recorder of said County. Accepted by **Sauntyrafit** State of Calif. October 27,1953 VII-LA-165-LA-3 (3575) S.S. 50th St., E. of Figueroa Copied by Remey, February 8,1954; Cross referenced by Garcia 5-3-54 Recorded in Book 43262 Page 369, O.R., November 27,1953; #3929 Elsie A.Dunford, a widow Grantor: Grantee: <u>State of California</u> Nature of Conveyance: Grant Deed Date of Conveyance: September 21,1953 Granted for: (Purpose not stated) Lot 121 of Walnut Park, as shown on map recorded in Book 8, Page 80 of Maps, in the office of the County Recorder of said County. Description: Accepted by State of California, October 22,1953 VII\_LA\_165\_LA\_3 (3404) S.S. Vernon Ave., E.of Figueroa Copied by Remey, February 8,1954; Cross referenced by Recorded in Book 43262 Page 377, O.R., November 27,1953; #3930 Grantor: Noah D.Kang and Cora Kang, h/w as joint tenants State of California Grantee: Nature of Conveyance: Grant Deed Date of Conveyance: August 6,1953 Granted for: (Purpose not stated) Description: Lot 198 of Walnut Park as shown on map recorded in Description: Book 8, Page 80 of Maps, in the office of the County Recorder of said County. Accepted by State of California, August 27,1953 VII-LA-165-LA-3 (3470) N.S. of 47th St., E. of Figueroa Gopied by Remey, February 8,1954; Cross referenced by Garcia 5-3-54

Recorded in Book 43262 Page 392, O.R., November 27,1953; #3931 Grantor: Alice Jacobs, a married woman, who asquired title as Alice Bauer, and Theodore B. Jacobs, her husband State of California Grantee: (MM. 188) Nature of Conveyance: Grant Deed Nature of Conveyance: Grant Deca Date of Conveyance: September 17,1953 Granted for: (Purpose not stated) Description: Lots 6 and 7 of Saginaw Heights Tract, as per map recorded in Book 13, page 89, of Maps of said County. EXCEPT the northeast 100 feet thereof, measured along the northwest line of said Lot 7. Accepted by State of California, October 16,1953 VII-LA-161-LA- (912) Copied by Remey, February 8,1954; Cross referenced by IWAMOTO 7-25-55 Recorded in Book 43262 Page 401, O.R., November 27,1953; #3933 Grantor: Clarence Abney and Arlene R. Abney, h/w State of California Grantee: Nature of Conveyance: Grant Deed (MM.155)Date of Conveyance: September 17,1953 (Purpose not stated) The westerly 74.83 feet of Lots 22 and 23 of Tract No. Granted for: Description: 6246, as shown on map recorded in Book 66, page 76, of Maps, in the office of the County Recorder of said County. EXCEPTING from said Lot 22 that portion thereof lying within the lines of Brockway Street, as described in the decree of condemnation had in Case No.256040 Superior Court, in and for the County of Los Angeles, a certified copy of said decree being recorded in Book 9749, page 22, of said Official Records in the office of said County Recorder. Accepted by State of California, September 28,1953 VII\_LA\_26\_EMte (1464) Copied by Remey, February 8,1954; Cross referenced by IWAMOTO 8-15-55 Redorded in Book 43262 Page 412, O.R., November 27,1953; #3934 Carmen I.Anderson, a single woman Granter: Grantee: <u>State of California</u> Nature of Conveyance: Grant Deed (MM. 155) Date of Conveyance: October 21,1953 (Purpose not stated) Granted for: Lot 10 of Tract No.10715 as shown on map recorded in Bock 169, Pages 13 and 14, of Maps, in the office of Description: the County Recorder of said County. Accepted by State of California, November 6,1953 VII\_LA\_26\_EMte (1402) On Washington Copied by Remey, February 8,1954; Cross referenced by WAMOTO 8-15-55 Recorded in Book 43262 Page 417, O.R., November 27,1953; #3935 Raymon E. Hon and Ovella M. Hon, h/w Grantor: Grantee: State of California Nature of Conveyance: Grant Deed Date of Conveyance: October 1,1953 M.M. 196 (Purpose not stated) Lot 6 of Tract No.4785 as shown on map recorded in Granted for: Description: Book 55, Page 6 of Maps, in the office of the County Recorder of said County. Accepted by State of California, October 19,1953 VII\_LA\_26\_E (1501) On Meeker Copied by Remey, February 8,1954; Cross referenced by KAHL 9-6-55 E-133

00		
Gran Gran Date Gran Desc Acce VII	<pre>orded in Book 43265 page 325, O.R., November 30, 1953; #25<sup>o</sup>6 ntor: Adolph Morin and Olga Morin, h/w ntee: State of California ure of Conveyance: Grant Deed e of Conveyance: September 15, 1953 nted for: (Purpose Not Stated) eription: Lot 263 of Winton &amp; McLeod's Figueroa Street Tract No. 5 as shown on map recorded in Book 9, page 6<sup>o</sup> of Maps in the office of the County Recorder of said County. epted by State of California, September 2<sup>o</sup>, 1953 LA 165-LA-3 (429<sup>o</sup>) N.S.6<sup>o</sup>th St. E. of Figueroa Street led by Rose, February 9, 1954; Cross Referenced by Gorcia 5-3-54</pre>	
Gran	orded in Book 43265 page 336, O.R., November 30, 1953; #25 <sup>80</sup> ntor: Anna V. Ness, a married woman, who acquired title as Anna V. McMillan, dealing with my separate property ntee: <u>State of California</u>	
Natu Date Gran	re of Conveyance: Grant Deed of Conveyance: October 15, 1953 nted for: (purpose not stated) cription: Lot 234 of Winton & McLeod's Figueroa Street Tract No.	$\bigvee$
VII	5 as shown on map recorded in Book 9, page 6° of Maps in the office of the County Recorder of said County. epted by State of California, October 27, 1953 LA 165-LA <sup>2</sup> 3 (4292) S.S. 67th Street E. of Figueroa Street ed by Rose, February 9, 1954; Cross Referenced by Garcia 5-3-54	
Gran Gran Natu	orded in Book 43265 page 321, O.R., November 30, 1953; #25 <sup>8</sup> 9 itor: Fred H. Koopmann and Clara L. Koopmann, h/w itee: <u>State of California</u> ire of Conveyance: Easement of Conveyance: October 5, 1953	
Gran Desc Misc Coun line righ with at r (1) then dist (1) (3) ther (4) para	<pre>ited for: Public Highway Slope Purposes ription: An easement for Public highway slope purposes, upon over and across that certain real property in the City of Torrance, described as follows: That portion of the southwest quarter of Lot 2° of the Meadow Park Tract, as per map recorded in Book 15 page 60 of eellaneous Records in the office of the County Recorder of said ity, described as follows: Beginning at the intersection of a parallel with and distant southerly 12.00 feet measured at a line parallel with and distant easterly 25.00 feet measured ight angles, from the westerly line of said lot; thence - Southerly along said last mentioned parallel line 14°.°9 feet; ice (2) Easterly at right angles to a line parallel with and cant easterly 10.00 feet, measured at right angles from course above; thence Northerly along said parallel line to a point distant southerly eon 39.04 feet from the intersection thereof with said first cloned parallel line; thence Easterly in a direct line to a point on said first mentioned lilel line distant easterly thereon 9°.95 feet from the point of nning; thence</pre>	

.

(5) Westerly along said first mentioned parallel line  $9^{\circ}.^{\circ}5$  feet to the point of beginning. Conditions Not Copied Accepted by State of California, October 22, 1953 VII IA 164-Tor. (235) SE corner Hawthorne Ave. & Lomita Blvd. Copied by Rose, February 9, 1954; Cross Referenced by OGAWA 9-17-54 Recorded in Book 43265 page 445, O.R., November 30, 1953; #2590 Grantor: Julius Jakober and Maria Jakober, h/w as j/t State of California Grantee: Nature of Conveyance: Grant Deed (MM. 188) Date of Conveyance: October 15, 1953 (purpose not stated) <u>PARCEL 1</u>: Lot 5 of Granted for: PARCEL 1: Lot 5 of Saginaw Heights, as per map re-corded in Book 13 page 09 of Maps of said County. Description: <u>PARCEL 2:</u> That portion of Lot 6 of Saginaw Heights, as per map recorded in Book 13, page 9 of Maps of said County, described as the southeast 25 feet of the southwest 9.64 feet of the northeast 100 feet of said Lot 6. Accepted by State of California, October 27, 1953 Should be measured vir LA 161-LA (910) Copied by Rose. February 9 1954. Cross Peferenced by Copied by Rose, February 9, 1954; Cross Referenced by IWAMOTO 7-25-55 Recorded in Book 43265 page 437, O.R., November 30, 1953; #2591 Grantor: H. J. Provencher and Gertrude G. Provencher, h/w and C. F. Edwards, a widower State of California Grantee: Nature of Conveyance: Grant Deed M.M. 236 Date of Conveyance: August 31, 1953 Granted for: (purpose not stated) The north 292 feet of the south 442 feet of Lot 3 Description: of Tract No. 130 as shown on map recorded in Book 14 page 40 of Maps in the office of the County Recorder of said County. Accepted by State of California, September 2°, 1953 VII LA 159 LA (366) N. of Oxnard Copied by Rose, February 9, 1954; Cross Referenced by KAHL 9-7-55 Recorded in Book 43265 page 319, O.R., November 30, 1953; #2592 Grantor: Gertrude Buhr who acquired title as Gertrude Guthaus Grantee: <u>State of California</u> Grantee: <u>State of Carttonne</u> Nature of Conveyance: Grant Deed Date of Conveyance: October 2, 1953 Granted for: (purpose not stated) (MM. 155) Lots 22 and 23 of Tract No. 6246 as shown on map re-corded in Book 66 page 76 of Maps in the office of the Description: County Recorder of said County. EXCEPTING the westerly 74.03 feet thereof. AISO EXCEPTING that portion of said Lot 22 lying within the lines of Brockway Street as described in the Decree of Condemnation had in Superior Court Case No. 256040 in and for said County of Los Angeles a certified copy of said decree being recorded in Book 9749 page 22 of Official Records of said County. Accepted by State of California, October 22, 1952 VII LA 26-EMte (1465) At Utah Copied by Rose, February 9, 1954; Cross Referenced by IWAMOTO 8-15-55

ŏl

82 Recorded in Book 43265 page 317, O.R., November 30, 1953; #2593 Grantor: William V. Smither and Eda S. Smither, his wife Grantee: <u>State of California</u> (MM 195) Nature of Conveyance: Grant Deed (MM. 195) Date of Conveyance: October 16, 1953 Granted for: (purpose not stated) PARCEL 1: The southwesterly 50 feet of the northeast 200 feet of Lot 1571 of Tract No. 6170 as per map recorded in Book 75 page 10 of Maps in the office of the County Recorder of said County. Description: PARCEL 2: The southwest 50 feet of the northeast 250 feet of Lot 1571 of Tract No. 6170 as per map recorded in Book 75 page 10 of Maps in the office of the County Recorder of said County. Accepted by State of California, October 30, 1953 VII LA 2-LA-1 (1611) S.side Del Vallet St. near Ponce Ave. Copied by Rose, February 9, 1954; Cross Referenced by IWAMOTO 8-16-55 Recorded in Book 43265 page 312, O.R., November 30, 1953; #2595 Grantor: Burdette Creswell, a widow Grantee: <u>State of California</u> Nature of Conveyance: Grant Deed (MM. 195) Date of Conveyance: September 2, 1953 Granted for: (purpose not stated) Description: PARCEL 1: The northeasterly 50 feet of the Lot 1601 of Tract No. 6170 as per map recorded in Book 75 pages 6 to 11 inclusive of Maps in the office of the County Recorder of said County. PARCEL 2: The southwesterly 50 feet of the north-easterly 100 feet of Lot 1601, in Tract No. 6170 as per map recorded in Book 75 pages 6 to 11 inclusive of Maps in the office of the County Recorder of said County. Accepted by State of California, September 29, 1953 VII LA 2-LA-1 (1605) N.W.cor.Ponne Ave. at San Luis Avenue Copied by Rose, February 9, 1954; Cross Referenced by IWAMOTO 8-16-55 Recorded in Book 43265 page 315, O.R., November 30, 1953; #2600 Grantor: Anton Kaufman and Marie Kaufman, h/w as j/t State of California Grantee: Nature of Conveyance: •: Grant Deed October 1, 1953 M.M. 163 Date of Conveyance: (purpose not stated) <u>PARCEL 1</u>: The westerly 165 feet, measured along the northerly line of Lot 33° of Tract No. 1°0 as per Branted for: Description: map recorded in Book 13, page 19° of Maps in the office of the County Recorder of said County. PARCEL 2: The westerly 165 feet, measured along the northerly line of Lot 33° of that portion of the southerly 10 feet of Lot "D" of said Tract No. 180, which lies between the northerly prolongation of the westerly line of Lot 33° of said tract, and a line perpendicular to the northerly line of said last mentioned lot and passing through a point in said northerly line that is westerly thereon 12 feet from the most weasterly corner of said last mentioned lot. Accepted by State of California, October 22, 1953 VII LA 167-B (1750) Copied by Rose, February 9; 1954; Cross Referenced by KAHL 9-14-55

Recorded in Book 43270 page 434, O.R., November 30, 1953; #2601 Grantor: Adam Howell Landry and Ida Johnnie Landry, h/w residents of lawful age of the City of Baton Rouge, Parish of East Baton Rouge, State of Louisiana State of California Grantee: Nature of Conveyance: Grant Deed Date of Conveyance: October 1, 1953 Granted for: (purpose not stated) Description: The west half of Lot 75 and the east half of Lot 76 Description: The west half of Lot /? and the east half of Lot /? of Lennox Figueroa Street Tract, as shown on map re-corded in Book 7, page <sup>60</sup> of Maps in the office of the County Recorder of said County. Accepted by State of California, October 19, 1953 VII LA 165-LA-3 (3537) N.S. of 49th St. E. of Figueroa Copied by Rose, February 9, 1954; Cross Referenced by *Garcia 5-3-54* Recorded in Book 43270 page 136, O.R., November 30, 1953; #2602 Grantor: Evangeline Lopez and Irene Lopez, single women as j/t State of California Grantee: <u>State of California</u> Nature of Conveyance: Grant Deed Grantee: Date of Conveyance: October 13, 1953 Granted for: Freeway Description: Lot 11 of Greens Figueroa Street Tract, as shown on map recorded in Book 12, page 44 of Maps in the office of the County Recorder of said County. This conveyance is made for the purposes of a freeway and adjacent frontage road. Accepted by State of California, October 27, 1953 VII LA 165-LA-3 (3499) between 47th Place & 4°th St. E. of Figueroa Copied by Rose, February 9, 1954; Cross Referenced by St. Garcia 5-3-54 Recorded in Book 43276 page 320, O.R., November 30, 1953; #2603 Helen Ruth Benjamin, an unmarried woman Grantor: State of California Grantee: Nature of Conveyance: Grant Deed Date of Conveyance: October 6, 1953 (purpose not stated) The west 20 feet of Lot <sup>6</sup>O and the east 20 feet of Lot <sup>6</sup>I, as shown on map recorded in Book 7, page <sup>60</sup> of Granted for: Description: Maps in the office of the County Recorder of said County. The grantor herein also quitclaims all right title and interest in and to an easement for driveyay purposes over and across a portion of the easterly 20 feet of said Lot 00. Accepted by State of California, October 22, 1953 VII LA 165-LA-3 (3542)/E. of Figueroa Street Copied by Rose, February 9, 1954; Cross Referenced by Garcia 5-3-54. Recorded in Book 43276 page 322, O.R., November 30, 1953; #2604 Grantor: Ruth C. Patterson Hitch, a married woman dealing with my State of California separate property Grantee: Nature of Conveyance: Grant Deed Date of Conveyance: October 22, 1953 (purpose not stated) Lot 359 of Winton & McLeod's Figueroa Street TRact No. Granted for: Description: 5 as shown on map recorded in Book 9 page 6° of Maps in the office of the County Recorder of said County. Accepted by State of California, November 6, 1953 VII LA 165-LA-3 (4322) N.S. 69th St. E. of Figueroa St. Copied by Rose, February 9, 1954; Cross Referenced by E-17

٥Ļ Recorded in Book 43270 page 150, 0.R., November 30, 1953; #2605 Francis G. Samide, a single man Grantor: State of California Grantee: Nature of Conveyance: Grant Deed Date of Conveyance: October 6, 1953 Granted for: (purpose not stated) (purpose not stated) The east 10 feet of Lot 59 and the west 30 feet of Description: Lot 60 of Ware Monetaa Avenue and Figueroa Street Tract as shown on map recorded in Book 13, page 135 of Maps in the office of the County Recorder of said County. Accepted by State of California, October 27, 1953 VII LA 165-LA-3 (3549) S.S. 49th St. E. of Figueroa Copied by Rose, February 9, 1954; Cross Referenced by Garcia 5-3-54 Recorded in Book 43276 page 324, O.R., November 30, 1953; #2606 Grantor: Louis Stoeckel a single man Grantee: <u>State of California</u> Nature of Conveyance: Grant Deed Date of Conveyance: October 9, 1953 Granted for: (purpose not stated) Lot 41 of Ware Moneta Avenue and Eigueroa Street Description: 81 Tract, as shown on map recorded in Book 7 page of Maps in the office of the County Recorder of said County. Accepted by State of California, November 6, 1953 VII LA 165-LA-3 (3571) S.S. 50th St. E. of Figueroa Copied by Rose, February 9, 1954; Cross Referenced by Garcia 5-3-54 Recorded in Book 43276 page 326, O.R., November 30, 1954; #2607 Grantor: Charles C. Vandendaelen and Anita Vandendaelen, h/w State of California Grantee: Nature of Conveyance: Grant Deed M.M. 172 Date of Conveyance: October 21, 1953 (purpose not stated) Granted for: Lot 357 of Winton & McLeod's Figueroa Street Tract No. 5 as shown on map recorded in Book 9 page 6° of Maps in the office of the County Recorder of said Description: County. Accepted by State of California, November 6, 1953 VIHA 165-LA-3 (4324) N.S. 69th St., E. of Figueroa Street Copied by Rose, February 9, 1954; Cross Referenced by Garcia 5-3-54 Recorded in Book 43276 page 32<sup>8</sup>, O.R., November 30, 1953; #260<sup>8</sup> Grantor: Clair W. Peterson and Florence L. Peterson, h/w Grantee: <u>State of California</u> Nature of Conveyance: Grant Deed Date of Conveyance: October 6 1950 Date of Conveyance: October 6, 1953 (purpose not stated) Granted for: The northerly 70.00 feet, measured along the westerly line of Lot 110 of Tract No. 542° as shown on map recorded in Book 61 pages 12 and 13 of Maps in the office of the County Recorder of said County. Description: Accepted by State of California, October 27, 1953 VIHLA 26-EMte (1447) At California Copied by Rose, February 9, 1954; Cross Referenced by KAHL 9 9-7-55

Recorded in Book 43276 page 330, O.R., November 30, 1953; #2610 Grantor: Gertrude C. Kearney, a widow State of California Grantee: Nature of Conveyance: Grant Deed (MM.155) Date of Conveyance: August 31, 1953 Granted for: (purpose not stated) Description: Lot 29 of Tract No. 10715 as shown on map recorded in Book 169 pages 13 and 14 of Maps in the office of the County Recorder of said County. Accepted by State of California, September 2<sup>o</sup>, 1953 Copied by Rose, February 9, 1954; Cross Referenced by VII LA 26-EMte (1397) WAMOTO IWAMOTO 8-15-55. Recorded in Book 43276 page 332, O.R., November 30, 1953; #2611 Grantor: Clyde Ewing, Jr. and Vennett V. Ewing, h/w Grantee: State of California Nature of Conveyance: Grant Deed (MM.155) Date of Conveyance: October 5, 1953 Gganted for: (purpose not stated) Description: Lot 16 of Tract No. 13021 as shown on map recorded in Book 252 page 2° of Maps in the office of the County Recorder of said County. Accepted by State of California, October 22, 1953 VII LA 26-EMte (14°0) W. of Meeker Copied by Rose, February 9, 1954; Cross Referenced by WAMOTO 8-3-55. Recorded in Book 43276 page 334, O.R., November 30, 1953; #2612 Grantors: Charles S. Lupton and Marie E. Lupton, h/w Grantee: <u>State of California</u> Nature of Conveyance: Grant Deed Date of Conveyance: October 15, (MM. 196) 1953 (punpse not stated) Granted for: Description: The northwesterly 57.00 feet of Lot 3 in Block B of Tract No. 1002 as shown on map recorded in Book 100 pages 49 and 50 of Maps in the office of the County Recorder of said County. Accepted by State of California, October 27, 1953 VII.LA 26-E (1539( On Lansdale Copied by Rose, February 9, 1954; Cross Referenced by \* IWAMOTO 8-30-55 Recorded in Book 43274 page 91, O.R., November 30, 1953; #2613 Grantor: Fred W. Axe and Charlotte R. Axe, h/w Grantee: <u>State of California</u> Nature of Coveyance: Grant Deed Date of Conveyance: September 15, 1953 (MM. 195) Granted for: (purpose not stated) Description: Lot 1320 of Tract No. 6170 as per map recorded in Book 70, pages 50 to 53 inclusive of Maps in the office of the County Recorder of said County. Accepted by State of California, October 9, 1953 VII LA 2-LA-1 (167°) N.Wly side Del Valle St. Bet. Shoup Ave. & Costanso St. Copied by Rose, February 9, 1954; Cross Referenced by IWAMOTO 8-16-55

E-133

Recorded in Book 43283 Page 199, O.R., Dec. 1, 1953; #3114 Grantor: City of Long Beach Grantee: <u>State of California</u> Nature of Conveyance: Easement Sorson Stur Date of Conveyance: Nov. 5, 1953 Clark Are to Righer Bird. Granted for: <u>Highway Purposes</u> Description: All that real property partly within and partly with-Description: All that real property party within and party with out the City of Long Beach, County of Los Angeles, State of California, described as: <u>PARCEL 1:</u> Those portions of Lots 34, 35 and 36, Bixby Station Road and Somerset Avenue, as shown on map of Tract No. 8084, recorded in Book 171 at pages 24 to 30, inclusive, o of Maps of said County, included within a strip of land 6.00 feet wide, the northerly line of which strip is coincident with the southerly line of that certain easement conveyed to the County of Los Angeles by deed recorded in Book 10906 at page 178 of Official Records of said County. Records of said County. <u>PARCEL 2:</u> That portion of the northwest 2 acres of Sec. 14 T. 4 S., R. 12 W., in the Rancho Los Cerritos as per map recorded in Book 2 at pages 202 to 205 inclusive, of Patents, of said County and of Lots 14 and 15 of Tract No. 9265 per map recorded in Book 176 of Lots 14 and 15 of Tract No. 9265 per map recorded in Book 176 at pages 31 to 35, inclusive, of Maps of said County, lying North-erly of a line parallel with and distant 56.00 feet Southerly, measured at right angles, from the center line of Carson Street, 100 feet wide, as shownon said map of Tract No. 9265. <u>PARCEL 3:</u> Those portions of Lots 35 and 36 of said Tract No. 9265 described as follows: described as follows: Beginning at the northeasterly corner of said Lot 35: thence, along the northerly line of said lot, S. 89°47'25" W., 2500.00 feet; thence Easterly, along said curve, from a tangent bearing S. 86°14'22" E., through an angle of 3°58'13", an arc distance of 173.24 feet to the point of tangency thereof with a line parallel with and distant 6.00 feet Southerly, measured at right angles from the northerly line of said Lot 35; thence, along said parallel line, N. 89°47'25" E., to the intersection thereof with that certain course in the northerly line of said Lot 36 shown on map of said Tract as having a bearing of S. 88°16'22" E., and a length of 662.08 feet; thence, along the northerly lines of said Lots 36 and 35, Westerly to said point of beginning. <u>C.s.B-6'3-4</u> <u>PARCEL 4:</u> Those portions of said Lot 34 of Tract No. 8084 and said northwest 2 acres of Sec. 14, T. 4 S., R. 12 W., in the Rancho Los Cerritos, described as follows: Cerritos, described as follows: Beginning at the intersection of the easterly line of said Tract No. 8084 with the southerly line of the strip of land 6.00 feet wide, mentioned in Parcel 1 Above; thence along said southerly line, N. 89°51'40" W., 90.75 feet; thence S. 44°21'02" E., 21.02 feet to a line parallel with and distant 15.00 feet Southerly, measured at right angles from said southerly line; thence along said parallel line, S. 89°51°40" E., 100.02 feet; thence N. 45°38°58" E., 21.40 feet to a point on the easterly prolongation of said southerly line, distant S. 89°51°40" E., 39.27 feet from said point of beginning; thence along said easterly prolongation, N. 89°51°40" W., 39.27 feet to the said point of beginning. PRRCEL 5: That portion of said Lot 15 of Tract No. 9265, described as follows: Beginning at the intersection of that certain parallel line de-scribed in Parcel 2 above, as being distant 56.00 feet Southerly, measured at right angles, from the center line of Carson Street, 100 feet wide, as shown on said Tract No. 9265, with the easterly line of said Lot 15; thence along said parallel line, N. -89°51°40" W., 15.00 feet; thence Southersterly in a direct line to a point on said easterly line, distant S. 0°07°35" W., 15.00 feet from said point of beginning; thence along said easterly, line, N. 0°07°35" E., 15.00 feet to said point of beginning. as follows: F.M. 12018

Ы

radius

ൻ

therly having

nort Curt

concave

curve

ൻ

င္

feet

PARCEL 6: That portion of Lot 28 of said Tract No. 9265 de-scribed as follows:

Beginning at the intersection of the easterly prolongation of said parallel line mentioned in Parcel 4 above, with the westerly line of said Lot 28; thence along the prolongation of said parallel line of said Lot 28; thence along the prolongation of said parallel line, S. 89°51°40" E., 15.00 feet; thence Southwesterly in a direct line to a point on said westerly line, distant S. 0°07°35" W., 15.00 feet, from said point of beginning; thence along said westerly line, N. 0°07°35" E., 15.00 feet to said point of beginning. <u>PARCEL 7:</u> An easement for storm drainage purposes over and across the southerly 10.00 feet of the northerly 66.00 feet of the easterly 455.51 feet of the westerly 495.51 feet of Sec. 15, T. 4 S., R.

12 W., in said Rancho Los Cerritos. It is understood that State Road. Conditions not copied. Accepted by State of California, Nov. 24, 1953 VII-LA-178-A & L Bch (50) S. Side Sta. 26440 to Sta. 180400 Copied by Rodriguez, February 10, 1954; Cross Referenced by

Recorded in Book 43283 Page 341, 0.R., Dec. 1, 1953; #3115-Frank Davison, also known as Frank D. Davison a Grantor:

married man, as his separate property <u>State of California</u> Grantee: Nature of Conveyance: Grant Deed (MM. 127) July 21, 1953 Date of Conveyance: (Purposes not stated) Lot 221 of Tract No. 5135, as peromap recorded in Book 54, pages 29 and 30 of Maps, in the office of the County Recorder of said County. Granted for: Description:

Accepted by State of California, Sept. 18, 1953 VII-LA-167-B (2534) E. Side Eastern Copied by Rodriguez, February 10, 1954; Cross Referenced by

Recorded in Book 43283 Page 211, O.R., dec. 1, 1953; #3118 Grantor: State of California Nathaniel Roberts and Betty Roberts. h/w. as j/t Grantee: Nature of Conveyance: Grant Deed

Date of Conveyance: (Oct. 2692195 F.M.11698-3 (Purposes not stated) Granted for: Description:

That portion of Rancho Topanga Malibu Sequit as confirmed to Matthew Keller by Patent recorded in Book 1

IWAMOTO 9-16-55

firmed to Matthew Keller by Patent recorded in Book 1 at page 407, et seq., of Patents, in the office of the Recorder of said County; described as follows: Beginning at a point in the Northwesterly line of the 20-foot strip of land described as Parcel 1^in deed to the State of California, recorded in Book 16845, page 253, of Official Records of said County, said point of beginning being N. 46°08'15" W., 60 feet and Northeasterly 14.42 feet along the arc of a curve normal to said last mentioned course. and concave Southeasterly with a to said last mentioned course, and concave Southeasterly with a radius of 2060 feet from Engineer's center line Station 940+25.57 which is at the Northeasterly extremity of that certain center line course in the 80-foot strip of land described as "N. 43°51'45", E. 362.63 feet" in the deed from T. R. Cadwalader, et al, to the State of California, recorded in Book 15228, page 342, of said Soz.03 feet" in the deed from T. R. Cadwalader, et al, to the State of California, recorded in Book 15228, page 342, of said Official Records, said point of beginning being also the most easterly corner of a parcel of land described in a deed from Marble-head Land Company to Myles Edward Connolly and wife, recorded in Book 21321, page 347, of said Official Records; thence along the Northeasterly line of said Connolly parcel, N. 45°44\*11" W., 28.54 feet; thence N. 59°50\*12" E., 118.02 feet to a point in the North-

easterly line of said 20-foot strip of land hereinabove mentioned; thence Southwesterly along the Northerly line of said 20-foot strip, 113.74 feet along the arc of a curve concave Southeasterly with a radius of 2060 feet to the point of beginning. VII-LA-60-A D-12.14 Copied by Rodriguez, February 10, 1954; Cross Referenced by KAHL 9-13-55 Recorded in Book 43296 Page 84, 0.R., Dec. 2, 1953; #2966 Grantor: Fred C. Bursch and Esther L. Bursch, h/w Grantee: <u>State of California</u> Nature of Conveyance: Grant Deed Date of Conveyance: 0ct 15 1052 Date of Conveyance: Oct. 15, 1953 Granted for: (Purposes not stated) Description: Lot 35 in Block 2 of the Mason Tract, as shown on = map recorded in Book 52, Pages 33 to 35 inclusive, of Miscellaneous Records, in the office of the County Recorder of said County. Accepted by State of California, Oct. 30, 1953 VII-LA-165-LA-4 (2012) N.S. Jefferson Blvd. E. of Flower St. Copied by Rodriguez, Februar 15, 1954; Cross Referenced by KAHL 9-7-55 Recorded in Book 43292 Page 361, O.R., Dec. 2, 1953; #2967 Grantor: Marie Z. Ward, a married woman who acquired title as Marie Z. Davis, a married woman dealing with her separate property, <u>State of California</u> Grantee: Nature of Conveyance: Grant Deed Date of Conveyance: Oct. 1, 1953 Granted for: (Purposes not stated) M.M. 172 Lot 177 of Winton & McLeod's Figueroa Street Tract No. 5 as shown on map recorded in Book 9, Page 68, of Maps, in the office of the County Recorder of Description: said County. Accepted by State of California, Oct. 19, 1953; VII-LA-165-LA-3 (4266) S.S. 66th Street E. of Figueroa Street Copied by Rodriguez, February 15, 1954; Cross Referenced by Ehnes 6-10-55 Recorded in Book 43296 Page 96, O.R., Dec. 2, 1953; #2968 Grantor: Veurgies L. Branch, an unmarried woman, and Lauretta Griffin, an unmarried woman, mother and daughter Grantee: <u>State of California</u> Grantee: <u>State of Cartfornia</u> Nature of Conveyance: Grant Deed Date of Conveyance: Oct. 8, 1953 M.M. 172 Granted for: (Purposes not stated) Description: Lot 179 of Winton & McLeod<sup>‡</sup>s Figueroa Street Tract No. 5 as shown on map recorded in Book 9, page 68 No. 5, as shown on map recorded in Book 9, page 68, Maps, in the office of the County Recorder of said **df** County. Accepted by State of California, Oct. 27, 1953 VII-LA-165-LA-3 (4264) S.S. 66th St. E. of Figueroa Street Copied by Rodriguez, February 15, 1954; Cross Referenced by Ehnes 6-10-55

Recorded in Book 43296 Page 94, O.R., Dec. 2, 1953; #2969 Grantor: Marle V. Levin, who acquired title as Merle V. Krueger, and Irving Levin, her husband State of California Grantee: (MM. 188) Nature of Conveyance: Grant Deed Date of Conveyance: Sept. 19, 1953 Granted for: (Purposes not stated) Description: Lot 21 of Myers and Kulli's Rock View Tract, as per map recorded in Book 9, page 86, of Maps, in the office of the County Recorder of said County. Accepted by State of California, Oct. 19, 1953 VII-LA-161-LA-(960) Copied by Rodriguez, February 15, 1954; Cross Referenced by IWAMOTO 7-25-55 Recorded in Book 43296 Page 92, 0.R., Dec. 2, 1953; #2970 Frantor: Lloyd Bell and Elizabethe Bell, h/w Grantor: Grantee: <u>State of California</u> Nature of Conveyance: Grant Grant Deed Nature of Conveyance: Grant Deed Date of Conveyance: Oct. 1, 1953 Granted for: (Purposes not stated) Description: Lot 15 of Tract No. 13021, as shown on map recorded in Book 252, page 28, of Maps, in the office of the County Recorder of said County. Accepted by State of California, Oct. 22, 1953 WIT-IA-26-EMte (1981) W. of Meeker VII-LA-26-EMte (1481) W. of Meeker Copied by Rodriguez, February 15, 1954; Cross Referenced by KAHL 9-7-55 Recorded in Book 43306 Page 152, O.R., December 3,1953; #3311 Grantor: Harry L. Griffin and Lola Griffin, h/w State of California Conveyance: Easement Grantee: Nature of Conveyance: Date of Conveyance: August 27,1953 Granted for: Public Highway Shopes (Slope easm't - NO REF.) The right of way and incidents thereto for public Description: highway slopes upon, over and across that certain real property, in the City of Torrance, County of Los Angeles, State of California, described as: The easterly 5 feet of the westerly 30 feet of the northerly 70 feet of Lot 32 of Tract No.3458 as per map recorded in Book 37, Page 95, of Maps, in the office of the County Recorder of said County. EXCEPTING therefrom that portion thereof included within the easement to City of Torrance recorded in Book 18584, Page 174, of Official Records, in said Recorder's office. CONDITIONS NOT COPIED Accepted by State of California, October 19,1953 VII-LA-164-Tor (259) S.E. corner Spencer St. and Hawthorne Ave. Copied by Remey, February 15,1954; Cross referenced by OTOMAWI 9-16-55 Recorded in Book 43303 Page 340, O.R., December 3,1953; #3312 Grantor: Remigio V.Rubio and Rolande B.Rubio, h/w State of California Grantee: Nature of Conveyance: Grant Deed M.M. 172 Date of Conveyance: October 13,1953 Granted for: (Purpose not stated) Lot 204 of Winton & McLeod's Figueroa Street Tract No. 5, as shown on map recorded in Book 9, page 68, of Description: Maps, in the office of the County Recorder of said County. Accepted by State of Calif. Oct. 27, 1953 VII\_LA\_165\_LA\_3 (4273) S. 67th Street E. of Figueroa Street Copied by Remey, February 15,1954; Cross referenced by Ehr Ehnes 6-10-55 E-133

Recorded in Book 43303 Page 436, O.R., December 3,1953; #3313 Grantor: Harry D.Gilliland and Pearl M.Gilliland, his wife, as joint tenants State of California Conveyance: Grant Deed \_M.M. 171 Grantee: Nature of Conveyance: Date of Conveyance: October 9,1953 (Purpose not stated) Lot 40 of Ware Moneta Avenue and Figueroa Street Tract, as shown on map recorded in Book 7, Page 81 of Maps, in the office of the County Recorder of said Granted for: Description: County. Accepted by State of California, October 27,1953 VII-LA-165-LA-3 (3572) S.S.50th St., E. of Figueroa Copied by Remey, February 15,1954; Cross referenced by Ehnes 6-10-55 Recorded in Book 43306 Page 155, O.R., December 3,1953; #3314 Morris C. Shade, a single man Grantor: Grantee: <u>State of California</u> Nature of Conveyance: Grant Deed (MM. 195) Date of Conveyance: Grant Deed Date of Conveyance: September 21,1953 Granted for: (Purpose not stated) Description: Lot 1325 of Tract No.6170, as per map recorded in Book 70, pages 50 to 53 inclusive of Maps, in the office of the County Recorder of said County. Eccepted by State of California, October 9,1953 VII\_LA\_2\_LA\_1 (1673) N.side Del Valle St.Bet.Shoup Ave.& Costanso St. Copied by Remey, February 15,1954; Cross referenced by IWAMOTO 8-16-55 Recorded in Book 43306 Page 157, O.R., December 3,1953; #3315 Harriette F. Hanscom, an unmarried woman Grantor: State of California Grantee: Nature of Conveyance: Grant Deed Date of Conveyance: October 22,1953 (MM. 188)<sup>1</sup> Granted for: (Purpose not stated) Lot 26 of Tract No.5979, as per map recorded in Book 68, page 66, of Maps, of said County. EXCEPTING there-Description: from that portion described as follows: Beginning at the most easterly corner of said Lot 26; thence Southwesterly along the southeasterly line of said lot, a distance of 74.39 feet to the northwesterly corner of Lot 28 of said tract; thence Northwesterly along the northwesterly corner of Lot 20 of of the northeasterly line of said Lot 28, a distance of 7.00 feet; thence Northeasterly parallel with the southeasterly line of said Lot 26, a distance of 74.39 feet to the northeasterly line of said Lot 26; thence Southeasterly thereon 7.00 feet to said point of beginning. Accepted by State of California, November 6,1953 VII-LA-161-LA (967) Copied by Remey, February 15,1954; Cross referenced by IWAMOTO 7-25-55.

Recorded in Book 43306 Page 159, O.R., December 3,1953; #3316 Grantor: Pacific Water Co.who acquired title as Mountain Properties, Inc., a corp.

State of California Grantee: Nature of Conveyance: Quitclaim Deed Date of Conveyance: October 6, 1953 Public Highway Purposes Granted for:

Description:

Description:

Public Highway Furposes All right, title and interest in and to all that real property in the County of Los Angeles, State of California, described as: The easterly 5 feet of that portion of the northwest quarter of the northeast The easterly 5 feet of that

(CS B - 613 - 4)

portion of the northwest quarter of the northeast quarter of Section 18, Township 4 South, Range 11 West in the Rancho Los Coyotes, in said County, described as follows: Beginning at a point in the north line of said Section 18, distant thereon S.89°22'58" W., 330 feet from the northeast corner of said northwest quarter; thence along said north line, S.89°22'58" W., 99.34 feet; thence S.0°49'12" E., 54.66 feet to a curve foncave Northerly and having a radius of 20053 feet; thence Easterly along said curve, from a tangent that bears N.88°43'18" E., through an angle of 0°16'57", a distance of 98.87 feet to a line that bears S.0°49'12" E., and passes through the point of beginning, thence S. 0°49'12" E., and passes through the point of beginning; thence along last said line, N.0°49'12" W., 53.28 feet to the point of beginning. EXCEPT the northerly 30 feet of said land. ALSO EXCEPT any portion of said land included within the easterly 330 feet of said northwest quarter of the northeast quarter of said Section 18. It is understood that the present intention of the State of California is to construct and maintain a public highway on the lands herein-CONDITIONS NOT COPIED above described. Accepted by State of California, October 22,1953 VII-LA-178-A (105-C)

Copied by Remey, February 15,1954; Cross referenced by IWAMOTO 8-16-55

Recorded in Book 43306 Page 162, O.R., December 3,1953; #3317 Charles Thomas Cosman and Loella A.Cosman, h/w Grantor: Grantee: <u>State of California</u> Natur e of Conveyance: Grant Deed

Date of Conveyance: September 1,1953 Public Highway Purposes Granted for:

That portion of the northwest quarter of the northeast quarter of Section 18, Township 4 South, Range 11 West, in the Rancho Los Coyotes, in said County, described as follows: Beginning at a point in the morth line of said Section 18, distant thereon S.89°22

(CS. B-613-4)

58" W., 330 feet from the northeast corner of said northwest quarter; thence along said north line, S. 89°22'58" W., 99.34 feet; thence S. 0°49'12" E., 54.66 feet to a curve concave Northerly and having a radius of 20053 feet; thence Easterly along said curve, from a tangent that bears N. 88°43'18" E., through an angle of 0°16'57", a distance of 98.87 feet to a line that bears S. 0°49'12" E., and passes through the point of beginning; thence along last said line, N.0°49'12" W., 53.28 feet to the point of beginning. EXCEPT the northerly 30 feet of said land. ALSO EXCEPT any portion of said land northerly 30 feet of said land. included within the easterly 330 feet of said northwest quarter of the northeast quarter of said Section 18. The grantor further understands that the present intention of the grantee is to construct and maintain a public highway on the Jands hereby conveyed in fee. CONDITIONS NOT COPIED

Accepted by State of California, October 22,1953 VII-LA-178-A (105)

Copied by Remey, February 16,1954; Cross referenced by

WAMOTO 8-16-55

Recorded in Book 43306 Page 170, O.R., December 3,1953; #3318 Grantor, J. Jaruso and Frances Caruso, h/w Grantee: <u>State of California</u> Nature of Conveyance: Grant Deed (FM. 12400-1) Date of Conveyance: August 18,1953 Granted for: Public Highway Slopes PARCEL 1: The easterly 59 feet of the southerly 105 feet of the northerly 305 feet of Lot 13 of Tract Nd. 3218, as per map recorded in Book 33, pages 48 and 49 of Maps, in the office of the County Recorder of said Description: County. PARCEL 2: An easement for public highway <u>slopes</u> upon, over and across daid southerly 105 feet of the northerly 305 feet of said Lot 13, described as follows: A strip of land 15 feet in width, the east-erly line of which is coincident with the westerly line of Parcel 1 above and which extends Northerly from the Westerly prolongation of the southerly line of said Parcel 1 to the Westerly prolongation of the northerly line of said Parcel 1. CONDITIONS NOT COPIED The grantor understands that the present intention of the grantee is to construct and maintain a public highway on the land hereinabove described. Accepted by State of California, October 30,1953 VII\_LA\_164\_A (204) W/Side sta.155+80 to Sta.156+85 (approx) Copied by Remey; February 16,1954; Cross referenced by IWAMOTO 7-27-55 Recorded in Book 43303 Page 336, O.R., December 3,1953; #3323 Grantor: Henry H. Wheeler, a married man, and Helen M. Wheeler, his wife State of California Grantee: (F.M. 11552-2) Nature of Conveyance: Grant Deed Date of Conveyance: October 12,1953 Granted for: <u>Public Highway Purposes</u> Granted for: <u>Public Highway Purposes</u> Description: That portion of the East 1/2 of the Southeast 1/4 of the Southwest 1/4 of Section 21, Township 3 South, Range 11 West., in the Rancho Los Coyotes in said County, de-scribed as follows: Beginning at a point in the north-erly line of Alondra Boulevard, 60 feet wide, at the southwesterly terminus of that certain course described in Certificate of Title No. WG-80075, on file in the office of the Registrar of Titles of said County, as having a bearing of S.40°36'44" W., and a length of 60.74 feet; thence along said northerly line S.89°25'30", 217.08 feet to the northeasterly line of the Southern Pacific Railroad right of way (100.00 feet wide); thence N.83°13'35" E., 241.29 feet to a point in above first mentioned course, distant thereon N.40° to a point in above first mentioned course, distant thereon N.40° 36°44° E., 34.62 feet from said southwesterly terminus thereof; thence S.40°36°44° W., 34.62 feet to the point of beginning. The grantor further understands that the present intention of the grantee is to construct and maintain a public highway on the lands hereby conveyed in fee. CONDITIONS NOT COPIED hereby conveyed in fee. Accepted by State of California, November 6,1953 VII-LA-174-B (1019) Alondra & Marquardt Copied by Reney, February 16,1954; Cross referenced by IWAMOTO 1-12-55. Recorded in Book 43306 Page 173, O.R., December 3,1953; #3324 Grantor: Charles R.Browne and Billye Browne, h/w State of California Grantee: Nature of Conveyance: Grant Deed M. M. 171 Date of Conveyance: October 14,1953 Granted for: (Purpose not stated) Lot \$5 of Ware Moneta Avenue and Figueroa Street Tract, as shown on map recorded in Book 13, page 135 of Maps, in the office of the County Recorder of said County. Description: Accepted by State of California, October 30, 1953 VII\_LA\_165\_LA\_3 (3560) N.S.50th St., E.of Figueroa Copied by Remey, Feb. 16, 1954; Cross referenced by Ehnes E-133 6-10-55

Recorded in Book 43306 Page 142, O.R., December 3,1953; #3325 Grantor: Mamie B.Walker, a widow, who acquired title as Mamie B.Walker, a married woman State of California

Grantee: Nature of Conveyance: Grant Deed

Date of Conveyance: October 5,1953 Granted for: <u>Public Highway P urposes</u> Description: The westerly 5 feet of Lot 6 in Block 1 of Tract No. 7519, as per map recorded in Book 84, pages 56 and 57 of Maps, in the office of the County Recorder of said County. CONDITIONS NOT COPIER

C.S.B-1106

The grantor further understands that the present intention of the grantee is to construct and maintain a public highway on the lands hereby conveyed in fee. Accepted by State of California, October 22,1953 VII.LA\_164-Tor (162) E.Side Sta.37+25 to Sta.37+75 (Approx.) Copied by Remey, February 16,1954; Cross referenced by Garcia 8-24-54

Recorded in Book 43306 Page 144, O.R., December 3,1953; #3326 Grantor: Larchmont Development Co., a limited partnership State of California Grantee: Nature of Conveyance: C.5.B-2332

Grant Deed Date of Conveyance: October 6,1953

Freeway and Adjacent Frontage Road Granted for! Description:

Those portions of Lots 109, 127, 128, of Tract No. 17774, as per map recorded in Book 462, page 25 to 27 inclusive, of Maps, in the office of the County Re-

corder of said County, described as follows: <u>PARCEL 1</u>: Those portions of said Lots 109 and 127 lying Northeasterly of the following described line: Beginning Beginning at the westerly terminus of that northeasterly line of said Lot 109 having a length of 80 feet; thence in a direct line to a point in the easterly line of said Lot 127 having a length of 28.28 feet, distant thereon 13.00 feet Southerly from the northerly terminus thereof.

PARCEL 2: That portion of said Lot 128, described as follows: Beginning at the westerly terminus of that northeasterly line of said Lot 128 having a length of 81.08 feet; thence along the north-easterly line of said lot S.48°14°45″ E. 81.08 feet to a corner; thence along the easterly line of said lot S.0°11°40″ W., 26.04feet; thence Northwesterly in a direct line, 111.94 feet to a point in the northerly line of said lot, distant thereon S.86°45°15″ W., 18.97 fest from the point of beginning; thence Easterly along said northerly line to the point of beginning. This conveyance is made for the purposes of a freeway and adjacent frontage road. CONDITIONS NOT COPIED

The grantor understands that the present intention of the grantee is to construct and maintain a public highway on the lands hereby conveyed in fee.

Accepted by State of California, October 27,1953 VII-LA-158-LBch (9951) Farolito Ave. to Palo Verde Ave. S.of Woodruff Copied by Remey, February 16, 1954; Cross referenced by Ave.

KAHL 9-7-55

Recorded in Book 43303 Page 387, O.R., December 3,1953; #3327 Rosemary Andrews and James David Davidson Grantor: State of California Grantee: Nature of Conveyance: Grant Deed (MM. 155) Date of Conveyance: October 6,1953 (Purpose not stated) Granted for: The easterly 45.00 feet of Lot 1 of Tract No.13021, Description:

as shown on map recorded in Book 252, page 28, of

Maps, in the office of the County Recorder of said County. Accepted by State of Calffornia, October 27,1953 VII-LA-26-EMte (1477) W.of Meeker Copied by Remey, February 16,1954; Cross referenced by

Recorded in Book 43306 Page 147, O.R., December 3,1953; #3328 Grantor: W.K.Kellogg Foundation Grantee: <u>State of California</u> Nature of Conveyance: Grant Deed <u>M.M. 200</u> Date of Conveyance: July 14,1953 Granted for: (Purpose not stated)

Description: A triangular parcel of land, being that portion of the Rancho San Jose, as per map recorded in Book-2, pages 292 and 293 of Patents, in the office of the County Recorder of said County, bounded northeasterly by the southwesterly line of Pomona and Covina Road, as said road is shown on the map of Tract No.4391, recorded in Book 51 mars 100 of Mans in the office of the said County Re-

WAMOTO 8-3-55 .

as said road is shown on the map of Tract No.4391, recorded in Book 51, page 100 of Maps, in the office of the said County Recorder, bounded northwesterly by the southerly line of that portion of said Pomona and Covina Road extending Westerly from said Tract 4391; and bounded southerly and southwesterly by the 100-foot State Highway, as granted to the State of California, in deed recorded in Book 11765, page 111, of Official Records, and re-recorded in Book 11659 page 398, of Official Records, in the office of said County Recorder. EXCEPTING from said land above described, all uranium, thorium, and other fissionable materials as reserved to the United States of America, in deed records. page 214 of said Official Records.

Accepted by State of California, October 30,1953 VII-LA-26-C (1251) San Dimas to Pomona Bdry. Copied by Remey, February 16,1954; Cross referenced by

KAHL 9-8-55

F.M. 11539-1 M.M. 254

Recorded in Book 43303 Page 384, O.R., December 3,1953; #3335 Grantor: Martha Herzog, a widow, individually, and Martha Herzog, Paul E. Herzog, Elizabeth Martha Hibberd, Frieda M. Shelburn, Martha G.Glass, and Rudolph A. Herzog, being all the heirs at law of August Herzog, deceased Grantee: State of California

Nature of Conveyance: Grant Deed Date of Conveyance: July 27,1953 Granted for: <u>Public Highway Purpos</u> Description: That portion of Lot 2

Public Highway Purposes That portion of Lot 25 of Stimson Bro's Resubdivision of Farm Lots 18 and 19 of South Gardena Tract, as shown on map recorded in Book 52 at page 98 of Miscellaneous Records in the office of the Recorder of said County,

included within a strip of land 110 feet wide, being 55 feet wide on each side of the following described center line: Beginning at the point of intersection of the center line of Figueroa Street, formerly Olive Avenue, 50 feet wide, as shown on map of said Tract, with the center line of Gould Avenue, now 174th Street, as said center lines are shown on County Surveyor's Map No-B-638 on file in the office of the Surveyor of said County, which point of intersection is distant along said center line of Figueroa Street, S.0°26'50" E., 130.17 feet from a nail marking the intersection thereof with the center line of Walnut Street as shown on said County Surveyor's Map; thence from said point of beginning, along the said center line of Gould Avenue, N.89°26'35" W., 145.48 feet to the intersection thereof with the said center line of Walnut Street, distant thereon, S.48°16'55" W., 193.48 feet from said mail; thence continuing along said center line of Gould Avenue, N.89°26'35"

W., 100 feet. CONDITIONS NOT COPIED The grantor further understands that the present intention of the grantee is to construct and maintain a public highway on the lands hereby conveyed\_in\_fee. Accepted by State of California, September 14,1953 VII\_LA\_175\_LA\_ (760) Copied by Remey, February 17,1954; Cross referenced by KAHL 9-8-55 Recorded in Book 43303 Page 382, O.R., December 3,1953; #3336 Grantor: Eloy D.Archibeque and Carmen Archibeque, h/w Grantee: State of California Nature of Conveyance: Grant Deed MM 172 Date of Conveyance: October 16,1953 Granted for: (Purpose not stated) Lot 260 of Winton & McLeod's Figueroa Street Tractt Description: No.5, as shown on map recorded in Book 9, page 68, of Maps, in the office of the County Recorder of said County. Accepted by State of California, October 30,1953 VII\_LA\_165\_LA\_3 (4295) N.S. 68th Street E. of Figueroa Street Copied by Remey, February 17,1954; Cross referenced by FUNG 8-26-55 Recorded in Book 43303 Page 342, O.R., December 3,1953; #3337 Grantor: Mike Pisciotta and Caroline Barbara Pisciotta, h/w State of California Grantee: Nature of Conveyance: Grant Deed M.M.172 Date of Conveyance: October 14,1953 Granted for: (Furpose not stated) Lot 34 of Winton & McLeod's Figueroa Street Tract No. Description: 5, as shown on map recorded in Book 9, page 68, of Maps, in the office of the County Recorder of said County. Accepted by State of California, October 27,1953 VII\_LA\_165\_LA\_3 (4234) N.S.65th Street E.of Figueroa Street Copied by Remey, February 17, 1954; Cross referenced by Ehnes 6-10-55 Recorded in Book 43303 Page 344, O.R., December 3,1953; #3338 Grantor: Hawthorne Leo Ludiway and Helen C. Ludiway, h/w State of California Grantee: Nature of Conveyance: Grant Deed M.M. 172 Date of Conveyance: October 14,1953 (Purpose not stated) Granted for: Description: Lot 42 of Tract No.2653, as shown on map recorded in Book 31, pages 95 and 96, of Maps, in the office of the County Recorder of said County. Accepted by State of California, October 27,1953 VII\_LA\_165\_LA\_3 (4219) S.S.64th Street E.of Figueroa Street Copied by Remey, February 17,1954; Cross referenced by Ehnes 6-10-55 Recorded in Book 43303 Page 346, O.R., December 3,1953; #3339 Grantor: William Poggi and Monita R.Poggi, h/w State of California Grantee: Sature of Conveyance: Grant Deed M. M. 171 Date of Conveyance: October 8,1953 Granted for: (Furpose not stated) Description: Lot 15 of Ware Moneta Avenue and Figueroa Street Tract as shown on map recorded in Book 7, Page 81 of Maps, E-133

96 in the office of the County Recorder of said County. Accepted by State of California, October 30,1953 VII-LA-165-LA-3 (3582) N.S.51st St., E.of Figueroa Copied by Remey, February 17,1954; Cross referenced by Ehnes 6-10-55 Recorded in Book 43303 Page 372, O.R., December 3,1953; #3340 Grantor: Claudie Tate, a married woman, aka Claudia Tate Grantee: <u>State of California</u> Nature of Conveyance: Grant Deed Date of Conveyance: October 9,1953 M.M. 171 Granted for: (Furpose not stated) Description: The east 30 feet of Lot 61 and the west 10 feet of Lot 62 of Ware Moneta Avenue and Figueroa Street Tract, as shown on map recorded in Book 13, page 135 of Maps, in the office of the County Recorder of said County. Accepted by State of California, October 27,1953 VII\_LA\_165\_LA\_3 (3551) S.S.49th St., E.of Figueroa Copied by Remey, February 17,1954; Cross referenced by EHNES 6-10-55 Recorded in Book 43303 Page 374, O.R., December 3,1953; #3341 Grantor: Velma Corinne Erwin, an unmarried woman Grantee: <u>State of California</u> Nature of Conveyance: Grant Deed Date of Conveyance: October 9,1953 M.M. 171 Granted for: (Purpose not stated) Description: Lot 14 of Lennox Figueroa Street Tract, as shown on map recorded in Book 7, Page 88 of Maps, in the office of the County Recorder of said County. Accepted by State of California, October 30,1953 VII\_LA\_165\_LA\_3 (3512) N.S. of 48th St., E. of Figueroa Street Copied by Remey, February 17,1954; Cross referenced by Ehnes 6-10-55 Recorded in Book 43303 Page 376, O.R., December 3,1953; #3342 Carrie Smith, a widow, and Ethel Pierce, a married Grantor: Grantee: State of California Nature of Conveyance: Grant Deed Date of Conveyance: October 6,1953 M. M. 171 Granted for: (Purpose not stated) Lot 102 of Walnut Park, as shown on map recorded in Book 7, Page 48 of Maps, in the office of the County Recorder of said County. Description: Accepted by State of California, October 27,1953 VII-LA-165-LA-3 (3485) S.S. of 47th St., E. of Figueroa Street Copied by Remey, February 17,1954; Cross referenced by *Ehnes* 6-10-55

Recorded in Book 43303 Page 378, O.R., December 3,1953; #3343 Grantor: Wilfred Tresise and Martha Tresise, h/w State of California Grantee: Nature of Conveyance: Grant Deed M.M. 184 Date of Conveyance: October 8,1953 Granted for: <u>Public Highway Purposes</u> Description: Lot 12 of Tract No.2547, as shown on map recorded in Book 27, page 15, of Maps, in the office of the County Recorder of said County. Accepted by State of California, October 22,1953 VII\_LA\_165\_LA\_2 (5870) Sta. 742+25 - 742+72 Copied by Remey, February 17,1954; Cross referenced by KAHL 9-8-55 Recorded in Bock 43303 Page 380, O.R., December 3,1953; #3344 Grantor: Sylvester L.Ostrom and Dorothy Francis Ostrom, h/w State of California Grantee: (MM. 195) Nature of Conveyance: Grant Deed Date of Conveyance: October 6,1953 Granted for: (Purpose not stated) The southwesterly 50 feet of the northeasterly 100 feet of Lot 1571 of Tract No.6170, as per map recorded in Book 75, pages 6 and 7, of Maps, in the office of the County Recorder of said County. Description: Accepted by State of California, October 22,1953 VII\_LA\_2\_LA\_1 (1614) S. side Del Valle St. Bet. Sale Ave. & Ponce Ave. Copied by Remey, February 17,1954; Cross referenced by IWAMOTO 8-16-55 Recorded in Book 43303 Page 338, O.R., December 3,1953; #3354 Grantor: Joseph Montano and Gloria Montano, h/w State of California Grantee: Nature of Conveyance: Grant Deed Date of Conveyance: October 6,1953 M.M. 171 Granted for: (Purpose not stated) Lot 8 of Greens Figueroa Street Tract, as shown on Description: Map recorded in Book 12, Page 44 of Maps, in the office of the County Recorder of said County. Accepted by State of California, October 30,1953 WII-LA-165-LA-3 (3500) S.S. of 47th Place E. of Figueroa Street Copied by Remey, February 17,1954; Cross referenced by Ehnes 6-10-55 Recorded in Book 43306 Page 181, O.R., December 3,1953; #3355 Grantor: Frieda Wolf, a widow State of California Conveyance: Grant Deed Grantee: Nature of Conveyance: · F.M. 12401-3 Date of Conveyance: October 9,1953 (Purpose not stated) Lot 111, of Tract No.6216, as per map recorded in Granted for: Description: Book 109, pages 47 to 50 inclusive of Maps, records of CONDITIONS NOT COPIED said County. Accepted by State of California, October 30,1953 VII\_LA\_4\_F (88) Copied by Remey, February 17,1954; Cross referenced by KAHL 9-8-55

E-133

Recorded in Book 43316 Page 164, 0.R., Dec. 4, 1953; #3342 Lawrence Earnest Liberty, a single man State of California Grantor: Grantee: Nature of Conveyance: Grant Deed M.M. 172 Date of Conveyance: Sept. 28, 1953 Granted for: (Purposes not stated) Lot 231 of Winton & McLeod's Figueroa Street Tract No. 5 as shown on map'recorded in Book 9, Page 68, of Maps, in the office of theCounty Recorder of said Description: County. Accepted by State of California, Oct. 19, 1953 VII-LA-165-LA-3 (4289) S.S. 67th Street E. of Figueroa Street Copied by Rodriguez, Febanary 17, 1954; Cross Referenced by 6-10-55 Recorded in Book 43316 Page 166, O.R., Dec. 4, 1953; #3343 Grantor: Ella D. Malry and Thomas Malry, wife and husband State of California Grantee: Nature of Conveyance: Grant Deed M.M. 171 Ehnes 6-10-55 Recorded in Book 43316 Page 159, O.R., Dec. 4, 1953; #3344 Grantor: Anna M. Harris and Wayne M. Harris, w/h, Charles J. DeLisle and Harriet K. DeLisle, h/w, and Frederick J. DeLisle and Kathleen M. DeLisle, h/w State of California Grantee: Nature of Conveyance: Grant Deed M.M. 171 Date of Conveyance: Oct. 14, 1953 (Purposes not stated) <u>PARCEL 1:</u> Lot 87 of Ware Moneta Avenue and Figueroa Street Tract, as shown on map recorded in Book 13, Granted for: Description: page 135 of Maps, in the office of the County Recorder of said County. PARCEL 2: An easement over the east 3.5 feet of Lot 88 of said Ware Moneta Avenue and Figueroa Street Tract, to be used as a community driveway in conjunction with the west 3.5 feet of Lot 87 of said Tract, as provided in decree entered August 19, 1926, in Case No. 192871, Superior Court. A certified copy of said decree is recorded in book 5663, page 257, of Official Records. Accepted by State of Califrnia, Nov. 6, 1953 VII-LA-165-LA-3 (3562) N.S. 50th St., E. of Figueroa Copied by Rodriguez, February 17, 1954; Cross Referenced by Ehnes

Recorded in Book 43316 Page 170, O.R., Dec. 4, 1953; #3346 Margarita Layman, a widow Grantor: State of California Grantee: Nature of Conveyance: Grant Deed (MM. 195) Date of Conveyance: Oct. 2, 1953 Granted for: (Purposes not stated) The northeasterly 80 feet of Lot 3 of Tract No. 8460, as per map recorded in Book 122, pages 47 to 49 Description: inclusive, of Maps, in the office of the County Recorder of said County. Accepted by State of California, Nov. 6, 1953 VII-LA-2-LA-1 (1581) S. side Del Valle St. Bet. Fallbrook Ave. and Ponce ave. Copied by Rodriguez, February 17, 1954; Cross Referenced by IWAMOTO 8-17-55 Recorded in Book 43316 Page 174, O.R., Dec. 4, 1953; #3351 Grantor: Stanley Fred Speedy, a single man, and Ethel A. Towsley, a widow, son and mother Grantee: <u>State of California</u> Nature of Conveyance; Grant Deed <u>M.M. 172</u> Date of Conveyance: Oct. 15, 1953 Granted for: (Purposes mot stated) Description: Lot 25 of Winton & McLeodis Figueroa Street Tract N Lot 25 of Winton & McLeod's Figueroa Street Tract No. 5, as shown on map recorded in Book 9, page 68, of Description: Maps, in the office of the County Recorder ofsaid County. Accepted by State of California, Oct. 27, 1953 VII-LA-165-LA-3 (4225) N.S. 65th St. E. of Figueroa Street Copied by Rodriguez, February 17, 1954; Cross Referenced by *Ehnes* 6-10-55 Recorded in Book 43316 Page 176, 0.R., Dec. 4, 1953; #3352 Grantor: Harry Stepanian and Mary Stepanian, h/w Grantee: <u>State of California</u> Nature of Conveyance: Grant Grant Deed M.M. 171 Date of Conveyance: Oct. 8, 1953 Granted for: (Purposes not stated) The west one-half of Lot 76 and the east one-half of Description: Lot 77 of Lennox Figueroa Street Tract, as shown on map recorded in Book 7, Page 88 of Maps, in the office of the County Recorder of said County. Accepted by State of California, Oct. 19, 1953 VII-LA-165-LA-3 (3538) N.S. of 49th St., E.of Figueroa Copied by Rodriguez, February 17, 1954; Cross Referenced by Ennes 6-10-55 Recorded in Book 43316 Page 178, O.R., Dec. 4, 1953; #3353 Grantor: Lora I. Sharp a widow, and Lois E. Dutcher, a widow Grantee: <u>State of California</u> Nature of Conveyance: Grant Deed M.M. 171 Oct. 20, 1953 Date of Conveyance: (Purposes not stated) Lot 47 of Lennox Figueroa Street Tract as shown on map recorded in Book 6, Page 140 of Maps, in the Granted for: Description: Accepted by State of California, Nov. 6; 1953 VII-LA-165-LA-3 (3530) S.S. of 48th St., E. of Figueroa Street Copied by Rodriguez, February 17, 1954; Cross Referenced by Ehnes 6-10-55 E-133

100 Recorded in Book 43316 Page 180, O.R., Dec. 4, 1953; #3354 Grantor: Calvin H. Shields and Evelyn E. Shields, h/w Grantee: <u>State of California</u> Nature of Conveyance: Grant Deed (MM. 188) Date of Conveyance: Sept. 21, 1953 Granted for: (Purposes not stated) Description: Lot 7 of Myers and Kulli's Eagle Rock: Tract, as per map recorded in Book 9, page 53, of Maps of said County. Accepted by State of California, Oct. 22, 1953 VII-LA-161-LA (932) Copied by Rodriguez, February 17, 1954; Cross Referenced by IWAMOTO 7-25-55 Recorded in Book 43316 Page 182, O.R., Dec. 4, 1953; #3355 Grantor: George Mathieu and Margaret Mathieu, h/w Grantee: <u>State of California</u> Nature of Conveyance: Grant Deed (FM. 11786-1) Date of Conveyance: Oct. 20, 1953 (Purposes not stated) Lot 58 of Tract No. 13211, as shown on map recorded in Book 270, Page 14 of Maps, in the office of the County Recorder of mid County. Granted for: Description: Conditions not copied. Accepted by State of California, Nov. 6, 1953 VII-LA-26-B (421) Copied by Rodriguez, February 17, 1954; Cross Referenced by IWAMOTO 8-12-55 Recorded in Book 43335 Page 171, O.R., December 8,1953; #3147 Grantor: Lucille B.Terry, a single woman Grantee: <u>State of California</u> Nature of Conveyance: Grant Deed M.M. 172 Date of Conveyance: October 20,1953 (Furpose not stated) Lot 358 of Winton & McLeod's Figueroa Street Tract No. Granted for: Description: 5, as shown on map recorded in Book 9, page 68, of Maps, in the office of the County Recorder of said County. Accepted by State of California, November 6,1953 VII\_KA\_165\_LA\_3 (4323) N.S.69th St., E.of Figueroa Street Copied by Remey, February 18,1954; Cross referenced by *Ehnes* 6-10-55 Recorded in Book 43335 Page 185, O.R., December 8,1953; #3148 Grantor: Vincent Horak and Emma Horak, h/w Grantee: <u>State of California</u> Nature of Conveyance: Grant Deed Date of Conveyance: September 16,1953 Granted for: (Purpose not stated) M.M. 172 Description: Lot 198 of Winton & McLeod's Figueroa Street Tract No. 5 as shown on map recorded in Book 9, Page 68, of Maps, in the office of the County Recorder of said County. Accepted by State of California, September 29,1953 VII\_LA\_165\_LA\_3 (4279) N.S.67th Street E.of Figueroa Street Copied by Remey, February 18,1954; Cross referenced by Ehnes 5-10-55

Recorded in Bock 43335 Page 196, O.R., December 8,1953; #3149 Grantor: McKinley Gibbs and Doris Gibbs, h/w Grantee: <u>State of California</u> Nature of Conveyance: Grant Deed M.M. 172 1 Date of Conveyance: October 8,1953 Granted for: (Purpose not stated) Lot 173 of Winton & McLeod's Figueroa Street Tract No. 5 as shown on map recorded in Book 9, Page 68, of Description: Maps, in the office of the County Recorder of said County. Accepted by State of California, October 27, **b953** VII\_LA\_165\_LA\_3 (4270) S.S.66th Street E.of Figueroa Street Copied by Remey, February 18,1954; Cross referenced by *Ehnes* 6-10-55 Recorded in Book 43335 Page 206, O.R., December 8,1953; #3150 Grantor: Ruby W.Watkins, a married woman, as her own and separate property State of California Grantee: Nature of Conveyance: Grant Deed M.M. 171 Date of Conveyance: October 6,1953 Granted forP (Purpose not stated) The west one-half of Lot 71 and the east one-half of Description: Lot 72 of Lennox Figueroa Street Tract, as shown on map recorded in Book 7, Page 88 of Maps, in the office of the County Recorder of said County. Accepted by State of California, October 22,1953 VII-LA-165-LA-3 (3533) N.S. of 49th St., E. of Figueroa Street Copied by Remey, February 18,1954; Cross referenced by Ehnes 6-10-55 Recorded in Book 43331 Page 378, O.R., December 8,1953; #3151 Grantor: Robert Lee Clayton and Ruth Clayton, h/w Grantee: <u>State of California</u> Nature of Conveyance: Grant Deed M.M. 171 Date of Conveyance: September 21,1953 Granted for: (Purpose not stated) Description: Lot 16 of Gus Hillman's Moneta Ave. Tract, as shown on map recorded in Book 8, Page 9 of Maps, in the office of the County Recorder of said County. Accepted by State of California, October 27,1953 VII-LA-165-LA-3 (3504) S.S. of 47th Pl., E. of Figueroa Copied by Remey, February 18,1954; Cross referenced by EHNES 6-10-55 Recorded in Book 43331 Page 380, O.R., December 8,1953; #3152 Fannie Smith, a widow Grantor: Grantee: State of California Nature of Conveyance: Grant Deed Date of Conveyance: October 6,1953 M.M. 171 (Purpose not stated) Lot 9 of Greens Figueroa Street Tract, as shown on Granted for: Description: map recorded in Book 12, Page 44 of Maps, in the office of the County Recorder of said County. Accepted by State of California, October 27,1953 VII-LA-165-LA-3 (3501) S. S. of 47th Place E. of Figueroa Street Copied by Remey, February 18,1954; Cross referenced by Ehnes 6-10-55 E-133

102 Recorded in Book 43331 Page 382, O.R., December 8,1953; #3153 Pascual Martinez and Rosa M. Martinez, h/w Grantor: Grantee: State of California Nature of Conveyance: Grant Deed Date of Conveyance: October 8,1953 M. M. 171 (Purpose not stated) Lot 103 of Walnut Park, as shown on map recorded in Granted for: Description: Book 7, Page 48 of Maps, in the office of the County Recorder of said County. Accepted by State of California, November 6,1953 VII\_LA\_165\_LA\_3 (3490) N.S. of 47th Place E. of Figueroa Street Copied by Remey, February 18,1954; Cross referenced by Ehnes 6-10-55 Recorded in Book 43331 Page 384, O.R., December 8,1953; #3154 Grantor: Eva Phillips Detlefsen, a widow Grantee: <u>State of California</u> Nature of Conveyance: Grant Deed Date of Conveyance: October 1,1953 Granted for: (Purpose not stated) Description: Lot 137 of Walnut Park as shown on map recorded in Book 8, page 80 of Maps, in the office of the County Recorden of said County Recorder of said County. -Accepted by State of California, November 6,1953 VII\_LA\_165\_LA\_3 (3421) N.S. of 45th St., E. of Figueroa Copied by Remey, February 18,1954; Cross referenced by Ehnes 6-10-55 Recorded in Book 43331 Page 386, O.R., December 8,1953; #3155 Grantor: Don Eliot and Duval Eliot, h/w Grantee: <u>State of California</u> Nature of Conveyance: Grant Deed (MM. 188) Date of Conveyance: October 5,1953 Granted for: (Purpose not stated) Lot 13 of Tract No.11572, as per map recorded in Book 211, pages 23 and 24, of Maps of said County. Accepted by State of California, October **30**,1953 Description: VII\_LA\_161\_LA (992) Copied by Remey, February 18,1954; Cross referenced by IWAMOTO 7-25-55. Recorded in Book 43331 Page 388, 6.R., December 8,1953; #3156 Grantor: Constance Hopkins Mascarello and Henry Joseph Mascarello, h/w, Catherine Hopkins Woodward and Dana Whitney Woodward, h/w, and Winfield Coburn Hopkins and Sarah Louise Hopkins, h/w State of California Grantee: Nature of Conveyance: Grant Deed Date of Conveyance: October 7,1953 M, B. 143-91-92 Granted for: (Furpose not stated) Description: Lot 18 of Tract No.10006, as per map recorded in Book 143, pages 91 and 92, of Maps, records of said County. Accepted by State of California,October 30,1953 VII\_LA\_158\_LA\_1 (1161) Sta.79+30 to 79+60 Lt. Copied by Remey, February 18,1954; Cross referenced by KAHL 9-8-55

~**E-133** 

Recorded in Book 43331 Page 392, C.R., December 8,1953; #3157 Walter McCormick and Agnes McCormick, h/w Grantor: State of California Grantee: (MM. 155) Nature of Conveyance: Grant Deed Date of Conveyance: October 21,1953 Granted for: (Purpose not stated) That portion of Section 21, Township 1 South, Range 11 West, S.B.B.& M., described as follows: Beginning Description: at a point in the easterly line of Tract No.10776, as per map recorded in Book 185, pages 47 and 48, of Maps, in the office of the County Recorder of said County, distant thereon South 429.25 feet from the northeast corner of said Tract No.10776; thence N.89°52' E., 467.60 feet, more or less along a line which is parallel with the south line of Tract No.8121 of said Tract No.10776; thence N.89°52° E., 467.60 feet, more or less along a line which is parallel with the south line of Tract No.8171, as per map recorded in Book 93, page 9, of said Maps, to a point in a line which is parallel with and 15 feet, measured at right angles, Northwesterly from the northwesterly line of Meeker Road, 40 feet wide; thence S.15°38' W., paralleling said northwesterly line of said Meeker Road, 52.75 feet; thence S.89°52'W., 453.44 feet, more or less, along a line parallel with the south line of said Tract No.8171, to a point in the easterly line of aforesaid Tract No.10776; thence North along said easterly line, 50.75 feet to the point of beginning. the point of beginning. Accepted by State of California, November 6,1953 VII-LA-26- El Mte (1484) On Meeker Copied by Remey, February 18,1954; Cross referenced by IWAMOTO 8-3-55. Recorded in Book 43331 Page 394, O.R., December 8,1953; #3158 Grantor: Maud E.Morris, an unmarried woman Grantee: <u>State of California</u> Nature of Conveyance: Grant Deed (MM. 196) Date of Conveyance: October 19,1953 (Purpose not stated) Granted for: The southeasterly 50.00 feet of Lot 2 in Block B of Tract No. 10882, as shown on map recorded in Book 188, Description: Pages 49 and 50, of Maps, in the office of the County Recorder of said County. Accepted by State of California, October 27,1953 VII-LA-26-E (1538) On Lansdale Copied by Remey, February 18,1954; Cross referenced by IWAMOTO 8-30-55 Recorded in Book 43347 Page 110, O.R., Dec. 9, 1953; #2206 State of California Grantor: Grantee: <u>Shell Oil Company, a/c</u> Nature of Conveyance: Grant Deed M.M. 150 Date of Conveyance: Nov. 30, 1953 Granted for: (Purposes not stated) That portion of Lot 7 of the Galpin Tract, in the County of Los Angeles, City of Los Angeles, as recorded in Book 5 Page 400 of Miscellaneous Records. Description: That portion of Tract 6156 as per map recorded in Book 173 Page 31, of Maps of said County. and that portion of Block 9 of the Nichol's Additional to west Les Angeles, in the County of Los Angeles as precorded in Book 3 Page 569 of Miscellaneous Records. Included within the following described boundaries: Beginning at the most northerly corner of said Lot 7 of the Galping Tract, thence southwesterly along the northwesterly/of said Lot 7 to the most westerly corner of said Lot 7, thence southwesterly along the northwesterly line of said Tract 6156 to the most westerly corner of said Tract, thence southwesterly along the northwesterly **E-133** 

103 🖗

line of the point of said Elock 9 of Nichol's addition last described in deed to the State of California Recorded July 23, 1951, in book 36822 Page 10 of Official Records, to the most westerly corner thereof, thence Southwesterly along the northwesterly line of that portion of said Elock 9 of Nichol's Addition first described in daid deed to the State of California to the most westerly corner thereof, thence southwesterly along the northwesterly line of thatportion of said Elock 9 of Nichol's Addition described in deed to the State of California recorded August 25, 1948 in Book 28083 Page 213 of Official Records, to the most westerly corner thereof, thence southwesterly along the northwesterly line of thatportion said Elock 9 of Nichol's Addition described in deed to the State of California, recorded Oct. 10, 1950 in Book 34522 Page 26 Official Records, to a point on the southeasterly line of Lot 52 of the Subdivision of the lands of St Paul's School in the County of Los Angeles as recorded in Book 52 Page 85 of Miscellaneous Records said last mentioned point being distant along said southeasterly line 38.24 feet southwesterly from the most easterly corner of said Lot 52, thence N. 53°50' E. In a direct line to a point on the southwesterly line of saidportion flock 9 of Nichol's Addition first described in daid deed to the State of California Recorded in Book 36822 Page 10 of Official Records, **said** last mentioned \_\_\_\_\_\_\_ point being distante 49.10 feet southeasterly from the most westerly corner of saidportion flock 9 said described in said deed, thence northeasterly along a tangent curve concave northwesterly and having a radius of 388 feet through an angle of 15'18'56" an arc distance of 103.72 feet to a point on the northeasterly line of said Lot 7 of the Galpin\_ Tract, said last mentioned point being distant: 145.39 feet southeasterly from said most northerly corner of Lot 7, thence northwesterly along said northeasterly line of Lot 7, a distance of 145.39 feet to the point of beginning; conditions not co

SUBJECT TO restrictions, reservations, and easement of record. No. Conditions, Covenants, rights & restrictions. Gopied by Rodriguez, February 18, 1954; Cross Referenced by

> Ehne's 5-11-55

Recorded in Book 43355 Page 298, O.R., December 10,1953; #2712 Grantor: The Atchison, Topeka and Santa Fe Railway Company, a corp. hereinafter called "Santa Fe" Grantee: State of California

Grantee: <u>State of California</u> Nature of Conveyance: Easement (MM. 144)

Date of Conveyance: September 24,1953 Granted for: <u>Highway Overhead Bridge</u>

Three parcels of land situate in the County of Los Angeles, State of California, being a portion of Lots 75 and 76, Rancho Laguna (so-called), in Rancho San Antonio, as shown on map Entitled "Map of Rancho Laguna" filed as Exhibit "A" in Case No.B-25296 of Superior

Court of said County, and recorded in Book 6387, page 1, et seq., Deeds, Records of said County, said parcels being more particularly described as follows:

PARCEL 1: Commencing at the intersection of the northerly line of Sheila Street, as described in deed to said County, recorded in Book 3927, Page 83, Official Records of said County, with the southeasterly line of said Lot 76; thence along said northerly line North 68°00'11" West 257.31 feet; thence North 17°32'07" East 113.34 feet; thence North 14°19'50" East 105.76 feet to a point in the southerly line of that celtain 17 foot wide strip of land conveyed to The Atchison, Topeka and Santa Fe Railway Company, et al., as secondly described in Deed recorded in Book 3891, Page 224, Official Records of said County, which point is the True Point of Beginning of this description; thence along said southerly line South 68°00'1]" East

Description:

275.03 feet; thence North 17°42'21" East 17.05 feet to northerly line of said 17' strip; thence along last said northerly line North 68°00'11" West 276.04 feet; thence South 14°19'50" West 17.15 feet more or less to the True Point of Beginning. Containing 0.11 of an acre, more or less.

PARCEL 2: Beginning at the True Point of Beginning of above described Parcel 1, being also a point in the northerly line of the 14 foot wide strip of land described "Eighth" in deed recorded in Book 6066, Page 275, Official Records of said County; thence along said northerly line, being also the southerly line of said Parcel 1, South 68°00'll" East 275.03 Feet; thence South 17°42'21" West 14.04 feet to the southerly line of said 14 foot strip; thence along said southerly line North 68°00'll" West 274.19 feet to the southerly line of said parcel 1; thence along said prolongation North 14°19'50" East 14.13 feet to the point of beginning. Containing an area of 0.09 of an acre.
PARCEL 3: Beginning at the northwesterly corner of above described Farcel 1, being a point in the southerly line of said Parcel 1. South 68°666, Page 275, Official Records of said County; thence along said southerly line being also the northerly line of said Parcel 1. South 68°666, Page 275, Official Records of said County; thence along said southerly line being also the northerly line of said Parcel 1. South 68°00'll" East 276.04 feet; thence North 17°42'21" East 14.04 feet to the northerly line of said 14 foot strip; thence along said northerly line of said 14 foot strip; thence along said southerly line North 68°00'll" West 276688 feet to the northerly prolongation of the westerly line of said Parcel 1; thence along said northerly line North 68°00'll" West 276688 feet to the northerly prolongation South 14°19'50" West 14.13 feet to the point of beginning. Containing 0.09 of an acre, more or less. CONDITIONS NOT COPIED

SUBJECT TO: the express conditions subsequent following: 1. That the hereinabove described parcels of land shall be used by the State for no other purpose than for the erection, construction, use and maintenance of a highway overhead bridge thereover. 2. That if said parcels of land are not entered upon and appropriated by State within a period of two years from the date hereof this instrument shall be null and void. OTHER CONDITIONS NOT COPIED Accepted by State of California, November 16,1953 VII-LA-167-B

Copied by Remey, Feb. 19, 1954; Cross referenced by IWAMOTO 9-16-55

Recorded in Book 43355 Page 281, O.R., December 10,1953; #2713 Grantor: Los Angeles & Salt Lake Railroad Company, a corp. and its Lessee, Union Pacific Railroad Company, a corp. hereinafter collectively called "Union Pacific"

Grantee: <u>State of California</u> Nature of Conveyance: Easement (MM. 144) Date of Conveyance: November 5,1953 Granted for: <u>Highway Ovenhead Bridge</u> Description: Three parcels of land situated in the County of Los

Three parcels of land situated in the County of Los Angeles, State of California, being portions of Lot 76, Rancho Laguna (so-called), in Rancho San Antonio, as shown on map entitled "Map of Rancho Laguna" filed as Exhibit "A" in Case No.B-25296 of Superior Court

as shown on map entitled "Map of Rancho Laguna" filed as Exhibit "A" in Case No.B-25296 of Superior Court of said County, and recorded in Book 6387, Page 1, et seq., Deeds, Records of said County, said parcels being more particularly described as follows:

PARCEL 1: Commencing at the intersection of the northerly line of Sheila Street, as described in deed to said County, recorded in Book 3927, P age 83, Official Records of said County, with the southeasterly line of said Lot 76; thence along said northerly line North 68°00'll" West 257.31 feet; thence North 17°32'07" East 113.34 feet; thence North 14°19'50" East 105.76 feet to a point in the southerly line of that certain 17 foot wide strip of land conveyed to The Atchison, Topeka and Santa Fe Railway Company, et al., as

E -133

secondly described in Deed recorded in Book 3691, Page 224, Official Records of said County, which point is the True Foint of Beginning of this description; thence along said southerly line South 68°00<sup>11</sup>" East 275.03 feet; thence North 17°42'21" East 17.05 feet to the northerly line of said 17°strip; thence along last said northerly line North 68°00<sup>11</sup>" West 276.04 feet; thence South 14°19'50" West 17.15 feet more or less to the True Point of Beginning. Containing 0.11 of an acre, more or less. PARCEL 2: Beginning at the True Foint of Beginning of above deecribed Fercel 1, being also a point in the northerly line of the 14 foot wide strip of land described "Eighth" in deed recorded in Book 6066; Page 275, Official Records of said County; thence along said northerly line, being also the southerly line of said Parcel 1, South 68°00'11" East 275.03 feet; thence South 17°42'21" West 14.04 feet to the southerly line of said 14 foot strip; thence along said southerly line.North 68°00'11" West 274 .19 feet to the southerly prolongation of the westerly line of said Parcel 1; thence along said prolongation North 14°51'50" East 14.13 feet to the point of beginning. Containing an area of 0.09 of an acre. <u>PARCEL 3</u>: Beginning at the northwesterly corner of above described strip of land described "Seventh" in deed recorded in Book 6066, Page 275, Official Records of said County; thence along said southerly line being also the northerly line of said Parcel 1, South 68°00'11" East 276.04 feet; thence North 17°42'21" East 14.04 feet to the northerly line of said Parcel 1; thence along said prolongation South 14°19'50" West 14.13 feet to the northerly prolongation of the westerly line of said Parcel 1; thence along said prolongation South 14°19'50" West 14.13 feet to the northerly prolongation of the restrip 11" 276.38 feet to the northerly prolongation of the restrip 10" West 14.13 feet to the point of Degining. Containing 0.09 of an acre, more or less. CONDITIONS NOT COPIED SUBJECT TO: the express conditions

Copied by Remey, Feb.19,1954; Cross referenced by WAMOTO 9-16-55

Recorded in Book 43355 Page 248, O.R., December 10,1953; #2714 Grantor: William A.Johannsen and Louise M.Johannsen, h/w Grantee: <u>State of California</u> Mature of Conveyance: Grant Deed (CS.B-613-4) Date of Conveyance: October 6,1953 Granted for: <u>Public Highway Purposes</u> Description: That **pottion** of the east 10 acres of the Southwest 1/4 of the Southeast 1/4 of Section 7, Township 4 South, Range 11 West, in the Rancho Los Coyotes, in said County, described as follows: Beginning at the intersection of the southerly line of said Section 7 with the westerly line of said east 10 acres: thence along said westerly Hine, N.0°21<sup>5</sup>53" W., 52.74 feet to a curve concave Nor therly and having a radius of 19,947 feet; thence Easterly along said curve, from a tangent that bears N.38°25<sup>5</sup>59" E., through an angle of 0°31<sup>5</sup>01", a distance of 179.97 feet; thence tangent to said curve, N.87°54<sup>5</sup>88" E. 150.13 feet to the easterly line of said east 10

N.87°54'58" E., 150.13 feet to the easterly line of said east 10 acres; thence along said easterly line, S.0°21'53" E., 60.38 feet to said southerly line; thence along said southerly line, S.89°22 58" W., 330.00 feet to the point of beginning. EXCEPT therefrom

that portion of the above-described land included within the lines of the West 1/2 of the East 1/2 of the Southwest 1/4 of the South-east 1/4 of said Section 7. SLSO EXCEPTING the southerly 30 feet of the remainder of said land as reserved for roads, railroads and ditches, in deed from the Stearns Ranchos Company, to J.W.Miller, recorded in Book 805, page 218 of Deeds, records of said County. CONDITIONS NOT COPIED The grantor further understands that the present intention of the grantee is to construct and maintain a public highway on the lands hereby conveyed in fee. Accepted by State of California, October 30,1953 VII\_LA\_178\_A (132) Copied by Remey, Feb. 19, 1954; Cross referenced by IWAMOTO 8-16-55 Recorded in Book 43385 Page 73, O.R., Dec. 14, 1953; Grantor: John Cunningham and May F. Cunningham, h/w #3160 State of California Grantee: Nature of Conveyance: Grant Deed Date of Conveyance: October 28, 1953 M.M. 172 (Purpose not stated) Lot 175 of Winton & McLeod's Figueroa Street Tract No. 5 as shown on map recorded in Book 9, Page 68 Granted for: Description: of Maps, in the office of the County Recorder of said County. Accepted by State of California, Nov. 16, 1953 VII-LA-165-LA-3 (4268) S.S. 66th Street E. of Figueroa Street Copied by Willett, Feb. 19, 1954; Cross Referenced by Ehnes Ehnes 6-10-55 Recorded in Book 43385 Page 71, O.R., Dec. 14, 1953; #3161 Grantor: Harry Gibson and Elizabeth Gibson, h/w Grantor: Harry Gibson and Elizabeth Gibson, n/W Grantee: <u>State of California</u> Nature of Conveyance: Grant Deed Date of Conveyance: October 8, 1953 M.M.172 Granted for: (Purpose not stated) Description: Lot 10 of Tract No. 8032 as shown on map recorded in Book 119, pages 17 to 19 incl., of Maps, in the office of the County Recorder of said County. Accepted by State of California, Nov. 6, 1953 VII-LA-165-LA-3 (4160) S.S. Gage Avenue E. of Figueroa Street Copied by Willett, Feb. 19, 1954; Cross Referenced by Ehres 6-10-55 Recorded in Book 43385 Page 69, O.R., Dec. 14, 1953; #3162 Grantor: Ralph M. Davis and Lucretia B. Davis, h/w, and Mamie E. Davis, a single woman, their daughter, all as joint tenants State of California Grantee: Nature of Conveyance: Grant Deed Date of Conveyance: October 16, 1953 M. M. 171 Granted for: (Purpose not stated) Lot 11 of Ware Moneta Avenue and Figueroa Street Tract, as shown on map recorded in Book 7, Page 81 of Maps, in the office of the County Recorder of Description: said County. Accepted by State of California, Nov. 16, 1953 VII-LA-165-LA-3 (3586) N.S. 51st St., E. of Figueroa Copied by Willett, Feb. 19, 1954; Cross Referenced by EHNES 6-10-55

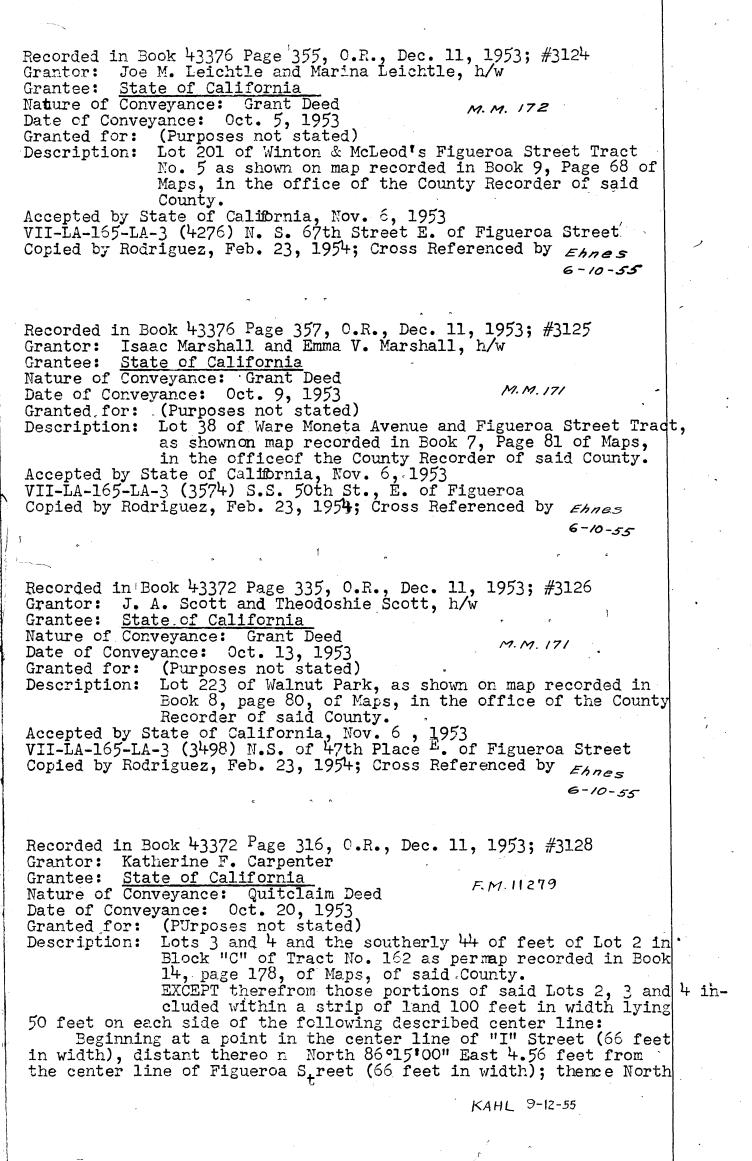
E-133 ~

Recorded in Book 43385 Page 75, O.R., Dec. 14, 1953; #3163 Grantor: Harry T. O'Shea, a married man, and Bertha P. Shea, a single woman, father and daughter, and Delma D. O'Shea, wife of Harry T. O'Shea State of California Grantee: Nature of Conveyance: Grant Deed M.M. 184 Date of Conveyance: October 1, 1953 Granted for: (Purpose not stated) Description: Lot 7 of Tract No. 2547, as shown on map recorded in Book 27, page 15, of Maps, in the office of the County Recorder of said County. Accepted by State of California, November 6, 1953 VII-LA-165-LA-2 (5878) Sta. 739+10-740+35 Copied by Willett, Feb. 23, 1954; Gross Referenced by KAHL 9-8-55 Recorded in Book 43385 Page 203, O.R. Dec. 14, 1953; #3164 Grantor: Elva Earnhard, a widow, also known as Elva Earnhart, a widow Grantee: <u>State of California</u> Nature of Conveyance: Grant Deed (FM.11786-1) Date of Conveyance: October 15, 1953 Granted for: <u>Freeway and adjacent frontage road</u> Description: The northwesterly 60.00 feet of Lot 19 in Block B of Tract No. 11007, as shown on map recorded in Book 193, pages 22 and 23, of Maps, in the office of the County Recorder of said County. EXCEPTING all precious metals and ores as reserved in the deed of partition of the Rancho La Puente between William Workman and John Rowland, recorded in Book 10, page 39, et seq., of Deeds, in the office of said County Recorder. This conveyance is made for the purposes of a freeway and adjacent frontage road. and the yran tor thereby tries and triin which exterthe CONDITIONS NOT COPIED. The grantor further understands that the present intention of the grantee is to construct and maintain a public highway on the lands hereby conveyed in fee. Accepted by State of California, November 6, 1953 VII-LA-26-B (636) Baldwin Park Ave. Copied by Willett, Feb. 23, 1954; Cross Referenced by IWAMOTO 8-10-55 Recorded in Book 43385 Page 79, O.R., Dec. 14, 1953; **#31**65 Grantor: Southern California Gas Company Grantee: <u>State of California</u> F. M. 20022 Nature of Conveyance: Grant Deed Date of Conveyance: Grant Deed Date of Conveyance: September 16, 1953 Granted for: <u>Freeway and adjacent frontage road</u> Description: <u>PARCEL 1</u>: Lot 20 and the westerly half of Lot 18 in Block L of the Aliso Tract, as shown on map recorded in Book 4, pages 12 and 13 of miscellaneous Records, in the office of the County Recorder of M\_M\_145 said County. said County. <u>PARCEL 2</u>: That portion of Lot 1 of Tract No. 11189, as shown on map recorded in Book 201, pages 1 and 2, of Maps in said County, included within the following described lines: Beginning at the northwesterly corner of said Block L; thence along the northerly line of said block, S. 81°01'56" E., 90.72 feet; thence S. 53° 53' 47" W., 14.16 feet; thence S. 8°49'35" W., 128.43 feet to the southerly line of said Lot 18; thence along said southerly line and the southerly line of said Lot 20, N. 80°59'09" W., 80.84 feet KAHL 9-8-55 E--133\_

to the southwesterly corner of said Lot 20; thence along the westerly line of said Lot 20, N. 8° 53' 17" E., 138.39 feet to said point of beginning. This conveyance is made for the purposes of a freeway and adjacent frontage road. SUBJECT TO: General and special City and County taxes for the fiscal year 1953-54, a lien not yet payable. The grantor further understands that the present intention of the grantee is to construct and maintain a public highway on the lands hereby conveyed in fee. Conditions not copied. Accepted by the State of California, September 28, 1953 VII--LA-2-LA-6 (b) (196) Commercial & Vignes Copied by Willett, Feb. 23, 1954; Cross Referenced by Recorded in Book 43376 Page 350, O.R., Dec. 11, 1953; #3122 Grantor: Frederick J. F. Leaf and Frances Leaf, h/w Grantee: State of Colifornia State of California Grantee: Nature of Conveyance: Grant Deed (CS, B-613-4)Date of Conveyance: Sept. 30, 1953 Granted for: <u>Public Highway Purposes</u> Description: That portion of the northeast quarter of the north-east quarter of Section 18, T. 4 S., R. 11 W., in the Rancho Los Coyotes, in said County, described as follows: Beginning at a point in the northerly line of said section, distant thereon S. 89°22'58" W., 1265.07 feet from the northeast corner of said section, said point being in the northerly prolongation of the westerly line of the land described in deed to Albert Brown, recorded in Book 5248, page 180 of Official Records; there along said production and along said vesterly line S. 0°201 thence along said proongation and along said westerly line, S. 0°20' 22" E., 44.26 feet; thence S. 87°54'58" W., 54.96 feet to the west-erly line of the northeast quarter of the northeast quarter of said section; thence along last said westerly line, N. 0°20'22" W., 45.67 feet to said northerly line; thence along said northerly line, N. 89°22'58" E., 54.93 feet to the point of beginning. The grantor further understands that the present intention of the grantee is to construct and maintain a public hthway on the lands hereby conveyed in fee. Accepted by State of California, Nov. 5, 1953 VII-LA-178-A (111) Copied by Rodriguez, Feb. 23, 1954; Cross Referenced by IWAMOTO 8-16-55 Recorded in Book 43376 Page 353, O.R., Dec. 11, 1953; #3123 Grantor: Domenico Pomatto and/Pomatto, h/w Grantee: <u>State of California</u> (MM. 166) Nature of Conveyance: Grant Deed Date of Conveyance: Oct. 15, 1953 (Purposes not stated) Lot 7 in Block 4 of Tract No. 11858, as shown on map recorded in Book 220, Pages 43 and 44 of Maps, in the office of the County Recorder of said County. EXCEPT the northerly 45 feet. Granted for: Description: Accepted by State of California, Nov. 6, 1953; VII-LA-167-A (1494) N. Side Summerdale Copied by Rodriguez, Feb. 23, 1954; Cross Referenced by IWAMOTO 8-18-55

°,

E-133



8°14'58" West a distance of 272.43, as conveyed to the City of Los Angeles, by deed recorded in Bock 16402, page 366, of Official Re-cords of said County.

ALSO EXCEPTING that portion of Lot 4 bounded and described as follows:

Beginning at the point of intersection of the southerly line of said Lot 4 with the westerly line of the 100-foot strip of land above described; thence Northerly along said, westerly line 100 feet; thence Southwesterly in a direct line a distance of 13.58 feet to a point in said Southerly line of Lot 4, distant thereon 10 feet Westerly from said point of beginning; thence Easterly along said southerly line to the point of beginning, as conveyed to the City of Los Angeles by the last above-mentioned deed. Accepted by State of California, Oct. 22, 1953 WII-LA-165-LA-1 (7076-A)

Copied by Rodriguez, Feb. 23, 1954; Cross Referenced by

Recorded in Book 43372 Page 355, O.R., Dec. 11, 1953; #3129 Grantor: Olga R. Fleming and John L. Fleming, w/h

Grantee: <u>State of Calfornia</u> Nature of Conveyance: Grant Deed Date of C onveyance: June **18**, **1953** 

Description:

Granted for: (Purposes not stated)

Lots 3 and 4 and the southerly 44 feet of Lot 2 in Block "C" of Tract No. 162 as per map recorded in Book 14, page 178, of Maps, of said County. EXCEPT therefrom those portions of said Lots 2,3 and 4 included within a strip of land 100 feet in width

- F.M. 11279

lying 50 feet on each side of the following described center line: Beginning at a point in the center line of "I" Street (66 feet in width), distant thereon North 86°15'00" East 4.56 feet from the center line of Figueroa Street (66 feet in width); thence North 8°14'58" West a distance of 272.43 feet; as conveyed to the City of Los Angeles, by deed recorded in Book 16402, page 366, of Official Records.

ALSO EXCEPTING that portion of Lot 4 bounded and described as follows:

Beginning at the point of intersection of the southerly line of said Lot 4 with the westerly line of the 100-foot strip of land above described; thence Northerly along said westerly line 10 feet; thence Southwesterly in a direct line a distance of 13.58 feet to a point insaid southerly line of Lot 4, distant thereon 10 feet Westerly from said point of beginning; thence Easterly along said southerly line to the point of beginning; conveyed to the City of LOS Angeles by the last above-mentioned deed. Accepted by State of California. July 6, 1953

Accepted by State of California, July 6, 1953 VII-LA-165-LA-1 (7076) N.W. Cor. of "I" St., and Figueroa St. Copied by Rodriguez, Feb. 23, 1954; Cross Referenced by

KAHL 9-12-55

Recorded in Book 43372 Page 408, O.R., Dec. 11, 1953; #3130 Grantor: Charles B. Throop and Doreen Throop, h/w Grantee: <u>State of California</u>, Nature of Conveyance: Grant Deed M.M. 132 Date of Conveyance: Granted for: (Parpo Oct. 15, 1953 (Parposes not stated) All that part of the Town of Minneapolis, known as the Description:

Lindley Tract, as per map showing vacation of certain streets, recorded in Book 53 of page 55 of Miscel-laneous Records of said County, described as follows:

Beginning at a point in the Southwesterly line of Parcel "B" as described in the deed from Los Angeles Trust & Savings Bank to Justin W. Dickinson, recorded in Book 1116 at page 196 of Official Records of said County, distant S. 43°29'55" E., 320 feet from the most easterly corner of Lot 13 in Block "D", of Tract No. 5037, as per map recorded in Book 53 at page 19 of Maps, of said County; thence S. 46°30'05" W., 119.94 feet; thence S. 43°29'55" E., 40 feet; thence N. 46°30'05" E., 119.94 feet to said southwesterly line of Parcel "B"; thence N. 43°29'55" W., 40 feet to the point of beginning. Said parcel of land being shown as No. 38 on Licensed Surveyor's Map recorded in Book 12 at page 8 of Record of Surveys, of said County. County. Accepted by State of California; Nov. 5, 1953 VII-LA-162-LA-(48) Perlita Ave., E. of Fletcher Drive Copied by Rodriguez, Feb. 23, 1954; Cross Referenced by *Ehnes* 4-28-55 Recorded in Book 43372 Page 264, O.R., Dec. 11, 1953; #3131 Grantor: Gladys A. Thomas Culbertson, also known as and who acquired title as Gladys A. Thomas, a widow <u>State of California</u> Grantee: (MM. 188) Nature of Conveyance: Grant Deed Date of Conveyance: Sept. 17, 1953 Granted for: (Purposes not stated) Description: Lot 15 of Myers and Kulli's Rock View Tract, as re corded in Book 9, page 86, of Maps of said County. Accepted by State of California, Oct. 5, 1953 as re-VII-LA-161-LA-(948) Copied by Rodriguez, Feb. 23, 1954; Cross Referenced by IWAMOTO 7-26-55. Recorded in Book 43372 Page 410, O.R., Dec. 11, 1953; #3132 Grantor: Randall W. Mays and Edna C. Mays, h/w State of California Grantee: Nature of Conveyance: Grant Deed (MM. 155) Date of Conveyance: Oct. 13, 1953 Granted for: (Purposes not stated) The easterly 75.00 feet of Lot 2 of Tract No. 10776, as shown on map recorded in Book 185, pages 47 and 48, of Maps, in the office of the County Recorder of said Description: County. Accepted by State of California, Oct. 30, 1953 VII-LA-26-EMte (1473) E. of Utah Copied by Rodriguez, Feb. 23, 1954; Cross Referenced by IWAMOTO 8-3-55. Recorded in Book 43372 Page 412, O.R., Dec. 11, 1953; #3133 Grantor: Clyde C. Sanders & Hazel C. Sanders, h/w Grantee: <u>State of California</u> Nature of Conveyance: Grant Deed Dete of Conveyance: August 17, 1953 CS.B-1786-1 Granted for: (Purposes not stated) That portion of Lot 50 of El Monte Walnut Place as per Description: map recorded in Book 6, page 104 of Maps, in the office of the County Recorder of said County, described as follows: Beginning at a point in the center line of Garvey Avenue, 100 feet wide, distant North 82°48'10" East 476.61 feet from the intersection of said center line with the northwesterly line of said lot; thence North 7°11'50" West 200 feet; thence North 82°48'10" East 75 feet; thence South 7°11'50" East 200 feet to said center line of Garvey Avenue; thence along said center line South 82°48'10" West 75 feet to the point of beginning. EXCEPT the southeasterly 50 feet of said land within said Garvey Avenue. Accepted by State of California, Oct. 27, 1953 VII-LA-26-B (733) Copied by Rodriguez, Feb. 23, 1954; Cross Referenced by Gancia 8-24-54 Recorded in Book 43372 Page 414, O.R., Dec. 11, 1953 Grantor: Joe Capalbo and Maria Capalbo, h/w, as j/t Dec. 11, 1953; #3134 State of California Grantee: F.M. 10575 Nature of Conveyance: Easement Date of Conveyance: Ost. 13, 1953; Granted for: Public Highway slopes and drainage purposes Description: That portion of Lot 18 of Tract No. 5111, as per map Description: That portion of Lot 18 of Tract No. 5111, as per map recorded in Bock 68, page 74 of Maps, records of said County, described as follows: Beginning at the intersection of the easterly line of said Lot 18 with the northeasterly line of the easement to State of California described in deed recorded in Book 11884, page 47 of Official Records of said County; thence Northwesterly along said northeasterly line to a line parallel with and distance 60.00 feet Northwesterly, measured along said northeasterly line, from said easterly line of Lot 18; thence Northerly along said parallel lineto a line parallel with and distant Northeasterly 5.00 feet, measured at right angles, from said northeasterly line; thence Southeasterly along said second-mentioned parallel line to the easterly line of Lot 18; thence Southerly along said easterly line to the point of beginning. Conditions not copied. Accepted by State of California, Oct. 30, 1953 VII-IA-9-A-(719) NE/S Sta. 672+00 to Sta. 672+60 (Approx.) Copied by Rodriguez, Feb. 23, 1954; Cross Referenced by or Ehnes 8-4-55 Recorded in Book 43372 Page 417, C.R., Dec. 11, 1953; #3135 William O. Leach, et úx. Also known as W. O. Leach and Edith O. Leach, h/w Grantor: State of California Grantee: Nature of Conveyance: Grant Deed Date of Conveyance: Oct. 30, 1953 Granted for: <u>Public Highway Purposes</u> Description: That portion of Lot 1 in Block "B" of Crescenta Canada, as per map recorded in Book 5, pages 574 and 575 of Miscellaneous Records of said County, lying Northeast-erly of a line parallel with and distant Southwesterly 50.00 feet, measured at right angles, from the center line of Foothill Boulevard (formerly Michigan Avenue) 66.00 feet wide, as shown on County Surveyor's Map No. 7597, Sheet 1 on file in the office of the County Surveyor of said County, and included withing the following described parcel of land: withing the following described parcel of land: Beginning at a point in the northeasterly line of said Lot 1, distant S. 53°14'04" E., 397.31 feet from the most northerly corner of said lot; thence along said northeasterly line, S. 53°14'04" E., 252.60 feet, more or less, to a point which lies N. 53°14'04" W., 173.71 feet from the northeast corner of said Lot 1; thence S. 36°45'56" W., 146.38 feet; thence parallel with said northeast lime of Lot 1, N. 53°14'04" W., to a line lying at right angles to said northeasterly line of Lot 1 and passing through the point of beginn--E-133

114 ing; thence along said line, N. 36%+5'56" E., 146.38 feet to the point, of beginning. The grantor further understands that the present intention of the grantee is to construct and maintain apublic highway on the lands hereby conveyed in fee. Accepted by State of California Nov. 10, 1953 VII-LA-9-A (718) SW/S Sta. 660+90 to Sta. 663+50 (Approx.) Copied by Rodriguez, Feb. 23, 1954; Cross Referenced by Ehnes 8-4-55 Recorded in Book 43372 Page 420, C.R., Dec. 11, 1953; #3136. Grantor: Bert B. Pickering and Arleene V. Pickering, h/w Grantee: <u>State of California</u> Nature of Conveyance: Grant Deed (MM. 195) Date of Conveyance: Oct. 13, 1953 Granted for: (Purposes not stated) Description: The southwesterly 50 feet of the northeasterly 200 feet of Lot 1567 of Tract No. 6170, as per map recorded in Book 75, pages 6 to 11 inclusive, of Maps, in the office of the County Recorder of sad County. Accepted by State of California, Nov. 6, 1953 VII-LA-2-LA-1 (1648) S'ly side Del Valle St. Bet. Sale Avenue & Shoup Ave. Copied by Rodriguez, Feb. 23, 1954; Cross Referenced by IWAMOTO 8-17-55 Recorded in Book 43355 Page 252, O.R., December 10,1953; #2715 Granter: LeRoy Hylton and Rose M.Hylton, h/w Grantee: State of California Nature of Conveyance: Grant Deed M.M. 172 Date of Conveyance: October 22,1953 Granted for: (Purpose not stated) Description: Lot 401 of Winton & McLeod's Figueroa Street Tract No. 5, as shown on map recorded in Book 9, page 68, of Maps, in the office of the County Recorder of said County. Accepted by State of California, November 5,1953 VII-LA-165-LA-3 (4332) S.S.69th St., E.of Figueroa Street Copied by Remey, Feb. 23, 1954; Cross referenced by Ehnes 6-10-55 Recorded in Book 43355 Page 254, O.R., December 10,1953; #2716 Grantor: LeRoy Hylton and Rose M.Hylton, h/w Grantee: State of California Nature of Conveyance: Grant Deed M.M. 172 Date of Conveyance: October 22,1953 Granted for: (Purpose not stated) Lot 403 of Winton & McLeod's Figueroa Street Tract No Description: 5, as shown on map recorded in Book 9, page 68, of Maps, in the office of the County Recorder of said County. Accepted by State of California, November 5,1953 VII-LA-165-LA-3 (4330) S.S.69th St., E. of Figueron Street Ehnes Copied by Remey, Feb. 23, 1954; Gross referenced by 6-10-55

Recorded in Book 43355 Page 256, O.R., Dedember 10,1953; #2717 Grantor: Amie I.McIntosh, as her separate property Grantee: <u>State of California</u> Nature of Conveyance: Grant Deed M.M. 172' Date of Conveyance: October 21,1953 (Purpose not stated) Let 361 of Winton & McLeod's Figueroa Street Tract Granted for: Description: No.5, as shown on map recorded in Book 9 page 68, of Maps, in the office of the County Recorder of said County. Accepted by State of California, November 6,1953 VII\_LA\_165\_LA\_3 (4320) N.S. 69th St., E. of Figueroa Street Copied by Remey, Feb. 24, 1959; Cross referenced by Ehnes 6-10-55 Recorded in Book 43355 Page 258, O.R., December 10,1953; #2718 Silas J. Davidson and Mary Lee Davidson, h/w Grantor: Grantee: <u>State of California</u> Nature of Conveyance: Grant Deed M. M. 172 Date of Conveyance: October 23,1953 Granted for: (Purpose not stated) Lot 337 of Winton & McLeod's Figueroa Street Tract No.5, as shown on map recorded in Book-9, page 68, of Maps, in the office of the County Recorder of said Description: County. Accepted by State of California, November 6,1953 VII-LA-165-LA-3 (4308) S.S.68th St., E.of Figueroa Street Copied by Remey, Feb. 24, 1954; Cross referenced by Ehnes 6-10-55: Recorded in Book 43355 Page 260, O.R., December 10,1953; #2719 Grantor: Larchmont Development Co., a limited partnership Grantee: <u>State of California</u> Nature of Conveyance: Grant Deed C.S.B-2332 Date of Conveyance: October 61953 Granted for: Freeway and Adjacent Frontage Road Description: PARCEL 1: Lots 144 to 146 inclusive; Lots 172 to 175 inclusive; Lots 219 and 220; Lots 243 to 245 inclusive, Lots 272 to 275 inclusive, and Lots 306 to 309 in-clusive, all in Tract No.17774 as per map recorded in Book 462, pages 25 **50** 27, of Maps, in the office of the County Recorder of said County; PARCEL 21 These pertices of Lots 226, 237, 238, 203, 243, and PARCEL 2: These portions of Lots 216, 217, 218, 221, 222, 241 and 242 in above mentioned Tract lying Southwesterly of the following described lines: Beginning at a point in the west line of said Lot 216 distant thereon S.0°11'40" W., 10.00 feet from the northwest corner thereof; thence S.43°04'15" E., 233.46 feet to a point in the southerly line of said Lot 222 distant thereon N.89°48'20" W1, 59.40 feet from the southeasterly corner thereof; thence S.48°14'45" Е., 237.97 feet to the most northerly corner of said Lot 245; PARCEL 3: That portion of Lot 147 of the above mentioned Tract de-scribed as follows: Beginning at the most westerly corner of said Lot 147; thence S. 54°00'26" E., 124.25 feet to a point in the southeasterly line of said lot distant thereon N.57°03'18" E., 12.91 southeasterly line of said lot distant thereon N.57°03'18" E.,12.91 feet from the most southerly corner of said lot; thence along said southeasterly line, S.57°03'18" W., 12.91 feet to said most weatherly corner; thence along the southwesterly line of said lot, N.48°14'45" W., 120.00 feet to the point of beginning. EXCEPTING from Lots 144 to 146 inclusive, Lots 172 to 175, inclusive, Lots 272 to 275 inclusive and Lots 306 to 309, inclusive, and from the above de-scribed portion of Lot 147 all oil, gas, petroleum, naptha and other hydrocarbon substances but with no rights of surface on sub-surface entry above a depth of 500 feet from the present surface of said land for the extractions of same, as excepted in deed from E-133

John A.Murdy, Jr., et al, recorded in Book 40241, page 158, of Official Records. CONDITIONS NOT COPIED This conveyance is made for the purposes of a freeway and adjacent frontage road.and Accepted by State of California, October 27,1953 VII-LA-158-LBch (9950) McNab Ave. to Palo Verde Ave. Septed by Remey, Feb. 24, 1954; Cross referenced by KAHL 9-12-55 Recorded in Book 43355 Page 264, O.R., December 10,1953; #2720 Ruth Boswell, who acquired title as Ruth C. Williamson Grantor: Grantee: State of California Nature of Conveyance: Quitclaim Deed M.B. 143-91 \$92 Date of Conveyance: October 18,1953 Granted for: (Purpose not stated) Description: All right, title and interest, in and to all that certain real property in the City of Los Angeles, County of Los Angeles, State of California, described as: Lots 9, 10, 11, and 12 of Tract No.10006, as per map recorded in Book 143, pages 91 and 92, of Maps, in the office of the County Recorder of said County. Accepted by State of California, November 6,1953 VII-LA-158-LA-1(1152-A) Sta. 277+00 Lt. Copied by Remey, Feb. 24, 1954; Cross referenced by KAHL 9-13-55 Recorded in Book 43355 Page 268, O.R., December 10,1953; #2721 Granter: R.A.Rowan & Co., a corp. and Farandor, a corp. State of California Grantee: Nature of Conveyance: Grant Deed M.B. 143-91\$92 Date of Conveyance: July 20,1953 Granted for: (Purpose not stated) Descrip**fion:** Lots 9, 10, 11 and 12 of Tract No.10006, as per map recorded in Book 143, pages 91 and 92, of Maps, in the office of the County Recorder of said Dounty. Accepted by State of California, November 6,1953 VII-LA-158-LA-1 (1152) Sta.77+00 Lt. Gopied by Remey, Feb. 24, 1954; Cross referenced by KAHL 9-13-55 Recorded in Book 43355 Page 266, O.R., December 10,1953; #2722 Grantor: Noel D. Wilkins and Alice L. Wilkins, h/w Grantee: <u>State of California</u> Nature of Conveyance: Grant Deed (MM. 155) Date of Conveyance: October 14,1953 Granted for: (Purpose not stated) Description: Lot 14 of Tract No.13021, as shown on map recorded in Book 252, page 28, of Maps, in the office of the County Recorder of said County. Accepted by State of California, October 30,1953 VII-LA-26-EMte (1482) W.of Meeker Copied by Remey, Feb. 24, 1954; Cross referenced by IWAMOTO 8-3-55. Recorded in Book 43355 Page 270, O.R., December 10,1953; #2723 John Wesley Mason and Myrtle Mason, h/w Grantor: State of California Grantee: Nature of Conveyance: Grant Deed (MM. 155) Date of Conveyance: October 15,1953

Granted for:

(Purpose not stated) Granted for: (Furpose not stated) Description: Let 24 of Tract No.6246, as shown on map recorded in Book 66, Page 76, of Maps, in the office of the Recorder of said County, subject to taxes for the fiscal year 1953-1954; to covenants, conditions, re-strictions, reservations, and encumbrances, if any, of record; and to easements or rights of way over said land for utility or street purposes, if any. TO HAVE AND TO HOLD to the said grantee and essigns, subject to the matters above set forth

said grantee and assigns, subject to the matters above set forth. Accepted by State of California, November 6,1953 VII-LA-26-EMte (1450) On California

Soutpleay Buney, Feb. 24, 1954; Gross referenced by IWAMOTO 8-15-55

Recorded in Book 43400 Page 94, O.R., Dec. 16, 1953; #546 Grantor: Southern California Edison Company, a corp. Grantee: <u>State of California</u> Nature of Conveyance: Easement F.M. 12038

Date of Conveyance: July 7, 1953

Date of conveyance: July 7, 1953 Granted for: <u>Artesia Avenue</u> Description: The Southerly 50 feet of the Westerly 180 feet of the Easterly 316 feet (measured from the Westerly line of Cerritos Avenue, now Lakewood Boulevard, 60 feet wide) of Lot 17 in Block 19 of California Cooperative Colony Tract, as per map recorded in Book 21, pages 15 and 16, of Miscellaneous Records in the office of the County Recorder of said County. The Southerly line of said Southerly 50 feet being and 16.

The Southerly line of said Southerly 50 feet being coincident with the center line of that certain unnamed street, shown on map of said Tract, as dividing Blocks 19 and 29 thereon and shown as the center line of Artesia Avenue, 60 feet wide, on map of Tract No. 5023, recorded in Book 58, at page 1, of Maps, in the office of said Recorder.

SUBJECT to the rights of the public in and to; the Southerly 30 feet thereof included within the lines of said Artesia Avenue.

To be known as Artesia Avenue.

To be known as Artesia Avenue. The aforesaid easement is granted subject to all other easements, rights, leases, licenses and encumbrances, whether of record or not, affecting the above described real property, or any portion thereof, and subject also to the right of said Grantor, its successors and assigns, to construct, maintain, use, operate, alter, add to, repair, replace, reconstruct and/or remove in, on, over, under, through, along and across the above described real property, electric transmission and distribution lines and telephone lines, together with supporting structures and appurte-nances, for conveying electric energy for heat, light, power and telephone purposes, and pipe lines and appurtenances.

telephone purposes, and pipe lines and appurtenances. The above described property is to be used for public road and highway purposes only. CONDITIONS NOT COPIED. Accepted by State of California, October 9, 1953 VII-LA-175-B (73)

Copied by Willett, Feb. 24, 1954; Cross Referenced by

KAHL 9-13-55

117

Recorded in Book 43389 Page 99, 0.R., Dec. 15, 1953; #2805 Grantor: Marie Farber, a single woman Grantee: <u>State of California</u> Nature of Conveyance: Grant Deed M.M.171 Date of Conveyance: Oct. 12, 1953 (Purposes not stated) Lot 39 of Lennox Figueroa Street Tract, as shown on Granted for: Description: map recorded in Book 6, Page 140 of Maps, in the office of the County Recorder of said County. Accepted by State of California, Oct. 30, 1953 VII-LA-165-LA-3 (3522) S.S. of 48th St., E. of Figueroa Street Copied by Rodriguez, Feb. 25, 1954; Cross Referenced by EHNES 6-10-55 Recorded in Book 43389 Page 398, O.R., Dec. 15, 1953; #2806 Norris Homes, Inc. Grantor: Grantee: <u>State of Calibrnia</u> Nature of Conveyance: Grant Deed F.M. 18212-5 Date of Conveyance: Oct. 19, 1953 Granted for: (Purposes not stated) PARCEL 1: Lots 135 and 136 of Tract No. 17900, as per map recorded in Book 477 pages 1 to 5 inclusive, Description: of Maps, in the office of the County Recorder of said County. Conditions not copied. That portion of Lot 14 of said Tract No. 1212, lying PARCEL 2: Westerly of the westerly line of said Tract No. 17900. Accepted by State of California, Nov. 6, 1953 VII-LA-159-LA-(427 & 428) at Stagg Ave. Copied by Rodriguez, Feb. 25, 1954; Cross Referenced by KAHL 9-13-55 Recorded in Book 43389 Page 350, O.R., Dec. 15, 1953; #2807 Grantor: James McMullan and Elizabeth McMullan, h/w Grantee: State of California Nature of Conveyance: Quitclaim Deed M.M.+76-196 Date of Conveyance: Oct. 7, 1953 Granted for: (Burposes not stated) All that real property in the City of El Monte, County Description: of Los Angeles, State of California, described as follows: to Wit: Lot 14 of Tract No. 3480 as shown on map recorded in Book 40, page 50, of Maps, in the office of the County Recorder of said County. Accepted by State of California, Oct. 30, 1953 VII-LA-26-EMte (1496-C) Copied by Rodriguez, Feb. 25, 1954; Cross Referenced by KAHL 9-13-55 Recorded in Book 43389 Page 352, O.R., Dec. 15, 1953; #2808 Grantor: Harry McMullan and Dorothy McMullam, h/w, Andrew Hunter & Olive Hunter, h/w, Charles P. Converse and Doris Converse, h/w Grantee: <u>State of Califórnia</u> Nature of Conveyance: Grant Deed M.M. 176-Date of Conveyance: Oct. 7, 1953 Grantedfor: (Purposes not stated) Description: Lot 14 of Tract No. 3480 as shown on map recorded in Book 40, Page 50, of Maps, in the office of the County Recorder of said County. Accepted by State of California, Oct. 30, 1953 VII-LA-26-El Mte (1496) On Meeker Copied by Rodriguez, Feb. 25, 1954; Cross Referenced by KAHL 9-13-55 E-133 -

Recorded in Book 43389 Page 354, C.R., Dec. 15, 1953; #2809 Grantor: Rudolph Harding and Marie Harding, h/w State of California Grantee: Nature of Converance: Grant Deed M.M. 166 Date of Conveyance: Oct. 15, 1953 (Purposes not stated) Lot 9 in Block 3 of Tract No. 11858, as shown on map recorded in Bock 220, Pages 43 and 44 of Maps, in Granted for: Description: the office of the County Recorder of said County. Accepted by State of California, Nov. 6, 1953 VII-LA-167-A (1479) S. Side Summerdale Copied by Rodriguez, Feb. 25, 1954; Cross Referenced by KAHL 9-14-55 Recorded in Bock 43389 Page 356, O.R., Dec. 15, 1953; #2810 Grantor: William R. Pfeiffer, also known as W. R. Pfeiffer, and sometimes known as William R. Pfieffer, a widower Grantee: <u>State of California</u> Nature of Conveyance: Grant Deed Date of Conveyance: Nov. 12, 1953 Granted for: (Purposes not stated) M.M. 172 Lot 339 of Winton & McLeod's Figueroa Street Tract No. 5, as shown on map recorded in Book 9, pages 68, Description: of Maps, in the office of the County Recorder of said County. Accepted by State of California, Nov. 24, 1953 VII-LA-165-LA-(4306) S.S. 68th Street E. of Figueroa Street Copied by Rodriguez, Feb. 25, 1954; Cross Referenced by Ehnés ,6-10-55 Recorded in Book 43389 Page 358, C.R., Dec. 15, 1953; #2811 Grantor: Elizabeth A. Tollstam, a widow Grantee: <u>State of California</u> Nature of Conveyance: Grant Deed M.M. 171 Date of Conveyance: Oct. 16, 1953 (Purposes not stated) Lot 88 of Ware Moneta Avenue and Figueroa Street Granted for: Description: Tract, as shown on map recorded in Bock 13, Page 135 of Maps, in the office of the County Recorder of said County. Conditions not copied. Conditions not copied. The grantor herein ALSO quitclaims all right, title and in-terest in and to the west 3.5 feet of Lot 87 of said Ware Moneta Avenue and Figueroa Street Tract, used as a community driveway in conjunction with the east 3.5 feet of Lot 88 of said Tract, as provided in decree entered August 19, 1926, in Case No. 192871, Superior Court. A certified copy of said decree is recorded in Book 5663, Page 257, of Official Records. Accepted by State of California, Nov. 6, 1953 VII-LA=165-LA-3 (3563) N/S. 50th St., E. of Figueroa Copied by Rodriguez, Feb. 25, 1954; Cross Referenced by Ehnes 6-10-55 Recorded in Bock 43389 Page 360, C.R., Dec. 15, 1953; #2812 Grantor: Ernest A. Kohler and Celestia Melissa Kohler, h/w Grantee: <u>State of California</u> Nature of Conveyance: Grant Deed (MM. 195) Date of Conveyance: Oct. 14, 1953 Granted for: (Purposes not stated) Description : The southwesterly 50 feet of the northeasterly 150 feet, measured at right angles, to the northeasterly E-133

line thereof, of Lot 1598, of Tract No. 5170, as per map recorded in Book 75, pages 10 and 11, of Maps, in the office of the County Recorder of said County. Accepted by State of California, Oct. 30, 1953 VII-LA-2-LA-1 (1584) S. side Del Valle St. Bet. Fallbrook and Fonce Ave. Copied by Rodriguez, Feb. 25, 1954; Cross Referenced by IWAMOTO 8-17-55. Recorded in Book 43428 Fage 192, O.R., Dec. 18, 1953; #2543 Grantor: K. V. Clifford, a married man as his sole and separate Grantee: <u>State of California</u> Nature of Conveyance: Easement Date of Conveyance: Oct. 26, 1953 <u>Construction, reconstruction, operation and maintenance</u> <u>of a box culvert</u> That portion of Lot 3 of Tract No. 6486, as per map recorded in Ecok 90, pages 1 and 2 of Maps, in the office of the County Recorder of said County, described Granted for: Description: as follows: Beginning at a point on the southeasterly line of that real property described in Certificate of Title No. VR-75449, in the office of the Registrar of Land Titles of said County. said point being distant S. 23°40'17" W., 28.81 feet measured along said southeasterly line and the northeasterly prolongation thereof, from the north easterly line of said Lot 3; thence S. 22°19'43" E., 13 21 feet to a line parallel with and distant Southeasterly 9.50 13.21 feet to a line parallel with and distant Southeasterly 9.50 feet from above said easterly line; thence along said parallel line S. 23°40'17" W., 52.46 feet; thence S. 63°40'17" W., 14.83 feet to said easterly line; thence along said easterly line, N. 23°40'17" E., 72.95 feet to the point of beginning. Accepted by State of California, Nov. 5, 1953 VII-LA-168-B (279) Florence & Lockwood Copied by Rodriguez, Feb. 25, 1959; Cross Referenced by Recorded in Book 43428 Page 194, C.R., Dec. 18, 1953; #2544 Grantor: Howard M. Kessler, a widower Grantse: <u>State of California</u> Nature of Conveyance: Grant Deed (MM. 166) Date of Conveyance: Nov. 17, 1953 Granted for: (Purposes not stated) Description: Lot 15 in Block 3 of Tract No. 11858, as shown on map recorded in Book 220, Pages 43 and 44 of Maps, in the office of the County Recorder of said County. Accepted by State of California, Nov. 27, 1953; VII-LA-167-A (1473) S. Side Summerdale Copied by Rodriguez, Feb. 25, 1954; Cross Referenced by Copied by Rodriguez, Feb. 25, 1954; Cross Referenced by IWAMOTO 8-18-55 Recorded in Book 43428 Page 196, O.R., Dec. 18, 1953; #2545 Grantor: Frank S. Baca and Isabel Eaca, h/w Grantee: <u>State of California</u> Nature of Conveyance: Grant Deed Nature of Conveyance: Grant Deed Date of Conveyance: Oct. 28, 1953 Granted for: (Purposes not stated) Description: Lot 16 of Winton & McLeod's Figueroa Street Tract No. 6, as shown on map recorded in Book 9, page 65, of Maps, in the office of the County Recorder of said County. Accepted by State of California, Nov. 5, 1953 VII-LA-165-LA-3 (4340) N.S.of 70th St., E. of Figueroa Street Copied by Rodriguez, Feb. 25, 1954; Cross Referenced by Ehnes 6-10-55

Recorded in Book 43428 Bage 230, O.R., Dec. 18, 1953; #2546 Grantor: Harry L. Gayle, and Margaret Hunter Gayle, h/w Grantee: <u>State of California</u> Nature of Conveyance: Grant Deed Nature of Conveyance: Grant Deed Date of Conveyance: Oct. 30, 1953 Granted for: (Purposes not stated) Description: Lot 15 of Winton & McLeod's Figueroa Street Tract No. 6 as shown on map recorded in Book 9, page 65, of Maps, in the office of the County Recorder of said County. Accepted by State of California, Nov. 16, 1953 VII-LA-165-LA-3 (4339) N.S. 70th St., E. of Figueroa Street Copied by Rodriguez, Feb. 25, 1954; Cross Referenced by Ehnes 6-10-55 6-10-55 Recorded in Book 43428 Page 241, O.R., Dec. 18, 1953; #2547 Grantor: Leon J. Bosse and Olive Bosse, h/w Grantee: <u>State of California</u> Nature of Conveyance: Grant Deed M.M. 172 Date of Conveyance: Oct. 26, Granted for: (Purposes not st 1953 (Purposes not stated) Lots 333 and 334 of Winton & McLwod's Figueroa Street Tract No. 5, as shown on map recorded in Bock 9, page 68, of Maps, in the office of the County Re-Description: corder of said County. Accepted by State of California, Nov. 5, 1953 VII-LA-165-LA-3 (4311) S.S. 68th St., E. of Figuerca Street Copied by Rodriguez, Feb. 25, 1954; Cross Referenced by Ehnes 6-10-55 Recorded in Book 43428 Page 234, O.R., Dec. 18; 1953; #2548 Grantor: Fred S. Manthey and Mabel Guildner Manthey, h/w Grantee: <u>State of California</u> Nature of Conveyance: Grant Deed Nature of Conveyance: Grant Deed Date of Conveyance: Oct. 27, 1953 M.M. 172 Granted for: (Furposes not stated) Description: Lot 266 of Winton & McLeod's Figueroa Street Tract No. 5 as shown on map recorded in Book 9, Fage 68, of Maps, in the office of the County Recorder of said County. Accepted by State of California, Nov. 5, 1953 VII-LA-165-LA-3 (4301) N.S. 68th Street E. of Figueroa Street Conied by Pedriguez, Feb. 25, 1054; Green Referenced.by Free Conied by Pedriguez, Feb. 25, 1054; Green Referenced.by Figueroa Street Copied by Rodriguez, Feb. 25, 1954; Cross Referenced by Ehnes 6-5-55 Recorded in Book 43428 Page 236, O.R., Dec. 18, 1953; #2549 Grantor: Gwi Fong Ng and Ling Cook Lum, h/w, as j/t Grantee: <u>State of California</u> Nature of Conveyance: Grant Deed Date of Conveyance: Nov. 13, 1953 M.M. 171 Granted for: (Purposes not stated) Description: Lot 17 in Block A of Walter's Moneta Ave. and Figueros St. Tract. as shown on man recorded d Description: Bot 17 in Block A bi Walter's Moneta Ave. and Figueroa St. Tract, as shown on map recorded in Bock 7, Page 156 of Maps, in the officeof the County Re-corder of said County.
Accepted by State of California, Nov.27, 1953
VII-LA-165-LA-3 (3599) S.S. 51st St., E. of Figueroa St.
Copied by Rodriguez, Feb. 125, 1954; Cross Referenced by Ehnes 6-13-55

121

Recorded in Ecok 43428 Page 238, C.R., Dec. 18, 1953; #2550 Grantor: Ruby W. Tapper and Ruth D. Tapper, h/v. Grantee: <u>State of California</u> Nature of Conveyance: Grant Deed (MM. 188) Date of Conveyance: Cet. 23, 1953 Gra nted for: (Purposes not stated) Description: Lot 4 of Saginaw Heights, as per map recorded in Book 13, page 89 of Maps of said County. Accepted by State of California, Nov. 10, 1953 VII-LA-161-LA-(911) Description: Copied by Rodriguez, Feb. 25, 1954; Cross Referenced by IWAMOTO 7-25-55 Recorded in Book 43426 Page 74, O.R., Dec. 18, 1953; #2551 Gantor: Dean A. Fesler and Margaret B. Fesler, h/w Grantee: <u>State of Califfornia</u> Nature of Conveyance: Grant Deed (FM.11786-3) Date of Conveyance: Oct. 29, 1953 Granted for: <u>Freeway and Adjacent Frontage Road</u> Description: That portion of Lot 5 in Block 27 of the Phillips Description: That portion of Lot 5 in Block 27 of the Phillips Tract, as shown on map recorded in Book 9, pages 3 and 4,10f Miscellaneous Records, in the office of the County Recorder of said County, described as follows: Beginning at the intersection of the westerly line of said lot with the northerly line of the parcel of land described in deed to the State of California, recorded in Book 12076, page 191, of Official Records, in said office; thence along said westerly line N. 0°28'33" W., 411.00 feet; thence S. 19°41'56" E., 81.99 feet; thence S. 89°34'50" E., 60.47 feet to the point of tangency of this course with a curve corceve Southwesterly andheving a radius of 118 course with a curve concave Southwesterly andhaving a radius of 118.00 feet; thence Southeasterly, along said curve through an angle of 57'00'00", a distance of 117.39 feet; thence tangent to said curve, S. 32'34'50" Z., 74.08 feet to the point of tangency of this course with a curve concave Northeasterly and having a radius of 158.00 feet; with a curve concave Northeasterly and having a radius of 158.00 feet; thence Southeasterly, along said curve through an angle of 37°59'13", a distance of 104.75 feet to the westerly line of the easterly 329.45 feet (measured along the northerly line of said lot) of said lot; thence along said last mentioned westerly line, S. 0°28'59" E., 154.79 feet to said northerly line; thence along said northerly line, N. 89°34'50" W., 305.04 feet to said point of beginning. EXCEPTING THEREFROM that portion thereof included within the parcels of land described in deed to the State of California, re-corded in Book 18569, page 227, of said Official Records. This conveyance is made for the purposes of a freeway and adjacent frontage road. Conditions not copied. frontage road. Conditions not copied. Accepted by State of California, Nov. 16, 1953 VII-LA-26-WCov (1115) At Hollenbeck Copied by Rodriguez, Feb. 25,1954; Cross Referenced by IWAMOTO 8-12-55 . Recorded in Book 43426 Page 78, C.R., Dec. 18, 1953; #2552 Grantor: Walter E. Holman and Marvel R. Holman, h/w Grantee: <u>State of California</u> Nature of Conveyance: Grant Deed M.M.155 Date of Conveyance: Oct. 20, 1953 Granted for: (Purposes not stated (Furposes not stated) Lot 1 of Tract No. 4722 as per map recorded in Book 74, page 8 of Maps, in the office of the County Recorder of Description: said County. EXCEPT the interest in that part of Lot 1, described as follows: KAHL 9-13-55

Beginning at a point on the northerly line of said lot distant Westerly 5 feet from the northeast corner of said lot; thence Easterly along said northerly line 5 feet to the said northeast corner; thence southerly along the easterly line of said lot, a distance of 4.98 feet; thence N. 35°53' W., 7.03 feet to the point of beginning, which was conveyed to the City of El Monte for public road and highway purposes by deed recorded in Book 7716, page 314 of Official Record. Accepted by Sate of California, Nov. 6, 1953 VII-LA-26-EMte (1366) VII-LA-26-EMte (1366) Copied by Rodriguez, Feb. 25, 1954; Cross Referenced by Recorded in Book 43426 Page 80, 0.R., Dec. 18, 1953; \$2553 Granter: Ida V. Clark, a widow Grantee: <u>State of California</u> Nature of Conveyance: Grant Deed Nature of Conveyance: Grant Deed Date of Conveyance: Nov. 13, 1953 Granted for: <u>Public Highway Purposes</u> Description: That portion of Lot 2 in Block A of Townsite of Crescenta as per map recorded in Book 5, pages 574 and 575 of Miscellaneous Records, of sad County, lying Southwesterly of a line parallel with and distant Northeasterly 50.00 feet, measured at right angles, from the center line of Foothill Boulevard (formerly Michigan Avenue) 56.00 feet vide, as shown on County Surveyor's Map No. 7597, Sheet 1, on file in the office of the County Surveyor of said County. F.M. 10575 Э of said County. The grantor further understands that the present intention of the grantee is to construct and maintain a public highway on the lands hereby conveyed in fee. Accepted by State of Calfornia, Nov. 27, 1953 VII-LA-9-A (707) NE/S Sta. 654+20 to Sta. 655+00 (Approx.) Copied by Rodriguez, Feb. 25, 1954; Cross Referenced by Ehnes 8-4-55 Recorded in Book 43426 Page 84, O.R., Dec. 18, 1953; #2555 Grantor: James E. Hume, and Clara L. Hume, h/w Grantee: <u>State of California</u> Nature of Conveyance: Grant Deed (MM. 195) Mature of Conveyance: Grant Deed (MM. 195) Date of Conveyance: Oct. 7, 1953 Granted for: (Purposes not stated) Description: All that real property described as follows: The Southwesterly 50 feet of the Northeasterly 100 feet of Lot 1569, of Tract 6170, City of Los Angeles County of Los Angeles, State of California, as re-corded in Book 75 Page 75 of Maps of said County. Accepted by State of California, Nov. 5, 1953 Copied by Rodriguez, Feb. 25, 1954; Cross Referenced by WAMOTO 8-17-55 IWAMOTO 8-17-55 Recorded in Book 43422 Page 165, O.R., Dec. 18, 1953; #2999 THE PEOPLE OF THE STATE OF CALIFORNIA, No. 612016 acting by and through the Department of Public Works, )FINAL ORDER OF CONDEMNATION Plaintiff, LEE S. HAKE, JR., et al., Defendants. Parcel 2 C. S. 8963-1 NOW, THEREFORE, IT IS HEREBY ORDERED, ADJUDGED AND DECREED that the following described real property be, and it is hereby, E-133

*(* 

1

- {

condemned, in fee, to become the property of plaintiff for theuse and purpose set forth in said complaint, to wit, for highway purposes, the said real property being situate in the County of Los Angeles, State of California, and more particularly described as follows: <u>PARCEL 2</u> Lot 72 of Ross Subdivision, in the City of Inglewood, County of Los Angeles, as per map recorded in Book 30, page 24, of Miscellaneous Records of said County. AND ALSO that portion of the southerly half of the southwesterly quarter of Section 29, <sup>T</sup>. 2 S., R. 14 W., in the Rancho Aguaje de la Centinella included within that portion of the 60.00-foot strip of land the center line of which is described in last paragraph "Second" in the deed to the Redondo Beach Railway Company, recorded on November 3, 1888, in Book 511, page 51, et seq., of Deeds of said County, bounded Northwesterly by said center line; bounded Southeasterly by the northwesterly line of said Lot 72 of Ross Subdivision; bounded the northwesterly by said center line, bounded boundation, by the northwesterly line of said Lot 72 of Ross Subdivision; bounded Southerly by the northerly line of Manchester Boulevard (66feet wide) as described in deed to the City of Inglewood, recorded on July 18, 1929 as Instrument No.1082 in Book 8210, page 217 of Official Records of said County, and as shown on the map of said Ross Subdivision; and bounded northerly by a line parallel with and distant Northerly 100.00 feet, measured at right angles, from said northerly line of Manchester Boulevard.

SUBJECT to an easement for a right of way for the construction operation and maintenance of a railroad over that portion of the

operation and maintenance of a rallroad over that portion of the above described parcel of land described in deed recorded in Book 511, page 51 of Deeds of said County. Containing 5260 square feet in addition to that portion included within said easement. AND IT IS FURTHER ORDERED, ADJUDGED AND DECREED that the total sum of money paid into Court pursuant to Judgment in Condemnation as to the parcel of Treal property described in plaintiff's complaint as Parcel 2, to vit, the sum of \$27,500.00, together with interest on said sum at the rate of seven per cent per annum from May 10, 1953 to date of deposit of said sum into Court, shall be paid to defendant: to date of deposit of said sum into Court, shall be paid to defendants William H. Hammer and Genevra A. Hammer, as their interests may appear, and the Clerk and Auditor are hereby directed to cause a warrant to be drawn on the County Treasurer for said sum and the

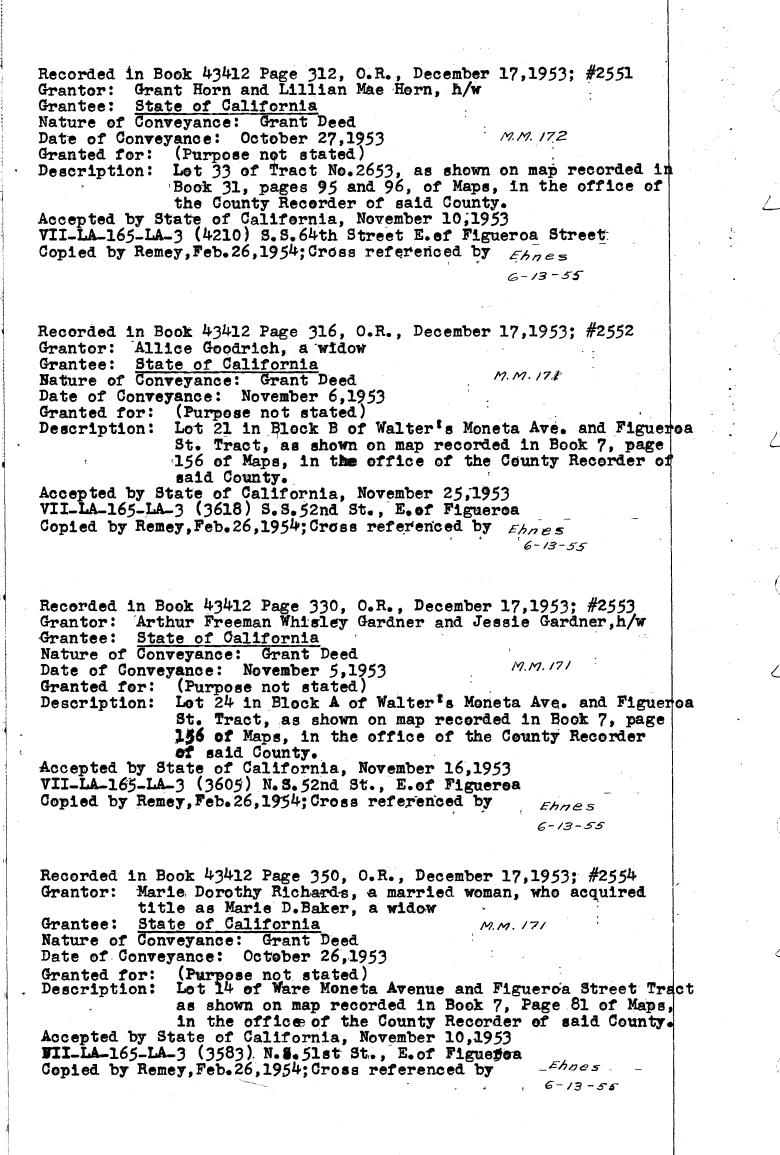
warrant to be drawn on the County Treasurer for said sum and the Treasurer is directed to pay the same. IT IS FURTHER ORDERED, ADJUDGED AND DECREED that all taxes, penalities and costs due and payable to the County of Los Angeles and all lieus, leaseholds, easements and encumbrances of what -soever kind and nature on the said real property be, and hereby are, comcelled, discharged and extinguished forever. IT IS FURTHER ORDERED, ADJUDGED AND DECREED that a copy of this order and judgment be filed in the office of the County Recorder of the County of Los Angeles, State of California, and thereupon the real property as hereinabove described, and all improvements thereon pertaining to the realty, and the title thereto shall vest in plainti pertaining to the realty, and the title thereto shall vest in plaintiff in fee.

Dated: Dec. 18, 1953

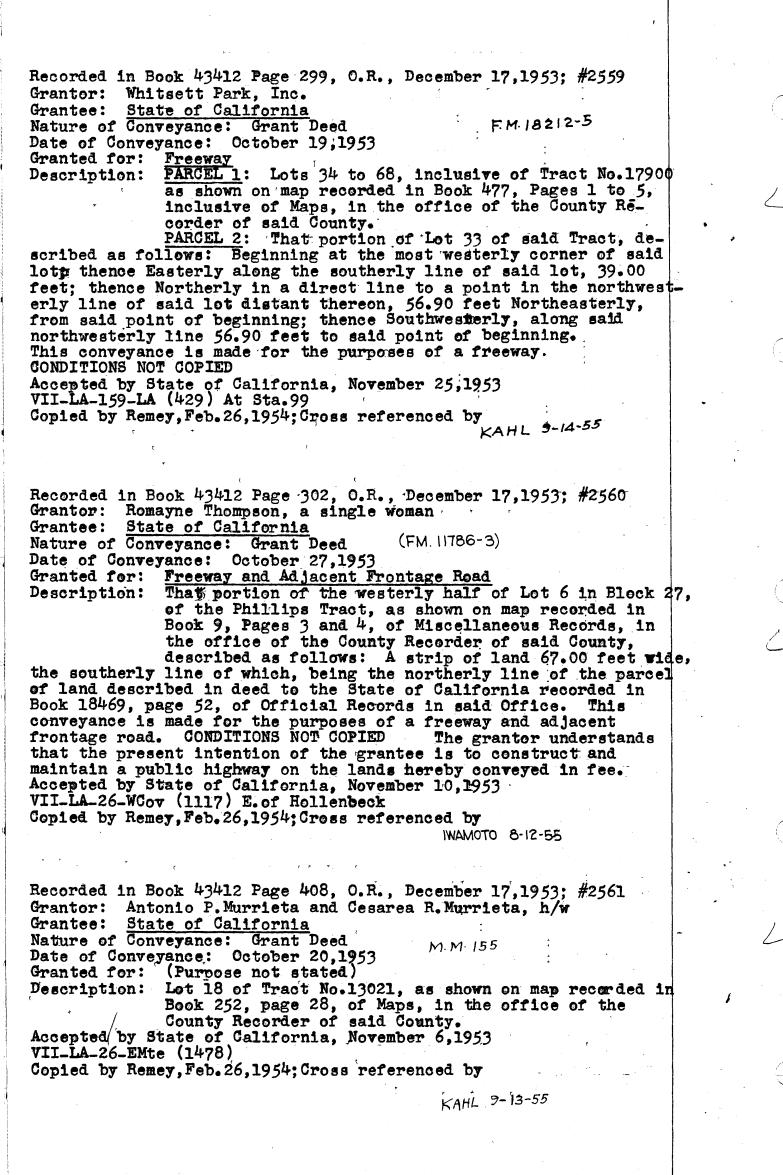
Richards	

Copied	Ъy	Rodriguez,	Feb.	25,	1954;	Cross	Judgé Refe	of reno	the ceđ	Su by	perior <i>Ehnes</i>	Court
							n				6-13-53	5

Recorded in Book 43412 Page 291, O.R., December 17,1953; #2547 Llewellyn M.Robinson, a widower Grantor: Grantee: <u>State of California</u> Nature of Conveyance: Grant Deed : M.M. 172 Date of Conveyance: October 26,1953 (Purpose not stated) Let 402 of Winton & McLeod's Figueroa Street Tract No. 5, as shown on map recorded in Book 9, page 68, of Granted for: Description: Maps, in the office of the County Recorder of said County. Accepted by State of Califfornia, November 5,1953 VII\_LA\_165\_LA\_3 (4331) S.S. 69th St., E. of Figueroa Street Copied by Remey, Feb. 26, 1954; Cross referenced by Ehnes 6-10-55 Recorded in Book 43412 Page 287, O.R., December 17,1953; #2548 Grantor: Albert Mills and Beatrice Evelyn Mills, h/w Grantee: <u>State of California</u> Nature of Conveyance: Grant Deed Date of Conveyance: October 27,1953 M. M. 172 Granted for: (Purpose not stated) Lot 332 of Winton & McLeod's Figueroa Street Tract No. 5, as shown on map recorded in Book 9, page 68, of Description: Maps, in the office of the County Recorder of said County. Accepted by State of California, November 10,1953 VII-LA-165-LA-3 (4313) S.S.68th St., E. of Figueroa Street Copied by Remey, Feb. 26,1954; Cross referenced by Ehnes 6-10-55 Recorded in Book 43412 Page 295, O.R., December 17,1953; #2549 Granter: Louise Harmon, a widow, and Harry P.Harmon, and Helen M. Harmon, h/w State of California Grantee: Nature of Conveyance: Grant Deed Date of Conveyance: October 13,1953 M.M. 172 Granted for: (Purpose not stated) Lot 264 of Winton & McLeod's Figueroa Street Tract No. Description: 5 as shown on map recorded in Book 9, Page 68 of Maps, in the office of the County Recorder of said County. Accepted by State of California, November 10,1953 VII-LA-165-LA-3 (4299) N.S.68th Street E.of Figueroa Street Copied by Remey, Feb. 26, 1954; Cross referenced by Ehnes 6-10-55 Recorded in Book 43412 Page 297, O.R., December 17,1953; #2550 Grantor: William A. Brown, a single man State of California Grantee: Nature of Conveyance: Grant Deed M.M. 172 Date of Conveyance: September 16,1953 (Purpose not stated) Granted for: Lot 233 of Winton & McLeod's Figueroa Street Tract No. Description: 5, as shown on map recorded in Book 9, Page 68, of Maps, in the office of the County Recorder of said County. Accepted by State of California, November 6,1953 VII-LA-165-LA-3 (4291) S.S.67th Street E.of Figueroa Street Copied by Remey, Feb. 26, 1954; Cross referenced by Ehnes 6-10-55 E-133



Recorded in Book 43412 Page 361, O.R., December 17,1953; #2555 Granter: Leora M.Burt, a widow Grantee: State of California Nature of Conveyance: M.M. 171 Grant Deed Date of Conveyance: September 24,1953 Granted for: (Purpose not stated) Lot 14 of Gus Hillman's Moneta Ave. Tract, as shown on map recorded in Book 8, page 9 of Maps, in the Description: office of the County Recorder of said County. Accepted by State of California, October 22,1953 VII-LA-165-LA-3 (3506) S.S. of 47th Pl., E. of Figueroa Copied by Remey, Feb. 26, 1954; Cross referenced by Ehnes 6-13-55 Recorded in Book 43412 Page 365, O.R., December 17,1953; #2556 Granter: Orten E. Duling and Amy A. Duling, h/w State of California Grantee: Nature of Conveyance: Grant Deed Date of Conveyance: October 9,1953 M.M. 171 Granted for: (Purpose not stated) Let 15 of Gus Hillman's Moneta Ave. Tract, as shown on Description: map recorded in Book 8, page 9 of Maps, in the office of the County Recorder of said County. Accepted by State of California, October 30,1953 VII-LA-165-LA-3 (3505) S.S. of 47th Pl., E. of Figueroa Copied by Remey, Feb. 26, 1954; Cross referenced by Ehnes 6-13-55 Recorded in Book 43412 Page 369, O.R., December 17,1953; #2557 Joseph Dugas and Alberta Dugas, h/w Grantor: State of California Grantee: Nature of Conveyance: Grant Deed M.M. 171 Date of Conveyance: September 17,1953 (Purpose not stated) Granted for: Lot 106 of Bowen and Chamberlin's Main and Figueroa Description: Street Tract No. 2 as shown on map recorded in Book 7, Page 5 of Maps, in the office of the County Re-corder of said County. Accepted by State of California, October 5,1953 VII-LA-165-LA-3 (3249) W.S. of 41st Street E. of Figueroa Street Copied by Remey, Feb. 26, 1954; Cross referenced by Ehnes 6-13-55 Recorded in Book 43412 Page 293, O.R., December 17,1953; #2558 Burco, Inc., a corp State of California a corp. Grantor: Grantee: Nature of Conveyance: Grant Deed F. M. 18212-5 October 27,1953 Date of Conveyance: Granted for: (Purpose not stated) That portion of Lot 8 of Tract No.1212, as shown on Description: map recorded in Book 18, pages 126 and 127 of Maps, in the office of the County Recorder of said County, lying Westerly of the westerly line of Tract No. 15893 as shown on map recorded in Book 475, pages 8 to 10, inclusive, of said Maps. Accepted by State of California, November 10,1953 VII-LA-159-LA (438) Copied by Remey, Feb. 26, 1954; Cross referenced by KAHL 9-14-55



Recorded in Book 43412 Page 410, O.R., December 17,1953; #2562 Arthur J.Hartman and Mae D.Hartman, h/w Grantor: State of California Grantee: Nature of Conveyance: Grant Deed (MM 155) Date of Conveyance: October 20,1953 Granted for: (Purpôse not stated) Lot 26 of Tract No. 6246, as shown on map recorded in Book 66, page 76, of Maps, in the office of the Description: County Recorder of said County. Accepted by State of California, November 10,1953 VII-LA\_26-EMte (1463) On Utah Copied by Remey, Feb. 26, 1954; Cross referenced by IWAMOTO 8-15-55 30 Recorded in Book 43412 Page 306, O.R., December 17,1953; #2563 Ray A. Shutt, a married man, who acquired title as Grantor: a single man State of California Grantee: M.M. 201 Nature of Conveyance: Grant Deed Date of Cenveyance: October 29,1953 Nature of Conveyance: Freeway and Adjacent Frontage Road That portion of Lot 6 in Block B of Maxson's Sub-Granted for: Description: division of the McLain Estate as shown on map recorded in Book 31, page 50, of Miscellaneous Records, in the office of the County Recorder of said County, de-scribed as follows: Beginning at a point in the southwesterly line of said lot (said line being the center line of Exline Street) distant thereon N. 67°23°18" W., 175.00 feet from the most southerly corner of said lot; thence along said southwest-erly line, N.67°23°18" W., 55.00 feet; thence parallel with the southeasterly line of said lot, N.22°37'24" E., 48.56 feet; thence S.77°25°03" E., 55.86 feet to a line parallel with said southeast-erly line and passing through said point of beginning. erly line and passing through said point of beginning; thence along said parallel line, 5.22°37'24" W., 58.29 feet to said point of beginning. This conveyance is made for the purposes of a freeway and adjacent frontage road. CONDITIONS NOT COPIED The grantor understands that the present intention of the grantee is to construct and maintain a public highway on the land herein conveyed in fee. Accepted by State of California, November 27,1953 VII-LA-26-E (1653) W.of Maxson Rd. Copied by Remey, Feb. 26,1954; Cross referenced by KAHL 9-13-55 Recorded in Book 43412 Page 414, O.R., December 17,1953; #2564 Grantor: Lemuel M. Merritt and Anna B. Merritt, aka Anna Belle Merritt, h/w State of California (FM. 11786-1) Grantee: Nature of Conveyance: Grant Deed Date of Conveyance: October 30,1953 (Purpose not stated) Granted for: That portion of Lot 23 of El Monte Walnut Place, as Description: per map recorded in Book 6, page 104, of Maps, of said County, shown as Parcels 6 and 7 on Licensed Surveyor's Map filed in Book 21, page 48, of Record of Surveys of said County lying Southerly of the center line of Garwey Avenue, as described in Deed recorded in Book 11849, page 115, of Official Records of said County. Accepted by State of California, November 27,1953 VII-LA-26-B (486) S.S. between SPRR and Francisquite Copied by Remey, Feb. 26, 1954; Cross referenced by . IWAMOTO 8-12-55 **E-133** 

December 27 1052: #200	
Recorded in Book 43436 Page 238, O.R., December 21,1953; #2791	
Grantor: Leo J. Theriault and Marguerite E. Theriault, h/w	
Grantee: State of California (CS.B-613-4)	
Nature of Conveyance: Grant Deed	
Date of Conveyance: October 24,1953	
Granted for: Public Highway Purposes	
Description: That portion of the northeast quarter of the northeast quarter of Section 18, Township 4 South, Range 11	380
West, in the Rancho Los Coyotes, in said County,	•
described as follows: Beginning at a point in the	
northerly line of said Section 18, distant thereon	
S.89°22 <sup>1</sup> 58" W., 690.66 feet from the northeast corner of said	
section; thence S.0°20'22" E., 30 feet to the True Point of Begin.	<b>–</b>
ning, said True Point of Beginning being the northwest corner of	
the land described in deed to Rose Nies, recorded in Book 5152,	
page 51, Official Records of said County; thence along the wester	1y
line of said land, S.0°20'22" E., 1.42 feet to a curve concave	
Southerly and having a radius of 19,947 feet; thence Westerly alor	4g
said curve, from a tangent that bears 5.88°41'59" W., through an	
angle of 0°12'55", a distance of 74.95 feet to the easterly line	
land described in deed to Adelaide Belle Bowman, recorded in Book	
4882, page 317, Official Records of said County; thence along said	1
easterly line N. 0°20'22" W., 2.45 feet to the northeast corner of	
said land of Bowman; thence N.89°22'58" E., 74.94 feet to the True	
point of Beginning. CONDITIONS NOT COPIED The grantor further	
understands that the present intention of the grantee is to const and maintain a public highway on the lands hereby conveyed in fee	
Accepted by State of California, November 5,1953	Ţ
VII-LA-178-A (120)	1
Copied by Remey, Feb. 26, 1954; Cross referenced by	
WAMOTO 8-16-55	
	· ·
Recorded in Book 43436 Page 243, O.R., December 21,1953; #2792	
Grantor: Allen Clines, Jr., and Bodie Clines, h/w	
Grantee: State of California	
Nature of Conveyance: Grant Deed M.M. 172	
Date of Conveyance: October 22,1953	
Granted for: (Purpose not stated)	
Description: Lot 399 of Winton & McLeod's Figueroa Street Tract	
No.5, as shown on map recorded in Book 9, page 68,	
of Maps, in the office of the County Recorder of said	4
County. Accepted by State of California, November 5,1953	
VII-LA-165-LA-3 (4334) S.S.69th St., E. of Figueroa Street	
Conted by Demon Man 1370 Standard	
	· .
6-13-55	
Recorded in Book 43436 Page 246, O.R., December 21,1953; #2793	
Grantor: Anna Rison, a widew	
Grantee: State of California	
Nature of Conveyance: Grant Deed M. M. 172	· ·
Date of Conveyance: November 16,1953	
Granted for: (Purpose not stated)	÷ .
Description: Lot 356 of Winton & McLeod's Figueroa Street Tract 1	No .
5, as shown on map recorded in Book 9, page 68, of	ļ ļ
Maps, in the office of the County Recorder of said	
County.	
Accepted by State of California, Nevember 1,1953	
VII-LA-165-LA-3 (4325) N. S. 69th Street E. of Figueroa Street	
Copied by Remey, Mar.1, 1954; Cross referenced by Ehnes	
6-13-55	

) .

Recorded in Book 43436 Page 249, O.R., December 21,1953; #2794 Grantor: Frederick W. Mathis; an unmarried man Grantee: State of California Nature of Conveyance: Gran Grant Deed · M.M. 171 Date of Conveyance: October 12,1953 Granted for: (Purpose not stated) PARCEL 1: Lot 21 of Lennox Figueroa Street Tract, as shown on map recorded in Book 7, Page 88 of Maps, Description: PARCEL 1: in the office of the County Recorder of said County. PARCEL 2: Lot 10 of Greens Figueroa Street Tract, as per maps recorded in Book 12, Page 44, of said Maps. Accepted by State of California, October 22,1953 VII-LA-165-LA-3 (3519) N.S. of 48th St., E. of Figueroa Street Copied by Remey, Mar. 1, 1954; Cross referenced by Ehnes 6-13-55 Recorded in Book 43436 Page 252, O.R., December 21,1953; #2795 Sarah Hallock, aka Sarah Hallock, a widow Grantor: Grantee: State of California Nature of Conveyance: Grant Deed M.M. 171 Date of Conveyance: October 9,1953 Granted for: (Purpose not stated) Let 209 of Walnut Park, as shown on map recorded in Description: Book 8, Page 80 of Maps, in the office of the County Recorder of said County. Accepted by State of California, November 5,1953 VII-LA-165-LA-3 (3477) S.S. of 47th St., E. of Figueroa Street Copied by Remey, Mar. 1, 1954; Cross referenced by Ehnes 6-13-55 Recorded in Book 43436 Page 254, O.R., December 21,1953; #2796 Arthur B. Steel, aka A. B. Steel, a widower Granter: State of California Grantee: Nature of Conveyance: (FM. 12400-1) Quitclaim Deed Date of Cenveyance: November 17,1953 Public Highway Granted for: All right, title and interest in and to all that Description: certain real property in the County of Los Angeles, State of California, described as: PARCEL 1: The easterly 59 feet of the southerly 200 feet of Lot 33 of Tract No. 2895, as per map recorded in Book 33, page 94, of Maps, in the office of the County Recorder of said County. PARCEL 24 An easement for public highway slopes, upon, over and across that portion of said Lot 33, described as follows: A strip of land 20 feet wide, the easterly line of which is coincident with the westerly line of Parcel 1 above and which extends Northerly from the Westerly prolongation of the southerly line of Parcel l above to the Westerly prolongation of the northerly line of said Parcel 1. CONDITIONS NOT COPIED It is understood that the pre-sent intention of the State of California is to construct and maintain a public highway on the lands hereinabove described. Accepted by State of California, November 16,1953 VII\_LA\_164\_A (221\_A) Copied by Remey, Mar. 1, 1954; Cross referenced by IWAMOTO 7-27-55

Recorded in Book 43436 Page 257, O.R., December 21,1953; #2797 Grantor: James M. Nakao, a single man State of California Grantee: (FM. 12400-1) Nature of Conveyance: Grant Deed Date of Conveyance: August 17,1953 Public Highway Slopes PARCEL 1: The easterly 59 feet of the southerly 200 feet of Lot 33 of Tract No.2895, as per map recorded in Book 33, page 94, of Maps, in the office of the County Recorder of said County. EXCEPT all oil, gas and Granted for Description: mineral rights under said land, as reserved by Arthur B. Steel, also known as A.B. Steel, a widower, Mildred T. Wright, a single woman, and Velma L. Morrell, a single woman, by deed recorded September 24,1952, in Book 39920, page 93, of Official Records, in said Recorder's office. PARCEL 2: An easement for public highway slopes, upon, over and across that portion of said Let 33, described as follows: A strip of land 20 feet wide, the easterly line of which is coincident with the westerly line of Parcel 1 above and which extends Northerly from the westerly prolongation of the southerly line of Parcel 1 above to the Westerly prolongation of the northerly line of said Parcel 1. The grantor understands that the present intention of the grantee i to construct and maintain a public highway on the land hereinabove described. CONDITIONS NOT COPIED Accepted by State of California, September 1,1953 VII-LA-164-A (221) W/side Hawthorne Ave.Sta.179+00 to Sta.180+90(Approx) Copied by Remey, Mar.1,1954; Cross referenced by IWAMOTO 7-28-55. Recorded in Book 43436 Page 265, O.R., December 21,1953; #2799 Grantor: Ola K. Daughenbaugh, a widow Grantee: State of California Nature of Conveyance: Grant Deed F.M: 12412 Date of Conveyance: August 25,1953 Granted for: <u>Public Highway Purposes</u> Description: That portion of Let 3 of Tract No.3315 as per map re-corded in Book 36 at page 22 of Maps of said County, described as follows: Beginning at a point in the west line of said lot, distant thereon S. 0°44 52" E. west line of said lot, distant thereon 5.0°44°52° E., l6.24 feet from the northwest corner thereof; thence along said west line, N.0°44°52″ W., l6.24 feet to said northwest corner; thence along the north line of said lot, N.86°50'34″ E., l4.01 feet to the northwest corner of the east l36.00 feet of said lot; thence along the west line of said east l36.00 feet, S.0°44°52″ E., l6.29 feet; thence S.87°01'38″ W., l4.01 feet to the point of beginning. The grantor further understands that the present intention of the granter is to construct and maintain a public bickwar on the of the grantee is to construct and maintain a public highway on the lands hereby conveyed in fee. CONDITIONS NOT COPIED Accepted by State of California, November 10,1953 VII\_LA\_77-A (120) S.Side Valley 362+363 Copied by Remey, Mar.1,1954; Cross referenced by KAHL 9-13-55

Recorded in Book 43436 Page 267, O.R., December 21,1953; #2800 Grantor: George Shutt and Methilde Shutt, h/w Grantee: State of California Nature of Conveyance: Grant Deed - M.M. 210-201 Date of Conveyance: October 23,1953 Granted for: (Purpose not stated) Description: That portion of Lot 6 in Block B of Maxson's Subdivision of the McLain Estate, as per map recorded in Book 31, page 50, of Miscellaneous Records, in the office of the County Recorder of said County, described as fellows: Beginning at the southeast corner of said as follows: Beginning at the southeast corner of said lot; thence N.67°06'40" W., along the southwesterly line of said lot, a distance of 175 feet; thence N.22°54'20" E., parallel with the southeasterly line of said lot, a distance of 155 feet; thence S. 67°06'40" E., parallel with the southwesterly line of said lot, a distance of 175 feet to the southeasterly line of said lot; thence S.22°54'20" W., along the southeasterly line of said lot, a distance of 155 feet to the point of beginning. EXCEPT the northeasterly 65 feet of the southeasterly 120 feet of said land. Accepted by State of California, November 16 1953 Accepted by State of California, November 16,1953 VII-LA-26-E (1654) At Maxson Rd. Copied by Remey, Mar. 1, 1954; Cross referenced by KAHL 9-13-55 Recorded in Book 43434 Page 333, O.R., December 21,1953; #2801 Marion Edison Corder and Thelma Irene Corder, h/w Grantor: State of California Grantee: Nature of Conveyance: Grant Deed M.M. 196 Date of Conveyance: October 2,1953 (Purpose not stated) Granted for: Lot 7 of Tract No.4785 as shown on map recorded in Book 55, Page 6 of Maps, in the office of the County Recorder of said County. Description: Accepted by State of California, October 22,1953 VII-LA-26-E (1500) On Meeker - KAHL ,9-13-55 Copied by Remey, Mar. 1, 1954; Cross referended by Recorded in Book 43434 Page 343, O.R., December 21,1953; #2802 Grantor: James Visceglia and Mary F.Visceglia, h/w State of California Grantee: Nature of Conveyance: Grant Deed (MM. 195) Date of Conveyance: November 12,1953 Granted for: (Purpose not stated) Description: Lot 1317 of Tract No.6170, as per map recorded in Book 70, Pages 50 to 53 of Maps, in the office of the County Recorder of said County. Accepted by State of California, November 27,1953 VII\_LA\_2\_LA\_1 (1685) N.side Del Valle St.Bet.Shoup.Ave.& Costanso St. Copied by Remey, Mar. 1, 1954; Cross referenced by IWAMOTO 8-17-55

**E-133**-

Recorded in Book 43434 Page 350, O.R., December 21,1953; #2803 Frederick L. Dennison and Millicent Dennison, h/w Grantor: State of California Grantee: Nature of Conveyance: Grant Deed (MM. 195) Date of Conveyance: October 23,1953 Granted for: (Purpose not stated) The northeasterly 50 feet of Lot 1598 of Tract No.6170, as per map recorded in Book 75, pages 6 to 11 inclus-ive, of Maps, in the office of the County Recorder of said County. Description: Accepted by State of California, November 5,1953 VII\_LA\_2\_LA\_1 (1586) S.side Del Valle St.Bet Fallbrook Ave.&Ponce Copied by Remey, Mar.1,1954; Cross referenced by Av Ave. IWAMOTO 8-17-55. Recorded in Book 43434 Page 359, O.R., December 21,1953; #2804 PatriciaDunlap, an unmarried woman Grantor: State of California Grantee: Nature of Conveyance: Grant Deed Date of Conveyance: October 19,1953 Granted for: (Purpose not stated) The southeasterly 50 feet of the northwesterly 150 feet of Lot 46 of Tract No.7222, as per map recorded in Book 85, pages 72 te 74 inclusive, of Maps, in the office of the County Recorder of said County. Description: Accepted by State of California, November 25,1953 VII-LA-2-LA-1 (1513) W.side of Del Valle St. NW'ly of San Luis Ave. Copied by Remey, Mar.1,1954; Cross referenced by Recorded in Book 43433 Page 12, O.R., December 21,1953; #1638 THE PEOPLE OF THE STATE OF CALIFORNIA,) acting by and through the Department No.601490 of Public Works, Parcel 18 Plaintiffy FINAL ORDER OF CONDEMNATION DONALD McDONALD, et al., Defendants. M.M. 158 NOW, THEREFORE, IT IS HEREBY ORDERED, ADJUDGED AND DECREED that the following described parcel of real property be, and it is hereby, condemned in fee to become the property of plaintiff for the use and purposes set forth in said complaint, to wit, a State highway for freeway purposes, the said real property being situate in the County of Los Angeles, State of California, and more particularly described as follows: PARCEL 18: PARCEL 18: That part of Lots 17 and 18 of the Park Villa Tract, in the City of Los Angeles, County of Los Angeles, as per map recorded in Book 12, Page 44, of Miscellaneous Records, of said County, de-scribed as follows: Beginning at the most southerly corner of said Let 17, running Northwesterly along the southerly line of Lets 17 and 18, a distance of 124.30 feet to the most westerly corner of said Lot 18; thence Northeasterly along the westerly line of said Let 18, a distance of 56 feet to land conveyed by Ira Phillips to F.J. Burge by deed recorded in Book 1507, page 233, of Deeds; thence Southeasterly along the line of land so conveyed 42.75 feet; thence northeasterly along the easterly line of land so conveyed 10 feet to the most westerly corner of land conveyed by Ira Phillips to Mary L. Smith by deed recorded in Book 1321, Page 21, of Deeds; thence Southeasterly along the line of land so conveyed to Smith and the line of land conveyed by Ira Phillips to Caroline Standolph by deed recorded in Book 1565, Page 304, of Deeds, 81.50 feet to

the easterly line of said Lot 17; thence Southwesterly along said easterly line of Lot 17, a distance of 66 feet to the said point of beginning. AND ALSO the morth 100 feet of the east 41-1/2 feet of beginning. said Lot 17 of the Park Villa Tract, described as follows: Beginning at the intersection of the southerly line of Washington Street with the westerly line of Estrella Avenue; thence Westerly along the southerly line of Washington Street, 41-1/2 feet; thence Southerly parallel with the westerly line of Estrella Avenue, 100 feet; thence Easterly parallel with the southerly line of Washington Street, 41-1/2 feet to the easterly line of said Lot 17; thence Northerly 100 feet to the said point of beginning. Containing

Northerly 100 feet to the said point of beginning. Containing 11931 square feet. CONDITIONS NOT COPIED , IT IS FURTHER ORDERED, ADJUDGED AND DECREED that all taxes penalties and costs due and payable to the County of Los Angeles, a body politic and corporate, and all liens, leaseholds and en-cumbrances of whatsoever kind and nature on the said real property be, and hereby are, cancelled, discharged and extinguished forever. Dated: Dec. 17, 1953

Richards

M.M. 202

Judge of the Superior Court Copied by Remey, Mar. 1, 1954; Cross referenced by EHNES 5-20-55

Recorded in Book 43457 Page 442, O.R., December 23,1953; #3398 Grantor: Harvey D. Henderson, an unmarried man and Robert D. Henderson, aka Robert H. Henderson, a single man State of California

Grantee: Nature of Conveyance: Grant Deed Date of Conveyance: October 30,1953 Granted for: (Purpose not stated) Description;

That portion of Lot 7 in Block "F" of Maxson's Subdivision of the McLain Estate, as per map recorded in Book 31, page 50, of Miscellaneous Records, in the office of the County Recorder of said County, described

as follows: Beginning at a point in the easterly line of said Lot 7, distant S.22°49'20" W., 70.00 feet from the most easterly corner of said lot; thence N.22°49'20" E., 70.00 feet to said most easterly corner; thence along the northeasterly line of said lot, N.67°14'25" W., 137.52 feet, more or less, to the south-erly line of Garvey Avenue, 100 feet wide, as described in deed re-corded in Book 11764, page 207, of Official Records of said County; thence along said Garvey Avenue, S 82822105" W to a point in said corded in Book 11764, page 207, or Ufficial Records of said County; thence along said Garvey Avenue, S.82°23'05" W., to a point in said southerly line, distant S.82°23'05"W., 25.00 feet thereon from the southerly line of the northeasterly 20.00 feet of said Lot 7; thence S.7°36'55" E., to a line parallel with the northeasterly line of said Lot 7 and which passes through the point of beginning; thence along said parallel line, S.67°14'25" E., to the point of beginning. Accepted by State of California, November 24,1953 VII-LA-26-E (1630) At Gilman VII-LA-29-E (10)07 Ru Gilman Copied by Remey, Mar. 2, 1954; Cross referenced by KAHL 9-13-55

Recorded in Book 43457 Page 403, O.R., December 23,1953; #3399 George Shutt and Methilde Shutt, h/w Grantor: State of California Grantee: M.M. 202 Nature of Conveyance: Grant Deed Date of Conveyance: October 20,1953 Freeway and Adjacent Frontage Road That portion of Lot 6 in Block B of Maxson's Subdiv-Granted for: Description: ision of the McLain Estate as shown on map recorded in Book 31, Page 50, of Miscellaneous Records, in the office of the County Recorder of said County, de-

scribed as follows: Beginning at a point in the

southwesterly line of said lot, (said line being the center line of Exline Street), distant thereon N. 67° 23' 18" W., 230.00 feet from the most southerly corner of said lot; thence along said southwesterly line, N. 67° 23' 18" W., 105.00 feet; thence parallel with the southeasterly line of said lot, N. 22° 37' 24" E., 33.74 feet to a curve concave Northerly and having a radius of 970.00 feet; thence Easterly along said curve, from a tangent which bears S. 72° 25' 07" E., through an angle of 4° 59' 56", a distance of 84.63; thence tangent to said curve, S. 77°25'03" E., 21.48 feet to a line parallel with said southeasterly line and passing through said point of beginning, thence along said parallel line, S. 22°37' 24" W., 48.56 feet to said point of beginning. This conveyance is made for the purposes of a freeway and This conveyance is made for the purposes of a freeway and

adjacent Frontage Road, and the grantor hereby releases and relinquishes to the grantee any and all abutter's rights. CONDITIONS NOT COPIED. The grantor understands that the present intention of the grantee is to construct and maintain a public highway on the land herein conveyed in fee. Accepted by State of California, November 16, 1953 VII--LA-26-E (1652) W. of Maxson Rd. Copied by Willett, Mar. 3, 1954; Cross Referenced by

KAHL 9-13-55

Recorded in Book 43457 Page 376, O.R. Dec. 23, 1953; #3400 Grantor: Jay Mayer and Ruth Mayer, h/w Grantee: <u>State of California</u> Nature of Conveyance: Grant Deed <u>M.M.155</u> Date of Conveyance: October 27, 1953 Granted for: (Purpose not stated) Description: Lot 10 of Tract No. 4880, as shown on map recorded in Book 117, Pages 91 to 93 inclusive, of Maps, in the office of the County Recorder of said County. Accepted by State of California, November 16, 1953 VII-LA-26-EMte (1427) On Tyler Conied by Willett. Mar. 3, 1954: Cross Referenced by Recorded in Book 43457 Page 376, O.R. Dec. 23, 1953; #3400

Copied by Willett, Mar. 3, 1954; Cross Referenced by

KAHL 9-13-55

-13-54

Recorded in Book 43459 Page 260, O.R., Dec. 23, 1953; #3402 Grantor: Lovina M. France, a widow, and Robert E. Boden and Alice V. Boden, h/w Grantee: <u>State of California</u> Nature of Conveyance: Grant Deed M.M. 172

Date of Conveyance: October 15, 1953 Granted for: (Purpose not stated) (Purpose not stated) Lot 171 of Winton & McLeod's Figueroa Street Tract No. 5, as shown on map recorded in Book 9, page 68, of Maps, in the office of the County Recorder of Description:

said County. Accepted by State of California, November 5, 1953 VII-LA-165-LA-3 (4272) S.S. 66th Street E. of Figueroa Street Copied by Willett, Mar. 3, 1954; Cross Referenced by Ehnes

Recorded in Book 43459 Page 277, O.R., Dec. 23, 1953; #3403 Grantor: Otto E. A. Schroeder and Margarethe A. Schroeder, h/w Grantee: <u>State of California</u> Nature of Conveyance: Grant Deed M.M. 172 Date of Conveyance: October 29, 1953 Granted for: (Purpose not stated) (Purpose not stated) Lot 400 of Winton & McLeod's Figueroa Street Tract Description: No. 5, as shown on map recorded in Book 9, page 68, of Maps, in the office of the County Recorder of said County. Accepted by State of California, November 16, 1953 VII-LA-165-LA-3 (4333) S.S. 69th St., E. of Figueroa Street Copied by Willett, Mar. 3, 1954; Cross Referenced by EHNA EHNES 6-13-55 Recorded in Book 43459 Page 265, O.R., Dec. 23, 1953; #3404 Grantor: Ray T. Vaughn and June C. Vaughn, h/w Grantee: <u>State of California</u> Nature of Conveyance: Grant Deed (MM. 166) Date of Conveyance: October 29, 1953 Granted for: (Purpose not stated) Description: Lot 14 in Block 3 of Tract No. 11858, as shown on map recorded in Book 220, Pages 43 and 44 of Maps, in the office of the County Recorder of said County. Accepted by State of California, November 10, 1953 VII-LA-167-A (1474) S. Side Summerdale Copied by Willett, Mar. 3, 1954; Cross Referenced by WAMOTO 8-18-55 Recorded in Book 43459 Page 267, O.R., Dec. 23, 1953; #3405 Grantor: Leonard O. Grudt, a married man, who acquired title as a single man, and Pearl E. Grudt, his wife Grantee: <u>State of California</u> Nature of Conveyance: Grant Deed (MM. 166) Date of Conveyance: November 4, 1953 Granted for: Purpose not stated) Description: Lot 8 in Block 4 of Tract No. 11858, as shown on map recorded in Book 220, Pages 43 and 44 of Maps, in the office of the County Recorder of said County. Accepted by State of California, November 16, 1953 VII-LA-167-A (1496) N. Side Summerdale Copied by Willett, Mar. 3, 1954; Cross Referenced by IWAMOTO 8-18-55 Recorded in Book 43459 Page 269, O.R., Dec. 23, 1953; #3406 Grantor: Christ H. Virnig and Ella M. Virnig, h/w Grantee: <u>State of California</u> Nature of Conveyance: Grant Nature of Conveyance: Grant Deed Date of Conveyance: October 30, 1953 Granted for: (Purpose not stated) Description: Lot 6 in Block 4 of Tract No. 11456 as shown on map recorded in Book 207, pages 29 and 30 of Maps, in M.M. 163 the office of the County Recorder of said County. CONDITIONS NOT COPIED. Accepted by State of California, November 16, 1953 VII-LA-167-B- (1835) Copied by Willett, Mar. 3, 1954; Cross Referenced by KAHL 9-14-55 E--133

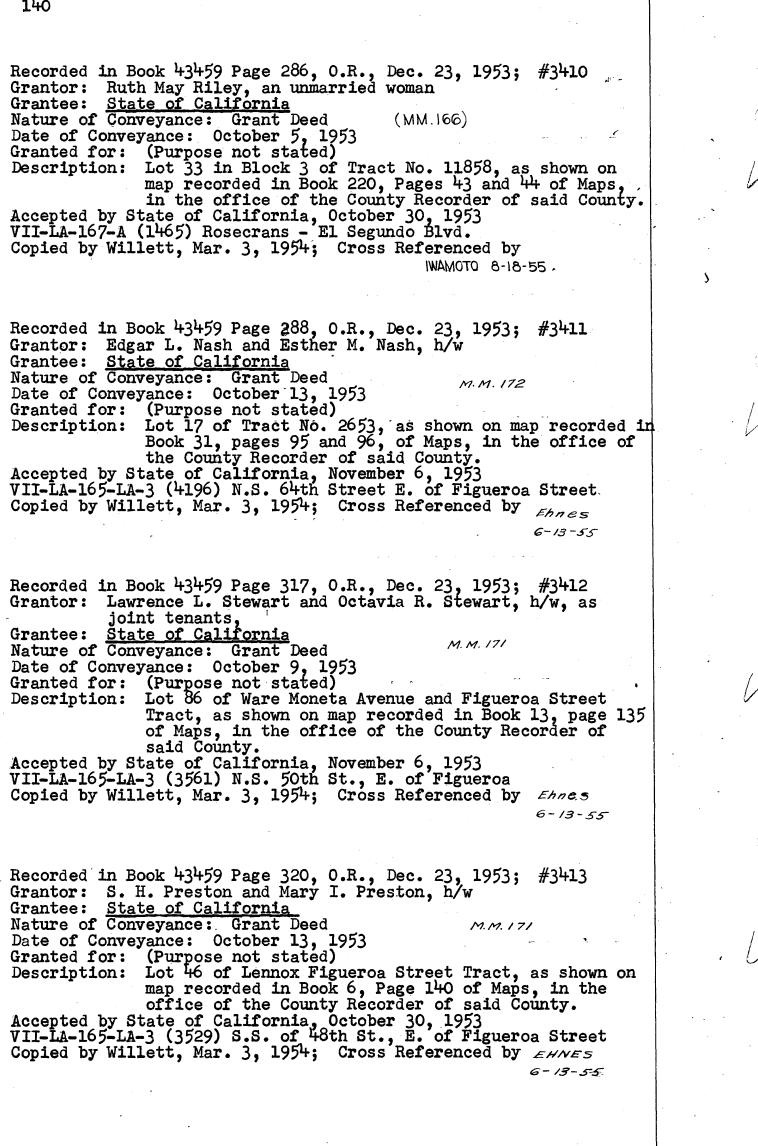
Recorded in Book 43459 Page 274, 0.R., Dec. 23, 1953; #3407 Grantor: Carson Estate Company Grantee: <u>State of California</u> Nature of Conveyance: Grant Deed C.S.B-1729-3 Date of Conveyance: October 20, 1953 Public Highway Granted for: That portion of Lot XIV of the Hellman Tract, as Description: shown on map recorded in Book 2, pages 524 and 525, of Miscellaneous Records, in the office of the County Recorder of said County, described as follows: Beginning at the intersection of the westerly Beginning at the intersection of the westerly prolongation of the southerly line of Lot "A" of said tract-with the easterly line of the 120-foot right of way marked "Pacific Electric Railway" as shown on the Licensed Surveyor's Map, filed in Book 20, page 23, of Record of Surveys, in said Recorder's Office; thence Northerly along said easterly line 384.50 feet; thence Easterly parallel with said southerly line of Lot "A" to the westerly line of Alameda Street, 60 feet wide, as shown on said Licensed Surveyor's Map being the TRUE POINT OF BEGINNING for this description; thence Southerly along said westerly line 39.72 feet to the point of tangency thereof with a curve concave Westerly and having a radius of 5592.75 feet; thence Southerly along said last mentioned curve, through an angle of 1° Ol' 31", an arc distance of 100.09 feet; thence Westerly, radial to said curve, to a curve concentric with and distant Westerly 20 feet, measured along said radial line; thence Northerly along said concentric curve through concentric with and distant Westerly 20 feet, measured along said radial line; thence Northerly along said concentric curve through an angle of 1° Ol' 31", an arc distance of 99.74 feet; thence Northerly, parallel with said course having a length of 39.72 feet, to said certain course above described as "thence Easterly parallel with said southerly line of Lot "A"; thence Easterly along said last mentioned course to said TRUE POINT OF BEGINNING. CONDITIONS NOT COPIED. The grantor further understands that the present intertion of the The grantor further understands that the present intention of the grantee is to construct and maintain a public highway on the lands hereby conveyed in fee. Accepted by State of California, November 16, 1953 VII-LA-175-A (794) W'ly of Sta. 1+30 to Sta. 2+70 (Approx.) Alameda St. Copied by Willett, Mar. 3, 1954; Cross Referenced by KAHL 9-14-55 Recorded in Book 43459 Page 281, O.R., Dec. 23, 1953; #3408 Grantor: Mamie Higgins, a widow Grantee: <u>State of California</u> Nature of Conveyance: Grant Deed (MM.211) · Date of Conveyance: October 19, 1953 Granted for: <u>Public Highway</u> <u>Public Highway</u> That portion of Lot 74 of the McDonald Tract as per Description: PARCEL 1: map recorded in Book 15 at pages 21 and 22 of

Miscellaneous Records of said County, conveyed to Mamie Higgins, a widow, by deed recorded April 9, 1 in Book 41428, page 9 of Official Records of said County, lying Southerly of a line parallel with and distant 25.00 1953,

County, lying Southerly of a line parallel with and distant 25.00 feet Northerly, measured at right angles, from the north line of 174th Street, 60 feet wide, shown on said map as an unnamed street. <u>PARCEL 2:</u> That portion of said Lot 74, described as follows: Beginning at the intersection of the parallel line described in Parcel 1 above, with the westerly line of Western Avenue, 60 feet wide, shown on said map as an unnamed street; thence Northerly along said westerly line, 20.00 feet; thence Westerly at right angles to said westerly line, 10.00 feet; thence Southwesterly in a direct line to a point on said parallel line, distant 30.00 feet Westerly from said point of beginning; thence Easterly along said parallel line, 30.00 feet to the said point of beginning.

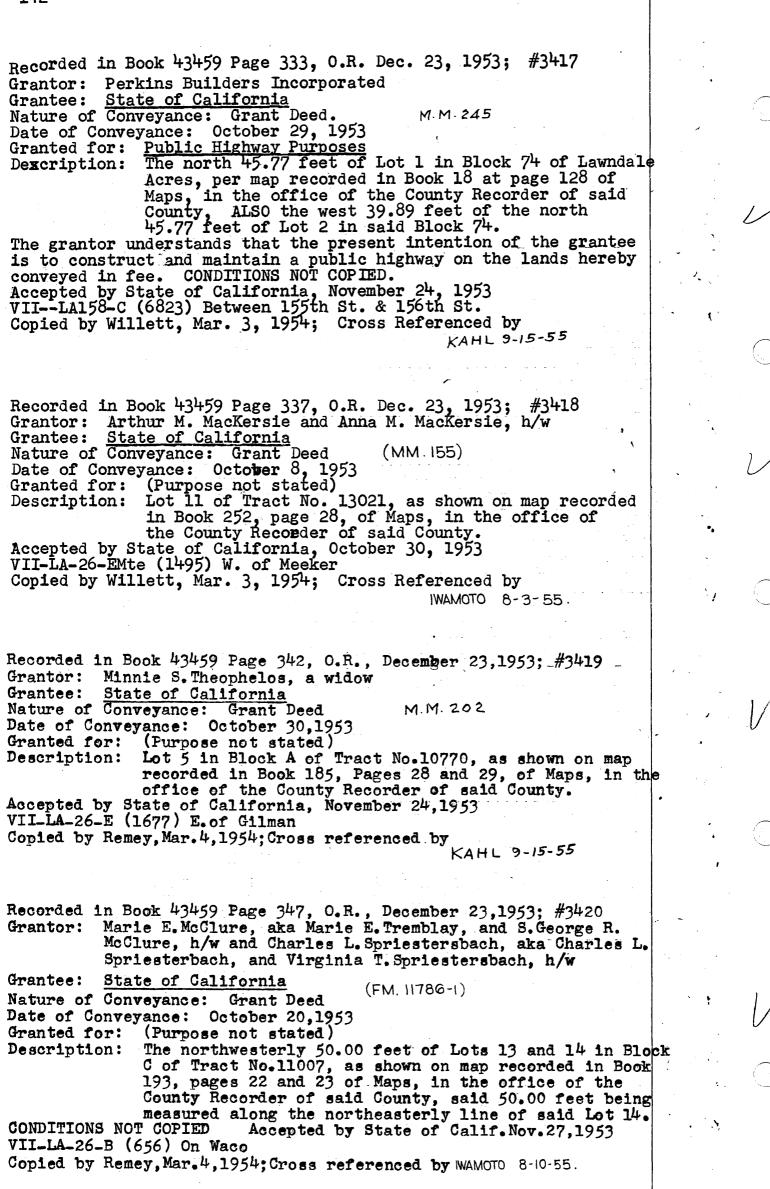
138

The grantor understands that the present intention of the grantee is to construct and maintain a public highway on the lands hereby conveyed in fee. CONDITIONS NOT COPIED. hereby conveyed in fee. CONDITIONS NOT COPIED. Accepted by State of California, November 24, 1953 VII-LA-175-Gar (708) 174th St. and Western Ave. Copied by Willett, Mar. 3, 1954; Cross Referenced by WAMOTO 9-16-55 Recorded in Book 43469 page 151, O.R., December 24, 1953; #1954 Grantor: Margarette Thornton, also known as Margarette A. Thornton an unmerried woman State of California Grantee: Nature of Conveyance: Grat Deed M.M. 172 Date of Conveyance: October 10, 1953 Granted for: (purpose not stated) Lot 10 of Tract No. 3467 as shown on map recorded in Book 37 page 93 of Maps in the office of the County Recorder of said County. Description: Accepted by State of California, November 27, 1953 VII LA 165-LA-3 (4342) N.S.70th St., E. of Figueroa Street Copied by Rose, March 3, 1954; Cross Referenced by Ehne Ehnes 6-13-55 Recorded in Book 43469 page 130, O.R., December 24, 1953; #1955 Grantor: Clyde R. Dunn a single man and Caroline C. Dunn, his mather Grantee: <u>State of California</u> a widow Nature of Conveyance: Grant Deed Date of Conveyance: October 22, 1953 M.M. 172 (purpose not stated) Granted for: Description: Lot 96 of Winton & McLeod's Figueroa Street Tract No. 5 as shown on map recorded in Book 9 page 68 of Maps in the office of the County Recorder of said County. Accepted by State of California, November 16, 1953 VII LA 165-LA-3 (4259) N.S. 66th St., E. of Figueroa Street Copied by Rose, March 3, 1954; Cross Referenced by Ehnes 6-13-55 Recorded in Book 43459 Page 284, O.R., Dec. 23, 1953; #3409 Grantor: Wesley Long and Velma L. Long, h/w Grantee: <u>State of California</u> Nature of Conveyance: Grant Deed (MM. 166) Date of Conveyance: October 29, 1953 Granted for: (Purpose not stated) (Purpose not stated) Lot 12 in Block 3 of Tract No. 11858, as shown on map recorded in Book 220, Pages 43 and 44 of Maps, in the office of the County Recorder of said County Description: Accepted by State of California, November 10, 1953 VII-LA-167-A- (1476) 8. Side Summerdale Copied by Willett, Mar. 3, 1954; Cross Referenced by WAMOTO 9-16-55 E-133



Recorded in Book 43459 Page 323, O.R., Dec. 23, 1953; #3 Grantor: William C. F. Van Steenhoven and Johanna K. Van #3414 Steenhoven, h/w Grantee: <u>State of California</u> Nature of Conveyance: Grant Deed Date of Conveyance: October 26, 1953 Granted for: (Purpose not stated) Description: Lot 15 in Block F of Mor M.M. 186 Lot 15 in Block E of Moneta Avenue Home Tract, as Description: shown on map recorded in Book 11, Page 58 of Maps, in the office of the County Recorder of said County. Accepted by State of California, November 5, 1953 VII-LA-165-LA-2 (5079) N.S. 97th St. E. of Figueroa St. Copied by Willett, Mar. 3, 1954; Cross Referenced by KAHL 9-14-55 Recorded in Book 43459 Page 326, O.R., Dec. 23, 1953; #3415 Grantor: Noriyoshi Matsui and Shizu Matsui, h/w Grantee: <u>State of California</u> Nature of Conveyance: Grant Deed Date of Conveyance: October 21, 1953 Granted for: <u>Public Highway Purposes</u> Description: All that real property in the City of Torrance, County of Los Angeles, State of California, described as: <u>PARCAL 1:</u> A strip of land 34.00 feet of the easterly 59.00 feet of the following described property: The southerly 132.91 feet, measured along the east line of the east 055.49 feet, measured along the south line of the north 12 acres computed to side lines of adjoining streets, of Lot 17 of the Meddow Park Tract, as per map recorded in Book 15, page 60 of Miscellaneous Records, in the office of the County Recorder of said County. Grantee: <u>State of California</u> County Recorder of said County. CONDITIONS NOT COPIED. PARCEL 2: The grantor further understands that the present intention of the grantee is to construct and maintain a public highway on the lands hereby conveyed in fee. Accepted by State of California, November 10, 1953 VII-LA-164-Tor (177) Wly of Sta. 43450 to Sta. 44490 (Approx.) Copied by Willett, Mar. 3, 1954; Cross Referenced by Recorded in Book 43459 Page 330, O.R., Dec. 23, 1953; #3416 Grantor: Anton Winieck, a single man Grantee: <u>State of California</u> Nature of Conveyance: Grant Deed M.M. 245 Date of Conveyance: October 29, 1953 (Purpose not stated) The south 88.00 feet of Lots 1 and 2 in Block 74 of Granted for: Description: Lawndale Acres, Sheet No. 3, as per map recorded in Book 18, page 128 of Maps, in the office of the County Recorder of said County. Accepted by State of California, November 24, 1953 VII-LA-158-C (6825) Between 155th St. & 156th St. Copied by Willett, Mar. 3, 1954; Cross Referenced by KAHL 9-15-55 :

141



Recorded in Book 43459 Page 356, O.R., December 23,1953; #3421 Valley Water Company Gaantor: State of California Conveyance: Grant Deed Grantee: Nature of Conveyance: : MM 226 Date of Conveyance: September 17,1953 Granted for: Freeway Description:

That portion of Lot 1 in Block 23 of Frintridge, as shown on map recorded in Book 35, pages 47, et seq.,

snown on map recorded in Book 35, pages 47, et seq., of Maps, in the office of the County Recorder of said County, described in deed recorded in Book 21385, page 175, of Official Records, in the office of the County Recorder of said County, lying Northeasterly of the follow-ing described line: Beginning at the intersection of the southwast-erly line of Michigan Ave., 66 feet wide, with the easterly line of Georgian Road, 50.00 feet wide, formerly Centre St., as said inter-section is shown on map of Tract No.5676 recorded in Book 70, pages 35 and 36 of said Maps: thence Southeasterly, along a curve concave section is shown on map of Tract No.5676 recorded in Book 70, pages 35 and 36 of said Maps; thence Southeasterly, along a curve concave Southwesterly, having a radius of 3000 feet, to a point in that certain curve having a length of 107.68 feet in the northerly line of Meadow Grove St., 50.00 feet wide, as shown on map of Tract No. 4138, recorded in Book 46, page 50 of said Maps, said last ment-ioned point being distant along said certain curve 65.00 feet West-erly from the easterly terminus thereof. This conveyance is made for the purposes of a freeway. CONDITIONS NOT COPIED Accepted by State of California, November 10,1953 VII-LA-9-B (901) SE Corner Georgian Rd & Michigan Ave. Copied by Remev.Mar.4.1954: Cross referenced by OGAWA Copied by Remey, Mar. 4, 1954; Cross referenced by OGAWA 12-14-54

Recorded in Book 43459 Page 373, O.R., December 23,1953; #3423 Grantor: Robbin D.Layman, a single man State of California Grantee: (MM. 195) Nature of Conveyance: Grant Deed Date of Conveyance: October 19,1953 Granted for: (Purpose not stated) Lot 1598, except the northeasterly 200 feet thereof, Description:

Accepted by State of California, November 16,1953 VII\_LA\_2\_LA\_1 (1582) S. side Del Valle St. Bet.Fallbrook Ave.& Ponce Ave.

Copied by Remey, Mar. 4, 1954; Cross referenced by IWAMOTO 8-17-55

Recorded in Book 43459 Page 399, O.R., December 23,1953; #3424 Eugene A.Kohler and Katherine M.Kohler, h/w Grantor: State of California Grantee: Nature of Conveyance: Grant Deed (MM. 195) Date of Conveyance: Granted for: (Purpo October 23,1953 (Purpose not stated) All of Lot 41, except the westerly 150 feet, said 150 Description:

feet being measured at right angles from the westerly Accepted by State of California, November 5,1953 VII\_LA\_2\_LA\_1 (1539) S.W.Corner Del Valle St. and Rigoletto St.

Copied by Reney, Mar. 4, 1954; Cross referenced by IWAMOTO 8-17-55

E-133-

144 Recorded in Book 43459 Page 386, O.R., December 23,1953; #3425 Ward J.Knox and Lenora J.Knox, h/w Grantor: <u>State of California</u> Grantee: Nature of Conveyance: Grant Deed (CS.B-613-4) Date of Conveyancel September 22,1953 Granted for: Public Highway Purposes Description That portion of the northwest quarter of the northeast quarter of Section 18, Township 4 South, Range 11 West, in the Rancho Los Coyotes, in said County, described as follows: Beginning at the northeast corner of said northwest quarter; thence along the north line of said northwest quarter, S.89°22'58" W., 165.00 feet to a line of said northwest quarter, S.89°22'58" W., 165.00 feet to a line parallel with the east line of said northwest quarter; thence along said parallel line, S.0°20'22" E., 49.88 feet to a curve concave Northerly and having a radius of 20053 feet; thence Easterly along said curve, from a tangent that bears N.87°58'03" E., through an angle of 0°03'05", a distance of 17.99 feet; thence tangent to said curve, N.87°54'58" E., 147.09 feet to the east line of said northwest quarter; thence along said east line N.0°20'22" W., 45.67 feet to the point of beginning. EXCEPT therefrom that portion, if any, included within the lines of any public road. CONDITIONS NOT COPIED The granter further understands that the present intention of the included within the lines of any public road. CONDITIONS NOT COPI The grantor further understands that the present intention of the grantee is to construct and maintain a public highway on the lands hereby conveyed in fee. Accepted by State of California, November 5,1953 VII-LA-178-A (110) Copied by Remey, Mar. 4, 1954; Cross referenced by IWAMOTO 8-16-55 Recorded in Book 43459 Page 204, O.R., December 23,1953; #3426 Oscar M. Bark and Evelyn A. Bark, h/w Grantor: Grantee: <u>State of California</u> Nature of Conveyance: Grant Deed (MM. 166) Date of Conveyance: October 28,1953 Granted for: (Purpose not stated) Description: Lot 11 in Block 3 of Tract No.11858, as shown on map recorded in Book 220, Pages 43 and 44 of Maps, in the office of the County Recorder of said County. Accepted by State of California, November 10,1953 VIIILA-167-A-(1477) S.Side Summerdale Copied by Remey, Mar. 4, 1954; Coss referenced by IWAMOTO 8-18-55 Recorded in Book 43459 Fage 206, O.R., December 23,1953; #3427 Grantor: Helen Barnhart, who acquired title as Helen Katheryn Martin, as her separate property State of California Grantee: M. M. 172 Nature of Conveyance: Grant Deed Date of Conveyance: October 27,1953 (Purpose not stated) Lot 7 of That No.3467, as shown on map recorded in Book 37, page 93, of Map's, in the office of the Granted for: Description: County Recorder of said County. Accepted by State of California, November 10,1953 VII-LA-165-LA-3 (4345) N.S.70th St., E.of Figueroa Street Copied by Remey, Mar. 4,1954; Cross referenced by Ehnes Ehnes 6-13-55

**E\_1**33\_

Recorded in Book 43459 Page 208, O.R., December 23,1953; #3428 Luther Johnson and Victoria Johnson, h/w Grantor: State of California Grantee: Nature of Conveyance: Quitclaim Deed M. M. 172 Date of Conveyance: October 30,1953 Granted for: (Purpose not stated) All right, title and interest, in and to all that Description: certain real property in the City of Los Angeles, County of Los Angeles, State of California, described as: Lot 10 of Tract No.3467, as per map recorded in Book 37, page 93, of Maps, in the office of the County Recorder of said County. Accepted by State of California, November 27,1953 VII-LA-165-LA-3 (4342-A) Copied by Remey, Mar. 4, 1954; Cross referenced by Ehnes 6-13-55 Recorded in Book 43459 Page 210, O.R., December 23,1953; #3429 Grantor: May M. Hatch, a widow State of California Grantee: . M.M. 171 Nature of Conveyance: Grant Deed Date of Conveyance: November 5,1953 Granted for: (Purpose not stated) Lot 23 in Block A of Walter's Moneta Ave. and Fig-ueroa St. Tract, as shown on map recorded in Book 7, Description: page 156 of Maps, in the office of the County Recorder of said County. Accepted by State of California, November 25,1953 VII-LA-165-LA-3 (3596) S.S.51st St., E. of Figueroa Copied by Remey, Mar. 4,1954; Cross referenced by EM. Ehnes 6-13-55 Recorded in Book 43459 Page 212, O.R., December 23,1953; #3430 Glenn B.Kerr, a widower Grantor: State of California Grantee: (MM. 196) Nature of Conveyance: Grant Deed November 10,1953 Date of Conveyance: Granted for: Freeway That portion of Lot A of Tract No.1268, as shown on map recorded in Book 18, page 51 of Maps, in the Description: office of the County Recorder of said County, described office of the County Recorder of said County, describe as follows: Beginning at a point in the northwest-erly line of Tract No.10882, as shown on map recorded in Book 188, pages 49 and 50, of said Maps, distant thereon, S.38° 18'21" W., 15.67 feet from the most northerly corner of Lot 7 in Block A of said Tract No.10882; thence N.83°31'37" W., 58.36 to the northwesterly line of said Lot A; thence along said northwesterly line, N.42°17'07" E., 297.57 feet to the most northerly corner of said Lot A; thende along the northeasterly line of said Lot A, S.50° 39'34" E., 28.94 feet to said northwesterly line of Tract No.10882; thence along said northwesterly line, S.38°18'21" W., 265.54 feet to said point of beginning. This conveyance is made for the pur-poses of a freeway. CONDITIONS NOT COPIED poses of a freeway. CONDITIONS NOT COPIED Accepted by State of California, December 1,1953 VII-LA-26-E (1533) Copied by Remey, Mar. 4, 1954; Cross referenced by IWAMOTO 8-30-55

E-133

146 Recorded in Book 43459 Page 214, O.R., December 23,1953; #3431 Grantor: Leo Keough and Ethel Keough, h/w Grantee: State of California Nature of Conveyance: Grant Deed Date of Conveyance: November 9,1953 Granted for: (Purpose not stated) M. M. 17.1 Lot 23 in Block B of Walter's Moneta Ave. and Figueroa Description: St.Tract, as shown on map recorded in Book 7, Page 156 of Maps, in the office of the County Recorder of said County. Accepted by State of California, November 24,1953 VII-LA-165-LA-3 (3617) S.S. 52nd St., E. of Figueroa Copied by Remey, Mar. 4,1954; Cross referenced by Ehnes 6-13-55 Recorded in Book 43459 Page 216, O.R., December 23,1953; #3432 Grantor: Mary P.Hill, a widow State of California Grantee: Nature of Conveyance: Grant Deed M. M. 172 Date of Conveyance: October 23,1953 Granted for: (Purpose not stated) Lot 336 of Winton & McLeod's Figueroa Street Tract Description: No.5, as shown on map recorded in Book 9, page 68, of Maps, in the office of the County Recorder of said County. Accepted by State of California, November 10,1953 VII-LA-165-LA-3(4309) S.S.68th St., E.of Figueroa Street Copied by Remey, Mar. 4, 1954; Cross referenced by Ehnes 6-13-55 Recorded in Book 43459 Page 220, O.R., December 23,1953; #3434 Grantor: Bertha Elma Harding, a widow Grantee: State of California State of California Nature of Conveyance: Grant Deed M.M. 171. Date of Conveyance: November 12,1953 Granted for: (Purpose not stated) Description:Lot 27 in Block B of Walter's Moneta Ave.and Figueroa St. Tract, as shown on map recorded in Book 7, page 156 of Maps, in the office of the County Recorder of said County. Accepted by State of California, November 24,1953 VII-LA-165-LA-3 (3615) S.S.52nd St., E.of Figueroa Copied by Remey, Mar. 4,1954; Goss referenced by Ehnes 6-13-55 Recorded in Book 43459 Page 231, O.R., December 23,1953; #3435 Grantor: Peter Congelliere and Edath Congelliere, h/w State of California Grantee: Nature of Conveyance: Grant Deed M.M.185\_ Date of Conveyance: October 30,1953 Granted for: (Purpose not stated) That portion of Lot 21 of Stimson Bro's Resubdivision of Farm Lots 18 and 19 of the South Gardena Tract, as shown on map recorded in Book 52, page 98, of Description: As shown on map recorded in Book 52, page 90, of Miscellaneous Records, in the office of the County Recorder of said County, described as follows: Beginning at a point in the westerly line of said Lot 21 distant Northerly thereon 223.00 feet from the southwesterly corner of said Lot 21; thence Northerly along said westerly line 269.77 feet;

thence Easterly along a straight line 220.06 feet, more or less, to a point in the easterly line of said Lot 21, distant Northerly thereon 76.23 feet from its intersection with a line parallel with the southeasterly line of said Lot 21, which passes through the point of beginning; thence Southerly along said easterly line 76.23 feet; thence Southwesterly along said parallel line 293.00 feet to the point of beginning. CONDITIONS NOT COPIED to the point of beginning. CONDITIONS NOT COPIED Accepted by State of California; November 24,1953 VII-LA-165-LA-2 (5949) Sta.680+50 - 682+50 Copied by Remey, Mar. 4, 1954; Cross referenced by KAHL 9-15-55 Recorded in Book 43459 Page 251, O.R., December 23,1953; #3436 Grantor: Cleo Baylis and Ernest M. Baylis, wife and husband Grantee: State of California Nature of Conveyance: Grant Beed Date of Conveyance: October 14,1953 M.M. 132 **D**ranted for: (Purpose not stated) That portion of Town of Minneapolis, known as the Description: Lindley Tract, as per map showing vacation on certain streets recorded in Book 53, Page 55 of Miscellaneous Records, of said County, described as follows: Beginning at a point in the southeasterly line of said Lindley Tract at the most southerly corner of parcel "F" described in deed from Los Angeles Trust & Savings Bank to Justin W.Dickinson, recorded in Book 1016 Page 196 of Official Becords of said County. recorded in Book 1116, Page 196 of Official Records of said County; thence N.43°29'55" W., 206.57 feet; thence S.46°30'05" W., 134.93 feet to the southeasterly prolongation of the northeasterly line of parcel "D" as described in said deed; thence S.43°29'55" E., 155.26 feet to said southeasterly line of the Lindley Tract; thence N.67° 19'15" E., 144.36 feet to the point of beginning. Said land is a portion of parcel 70 as shown on Licensed Surveyor's Map filed in Pack 22 Book 12, Page 8 of Record of Surveys, of said County. Accepted by State of California, November 16,1953 VII-LA-162-LA (33) Larga Ave. E. of Fletcher Dr. Copied by Remey, Mar. 4, 1954; Cross referenced by Ehnes 4-28-55 Recorded in Book 43459 Page 253, O.R., December 23,1953; #3437 Grantor: H.Clay Kellogg and Dorothy L.Kellogg, h/w State of California Grantee: Nature of Conveyance: Grant Deed M.R. 52-3 Date of Conveyance: October 27,1953\_FM.20031. Ref. Only Granted for: (Purpose not stated) Those portions of Lot 8,9,12 and 13 of E.N.McDonald's Subdivision of Lot 8 of the 750 Acre Tract of Maria Description: Machado de Rocha in the Rancho San Pedro, as per map recorded in Book 52, page 3 of Miscellaneous Records, in the office of the County Recorder of said County, described as follows: Beginning at a point in the westerly line of said Lot 12 distant N.0°20'30" E., 703.06 feet from the intersection of the southerly prolongation of said westerly line with the center line of Sepulveda Boulevard, 50 feet wide, said point being the northwesterly corner of the land described in Parcel 4 of the deed to Bego Corporation recorded on July 25, 1941 as Instrument No. 1638 in book 18593 page 301 of Official Records, in said office; thence along the boundary lines of said land, S.89°49'10" E., 635 feet, S.0°20'30" W., 407.28 feet and S.89°36'35" E., to the easterly line of said Lot 13; thence Northerly along the easterly lines of said Lots 13,12,9 and 8 to a point in the easterly line of said Lot 8 distant Southerly 50 feet from the northeasterly corner of said Lot 8; thence along the southerly and easterly lines of the land described in deed to John C.Feys Corporation recorded on August **E-133** 

9,1949 as Instrument No.1083 in book 30730, page 290 of said Official Records, N.89°49'10" W., 632.84 feet, S.0°20'30" W., 864.09 feet and N.89°49'10" W., 662 feet to said westerly line of Lot 12; thence S.0°20'30" E., to the point of beginning: EXCEPT therefrom those portions of Lots 8, 9 and 12 lying Easterly of a line that is parellel with and distant 4'30 feet Westerly from the westerly line of the 100-foot strip of land, as described in the deeds to the county of Los Angeles, recorded in Book 12174, page 383, in Book 12292, page 67, and in Book 12260, page 194, all of said Official Records. ALSO EXCEPT therefrom that portion of Lot 13, bounded on the North by the northerly line of said Lot 13, bounded on the South by the easterly line of said Lot 13, bounded on the South by the northerly line of the land described in said Parcel 4 of deed to Bego Corporation, and bounded on the West by a line parallel with and distant Westerly 430 feet, measured at right angles, from the westerly line of Figueroa Street, 100 feet wide, as described in said deeds to said County. CONDITIONS NOT COFIED Accepted by State of California, November 27,1953 VILLA-165\_A (6639) Copied by Remey, Mar.4,1953; Cross referenced by CUSIMANO 9-23-55

easterly line of said lot with the northerly line of the parcel of land described in deed to the State of California recorded in Book l2076, page 191, of Official Records, in said office; thence along said easterly line, N. 0° 28' 59" W., 124.02 feet to a line parallel with and distant 124.00 feet Northerly, measured at right angles, from said northerly line; thence along said parallel line, N. 89° 34' 50" W., 19.55 feet; thence N. 84° 48' 37" W., 273.01 feet to the point of tangency of this course with a curve concave Northerly and having a radius of 158.00 feet; thence Westerly along said curve through an angle of 14° 14' 34", a distance of 39.28 feet to the westerly line of the easterly 329.45 feet (measured along the northerly line of said lot) of said lot; thence along said westerly line, S. 0° 28' 59" E., 154.79 feet to said northerly line; thence along said northerly line, S. 89° 34' 50" E., 329.46 feet to said point of beginning. EXCEPTING THEREFROM that portion thereof described in deed to

EXCEPTING THEREFROM that portion thereof described in deed to the State of California, recorded in Book 18470, page 349, of said Official Records.

This conveyance is made for the purposes of a freeway and adjacent frontage road.

The grantor understands that the present intention of the grantee is to construct and maintain a public highway on the lands hereby conveyed in fee. CONDITIONS NOT COPIED. Accepted by the State of California, Nov. 16, 1953 VII-LA-26-WCov (1116) E. of Hollenbeck Copied by Willett, Mar. 4, 1954; Cross Referenced by

- WAMOTO 8-12-55

Recorded in Book 43459 Page 263, O.R., Dec. 23, 1953; #3439 Grantor: Garvey and Stickney, a co-partnership, consisting of Paul W. Garvey partner, and E. Kline Stickney, partner Grantee: <u>State of California</u> Nature of Conveyance: Grant Deed (FM. 11786-2) Date of Conveyance: October 30, 1953 Granted for: (Purpose not stated) Description: Lots 63 and 64 of Tract No. 16738, as shown on map recorded in Book 409, pages 34 and 35, of Maps, in the office of the County Recorder of said County. Accepted by State of California, Dec. 1, 1953 VII--LA-26-WCov (1093) At Toland Copied by Willett, Mar. 4, 1954; Cross Referenced by IWAMOTO 8-12-55 Recorded in Book 43459 Page 271, O.R., Dec. 23, 1953; #3440 Grantor: Ella Brown, a widow Grantee: <u>State of California</u> Nature of Conveyance: Grant Deed M. M. 196 Date of Conveyance: November 10, 1953 Granted for: Freeway Purposes Description: That portion of Lot 3 of Tract No. 4785, as shown on map recorded in Book 55, page 6, of Maps, in the office of the County Recorder of said County, described as follows: Beginning at the most southerly corner of said lot; thence Northeasterly, along the southeasterly line of said lot, a distance of 37.00 feet; thence Westerly, in a direct line, to a point in the southwesterly line of said lot, distant thereon 38.94 feet Northwesterly from said point of beginning; thence Southeasterly, along said southwesterly line, 38.94 feet to said point of beginning. This conveyance is made for the purposes of a freeway and the grantor hereby releases and relinquishes to the grantee any and all abutter's rights. CONDITIONS NOT COPIED. Date of Conveyance: November 10, 1953 .\* abutter's rights. CONDITIONS NOT COPIED. Accepted by State of California, November 24, 1953 VII-LA-26-E (1503) Between Meeker & Peck Copied by Willett, Mar, 4, 1954; Corss Referenced by KAHL 9-15-55 Recorded in Book 43459 Page 279, O.R., Dec. 23, 1953; #3441 Grantor: A. A. Barnhart and Pauline Barnhart, h/w; Lemuel Barnhart and Nora Barnhart, h/w; and Audrey N. Barnhart and Audrey Barnhart, h/w <u>State of California</u> Grantee: (MM. 195) Nature of Conveyance: Grant Deed Date of Conveyance: October 23, 1953 Granted for: (Purpose not stated) Description: The northeasterly 125 feet of Lot 1570 of Tract No. 6170, as per map recorded in Book 75, pages 6 to 11 inclusive, of Maps, in the office of the County Recorder of said County. Accepted by State of California, November 16, 1953 VII--LA-2-LA-1 (1619) SW Corner Del Valle St. & Sale Ave. Copied by Willett, Mar. 4, 1954; Cross Referenced by WAMOTO 8-17-55 133 E-(128)

Recorded in Book 43459 Page 326, O.R., Dec. 23, 1953; #3415 Grantor: Noriyoshi Matsui and Shizu Matsui, h/w Grantee: <u>State of California</u> Nature of Conveyance: Grant Deed F.M.11106-2 Date of Conveyance: October 21, 1953 Granted for: <u>Public Highway Purposes</u> Description: <u>PARCEL 1</u>: A strip of PARCEL 1: A strip of land 34.00 feet in width being the westerly 34.00 feet of the easterly 59.00 feet of the following described property: The southerly 132.91 feet, measured along the east line of the east 655.49 feet, measured along the south line of the north 12 acres computed to side lines of adjoining streets, of Lot 17 of the Meadow Park Tract, as per map recorded in Book 15, page 60 of Miscellanceus Bacords, in the office of the County page 60 of Miscellaneous Records, in the office of the County Recorder of said County. <u>PARCEL 2</u>: All right, title and interest, in and to the California State Highway abutting the above described property. The grantor further understands that the present intention of the grantee is to construct and maintain a public highway on the lands hereby conveyed in fee. Conditions not copied. Accepted by State of California, November 10, 1953 VII-LA-164-Tor (177) Wly of Sta. 43#50 to Sta 44#90 (Approx.) Copied by Willett, Mar. 4, 1954; Cross Referenced by KAHL 9-15-55 Recorded in Book 43498 Page 287, O.R., Dec. 31, 1953; #170 Grantor: Los Nietos Company, a corporation Grantee: <u>State of California</u> Nature of Conveyance: Grant Deed Date of Conveyance: August 4, 1953 F.M. 12013-2 Granted for: (Purpose not stated) Description: A parcel of land in the City of Los Angeles, described as follows: Beginning at the intersection of the westerly line of Alameda Street, 96 feet wide, with the southerly line of Macy Street, 80 feet wide; thence along said westerly line of Alameda Street, south 10° 30' West, 152.19 feet to the northeast corner of Lot "A" of Tract No. 1555 as per map recorded in book 21 page 105 of Maps: south 10° 30' West, 192.19 feet to the northeast corner of Lot "A" of Tract No. 1555, as per map recorded in book 21, page 105 of Maps; thence north 71° 45' 15" West, 90.87 feet to the northwest corner of said Lot "A" in the easterly line of Olvera Street; thence northerly along said easterly line of Olvera Street; 159.50 feet, more or less, to said southerly line of Macy Street; thence easterly along said last mentioned line, 17.45 feet, more or less, to the point of beginning. SUBJECT TO: Taxes for the fiscal year 1953-54. Accepted by State of California, December 21, 1953 Copied by Willett, Mar. 5, 1954; Cross Referenced by Ehnes 3-8-55

Recorded in Book 43480 page 264, O.R., December 29, 1953; #1892 Grantor: State of California acting by and through its Director of Abner J. Moss and Dorothea F. Moss h/w as j/t Public Works Grantee: Nature of Conveyance: Grant Deed Date of Conveyance: November 30, 1953 C.F. 2220-2 Granted for: (purpose not stated) Those portions of Lots 2, 24 and 25 of Block 1 of the Acme Tract, in the County of Los Angeles, City of Los Angeles, State of California, recorded in Book 13 page 46 of Miscellaneous Records in the office of the Recorder of said County included within the follow Description: page 46 of Miscellaneous Records in the office of the Recorder of said County, included within the follow-ing described boundaries; Beginning at the most southerly corner of said Lot 24; thence/westerly along the southwesterly lines of said Lots 24 and 2, to the most westerly corner of said Lot 2; thence North 28° 47' 15" East along the northwesterly line of said Lot 2; a distance of 4.39 feet; thence northeasterly along a tangent, curve concave southerly and having a radius of 15 feet, through an angle of 73° 20' 52" an arc distance of 19.20 feet; thence tangent South 77° 51' 53"East, a distance of 119.24 feet; thence southeasterly along a tangent curve concave southwesterly and having a radius of 379 feet; through an angle of 16°35'36" an arc distance of 1.73 feet; thence tangent South 61° 16' 17" East a distance of 1.73 feet; thence South 16° 16' 17" East a distance of 21.21 feet to a point on the southeasterly line of said Lot 25, distant thereon 1.84 feet on the southeasterly line of said Lot 25, distant thereon 1.84 feet northeasterly from the most southerly corner thereof; thence south-westerly along said southeasterly lines of said Lots 25 and 24 to said point of beginning. Subject to: Rights, rights of way and easements of record. Copied by Rose, March 4, 1954; Cross Referenced by Ehnes 5-20-55 Recorded in Book 43480 page 267, O.R., December 29, 1953; #1893 Grantor: State of California, acting by and through its Director of Public Works William V. William V. Baker and Hilda A. Baker, h/w as j/t as to an undivided 1/2 interest - Walter C. Eberhardt and Zella J. Grantee: and Zella J. Eberhardt, h/w as j/t as to an undivided 1/2 interest Nature of Conveyance: Grant Deed Date of Conveyance: Grant beed Date of Conveyance: November 30, 1953 FM.11107, FM.11666-2 Granted for: (purpose not stated) Description: All that certain property, described as follows: Lot 51 of Tract No. 9389 in the County of Los Angeles, State of California recorded in Book 149 page 64 of Maps in the office of the Recorder of said County. SUBJECT to rights, rights of way and easements of record. Copied by Cohen, March 4, 1954; Cross Referenced by Recorded in Book 43480 page 270, O.R., December 29, 1953; #1894 Grantor: State of California, acting by and through its Director of Public Works Michael Dennis Rofrano and Doris Helen Rofrano, h/w as j/t Grantee: Nature of Conveyance: Grant Deed Date of Conveyance: November 30, 1953 (FM. 12017) Granted for: (purpose not stated) All that certain property, described as follows: Those portions of Lots 25 and 26 in Block 4 of Tract No.8451 Description: Those in the County of Los Angeles, State of California, re-corded in Book 104 page 79 of Maps in the office of the Recorder of said County, described as follows: Beginning at the most easterly corner of said Lot 26; thence south-westerly along the southeasterly line of said Lot 26 to the most E-133

southerly corner thereof; thence westerly along the southerly line of said Lot, to the southwesterly corner thereof; thence N. 19° 48' 30" East along the westerly line of said Lot 26, a distance of 16.20 feet; thence N. 54° 22' 21" East a distance of 82.35 feet to the westerly prolongation of that certain course described as having a length of 23.14 feet in a deed to Irwin R. Larue, recorded Sept. 26, 1949 in Book 31085 page 104 of Official Records in the office of the Recorder of the County of Los Angeles; thence N. 88° 56' 12" East along said westerly prolongation a distance of 92.46 feet, more or less to the northwesterly corner of the parcel of land so described in said deed to Irwin R. Larue, thence southerly along the westerly line of said Parcel of land so described in said deed to Irwin R. Larue to the point of beginning. Excepting and reserving unto the State of California any and all rights of ingress to or egress from the parcel of land hereinabove described over and across those certain courses described as having lengths of 82.35 feet and 92.46 feet.

It is the purpose of the foregoing exception and reservation to provide that no easement of access to the Ventura Freeway shall attach or be appurtenant to the property hereby conveyed. Copied by Cohen, March 4, 1954; Cross Referenced by

IWAMOTO 9-22-55

Recorded in Book 43480 page 273, O.R., December 29, 1953; #1895 Grantor: State of California, acting by and through its Department of Public Works

Grantee: Jose Ruiz and Antoinette J. Ruiz, h/w as j/t Nature of Conveyance: Grant Deed Date of Conveyance: (Not Dated) Granted for: (Purposes not stated MM. 126

(Purposes not stated)

Description:

That portion of Lot 82 of the Dorris Tract, in the County of Los Angeles, State of California, as re-corded in Book 15 Page 33 of Maps in the office of

the Recorder of said County, described as follows: Beginning at a point on the westerly line of said lot 82 distant thereon, 50 feet northerly from the southwesterly corner thereof; thence easterly, parallel with the southerly line of said let, a distance of 150 feet to a point on the easterly line of said lot, distant thereon 50 feet northerly from the southeasterly corner thereof; thence southerly along said easterly line a distance of 29 feet; thence westerly parallel with said southerly line a distance of 135 feet; thence northwesterly in a direct line a distance of 21.01 feet more or less to a point on said westerly line, distant thereon 14 feet southerly from said point of beginning; thence northerly along said westerly line a distance of 14 feet to the point of beginning. Excepting and reserving unto the First party any and all rights of ingress to or egress from the real property herein conveyed to or from the Santa Ana Freeway, provided however that said real property shall but upon and have access to a frontage road which will be connected with said freeway only at such points as may be established by public authority. Subject to rights, rights of way and easements of record. Copied by Cohen, March 4, 1954; Cross Referenced by

CUSIMANO 9-30-55 Recorded in Book 43480 page 276, O.R., December 29, 1953; #1896 State of California Grantor:

Harold Graham Wahlberg and Arlene Perry Wahlberg, h/w as Grantee: j/t Nature of Conveyance: Grant Deed Date of Conveyance: November 30, (FM. 11690-1) 1953 Granted for: (purpose not stated)

Granted for: (purpose not stated) Description: That portion of Lot 25, Tract No. 2501 in the City of Alhambra, County of Los Angeles, State of California, recorded in Book 24 page 30 of Maps in the office of the Recorder of said County, described as follows: Beginning at the most southerly corner of said lot; thence northwesterly along the southwesterly line of said lot, to a point distant thereon, 40 feet southeasterly from the most westerly corner of said lot; thence southeasterly in a direct line to a point on the northeasterly line of said lot; distant thereon 10 feet northwesterly from the most easterly corner of said lot; 10 feet northwesterly from the most easterly corner of said lot; thence southwesterly in a direct line to said point of beginning.

Excepting and reserving unto the First Party any and all rights of ingress to or egress from the land herein conveyed, over and across the northeasterly line thereof. It is the purpose of the foregoing exception and reservation to provide that no easement of access to the Fremont Avenue Underpass shall attach or be appurtenant to the property hereby conveyed.

Subject to rights, rights of way and easements of record. Copied by Cohen, March 4, 1954; Cross Referenced by IWAMOTO 9-16-55

Recorded in Book 43480 page 282, O.R., December 29, 1953; #1897 Grantor: State of California acting by and through its Director of Public Works

Julie Klein, a married woman Grantee: Nature of Conveyance: Grant Deed Date of Conveyance: November 30, 1953 (purpose not stated) Granted for:

Description: Those portions of Lots 44, 45 and 46 of Charles S. Mann's Melrose Avenue Tract in the City of Los Angeles County of Los Angeles, State of California, recorded

M.M. 148

in Book 6 page 101 of Maps in the office of the Re-corder of the County of Los Angeles, described as Beginning at the northwesterly corner of said lot 46; follows: thence southerly along the westerly lines of said lots to the southwesterly corner of said lot 44; thence easterly along the southerly line of said Lot 44, a distance of 90 feet; thence northerly parallel with the westerly lines of said Lots 44 and 45 a distance of 65 feet; thence northwesterly in a direct line a distance of 123.66 feet more or less to the point of beginning. Excepting and reserving unto the State of California any

and all rights of ingress to or egress from the land herein conveyed over and across the easterly and northeasterly lines thereof.

It is the purpose of the foregoing exception and reservation to provide that no easement of access to the Hollywood Freeway shall attach or be appurtenant to the property hereby conveyed. SUBJECT to rights, rights of way and easements of record. Copied by Cohen, March 4, 1954; Cross Referenced by Ehnes

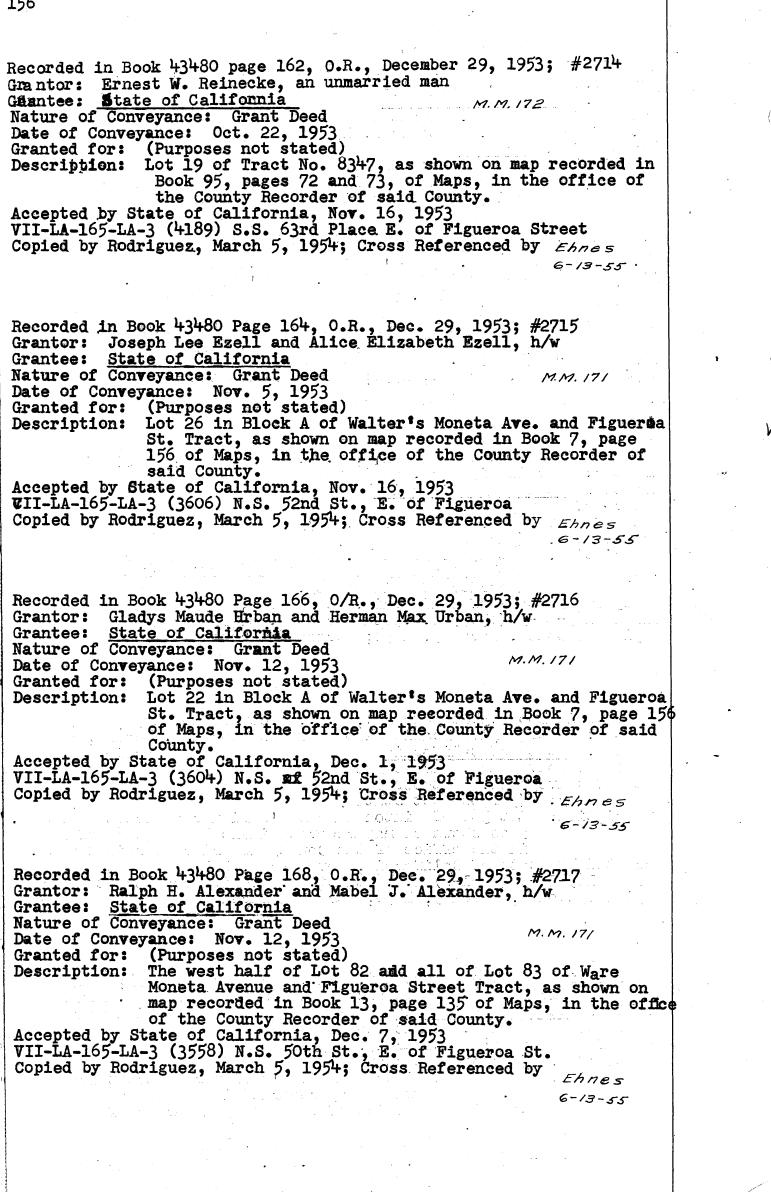
E-133

154 Recorded in Book 43478 page 430, O.R., December 29, 1953; #397 The McLaughlin Corporation, a/c Grantor: <u>State of California</u> Grantee: Nature of Conveyance: Grant Deed Date of Conveyance: July 17, 1953 Granted for: (purpose not stated) F.M. 12013 - 2 Lots 1 and 2, Tract No. 10418 in the City of Los Description: Angeles as per map recorded in Book 176 page 40 of Maps in the office of the County Recorder of said County, together with the northwest half of Olvera Street immediately adjoining said land on the south-CT TO: All general and special taxes for the fiscal SUBJECT TO: east. year 1953-54, a lien, but not yet payable. Convenants, conditions, restrictions, reservations, rights, rights of way and easements of record. Accepted by State of California, September 10, 1953 Copied by Cohen, March 4, 1954; Cross Referenced by Ehnes 3-8-55 Recorded in Book 43481 page 359, O.R., December 29, 1953; #1165 Grantor: Union Bank & Trust Co. of Los Angeles, as Executor of the Estate of Constance D. Simpson, also known as Constance Doria Simpson, deceased State of California Grantee: Nature of Conveyance: Grant Deed Date of Conveyance: September 17 1953 F.M. 12013-2 (purpose not stated) Granted for: Description: Lot A of Tract No. 4629 in the City of Los Angeles, as per map recorded in Book 49 page 78 of Maps in the office of the County Recorder of said County., together with all right title and interest in and to Olvera Street: SUBJECT TO: All General and Special Taxes for the fiscal year 1953-1954. Covenants, conditions, restrictions rights rights of way and easements of record. reservations, rights, rights of way and easements of record. Accepted by State of California, October 28, 1953 Copied by Cohen, March 4, 1954; Cross Referenced by *Ehnes* 3-8-55 Recorded in Book 43480 page 150, O.R., December 29, 1953; #2708 Grantor: William G. Dickinson and Aileen S. Dickinson, h/w and S. Siwel Company, a corporation Grantee: <u>State of California</u> Nature of Conveyance: Grant Deed (MM. 164) Public Highway Block 3 of the Alexander Gunn Tract No. 2 as shown on map recorded in Book 9 page 146 of Maps in the Date of Conveyance: Granted for: Description: office of the County Recorder of said County. EXCEPTING THEREFROM the westerly 400.00 feet thereof. ALSO EXCEPTING therefrom that portion thereof conveyed to the State of California by deed recorded in Book 33337; page 191 of Official Records in the office of the County Recorder of said County. This conveyance is made and accepted subject to: General and special City and County taxes affecting said property for the fiscal year 1953.54, a lien not yet payable: An easement for public street, road and highway purposes as granted to the City of South Gate by deed recorded July 6, 1948 in Book 27641 page 237 Official Records of said County. The grantor further understands that the present intention of the grantee is to construct and maintain a public highway on the lands hereby conveyed in fee. Accepted by State of California, November 5, 1953 VII IA 167-SGt. (1670) Srstere Copied by Cohen, March 4, 1954; Cross Referenced by

E-133

IWAMOTO 9-19-55

Recorded in Book 43480 page 153, O.R., December 29, 1953; 2709 Hulan R. Griffin, a married man as his separate property State of California Grantor: Grantee: Nature of Conveyance: Grant Deed Date of Conveyance: October 1, 1953 M. M. 163 Date of Conveyance: Granted for: <u>Freewa</u> Freeway That portion of Lot 281 of Tract No. 180 as per map Description: recorded in Book 13 at page 198 of Maps records of said County, described as follows: Beginning at the intersection of the west line of the east 52.50 feet of the west 262.50 feet of said lot with the north line of said lot; thence along said north line S. 82° 52' 33" East 84.59 feet; thence S. 57° 07' 46" West 110.41 feet to said west line; thence along said west line N. 7° 07' 27" East 70.96 feet to the point of beginning. Conditions Not Copied This conveyance is made for the purposes of a freeway. Accepted by State of California, November 6, 1953 VII LA 167-B (1760) S.Side Fry Street Copied by Cohen, March 4, 1954; Cross Referenced by KAHL 9-15-55 Recorded in Book 43480 page 168, O.R., December 29, 1953; #2711 Grantor: Morris Ginsburg, a widower State of California M.M. 172 Grantee: Nature of Conveyance:. Grant Deed Date of Conveyance: November 13, 1953 (purpose not stated) Lot 17 of Tract No. 3467 as shown on map recorded in Book 37 page 93 of Maps in the office of the County Recorder of said County. Granted for: Description: Accepted by State of California, December 1, 1953 VII LA 165-LA-3 (4349) S.S.70th Street E. of Figueroa Street Copied by Cohen, March 5, 1954; Cross Referenced by Ehnes 6-13-55 Recorded in Book 43480 page 224, O.R., December 29, 1953; #2712 Grantor: George Alva Beadle also known as George A. Beadle, a Grantee: <u>State of California</u> Nature of Conveyance: Grant Deed Date of Conveyance: October 26, 1953 Granted for: (purpose not stated) married man M.M. 172 Lot 360 of Winton & McLeod's Figueroa Street Tract No. Description: 5 as shown on map recorded in Book 9 page 68 of Maps in the office of the County Recorder of said County. Accepted by State of California, November 5, 1953 VII LA 165-LA-3 (4321-b) N.S.69th St. E. of Figueroa Street Copied by Cohen, March 5, 1954; Cross Referenced by Fhnes 6-13-55 Recorded in Book 43480 page 160, O.R., December 29, 1953; #2713 Grantor: Virginia L. Beadle also known as L. Virginia L. Beadle a Grantee: State of California married woman Nature of Conveyance: Nature of Conveyance: Grant Deed Date of Conveyance: October 27, 1953 Granted for: (purpose not stated) M.M.172 Lot 360 of Winton & McLeod's Figueroa Street Tract No. 5 as shown on map recorded in Book 9 page 68 of Description: Maps in the office of the County Recorder of said County. Accepted by State of California, November 5, 1953 VII LA 165-LA-3 (4321-a) N.S. 69th St., E. of Figueroa Street Copied by Cohen, March 4, 1954; Cross Referenced by Ehnes 6-13-55 E**-13**3



E-133

Recorded in Book 43480 Page 170, 0.R., Dec. 29, 1953; #2718 Grantor: Mike Candiotti and Rose Candiotti, h/w Grantee: State of California M.M.171 Nature of Conveyance: Grant Deed Date of Conveyance: Nov. 5, 1953 Granted for: (Purposes not state stated) The east 20 feet of Lot 56 and the west 20 feet of Description: Lot 57 of Ware Moneta Avenue and Figueroa Street Tract as shown on map recorded in Book 13, Page 135 of Maps, in the office of the County Recorder of said County. Accepted by State of California, Nov. 25, 1953 VII-LA-165-LA-3 (3545) S.S. 49th St., E. of Figueroa S Copied by Rodriguez, March 5, 1954; Cross Referenced by E. of Figueroa STreet Ehnes 6-13-55 Recorded in Book 43480 Page 172, O.R., Dec. 29, 1953; #2719 Grantor: Marvin Ernest La Monte & Ruby La Monte, h/w State of California Grantee: Nature of Conveyance: Grant Deed M.M. 171 Date of Conveyance: Sept. 16, 1953 Granted for: (Purposes not stated) Description: Lot 16 of Lennox Figueroa Street Tract, as shown on map recorded in Book 7, Page 88 of Maps in the office of the County Recorder of said County. Accepted by State of California, Sept. 29, 1953 VII-LA-165-LA-3 (3514) N.S. of 48th St., E. of Figueroa Copied by Rodriguez, March 5, 1954; Cross Referenced by Ehnes 6-13-55 Recorded in Book 43480 Page 174, O.R., Dec. 29, 1953; #2720 Francis Munger and Ethel Munger, h/w Grantor: State of California Grantee: Nature of Conveyance: Grant Deed (MM. 155) ance: Oct. 19, 1953 (Purposes not stated) Date of Conveyance: Granted for: (Purpo Portion of Section 21, Township 1 South, Range 11 Description: West, S.B.B. & M., described as follows: Beginning at a point in the easterly line of Tract Beginning at a point in the easterly line of Tract No. 10776, as per maprecorded in Book 185, pages 47 and 48, of Maps, in the office of the County Recorder of said County, distant thereon South 380 feet from northeast corner of said Tract No. 10776; thence N. 89°52'E., 481.34 feet, more or less, along a line which is parallel with the south line of Tract No. 8171, as per map recorded in Book 93, page 9, of said Maps, to a point on a line which is parallel with and 15 feet, measured at right angles, Northwesterly from northwesterly line of Meeker Road, 40 feet wide; thence S. 15°35' W., paralleling said north-westerly line of said Meeker Road, 51.13 feet; thence S. 89°52' W., 467.60 feet, more or less, along a line parallel with said south line of said Tract No. 8171 to a point in the easterly line of aforesaid Tract No. 10776; thence North along said easterly line, 49.25 feet to point of beginning. 49.25 feet to point of beginning. Accepted by State of California, Oct. 27, 1953 VII-LA-26-EMte (1483) On Meeker Copied by Rodriguez, March 5, 1954; Cross Referenced by WAMOTO 8-3-55.

**E-133** 

Recorded in Book 43480 Page 176, 0.R., Dec. 29, 1953; #2721 Corliss L. Crawford and Annie Crawford, h/w Grantor: Grantee: <u>State of California</u> Nature of Conveyance: Grant Deed (FM.11786-1) Date of Conveyance: Oct. 30, 1953 (Purposes not stated) Lot 15 in Block B of Tract No. 10855, as shown on map recorded in Book 188, pages 24 and 25 of Maps, in the office of the County Recorder of said County. Granted for: Description: Accepted by State of California, Nov. 24, 1953 ¥II-LA-26-B (550) On Puente Copied by Rodriguez, March 5, 1954; Cross Referenced by IWAMOTO 8-12-55. Recorded in Book 43490 Page 172, 0.R., Dec. 30, 1953; #3031 Grantor: 0. C. Hollinger and Helen Hollinger, h/w Grantee: <u>State of California</u> Nature of Conveyance: Grant Deed Date of Conveyance: Oct. 28, 1953 (MM. 155) Granted for: (Purposes not stated) Description: Lot 28 of Tract No. 10715 as shown on map recorded in Book 169, Pages 13 and 14, of Maps, in the office of the County Recorder of said County. Accepted by State of California, Nov. 16, 1953 VII-LA-26-El Mte (1398)×On lexington Copied by Rodriguez, March 5, 1954; Cross Referenced by IWAMOTO 8-14-55 Recorded in Book 43490 Page 175, O.R., Dec. 30, 1953; #3032 Grantor: Donald H. Van Tongeren and Frances L. Van Tongeren, h/w Grantee: State of California Nature of Conveyance: Grant Deed M.M. 155 Date of Conveyance: Oct. 27, 1953 Granted for: (Purposes not stated (Purposes not stated) Lot 4 of Tract No. 4722 as shown on map recorded in Description: Book 74, Page 8, of Maps, in the office of the County Recorder of said County. Accepted by State of California, Nov. 16, 1953 VII-LA-26-EL Mte (1370) On Granada Copied by Rodriguez, March 5, 1954; Cross Referenced by KAHL 9-15-55 Recorded in Book 43490 Page 178, 0.R., Dec. 30, 1953; #3033 Grantor: William C. Ewing and Helen C. Ewing, h/w State of California Grantee: Nature of Conveyance: Grant Deed (MM.196) Date of Conveyance: Oct. 29, 1953 Granted for: (Purposes not stated) Thatportion of Lot 22 of Tract No. 3480, as per map recorded in Book 40, page 50, of Maps, in the office of the County Recorder of said County, described as Description: follows: Beginning at the intersection of the northeasterly line of said Lot 22 with a line which is parallel with and distant 50 feet Northwesterly, measured at right angles, from the southeasterly line of said lot; thence along said parallel line, S. 38°59°45" W., 98.82 feet; thence along a linewhich intersects the northwesterly line of said Lot 22 at a point that is distant thereon N. 15°25°55" E., 220 feet from the most westerly corner of said lot, N. 58°37°47" W., 40.36 feet to a line which is parallel with and distant 90 feet

Northwesterly, measured at right angles, from the southeasterly line of said lot; thence along said last mentioned parallel line, N. 38°59°45" E., 105.64 feet to the northeasterly line of said Lot 22; thence along said northeasterly line, S. 48°54°00" E., 40.03 feet to the point of beginning. Accepted by State of California, Nov. 16, 1953 VII-LA-26-E (1512) E. of Meeker Copied by Rodriguez, March 5, 1954; Cross Referencedby IWAMOTO 9-19-55 Recorded in Book 43490 Page 181, O.R., Dec. 30, 1953; Grantor: Robert L. Acheson and Elise B. Acheson, h/w Grantee: <u>State of California</u> Nature of Conveyance: Easement (NO REFERENCE) #3034 Date of Conveyance: Oct. 26, 1953 Granted for: <u>Public Highway Slopes and Drainage Purposes</u> Description: That portion of the west 194.79 feet of Lot 2 of Rancho Lot 26 of Beach's Addition to Crescenta Canada as per map recorded in Book 7, page 25 of Miscellaneous Records of said County, described as follows: Beginning at the intersection of the easterly line of Beginning at the intersection of the easterly line of said west 194.79 feet, with a line parallel with and distant Southwesterly 33.00 feet, measured at right angles, from the "original center line" of Foothill Boulevard (formerly Michigan Avenue), 66.00 feet wide, as shown on County Surveyor's Map No. 7597, Sheet 2, on file in the office of the County Surveyor of said County; thence along said easterly line, S. 0°28'53" W., 11.32 feet to a line parallel with and distant Southwesterly 43.00 feet, measured at right angles, from said center line; thence along said parallel line, N. 61°32'32" W., 201.21 feet; thence N. 72°09'43" W., 17.91 feet to the westerly line of said Lot 2; thence along said westerly line, N. 0°28'53" E., 15.06 feet to said first mentioned parallel line; thence along said parallel line, S. 61°32'32" <sup>E</sup>., to the point of beginning. beginning. Conditions not copied. Accepted by State of California, Nov. 10, 1953 VII-LA-9-A(731) SW/S Sta. 686+80 to 689+00 (Approx.) Copied by Rodriguez, March 5, 1954; Cross Referenced by OTOMAWI 9-19-55 Recorded in Book 43490 Page 190, O.R., Dec. 30, 1953; #3035 Grantor: Otto Fred Gierke and Bernice Josephine Gierke, aka, Bernice J. Gierke, h/w Grantee: <u>State of Californía</u> Nature of Conveyance: Grant Deed (MM. 190) Date of Conveyance: .Nov. 12, 1953 Granted for: (Purposes not stated (Purposes not stated) Description: Lot 11 in Block B of Tract No. 7886, as shown on map recorded in Book 127, pages 47 and 48 of Maps, in the office of the County Recorder of said County. Conditions not copied. Accepted by State of California, Dec. 7, 1953 VII-LA-4-Gndl (1006) Sta. 11+50 Copied by Rodriguez, March 5, 1954; Cross Referenced by IWAMOTO 9-19-55

Recorded in Book 43490 Page 185, O.R., Dec. 30, 1953; #3036 Grantor: Edith Axelia Crenshaw, a widow State of California Conveyance: Grant Deed Grantee: Nature of Conveyance: (MM. 190) Date of Conveyance: Nov. 17, 1953 Granted for: (Purposes not stated) Description: Lot 20 of Tract No. 9024, as shown on map recorded in Book 119, pages 55 and 56 of Maps, in the office of the County Recorder of said County. Accepted by State of California, Dec. 1, 1953 VII-LA-4-Gndl (850) Sta. 44 Conjed by Rodriguez March 5, 1054, Cross D. for the county for the count Copied by Rodriguez, March 5, 1954; Cross Referenced by .IWAMOTO 9-19-55 Recorded in Book 43490 Page 188, O.R., Dec. 30, 1953; #3037 Grantor: Mary K. McLean, a widow Grantee: <u>State of California</u> Nature of Conveyance: Grant 1 (MM. 166) Grant Deed Date of Conveyance: Grant Deed Date of Conveyance: Oct. 29, 1953 Granted for: (Purposes not state d) Description: Lot 6 in Block 3 of Tract No. 11858, as shown on map recorded in Book 220, Pages 43 and 44 of Maps, in the office of the County Recorder of said County. Accepted by State of California, Nov. 10, 1953 VII-LA-167-4 (1482); S. Side Summendelo VII-LA-167-A (1482) S. Side Summerdale Copied by Rodriguez, March 5, 1954; Cross Referenced by IWAMOTO 8-18-55 Recorded in Book 43490 Page 194, O.R., Dec. 30, 1953; #3038 Grantor: Charles M. Garcia and Elvie G. Garcia, also known as Elvia G. Garcia, h/w (MM 166) Grantee: State of California Nature of Conveyance: Grant Deed Date of Conveyance: Oct. 14, 1953 Granted for: (Purposesnot stated) Description: Lot 8 in Block 3 of Tract No. 11858, as shown on map recorded in Book 220, Pages 43 and 44 of Maps, in the office of the County Recorder of said County. Accepted by State of California, Nov. 6, 1953 VII-LA-167-A (1480) S. Side Summerdale Copie d by Rodriguez, March 5, 1954; Cross Referenced by IWAMOTC 8-18-55 Recorded in Book 43490 Page 197, O.R., Dec. 30, 1953; #3039 Grantor: John J. Norwaod and Lourissa C. Norwood, h/w Grantee: <u>State of California</u> Nature of Conveyance: Grant Deed <u>M.M. 172</u> Date of Conveyance: Oct. 15, 1953 Granted for: (Purposes not stated) Description: Lot 54 of Winton & McLeod's Figueroa Street Bract No. 5, as shown on map recorded in Book 9, page 68, of <sup>M</sup>aps, in the office of the County Recorder of said County. Accepted by State of California, Nov. 16, 1953 VII-LA-165-LA-3 (4239) S.S. 65th Street E. of Figueroa St. Copied by Rodriguez, March 5, 1954; Cross Referenced by Ehnes 6-13-55

Recorded in Book 43490 Page 213, O.R., Dec. 30, 1953; #3040 Grantor: Eufracio R. Aragon and Rosa G. Aragon, h/w State of California Grantee: M.M. 171 Nature of Conveyance: Grant Deed Date of Conveyance: Nov. 16, 1953 6-13-55 Recorded in Book 43490 Page 218, 0.R., Dec. 30, 1953; #3041 Willie J. Smith, Sr., and Ophelia Smith, h/w Grantor: State of California Grantee: Nature of Conveyance: Grant Deed M.M. 171 Date of Conveyance: Oct. 16, 1953 Granted for: (Purposes not stated) The east 20 feet of Lot 60 and the west 20 feet of Lot Description: 61 of Ware Moneta Avenue and Figueroa Street Tract, as shown on map recorded in Book 13, Page 135 of Maps, in the office of the County Recorder of said County. Accepted by State of California, Nov. 6, 1953 VII-LA-165-LA-3 (3550) S.S. 49th St. E. of Figueroa Copied by Rodriguez, March 5, 1954; Cross Referenced by *Ehnes* 6-13-55 Recorded in Book 43490 Page 221, O.R., Dec. 30, 1953; #3042 Grantor: Julius Dright, a widower Grantee: <u>State of California</u> Nature of Conveyance: Grant Deed M.M. 171 Oct. 15, 1953 Date of Conveyance: (Purposes not stated) Lot 146 of Walnut Park as shown on map recorded in Book 8, page 80 of Maps in the office of the County Granted for: Description: Recorder of said County. Accepted by State of California, Oct. 27, 1953 VII-LA-165-LA-3 (3432) S.S. of 45th St., E. of Figueroa Copied by Rodriguez, March 5, 1954; Cross Referenced by Ehnes 6-13-55 Recorded in Book 43490 Page 236, O.R., Dec. 30, 1953; #3043 Grantor: Juoquin Vega and Florence Vega, also known as Florensia Vega, h/w, as j/t Grantee: <u>State of California</u> Nature of Conveyance: Easement (FM. 12400-1) Date of Conveyance: Sept. 29, 1953 Granted for: Public Highway Slopes The easterly 10 feet of the westerly 35 feet of the southerly 62.78 feet of Lot 48 of Tract No. 3458, as per map recorded in Book 37, Page 95, of Maps, in the office of the County Recorder of said County. Description: Conditions not copied. Accepted by State of California, Oct. 22, 1953 VII-LA-164-Tor (264) E/side Hawthorne Ave. Sta. 178+90 to Sta. 179+40 (Approx.) Copied by Rodriguez, March 5, 1954; Cross Referenced by IWAMOTO 7-28-55 E-133

162 Recorded in Book 43490 Page 265, O.R., Dec. 30, 1953; #3044 Grantor: Howard Cunningham, a married man, as his separate property State of California Grantee: Nature of Conveyance: Grant deed (CS.B-650-1) Oct. 16, 1953 Date of Conveyance: Granted for: Freewa Freeway Purposes Granted for: <u>Freeway Purposes</u> Description: That portion of Lot 18, of Tract No. 10548, as shown on a map recorded in Book 174, pages 15 to 23 inclusive, of Maps, in the office of the County Records of said County, described as follows: Beginning at a point in the northerly line of said Lot 18, distant S. 89°48°05" E., 318.00 feet from the northwest corner there-of, being the westerly terminus of that certain course described in Deed to Howard Gunningham, recorded May 27, 1952, in Book 39027, page 9 of Official Records, as "S. 89°47°16" E., 1992.79 feet, more or less"; thence along the general boundary described insaid deed, the following 2 courses: following 2 courses; 1. S. 89°48°05" E., 1992.78 feet, more or less; 2. S. 0°48°10" W., 379.72 feet, more or less, to the northerly prolongation of a radial line of acurve having a radius of 2000.00 feet, said curve being in the center line of Los Coyotes Diagonal, as said center line is shown on a map of Tract 16977, recorded in Book 500 pages 5 and 6 of Mans in the office of the County as said center line is shown on a map of fract 10977, recorded in Book 500, pages 5 and 6, of Maps, in the office of the County Recorder of said County; thence along said radial line S. 21°04\*50" E., 45.32 feet; thence N. 47°00\*54" W., 83.84 feet; thence N. 86°30\* 19" W., 956.58 feet; thence N. 89°15\*24" W., 525.80 feet; thence N. 75°24\*05" W., 382.00 feet; thence N. 67°29\*43" W., 104.80 feet to a point in that certain course described in said deed as. "N. 0°11\* a point in that certain course described in said deed as, "N. 0°11" 25" E., 245.00 feet", distant thereon from the northerly terminus thereof S. 0°11'10" W., 170.22 feet; thence along last said course N. 0°11'10" W., 170.22 feet to the point of beginning. Conditions not copied. This conveyance is made for the purposes of a freeway. Accepted by State of California, Nov. 25, 1953 VII-LA-158-LBch. (9947) Between Bellflower Blvd. and Clark Ave. So. of Willow Street Copied by Rodriguez, March 5, 1954; Cross Referenced by IWAMOTO 9-19-55 Recorded in Book 43490 Page 230, O.R., Dec. 30, 1953; #3045 Grantor: A. J. Lunzmann and Eloise P. Lunzmann, h/w Grantee: <u>State of California</u> Nature of Conveyance: Grant Deed Date of Conveyance: Oct. 7, 1953 Granted for: (Purposes not stated) (MM. 155) The westerly 130.00 feet of the southerly 50.00 feet of the northerly 200.00 feet of Lot 3 of Tract No. 10776, as shown on map recorded in Book 185, page 47. Description: of Maps, in the office of the County Recorder of said County. Accepted by State of California, Oct. 27, 1953 VII-LA-26-EMte (1469) At Utah Copied by Rodriguez, March 5, 1954; Cross Referenced by IWAMOTO 8-3-55.

E-133

Recorded in Book 43490 Page 268, O.R., Dec. 30, 1953; #3047 Grantor: Walter Wink and Irene Wink, h/w as j/t State of California Grantee: Nature of Conveyance: Grant Deed (MM. 155) Date of Conveyance: Oct. 29, 1953 Granted for: (Purposes not stated) That portion of Lot 3 of Tract No. 3133, as shown on map recorded in Book 32, page 44 of Maps, in the Description: office of the County Recorder of said County, described as follows: Beginning at a point in the easterly line of Hoyt Street, as shown on said map, distant thereon S. 6°51'00" W., 252.00 feet from the northwesterly corner of said Tract; thence along said easterly line, S. 6°51'00" W., 5000 feet; thence S. 81°43'00" E., 200.00 feet; thence N. 6°51'00" E., 50.00 feet; thence N. 81°43'00" W., 200.00 feet to said point of beginning. Accepted by State of Calfornia, Nov. 16, 1953 VII-LA-26-EMte (1369) On Hoyt Copied by Rodriguez, March 5, 1954; Cross Referenced by IWAMOTO 9-19-55 Recorded in Book 43498 Page 295, O.R., December 31,1953; #169 James A.Rimpau, Trustee Grantor: State of California Grantee: Nature of Conveyance: Grant Deed Date of Conveyance: July 14,1953 F.M. 12013-2 Granted for: (Purpose not stated) Description: <u>PARCEL 1</u> - Lot "A" of Tract No.2173, in the city of Los Angeles, as per map recorded in Book 23, page 49 of Maps, in the office of the county recorder of said county. EXCEPTING THEREFROM that portion formerly lying with/the lines of Lot 2 of Los Angeles Land Company's Tract No.1 as per map recorded in book 4 page 88 of Maps. <u>PARCEL 2</u> - That portion of the southeast half of Olvera Street ad-ising said percel 1 on the portbyest. SUBJECT TO: Taxes for the joining said parcel 1 on the northwest. SUBJECT TO: Taxes for the fiscal year 1953-54 and easements of record. Accepted by State of California, Dec.7,1953 Copied by Remey, Mar. 5, 1954; Cross referenced by Ehnes 3-8-55 Recorded in Book 43522 Page 294, O.R., **Ja**nuary 5,1954; #2975 Grantor: John D.Skidmore and Rena B.Skidmore, aka Rene B.Skidmore h/w (MM. 166) State of California Grantee: Nature of Conveyance: Grant Deed Date of Conveyance: October 29,1953 Granted for: (Purpose not stated) Lot 4 in Block 3 of Tract 11858, County of Los Angeles, Description: State of California, as per map recorded in Book 220 Page 43 of Maps. Accepted by State of California, November 16,1953 Copied by Remey, Mar. 8, 1954; Cross referenced by WAMOTO 8-18-55 E-133

164 Recorded in Book 43522 Page 93, O.R., January 5,1954; #2976 Grantor ferxx Charles Parring and Angelina M.Parrino, h/w Grantee: State of California Nature of Conveyance: Grant Deed M.M.172 Date of Conveyance: December 7,1953 (Purpose not stated) Lot 15 of Tract 3467, City of Los Angeles, County of Los Angeles, State of California, as per map recorded Granted for: Description: in Book 37 Page 93 of Maps. Accepted by State of California, December 14,1953 Copied by Remey, Mar. 8, 1954; Cross referenced by Ehnes 6-13-55 Recorded in Book 43521 Page 448, O.R., January 5,1954; #2947 Zelma McVeigh, a widow Grantor: Granzee: State of California Nature of Conveyance: Grant Deed M.M. 163 Date of Conveyance: November 12,1953 Granted for: Freeway Purposes That portion of Lot 63 of Tract 9964 as per map recorded in Book 139 at page 69 of Maps, records of said County, described as follows: Beginning at a point in the Description: described as follows: Beginning at a point in the south line of Lot 64 of said Tract, distant thereon S.82°50'00" E., 55.60 feet from the most westerly corner thereof; thence N.26°34'35" E., 84.82 feet to the south line of said Lot 63, the <u>TRUE POINT OF BEGINNING</u> of this description; thende continuing N.26°34'35" E., 42.41 feet to the south line of the north 40.00 feet of said Lot 63, measured along the east line thereof; thence along said last-mentioned south line, N.82°50'CO" W., 15.00 feet to the northwest line of said Lot 63; thence along said north-west line, S.41°47'33" W., 48.61 feet to the southwest corner of said Lot 63; thence along said south line of said Lot 63, S.82°50'CO" E.. 28.52 feet to the True Point of Beginning. This conveyance is E., 28.52 feet to the True Point of Beginning. This conve made for the purposes of a freeway. CONDITIONS NOT COPIED This conveyance is The grantor further understands that the present intention of the grantee is to construct and maintain a public highway on the lands hereby conveyed in fee. Accepted by State of California, December 1,1953 VII-LA-167-B-(1741) W.Side Hornsey Ave. Copied by Remey, Mar. 8, 1954; Cross referenced by KAHL 9-15-55 Recorded in Book 43524 Page 40, O.R., January 5,1954; #2948 Grantor: Marie Iona McDowell, who acquired title as Marie I. Robertson, a married woman, as her separate property. Grantee: State of California (MM 166) Nature of Conveyance: Grant Deed Date of Conveyance: November 9,1953 Granted for: (Purpose not stated) Description: Lot 32 in Block 3 of Tract No.11858, as shown on map recorded in Book 220, Pages 43 and 44 of Maps, in the office of the County Recorder of said County, Accepted by State of California, November 25,1953 VII-LA-167-A (1466) Rosecrans - El Segundo Blvd. Copied by Remey, Mar. 8, 1954; Cross referenced by IWAMOTO 8-18-55  $\frac{\Omega}{\Omega}$ 

Recorded in Book 43524 Page 11, O.R., January 5,1954; #2949 Grantor: William Michael Hohner and Edith Dora Hohner, h/w Grantee: State of California (MM. 188)

Nature of Conveyance: Grant Deed Date of Conveyance; November 24,1953

Granted for: Description:

Public Highway Purposes Those portions of Lot 31 of Myers and Kulli's Eagle Rock Tract, as shown on map recorded in Book 9, page 63 of Maps, in the office of the County Recorder of said County, described as follows:

165

**E-133** 

said County, described as follows: <u>PARCEL 1</u>: Beginning at the most westerly corner of same lot; thence along the northwesterly line of said lot, N.34°23'19" E. 0.43 feet; thence Southeasterly along a curve concave Northeasterly, tangent to a line bearing S.58°48'55" E., having a radius of 275.00 feet, an arc distance of 48.57 feet to a point in the southeast line of said lot distant N.34°23'19" E., 7.40 feet from the most southerly corner of said lot; thence along said southeast line, S. 34°23'19" W., 7.40 feet to said most southerly corner; thence North-westerly along the southwesterly line of said lot to the point of westerly along the southwesterly line of said lot to the point of beginning.

PARCEL 2: An easement for public highway slopes over that portion of said lot lying Southerly of a line extending Easterly from a point in said northwesterly line distant thereon 6.00 feet Northeasterly from said most westerly time distant thereon 0.00 feet North-easterly from said most westerly corner to a point in said southeast line, distant thereon 22.00 feet Northeasterly from said most south-erly corner. EXCEPTING that portion described in Parcel 1 above. The grantor understands that the present intention of the grantee is to construct and maintain a public highway on the land herein conveyed in fee. CONDITIONS NOT COPIED Accepted by State of California, December 8,1953 VII-LA-161-LA (961)

Copied by Remey, Mar. 8, 1954; Gross referenced by IWAMOTO 7-25-55

Recorded in Book 43524 Page 14, O.R., January 5,1954; #2950 Grantor: Dean A.Fesler and Margaret B.Fesler, h/w State of California Grantee: Nature of Conveyance: Grant Deed (FM. 11786-3) Date of Conveyance: November 16,1953 Granted for: <u>Freeway and Adjacent Frontage Road</u> Description: That portion of the part of Lot 6 in Block 27 of the

Phillips Tract, as shown on map recorded in Book 9, pages 3 and 4, of Miscellaneous Records, in the office of the County Recorder of said County, described in Deed to Dean A.Fesler recorded in Book 6850, page 22, of Deeds in said office, included within a strip of land, 67.00 feet wide, the southerly line of which is coincident with the north-

erly line of that certain strip of land, 57.00 feet wide, described in deed to the State of California, recorded in Book 18604, page 82, said Official Records. This conveyance is made for the purposes of of a freeway and adjacent frontage road. CONDITIONS NOT COPIED The grantor further understands that the present intention of the grantee is to construct and maintain a public highway on the lands hereby conveyed in fee.

Accepted by State of California, December 14,1953 VII-LA-26+WCov (1318) E. of Hollenbeck

Copied by Remey, Mar. 8, 1954; Cross referenced by IWAMOTO 8-12-55.

.

·		• • •	
Recorded in Book 43522 Page 144, 0.	R. January 5,1954: #295	1	*
Grantor: D.P. Overton and Willie F.			-
Grantee: State of California			
Nature of Conveyance: Grant Deed	(FM. 11786-1)		2
Date of Conveyance: November 17,19	53		• •
Granted for: Freeway Purposes			
Description: That portion of the n			
feet of the coutheast	feet of the northwesterl; erly 250.00 feet of the	y 223.00	
westerly half of Lot	23 of El Monte Walnut Pla		l <u>i</u>
shown on map recorded	in Booko, page 104, of	Maps.	
in the office of the County Recorde	r of said County, lying	between	•
lings which are parallel with and d			
148 and 158 feet, measured at right	angles, from the southe	rly line	. 5
of Garvey Avenue, 100.00 feet wide,	as described in deed re	corded in	
Book 11682, page 22, of Official Re			
County Recorder. This conveyance i	s made for the purposes	ofa	-
Freeway. CONDITIONS NOT COPIED			
Accepted by State of California, De	cember 2,1953		, Ť
VII_LA_26_B (556) E. of SPRR Copied by Remey, Mar. 8, 1954; Cross re	femenced by		
Copied by Remey, Mar. 0, 1994; Cross re	I EFFERCED Dy IWAMOTO 8-10-55		
		• •	· ` *
Recorded in Book 43522 Page 146, 0.		2	-
Grantor: Robert Earl Doty and Vivi	an P.Doty, h/w		•
Grantee: State of California	() $()$ $()$ $()$ $()$ $()$ $()$ $()$		
Nature of Conveyance: Grant Deed	(MM. 194)		•
Date of Conveyance: October 23,195 Granted for: (Purpose not stated)	3		
Description: Lot 64 of Tract No.12	480 as per man recorded	in Book	
369, pages 7 to 10 in	clusive, of Maps, in the	office	71
of the County Recorde			
Accepted by State of California, No	vember 10,1953		•
VII-LA-2-LA-1 (1902) S. Side Martha	St. Bet. Wilbur Ave. & Yolan	nda Ave	2 7
Copied by Remey, Mar. 8, 1954; Cross re			
r • .	WAMOTO 9-19-55		
			•
Recorded in Book 43522 Page 148, 0.	R., January 5.1954: #295	3	
Grantor: Robert W.McVicker and Mar			
Grantee: State of California			4 T
Nature of Conveyance: Grant Deed	(MM 194)		
Date of Conveyance: October 27,195	3		. · · · · · · · · · · · · · · · · · · ·
Granted for: (Purpose not stated)	100		•
	489, as per map recorded.		4
	clusive, of Maps, in the	011100	
of the County Recorde Accepted by State of California, No			
VII-LA-2-LA-1 (1896)N. side of Phili		Yolanda A	we.
Copied by Remey, Mar. 8, 1954; Cross re			
	IWAMOTO 9-19-55		
			•
	*		-
(	t		
			. <b>(</b> .
	· · · · ·		

.

 $\left( \right)$ 

Recorded in Book 43522 Page 150, O.R., January 5,1954; #2954 Grantor: Thomas V.Curran and Frances S.Curran aka Francis S.Curran, h/w Grantee: State of California (MM. 194) Nature of Conveyance: Grant Deed Date of Conveyance: October 20,1953 Granted for: (Purpose not stated) (Purpose not stated) Lot 71 of Tract No.12489, as per map recorded in Book Description: Accepted by State of California, November 5,1953 VII\_LA\_2\_LA\_1 (1887) S. side Martha St.Bet.Wilbur & Yolanda Ave. Copied by Remey, Mar. 8, 1954; Cross referenced by IWAMOTO 9-19-55 Recorded in Book 43522 Page 153, O.R., January 5,1954; #2955 The Atchison, Topeka and Santa Fe Railway Company, a corp. Grantor: State of California Grantee: Nature of Conveyance: Easement (MM.144)ance: September 24,1953 Highway Overhead Bridge Date of Conveyance: Granted for: An easement and right of way for the erection, con-Description: struction, use and maintenance of a highway overhead bridge over and across that certain parcel of land situate in the County of Los Angeles, State of California, being a portion of Lot 76 of the Rancho Laguna (so-called) in the Rancho San Antonio, as said Lot is shown on Exhibit Map "A" of Superior Court Case No.B-25296, in and for the County of Los Angeles, State of California, and a portion of the 100 foot right of way of The Atchison, Topeka and Santa Fe Railway Company, as said right of way is shown on said Exhibit Map as adjoining said Lot 76 on the southwest, said parcel being more particularly described as follows: Commencing at a point in the center line of Sheila Street, 60.00 feet wide, as described in deed to the County of Los Angeles, recorded in Book 3927, page 83, of Official Records, of said County, distant South 68°00'll" East, 1156.82 feet along said center line from an intersection with the southerly prolongation of the westerly line of Ayers Avenue, 30.00 feet wide, as shown on map of Tract No.7275, recorded in Book 109, pages 88 and 89, of Maps of said County; thence South 21°59'49" West, 30.00 feet to the southerly line of said Sheila Street and the True Point of Beginning of this description; thence along said southerly line, North 68°00'11" West, 160.22 feet to a point in the arc of a curve concave westerly and having a radius of 5920.00 feet, which curve extends southerly from last said point intersecting the center line of 26th Street (60 feet wide) <u>1095.44</u> feet easterly along last said center line from the center line of Ayers Avenue (60 feet wide); **thence** from said point in said arc, from which a radius of said curve bears North 71°03'56" West, southerly along said curve 873.97 feet, through a central angle of 8°27'31", to the southerly line of said 100 foot right of way; thence along said southerly line South 68°00'11" East 173.48 feet; thence North 26°21'10" East, 94.32 feet to the point of tangency of this course with a curve concave Northwesterly and having a radius of 6092.00 feet; thence Northeasterly, along said curve through an angle of 1°42'41", a distance of 181.96 feet to the point of tangency of last said curve with a curve concave Westerly and having a radius of 1024.00 feet; thence Northerly, along last said curve through an angle of 3°56'37", a distance of 70.48 feet; thence tangent to said last said curve, North 20°41'52" East, 348.56 feet to the point of tangency of this course with a curve concave Besterly and having a radius of 6080.00 feet and being concentric with and distant Easterly, 160.00 feet, measured radially, from the curve described above as having a radius of 5920.00 feet; thence Northerly, along last said and concentric curve through an angle of 1040'58", a distance of 178.57 feet to the True Point of beginning; said parcel comprising an area of 3.333 acres.

167

E-1<del>3</del>3

168 (BALANCE OF DOCUMENT PERTAINING TO FOOTING AREAS, CONDITIONS, ET., NOT COPIED) Accepted by State of California, November 16,1953 VII\_LA\_167-B (2101) Copied by Remey, Mar. 8, 1954; Cross referenced by IWAMOTO 9-20-55. Recorded in Book 43522 Page 166, O.R., January 5,1954; #2956 Rose Rubin, as Guardian of the Estate of David Redebaum, an Grantor: incompetent State of California Grantee: Nature of Conveyance: Grant Deed Date of Conveyance: October 21,1953 Granted for: (Purpose not stated) M.M. 173 Description: Lot 37 of Tract No.1976, as shown on map recorded in Description: Lot 37 of Tract No.1976, as shown on map recorded in Book 21, page 76, of Maps, in the office of the County Recorder of said County. This conveyance is made pursuant to Order for Authority to Sell Real Property duly made on the 21st day of October, 1953, in the matter of the Estate and Guardianship of David Redebaum, an in-competent person, Los Angeles County Superior Court Case No.332524, a copy of which said Order is attached hereto and made a part hereof. Accepted by State of California, November 10,1953 VII-LA-165-LA-3 (4618) S.S. 83rd St. E of Figuence Street VII\_LA\_165\_LA\_3 (4618) S.S.83rd St., E.of Figueroa Street Copied by Remey, Mar. 8, 1954; Cross referenced by Ehnes 6-13-55 Recorded in Book 43522 Page 170, O.R., January 5,1954; #2957 Actna Development Co., a partnership, consisting of J. Grantor: Lowell Henderson, partner and Virginia Henderson, partner State of California Conveyance: Grant Deed Grantee: Nature of Conveyance: FM: 20031. Date of Conveyance: October 30,1953 Granted for: Freeway Purposes That portion of Lot 3 of E.N.McDonald's Subdivision of Lot 8 of the 750-Acre Maria Machado de Rocha Trac Description: in the Rancho San Pedro, per map recorded in Book 52, page 3, Miscellaneous Records of said County, described as foblows: Beginning at the northeast corner of said lot; thence Southerly along the east line of said lot a distance of 1075.08 feet to the north line of the south 3.7715 chains of said lot; thence Westerly along said north line, 9.07 feet; thence Northerly in a direct line to a point in the north line of said lot, distant 59.54 feet Westerly from said northeast corner; thence Easterly along said north line of said lot, a distance of 59.54 feet to the point of beginning. This conveyance is made for the purposes of a freeway. CONDITIONS NOT COPIED Accepted by State of California, November 16,1953 VII\_LA\_165\_A (6628) Sta.498+50 - 509+20 Lt. Copied by Remey, Mar. 8, 1954; Cross referenced by IWAMOTO 9-20-55 Recorded in Book 43522 Page 174; O.R., January 5,1954; #2958 Grantor: Cleo Baylis and Ernest M. Baylis, wife and husband Grantee: State of California Nature of Conveyance: Grant Deed M.M. 132 Date of Conveyance: October 14,1953 Granted for: (Purpose not stated) That part of Town of Minneapolis, known as the Lindley Description: Tract, as per map showing vacation of certain streets recorded in Book 53, page 55 of Miscellaneous Records, of said County, described as follows:

E-133

Beginning at a point in the southeasterly line of said Lindley Tract at the most southerly corner of Parcel "F" described in deed from Los Angeles Trast & Savings Bank to Justin W.Dickinson recorded in Book 1116, page 196 of Official Records of said County; thence N. 43°29'55" W., 286.57 feet to the TRUE POINT OF BEGINNING; thence N.43°29'55" W., 80.00 feet; thence S.46°30'05" W., 134.93 feet to the northeasterly line of Parfel " D" as described in said deed; thence S.43°29'55" E., 80.00 feet; thence N.46°30'05" E., 134.93 feet to the True Point of Beginning. Said land is a portion of Benzel 70 as above on Licensed Surveyorie Man filed in Book 12 Parcel 70 as shown on Licensed Surveyor's Map filed in Book 12, page, 8 of Record of Surveys, of said County. Accepted by State of California, November 16,1953 VII-LA-162-LA (19) Larga Ave.E. of Fletcher Dr. Copied by Remey, Mar. 8, 1954; Cross referenced by Ehnes 4-28-55 Recorded in Book 43522 Page 176, O.R., January 5,1954; #2960 Grantor: George Scofield and Dorothy Rose Scofield, aka Dorothy R.Scofield, h/w as joint tenants State of California Grantee: Nature of Conveyance: Grant Deed FM11786-3 Date of Conveyance: October 23,1953 Freeway and Adjacent Frontage Road That portion of Lot 1 in Block 27 of the Phillips Granted for: Description: Tract, as shown on map recorded in Book 9, pages 3 and 4, of Miscellaneous Records, in the office of the County Recorder of said County, described as follows: Beginning at the southeasterly corner of said lot; thence along the easterly line of said lot, N.0°30'18" W., 134.66 feet; thence S.16°08'53" W., 57.81 feet to the beginning of a curve concave Northwesterly and having a radius of 38.00 feet; thence Southwesterly, from a tangent which bears S.0°04<sup>1</sup>11" E., along said curve through an angle of 85°17'19", a distance of 56.57 feet to the point of tangency thereof with a curve concave Southeasterly and having a radius of 108.00 feet; thence Southwesterly along said curve through an angle of 46°49'55", a distance of 88.28 feet to the southerly line of said late there is a state of the southerly line of said late there is a state of the southerly line of said late there is a state of the southerly line of said late there is a state of the southerly line of said late there is a state of the southerly line of said late there is a state of the southerly line of said late there is a state of the southerly line of said late there is a state of the southerly line of said late there is a state of the southerly line of the southerly the southerly line of said lot; thence along said southerly line, S.89°42<sup>1</sup>27" E., 127.75 feet to said point of beginning. EXCEPTIN THEREFROM that portion thereof described in deed to the State of EXCEPTING California: recorded in Book 18869, page 182, of Official Records, in said office. This conveyance is made for the purposes of a freeway and adjacent frontage road. CONDITIONS NOT COPIED The grantor further understands that the present intention of the grantee is to construct and maintain a public highway on the Lands hereby conveyed in fee. Accepted by State of California, November 10,1953 VII-LA-26-WCov (1122) At Citrus Copied by Remey, Mar. 8, 1954; Cross referenced by K. FUNG 8-26-55 Recorded in Book 43522 Page 180, O.R., January 5,1954; #2961 N.B. Studebaker and Mildred A. Studebaker, h/w Grantor: State of California Grantee: Nature of Conveyance: (MM.155) Grant Deed Date of Conveyance: October 20,1953 (Purpose not stated) Granted for: The westerly 65.00 feet of Lot 1 of Tract No.13021, as shown on map recorded in Book 252, page 28, of Maps, Description: in the office of the County Recorder of said County. Accepted by State of California, November 10,1953 VII-LA-26-EMte (1474) W.of Meeker Copied by Remey, Mar. 9, 1954; Cross referenced by IWAMOTO 8-3-55. E-133

Grantor:

Grantee:

Granted for:

Nature of Conveyance:

Description: Lot 3 in Block B of Tract No.10882, as shown on map recorded in Book 188, Pages 49 and 50, of Maps, in the affice of the County Recorder of said County. Accepted by State of California, October 27,1953 of said lot. VII-LA-26-E (1540) On Landale Copied by Remey, Mar. 9, 1954; Cross referenced by IWAMOTO 8-30-55 Recorded in Book 43522 Page 184, O.R., January 5,1954; #2963 Grantor: Burl Leon Watson, Jr., and Betty J.Watson, h/w Grantee: <u>State of California</u> Nature of Conveyance: Quitclaim Deed (FM.11786-1) Date of Conveyance: October 8,1953 Granted for: Freeway and Adjacent Frontage Road All right, title and interest in and to all that certain real property in the County of Los Angeles, State of California, described as: The southeasterly 5.00 feet of the northwesterly 43.00 feet of the easterly Description: 100.00 feet of that portion of the Rancho La Puente, as per map recorded in Book 1, pages 43 and 44, of Patents, in the office of the County Recorder of said County, described as follows: Beginning in the center line of Garvey Avenue 100.00 feet wide, as described in deed recorded in Book 11792, page 41, Official Records, in the office of said County Recorder, at the northwest corner of the land described in deed to Loose P. Parent and Martha A. Parent land described in deed to Isaac P. Powers and Martha A. Powers, recorded in Book 19606, page 112, of said Official Records; thence Southerly, at right angles to said center line along the west line of maid land of Powers, 578.60 feet to the southwest corner of said land; thence Northwesterly along the prolongation of the southwest line of said land 38.00 feet, more or less, to the intersection with line of said land 38.00 feet, more or less, to the intersection with a line which is parallel with and distant 500.00 feet Southerly, measured at right angles, from the southerly line of said Garvey Avenue; thence S.80°11<sup>4</sup>5<sup>s</sup> W. along said parallel line, 545.44 feet, more or less, to its intersection with the easterly line of the easement 120 feet in width as granted to the City of Los Angeles, by deed recorded in Book 14466, page 377, of said Official Records; thence N.23°13<sup>14</sup>5<sup>s</sup> E. along said easterly line, 596.41 feet, more or less, to its intersection with said southerly line of said Garvey Avenue; thence N.9°48'15<sup>s</sup> W., 50.00 feet to said center line of Garvey Avenue; thence along said center line, N.80°11<sup>14</sup>5<sup>s</sup> E., 245.65 feet, more or less to the point of beginning. EXCEPT that portion conveyed to the State of California in Grant Deed No.346-VII-LA-26-B dated February 4,1944, recorded in Book 20656, page 370, of said dated February 4,1944, recorded in Book 20656, page 370, of said Official Records. This Quitclaim deed is made for the purposes of a freeway and adjacent frontage road, and the undersigned hereby releases and relinquishes to the grantee any and all abutters rights, CONDITIONS SOT COPIED It is understood that the present intention of the State of California is to construct and maintain a public highway on the lands hereinabove described. Accepted by State of California, November 16,1953 VII-LA-26-B (405-A) Copied by Remey, Mar. 9, 1954; Cross referenced by IWAMOTO 9-20-55 **E-13**3

ł

Recorded in Book 43522 Page 182, O.R., January 5,1954; #2962

State of California

(Purpose not stated)

Nature of Conveyance: Grant Deed Date of Conveyance: October 15,1953

Charles C. Mitchell and Billie Jean Mitchell, h/w

(MM. 196)

Recorded in Book 43522 Page 262, O.R., January 5,1954; #2964 Granter: Thomas W.Epling and Bernice A.Epling, h/w Grantee: State of California (FM.11786-1)Nature of Conveyance: Grant Deed Date of Conveyance: October 1,1953

Granted for: Description:

Freeway and Adjacent Frontage Road The northerly 71.00 feet of the easterly 100.00 feet of that portion of the Rancho La Puente, as per map recorded in Book 1, pages 43 and 44, of Fatents in the office of the County Recorder of said County, de

scribed as follows: Beginning in the center line of Garvey Avenue, 100 feet wide, as described in deed recorded in Book 11792, page 41, Official Records, in the office of said County Re-corder, at the northwest corner of the land described in deed to Isaac P. Powers and Martha A. Powers, recorded in Book 19606, page 112, of said Official Records; thence Southerly, at right angles to said center line, along the west line of said land of Powers, 578.60 feet to the southwest corner of said land; thence Northwesterly along the prolongation of the southwest line of said land 38.00 feet, more or less, to the intersection with a line which is parallel with and distant 500.00 feet Southerly, measured at right angles, from the southerly line of said Garvey Avenue; thence 5.80°11<sup>3</sup>45" W., along said parallel line, 545.44 feet, more or less, to its inter-section with the easterly line of the easement 120 feet in width as granted to the City of Los Angeles, by deed recorded in Book 14466, page 377, of said Official Records; thence N.23°13<sup>4</sup>45" E., along said easterly line, 596.41 feet, more or less, to its\_inter-section with said southerly line of said Garvey Avenue; thence N. 9°48'15" W., 50.00 feet to said center line of Garvey Avenue; thence along said center line, N.80°11'45" E., 245.65 feet, more or less to the point of beginning. EXCEPT that portion conveyed to the State of California in Grant Deed No. 346-VII-LA-26-B dated February 4, 1944, recorded in Book 20656, page 370, of said Official Records. **SOMMITIONS** NOT COPIED This conveyance is made for the purposes of a freeway and adjacent frontage road. The grantor further under-stands that the present intention of the grantee is to construct and maintain a public highway on the lands hereby conveyed in fee. Accepted by State of California, November 16,1953 VII-LA-26-B (405) W.of Elliot

Copied by Remey, Mar. 9, 1954; Cross referenced by ( IWAMOTO 9-20-55

Recorded in Book 43522 Page 266, O.R., January 5,1954; #2965 Grantor: Maude G. Simpson, a widow State of California Grantee: F.M. 10575 Nature of Conveyance: Grant Deed Date of Conveyance: November 6,1953 Granted for: Public HighwayBurposes PARCEL 1: That portion of Lot 1 of Pine Crest Tract, Description:

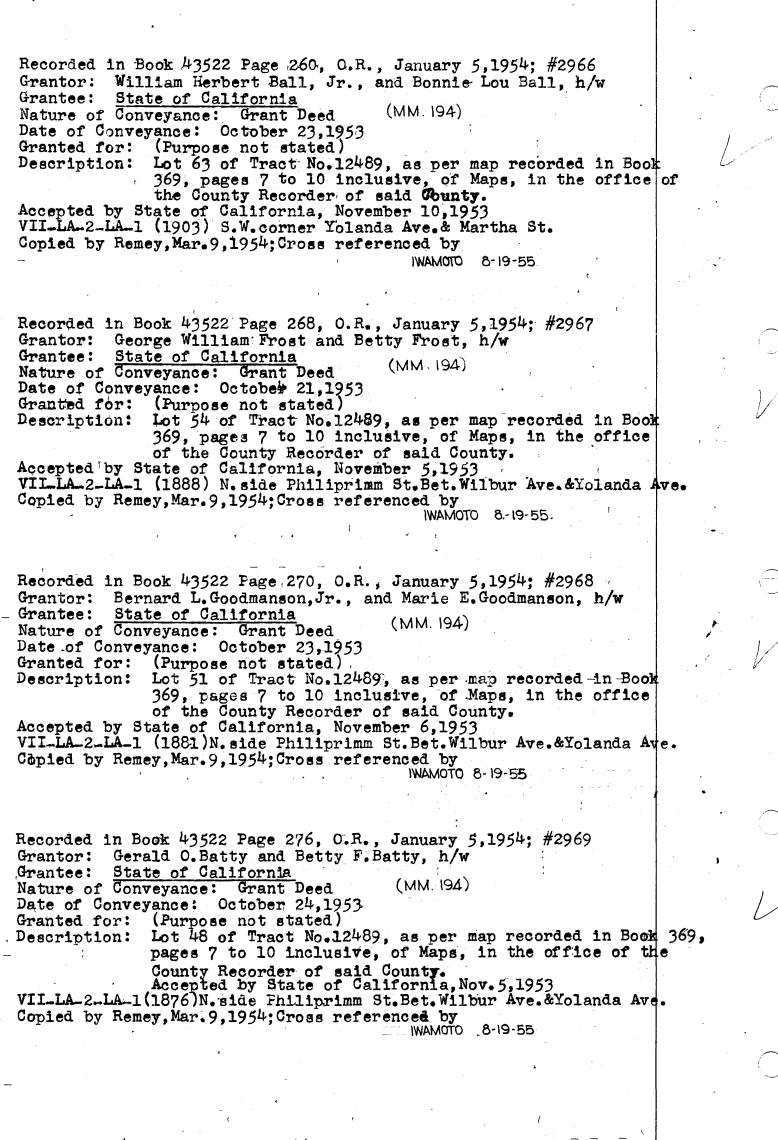
lying Southwesterly of a line parallel with and distant Northeasterly 50.00 feet, measured at right angles, from the center line of Foothill Boulevard(formerly Michigan Avenue) 66.00 feet wide as shown on said map.

PARCEL 2: That portion of said Lot 1, described as follows: Beginning at the intersection of the northeasterly line of Parcel 1 above with the westerly line of Sharon Avenue, 66.00 feet wide; thence Northerly along said westerly line, 5.00 feet; thence Southwesterly in a direct line to a point on said northeasterly line distant Northwesterly thereon 5.00 feet from the point of beginning; thence Southeasterly along said northeasterly line 5.00 feet to said point of beginning, The grantor further understands that the present intention of the grantee is to construct and maintain a public high-way on the lands hereby conveyed in fee. CONDITIONS NOT COPIED Accepted by State of California, November 16,1953

VII-LA-9-A(700) NW corner Sharon Ave., and Foothill Blvd. Copied by Remey, Mar. 9, 1954; Cross referenced by Ehnes

8-4-55

E-133-



Recorded in Book 43522 Page 279, O.R., January 5,1954; #2970 Jack E. Hammer and Norma T. Hammer, h/w Grantor: State of California Grantee: (MM.194)Nature of Conveyance: Grant Deed Date of Conveyance: October 21,1953 Granted for: (Purpose not stated) Lot 78 of Tract No.12489, as per map recorded in Book 369, pages 7 to 10 inclusive, of Maps, in the office of the County Recorder of said County. Description: Accepted by State of California, November 5,1953 VII-LA-2-LA-1 (1874) S.Side Martha St.Bet.Wilbur Ave.&Yolanda Ave. Copied by Remey, Mar. 9, 1954; Cross referenced by IWAMOTO 8-19-55 Recorded in Book 43522 Page 282, O.R., January 5,1954; #2971 Grantor: Sidney B. Estner and Mollie Estner, h/w State of California Grantee: Nature of Conveyance: Grant Deed (MM. 194) Date of Conveyance: October 23,1953 Granted for: (Purpose not stated) Description: Lot 47 of Tract No.12489, as per map recorded in Book 369, pages 7 to 10 inclusive, of Maps, in the office of the County Recorder of said County. Accepted by State of California, November 5,1953 VII\_LA\_2\_LA\_1 (1873) N.side of Philiptimm St.Bet.Wilbur Ave.&Yolanda Copied by Remey, Mar. 9, 1954; Cross referenced by IWAMOTO 8-19-55 Ave Recorded in Book 43522 Page 285, O.R., January 5,1954; #2972 Grantor: Guy E. Tarwater and Ann Tarwater, h/w Grantee: <u>State of California</u> (MM. 194) Nature of Conveyance: Grant Deed Date of Conveyance: October 22,1953 (MM.194) (Purpose not stated) granted for: Lot 44 of Tract No.12489, as per map recorded in Book Description: 369, pages 7 to 10 inclusive, of Maps, in the office of the County Recorder of said County. Accepted by State of California, November 6,**b**953 VII-LA-2-LA-1 (1868) N.E.corner Wilbur Ave.&Philiprimm St. Copied by Remey, Mar. 9, 1954; Cross referenced by IWAMOTO 8-19-55 Recorded in Book 43522 Page 290, O.R., January 5,1954; #2973 Grantor: Michael A.Celestino and Marie Celestino, h/w State of California Grantee: (MM. 194) Nature of Conveyance: Grant Deed Date of Conveyance: October 22,1953 Granted for: (Purpose not stated) Lot 81 of Tract No.12489, as per map recorded in Book 369, pages 7 to 10 inclusive, of Maps, in the Description: office of the County Recorder of said County. Accepted by State of Calif.Nov.6,1953 VII\_LA\_2\_LA\_1 (1867) S.E.corner Wilbur Ave.& Martha St. Copied by Remey, Mar. 9, 1954; Cross referenced by IWAMOTO 8-19-55

173

E-133

Recorded inBook 43522 Page 292, O.R., January 5,1954; #2974 Grantor: George J.Bockhop and Vivian E.Bockhop, h/w State of California Grantee: Nature of Conveyance: Grant Deed (MM.195) Date of Conveyance: October 23,1953 Granted for: (Purpose not stated) Description: The westerly 100 feet of the easterly 200 feet of Lot 52 of Tract No.7222, as per map recorded in Book 85, pages 72 and 73, of Maps, in the office of the County Recorder of said County. Accepted by State of California, November 5,1953 VII\_LA\_2\_LA\_1 (1577)N'ly side San Luis Ave.E.of Rigoletto St. Copied by Remey, Mar. 9, 1954; Cross referenced by IWAMOTO 8-17-55. Recorded in Book 43522 Page 98, O.R., January 5,1954; #2978 Grantor: Agnes Helen Wilson, a single woman Grantee: <u>State of California</u> Nature of Conveyance: Grant Deed M.M. 172 Date of Conveyance: October 21,1953 (Purpose not stated) Lot 405 of Winton & McLeod's Figueroa Street Tract No. 5, as shown on map recorded in Book 9, page 68 of Maps, in the office of the County Recorder of said County. Granted for: Description: Accepted by State of California, December 11,1953 VII-LA-165-LA-3 (4328) S.S.69th St., E. of Figueroa Street Copied by Remey, Mar.9,1954; Cross referenced by Ehnes 6-13-55 Recorded in Book 43522 Page 102, O.R., January 5,1954; #2979 Grantor: Edward C.Spruill, Jr., and Jeanette H.Spruill, h/w State of California Grantee: (MM.155) Nature of Conveyance: Grant Deed Date of Conveyance: October 20,1953 Granted for: (Purpose not stated) Description: The westerly 65.00 feet of the easterly 140.00 feet of Lot 2 of Tract No.10776, as shown on map recorded in Book 185, pages 47 and 48, of Maps, in the office of the County Recorder of said County. Accepted by State of California, November 10,1953 VII\_LA\_26-EMte (1472) E. of Utah Copied by Remey, Mar. 9, 1954; Cross referenced by IWAMOTO 8-3-55. Recorded in Book 43553 Page 434, O.R., Jan. 8, 1954; #3305 Grantor: Rosa Capilouto, a widow, as to an undivided one-half interest and Michael Capilouto and Leon Berro, as trustees under the will of Morris D. Capilouto, with the power to sell and convey, as to an undivided one-half interest. State of California Grantee: Nature of Conveyance: Grant Deed M. M. 171 Date of Conveyance: Nov. 13, 1953 (Purposes not stated) Lot 35 of Ware Moneta Avenue and Figueroa Street Tract as shownon map recorded in Book 7, Page 81 of Maps, in the office of the County Recorder of said Granted for: Description: County. Accepted by State of California, Dec. 7, 1953 VII-LA-165-LA-3 (3577) S.S. 50th St., E. of Figueroa St. Copied by Rodriguez, March 9, 1954; Cross Referenced by Ehnes 6-13-55 E-133

Recorded in Book 43534 Page 9, O.R., Jan 6, 1954; #2656 Grantor: Theodore Edmond, Jr., and Dorothy Edmond, h/w Grantee: <u>State of California</u> Nature of Conveyance: Grant Deed M.M. 172 Date of Conveyance: Nov. 13, 1953 Granted for: (Purposes not stated) Lot 331 of Winton & McLeod's Figueroa Street Tract No. 5, as shown on map recorded in Book 9, page 68, Description: of Maps, in the office of the County Recorder of said County. Accepted by State of Accepted by State of California, Nov. 24, 1953 VII-LA-165-LA-3 (4314) S.S. 68th Street E. of Figueroa Street Copied by Rodriguez, March 8, 1954; Cross Referenced by Ehnes 6-13-55 Recorded in Book 43533 Page 439, O.R., Jan 6, 1954; #2659 Grantor: William H. Green, Jr. and Helen P. Green, h/w Grantee: Sate of California Nature of Conveyance: Grant Deed (MM. 194) Date of Conveyance: Oct. 24, 1953 Granted for: (Purposes not stated) Description: Lot 66 of Tract No. 12489, as per map recorded in Book 369, pages 7 to 10 inclusive, of Maps, in the office of the County Recorder of said County. Accepted by State of California, Nov. 5, 1953 VII-LA-2-LA-1 (1898) S. Side Martha St. Bet. Wilbur Ave. & Yolanda Conied by Rodriguez, March 8, 1954: Cross Referenced by ave Copied by Rodriguez, March 8, 1954; Cross Referenced by WAMOTO 9-20-55 Recorded in Book 43530 Page 416, O.R., Jan 6, 1954; #2660 Grantor: John M. Shull and Mary L. Shull, h/w State of california Grantee: Nature of Conveyance: - (MM. 194) Grant Deed Date of Conveyance: Oct. 27, 1953 (Purposes not stated) Lot 74 of Tract No. 12489, as per map recorded in Book 369, pages 7 to 10 inclusive, of Maps, in the office of the County Recorder of said County. Granted for: Description: Accepted by State of Califormia, Nov. 10, 1953 VII-LA-2-LA-1 (1882) S.side Martha St. Bet. Wilbur Ave. & Yolanda ave. Copied by Rodriguez, March 8, 1954; Cross Referenced by IWAMOTO 9-20-55 Recorded in Book 43539 Page 271, 0.R., Jan, 7, 1954; #2295 Granter: Home Investment Co. of Long Beach, a/c Grantee: <u>State of California</u> Nature of Conveyance: Grant Deed (CS.B-2332) Date of Conveyance: Dec. 7, 1953 Granted for: <u>Freeway and Adjacent Frontage Road Purposes</u> Description: That portion of Lot 23 of Tract No. 10548, as per map recorded in Book 174, pages 15 to 23 inclusive, of Maps, in the office of the County Recorder of said County, described as follows: Beginning at a point in the north line of sid Lot 23, distant thereon S. 89°49°00" E., 556.73 feet from the northwest corner thereof; 1. thence S. 0°09'37" W., 370.00 feet to a curve concave Southerly, having a radius of 2000.00 feet; 2. thence Westerly along said curve from a tangent bearing N. E-133

63°00'10" W., through an angle of 16°52'10" an arc distance of 588.86 feet to a point in the west line of said Lot 23 distant thereon S. 0°09'37" W., 185.00 feet from the northwest corner thereof; 3. thence along said west line, S. 0°09'37" W., 180.68 feet; 4. thence S. 79°37'59" E., 24.39 feet; 5. thence S. 59°32'25" E., 456.34 feet; 6. thence S. 39°38'46" E., 234.30 feet; 7. thence Due-South, 140.00 feet: 7. thence Due-South, 140.00 feet; 8. thence S. 62°34\*53" E., 767.56 feet to the most northerly corner of Lot 1 of Tract No. 17774, as per map recorded in Book 462, pages 25 to 27 inclusive, of Maps, in the office of the County Recorder of said County; 9. thence along the westerly line of Last said Tract N. 0°11\*40" E., 413.77 feet; 10. thence N. 27°55\*35" W., 382.63 feet; 11. thence N. 40°52\*44" W., 568.02 feet; 12. thence N. 0°11\*00" E., 91.64 feet to a point in said north line of Lot 23, distant thereon S. 89°49\*00" E., 698.00 feet from the northwest corner thereof; thence along last said north line, N. 89°49'00" W., 141.27 feet 13. to the point of beginning. Conditions not copied. This conveyance is made for the purposes of a freeway and adjacent frontage road. Accepted by State of Calffornia, Dec. 23, 1953 VII-LA-158-D (9949) W. of Intersection of McNob Ave. and Woodruff Ave. Copied by Rodriguez, March 9, 1954; Cross Referenced by IWAMOTO 9-20-55 Recorded in Book 43539 Page 276, 0.R., Jan. 7, 1954; #2296 Lanai Homes, Inc. State of California Brantor: Grantee: (CS. B-2332) Nature of Conveyance: Grant Deed Date of Conveyance: Dec. 7, 1953 Freeway Purposes Granted for: PARCEL 1: That portion of the S.E. 1/4 of Section 26, T. 4 S., R. 12 W., in the Rancho Los Alamitos, as per map recorded in Book 700, page 141, of Deeds, in the office of the County Recorder of said County, described Description: as follows: Beginning at a point in the north line of said southeast quarter section, distant thereon S. 89°46'50" E., 217.86 feet from the north-west corner thereof; thence S. 48°14\*45" E., 228.87 feet to a point in north line of Stearns Street, 80.00 feet wide, as shown on Tract 17255, recorded in Book 468, pages 13 to 15, of Maps, in the office of the County Recorder of said County distort thereon S. 80°10'00" of the County Recorder of said County, distant thereon S. 89°49\*00" E., 369.12 feet from the northeast corner of the intersection of Palo Verde Avenue, 70.00 feet wide, and said Stearns Street; thence along last said north line, S. 89°49'00" E., 364.71 feet to the point of intersection with a line parallel with and distant northeasterly 242.00 feet, measured at right angles, from the above described course having a distance of 228.87 feet; thence along said parallel line, N. 48°14'45" W., 228.52 feet to a point in said north line, 11ne. N. 40°14\*49" w., 220.92 feet to a point in said north line, of said southeast quarter section; thence along last said north line, N. 89°46\*50" W., 364.97 feet to the point of beginning. <u>PARCEL 2:</u> That portion of Lot 313, of Tract No. 17255 as per map recorded in Book 468, pages 13 to 15 of Maps, in the office of the County Recorder of said County, described as follows: Beginning at the southerly terminus of the easterly line of said lot; thence N. 0°11\*40" E., 137.83 feet; thence N. 48°14\*45" W., 248.00 feet to a point in the northerly line of said lot; thence Westerly Southwesterly and South easterly along the lines of said Westerly, Southwesterly and South easterly along the lines of said

lot to the point of beginning.

This conveyance is made for the purposes of a freeway. Conditions not copied. Accepted by State of California, Dec. 30, 1953 VII-LA-158-LBch (9953) Intersection of Stearns St. and Woodruff Ave. Copied by Rodriguez, March 9, 1953; Cross Referenced by IWAMOTO 9-21-55 Recorded in Book 43539 Page 290, O.R., Jan. 7, 1953; #2297 Ida Berryman, a widow State of California Grantor: Grantee: Nature of Conveyance: Grant Deed M.M. 171 Date of Conveyance: Nov. 10, 1953 Granted for: (Purposes not stated) Description: Lot 36 of Ware Moneta Avenue and Figueroa Street Tract, as shown on map recorded in Book 7, Page 81 of Maps, in the office of the County Recorder of said County. Accepted by State of California, Nov. 24, 1953 VII-LA-165-LA-3 (3576) S.S. 50 th St., E. of Figueroa St. Copied by Rodriguez, March 9, 1954; Cross Referenced by Ehnes 6-13-55 Recorded in Book 43539 Page 292, O.R., Jan 7, 1954; #2298 Grantor: Ulysses Garrett and Frances Garrett, also known as Marion Frances Garrett, h/w State of California Grantee: Nature of Conveyance: Grant Deed M.M. 171 Date of Conveyance: Nov. 6, 1953 Granted for: (Purposes not stated) Lot 25 in Block A of Walter's Moneta Ave. and Description: Figueroa St. Tract, as shown on map recorded in Book 7, page 156 of Maps, in the office of the County Recorder of said County. Accepted by State of California, Nov. 25, 1953 VII-LA-165-LA-3 (3595) S.S. 51st St., E. of Figueroa Copied by Romriguez, March 9, 1954; Cross Referenced by Ehnes 6-13-55 Recorded in Book 43539 Page 294, O.R., Jan 7, 1954; #2299 Grantor: Radolph V. Velazquez and Irene Dorothy Velazquez, h/w State of California Grantee: Nature of Conveyance: Grant Deed M.M. 171 Date of Convexance: Nov. 5, 1953 Granted for: (Purposes not stated) Lot 49 in Block D of The McCarthy Company's Main St. Description: Moneta Avenue and Figueroa St. Tract No. 2, as shown on map recorded in Book 8, Page 159 of Maps, in the office of the County Recorder of said County. Accepted by State of California, Nov. 24, 1953 VII-LA-165-LA-3 (3661) N.S. 54th St., E. of Figueroa St. Copied by Rodriguez, March 9, 1954; Cross Referenced by Ehnes 6-13-55

Recorded in Book 43539 Page 296, O.R., Jan 7, 1954; #2300 Grantor: John Emment McDonald and Anita F. McDonald, h/w State of California Grantee: Nature of Conveyance: Grant Deed (MM. 194) Date of Conveyance: Oct. 21, 1953 Granted for: (Purposes not stated) Description: Lot 79 of Tract No. 12489, as per map recorded in Book 369, pages 7 to 10 inclusive, of Maps, in the office of the County Recorder of said County. Accepted by State of California, Now. 5, 1953 VII-LA-2-LA-1 (1871) S.side Martha St. Bet. Wilbur Ave. & Yolanda Ave. Copied by Rodriguez, March 9, 1954; Cross Referenced by IWAMOTO 9-20-55 Recorded in Book 43538 Page 379, O.R., Jan. 7, 1954; #2301 Grantor: Robert William Johnson and Jeanne Johnson, h/w State of California Grantee: (MM. 194) Nature of Convegance: Grant Deed Date of Conveyance: Oct. 27, 1953 Granted for: (Purposes not stated) Description: Lot 69 of Tract No. 12489, as per map recorded in Book 369, pages 7 to 10 inclusive, of Maps, in the office of the County Recorder of said county. Accepted by State of California, Nov.10, 1953 VII-LA-2-LA-1 (1891) S.side Martha St. Bet. Wilbur Ave. & Yolanda Ave. Copied by Rodriguez, March 9, 1954; Cross Referenced by IWAMOTO 9-20-55 Recorded in Book 43538 Page 387, O.R., Jan 7, 1959; #2302 Grantor: Antonino Cassone and Jennie Cassone, h/w Grantee: <u>State of California</u> Nature of Conveyance: Grant Deed Date of Conveyance: Sept. 24, 1953 Granted for: (Purposes not stated) (FM 11786-1) The southwesterly 40.00 feet of Lot 23 in Block B of Description: Tract No. 11007, as shown on map recorded in Book 193, pages 22 and 23, of Maps, in the office of the County Recorder of said County. EXCEPT therefrom the northwesterly 100.00 feet thereof. Accepted by State of California, Oct. 30, 1953 VII-LA-26-B (631) On Baldwin Park Blvd. Copied by Rodriguez, March 9, 1954; Cross Referenced by WAMOTO 8-10-55. Recorded in Book 43538 <sup>P</sup>age 434, O.R., Jan 7, 1954; #2303 Grantor: Modesto Reyes, a single man Grantee: <u>State of California</u> (MM. 196) Nature of Conveyance: Grant Deed Date of Conveyance: Nov. 2, 1953 Granted for: (Purposes not stated) Granted for: That portion of Lot 22 of Tract No. 3480, as per map recorded in Book 40, page 50, of Maps, in the office of the County Recorder of said County, described as Description: follows: Beginning at the intersection of the northeasterly line of said Lot 22 with a line which is parallel with and distant North-westerly 90 feet, measured at right angles, from the southeasterly line of said lot; thence along said parallel line, S. 38°59°45" W., 105.64

feet to a line which passes through a point in the northwesterly line of said lot distant thereon N. 15°25°55" ., 220 feet from the line of said lot distant thereon N. 15°25'55" -, 220 feet from the most westerly corner of said lot and passes through a point in a line that is parallel with and distant northwesterly 50 feet, measured at right angles, from said southeasterly line, said last mentioned point being distant S. 38°59'45" W. along said last mentioned parallel line, 98.82 feet from the intersection thereof with said northeasterly line; thence N. 58°37'47" W., 95.49 feet to said point in said northwesterly line; thence along said north-westerly line, N. 15°25'55" E., 135.04 feet to the most northerly corner of said lot; thence afong said northeasterlyline, S. 48°54'00E., 148.74 feet to the point of beginning. Accepted by State of California. Nov. 16. 1953 Accepted by State of California, Nov. 16, 1953 VII-LA-26-E (1511) At Meeker

Copied by Rodriguez, March 9, 1954; Cross Referenced by IWAMOTO 9-21-55

Recorded in Book 43553 Page 309, O.R., Jan 8, 1954; #3306 Grantor: Pauline Ravera a married woman, and Louie Ravera, her husband

State of California Grantee: Nature of Conveyance: Grant Deed

1

1

•

1 1

Nature of Conveyance: Grant Deed Date of Conveyance: Nov. 16, 1953 Granted for: <u>Public Highway Purposes</u> Description: <u>PARCEL 1:</u> That portion of the north half of the **wouthwest garter** of Section 12, Township 3 South, Range 12 West, of the Rancho Santa Gertrudes, as shown on map recorded in Book 1, page 502, of Miscellaneous Records, in the office of the County

(FM. 12029-3)

Miscellaneous Records, in the office of the County Recorder of said County, lying Northerly of the northerly line of that certain strip of land 50.00 feet wide, conveyed to Long Beach, Whittier and Los Angeles County Railroad Company, by deed recorded in Book 388, page 250, of Deeds, insaid office, and lying North-easterly of the following described lines: Beginning at a point in the center line of Studebaker Road, 60.00 feet wide, distant thereon S. 0°08<sup>1</sup>46" E., 68.88 feet from the center line of Firestone Boulevard, 80.00 feet wide, as shown on Clerks Filed Map No. 1981, filed in Superior Court Case No. 376047, in and for the County of Los Angeles; thence S. 53°15<sup>1</sup>19" E., 692.22 feet; thence S. 54°18<sup>1</sup>10" E., 150.00 feet. <u>PARCEL 2:</u> That portion of said North half of the Southwest quarter of Section 12 lying Southerly of the southerly line of said strip of land 50.00 feet wide.

of land 50.00 feet wide.

EXCEPTING from Parcel 2 above that portion within said

Studebaker Road, 60.00 feet wide. ALSO EXCEPTING from Parcels 1 and 2 above, those portions thereof lying northeasterly of the southwesterly line of Firestone Boulevard, as described in deed to the State of California recorded in Book 35639, page 261, of Official Records, in said office. The grantor further understands that the present intention of the grantee is to construct and maintain a public highway on the

the grantee is to construct and maintain a public highway on the land herein conveyed in fee.

Conditions not copied.

Accepted by State of California, Dec. 11, 1953 VII-LA-174-B (615) At Studebaker Rd.

Copied by Rodriguez, Mar.9,1954; Cross Referenced by WAMOTO 9-21-55

E-133

Recorded in Book 43553 Page 361, O.R., Jan 8, 1959; #3307 Grantor: Paul E. Bacon and Helen A. Bacon, h/w Grantee: <u>State of California</u> Nature of Conveyance: Grant Deed Date of Conveyance: Oct. 19, 1953 (MM.163) Description: Lot 3 of Tract 11103, as per map recorded in Book 195, page 32 of Maps, records of said County. Conditions not copied. Accepted by State of California, Nov. 5, 1953 VII-LA-167-B (1787) Copied by Rodriguez, Mar.9, 1954; Cross Referenced by IWAMOTO 9-21-55 Recorded in Book 43553 Page 314, O.R., Jan 8, 1954; #3308 Grantor: Charles Lynn Christensen and LaVerne Marie Christensen, h/w Grantee: <u>State of California</u> Nature of Conveyance: Grant Deed Date of Conveyance: Nov. 12, 1953 Granted for: (Purposes not stated M.M. 172 (Purposes not stated) Lot 14 of Winton & McLeod's Figueroa Street Tract No. 6, as shown on map recorded in Book 9, page 65, of Description: Maps, in the office of the County Recorder of said County. Accepted by State of California, Nov. 24, 1953 VII-LA-165-LA-3 (4338) N.S.70th Street E. of Figueroa Street Copied by Rodriguez, March 9,1954; Cross Referenced by Ehnes 6-13-55 Recorded in Book 43553 Page 354, O.R., Jan 8, 1954; #3309 Grantor: Pauline Allen, an unmarried woman Grantee: <u>State of California</u> Nature of Conveyance: Grant Deed M.M. 172 Date of Conveyance: Sept. 14, 1953 Granted for: (Purposes not stated) Description: Lot 230 of Winton & McLeod's Figueroa Street Tract No. 5 as shown on map recorded in Book 9, Page 68, of Maps, in the office of the County Recorder of said County. Accepted by State of California, Sept. 22, 1953 VII-LA-165-LA-3 (4288) S.S 67th Street E. of Figueroa S<sup>T</sup>reet Copied by Rodriguez, March 9, 1954; Cross Referenced by Ehnes 6-13-55 Recorded in Book 43553 Page 316, 0.R., Jan 8, 1954; #3310 Grantor: City of Pasadena State of California Grantee: M.M. 227 Nature of Conveyance: Grant Deed Nature of Conveyance: Grant Deed Date of Conveyance: Sept. 3, 1953 Granted for: <u>Public Highway Purposes</u> Description: <u>PARCEL 1:</u> That portion of Lot 1 in Block 14 of Flintridge, as shown on map recorded in Book 26, pages 23 to 33 inclusive, of Maps, in the office of the County Re-corder of said County, described as follows: Beginning at a point in that certain course in the northeasterly line of La Canada Verdugo Road shown on Sheet 6 of said map of Flintridge as having a bearing of "S. 73°44\*45" E.", and a length of "349.65" feet, said point being distant S. 73°37\*58" E., (on a different basis of bearings) 224.83 feet from the westerly terminus thereof; thence terminus thereof; thence (1) Northwesterly, from a tangent bearing N. 48°40'40" W., along

a curve, concave Northeasterly having a radius of 1447 feet, through an angle of 1°12°13" an arc distance of 30.40 feet; thence (2) tangent N. 47°28°27" W., 102.42 feet; thence (3) N. 21°26°00" E., 27.54 feet to the point of tangency of said course with a curve, concave westerly and having a radius of 160 feet: thence

feet; thence

(4) Northerly along said last mentioned curve, through an angle of 14 •21 \*40", an arc distance of 40.10 feet to the point of tangency thereof with a curve concave Westerly and having a radius of 224 feet; thence

Northerly along said last mentioned curve, through an angle of 50 47 41" , an arc distance of 198.58 feet to the point of tangency thereof with a curve concave Southwesterly and having a radius of 260 feet; thence

(6) Northwesterly along said last mentioned curve, through an angle of 10°19'10", an arc distance of 46.83 feet to the point of tangency thereof with a curve concave Southerly and having a radius of 175 feet; thence

(7) Westerly along said curve, through an angle of 38°08'55", an arc distance of 116.52 feet; thence
(8) tangent S. 87°48'34" W., 86.20 feet to the point of tangency

of said course with a curve concave Northerly and having a radius of 140 feet; thence

(9) Westerly along said last mentioned curve through an angle of 37°24"42", an arc distance of 91.41 feet to the point of tangency thereof with a curve concave Northeasterly and having a radius of 290 feet; thence

(10) Northwesterly along said last mentioned curve, through an angle of 5°37'35", an arc distance of 28.48 feet, to that certain course in the easterly line of the parcel of land granted to Keith Spalding by deed recorded in Bock 20314, page 252, of Official Records in the office of the County Recorder of sad County, described as having a bearing of S. 7°51 15" W., and a length of 200.75 feet; thence

(11) Southerly and Southwesterly along said easterly line to the northerly line of La Canada Verdugo Road, as shown on Sheet 6 of said map of Flintridge; thence

(12)Southeasterly along said northerly line to the point of beginning.

PARCEL That portion of Lot 5 in Block 13 of Flintridge as shown <u>2:</u> on said maps AND ALSO those portions of public streets vacated, lying Northerly of the northerly line of Highland Drive, 50.00 feet wide, as shown on map of Tract No. 6739, recorded in Book 101, pages 96 to 100, of Maps, records of said County, described as a whole as follows:

Beginning at a point in the center line of said Highland Drive, distant Westerly thereon 309.83 feet from the northwesterly terminus of that certain curve shown on said map as having a radius of 715.03 feet and an arc length of 99.84 feet; thence Northerly, at right angles, 25.00 feet to the northerly line of said Highland Drive, being the TRUE POINT OF BEGINNING of this description; thence (1) continuing Northerly, at right angles, 7.00 feet; thence (2) Southeasterly parallel to said center line of Highland Drive, 49.94 feet to the point of tangency of said course with a curve concave Northerly and having a radius of 285 feet; thence (3) Easterly along said last mentioned curve through an angle of 13°13\*45", an arc distance of 65.80 feet to the point of tangency thereof with a curve concave Northerly and having a radius of 40 feet; thence

(4) Easterly along said curve through an angle of 15°07'27", an arc distance of 10.56 feet; thence

3**8**3

2Ĵ

(5) N. 21°26'00" E., 186.71 feet; thence
(6) N. 47°28'27" W., 14.71 feet to the southerly line of La Canada
Verdugo Road as described in Resolution No. 6511 of the City of
Pasadena, recorded in Book 12576, page 184, of said Official Records;

thence (7) Easterly along said southerly line to the northwesterly line of the property granted to Leland C. McAuley by deed recorded in Book
8294, page 110, of said Official Records; thence
(8) Southwesterly along said northwesterly line through a curve concave Northwesterly along said northwesterly line through a curve concave Northwesterly, having a radius of 20 feet, through an angle of 14°33'24", an arc distance of 5.08 feet; thence, continuing along said northwesterly line of said vacated Highland Drive, tangent (9) S. 44°18'00" W., a distance of 58.78 feet, to the point of tangency of said course with a curve, concave Northwesterly and having a radius of 101 50 feet, there having a radius of 101.50 feet; thence (10) Southwesterly along said last mentioned curve, through an angle of 26°41°00", an arc distance of 47.27 feet; thence (11) Tangent S. 70°59°00" W., 56.83 feet, to the intersection of said northwesterly line of McAuley property with a curve, concave Northeasterly and having a radius of 1590 feet; thence, leaving said north-westerly line westerlyline, (12) Along said last mentioned curve, from a tangent bearing N. 58  $07^{14}6"$  W., through an angle of  $10^{\circ}39^{\circ}19"$ , an arc distance of 295.69 58° feet; thence (13) Tangent N. 47°28°27" W., 17.26 feet to a line parallel with course (5) of this parcel and distant Easterly 100 feet, measured at right angles, therefrom; thence (14) S. 21°26°00" W., along said parallel line, 142.37 feet; thence (15) Southeasterly, from a tangent bearing S. 26°23°12" E., along a curve concave Northeasterly, having a radius of 35 feet, through an angle of 27°55°47", an arc distance of 17.06 feet to the point of tangency thereof with a curve concave Northeasterly and having a madius of 100 feet: thence radius of 100 feet; thence (16) Southeasterly along said last mentioned curve, through an angle of 14°15'01", an arc distance of 24.87 feet; thence (17) Tangent S. 68°34'00" ., 43.76 feet to the point of tangency of said course with a curve concave Northerly and having a radius of 944 feet; thence Easterly along said last mentioned curve, through an angle of (18) 10°00'59", an arc distance of 165.03 feet; thence (19) Tangent S. 78°34'59" E., 15.73 feet to the westerly line of said McAuley property; thence (20) Southerly along said westerly line to said northerly line of Highland Drive; thence (21) Westerly along said northerly line to the TRUE POINT OF BEGINNING. <u>PARCEL 3:</u> Those portions of Rancho San Pasqual shown on map recorded in Book 42, Pages 71-73, of Miscellaneous Records of said County and that portion of Lot 1 in Block 15 of Flintridge as shown on said map of Flintridge, described as a whole as follows: Beginning at a point in the center line of Arroyo Boulevard (for-merly Sheldon Avenue), 60 feet wide, as shown on map of Tract No. 3199, recorded in Book 33, page 22, of Maps, records of said County, said point being N. 17°04°06″ W., 187.84 feet thereon from the intersection thereof with the center line of Atlanta Street 60 feet wide as shown thereof with the center line of Atlanta Street, 60 feet wide, as shown on said map; thence Westerly, at right angles, 30.00 feet to the westerly line of said Arroyo Boulevard, being the TRUE POINT OF BEGINNING for this description; thence (1) Along said westerly line, N. 17°04'06" W., 272.83 feet to the point of tangency of this course with a curve concave Easterly and point of tangency of this course with a curve concave Easterly and concentric with the easterly line of said Sheldon Avenue as shown on said map of Tract No. 3199; thence (2) Northerly along said concentric curve, a distance of 362.69 feet to a point on the radial passing through the northerly terminus of the said curve on the easterly line of Sheldon Avenue; thence (3) Tangent to said concentric curve, S. 16°58°46? W., 99.08 feet to the beginning of a tangent curve concave Northwesterly and having a radius of 67.37 feet; thence

(4) Southwesterly along said last mentioned curve, through an angle of 82°26'17", an arc distance of 96.93 feet; thence
(5) Tangent N. 80°34'57" W., 510.50 feet; thence
(6) N. 88°54'20" W., 337.14 feet; thence
(7) N. 77°56'16" W., 60.21 feet; thence
(8) S. 7°17'56" W., 14.86 feet; thence
(9) N. 88°03'49" W., 146.33 feet to the point of tangency of the section of tangency of t

N. 88 03 149" W., 146.33 feet to the point of tangency of this (9) course with a curve concave Northerly and having a radius of 1547 feet; thence

(10) Westerly along said last mentioned curve, through an angle of 9°14°55", an arc distance of 249.71 feet; thence
(11) S. 63°10°50" W., 25.77 feet; thence
(12) N. 77°39°35" W., to the easterly line of Linda Vista Avenue
(formerly Park Ave.) as shown on said map of Flinthidge: thereasterly

formerly Park Ave.), as shown on said map of Flintridge; thence

Southerly along said easterly line of Linda Vista Avenue to a (13) (13) Southerly along said easterly line of Linda Vista Avenue to a curve concave Northerly, concentric with said curve described in course (10) of this parcel, and having a radius of 1685 feet; thence (14) Easterly along said last mentioned concentric curve, from a tangent bearing S. 78°57'27" E., to a point in the radial line which passes through the point of beginning of the concentric curve described in said course (10) of this parcel; thence (15) Tangent S. 88°03"49" E., 133.38 feet; thence (16) S. 7°17'56" W., 5.53 feet; thence (17) S. 82°42'04" E., 199.52 feet to the point of tangency of said course with a curve concave Southerly and having a radius of 2346

course with a curve concave Southerly and having a radius of 2346 feet; thence

(18) Easterly along said last mentioned curve, through an angle of 6°00'13", an arc distance of 245.82 feet; thence (19) Tangent S. 76°41'51" E., 328.61 feet; thence (20) S. 67°32'03" E., 118.40 feet; thence (21) S. 54°41'57" E., 181.79 feet to the point of tangency of said

course with a curve, concave Southwesterly and having a radius of 180 feet; thence

(22) Southeasterly along said last mentioned curve, through an angle of 10°56"33", an arc distance of 34.38 feet to the point of tangency thereof with a curve, concave Southwesterly and having a

radius of 70 feet; thence (23) Southeasterly along said last mentioned curve, through an angle of 17°22°05", an arc distance of 21.22 feet; thence (24) S. 26°23°19" E., 107.72 feet to the TRUE POINT OF BEGINNING. PARCEL 4: That portion of Lot 3 of the Subdivision of Rancho La Canada, as per map recorded in Book 4, page 351, of Miscellaneous Records, of said County, described as follows: angle of 17°22°05" (24) S. 26°23°19"

Beginning at the easterly terminus of course number (5) de-scribed in deed to State of California recorded in Book 40554, page 374, of Official Records in the office of the County Recorder of said County; thence Westerly along said course number (5) to the westerly terminus thereof; thence Southerly along course number (6), described in said deed, 10.42 feet to the Southerly terminus of said course; thence Southeasterly, from a tangent which hears S. said course; thence Southeasterly, from a tangent which bears S. 48°34°23" E., along the continuation of course number (7) (said course being a curve concave Southwesterly, having a radius of 460 feet) through an angle of 2°31\*20", an arc distance of 20.25 feet; thence S. 48°53\*33" E., 181.88 feet; thence N. 43°56\*57" E., 96.78 feet to the point of tangency thereof with a curve concave North-westerly and having a radius of 238 feet; thence Northeasterly along said curve, through an angle of 21°11\*37", an arc distance of 88.03 feet to the easterly prolongation of said course number (5); thence Westerly along said prolongation of course number (5) to said point Westerly along said prolongation of course number (5) to said point of beginning.

PARCEL 5: An easement for public highway slopes and drainage purposes upon, over and across those portions of Lots 2 and 3 of the Subdivision of Rancho La Canada as shown on map recorded in Book 4, page 351, of Miscellaneous Records, in the office of the County Recorder of said County, and upon, over and across that

**E-133** "

portion of said Lot 1, in Block 14 of Flintridge, described as a whole as follows:

whole as follows: Beginning at the point of beginning of Parcel 1, above described; thence along said northeasterly line of La Canada Verdugo Road, S. 73°37'58" E., 46.02 feet; thence N. 2°43'55" ., 159.35 feet; thence N. 13°19'03" W., 111.59 feet; thence N. 40°19'01" W., 206.93 feet; thence N. 67°26'07" W., 110.16 feet; thence S. 83°42'05" W., 197.87 feet; thence N. 73°22'52" "., 72.77 feetto the northerly terminus of that certain course described in the deed to State of California recorded in Book 40554, page 374, of said Official Records, as having a length of 84.21 feet; thence Southerly along said certain course 14.00 feet to the northwesterly corner of said Parcel 1; thence Easterly, Southeasterly and Southerly along the northerly. north-easterly and easterly lines of Parcel 1 above to the point of be-ginning.

PARCEL 6: AN EASEMENT for public highway slope and drainage purposes upon, over and across that portion of said Rancho San Pasqual, described as follows:

Beginning at the southerly terminus of course (16) of the above described Parcel 3; thence S. 49°12<sup>14</sup>7" E., 239.23 feet; thence S. 81°40°07" E., 232.44 feet; thence N. 38°15<sup>10</sup>5" E., 136.76 feet to a point in course (19) of said Parcel 3, distant Easterly thereon, 57.69 feet from the westerly terminus of said course (19); thence

Westerly along said course (19) and Westerly along courses 18 and 17 of said Parcel 3 to said point of beginning. This conveyance is made for the purposes of a freeway and the grantor hereby releases and relinquishes to the grantee any and all abutter's rights of access, appurtenant to grantor's remaining property in and to said freeway over and appear courses (1) (2) property, in and to said freeway over and across courses (1), (2), (6), (7), (8), (9) and (10) of Parcel 1 above described, courses (1), (2), (3), (4), (5), (6), (12), (13), (14), (15), and (16) of Parcel 2 above described and courses (4), (5), (6), (7), (8), (9), (10), (11), (12), (14), (15), (16), (17), (18), (19), (20), (21), (22), (23) and (24) of Parcel 3 above described and over and across that portion of the vectoriary line of said Armove Boulevand extending (22), (23) and (24) of Parcel 3 above described and over and across that portion of the westerly line of said Arroyo Boulevard extending Southerly 60.00 feet from the southerly terminus of course (1) of Parcel 3 above and over and across the said easterly line of Linda Vista Avenue extending 190 feet Southerly from the westerly terminus of said course (14) of Parcel 3; also over and across that portion of the southwesterly line of said La Canada Verdugo Road extending Northwesterly from the northwesterly terminus of course (6) of Parcel 2 above, to the westerly boundary of the City of Pasadena; also ever and across the southeasterly continuation of that certain curve having a radius of 1447 feet in course (1) of said Parcel 1 curve having a radius of 1447 feet in course (1) of said Parcel 1 curve having a radius of 1447 feet in course (1) of said Parcel 1 to the intersection thereof with the southerly line of La Canada Verdugo Road described in course (7) of Parcel 2 above; also aver and across the following described line: Beginning at the westerly terminus of course (12) of Parcel 3 above; thence along the westerly prolongation of said last mentioned course to a point distant 22.37 feet from the easterly terminus thereof; thence Westerly, from a tangent bearing N. 77°15°02" W., along a curve concave Northerly, having a radius of 1563 feet, through an angle of 0°44°29.6", an arc distanceof 20.23 feet to the point of tangency thereof with a curve concave Northerly and having aradius of 1463 feet; thence a curve concave Northerly and having aradius of 1463 feet; thenee Westerly along said last mentioned curve, through, an angle of 1°30 04", an arc distance of 38.33 feet, to the point of tangency thereof with a curve, concave Northeasterly and having a radius of 150 feet; thence Northwesterly along said last mentioned curve to the intersection thereof with the southeasterly continuation of the 1447-foot radius curve described in said course (1) of Parcel 1 above; thence North-westerly along said last mentioned curve to that certain course described in Vacation of Portion of Highland Drive, recorded in Book 13322, page 313, of Official Records of said County, as being a curve

concave Westerly, having a radius of 10 feet and an arc length of 24.79 feet. The grantor understands that the present intention of the grantee is to construct and maintain a public highway on the lands hereby conveyed in fee. Conditions not copied. Accepted by State of California, Nov. 25, 1953 VII-LA-9-Pas (921) Oak Grove Dr. to Arroyo Ave. Copied by Rodriguez, Mar.10,1954; Cross Referenced by CUSIMANO 9-23-55 Recorded in Book 43553 Page 342, 0.R., Jan 8, 1954; #3311 Grantor: William B. Armstrong and Frances L. Armstrong, h/w State of California Grantee: Nature of Conveyance: Grant Deed ov. 15, 1953 M.M. 190 Date of Conveyance: Nov. 15, Granted for: (Purposes not s (Purposes not stated) Description: Lot 6 in Block B of Tract No. 7886, as shown on map recorded in Book 127, pages 47 and 48 of Maps, in the office of the County Recorder of said County. Accepted by State of California, Dec. 8, 1953 VII-LA-4-Gndl (997) Sta. 13 Conjed by Rodminuer March 10 207 and 20 Copied by Rodriguez, March 10,1954; Cross Referenced by CUSIMANO 9-23-55 Recorded in Book 43553 Page 330, O.R., Jan 8, 1954; #3312 Grantor: John Barnes and Rose Ethel Barnes, h/w Grantee: <u>State of California</u> Nature of Conveyance: Grant Deed M.M. 190 Date of Conveyance: Nov. 16, 1953 Granted for: (Purposes not stated) Description: Lot I3 of Tract No. 8132, as shown on map recorded in Book 100, pages 15 and 16, of Maps, in the office of the County Recorder of said County. Accepted by State of California, Dec. 2, 1953 VII-LA-4-Gndl (807) Sta. 5 Copied by Rodriguez, Mar.10,1954; Cross Referenced by CUSIMANO 9-23-55 Recorded in Book 43553 Page 334, O.R., Jan 8, 1954; #3313 Grantor: Robert Joseph Hobubek and Charlotte Holoubek, h/w Grantee: <u>State of California</u> Nature of Conveyance: Grant Deed M.M. 194 Date of Conveyance: Oct. 22, 1953 Granted for: (Purposes not stated) Description: Lot 53 of Tract No. 12489, as per map recorded in Book 369, pages 7 to 10 inclusive, of Maps, in the office of the County Recorder of said County. Accepted by State of Calfornia, Nov. 10, 1953 VII-LA-2-LA-1 (1885) N.Side Philiprimm St. Bet. Wilbur Ave. & Yolanda St. Copied by Rodriguez, March 10,1954; Cross Referenced by CUSIMANO 9-23-55

E-133

Recorded in Book 43553 Page 346, O.R., Jan 8, 1954; #3314 Grantor: Tyrell Persall, Jr. and Nettie Persall, h/w <u>State of California</u> Grantee: Nature of Conveyance: Grant Deed M.M. 194 Date of Conveyance: Oct. 23, 1953 (Purposes not stated) Lot 46 of Tract No. 12489, as per map recorded in Book 369, pages 7 to 10 inclusive, of Maps, in the office of the County Recorder of said County. Granted for: Description: Accepted by State of California, Nov. 5, 1953 VII-LA-2-LA-1 (1872) N.side Philiprimm St. Bet. Wilbur Ave. & Yolanda Ave. Copied by Rodriguez, Mar. 10, 1954; Cross Referenced by CUSIMANO 9-23-55 Recorded in Book 43553 Page 350, O.R., Jan 8, 1954; #3315 Grantor: David Robinson and Celia K. Robinson, h/w Grantee: <u>State of California</u> Nature of Conveyance: Grant Deed M.M. 194 ance: Oct. 24, 1953 (Purposes not stated) Date of Conveyance: Granted for: Lot 45 of Tract No.12489, as per map recorded in Book Description: 369, pages 7 to 10 inclusive, of Maps, in the office of the County Recorder of said County. Accepted by State of California, Nov. 10, 1953 VII-LA-2-LA-1 (1869) N.side Philiprimm St. Bet. Wilbur Ave. and Yolanda Ave. Copied by Rodriguez, March 10,1954; Cross Referenced by CUSIMANO 9-23-55 Recorded in Book 43553 Page 379, O.R., Jan 8, 1954; #3328 Grantor: Lurabelle Stocking, also known as Mrs. A. M. Stocking, a widow State of California Grantee: Nature of Conveyance: Grant Deed M.M. 192 of Conveyance: Oct. 28, 1953 Date (Purposes not stated) Lot 206 of Tract No. 5135, as per map recorded in Book 54, pages 29 and 30 of Maps, in the office of the County Recorder of said County. Granted for: Description: Accepted by State of Ealifornia, Nov. 16, 1953 VII-LA-167-C (2525) Copied by Rodriguez, Mar.10,1954; Cross Referenced by CUSIMANO 9-23-55 Recorded in Book 43553 Page 384, O.R., Jan 8, 1953; #3329 Grantor: Robert H. Born and Martha Born, h/w Grantee: <u>State of California</u> Nature of Conveyance: Grant Deed M.M. 171 Date of Conveyance: Nov. 19, 1953 Granted for: (Purposes not stated (Purposes not stated) Lot 28 in Block B of Walter's Moneta Ave. and Figueroa St. Tract as shown on map recorded in Book 7, Page 156 Description: of Maps, in the office of the County Recorder of said County. Accepted by State of California, Dec. 7, 1953 VII-LA-165-LA3 (3628) N.S. 52nd Pl. E. of Figueroa Copied by Rodriguez, March 10, 1954; Cross Referenced by EHNES 6-13-55

Recorded in Book 43553 Page 387, O.R., Jan. 8, 1953; #3330 Grantor: Taul Watanabe, a married man as his separate Property Grantee: <u>State of California</u> Nature of Conveyance: Grant Deed C.S.B-1106

Date of Conveyance: Oct. 28, 1953 Granted for: (Purposes not stated (Purposes not stated) Description:

The portion of Lot 15 of Meadow Park Tract, as per map recorded in Book 15, page 60, Of Miscellaneous Records, in the office of the County Recorder of said

Records, in the office of the county mecorder of said County, described as follows: Beginning at a point in the easterly line of said Lot 15, distant Southerly thereon 336 feet from the northeasterly corner thereof; thence Westerly, parallel with the northerly line of said lot, 142 feet; thence Southerly, parallel with the easterly line of said lot to the northeasterly line of the 100-foot strip of land described in deed to the State of California, recorded in Book 12713, page 248, in said Becorder's office; thence Southeaster Book 12713, page 248, in said Recorder's office; thence Southeasterly along said northeasterly line to the easterly line of said lot; thence Northerly along said easterly line to the point of beginning. Accepted by State of California, Nov. 16, 1953 VII-LA-164-Tor (168) NW\*ly corner Hawthorne Ave. & Pacific Const Highway

Copied by Rodrigue z, Mar. 10, 1954; Cross Referenced by Garcia 8-24-54

Recorded in Book 43553 Page 391, O.R., Jan 8, 1954; #3331- -Grantor: Standard Oil Company of California State of California-Grantee:

Nature of Conveyance: Quitclaim Deed Date of Conveyance: Oct. 30, 1953 Granted for: <u>Public Highway Purposes</u>

Description:

That portion of Lot 15 of Meadow Park Tract, as per map recorded in Book 15, page 60, of Miscellaneous Records, in the office of the County Recorder of said County, described as follows: Beginning at a point in the easterly line of said Lot

C.S. B-1106

15, distant Southerly thereon 336 feet from the northeasterly line of said Lot thereof; thence Westerly, parallel with the northerly line of said lot, 142 feet; thence Southerly, parallel with the easterly line of said lot to the northeasterly line of the 100-foot strip of land described in deed to the State of California, recorded in Book 12713, page 248, in said Recorder's office; thence Southeasterly along said northeasterly line to the easterly line of said lot. along said northeasterly line to the easterly line of said lot;

thence Northerly along said eastedy line to the point of beginning. It is understood that the present intention of the State of California is to construct and maintain a public highway on the lands hereinabove described. Accepted by State of California, Nov. 16, 1953

VII-LA-164-Tor (168-A) Copied by Rodriguez, Mar. 10, 1954; Cross Referenced by Garcia 8-24-54

Recorded in Book 43553 Page 405, 0 R., Jan 8, 19 Grantor: James H. Rolls and June E. Rolls, h/w Grantee: <u>State of California</u> Nature of Conveyance: Grant Deed Jan 8, 1954; #3332 M.M. 190 Date of Conveyance: Nov. 24, 1953 (Purposes not stated) Lot 53 of Tract No. 8132, as shown on map recorded in Book 100, pages 15 and 16 of Maps, in the office of the County Recorder of said County. Granted for: Description: Accepted by State of California, Dec. 11, 1953 VII-LA-4 (Gndl (825) sta. 51 Copied by Rodriguez, Mar. 10, 1954; Cross Referenced by CUSIMANO 9-23-55

188 Recorded in Book 43553 Page 396, O.R., Jan 8, 1954; #3333 Grantor: James E. Wright and Mary D. Wright, h/w Grantee: <u>State of California</u> Nature of Conveyance: Grant Deed M.M. 190 Date of Conveyance: Nov. 4, 1953 (Purposes not stated) Granted for: Lot 21 in Block M of Tract No. 7267, as shown on map recorded in Book 126, Pages 90 to 92 inclusive, of Maps, in the office of the County Recorder of said Description: County. Accepted by State of California, Dec. 1, 1953 VII-LA-4 Gndl (977) Sta. 16+50 Copied by Rodriguez, Mar.10,1954; Cross Referenced by 9-23-55 CUSIMANO Recorded in Book 43553 Page 412, O.R., Jan 8, 1954; #3334 Grantor: Emanuel Norman Skolnik and Ann Skolnik, h/w State of California Grantee: Nature of Conveyance: Grant Deed (MM. 194) Date of Conveyance: Oct. 24, 1953 Granted for: (Purposes not stated) Description: Lot 56 of Tract No. 12489, as per map recorded in Book 369, pages 7 to 10 inclusive, of Maps, in the office of the County Recorder of said County. Accepted by State of California, Nov.10, 1953 VII-LA-2-LA-1 (1892) N.side Philiprimm St. Bet. Wilbur Ave. & Yolanda St. Conied by Rodriguez Mar 10 1954: Cross Referenced by Copied by Rodriguez, Mar.10,1954; Cross Referenced by IWAMOTO 9-22-55 Recorded in Book 43553 Page 418, O.R., Jan 8, 1954; #3335 Grantor: Richard Bramblett Snowden and Ruth B. Snowden, h/w Grantor: Richard Bramblett Snowden and Ruth B. Snowden, h/w Grantee: <u>State of California</u> Nature of Conveyance: Grant Deed (MM.194) Date of Conveyance: Oct. 22, 1953 Granted for: (Purposes not stated) Description: Lot 62 of Tract No. 12489, as per map recorded in Book 369, pages 7 to 10 inclusive, of Maps, in the office of the County Recorder of said County. Accepted by State of California, Nov. 16, 1953 VII-LA-2-LA-1 (1904) N.W. Corner Yolanda Ave. & Philiprimm St. Conjed by Bodriguez Mar.10, 1954: Cross Beferenced by Copied by Rodriguez, Mar. 10, 1954; Cross Referenced by IWAMOTO 9-22-55 Recorded in Book 43553 Page 425, O.R., Jan 8, 1954; #3336 Grantor: Francis J. Underwood and Doris D. Underwood, h/w Grantee: <u>State of California</u> Nature of Conveyance: Grant Deed (MM 194) Date of Conveyance: Oct. 22, 1953 (Purposes not stated) Lot 55 of Tract No. 12489, as per map recorded in Book 369, pages 7 to 10 inclusive, of Maps, in the office of the County Recorder of said County. Granted for: Description: Accepted by State of California, Nov. 5, 1953 VII-LA-2-LA-1 (1889) N. side Philiprimm St. Bet. Yolanda Ave. & Wilbur Ave. Copied by Rodriguez, Mar.10,1954; Cross Referenced by IWAMOTO 9-22-55

Recorded in Book 43574 Page 190, O.R. Jan 12, 1954; #3255 Grantor: Walter H. Loupe' and Harriett H. Loupe', h/w Grantee: <u>State of California</u> Nature of Conveyance: Grant Deed (CS.B-613-4)Date of Conveyance: Oct. 12, 1953 Granted for: <u>Public Highway</u> Description: That portion of the northeast quarter of the northeast quarter of Section 18, T. 4 S., R. 11 W., in the Description: Description of Section 18, T. 4 S., R. 11 W., in the quarter of Section 18, T. 4 S., R. 11 W., in the Rancho Los Coyotes, in said County, described as follows: Beginning at a point in the north line of said Section 18, distant thereon S. 89° 22' 58" W., 1210.14 feet from the northeast corner of said section; thence S. 0° 20' 22" E., 30.00 feet to the True Point of Beginning; thence S. 0° 20' 22" E., 12.85 feet; thence S. 87° 54' 58" W., 54.96 feet to a line parallel with and distant S. 89° 22' 58" W., 54.93 feet from the course above described as "S. 0° 20' 22" E., 12.85 feet"; thence along said parallel line, N. 0° 20' 22" W., 14.26 feet to the south line of the north 30 feet of said section; thence along said south line, N. 89° 22' 58" E., 54.93 feet to the True Point of Beginning. to the True Point of Beginning. It is understood that State Road VII-LA-178-A (Carson Street) abutting the above described land is to be divided by the construction of a central dividing strip with openings therein to be designated by public authority. Conditions not copied. The grantor further understands that the present intention of the grantee is to construct and maintain a public highway on the lands hereby conveyed in fee. Accepted by State of California, December 14, 1953 VII-ĪA-178-A (112) Copied by Willett, Mar. 10, 1954; Cross Referenced by IWAMOTO 8-16-55. Recorded in Book 43574 Page 194, O.R., Jan. 12, 1954; #3256 Grantor: Central Manufacturing District, Inc., a corp. Grantee: <u>State of California</u> Nature of Conveyance: Grant Deed M.M. 162 Date of Conveyance: October 21, 1953 Granted for: (Purpose not stated) That portion of the Rancho San Antonio, in said County, described as follows: Beginning at a point in the northeasterly line of Gage Avenue (formerly Description: In the northeasterly line of Gage Avenue (formerly Baker Avenue) as described in deed recorded in Book 5578 page 314, of Official Records, in the office of the County Recorder of said County, where the same intersects the westerly line of a 100-foot right of way deeded to the Los Angeles Gas and Electric Corporation by the Laguna Land and Water Company, as recorded in Book 3813, page 21, of said Official Records; thence Northerly along said westerly line to the southeast corner of the pargel of land described in the deed to the Central Manufacturing District Inc. recorded in Book 4693 southeast corner of the pargel of land described in the deed to the Central Manufacturing District, Inc., recorded in Book 4693, page 185, of said Official Records; thence West along the south line of said land to a point in the easterly line of a 500-foot river channel deeded to said County by the Laguna Land and Water Company and recorded in Book 6893, page 122 of Deeds, in said office; thence Southeasterly along the easterly line of the aforementioned river channel to the end of a curve, said curve having a radius of 6427.22 feet; thence tangent to said curve, S. 6° 45' 30" W., to the northerly line of the aforementioned Gage Avenue; thence S. 82° 27' 20" E., 50 feet to the point of beginning. beginning.

1

EXCEPT that portion thereof lying Northerly of the southerly line of the 50-foot strip of land conveyed to the Southern California Edison Company, a corporation, by deed recorded in Book 7240, page 192, of said Official Records.

ALSO EXCEPT therefrom that portion thereof included within the lines of the land conveyed to said County, by deed recorded December 6, 1938 in Book 16246, page 101, of said Official Records. SUBJECT to easements, restrictions and reservations of record. CONDITIONS NOT COPIED. Accepted by State of California, November 16, 1953 VII-LA-167-B (1981) N. of Gage Copied by Willett, Mar. 10, 1954; Cross Referenced by CUSIMANO 9-23-55 Recorded in Book 43574 Page 217, O.R., Jan. 12, 1954; Grantor: John W. Ferrell and Johnnie M. Ferrell, h/w Grantee: <u>State of California</u> Nature of Conveyance: Grant Deed #3258 M. M. 172 Date of Conveyance: October 14, 1953 Granted for: (Purpose not stated) Lot 197 of Winton & McLeod's Figueroa Street Tract No. 5 as shown on map recorded in Book 9, Page 68, Maps, in the office of the County Recorder of said Description: of County. Accepted by State of California, November 16, 1953 VII-LA-165-LA-3 (4280) N.S. 67th Street E. of Figueroa Street Copied by Willett, Mar. 10, 1954; Cross Referenced by Ehnes 6-13-55 Recorded in Book 43574 Page 219, O.R., Jan. 12, 1954; #3260 J. L. Grimaud, a widower State of California Grantor: Grantee: Nature of Conveyance: Grant Deed M.M. 172. Date of Conveyance: October 22, 1953 Granted for: (Purpose not stated) Lot 88 of Winton & McLeod's Figueroa Street Tract No. 5, as shown on map recorded in Book 9, page 68, of Maps, in the office of the County Recorder of Description: said County Accepted by State of California, November 16, 1953 VII-LA-165-LA-3 (4251) N.S. 66th Street E. of Figueroa Street Copied by Willett, Mar. 11, 1954; Cross Referenced by Ebnes 6-13-55 Recorded in Book 43574 Page 226, O.R., Jan. 12, 1954; #3261 Grantor: Henry Woods and Mary Woods, also known as Mary Chism, h/w Grantee: <u>State of California</u> Nature of Conveyance: Grant Deed M.M. 172 Date of Conveyance: October 29, 1953 Granted for: (Purpose not stated) (Purpose not stated) Lot 62 of Winton & McLeod's Figueroa Street Tract No. 5, as shown on map recorded in Book 9, page 68, Description: of Maps, in the office of the County Recorder of said County. Accepted by State of California, November 16, 1953 VII-LA-165--LA-3 (4247) S.S. 65th Street E. of Figueroa St. Copied by Willett, Mar. 11, 1954; Cross Referenced by *Ehnes* 6-13-55

Recorded in Book 43574 Page 228, O.R., Jan. 12, 1954; #3262 Grantor: Ada C. Turner, a widow Grantee: <u>State of California</u> Nature of Conveyance: Grant Deed M.M. 171 Date of Conveyance: December 3, Granted for: (Purpose not stated) 1953 Description: Lot 19 in Block D of The McCarthy Company's Moneta Avenue and Figueroa St., Tract No. 2, as shown on map recorded in Book 7, page 137 of Maps, in the office of the County Recorder of said County. Accepted by State of California, December 14, 1953 VII-LA-165-LA-3 (3697) N.S. 56th St., E. of Figueroa Copied by Willett, Mar. 11, 1954; Cross Referenced by Ehnes 6-13-55 Recorded in Book 43574 Page 232, O.R., Jan. 12, 1954; #3264 Grantor: Ada J. Eade, a widow Grantee: <u>State of California</u> Nature of Conveyance: Grant Deed 1953 M.M. 171 Date of Conveyance: November 18, (Purpose not stated) Granted for: Description: Lot 15 in Block C of the McCarthy Company's Main St. Moneta Avenue and Figueroa St. Tract, as shown on map recorded in Book 7, page 8 of Maps, in the office of the County Recorder of said County. Accepted by State of California, December 7, 1953 VII-LA-165-LA-3 (3644) N.S. 53rd St. E. of Figueroa Copied by Willett, Mar. 11, 1954; Cross Referenced by Ehnes 6-13-55 Recorded in Book 43574 Page 234, O.R., Jan. 12, 1954; #3265 Grantor: Kate I. Smith, a single woman, and Howard P. Smith, a married man, who acquired title as Howard P. Smith, a single man, sister and brother, as joint tenants Grantee: <u>State of California</u> Nature of Conveyance: Grant Deed Date of Conveyance: Newsmaps 20, 1952 Date of Conveyance: November 20, 1953 M.M. 171 Granted for: (Purpose not stated) Lot 18 in Block B of Walter's Moneta Ave. and Description: Figueroa St. Tract, as shown on map recorded in Book 7, Page 156 of Maps, in the office of the County Recorder of said County. Accepted by State of California, December 2, 1953 VII-LA-165-LA-3 (3623) N.S. 52nd Pl., E. of Figueroa St. Copied by Willett, Mar. 11, 1954; Cross Referenced by Ehnes 6-13-55 Recorded in Book 43574 Page 236, O.R., Jan. 12, 1954; #3266 Grantor: Margaret Garcia Guisiano, an unmarried woman, who acquired title as a married woman Grantee: <u>State of California</u> Nature of Conveyance: Grant Deed M. M. 171 Date of Conveyance: November 16, 1953 (Purpose not stated) Lot 84 of Ware Moneta Avenue and Figueroa Street Granted for: Description: Tract, as shown on map recorded in Book 13, Page 135 of Maps, in the office of the County Recorder of said County. Accepted by State of California, December 2, 1953 VII-LA-165-LA-3 (3559) N.S. 50th St., E. of Figueroa St. Copied by Willett, Mar. 11, 1954; Cross Referenced by Ehnes 6-13-55 E-133

E-133

Recorded in Book 43574 Page 238, O.R., Jan. 12, 1954; #3267 Grantor: Louis L. Brown and Katchrine Brown, h/w Grantee: <u>State of California</u> *M.M. 171* Nature of Conveyance: Grant Deed Nature of Conveyance: Grant Deed Date of Conveyance: October 9, 1953 Granted for: (Purpose not stated) Description: Lot 22 of Lennox Figueroa Street Tract, as shown on map recorded in Book 7, Page 88 of Maps, in the office of the County Recorder of said County. Accepted by State of California, October 22, 1953 VII-LA-165-LA-3 (3520) N.S. of 48th St. E. of Figueroa Street Copied by Willett, Mar. 11, 1954; Cross Referenced by Ehnes 6-13-55 Recorded in Book 43574 Page 240, O.R., Jan. 12, 1954; #3268 Grantor: Jack N. Gee and Elsie Fong Gee, h/w State of California Grantee: Nature of Conveyance: Grant Deed M.M. 171 Date of Conveyance: November 4, 1953 Granted for: (Purpose not stated) Description: <u>PARCEL 1</u>: Lot 170 o Granted for: (Purpose not stated) Description: <u>PARCEL 1</u>: Lot 170 of Walnut Park as shown on map recorded in Book 8, page 80 of Maps, in the office of the County Recorder of said County. <u>PARCEL 2</u>: An easement for community driveway purposes over the west 5 feet of the south 100 feet of Lot 171 of said Walnut Park, as granted by deed recorded June 12, 1920 in Book 7194, page 252, of Deeds, in said office. Accepted by State of California, November 16, 1953 VII-LA-165-LA-3 (3443) N.S. of 46th St., E. of Figueroa Copied by Willett, Mar. 11, 1954; Cross Referenced by <u>Ehnes</u> 6-13-55 Recorded in Book 43574 Page 204, O.R., Jan. 12, 1954; #3269 Grantor: Tetsuo Hasegawa and Keiko Hasegawa, h/w <u>State of California</u> Grantee: Nature of Conveyance: Grant Deed (FM. 12400-1) Date of Conveyance: October 21, 1953 Date of Conveyance: October 21, 1953 Granted for: <u>Public Highway Purposes</u> Description: PARCEL 1: The easterly 59 feet of the southerly 60 feet of the northerly 320 feet of Lot 36 of Tract No. 3218, as per map recorded in Book 33, pages 48 and 49, of Maps, in the office of the County Recorder of said County, CONDITIONS NOT COPIED. <u>PARCEL 2:</u> An easement for public highway <u>slopes</u> and <u>drainage</u> structures upon, over and across that portion of said Lot 36, described as follows: A strip of land 5 feet wide, the easterly line of which is coincident with the westerly line of Parcel 1 above. and which extends Northerly from the westerly prolongation above, and which extends Northerly from the westerly prolongation of the southerly line of said Parcel 1 to the westerly prolongation of the northerly line of said Parcel 1. The grentor understands that the present intention of the grantee is to construct and maintain a public highway on the land hereinabove described. CONDITIONS NOT COPIED. Accepted by State of California, December 1, 1953 VII-LA-164-A (210) W/Side Hawthorne Ave. Sta. 161+80 to Sta. 162+40 (Approx.) Copied by Willett, Mar. 11, 1954; Cross Referenced by IWAMOTO 7-27-55

Recorded in Book 43574 Page 207, O.R., Jan. 12, 1954; #3270 Grantor: Edward Hill Thomas, a single man, and Rosemary Warren Thomas, a married woman, as her separate property Grantee: <u>State of California</u> Nature of Conveyance: Grant Deed Date of Conveyance: October 19, M.M. 178 1953 Granted for: (Purpose not stated) Lot 36 of Tract No. 10006, as per map recorded in Book 143, pages 91 and 92 of Maps, records of said County. Conditions not copied. Description: County. Conditions not copied. Accepted by State of California, November 16, 1953 VII-LA-158-LA-1 (1160) 279+35 to 279+75 Copied by Willett, Mar. 11, 1954; Cross Referenced by CUSIMANO 9-23-55 Recorded in Book 43574 Page 210, O.R., Jan. 12, 1954; #3271 Anna H. Higman, a widow Grantor: <u>State of Califórnia</u> Grantee: Nature of Conveyance: Quitclaim Deed F.M. 12412 Date of Conveyance: December 17, 1952 Granted for: Public Highway Purposes All right, title and interest in and to all that Description: certain real property in the County of Los Angeles, State of California, described as: That portion of Lot 1 in Block 5 of Rosemead, Sheet 2, as per map recorded in Book 21 at pages 114 and 115 of Maps of said County, described as follows: of said County, described as follows: Beginning at the intersection of the northerly line of said lot with the easterly line of the westerly 22.00 feet of said lot; thence along said northerly line, N. 87° 31' 01" E., 213.99 feet to the intersection of said northerly line with the northerly prolongation of the most westerly line of Tract No. 8213, as per map recorded in Book 97, at pages 28 and 29 of Maps of said County; thence Southerly along said prolongation to a line parallel with and distant 17.00 feet Southerly, measured at right angles, from said northerly line; thence Westerly along said parallel line to said easterly line of the westerly 22.00 feet; thence Northerly along said easterly line to the point of beginning. It is understood that the present intention of the State of It is understood that the present intention of the State of California is to construct and maintain a public highway on the lands hereinabove described. Accepted by the State of California, November 10, 1953 VII-LA-77-A (134-C) S.E. cor. Valley & Walnut Grove Copied by Willett, Mar. 11, 1954; Cross Referenced byCUSIMANO 9-27-55 Recorded in Book 43574 Page 212, O.R., Jan. 12, 195 Grantor: Reliable Lumber, Inc., a California corp. Grantee: <u>State of California</u> Jan. 12, 1954; #3272 Nature of Conveyance: Grant Deed F.M. 12412 Date of Conveyance: Grant Deed Date of Conveyance: December 17, 1952 Granted for: <u>Public Highway Purposes</u> Description: That portion of Lot 1 in Block 5 of Rosemead, Sheet 2, as per map recorded in Book 21 at pages 114 and 115 of Maps of said County, described as follows: Beginning at the intersection of the northerly line of said lot with the easterly line of the westerly of said lot with the easterly line of the westerly 22.00 feet of said lot; thence along said northerly line, N. 87°31' 01" E., 213.99 feet to the intersection of said northerly line with the northerly prolongation of the most westerly line of Tract No. 8213, as per map recorded in Book 97, at pages 28 and 29

of Maps of said County; thence Southerly along said prolongation to a line parallel with and distant 17.00 feet Southerly, measured at right angles, from said northerly line; thence Westerly along said parallel line to said easterly line of the westerly 22.00 feet; thence Northerly along said easterly line to the point of beginning. The grantor further understands that the present intention of the grantee is to construct and maintain a public highway on the lands hereby conveyed in fee. Accepted by State of California, November 10, 1953 VII-LA-77-A (134) Copied by Willett, Mar. 11, 1954; Cross Referenced by CUSIMANO 9-27-55 Recorded in Book 43574 Page 215, O.R., Jan. 12, 1954; #3273 Grantor: Church of The Nazarene of El Monte, a corp. Grantee: <u>State of California</u> Nature of Conveyance: Grant Deed (MM.155) Date of Conveyance: Grant beed (MM 155) Date of Conveyance: October 30, 1953 Granted for: <u>Public Highway Purposes</u> Description: That portion of Lot 2 of Tract No. 10776, as shown on map recorded in Book 185, Pages 47 and 48 of Maps, in the office of the County Recorder of said County, lying Westerly of the west line of the easterly 140.00 feet of said lot. EXCEPTING THEREFROM the southerly 50.00 feet thereof. The grantor further understands that the present intention of the grantee is to construct and maintain a public highway on the lands hereby conveyed in fee. Accepted by the State of California, December 11, 1953 VII-LA-26-EMte (1471) At Utah Copied by Willett, Mar. 11, 1954; Cross Referenced by WAMOTO 8-3-55 . Recorded in Book 43574 Page 221, O.R., Jan. 12, 1954; #3274 Grantor: Merle Regan Wildern, a married woman, who acquired title as Merle O. Regan, a widow Grantee: <u>State of California</u> (FM.11786-1) Nature of Conveyance: Grant Deed Date of Conveyance: October 29, 1953 (Purpose not stated) Lot 6 of Tract No. 11465 as shown on map recorded in Book 285, pages 36 and 37 of Maps, in the office of the County Recorder of said County. CONDITIONS NOT COPIED. Granted for: Description: Accepted by State of California, December 2, 1953 VII--LA-26-B-(728) On Puente Copied by Willett, Mar. 11, 1954; Cross Referenced by WAMOTO 8-12-55. Recorded in Book 43574 Page 223, O.R., Jan. 12, 1954; Grantor: Carl C. Clampitt and Mildred Clampitt, h/w #3275 State of California Grantee: Nature of Conveyance: Easement Nature of Conveyance: Easement Date of Conveyance: October 19, 1953 Granted for: <u>Public Highway Drainage Structure</u> Description: That portion of Lot 2 of Block "J" of Crescenta Canada, as per map recorded in Book 5, pages 574 and 575 of Miscellaneous Records of said County, described as follows: Beginning at a point in the southerly line of Foothill Boulevard, 100 feet wide, distant Southeasterly along said southerly line, 582.8 feet from the

easterly line of Dunsmore Avenue, 66 feet wide; thence Southeasterly along said southerly line, 60.72 feet; thence at right angles, Southwesterly a distance of 10.00 feet to a line parallel with and Southwesterly a distance of 10.00 feet to a line parallel with and distant 10.00 feet Southwesterly, measured at right angles from said southerly line; thence Northwesterly along said parallel line to the westerly line of the land described in deed to Carl C. Clampitt, et jux, recorded in Bopk 29411, page 74 of Official Records of said County; thence Northerly along said westerly line to the point of beginning CONDITIONS NOT COPIED Accepted by State of California, October 27, 1953 VII-LA-9-A (618) Sly. of Sta. 587+90 to Sta. 588+50 Copied by Willett, Mar. 11, 1954; Cross Referenced by Recorded in Book 43574 Page 230, 0.R., Jan. 12, 1954; #3276 Grantor: Milo Alanson Peck Jr. and Irene Anna Peck, h/w <u>State of California</u> Grantee: Grantee: <u>State of California</u> Nature of Conveyance: Grant Deed Date of Conveyance: October 27, Granted for: (Purpose not stated) MM. 194 1953 Description: Lot 80 of Tract No. 12489, as per map recorded in Book 369, pages 7 to 10 inclusive, of Maps, in the office of the County Recorder of said County. Accepted by State of California, November 10, 1953 VII-LA-2-LA-1 (1870) S. side Martha St. Bet.Wilbur Ave. & Yolanda Ave. Conjed by Willett Mar 11 1954. Cross Personal burgers Copied by Willett, Mar. 11, 1954; Cross Referenced by Cusimano 9-27-55 Recorded in Book 43574 Page 242, O.R., Jan. 12, 1954; #3277 Grantor: Margaret L. Davies, a married woman, as my separate property State of California Grantee: (MM.195) Nature of Conveyance: Grant Deed Date of Conveyance: October 29, 1953 Granted for: (Purpose not stated) Description: Lots 1326 and 1327 of Tract No. 6170, as per map recorded in Book 70, pages 50 to 53, of Maps, in office of the County Recorder of said County. Accepted by State of California, November 24, 1953 VII-LA-2-LA-1 (1672) N.E. cor. Shoup Ave. & Del Valle St. of Maps, in the Copied by Willett, Mar. 11, 1954; Cross Referenced by IWAMOTO 8-17-55 Recorded in Book 43574 Page 244, O.R. Jan. 12, 1954; Grantor: George E. Nichols and Becca P. Nichols, h/w Grantee: State of California #3278 (MM.195) Nature of Conveyance: Grant Deed October 31, 1953 Date of Conveyance: (Purpose not stated) Granted for: The southwesterly 60 feet of the northeasterly 120 feet of Lot 56, of Tract No. 7222, as per map recorded in Book 85, pages 72 to 74 inclusinve, of Maps, in the office of the County Recorder of said County. Description: Accepted by State of California, November 24, 1953 VII-LA-2-LA-1 (1562) Copied by Willett, Mar. 11, 1954; Cross Referenced by IWAMOTO 8-17-55

196 Recorded in Book 43574 Page 246, O.R., Jan. 12, 1954; #3279 Grantor: Oscar O. Marshburn and Rose Olive Marshburn, h/w Grantee: <u>State of California</u> Nature of Conveyance: Grant Deed F.M. 10273 Date of Conveyance: November 25, 1953 Granted for: <u>Public Highway Purposes</u> Description: The northeasterly 20.00 feet of Lot 21 of Tract No. 3359 as per map recorded in Book 38, Pages 17 to 19, of Maps, in the office of the County Recorder of said County. EXCEPTING that portion thereof included within the easterly 97.50 feet of said Lot 21, measured along the northeasterly line of said lot. The grantor understands that the present intention of the grantee is to construct and maintain a public highway on the land herein conveyed in fee. CONDITIONS NOT COPIED. Accepted by State of California, December 14, 1953 VII-LA-2-D (864) Sta. 710+60 to 714+15 Rt. Copied by Willett, Mar. 11, 1954; Cross Referenced by CUSIMANO 9-27-55 Recorded in Book 43614 Page 370, O.R., January 18,1954; #2697 Theodore Hall and Cecile Hall, h/w Grantor: State of California Grantee: Grantee: Deate of Nature of Conveyance: Grant Deed Date of Conveyance: December 4,1953 Granted for: (Purpose not stated) MM. 192 Those portions of Lots 1 and 2 of Tract No. 5714, as shown on map recorded in Book 63, Pages 45 and 46, Description: of Maps, in the office of the County Recorder of said County, lying Southerly of a straight line extending from a point in the west line of said Lot 2, distant Northerly thereon 42.58 feet from the southwest corner of said Lot 2, to a point in the easterly line of said Lot 1, distant Northerly thereon 42.58 feet from the southeast corner of said Lot 2. Said property is also shown on Licensed Surveyor's Map filed in Book 24, page 11, of Record of Surveys, in said Recorders office. Accepted by State of California, December 21,1953 VII\_LA\_167\_C\_(2558) Copied by Esney, Mar. 12, 1954; Cross referenced by CUSIMANO 9-27-55 Recorded in Book 43614 Page 372, O.R., January 18,1954; #2698 Grantor: John Arthur King and Stasia Veronica King, h/w State of California Grantee: Nature of Conveyance: Grant Deed Date of Conveyance: November 19,1953 MM. 163 ( Purpose not stated) That portion of Lot 12 of the I. Heyman Tract, as per map recorded in Book 7, page 249 of Deeds, in the Granted for: Description: office of the County Recorder of said County, described as follows: Beginning at a point on a line 30 feet southerly of and parallel with the southerly line of Priory Street, as said street is shown on the map of Tract No.9964, as per map recorded in Book 139, page 69 of Maps, in the office of the County Recorder of said County, distant N.82°49°06" W., along said line 1074.27 feet from the center line of Eastern Avenue 100 feet wide decented in docd to coid County Avenue, 100 feet wide, described in deed to said County of Los Angeles, recorded in Book 11876, page 243 of Official Records; thence S.7°25'28" W., along a line which, if extended, will inter-sect the north line of Clara Street (60.00 feet wide), as per deed recorded in Book 4034 at page 215 of Official Records of said County, at a point distant westerly on said north line 1078.60 feet from the center line of Eastern Avenue to a point in said line so extended E-133

distant N.7°25'28" E., 160 feet from said north line of Clara Street thence westerly parallel with said north line, 70 feet; thence N. 7°25'28" E., to the westerly line of said Let 12; thence northerly along said westerly line to said south line of Priory Street; thence easterly along said south line, 58.68 feet, more or less, to the point of beginning. Accepted by State of California, December 8,1953 VII-LA-167-B (1743) Copied by Remey, Mar. 12, 1954; Gross referenced by CUSIMANO 9-27-55 Recorded in Book 43617 Page 421, O.R., January 18,1954; #2699 William A. Cleaves and Lotta E. Cleaves, h/w Grantor: Grantee: <u>State of California</u> Nature of Conveyance: Grant Deed M.M. 172 Date of Conveyance: November 24,1953 Granted for: (Purpose not stated) Lot 22 of Tract No.1429, as shown on map recorded in Description: Description: Lot 22 of Tract NO.1427, as shown on map recorder Book 18, page 156, of Maps, in the office of the County Recorder of said County. Accepted by State of California, December 11,1953 VII-LA-165-LA-3 (4389) N.S.Florence Ave., E.of Figueroa Street Copied by Remey, Mar.12,1954; Cross referenced by Ehnes 6-13-55 Recorded in Book 43617 Page 425, O.R., January 18,1954; #2700 -Helen Barnhart, a married woman who acquired title as Grantor: Helen Katheryn Martin, as her separate property Grantee: State of California Nature of Conveyance: Grant Deed M.M. 172 Date of Conveyance: November 23,1953 (Purpose not stated) Granted for: Description: Lot 15 of Tract No.1429, as shown on map recorded in Book 18, page 156, of Maps, in the office of the County Recorder of said County. Accepted by State of California, December 11,1953 VII-LA-165-LA-3 (4374) S.S.71st St., E. of Figueroa Street Copied by Remey, Mar. 12, 1954; Cross referenced by Ehnes 6-13-55 Recorded in Book 43614 Page 431, O.R., January 18,1954; #2701 Granter: Helen Barnhart, a married woman who acquired title as Helen Katheryn Martin, as her separate property Grantee: <u>State of California</u> Nature of Conveyance: Grant Deed M.M. 172 Date of Conveyance: November 23,1953 (Purpose not stated) Branted for: Lot 18 of Tract No.3467, as shown on map recorded in Book 37, page 93 of Maps, in the office of the County Recorder of said County. Description: Accepted by State of California, December 11,1953 VII\_LA\_165\_LA\_3 (4348) S.S.70th Street E.pf Figueroa St. Copied by Remey, Mar. 12, 1954; Cross referenced by Ehnes 6-13-55

E-133

Recorded in Book 43614 Page 378, O.R., January 18,1954; #2703 Jessie Osborn Hart, a married woman, who acquired title as Jessie E.Osborn, a widow <u>State of California</u> Conveyance: Grant Deed M. M. 171 Grantor: Grantee: Nature of Conveyance: Date of Conveyance: November 19,1953 (Purpose not stated) Granted for: Lot 20 in Block B of Walter's Moneta Ave.and Figueroa St. Tract as shown on map recorded in Book 7, page 156 of Maps, in the office of the County Recorder of said Description: County. Accepted by State of California, December 11,1953 VII\_LA\_165-LA\_3 (3624) N.S.52nd Pl. E.of Figueroa Copied by Remey, Mar. 12, 1954; Cross referenced by Ehnes 6-13-55 Recorded in Book 43617 Page 427, O.R., January 18,1954; #2704 Areatha Williams, an unmarried woman Grantor: State of California Grantee: Nature of Conveyance: Grant Deed M. M. 171 Date of Conveyance: November 5,1953 (Purpose not stated) Lot 64 of Ware Moneta Avenue and Figueroa Street Tract, as shown on map recorded in Book 13, Page 135, of Maps, in the office of the County Recorder of said County. Granted for: Description: Accepted by State of California, November 24,1953 VIIGLA-165-LA-3 (3554) S.S.49th St., E.of Figueroa St. Copied by Remey, Mar. 12,1954; Cross referenced by Ehnes 6-13-55 Recorded in Book 43617 Page 431, O.R., January 18,1954; #2705 Grantor: Francis J.Snyder and Laura E.Snyder, who acquired title as Laura Snyder, h/w State of California Grantee: Nature of Conveyance: Grant Deed MM. 182 Date of Conveyance: November 19,1953 Granted for: (Purpose not stated) Description: All that real property partly within and partly without the City of Los Angeles, County of Los Angeles, State of California, described as: Lots 8 and 9 in Block 4 of Athens, as shown on map recorded in Book 8, page 146, of Maps, in the office of the County Recorder of CONDITIONS NOT COPIED said County. CONDITIONS NOT COPIED Accepted by State of California, December 21,1953 VII\_LA\_165\_LA\_2 (5596) Sta.887 - 889 Copied by Remey, Mar. 12, 1954; Cross referenced by CUSIMANO 9-27-55 Recorded in Book 43614 Page 385, O.R., January 18,1954; #2707 Gust Bjorklund, a widower Grantor: State of California Grantee: Nature of Conveyance: Grant Deed M. M. 132 Date of Conveyance: November 6,1953 Granted for: (Purpose not stated) PARCEL 1: Description: That portion of the Town of Minneapolis, known as the Lindley Tract, as per map showing vacation of various streets recorded in Book 53, page 55 of Miscellaneous Records, of said County, described as follows: Beginning at a point in the southwesterly line of Parcel "C" as described in the deed from Los Angeles Trust & Savings Bank to Justin W. Dickinson, recorded in Book 1116, page 196,

Official Records of said County, distant S. 43°29'55" E., 405.85 feet from the intersection of said southwesterly line of Parcel "C"with the southeasterly line of Parcel "E" as described in said deed; thence S. 46°30'05" W., 164.94 feet; thence S.43°29'55" E., 40 feet; thence N.46°30'05" E., 164.94 feet to the southwesterly line of said Parcel "C"; thence N. 43°29'55" W., 40 feet to the point of beginning PARCEL 2: That portion of said Town of Minneapolis, described as follows: Beginning at a point in the southwesterly line of said Pargel "C" distant S.43°29'55" E., 445.85 feet from the intersection of said southwesterly line of Parcel "C" with said southeasterly line of Parcel "E"; thence S. 46°30'05" W., 164.94 feet; thence S. 43°29'55" E., 40 feet; thence N.46°30'05" E., 164.94 feet to the southwesterly line of said Parcel "C"; thence N.43°29'55" W., 40 feet to the point of beginning. The above described Parcels 1 and 2 are 40 feet to the point of beginning. The above described Parcels 1 and 2 are shown as Parcels 64 and 65 respectively, on the Licensed Surveyor's Map filed in Book 12, Page 8 of Record of Surveys of said County. Accepted by State of California, December 1,1953 VII\_LA\_162\_LA\_ (26) Atwater Ave. E. of Fletcher Dr. Copied by Remey, Mar. 12, 1954; Cross referenced by Ehnes 4-28-55 Recorded in Book 43617 Page 442, O.R., Jan. 18, 1954; #2708 Grantor: Robert Barlow and Virginia A. Barlow, h/w Grantee: <u>State of California</u> Nature of Conveyance: Quitclaim Deed MM. 188 Date of Conveyance: November 13, 1953 Granted for: (Purpose not stated) Description: Remise and quitclaim to the State of California all right, title and interest, in and to all that certain real property in the City of Los Angeles, County of Los Angeles, State of California, described as: Lot 4 of Myers and Kulli's Rock View Tract, as per map recorded in Book 9, page 86, of Maps, in the office of the County Recorder of said County. Accepted by the State of California, November 24, 1953 VII-LA-161-LA (925-A) Copied by Willett, Mar. 12, 1954; Cross Referenced by CUSIMANO 9-27-55 Recorded in Book 43617 Page 445, O.R., Jan. 18, 1954; #2709 Grantor: Daniel Rissman and Gean L. Rissman, h/w; and Maurice Rissman and Irene Rissman, h/w \_M.M.\_188\_\_ Grantee: <u>State of California</u> Nature of Conveyance: Grant Deed Date of Conveyance: October 26, 1953 Granted for: (Purpose not stated) (Purpose not stated) Lot 4 of Myers and Kulli's Rock View Tract, as Description: per map recorded in Book 9, page 86 of Maps of said County. Accepted by the State of California, November 24, 1953 VII-LA-161-LA (925) Copied by Willett, Mar. 12, 1954; Cross Referenced by CUSIMANO 9-27-55 E-133

200 Recorded in Book 43618 Page 88, O.R. Jan. 18, 1954; #2710 Grantor: Martin A. Hellier and Elizabeth B. Hellier, h/w Grantee: <u>State of California</u> Grantee: <u>State of California</u> Nature of Conveyance: Grant Deed MM 188 Date of Conveyance: October 15, 1953 Granted for: <u>Public Highway Purposes</u> Description: That portion of Lot 17 of Myers and Kulli's Valley View Tract, as per map recorded in Book 9, page 66 of Maps of said County, lying northerly of a line extending N. 75° 00' 55" W., 52.98 feet from a point in the southeasterly line of said lot distant Southerly thereon 4.54 feet from the most easterly corner thereof, to a point inthe northwesterly line of said Lot distant Southerly thereon 20.99 feet from the most northerly corner thereof. feet from the most northerly corner thereof. The grantor further understands that the present intention of the grantee is to construct and maintain a public highway on the lands hereby conveyed in fee. Accepted by the State of California, December 22, 1953 VII-LA161-LA (893) Copied by Willett, Mar. 15, 1954; Cross Referenced by -CUSIMANO 9-27-55 Recorded in Book 43618 Page 90, O.R. Jan. 18, 1954; #2711 Ellen Violettia Davis, a single woman Grantor: State of California Grantee: Nature of Conveyance: Grant Deed MM. 271 Date of Conveyance: November 17, 1953 Freeway Purposes That portion of Lot 13 of Tract No. 1212, as shown on map recorded in Book 18, pages 126 and 127, of Maps, in the office of the County Recorder of said County, Granted for: Description: described as follows: Beginning at a point in the southerly line of the northerly 186.03 feet of said lot, distant Westerly thereon 835.00 feet from the easterly line of said lot; thence Westerly along said southerly line to the South westerly line of said lot; thence Northwesterly along the south-westerly line of said lot to the most westerly corner of said lot; thence Easterly along the northerly line of said lot; thence Easterly along the northerly line of said lot to a line connecting said Point of Beginning with the Southwesterly corner of Tract No. 18683, as shown on map recorded in Book 459, pages 40 and 41, of said Maps; thence Southerly along said line to said point of beginning. This conveyance is made for the purposes of a freeway and the grantor hereby releases and relinquishes to the grantee any abutter's rights. CONDITIONS NOT COPIED. Accepted by the State of California, December 21, 1953. VII-LA-159-LA (436) S. of Cantara Copied by Willett, Mar. 15, 1954; Cross Referenced by CUSIMANO 10-5-55 Recorded in Book 43618 Page 92, O.R., Jan. 18, 1954; #2712 Grantor: Harry K. Malley, an unmarried man Grantee: <u>State of California</u> Nature of Conveyance: Grant Deed MM. 202 Date of Conveyance: October 30, 1953 (Purpose not stated) The easterly 50.00 feet of Lot 4 in Block A of Tract No. 10770 as shown on map recorded in Book 185, pages 28 and 29 of Maps, in the office of the County Granted for: Description: Recorder of said County. Accepted by State of California, December 8, 1953 VII-LA-26-E (1676) E. of Gilman Copied by Willett, Mar. 15, 1954; Cross Referenced by CUSIMANO 9-27-55

Recorded in Book 43618 Page 94, O.R., Jan. 18, 1954; #2713 Ernest Harral and Charlotte Anna Harral, h/w State of California Grantor: Grantee: Nature of Conveyance: Grant Deed Date of Conveyance: November 12,1953 MM.196 <u>Freeway Purposes</u> Lot 5 of Tract No. 5008, as shown on map recorded in Book 56, page 32, of Maps, in the office of the County Recorder of said County. EXCEPTING therefrom Granted for: Description: that portion thereof described as follows: Beginning at the most northerly corner of said let; thence Southwesterly, along the northwesterly line of said lot, a thence Southwesterly, along the northwesterly line of said lot, a
distance of 140.33 feet; thence Southeasterly, in a direct line
to a point in the southeasterly line of said lot, distant thereon
125.16 feet Southwesterly, from the most easterly corner of said
lot; thence Northeasterly along said southeasterly line, 125.16
feet to said most easterly corner; thence Northwesterly, along the
northeasterly line of said lot to said point of beginning.
This conveyance is made for the purposes of a freeway and the
grantor hereby releases and relinquishes to the grantee any and all
abutter's rights. CONDITIONS NOT COPIED.
Accented by State of California. December 8, 1953 Accepted by State of California, December 8, 1953 VII-LA-26-E (1504) Between Meeker & Peck Copied by Willett, March 15, 1954; Cross Referenced by CUSIMANO 9-27-55 Recorded in Book 43618 Page 96, O.R., Jan. 18, 1954; #2714 Grantor: Frank J. Allen and Isobel B. Allen, h/w Grantee: <u>State of California</u> Nature of Conveyance: Grant Deed (FM.11786-1) Date of Conveyance: November 14, 1953 Freeway Purposes That portion of the southwesterly 100.00 feet of the Granted for: Description: northwest half of Lot 23 of El Monte Walnut Place, as shown on map recorded in Book 6, page 104 of Maps, in the office of the County Recorder of said County, lying between lines which are parallel with and distant Southerly respectively 148 feet, 158.00 feet, measured at right angles, from the southerly line of Garvey Avenue, 100.00 feet wide as described in Book 11498 Page 292 of **ETTIKINIXREKOVAN** Official Becords of said County Official Records of said County. This conveyance is made for the purposes of a freeway. -CONDITIONS NOT COPIED. Accepted by State of California, December 22, 1953 VII-LA-26-B At Sprr (555) Copied by Willett, March 15, 1954; Cross Referenced by IWAMOTO 8-10-55 Recorded in Book 43618 Page 99, O.R., Jan. 18, 1954; #2715 Grantor: Raymond H. Frilling, a single man, Frank F. Frilling, a single man, and Fred B. Frilling, a single man Grantee: <u>State of California</u> Nature of Conveyance: Grant Deed (FM. 11786-1) Date of Conveyance: November 17, 1953 Granted for: (Purpose not stated) Description: That portion of Parcel 25 as shown on Licensed-Surveyor's Map filed in Book 22, page 26, of Record of Surveys of said County, lying southerly of the northerly line of Garvey Avenue, 100 feet wide, as per deed recorded in Book 11786, page 149 of Official Records of said County. Accepted by State of California, December 2, 1953 VII-LA-26-B-(524) At Big Dalton Ave. Copied by Willett, March 15, 1954; Cross Referenced by WAMOTO 8-12-55. E-133

Recorded in Book 43618 Page 100, O.R., Jan. 18, 1954; #2716 Grantor: Clarence W. Dean and Mary I. Dean, h/w Grantee: State of California Nature of Conveyance: Grant Deed Date of Conveyance: November 16, Granted for: (Purpose not stated 1953 MM. 190 Date of Conveyance: November 16, 1953 Granted for: (Purpose not stated) Description: Lot 76 of Tract No. 8132, as shown on map recorded in Book 100, pages 15 and 16 of Maps, in the office of the County Recorder of said County. Accepted by State of California, November 27, 1953 VII--LA-4-Gndl (832) Sta. 48 Copied by Willett, Mar. 15, 1954; Cross Referenced by CUSIMANO 9-28-55 CUSIMANO 9-28-55 Recorded in Book 43618 Page 102, O.R., Jan. 18, 1954, #2717 Grantor: Ruby Ann Ruley, an unmarried woman Grantee: <u>State of California</u> Nature of Conveyance: Grant Deed Date of Conveyance: October 28, 1953 MM. 194 Granted for: (Purpose not stated) Description: Lot 60 of Tract No. 12489, as per map recorded in Book 369, pages 7 to 10 inclusive, of Maps, in the office of the County Recorder of said County. Accepted by State of California, November 16, 1953 VII-LA-2-LA-1 (1900) N. side Philiprimm St. Bet. Wilbur Ave., & Yolanda Ave. Copied by Willett, Mar. 15, 1954; Cross Referenced by CUSIMANO 9-28-55 Recorded in Book 43618 Page 104, O.R., Jan. 18, 1954; #2719 Grantor: Nathan Perlman and Ann E. Perlman, h/w Grantee: <u>State of California</u> Nature of Conveyance: Grant Deed Date of Conveyance: October 28, 1953 MM. 194 (Purpose not stated) Lot 65 of Tract No. 12489, as per map recorded in Book 369, pages 7 to 10 inclusive, of Maps, in the office of the County Recorder of said County. Granted for: Description: Accepted by State of California, November 27, 1953 VII-LA-2-LA-1 (1899) S. side Martha St.Bet.Wilbur Ave. & Yolanda Ave. Copied by Willett, Mar. 15, 1954; Cross Referenced by 9-28-55 CUSIMANO Recorded in Book 43614 Page 444, O.R., Jan. 18, 1954; #2720 Grantor: Ralph W. Jeffries and Norma Jeffries, h/w Grantee: <u>State of California</u> Nature of Conveyance: Grant Deed MM. 194 Date of Conveyance: October 24, 1953 Granted for: (Purpose not stated) Granted for: (Purpose not stated) Description: Lot 72 of Tract No. 12489, as per map recorded in Book 369, pages 7 to 10 inclusive, of Maps, in the office of the County Recorder of said County. Accepted by State of California, November 5, 1953 VII-LA-2-LA-1 (1886) S. side Martha St.Bet. Wilbur Ave. & Yolanda Ave. Copied by Willett, Mar. 15, 1954; Cross Referenced by CUSIMANO 9-28-55

Recorded in Book 43601 Page 440, 0.R., Jan. 15, 1954; #3477 Grantor: Elbra B. Roeder and Lois M. Roeder, h/w Grantee: <u>State of California</u> Nature of Conveyance: Grant Deed MM. 190 Date of Conveyance: Dec. 1, 1953 Granted for: (Purposes not stated) Description: Lot 75 of Trac t No. 8132, as shown on map recorded in Book 100, pges 15 and 16 of Maps, in the office of the County Recorder of said County. Accepted by State of California, Dec. 14, 1953 VII-LA-4-Gndl (833) Sta. 48 Copied by Rodriguez, Mar. 15, 1954; Cross Referenced by CUSIMANO 9-28-55 Recorded in Book 43601 Page 443, 0.R., Jan. 15, 1954; #3478-Bernhard Hendrickson and Helen Hendrickson, h/w Grantor: State of California Conveyance: Grant Deed Grantee: Nature of Conveyance: (MM. 166) Date of Conveyance: Nov. 5, 1953 Granted for: (Purposes not stated) Lot 25 in Block 2 of Tract No. 11858, as shown on map recorded in Book 220, pages 43 and 44, of Maps, in Description: the office of the County Recorder of said County. Accepted by State of California, Nov. 27, 1953 VII-LA-167-A (1460) N.W. cor. El Segundo & Rosecrans Copied by Rodrigues, Mar.15, 1954; Cross Referenced by IWAMOTO 8-18-55 Recorded in Book 43601 Page 445, O.R., Jan. 15, 1954; #3479 Grantor: John L. Spencer and Olimptha Spencer, h/w State of California Grantee: Nature of Conveyance: Grant Deed M.M. 172 Date of Conveyance: Oct. 26, 1953 (Purposes not stated) Granted for: Lot 335 of Winton & McLeod's Figueroa Street Tract No. 5, as shown on map recorded in Book 9, Page 68, of Maps, in the office of the County Recorder of said Description: County. Accepted by State of California, Dec. 1, 1953 VII-LA-165-LA-3 (4310) S.S. 68th St., E. of Figueroa Street Copied by Rodriguez, Mar.15, 1954; Cross Referenced by Ehnes 6-13-55 Recorded in Book 43601 Page 447, 0.R., Jan. 15, 1954; #3480 Grantor: Emilio G. Nunez and Hortensia S. Nunez, h/w State of California Grantee: Nature of Conveyance: Grant Deed M.M. 172 Date of Conveyance: Oct. 22, 1953 Granted for: (Pupposes not stated) Lot 9 of Tract No. 8032, as shown on map recorded in Book 119, pages 17 to 19 incl., of Maps, in the office of the County Recorder of said County. Description: Accepted by State of California, Nov. 16, 1953 VII-LA-165-LA-3 (4161) S.S. Gage Ave. E. of Figueroa Street Copied by Rodriguez, Mar. 15, 1954; Cross Referenced by Ehnes 6-13-55

E-133

Recorded in Book 43607 Page 207, 0.R., Jan. 15, 1954; #3481 Mathilde Miller, a widow State of California Grantor: Grantee: Nature of Conveyance: Grant Deed M.M. 171 Date of Conveyance: Dec. 8, 1953 Granted for: (Purposes not stated) Description: <u>Parcel 1:</u> Lot 47 in Block C of The McCarthy Company's Suddivision of the Moneta Avenue and Figueroa Street Tract as shown on map recorded in Book 6, page 164, of Maps, in the office of the County Recorder of said County. PARCEL 2: The grantor herein also quitclaims all right, title and interest in and to an easement for community driveway purposes over the east 4.50 feet of the north 83 feet of Lot 48 in said Block C, to be used with a similar easement for driveway purposes over the west 5 feet of said Lot 47. Accepted by State of California, Dec. 23, 1953 VII-LA-165-La-3 (3707) S.S. 56th St., E. of Figueroa Copied by Rodriguez, Mar. 15, 1954; Cross Referenced by Ehnes 6-13-55 Recorded in Book 43607 Page 209, O.R., Jan. 15, 1954; #3482 Grantor: Louis Marinos and Margaret Marinos, h/w State of California Grantee: M.M. 171 Nature of Conveyance: Grant Deed Date of Conveyance: Nov. 6, 1953 Granted for: (Purposes not stated) Description: Lot 18 and Lot 19 in Block D of The McCarthy Company's Main St. Moneta Avenue and Figueroa St. Tract, as shown on map recorded in Book 7, Page 8 of Maps, in the office of the County Recorder of said County. Accepted by State of California, Nov. 24, 1953 VII-LA-165-LA-3 (3651) S.S. 53rd St., E. of Figueroa St. Copied by Rodriguez, Mar. 15, 1954; Cross Referenced by Ednes 6-13-55 Recorded in Book 43607 Page 211, 0.R., Jan. 15, 1954; #3483 William N. Johnson and Edith A. Johnson, h/w Grantor: Grantee: <u>State of California</u> Nature of Conveyance: Grant Deed M.M. 171 Date of Conveyance: Nov. 5, 1953 Granted for: (Purposes not stated) Lot19 in Block C of The McCarthy Company's Main St. Description: Moneta Avenue and Figueroa St. Tract, as shown on map recorded in Book 7, Page 8, of Maps, in the office of the County Recorder of said County. Accepted by State of California, Nov. 25, 1953 VII-LA-165-LA-3 (3648) N.S. 53rd St., E. of Figueroa St. Copied by Rodriguez, Mar. 15, 1954; Cross Referenced by Ehnes 6-13-55 Recorded in Book 43607 Page 213, O.R., Jan. 15, 1954; #3484 Grantor: Elsiario Beltram, also known as Elsiario Beltran, and Harrietta G. Beltram, also known as Henrietta G. Beltram, also known as Enriqueta Betron, h/w Grantee: <u>State of California</u> Nature of Conveyance: Grant Deed M. M. 171 Date of Conveyance: Nov. 12, 1953 Granted for: (Purposes not stated) Description: Lot 26 in Block B of Walter's Moneta Ave. and Figueroa

St. Tract as shown on map recorded in Book 7, Page 156 of Maps, in the office of the County Recorder of said County. Accepted by State of California, Nov. 27, 1953 VII-LA-165-LA-3 (3627) N.S. 52nd Pl. E. of Figueroa Copied by Rodriguez, Mar. 15, 1954; Cross Referenced by Ehnes 6-13-55 Recorded in Book 43607 Page 215, O.R., Jan. 15, 1954; #3485 Grantor: Nonabelle R. Gross, a married woman, dealing with my separate property State of California Grantee: Nature of Conveyance: Grant Deed M.M. 171 Date of Conveyance: Nov. 27, 1953 Granted for: (Purposes not stated) Lot 22 in Block B of Walter's Moneta Ave. and Figueroa Description: St. Tract as shown on map recorded in Book 7, page 156 of Maps, in the office of the County Recorder of said County. Accepted by State of California, Dec. 14, 1953 VII-LA-165-LA-3 (3625) N.S. 52nd Pl. E. of Figueroa Copied by Rodriguez, Mar.15,1954; Cross R<sup>E</sup>ferenced by Ehnes 6-13-55 Recorded in Book 43607 Page 217, O.R., Jan. 15, 1954; #3486 Grantor: Ross Temple and Jessie Temple, h/w State of California Grantee: Nature of Conveyance: Grant Deed Date of Conveyance: Nov. 9, 1953 Granted for: (Purposes not stated) Nature of Conveyance: M.M. 171 Description: Lot 17 in Block Blof Walter's Moneta Ave. and Figueroa St. Tract, as shown on map recorded in Book 7, Page 156 of Maps, in the office of the County Recorder of said County. Accepted by State of California, Nov. 24, 1953 VII-LA-165-LA-3 (3620) S.S. 52nd St., E. of Figueroa St. Copied by Rodriguez, Mar. 15, 1954; Cross Referenced by Ehnes 6-13-55 Recorded in Book 43608 Page 4, 0.R., Jan. 15, 1954; #3487 Grantor: Thaddeus C. Rolfe and Jarold A. Rolfe, h/w Grantee: <u>State of California</u> Nature of Conveyance: Grant Deed Date of Conveyance: Nov. 10, 1953 M. M. 171 (Purposes not stated) Granted for: Description: Lot 20 in Block A of Walter's Moneta Ave. and Figueroa St. Tract, as shown on map recorded in Book 7, page 156 of Maps, in the office of the County Recorder of said County. Accepted by Stateof California, Nov. 27, 1953 VII-LA-165-LA-3 (3603) n.S. 524d St., E. of Figueroa Copied by Rodriguez, Mar.15, 1954; # Cross Referenced by Ehnes 6-13-55

E-133

Recorded in Book 43607 Page 219, O.R., Jan. 15, 1954; #3488 Grantor: William H. Howard andVirginia A. Howard, h/w State of California. Grantee: Natureof Conveyance: Grant Deed M. M. 171 Date of Conveyance: Nov. 6, 1953 Granted for: (Purposes not stated) Description: Lot 90 of Ware Moneta Avenue and Figueroa Street Tract as shown on map recorded in Book 13, Page 135 of Maps, in the office of the County Recorder of said County. Accepted by State of California, Nov. 25, 1953 VII-LA-165-LA-3 (3565) N.S. 50th St., E. of Figueroa St. Copied by Rodriguez, Mar.15,1954; Cross Referenced by Ehres 6-13-55 Recorded in Book 43607 Page 221, 0.R., Jan. 15, 1954; #3489 Daneil H. Bowlzer, a married man, and Jewell V. Bowlzer Grant or: his wife <u>State of California</u> Gmantee: Nature of Conveyance: Grant Deed MM. 184 Date of Conveyance: Oct. 30, 1953 (Purposes not stated) Granted for: Description: Lot 13 of Tract No. 2547, as shown on map recorded in Book 27, page 15, of Maps, in the office of the County Recorder of said County. Accepted by State of California, Nov. 16, 1953 VII-LA-165-LA-2 (5868) 743+30 - 743+80 Conied by Rodriguez Mar 15 1954 Cross Potercood by Copied by Rodriguez, Mar. 15, 1954; Cross Referenced by CUSIMANO 9-28-55 Recorded in Book 43607 Page 223, O.R., Jan. 15, 1954; #3490 Grantor: Manuel S. Delgado and Nicolasa B. Delgado, h/w Grantee: <u>State of California</u> Nature of Conveyance: Grant Deed Date of Conveyance: Nov. 7, 1953 M.M. 132 (Purposes not stated) Granted for: Thatportion of the Town of Minneapolis known as the Description: Lindley Tract, as per map recorded in Book 53, page 55 of Miscellaneous Records, of said County, described as follows: Commencing at a point in the southeasterly line of said Lindley Tract, at the most southerly corner of Parcel "F" de-scribed in the deed to Justin W. Diskinson, recorded in Book 1116, page 196, Official Records of said County; thence North 43°29'55" West 206.57 feet to the TRUE POINT OF BEGINNING: thence North 43°29' West 206.57 feet to the TRUE POINT OF BEGINNING: thence North 43 55" West 40 feet; thence South 46°30'05" West 134.93 feet to the southeasterly prolongation of the northeasterly line of Parcel "D" described in said deed; thence South 43°29'55" East along said prolongation 40 feet; thence North 46°30'05" East 134.93 feet to the True Point of Beginning. Said property is shown as the southeasterly 40 feet to the northwesterly 160 feet of Parcel 70 off a Licensed Surveyor's Map, filed in Book 12, page 8, Record of Surveys of said County. Accepted by State of California, Dec. 1, 1953 VII-LA-162-LA-(22) Larga Ave. E. of Fletcher Dr. Copied by Rodriguez, Mar. 15, 1954; Cross Referenced by Ehnes 4-28-55

Recorded in Book 43601 Page 449, 0.R., Jan. 15, 1954; #3492 Grantor: William Herman Biegel and Bernice Edna Biegel, h/w State of California Grantee: Nature of Conveyance: Grant Deed (MM. 188) Date of Conveyance: Oct. 26, 1953 Granted for: (Purposes not stated) The northeasterly 100 feet, measured along the north-west line of Lot 7, of Lots 6 and 7 of Saghaw Heights, as per map recorded in Book 13, page 89, of Maps, of Description: said County. EXCEPT the southeasterly 25 feet of said Lot 6, measured along the northeasterly line thereof. Accepted by State of California, Nov. 16, 1953 VII-LA-<del>LA</del>-161-LA (909) Copied by Rodriguez, Mar.15,1954; Cross Referenced by WAMOTO 7-26-55 Recorded in Book 43606 Page 312, O.R., Jan. 15, 1954; #3493 Grant or: The Navigators, a Religious Corporation Grantee: State of California Natureof Conveyance: Grant Deed (MM. 188) Date of Conveyance: August 28, 1953 Grated for: (Purposes not stated) That portion of Lot 2 of Tract No. 7172, as per map recorded in Book 108, page 43, of Maps, in the office of the County Recorder of said County, described as Description: follows: Beginning at the most easterly corner of said lot; thence along the northeasterly line of said lot, N. 56°15'00" W., 149.59 feet; thence S. 35°09'00" W., 170.45 feet to a point in the south-westerly line of said lot; thence along said southwesterly line S. 54°55'30" E., 150,00 feet to the most southerly corner of said lot; thence along the southeasterly line of said lot, N. 35°00'00" E., 173.91 feet to the point of beginning. Accented by State of California, Sent. 14, 1953 Accepted by State of California, Sept. 14, 1953 VII-LA-161-LA-(892) Copied by Rodriguez, Mar. 15, 1954; Cross Referenced by WAMOTO 7-26-55 1 Recorded in Book 43606 Page 316, 0.R., Jan. 15, 1954; #3494 Grantor: West Covina Development Corporation, a/c State of California Grantee: Nature of Conveyance: Grant Deed F.M. 11786-2 ance: Oct. 29, 1953 <u>Freeway and Adjacent Frontage Road</u> That portion of Lot 169 of E. J. Baldwin's Fourth Subdivision of Part of the Rancho La Puente as shown Date of Conveyance: Granted for: Description: on map recorded in Book 8, page 186 of Maps, in the office of the County Recorder of said County, described as follows: Beginning at the most westerly corner of that certain portion of said Lot 169 conveyed to Frank E. Koegler and Nellie Koegler by deed recorded in Book 6020, page 140, of Official Records, in the office of said County Recorder, thence along the southwesterly line of said certain portgon of Lot 169, S. 48°46'16" E., 218.63 feet to a line parallel with and distant Easterly, 198.00 feet, measured at right angles, from the southerly poplongation of the Center line f Vincent Avenue, 66.00 feet wide, shown as an unnamed street between Vincent Avenue, 66.00 feet wide, shown as an unnamed street between Lots 3 and 4 on map of the W. R. Rowland Tract recorded in Book 42, page 45, of Miscellaneous Records, in the office of said County Re-E-133

corder; thence along said parallel line, N. 4.09148" E., 94.73 feet to the point to tangency thereof with a curve concave Easterly and having a radius of 158.00 feet; thence Northerly, along said curve, through an angle of 24°55'15", a distance of 68.72 feet to that certaincurve, Northerly described as having a radius of 444 feet, in the southerly boundary line of the parcel of land described in deed to the State of California recorded in Book 24439, page 111, of Official Records, in the office of said County Recorder; thence along said boundary line through the following four courses: 1. Westerly, along said curve, through an angle of 7°41'11", a distance of 59.56 feet; Tangent to said curve, N. 67 °04 \* 46" W., 54.73 feet to the point 2. of tangency of this course with a curve concave Southerly and having a radius of 38.00 feet; 3. Westerly, along said curve, through, an angle of 71°41\*30", a distance of 47.55 feet; and 4. Tangent to said curve, S. 41°13'44" W., 61.87 feet to said point of beginning. EXCEPTING THEREFROM that portion thereof described in deed to the State of California recorded in Book 18797, page 73, of said Official Records. This conveyance is made for the purposes of a freeway and adjacent frontage road. Conditions not copied. Accepted by State of California, Nov. 16, 1953 VII-LA-26-WCov. (1088) At California Copied by Rodriguez, Mar.15,1954; Cross Referenced by CUSIMANO 9-28-55 Recorded in Book 43606 Page 314, O.R., Jan. 15, 1954; #3495 Grantor: Frank J. Schick and Mary Schick, h/w Grantee: <u>State of California</u> Nature of Conveyance: Grant Deed Date of Conveyance: Nov. 24, 1953 Granted for; (Purposes not stated) Description: Let h in Place Place (MM.196) Lot 4 in Block B of Tract No. 10882, as shown on map recorded in Book 188, Pages 49 and 50, of Maps, in Description: the office of the County Recorder of said County. EXCEPTING THEREFROM the southesterly 55.00 feet of said lot. Accepted by State of California, Dec. 11, 1953 VII-LA-26-E (1541) On Landdale Copied by Rodriguez, Manch.15,1954; Cross Referenced by IWAMOTO 8-30-55 Recorded in Book 43606 Page 330, O.R., Jan. 15, 1954; #3496 Grantor: George Harral Hoe and Ruth L. Hoe, h/w State of California Grantee: Nature of Conveyance: Grant Deed M.M. 196 Date of Conveyance: Nov. 10, 1953 Granted for: <u>Freeway Purposes</u> <u>Freeway Purposes</u> Lot 4 of Tract No. 5008, as shown on map recorded in Book 56, page 32, of Maps, in the office of the County Recorder of said County. Description: EXCEPTING THEREFROM that portion thereof described as 20 follows: Beginning at a point inthe southeasterly line of said lot distant thereon 110.00 feet Southwesterly from the most easterly corner of said lot; thence Northeasterly along said southeasterly line, 110.00 feet to the most easterly corner; thence Northwesterly, along the northeasterly line of said lot to the most northerly corner of said lot; thence Southwesterly, along the northwesterly

corner of said lot, a distance of 125.16 feet; thence Southeasterly in a direct line to said point of beginning. Accepted by State of California, Dec. 14, 1953 VII-LA-26-E (1505) Between Meeker & Peck This conveyance is made for the purposes of / Freeway. Conditions not copied. Copied by Rodriguez, Mar. 15, 1954; Cross Referenced by CUSIMANO 9-28-55 Recorded in Book 43606 Page 320, O.R., Jan. 15, 1954; #3497 Grantor: Aaron T. Roberts and Vera C. Roberts, h/w, as j/t, as to an undivided one-half interest, and Leland H. Hall and Lela E. Hall, h/w as j/t, as to an undivided one-half interest, State of Calfornia Grantee: F.M. 11786-1 Nature of Conveyance: GrantBeed Date of Conveyance: Oct. 29, 1953 Granted for: (Purposes not stated (Purposes not stated) That portion of Lot 50 of El Monte Walnut Place, as shown on the map recorded in Book 6, page 104, of Description: Maps, in the office of the County Recorder of said County, described as follows: Beginning at the inter-section of the center line of Beginning at the inter-section of the center line of Garvey Avenue, 100 feet wide, as shown on County Surveyor's Map No. B-519. Sheet 2, on file in the office of the County Surveyor of said County, with the northwesterly line of said Lot 50; thence N. 82°48'10" E., along said center line 476.61 feet; thence at right angles to said center line N. 7°11'50" W., 200 feet; thence parallel with said center line S. 82°48'10" W., 63.92 feet to the true point of beginning; thence S. 1°29'10" E., 150.75 feet to the northerly line of Garvey. Avenue, as described in deed to the State of California, recorded in Book 12767, page 388 of Official Records of said County; thence along said mortherly line, S. 82°48'10" W., 285.92 feet; thence N. 7°11'50" W., 48.43 feet to a point in said northwesterly line distant northeasterly 148.94 feet from its intersection with said center line of Garvey Avenue; thence Northintersection with said center line of Garvey Avenue; thence North-easterly along said northwesterly line to a line parallel with said center line which passes through the true point of beginning; thence along said parallel line N. 82°48'10" E., 185.61 feet to the true point of beginning. Accepted by State of California, Nov. 25, 1953 VII-LA-26-B (735) At Puente Copied by Rodriguez, March 15, 1954; Cross Referenced by CUSIMANO 9-28-55 Recorded in Book 43606 Page 324, O.R., Jan. 15, 1954; #3498 Grantor: Clarissa Elkins Monroe, who acquired title as Clarissa E. Elkins and Donald B. Monroe, w/h <u>State of California</u> Grantee: Nature of Conveyance: Grant Deed MM. 190 Date of Conveyance: Nov. 9, 1953 Granted for: (Purposes not stated) Description: Lot 13 in Block B of Tract No. 7886, as shown on map recorded in Book 127, pages 47 and 48 of Maps, in the office of the County Becorder of said County. Accepted by State of California, Dec. 2, 1953 VII-LA-4-Gndl (1004) Sta. 12+50 Copied by Rodriguez, March 15, 1954; Cross Referenced by CUSIMANO 9-28-55

E-133

210 Recorded in Book 43606 Page 327, O.R., Jan. 15, 1954; #3499 Grantor: R. L. McKay and Mary E. McKay, h/w State of California Grantee: MM. 190 Nature of Conveyance: Grant Deed Date of Conveyance: Nov. 20, 1953 Granted for: (Purposes not stated) Description: Lot 73 of Tract No. 8132, as shown on map recorded in Book 100, pages 15 and 16, of Maps, in the office of theCounty Recorder of said County. Accepted by State of California, Dec. 2, 1953 VII-LA-4-Gndl (835) Sta. 48 Copied by Rodriguez, Mar.15,1954; Cross Referenced by CUSIMANO 9-28-55 Recorded in Book 43606 Page 332, 0.R., Jan. 15, 1954; #3500 Grantor: Donald Thomas Stanwood and Helen L. Stanwood, h/w State of California Grantee: Nature of Conveyance: Grant Deed MM. 194 Date of Conveyance: Oct. 27, 1953 (Purposes not stated) Lot 67 of Tract No. 12489, as per map recorded in Book 369, pages 7 to 10 inclusive, of Maps, in the office of the County Recorder of said County. Granted for: Description: office of the County Recorder of California, Nov. 10, 1953 Accepted by State of California, Nov. 10, 1953 VII-LA-2-LA-1 (1895) S. side Martha St. Bet. Wilbur Ave. & Yolanda Ave. Copied by Rodriguez, Mar.15,1954;Cross Referenced by CUSIMANO 9-28-55 Recorded in Book 43606 Page 85, 0.R., Jan. 15, 1954; #3501 Grantor: Thomas G. Raney and Lela L. Raney, hw/ Grantee: State of California MM. 194 Natureof Conveyance: Grant Deed. Natureof Conveyance: Grant Deed. Date of Conveyance: Oct. 27, 1953 Granted for: (Purposes not stated) Description: Lot 77 of Tract No. 12489, as per map recorded in Book 369, pages 7 to 10 inclusive, of Maps, in the office of the County Recorder of said County. Accepted by State of California, Nov. 10, 1953 VII-LA-2-LA-1 (1875) S. side Martha St. Bet. Wilbur Ave.& Yolanda Ave. Copied by Rodriguez, Mar.16,1954;Cross Referenced by CUSIMANO 9-28-55 CUSIMAND 9-28-55 Recorded in Bbok 43625 Page 262, O.R., January 19,1954; #2993 Grantor: Otto Nostrand and Rose Ellen Nostrand, h/w as joint tenants State of California Grantee: Nature of Conveyance: Grant Deed Date of Conveyance: November 18,1953 M.M. 172 Granted for: (Purpose not stated) Lot 364 of Winton & McLeod s Figueroa Street Tract No. Description: 5, as shown on map recorded in Book 9, page 68, of Maps, in the office of the County Recorder of said County. Accepted by State of California, December 2,1953 VII-LA-165-LA-3 (4317) N.S.69th St. E. of Figueroa Street Copied by Remey, Mar.16,1954; Gross referenced by Ehnes 6-13-55

Recorded in Book 43625 Page 268, O.R., January 19,2954; #2994 Marie H. Leedy, a married woman, who acquired title as Granter: Marie F. Huegel, a widow Grantee: <u>State of California</u> Nature of Conveyance: Grant Deed M.M. 171 Date of Conveyance: November 19,1953 Granted for: (Purpose not stated) Lot 17 in Block D of The McCarthy Company's Main St. Moneta Avenue and Figueroa St. Tract as shown on map Description: recorded in Book 7, Page 8 of Maps, in the office of the County Recorder of said County. Accepted by State of California, December 2,1953 VII-LA-165-LA-3 (3653) S.S.53rd St., E. of Figueroa Copied by Remey, Mar. 17, 1954; Cross referenced by ER Ehnes 6-13-55 Recorded in Book 43625 Page 283, O.R., January 19,1954; #2995 Elmer Grimes and Sararuth Grimes, h/w Grantor: Grantee: <u>State of California</u> Nature of Conveyance: Grant Deed MM. 199 Date of Conveyance: December 3,1953 Granted for: (Purpose not stated)' That portion of Lot 1 of La Fresa Tract, as per map Description: recorded in Book 6, pages 54 and 55 of Maps, in the office of the County Recorder of said County, de-scribed as follows: Beginning at the southeast corner of said lot; thence Westerly along the south-erly line of said lot a distance of 108.00 feet; thence Nor therly parallel with the easterly line of said lot a distance of 400,00 feet to the northerly line of said lot; thence Easterly along the northerly line of said lot a distance of 108.00 feet to the north-east corner of said lot; thence Southerly along the easterly line of said lot a distance of 400.00 feet to the point of beginning. EXCEPT therefrom that portion thereof conveyed to the State of California by deed recorded July 1,1952 in Book 39292, page 230, of Official Records, in the office of said County Recorder. ALSO EXCEPT therefrom that portion thereof conveyed to Henry A.Wagner and Isabelle Wagner by deed recorded March 3,1953 in Book 41115, page 117 of said Official Records. Accepted by State of California, January 8,1954 VII\_LA\_158\_Tor (7043) 174th St. & Prairie Ave. Copied by Remey, Mar. 17, 1954; Cross referenced by CUSIMANO 9-29-55 Recorded in Book 43625 Page 293, O.R., January 19,1954; #2996 William B.Ward and Margaret A.Ward, h/w Grantor: State of California Conveyance: Grant Deed Grantee: Nature of Conveyance: MM. 190 Date of Conveyance: Granted for: (Purpo November 23,1953 (Purpose not stated) Description: Lot 54 of Tract No.8132 as shown on map recorded in Book 100, pages 15 and 16 of Maps, in the office of the County Recorder of said County. Accepted by State of California, December 8,1953 VII\_LA\_4\_Gndl (824) Sta.51 Copied by Remey, Mar. 17, 1954; Cross referenced by CUSIMANO 9-29-55

E-133

Recorded in Book 43625 Page 300, O.R., January 19,1954; #2997 Grantor: Thomas Lopez and Providence Lopez, h/w Grantee: <u>State of California</u> Nature of Conveyance: Grant Deed MM. 194 Date of Conveyance: October 26,1953 Granted for: (Purpose not stated) Description: Lot 70 of Tract No.12489, as per map recorded in Book 369, pages 7 to 10 inclusive, of Maps, in the office of the County Recorder of said County. Accepted by State of California, November 10,1953 VII\_LA\_2\_LA\_1 (1890) S.Side Martha St.Bet.Wilbur Ave.& Yolanda Ave. Copied by Remey, Mar. 17, 1954; Gross referenced by CUSIMANO 9-29-55 Recorded in Book 43625 Page 304, O.R., January 19,1954; #2998 Grantor: Peter S.Gust and Agnes Gust, h/w Grantee: <u>State of California</u> Nature of Conveyance: Grant Deed M.M. 171 Date of Conveyancet November 24,1953 Granted for: (Purpose not stated) Description: Lot 50 of Winton & McLeod<sup>1</sup>s Figueroa Street Tract No.6, as shown on map recorded in Book 9, page 65, of Maps, in the office of the County Recorder of said County. Accepted by State of California, December 8,1953 VII\_LA\_165\_LA\_3 (4378) S.S.71st St., E.of Figueroa Street Copied by Remey, Mar. 17, 1954; Cross referenced by Ehnes 6-13-55 Recorded in Book 43625' Page 309, O.R., January 19,1954; #3000 Laura A. Brown, a married woman, who acquired title as Grantor: Laura A. Miller, a widow State of California Grantee: Nature of Conveyance: Grant Deed Date of Conveyance: December 1,1953 M.M. 171 Granted for: (Purpose not stated) Description: Lot 15 in Block # of the McCarthy Company's Moneta Avenue and Figueroa Street Tract No.2 as shown on map recorded in Book 7, Page 137 of Maps, in the office of the County Recorder of said County. Accepted by State of California, December 14,1953 VII-LA-165-LA-3 (3682) N.S.55th St., E.of Figueroa Copied by Remey, Mar. 17,1954; Cross referenced by Ehnes 6-14-55 Recorded in Book 43626 Page 226, O.R., January 19,1954; #3002 Grantor: Fred W.Jens and Doris R.Jens, h/w Grantee: <u>State of California</u> Nature of Conveyance: Grant Deed Date of Conveyance: October 28,1953 (MM. 155) (Purpose not stated) Granted for: Lot 17 of Tract No.13021, as shown on map recorded in Description: Book 252, page 28, of Maps, in the office of the County Recorder of said County. Accepted by State of California, November 16,1953 VII-LA-26-EMte (1479) W.of Meeker Copied by Remey, Mar. 17, 1954; Cross referenced by IWAMOTO 8-3-55.

Recorded in Book 43626 Page 443, O.R., January 19,1954; #3004 Pearl E. Johnson, a widow Grantor: Grantee: <u>State of California</u> Nature of Conveyance: Grant Deed MM. 190 Date of Conveyance: November 19,1953 Granted for: (Purpose not stated) Description: Lot 20 in Block M of Tract No.7267, as shown on map recorded in Book 126, Pages 90 to 92 inclusive of Maps, in the office of the County Recorder of said County. Accepted by State of California, December 8,1953 VII\_LA\_4\_Gndl (976) Sta.17 Copied by Remey, Mar. 17, 1954; Cross referenced by CUSIMANO 9-29-55 Recorded in Book 43648 Page 119, O.R., Jan. 21, 1954; #3241 Grantor: William B. Deeter and Ruth Carlson Deeter, h/w Grantee: <u>State of California</u> Nature of Conveyance: Grant Deed M.M. 172 . Date of Conveyance: Nov. 19, 1953 Granted for: (Purposes not stated) Lot 406 of Winton & McLeod's Figueroa Street Tract Description: No. 5, as shown on map recorded in Book 9, Page 68, of Maps, in the office of the County Recorder of said County. Accepted by State of California, Dec. 7, 1953 VII-LA-165-LA-3 (4327) S.S. 69th Street E.of Figueroa Stre**s**t Copied by Rodriguez, Mar.17,1954; Cross Referenced by Ehne Ehnes 6-14-55 Recorded in Book 43648 Page 126, O.R., Jan. 21, 1954; #3242 Grantor: Henry M. Davis and Luciana Davis, h/w State of California Grantee: Nature of Conveyance: Grant Deed M.M. 171 Date of Conveyance: Dec. 2, 1953 Granted for: (Purposes not stated) Description: Lot 48 in <sup>B</sup>lock D of The McCarthy Company's Main St., Moneta Avenue and Figueroa St. Tract No. 2 as shown on map recorded in Book 8, Page 159 of Maps, in the office of the County Recorder of said County. Accepted by State of California, Dec. 14, 1953 VII-LA-165-LA-3 (3662) N.S. 54th St., E. of Figueroa Copied by Rodriguez, Mar. 17, 1954; Cross Referenced by Ehnes 6-14-55 Recorded in Book 43648 Page 95, O.R., Jan. 21, 1954; #3243 Grantor: George Mark Piper and Irene D. Piper, hw/, Howard H. Piper and Myrtle B. Piper, h/w; and Edward L. Piper and Harriet M. Piper, h/w State of California Grantee: M.M. 171 Nature of Conveyance: Quitclaim Deed Date of Conveyance: Dec. 11, 1953 (Purposes not stated) Granted for: Lot 16 in Blokk D of the McCarthy Company's Main St. Moneta Avenue and Figueraa St. Tract as shown on map recorded in Book 7, Page 8 of Maps, in the office of the office of the County Recorder of said County. Description: Accepted by State of California, Dec. 22, 1953 VII-LA-165-LA-3 (3654-A) S.S. 53rd St., E. of Figueroa Copied by Rodriguez, Mar. 17, 1954; Cross Referenced by Ehnes 6-14-55

213

Recorded in Book 43648 Page 129, O.R., Jan. 21, 1954; #3244 Grantor: Leon Frank Beilhes, a married man, who acquired title as a widower, dealing with my separate property State of California Grantee: Nature of Conveyance: Grant Deed M. M. 171 Date of Conveyance: Dec. 2, 1953 (Purposes 'not stated) Granted for: Lot 16 in Block D of The McCarthy Company's Main St. Description: Moneta Avenue and Figueroa St. Tract as shown on map recorded in Book 7, Page 8 of Maps, in the office of the County Recorder of said County. Accepted by State of California, Dec. 22, 1953 VII-LA-165-LA-3 (3654) S.S. 53rd St., E. of Figueroa Copied by Rodriguez, Mar.17,1954; Cross Referenced by Ehnes 6-14-55 Recorded in Book 43648 Page 132, O.R., Jan. 21, 1954; #3245 Grantor: Joseph D. Brown and Ada Van Dyke Brown, h/w; and Edward Van Dyke, Jr., and Audrey Green Van Dyke, h/w State of California Grantee: Nature of Conveyance: Grant Deed M.M. 171 Date of Conveyance: Nov. 9, 1953 (Purposes not stated) Lot 14 in Block C of The McCarthy Company's Main St. Moneta Avenue and Figueroa St. Tract, as shown on map recorded in Book 7, page 8 of Maps, in the office of the County Recorder of said County. Granted for: Description: Accepted by State of California, Nov. 24, 1953 VII-LA-165-LA-3 (3643 N.S. 53rd St. E. of Figueroa Copied by Rodriguez, Mar. 17, 1954; Cross Referenced by Ehnes 6-14-55 Recorded in Book 43648 Page 135, O.R., Jan. 21, 1954; #3247 Grantor: Martha E. Buchanan, a widow State of California Grantee: Nature of Conveyance: Grant Deed M. M. 171 Date of Conveyance: Nov. 4, 1953 (Purposes not stated) Granted for: Lot 30 in Block B of Walter's Moneta Ave. and Figueroa St. Tract, as shown on map recorded in Book 7, Page 156 Description: of Maps, in the office of the County Recorder of said County. Accepted by State of California, Dec. 2, 1953 VII-LA-165-LA-3 (3629) N.S. 52nd Pl., E. of Figueroa St. Copied by Rodriguez, Mar. 17, 1954; Cross Referenced by Ehnes 6-14-55 Recorded in Book 43648 Page 138, 0.R., Jan. 21, 1954; #3248 Grantor: Russell M. Crotwell and Muryl Crotwell, h/w Grantee: <u>State of California</u> Nature of Conveyance: Grant Deed MM 181 Date of Conveyance: Nov. 28, 1953 Granted for: (Purposes not stated) Description: Lot 13 in Block 2 of Tract No. 5526, as shown on map recorded in Book 94, pages 87 to 88 of Maps, in the office of the County Recorder of said County. Accepted by State of California, Jan. 4, 1954 VII-LA-158<sup>2</sup>LA-1(1480) Sta. 609#00 to 610#30 Rt. Copied by Rodriguez, Mar. 17, 1954; Cross Referenced by CUSIMANO 9-29-55

Recorded in Book 43648 Page 104, O.R., Jan. 21, 1954; #3249 Grantor: Harrison Avanue Water Company Grantee: <u>State of California</u> Nature of Conveyance: Quitclaim Deed F. F.M. 12037-3 Date of Conveyance: Dec. 22, 1953 Granted for: Freeway Purposes That portion of East 1/2 of Lot 20 of the Northeast Description: Pomona Tract, as per map recorded in Book 5, page 461, of Miscellaneous Records, of said County, described as follows: Beginning at a point in the west line of said E. 1/2 distant thereon S. 0°29'01" E., 351.37 feet from the south line of San Jose Avanue as shown on said map; thence S. 88°21'22" E., to the west line of College Avenue, (said map; thence S. 00-21-22" E., to the distant 30.00 feet westerly, measured at right angles, from the east line of said Lot 20); thence Southerly along the said west line of College Avenue 247.42 feet to the north line of said 676.50 feet of said E. 1/2 of Lot 20; thence West along said north line to the said west line of said E. 1/2; thence Northerly along last said west line XXXXX to the point of beginning. This quitclaim deed is made for the purposes of a freeway. Conditions not copied. Accepted by State of California, Jan. 12, 1954 VII-LA-26-Cla (13-B) Copied by Rodriguez, Mar. 17, 1954; Cross Referenced by CUSIMANO 9-29-55 Recorded in Book 43648, Page 90, O.R., Jan. 21, 1954; #3250 Grantor: Jerry G. Crean and Lila Crean, h/w Grantee: <u>State of California</u> Nature of Conveyance: Grant Deed F.M. 10575 Date of Conveyance: Nov. 13, 1953 Granted for: <u>Public Highway Purposes</u> Description: That portion of Lot 3 in Block A of Townsite of Crescenta as per map recorded in Book 5, pages 574 and 575 of Miscellaneous Records, of said County, lying Southwesterly of a line parallel with and distant Northeasterly 50.00 feet, measured at right angles, from the center line of Foothill Boulevard (formerly Michigan Avenue) 66.00 feet wide, as shown on County Surveyor's Map No. 7597, Sheet 1, on file in the office of the County Surveyor of said County. The grantor further understands that the present intention of the grantee is to construct and maintain a public highway on the lands hereby conveyed in fee. Accepted by State of California, Dec. 21, 1953 VII-LA-9-A (706) NE/S Sta. 653+35 to Sta. 654+20 Copied by Rodriguez, Mar. 17, 1954; Cross Reference by Ehnes 8-4-55 Recorded in Book 43647 Page 313, 0.R., Jan. 21, 1954; #3251 Grantor: Edward E. Gougar and Mary C. Gougar, h/w State of California Grantee: Nature of Cnnveyance: (MM. 196) Grant Deed Date of Conveyance: Nov. 11, 1953 Granted for: <u>Freeway Purposes</u> Description: That portion of Lot 7 in Block A of Tract No. 10882, as shown on map recorded in Book 188, pages 49 and 50, of Maps, in the office of the County Recorder of said County, described as follows: Beginning at the most northerly corner of said lot; thence along

E-133

216 the northwesterly line of said lot, S. 38918'21" W., 15.67 feet; thence S. 83°31'37" E., 29.24 feet to the northeasterly line of said lot; thance along said northeasterly line, N. 51°07'59" W., 24.85 feet to said point of beginning. This conveyance is made for the purposes of a freeway and the Conditions not copied. Accepted by State of California; Dec. 7, 1953 VII-LA-26-E (1534) On Lansdale Copied by Rodriguez, Mar.17, 1954; Cross Referenced by IWAMOTO 8-30-55 Recorded in Book 43647 Page 315, O.R., Jan. 21, 1954; #3252 Violet Fleck, a single woman Grantor: <u>State of California</u> Grantee: MM. 190 Nature of Conveyance: Grant Deed Date of Conveyance: Nov. 13, 1953 Granted for: (Purposes not stated ) Description: Lots 14 and 15 in Block B of Tract No. 7886, as shown on map recorded in Book 127, pages 47 and 48 of Maps, in the office of the County Recorder of said County. Accepted by State of California, 0, 1953 VII-LA-4-Gndl (1003) Sta. 13 Copied by Rodriguez, Mar. 17, 1954; Cross Referenced by CUSIMANO 9-29-55 Recorded in Book 43647 Page.322, O.R., Jan. 21, 1954; #3253 Grantor: John Andrew Jenkins and Nancy Adeline Jenkins, h/w ~ State of California Grantee: Nature of Conveyance: Grant Deed MM. 190 Date of Conveyance: Nov. 16, 1953 (Purposes not stated) Granted for: All that real property situated in the City of Glendale, County of Los Angeles, State of California, described Description: as follows: Lot 55 of Tract 8132, as shown on map recorded in Book 100 Page 15, of Maps, in the office of the County Recorder of said County. Accepted by State of California, Dec. 1, 1953 Copied by Rodriguez, Mar. 17, 1954; Cross Referenced by CUSIMANO 9-29-55 Recorded in Book 43647 Page 324, 0.R., Jan. 21, 1954; #3254 Victor E. Donatelli and Doris M. Donatelli, h/w Grantor: Grantee: <u>State of California</u> Nature of Conveyance: MM. 190 Grant Deed Date of Conveyance: Dec. 3, 1953 Granted for: (Purpeses not stated) Lot 33 of Tract No. 8132, as shown on map recorded in Book 100, pages 15 and 16 of Maps, in the office of Description: the County Recorder of said County. Accepted by State of California, Dec. 21, 1953 VII-LA-4-Gndl (817) Sta. 52 Copied by Rodriguez, Mar. 17, 1954; Cross Referneced by CUSIMANO 9-29-55

Recorded in Book 43644 Page 198, 0.R., Jan. 21, 1954; #2007 THE PEOPLE OF THE STATE OF CALIFORNIA,) No. 615282 acting by and through the Department ) of Public Works, )final ORDER OF CONDE No. 615282 )final ORDER OF CONDEMNATION

Plaintiff.

Parcel 4

## JACK A. NAZAROFF, et al., Defendants.

F.M. 11675-1

217

NOW, THEREFORE, IT IS HEREBY ORDERED, ADJUDGED AND DECREED that the following described real property be, and it is hereby, condemned, in fee, to become the property of plaintiff for the use and purpose set forth in said complaint, to wit, for freeway purposes, the said real property being situate in the County of Los Angeles, State of California, and more particularly described as follows:

<u>PARCEL 4</u> That portion of Lot 42 in Block A of the Salt Lake Depot Tract No. 2, in the City of Los Angeles, County of Los Angeles, as shown on map recorded in Book 4, page 92 of Maps, in the office of the County Recorder of said County, described as follows:

Beginning at a point in the northerly line of said lot, distant S. 83°00'33" W., 11.91 feet from the northeast corner of said lot; thence along said northerly line N. 83°00'33" E., 11.91 feet to said northeast corner; thence along the easterly line of said lot, S. 2° Ol'11" E., 25.09 feet to the southeast corner of said lot; thence along the southerly line of said lot S. 82°00'22" W 12.60 along the southerly line of said lot, S. 83°00'33" W., 12.60 feet to a curve, concave Westerly, having a radis of 987.50 feet; thence Northerly along said curve, from a tangent which bears N. 1° 25'02" W., through an angle of 0°36'09", a distance of 10.38 feet to the point of tangency thereof with a curve, concave Easterly, having a radius of 172 50 feet: thence Northerly along the last described a radius of 172.50 feet; thence Northerly along the last described curve, through an angle of 4°54°38", an arc distance of 14.78 feet to said point of beginning. TOGETHER with any and all rights of access appurtenant to the

with any and all rights of access appurtenant to the remaining portion of the property of which the above described parcel is a part, in and to the Santa Ana Freeway, provided however, that such remaining property shall abut upon and have access to an alley which will be connected to Kolster Street on the South and 3rd Street on the North.

TOGETHER with all existing improvements which are located partially within and partially outside the boundaries of the above described parcel of land, together with the right and easement to enter upon the owner's remaining lands outside the boundaries of said parcel at any time within 120 days after on Order for Immediate Possession is obtained or 120 days after Final Judgemnt in Con-demnation, for the purposes of removing all of the said existing improvements.

4

Containing 311 square feet. AND IT IS FURTHER ORDERED ADJUDGED AND DECREED that the total sum of meney paid into Court pursuant to Judgment in Condemnation as to the parcel of real property described in plaintiff's complaint as Parcel 4, to wit, the sum of Three Hundred Eight and 69/100 Dollars (\$380.60), shall be paid to defendants Isadore Brownstein and Rebecca Brownstein, an incompetent person, by Isadore Brownstein, her guardian addlitem, as their interest may appear, and the Clerk and Auditor are hereby directed to cause a warrant to be drawn on the County Treasurer for said sum, and the

Tresurer is directed to pay the same. \_\_\_\_\_\_IT IS FURTHER ORDERED, ADJUDGED AND DECREED that all taxes, penalties and costs due and payable to the County of Los Angeles, a body politic and corporate, and all liens, leaseholds, easements and encumbrances of whatsoever kind and nature on the said real property be, and hereby are, cancelled, discharged and extinguished

forever. IT IS FURTHER ORDERED, ADJUDGED AND DECREED that a copy of this order and judgement be filed in the office of the County Recorder of the County of Los Angeles, State of California, and thereupon the

218	
real property as hereinabove described, and all improvements thereon pertaining to the realty, and the title thezeto shall vest inplaintiff in fee. Dated: January 11, 1954. Richards	
Judge of the Superior Court Copied by Rodriguez, Mar.17,1954;Cross Referenced by CUSIMANO 9-29-55	,
•	-
Recorded in Book 43644 Page 204, O.R., Jan. 21, 1954; #2008 THE PEOPLE OF THE STATE OF CALIFORNIA,) acting by and through the Department ) No. 606919 of Public Works,	
vs. Plaintiff, )FINAL ORDER OF CONDEMNATION	•,
GLENN RICHARD MAU, et al., ) Parcel 12 Defendants. ) C.S.B.442-2	
NOW, THEREFORE, IT IS HEREBY ORDERED, ADJUDGED AND DECREED that the following described parcel of real property be, and it is hereby, condemned in fee to become the property of plaintiff for the use and purposes set forth in said complaint and first amendment thereto, to wit, for State highway purposes, the said real property being situated in the County of Los Angeles, State of California, and more particularly described as follows: <u>PARCEL 12:</u> The southerly 15.00 feet of Lot 861 of Tract No. 5568, in the County of Los Angeles, as per map recorded in Book 78, pages 72 and 73 of Maps, of said County. EXCEPTING therefrom all oil, oil rights, minerals, rights, natural gas, natural gas rights, and other hydrocarbons by whatsoever name known, that may be within or under the parcel of land hereinabov	2
described without, however, the right ever to drill, dig or mine therefor, through the surface of said parcel of land. Containing 450 square feet. AND IT IS FURTMER ORBRED That the total sum paid into court Pursuant to judgment as to the parcel of land.	
pursuant to judgment as to the parcel of real property described in plaintiff's complaint and first amendment thereto, to wit, the sum of Two Hundred Two and 50/100 Dollars (\$202.50), shall be paid to defendants The Heirs and Devisees of Helen Mossler, also known as H elen Mossler Collinson, desceased, and all persons claiming by, through and under said decedent, and the County of Los Angeles, a body politic and corporated, as their interests may appear, and the Clerk and Auditor are hereby directed to cause warrants to be drawn on the County Treasurer for said sum, and the Treasurer is directed to pay the same.	
AND IT IS FURTHE R ORDERED that a copy of this order and judgmen be filed in the office of the County Recorder of the County of Los Angeles, State of California, and thereupon the real property, as hereinabove described, together with any and all improvements thereon pertaining to the realty, and the title thereto shall vest in plain- tiff in fee; and shall terminate, cancel and extinguish all taxes, penalties and costs due and payable to the County of Los Angeles, a body politic and corporate, and all liens, leaseholds and en- cumbrances of whatsoever nature on said real property. Dated: January 11, 1954.	
Copied by Rodriguez, Mar.17,1954, Cross Referenced by CUSIMANO 9-29-55	
	9-

 $\overline{}$ 

E-133

Recorded in Book 43648 Page 101, O.R., Jan. 21, 1954; #3233 Grantor: Walter K. Heckert, a married man Grantee: <u>State of California</u> Nature of Conveyance: Grant Deed ( (MM.188) Date of Conveyance: Nov. 20, 1953 Granted for: <u>Public Highway Purposes</u> Granted for: <u>Public Highway Purposes</u> Description: That portion of Lot 20 in Myers and Kulli's Eagle Rock Tract, as shown on map recorded in Book 9, Page 63 of Maps, in the office of the County Recorder of said County, described as follows: Beginning at the most northerly corner of said lot; thence Southeasterly along the northeasterly line thereof, 13.78 foot: theree Westerly in a direct line to a point in the northfeet; thence Westerly in a direct line to a point in the north-westerly line of said lot, distant thereon 4.54 feet Southwesterly from the point of beginning; thence Northeasterly along said north-westerly line to the point of beginning. The grantor understands that the present intention of the grantee is to construct and maintain a public highway on the land herein conveyed in fee. Conditions not copied. Accepted by State of California, Dec. 8, 1953 VII-LA-161-LA (877) Kipling Ave., West of Wiota St. Copied by Romriguez, Mar. 17, 1954; Cross Referenced by WAMOTO 7-26-55 Recorded in Book 43648 Page 110, O.R., Jan. 21, 1954; #3235 Grantor: Cora M. Sailor, a widow State of California Grantee: Nature of Conveyance: Grant Deed M.M. 171 Date of Conveyance: Dec. 2, 1953 Granted for: (Purposes not stated) Lot 12 in Block D of The McCarthy Company's Main St. Moneta Avenue and Figueroa St. Tract, as shown on map recorded in Book 7, Page 8 of Maps, in the office of the County Recorder of said County. Description: Accepted by State of California, Dec. 14, 1953 VII-LA-165-LA-3 (3658) S.S. 53rd St., E. of Figueroa St. Copied by Rodriguez, Mar. 17, 1954; Cross Referenced by Ehnes 6-14-55 Recorded in Book 43648 Page 113, O.R., Jan. 21, 1954; #3236 Grantor: Steve Rivers and Ruth E. Rivers, h/w State of California Grantee: Nature of Conveyance: Grant Deed Date of Conveyance: Nov. 9, 1953 Granted for: (Purposes not stated) M. M. 171 Lot 42 of Ware Moneta Avenue and Figueroa Street Tract, Description: as shown on map recorded in Book 7, Page 81 of Maps, in the office of the County Recorder of said County. Accepted by State of California, Dec. 1, 1953 VII-LA-165-LA-3 (3570) S.S. 50 th St., E. of Figueroa St. Copied by Rodriguez, Mar.17,1954;Cross Referenced by Ehnes 6-14-55

219

220

Recorded in Book 43648 Page 116, O.R., Jan. 21, 1954; #3237 Grantor: Myrtle Rivero, a single woman Grantee: <u>State of California</u> Nature of C onveyance: Grant Deed FM. 11786-2 F.M. 11786-2 Date of Conveyance: Oct. 30, 1953 Granted for: (Purposes not stated) Description: Lot 13 in Block B of Tract No. 10855, as shown on map recorded in Book 188, pages 24 and 25 of Maps, in the office of the County Recorder of said County. Accepted by State of California, Dec. 2, 1953 VII-LA-26-B (552) On Puente Conied by Bodriguez, Mar. 17, 1954; Cross Referenced by Copied by Rodriguez, Mar.17,1954; Cross Referenced by CUSIMANO 9-29-55 Recorded in Book 43648 Page 97, O.R., Jan. 21, 1954; #3238 Grantor: Sophie Williamson and W. O. Williamson, h/w Grantee: <u>State of California</u> Nature of Conveyance: Grant Deed Date of Conveyance: Dec. 3, 1953 Granted for: <u>Public Highway Purposes</u> Description: <u>PARCEL 1:</u> Those portions of Lots 1 and 2 in Block C Description: <u>PARCEL 1:</u> Those portions of Lots 1 and 2 in Block c of the Townsite of Crescenta, as per map recorded in Book 5, pages 574 and 575 of Miscellaneous Records of said County, lying Southwesterly of a line parallel with and distant Northeasterly 50.00 feet. measured at right angles, from the center lineof Foothill Boulevard (formerly Michigan Avenue) 56.00 feet wide, as shown on County Surveyor's Map No. 7597, Sheet 1 on file in the office of the County Surveyor of said County said County. Said County.
<u>PARCEL 2:</u> That portion of said Lot 1, described as follows:
Beginning at the intersection of the northeasterly line of
Parcel 1 above with the westerly line of La Crescenta Avenue, 56.00
fest wide; thence Northerly along said westerly line, 5.00 feet; thence
Southwesterly in a direct line to a point on said northeasterly
line distant Northwesterly thereon 5.00 feet from the point of
beginning; thence Southeasterly along said northeasterly line 5.00
feet to the point of beginning.
The grantor further understands that the present intention of The grantor further understands that the present intention of the grantee is to construct and maintain a public highway on the lands hereby conveyed in fee. Accepted by State of California, Dec. 23, 1953 VII-LA-9-A (691) NW cor. La Crescenta Ave. & Foothill Blvd. Copied by Rodriguez, Mar.17,1954;Cross Referenced by Recorded in Book 43648 Page 160, C.R., Jan. 21, 1954; #3239 The Atchison, Topeka and Santa Fe Railway Company Grantor: Grantee: <u>State of California</u> Nature of Conveyance: Easeme Easement C. S. Date of Conveyance: August 11, 1953 Granted for:, <u>Fublic Highway Furposes</u> Description: <u>PARCEL 1</u>: That portion of the west half of the south-west quarter of Section 28, Township 3 South, Range B-442-2 14 West, in the Rancho Sausal Redondo, as said map is recorded in Book 1, pages 507 and 508 of Patents, in the office of the County Recorder of said County, described as follows: Beginning at the intersection of the south line of said section with the southerly prolongation of the westerly line of the 200-fcct Santa Fe right of way as shown on map of Tract No.5568, recorded in Book 78, pages 72 and 73 of Maps, in the office of said Recorder; thence along said westerly line, N. 0°03'55" E., 71.86 feet to a curve, concave Southerly, having a radius of 3550.00 feet; theme

Easterly along said curve from a tangent which bears N. 87°35'14" E., through an angle of 0°34'10", an arc distance of 35.28 feet; thence tangent, N. 88°09'24" E., 62.29 feet to the point of tangency of this course with a curve concave Southerly, having a radius of 1610.00 feet; thence Easterly along said curve, through an angle of 3°38'50", an arc distance of 102.49 feet to the easterly line of said 200-foot right of way; thence along said easterly line and its southerly prolongation, S. 0°03'55" W., 75.20 feet to the south line of said Section 28; thence along said south line, S. 89°59'45" W., 200.00 feet to the point of beginning.

20.00 feet thereof.
<u>PARCEL 3:</u> Santa Fe hereby ALSO donates and grants to the State an easement for public highway slopes in that portion of the west half of the southwest quarter of said Section 28, described as follows: Beginning at the northwest corner of Parcel 1 above; thence
Easterly along the northerly line of said Parcel 1, a distance of 200.06 feet to the northeast corner of said Parcel 1; thence along the easterly lineof said 200-foot right of way, N. 0003\*55" E., 24.80 feet to a line parallel with and distant 100.00 feet, measured at right angles from the southerly line of said section; thence along said parallel line, S. 89°59'45" W., 10020 feet; thence S. 74°15'06"W"., 103.71 feet to the point of beginning.

Accepted by State of California, Jan. 4, 1954 VII-LA-175-RdoB & A A.T. & S.F. Ry Co. (564) N. of Sta.151+00 (Approx Copied by Rodriguez, Mar.17,1954; Cross Referenced by Ehnes

8-5-55

Recorded in Book 43646 Page 212, 0.R., Jan. 21, 1954; #3240 William E. Clay and Marie M. Clay, h/w Grantor: Grantee: <u>State of California</u> Nature of Conveyance: Grant Deed (MM. 166)Date of Conveyance: Nov. 16, 1953 Granted for: (Purposes not stated) Description:

Lot 5 in Block 3 of Tract No. 11858, as shown on map recorded in Book 220, Pages 43 and 44 of Maps, in the office of the County Recorder of said County. Accepted by State of California, Dec. 1, 1953

VII-LA-167-A (1483) S. Side Summerdale

Copied by Rodriguez, Mar.17,1954; Cross Referenced by WAMOTO 8-18-55

222 Recorded in Book 43647 Page 326, O.R., Jan. 21, 1954; #3255 Grantor: Cesare Marinelli and Margarita Marinelli, also known as Margherita Marinelli, h/w, as j/t State of California Grantee: Nature of Conveyance: Grant Deed MM 190 Date of Conveyance: Nov. 16, 1953 (Purposes not stated) Lot 8 of Tract No. 6811, as shownon map recorded in Book 74, page 40 of Maps, in the office of the County Recorder of said County. Granted for: Description: EXCEPT the northwesterly 125, feet. Accepted by State of California, Dec. 2, 1953 VII-LA-4Gndl (804) Sta. 56 Copied by Rodriguez, Mar. 17, 1954; Cross Referenced by CUSIMANO 9-29-55 Recorded in Book 43647 Page 328, O.R., Jan. 21, 1954; #3256 Grantor: Geraldine Louise Eakin, a married woman, as her separate property Grantee: <u>State of California</u> Nature of Conveyance: Grant I Grant Deed MM 194 Date of Conveyance: Oct. 29, 1953 (Purposes not stated)) Lot 61 of Tract No. 12489, as per map recorded in Book 369, pages 7 to 10 inclusive, of Maps, in the office of the County Recorder of said County. Granted for: Description: Accepted by State of California, Dec. 21, 1953 VII-LA-2-LA-1 (1901) N.side Philiprimm St.Bet. Wilbur Ave. & Yolanda Ave. Copied by Rodrigue z, Mar.17,1954; Cross Referenced by CUSIMANO 9-29-55 Recorded in Book 43647 Page 330, O.R., Jan. 21, 1954; #3257 Grantor: Oliver Edwin Mortrude and Ruth V. Mortrude Grantee: <u>State of California</u> Nature of Conveyance: Grant Deed MM. 194 Date of Conveynance: Oct. 20, 1953 Granted for: (Purposes not stated) Description: Lot 73 of Tract No. 12489 as per map recorded in Book 369, pages 7 to 10 inclusive, of Maps, in the office of the County Recorder of said County. Accepted by State of California, Nov. 6, 1953 VII-LA-2-LA-1 (1883) S. side Martha St.Bet.Wilbur Ave. & Yolanda Ave. Copied by Rodriguez, Mar. 17, 1954; Cross Referenced by CUSIMANO 9-29-55 Recorded in Book 43647 Page 332, O.R., Jan. 21, 1953; #3258 Grantor: Claude McChristian and Clara McChristian, h/w State of California Grantee: Nature of Conveyance: Grant Deed M.M. 172 Date of Connveyance: Oct. 22, 1953 (Purposes not stated) Lot 9 of Tract No. 3467, as shown on map recorded in Book 37, page 93, of Maps, in the office of the County Recorder of said County. Granted for: Descriptin: Accepted by State of California, Nov. 5, 1953 VII-LA-165-LA-3 (4343) N.S.70th St., E. of Figueroa Street Copied by Rodriguez, Mar. 17, 1954; Cross Referenced by Ehnes 6-14-55 E- 13 3

Recorded in Book 43647 Page 334, O.R., Jan. 21, 1954; ##3259 Grantor: R. J. Sturgeon, who acquired title as a single man, and Lona J. Sturgeon, h/w State of California Grantee: Nature of Conveyance: Grantt Deed M.M. 192 Date of Conveyance: Dec. 11, 1953 Granted for: (Purposes not stated) The easterly 70.00 feet of Lot 7 of Tract No. 5135, as shown on map recorded in Book 54, Pages 29 and 30, of Maps, in the office of the County Recorder of said Description: County. Accepted by State of California, Dec. 23, 1953 VII-LA-167-C (2568) N.W. Cor. Mines-Sydney Copied by Rodriguez, Mar. 17, 1954; Cross Referenced by CUSIMANO 9-29-55 Recorded in Book 43647 Pgge 336, O.R., Jan. 21, 1954;#3260 Grantor: Jose P. Martinez and Maria L. Martinez, h/w State of California Grantee: Nature of Conveyance: Grant Deed Date of Conveyance: Oct. 28, 1953 M.M. 172 (Purpo ses not stated) Lot 40+ of Winton & McLeod's Figueroa Street Tract No. Granted for: Description: 5, as shown on map recorded in Book 9, page 68, of Maps, in the office of the County Recorder of said County. Accepted by State of Califrnia, Nov. 10, 1953 VII-IA-165-LA-3 (4329) S.S.69th St., E. of Figueroa St. Copied by Rodriguez, Mar. 17, 1954; Cross Referenced by Ehnes 6-14-55 Recorded in Book 43647 Page 338, O.R., Jan. 21, 1954;#3262 Grantor: Frank S. McKelvey, a widower Grantee: <u>State of California</u> Nature of Convegance: Grant Deed M.M. 171 Date of Conveyance: Nov. 24, 1953 (Purposes not stated) Granted for: Description: Lots 17 and 18 in Block E of The McCarthy Company's Moneta Avenue and Figueroa St. Tract No. 2, as shown on map recorded in Book 7, Page 137 of Maps, in the office of the County Recorder of said County. Accepted by State of California, Dec. 11, 1953 VII-LA-165-LA-3 (3680) N.S. 55th St., E. of Figueroa Copied by Rodriguez, Mar. 17, 1954; Cross Referenced by Ehnes 6-14-55 Recorded in Book 43647 Page 340, O.R., Jan. 21, 1954;#3263 Grantor: John Vernon Jones and Verlene Jones, now h/w, who acquimed title prior to their marriage as John Vernon Jones, a single man, and Verlene Moore, a single woman Grantee: <u>State of California</u> Nature of Conveyance: Grant Deed M.M. 171 Date of Conveyance: Nov. 13, 1953 Granted for: (Purposes not stated) Lot 29 in Block B of Walter's Moneta Ave. and Figueroa St. Tract, as shown on map recorded in Book 7, Page 156 of Maps, in the office of the County Recorder of said Description: County. Accepted by Stateof California, Dec. 8, 1953 VII-LA-165-LA-3 (3614) S.S. 52nd St., E. of Figueroa St. Copied by Rodriguez, Mar.17,1954; Cross Referenced by Ehnes 6-14-55 E-133

ł

224 Recorded in Book 43647 Page 342, O.R., Jan. 21, 1954; #3264 Grantor: Bernard A. Leffler and Laura G. Leffler, h/w State of California Grantee: Nature of Conveyance: Grant Deed MM. 184 Date of Conveyance: Nov. 16, 195 (Purposes not stated) Lot 14 of Tract No. 2547, as shown on map recorded in Book 27, page 15 of Maps, in the office of the Granted for: Description: County Recorder of said County. Accepted by State of California, Dec. 21, 1953 VII-LA-165-LA-2 (5867) Sta. 743+80 - 744+30 Copied by Rodriguez, Mar.17,1954;Cross Referenced by . CUSIMANO 9-30-55 Recorded in Book 43647 Page 344, O.R., Jan. 21, 1954;#3265 A. S. Johnston Drilling Corporation, a/c Grantor: <u>State of California</u> Grantee: (FM. 12400-1) Nature of Conveyance: Grant Deed Date of Conveyance: Grant Deed (FM 12400-1) Date of Conveyance: August 13, 1953 Granted for: <u>Public Highway Purpo ses</u> Description: <u>PARCEL 1:</u> The easterly 59 feet of the southerly 180 feet, measured along the easterly line thereof, of Lot 13 of Tract No. 3218, as per map recorded in Book 33, page 48 of Maps, in the office of the County Recorder of said County. <u>PARCEL 2:</u> An easement for public highway slopes and drainage structure upon, over and across that portion of said Lot 13 described as follows: as follows: A strip of land 10 feet wide, the easterly lineof which is coincident with the westerly line of Parcel 1 above and which extends Northerly from the westerly prolongation of the southerly line of said Parcel 1 to the Westerly prolongation of the northerly line of said Parcel 1. The grantor understands that the present intention of the grantee is to construct and maintain a public highway on the land hereinabove described. Conditions not copied. Accepted by State of California, Dec. 14, 1953 VII-IA-164-A (201) W/side Sta. 152+30 to Sta. 154+15 (Approx.) Copied by Rodriguez, Mar.17,1954, Cross Referenced by IWAMOTO 7-28-55 Recorded in Book 43647 Page 348, O.R., Jan. 21, 1954; #3266 Grantor: A. S. Jonston Drilling Corporation, a/c State of California Grantee: Nature of Conveyance: Quitclaim Deed (FM. 12400-1) Date of Conveyance: August 13, 1953 Public Highway Purposes Granted for: Parcels 1, 2, 3, 4, 5 and 6 and all right, title and interest in and to an easement for public highway <u>slopes</u> upon, over and across Parcels 7, 8, 9, 10, 11, 12 and 13 and in and to an easement for public highway <u>slopes</u> Description: and drainage structure upon, over and across Parcel 14 below: PARCEL L: That portion of Lot 12 of Tract No. 3218, as per map recorded in Book 33, Pages 48 and 49 of Maps, in the office of the County Re-corder of said County, described as follows: Beginning at the northeasterly corner of said lot; thence Westerly along the northerly line of said lot to the westerly line of the easterly 59 feet of said lot; thence Southerly along said westerly line 93.54 feet to the point of tangency thereof with a curve, concave Easterly, having a radius of 5067 feet; thence Southerly along said curve, through an angle of 6°11'34", an arc distance of 547.66 feet to a point on said curve distant Northerly thereon, an arc length of

of 20 feet from the intersection of said curve with the southerly line of said lot; thence Southwesterly in a direct line to a point on said southerly line, distant Westerly thereon 57.19 feet from the southeasterly corner of said lot; thence Easterly along said southerly line to said southeasterly corner; thence Masterly along said the easterly line of said lot to said point of beginning. <u>PARCEL 2:</u> The easterly 59 feet of Lot 13 of said Tract No. 3218. EXCEPPING therefrom the southerly 180 feet thereof, said measurement being along the easterly line of said lot.

÷.

PARCEL 3: That portion of said Lot 13, described as follows: Beginning at the northwesterly corner of Parcel 2 above; thence Westerly along the northerly line of said lot, a distance of 10.00 feet; thence Southeasterly in a direct line to a point on the westerly line of said Parcel 2 distant Southerly thereon 10.00 feet from said point of beginning; thence Northerly along said westerly line to said point of beginning.

PARCEL 4: The easterly 59 feet of Lots 36 and 37 of said Tract No. 3218.

PARCEL 5: That portion of said L ot 36, described as follows: Beginning at the southwesterly corner of Parcel 4 above; th Westerly along the southerly line of said Lot 36 a distance of 10 thence feet; thence Northeasterly in a direct line to a point on the westerly line of Parcel 4 above distant Northerly thereon 10 feet from said southwesterly corner; thence Southerly along said westerly line to said point of beginning.

PARC EL 6: That portion of said Lot 37 described as follows: Beginning at the northwesterly corner of Parcel 4 above; thence Westerly along the northerly line of said Lot 37 a distance of 10 feet; thence Southeasterly in a direct line to a point on the westerly line of said Parcel 4, distant Southerly thereon, 10 feet from said northwesterly corner; thence Northerly along said westerly line to said point of beginning.

PARCEL 7: That portion of said Lot 12, described as follows: A strip of land 5 feet wide the easterly line of which is coincident with the westerly line of Parcel 1 above and which extends Northerly from that certain direct line described in said Parcel 1 to the northerly line of said lot.

PARCEL 8: The westerly 15 feet of the easterly 74 feet of the northerly 460 feet of said Lot 13. EXCEPTING THEREFROM, the westerly 10 feet of the southerly

155 feet thereof.

PARCEL 9: That portion of said Lot 13, described as follows: Beginning at the northwesterly corner of Parcel 8 above; theme Westerly along the northerly line of said Lot 13, a distance of 10 feet; thence Southeasterly in a direct line to a point on the west-erly line of said Parcel 8, distant Southerly thereon 5.feet from said point of beginning; thence Northerly along said westerly line 5 feet to said point of beginning.

PARCEL 10 The wes terly 10 feet of the easier 1, southerly 170 feet of Lot 36 of said Tract No. 3218. EXCEPTING the triangular portion described in Parcel 5 above.

Beginning at the southwesterly corner of Parcel 10 above; thence Westerly, along the southerly line of said Lot, 15 feet; thence Northeasterly in a direct line to a point on the westerly line of said parcel 10 distant Northerly thereon 10 feet from said point of beginning; thence Southerly along said westerly line 10 feet to said point of beginning.

PARCEL 12: The westerly 15 feet of the easterly 74 feet of said 37. Lot

EXCEPTING therefrom the westerly 5 feet of the easterly 74 feet of the northerly 197.89 feet of said lot.

EXCEPTING ALSO that portion included within Parcel 6 above. PARCEL 13: The westerly 5 feet of the easterly 64 feet of the northerly 465 feet of said Lot 36. Except the northerly 60 fe Except the northerly 60 feet of the satherly 205 feet thereof.

226 PARCEL 14: The westerly 5 feet of the easterly 64 feet of the southerly 60 feet of the northerly 320 feet of said Lot 36. Conditions not copied. It is understood that the present intention of the State of California is to construct and maintain a public highway on Parcels 1, 2 and 4 hereinabove described. Accepted by State of California, Dec. 14, 1953 VII-LA-164-A (200-A etc.) Copied by Rodriguez, Mar. 18, 1954; Cross Referenced by IWAMOTO 7-27-55. Recorded in Book 43658 page 189, O.R., January 22, 1954; Grantors: William E. Sluder and Minnie B. Sluder, h/w #3266 State of California Grantee: Nature of Conveyance: Grant Deed MM 192 Date of Conveyance: December 7, 1953 Granted for: (purpose not stated) The south 1 foot of Lot 5 and all of Lot 6 of Tract No. 5135, as shown on map recorded in Book 54 pages 29 and 30 of Maps in the office of the County Recorder Description: of said County. Accepted by State of California, Becember 23, 1953 VII LA 167-C (2548) N.E. cor Mines - Eastern Copied by Cohen, March 18, 1954; Cross Referenced by CUSIMANO 9-30-55 Recorded in Book 43658 Page 195, O.R., Jan. 22, 1954;#3267 Grantor: Thelma Oertle, an unmarried woman Grantee: <u>State of California</u> Nature of Conveyance: Grant Deed MM. 163 Date of Conveyance: Dec. 12, 1953 (Purposes not stated) Lot 22 in Block 1 of Tract No. 10765 as per map re-corded in Book 184 at pages 49 and 50 of Maps, of Granted for: Description: said County. EXCEPTING the northerly 45.00 feet thereof. Accepted by State of California, Jan. 6, 1954 VII-LA-167-B (1929) W. Side Bell Garden at Ludell Copied by Rodriguez, Mar. 18, 1954; Cross Referenced by CUSIMANO 9-30-55 Recorded in Book 43658 Page 205, O.R., Jan. 22, 1954; #3268 Grantor: Virginia E. Bovee, an unmarried woman, who acquired title as a married woman (MM.166) State of Calif rnia Grantee: Nature of Conveyance: Grant Deed Date of Conveyance: Nov. 10, 1953 Granted for: (Purposes not stated) Description: Lot 2 in Block 4 of Tract No. 11858, as shown on map recorded in Book 220, Pages 43 and 44 of Maps, in the office of the County Recorder of said County. Accepted by State of California, Dec. 14, 1953 VII-LA-167-A (1489) N. Side Summerdale Copied by Rodriguez, Mar. 18, 1954; Cross Referenced by IWAMOTO 8-18-55

Recorded in Book 43658 Page 211, O.R., Jan. 22, 1954; #3269 Grantor: Paul A. Kraft and Mae Kraft, h/w Grantee: nState of California Nature of Conveyance: Grant Deed M.M. 172 M. M. 172 Date of Conveyance: Dec. 10, 1953 Granted for: (Purposes not stated) Description: Lot 16 of Tract No. 1429, as shown on map recorded in Book 18, page 156, of Maps, in the office of the County Recorder of said County.
Accepted by State of California, Dec. 30, 1953
VII-LA-165-LA-3 (4375) S.S. 71st. St., E. of Figueroa St.
Copied by Rodriguez, Mar.18, 1954; Cross Referenced by Ehnes 6-14-55 Recorded in Book 43658 Page 214, O.R., Jan. 22, 1953; #3270 Grantor: Otto Merbach and Alma E. Merbach, h/w 4 M.M. 172 Grantee: State of California Nature of Conveyance: Grant Deed Date of Conveyance: Nov. 13, 1953 Granted for: (Purp. not stated) Description: Lot 20 of Winton & McLeod's Figueroa Street Tract No. Granted for: (Purp. not stated) 6 as shown on map recorded in Book 9, Page 65 of Maps, in the office of the County Recorder of said County. Accepted by State of California, Dec. 2, 1953 VII-LA-165-LA-3 (4358) S.S. 70th St. E. of Figueroa St. Copied by Rodriguez, Mar. 18, 1954; Cross Referenced by Ehnes 6-14-55 Ĩ. Recorded in Book 43658 Page 217, O.R., Jan. 22, 1954; #3271 Grantor: Fred G. Willey and Garnett Willey, also known as Garnet M. Willey, h/w Grantee: <u>State of California</u> ι. Grantee: <u>State of California</u> Nature of Conveyance: Grant Deed M.M. 172 Date of Conveyance: Nov. 10, 1953 Granted for: (Purposes not stated) Description: Lot 6 of Tract No. 3467, as shown on map recorded in Book 37, page 93, of Maps, in the office of the County Recorder of said County. Accepted by State of California, Dec. 11, 1953 VII\_LA-165-LA-3 (4346) N.S. 70th St. E. of Figueroa St. Conjed by Bodriguez.Mar.18.1954:Cross Referenced by Ehnes Copied by Rodriguez, Mar. 18, 1954; Cross Referenced by Ehnes 6-14-55 ... . Recorded in Book 43658 Page 219, O.R., Jan. 22, 1959; #3272 Grantor: Rev. William W. Farney, also known as William W. Farney . • : Grantee: <u>State of Califronia</u> Nature of Conveyance: Grant Deed M.M. 172 Date of Conveyance: Oct. 29, 1953 Date of Conveyance: Oct. 29, 1993 Granted for: (Purposes not stated) Description: Lot 11 of Tract No. 3467, as shown on map recorded in Book 37, page 93, of Maps, in the office of the County Recorder of said county. Accepted by State of California, Dec. 30, 1953 VII-LA-165-LA-3 (4341) N.S. 70th St., E.of Figueroa St. Copied by Rodriguez, Mar.18, 1954; Cross Referenced by Ehnes 6-14-55

7

E-133

228

Recorded in Book 43658 Page 228, O.R., Jan. 22, 1954; #3273 Michael C. Dwaileebe, an unmarried man Grantor: State of California Grantee: Nature of Conveyance: Grant Deed M.M. 172 Date of Conveyance: Dec. 8, 1953 Granted for: (Purposes not stated) Lot 226 of Winton & McLeod's Figueroa Street Tract No. Description: 5, as shown on map recorded in Book 9, page 68, of Maps, in the office of the County Recorder of said County. Accepted by State of California, Dec. 30, 1953 VII-LA-165-LA-3 (4284) S.S. 67th St. E. of Figueroa Street Copied by Rodriguez, Mar.18, 1954; Gross Referenced by Ehnes 6-14-55 Recorded in Book 43657 Page 178, O.R., Jan. 22, 1954; #3274 Grantor: Ranson Munley and Willie Nunley, h/w; Theresa Bailey and Lawrence D. Bailey, wife and husband and Lillian Johnson Jackson, a married woman, who acquired title as Lillian Johnson a single woman <u>State of California</u> Grantee: Nature of Conveyance: Grant Deed M.M. 171 Date of Conveyance: November 16, 1953 Granted for: (purpose not stated) Description: Lot 12 in Block C of Walter's Moneta Ave. and Figueroa St. Tract, as shown on map recorded in Book 7, Page 156 of Maps, in the office of the County Recorder of said County. Accepted by State of California, Dec. 8, 1953 VII-LA-165-LA-3 (3635) S.S. 52nd Pl. E. of Figueroa Copied by Rodriguez, Mar. 18, 1954; Cross Referenced by Ehnes 6-14-55 Recorded in Book 43657 Page 182, O.R., Jan. 22, 1954; #3275 Grantor: Bueford Jones and Floreda Jones, h/w, asj/t State of California Grantee: Nature of Conveyance: Grant Deed Date of Conveyance: Nov. 6, 1953 M. M. 171 (Purposes not stated) Lot 43 of Ware Moneta Avenue and Figueroa Street Tract, as shown on map recorded in Book 7, Page 81 of Maps, in the office of the County Recorder of said Granted for: Description: County. Accepted by State of California, Nov. 24, 1953 VII-LA-165-LA-3 (3569) S.S.50th St., E. of Figueroa St. Copied by Rodriguez, Mar.18,1954; Cross Referenced by Ehnes 6-14-55 Recorded in Book 43657 Page 158, O.R., Jan. 22, 1954; #3276 Grantor: Frances N. Fannan and Wilma V. Fannan, sisters Grantee: <u>State of California</u> Nature of Conveyance: Grant Deed M.M. 171 Date of Conveyance: oct. 30, 1953 Granted for: (Purposes not stated) The east 40 feet of Lot 58 of Ware Moneta Avenue and Description: Figueroa Street Tract, as shown on map recorded in Book 13, Page 135 of Maps, in the office of the County Re-corder of said County. Accepted by State of California, Nov. 16, 1953 VII\_LA-165-LA-3 (3547) S.S.49th St., E. of Figueroa Copied by Rodriguez, Mar. 18, 1954; Cross Referenced by Ehnes 6-14-55

Recorded in Book 43658 page 248, 0.R., January 22, 1954; #3277 Middle South Development Co., a corporation Grantor: Grantee: <u>State of California</u>

(FM. 12400-1)

Nature of Conveyance: Grant Deed.

Date of Conveyance: December 4, 1953 Granted for: <u>Public Highway Purposes</u> Description: <u>PARCEL 1</u>: The westerly 25 feet of the southerly 165 feet of the northerly 190 feet of Lot 17 of Tract No. 3458 as per map recorded in Book 37 page 95 of Maps in the office of the County Recorder of said County.

<u>PARCEL 2</u>: That portion of said Lot 17, described as follows: Be-ginning at the northeasterly corner of Parcel 1 above; thence PARCEL 2: Easterly along the easterly prolongation of the northerly line of said Parcel 1, a distance of 10 feet; thence southwesterly in a direct line to a point on the easterly line of Parcel 1 above dis-tant Southerly thereon 10 feet from said northeasterly corner of Parcel 1; thence northerly along said easterly line to said point of beginning.

<u>PARCEL 3</u>: An easement for public highway slopes upon, over and across that portion of said Lot 17, described as follows: A strip of land 5 feet wide, the westerly line of which is coincident with the easterly line of Parcel 1 above and which extends northerly from the easterly prolongation of the southerly line of Parcel 1 to that certain course described in Parcel 2 above **as** being a direct line.

Conditions not copied

The grantor understands that the present intention of the grantee is to construct and maintain a public highway on the land hereinabove described.

(other conditions not copied)

Accepted by State of California, December 23, 1953 VII LA 164-Tor (252) S.E.corner Garnet St. & Hawthorne Ave. Copied by Cohen, March 18, 1954; Cross Referenced by WAMOTO 7-26-55

Recorded in Book 43658 page 233, O.R., January 22, 1954; #3279 Grantor: Wilbur Woodside, an unmarried man and Ethel Woodside

an unmarried woman who acquired title as husband and wife <u>State of California</u> Grantee:

Nature of Conveyance: Grant Deed M. M. 133 Date of Coneyance: Dctober 12, 1953

(purpose not stated) Granted for: Lot 46 of Washington Park as shown onmap recorded in Book 11 pages 74 and 75 of Maps in the office of the County Recorder of said County. Description:

Accepted by State of California, November 5, 1953 VII LA.162-LA (275) W.side of Avenue 36 S. of Marguerite St. Copied by Cohen, March 18, 1954; Cross Referenced by Ehnes

1-28-55

Recorded in Book 43658 page 254, O.R., January 22, 1954; #3280 Grantor: Nora E. Perkins, a married woman dealing with my separate property and Harold J. Perkins, her husband Grantee: <u>State of California</u> Nature of Conveyance: Grant 1 Nature of Conveyance: Grant Deed Date of Conveyance: October 29, 1953 MM. 245 (purpose not stated) The north 133.77 feet of the east 45.00 feet and the Granted for: Description: west 39.89 feet of the south 44.00 feet of the north 133.77 feet of Lot 2, and the south 44.00 feet of the north 133.77 feet of Lot 1, both in Block 74 of

230 Lawndale Acres, Sheet No. 3 as per map recorded in Book 18 page 128 of Maps in the office of the County Recorder of said County. Accepted by State of California, November 27, 1953 VII LA 158-C (6824) Bet. 155th St. & 156th St. Copied by Cohen, March 18, 1954; Cross Referenced by CUSIMANO 9-30-55 Recorded in Book 43658 page 238, O.R., January 22, 1954; #3281 Grantors: Claude J. Hough and Charlotte A. Hough, h/w Grantee: <u>State of California</u> Nature of Conveyance: Grant Deed Date of Conveyance: October 31, 1953 (FM. 11786-1) Granted for: (purpose not stated) Lot 21 in Block B of Tract No. 11007 as shown on map recorded in Book 193 pages 22 and 23 of Maps in the office of the County Recorder of said County. Description: EXCEPTING the northwesterly 100.00 feet thereof. (conditions not copied) Accepted by State of California, November 24, 1953 VII LA 26-B (634) On Baldwin Park Blvd. Copied by Cohen, March 18, 1954; Cross Referenced by IWAMOTO 8-15-55. Recorded in Book 43658 page 241, 0.R., January 22, 1954; Grantor: Arthur D. Belt and J. Mildred Belt, h/w #3282 Grantee: <u>State of California</u> Nature of Conveyance: Grant Deed F.M. 10575 Date of Conveyance: November 6, 1953 Public Highway That portion of Lot 4 in Block "L" Townsite of Granted for: Description: Crescenta, as per map recorded in Book 5 pages 574 and 575 of Miscellaneous Records of said County, conveyed to Arthur D. Belt, et ux., by deed recorded in Book 28853 page 335 of Official Records of said County, lying northeasterly of a line parallel with and distant southwesterly 50.00 feet, measured at right angles from the center line of Foothill Boulevard (formerly Michigan Avenue) 66.00 feet wide as shown on County Surveyoris Map No. 7507 Sheet 1 on file in the office of the County Surveyor's Map No. 7997 Sheet 1 on file in the office of the County Surveyor of said County. The grantor further understands that Accepted by State of California, December 2, 1953 the present VII LA 9 A (684) SW/S Sta. 640 + 50 to Sta. 640 + 75 (approx.)  $\neq$ . intention of the grantee is to construct and maintain a public high-way on the lands hereby conveyed in fee. Copied by Cohen, March 18, 1954; Cross Referenced by Ehnes 8-4-55 Recorded in Book 43657 page 184, O.R., January 22, 1954; #3283 Grantor: D. Jerome Irvin, also known as D. J. Irvin and Shirley E. Irvin, also known as Shirley Irvin, h/w State of California Grantee: Nature of Conveyance: Grant Deed Date of onveyance: November 11, 1953 (purpose not stated) Granted for: Lot 12 in Block B of Tract No. 7886, as shown on map recorded in Book 127 pages 47 and 48 of Maps in the office of the County Recorder of said County. Description: (conditions Not Coded) Accepted by State of California, December 7, 1953 VII LA 4-Gndl (1005) Sta. 12 Cqied by Cohen, March 18, 1954; Cross Referenced by

Recorded in Book 43658 page 245, O.R., January 22, 1954; #3285 Grantor: Philip G. Kneller surviving spouse of Hilda M. Kneller also known as Hilda M. Cook <u>State of California</u> Grantee: Nature of Conveyance: Grant Deed F.M.12401-3 Date of Conveyance: October 27, 1953 Granted for: (purpose not stated) Description: Lot 150 Tract No. 6216 as shown on a map recorded in Book 109 pages 47 to 50 inclusive of Maps records of said County. (Conditions Not Copied) Description: Accepted by State of California, November 24, 1953 VII IA 4-F (153) Copied by Cohen, March 18, 1954; Cross Referenced by CUSIMANO 9-30-55 Recorded in Book 43680 Page 125, O.R., January 26,1954; #2190 Martha Hosking, administratrix with the will annexed of the Grantor: estate of Charles A. Lambrecht, deceased, pursuant to an order of the Supreme Court of the State of California in and for the County of Contra Costa State of California Grantee: M.M. 211 . Nature of Conveyance: Easement Date of Conveyance: Devember 3.,1953 Granted for: Public Highway Purposes The southerly 20.00 feet of the westerly 100.00 feet Description: of Lot 4 of La Fresna Tract, City of Torrance, Los Angeles County, State of California, as per map re-corded in Book 6 Page 54 of Maps. CONDITIONS NOT Grantor further understands that the COPIED present intention of the Grantee is to construct and maintain a public Highway on the lands hereby conveyed in fee. Accepted by State of California, December 14,1953 Copied by Remey, Mar. 19, 1954; Cross referenced by Ehnes 8-8-55 Recorded in Book 43678 Page 198, O.R., January 26,1954; #2200 Alfred A. Milone, a widower Grantor: State of California Grantee: Nature of Conveyance: Grant Deed MM. 132 Date of Conveyance: November 18,1953 (Purpose not stated) All that part of the Town of Minneapolis, known as Granted for: Description: the Lindley Tract, as per map showing vacation of certain streets, recorded in Book 53, page 55 of Miscellaneous Resords of said County, described as follows: Beginning at a point in the southwesterly line of Parcel "B" as described in the deed from Los Angeles Trust line of Farcel "B" as described in the deed from Los Angeles Trust & Savings Bank to Justin W. Dickinson, recorded in Book 1116 at page 196 of Official Records of said County, distant S.43°29'55" E., 240 feet from the most easterly corner of Lot 13 in Block "D", of Tract No. 5037, as per map recorded in Book 53 at page 19 of Maps, of said County; thence S.46°30'05" W., 119.94 feet; thence S.43°29' 55" E., 40 feet; thence N.46°30'05" E., 119.94 feet to said south-westerly line of Parcel "B"; thence N.43°29'55" W., 40 feet to the point of beginning. Said parcel of land is shown as Parcel No.36 on a Licensed Surveyor's Map filed in Book 12 at page 8 of Record on a Licensed Surveyor's Map filed in Book 12 at page 8 of Record of Surveys of said County. Accepted by State of California, December 14,1953 VII-LA-162-LA (46) Perlita Ave., E. of Fletcher Drive Copied by Remey, Mar. 19, 1954; Cross referenced by CUSIMANO 9-30-55 **E-133** 

232 Recorded in Book 43674 Page 209, O.R., January 26,1954; #2201 K.W.Fessler, a single man Grantor: State of California Grantee: (MM. 202). Nature of Conveyance: Grant Deed Date of Conveyance: November 17,1953 Granted for: (Purpose not stated) PARCEL 1: Lot 2 in Block A of Tract No.10770, as shown on map recorded in Book 185, pages 28 and 29, of Maps, in the office of the County Recorder of said County. PARCEL 2: That portion of Lot 7 in said Block A, de-Description: PARCEL 2: That portion of Lot 7 in said Block A, de-scribed as follows: Beginning at the most westerly corner of said Lot 7; thence Easterly, along the southerly line of said Lot 7, a distance of 132.84 feet to the northeasterly corner of Lot 2 in said Block; thence northwesterly in a direct line to a point in the westerly line of said Lot 7, distant Northerly thereon 71.89 feet from said point of beginning; thence Southerly, along said westerly line, 71.89 feet to said point of beginning. Accepted by State of California, December 7,1953 VII-LA-26-E (1673) E.of Gilman Copied by Remey, Mar. 19,1954; Cross referenced by INAMOTO 8-15-55 Recorded in Book 43674, Page 212, O.R., January 26,1954; #2202 Grantor: Standard Oil Company of California Grantee: State of California Record france: State of California QC. of Louis Rights Nature of Conveyance: Quitclaim Deed Date of Conveyance: October 13,1953 Granted for: (Purpose not stated) Description: Ald right, title and interest, created by Lease dated January 4,1937, between Leland C.McAuley and the undersigned, in and to all that real property in the County of Los Angeles, State of California, described as: That portion of Lot 31, Block 16, Flintridge, Sheet No. 6, including a portion of Highland Drive as vacated by a resolution of the Board of Supervisors of said County, recorded in Book 13322, page 313, of Official Becords of said County, described as follows: of the Board of Supervisors of said County, recorded in Book 13322, page 313, of Official Records of said County, described as follows: Beginning at the westerly terminus of the curve in the northerly line of Highland Drive, 50 feet wide, which has a radius of 10 feet and a length of 24.79 feet, as shown on map filed in case no.374550, Superior Court; thence S.85°35'00" W., along the northerly line of said Highland Drive, a distance of 115.00 feet to a point; thence at right angles to said last mentioned course N.4°25'00" W., a distance of 39.64 feet to a point; thence N.20°16'00" E., a distance of 39.64 feet to a point. in the southwesterly line of La Canada Verdugo Road. feet to a point, in the southwesterly line of La Canada Verdugo Road, as described in the decree of condemnation in said Case No. 374550 Superior Court, said decree being recorded in Book 13962, page 339, of Official Records of said County; thence along said southwesterly line S.69°44'00" E., a distance of 43.41 feet to the beginning of a curve concave to the Southwest and having a radius of 330 feet; thence Southeasterly along said last mentioned curve through an angle of 13°16'20" a distance of 76.44 feet to the beginning of the first mentioned curve concave to the West and having a radius of 10 feet; thence Southerly along said curve through an angle of 142°02'40" a distance of 24.79 feet to the point of beginning. Accepted by State of California, December 2,1953 VII\_LA\_9\_B (925\_B) Copied by Remey, Mar. 19, 1954; Cross referenced by OGAWA 12-9-54

Recorded in Book 43674 Page 215, O.R., January 26,1954; #2203 Grantor: Leland C.McAuley, a married man who acquired title as a single man

State of California Grantee:

Nature of Conveyance: Grant Deed MM 227 Date of Conveyance: September 24,1953

Granted for: (Purpose not stated) Description:

Those portions of Lot 31 in Block 16 of Flintridge, as per map recorded in Book 26, page 23, et seq., of Maps, of said County and of Highkand Drive, as shown on said map of Flintridge, vacated by Order of the Board of Supervisors of said County by Resolution recorded of Supervisors of said County by Resolution recorded in Book 278, page 56 of Miscellaneous Remords of said County and in Book 3850, page 261, Official Records of said County, described as a whole as follows: Beginning at a point in the northerly line of Highland Drive as shown on the map of Tract No.6739, recorded in Book 101, page 96 et seq., of Map records, distant Westerly thereon 35.87 feet from the westerly extremity of that course of said north-erly line shown on said map as  $3.85^{\circ}49'00"$  W., 59.94 feet; thence N.6°07'10" W., 26.67 feet, more or less, to a point in the southerly line of Lot 5 in Block 13, as shown on said map of Flintridge, distant Westerly thereon 23 feet from the westerly extremity of that course of said southerly line shown on said map as  $3.70^{\circ}53'$  W., 90.91 feet: thence Northeasterly along said southerly line and along 90.91 feet; thence Northeasterly along said southerly line and along the southeasterly line of said Lot 5 to the southwesterly line and along the land sought to be condemned for the opening and widening of La Canada Verdugo Road in Case No.374550, as described in the notice of action recorded in Book 12814, page 200, of Official Records of said County; thence along said southwesterly line S.69°44'00" E., 152.66 feet to the beginning of a tangent curve concave Southwesterly and having a radius of 330 feet; thence Southeasterly along said curve 66.78 feet to the most southerly corner of said land described in said notice of action and the most northerly corner of the land described in Resolution of Vacation of a portion of Highland Drive by said Board of Supervisors, recorded as Instrument No.906 on May 3,1935; thence along the northerly line of the land described in said Resolution, continuing along said curve of 330 feet radius Southeasterly 9.66 feet to the beginning of a tangent curve concave Westerly having a radius of 10 feet; thence Southerly along said curve 24.79 feet to its point of tangency in a line which is parallel with and distant 50.00 feet Northerly, measured at right angles, from that course having a bearing of N.85°35'00" E., and a length of 297.90 feet in the southerly line of said Highland Drive, as described in the deed to said County, recorded in Book 12513, page 315, of Official Records of said County; thence S.85°35'00" W., along said parallel line 300.48 feet to the most westerly corner of the land de-scribed in last mentioned resolution, in the northerly line of said Highland Drive, as shown on the map of said Tract No.6739; thence Westerly along said northerly line 95.87 feet to the point of beginning.

Accepted by State of California, December 2,1953 VII\_LA\_9\_B (925) At Verdugo Road and Highland Drive VII-LA-9-B (925) At very up to an and the second by OGAWA Copied by Remey, Mar. 19, 1954; Cross referenced by OGAWA 12-9-54

Recorded in Book 43674 Page 218, O.R., January 26,1954; #2204 Grantor: Richard L.Davis and Helen D.Davis, h/w State of California Grantee: Nature of Conveyance: Grant Deed MM 190 Date of Conveyance: November 4,1953 (Purpose not stated) Granted for: Lot 8 in Block B of Tract No.9915, as shown on map re-corded in Book 140, pages 2 and 3 of Maps, in the office of the County Recorder of said County. Description:

Accepted by State of Calif. Dec. 2, 1953

VII\_LA\_4\_Gndl (1012) Sta.10+50

Copied by Remey, Mar. 19, 1954; Cross referenced by CUSIMANO 9-30-55 **E-1**33

Recorded in Book 43677 Page b28, O.R., January 26,1954; #2251 THE PEOPLE OF THE STATE OF CALIFORNIA, acting by and through the Department of No. 611351 Public Works, Parcel 9 Plaintiff, ORDER OF CONDEMNATION ¥8. FINAL WINIFRED L. STRICKLER, et al., Defendants F.M. 12410 NOW, THEREFORE, IT IS HEREBY ORDERED, ADJUDGED AND DECREED that the following described parcel of real property be and it is hereby condemned in fee to become the property of plaintiff for the use and purposes set forth in said complaint, to wit, for State Highway purposes, the said real property being situate in the County of Los Angeles, State of California, and more particularly described as follows: PARCEL 9 Those portions of Lots 8, 9 and 10 in Block 5 of Arcadia Tract, in the City of Santa Monica, County of Los Angeles, as per map recorded in Book 16, page 96 of Miscellaneous Records of said County, described as follows: Beginning at the most easterly corner of said Lot 10; thence along the southeasterly line of said lot, S.54°22'10" W., 30.37 feet; thence N.3°55'40" E., 12.73 feet to a line parallel with and distant 20 feet Southwesterly, measured at right angles, from the portheasterly line of said Lots 8, 9 and 10; thence along from the northeasterly line of said Lots 8, 9 and 10; thence along said parallel line N.46°30'50" W., 134.78 feet to a point in the northwesterly line of said Lot 8; thence along said northwesterly line N.54°22'10" E., 20.37 feet to the most northerly corner of said Lot 8; thence along the said northeasterly line S.46°30'50" E., 144.78 feet to the point of beginning. Containing 3000 square feet. CONDITIONS NOT COPIED Dated: January 19,1954. Richards Judge of the Superior Court Copied by Remey, Mar. 19, 1954; Cross referenced by CUSIMANO 9-30-55 Recorded in Book 43674 Page 220, D.R., Janaary 26,1954; #2205 Grantor: William Fritzen and Gertrude Fritzen, h/w State of California Grantee: Nature of Conveyance: Grant Deed Date of Conveyance: November 24,1953 M.M. 190 Granted for: (Purpose not stated) Description: Lot 9 of Tract No.8132, as shown on map recorded in Book 100, pages 15 and 16, of Maps, in the office of the County Recorder of said County. Accepted by State of California, December 11,1953 VII\_LA\_4\_Gndl (811) Sta. 55 Copied by Remey, Mar. 19, 1954; Cross referenced by CUSIMANO 9-30-55

**E-1**33\_

Recorded in Book 43678 Page 180, O. R., Jan. 26, 1954; #2191 Grantor: Loyd McDonald and Maggie D. McDonald, h/w; Floyd McDonald and Ruth E. McDonald, h/w; Martin Van Ert and Claudia R. Van Ert, h/w Grantee: <u>State of California</u> Nature of Conveyance: Grant Deed C.5.8963-1 Date of Conveyance: October 21, 1953 <u>Public Highway Purposes</u> <u>PARCEL 1:</u> The northerly 17.00 feet of Lot 7 of the Subdivision of the northerly half of the northwesterly quarter of Section 32, T. 2 S., R. 14 W., S.B.M., Granted for: Description: as shown on the map recorded in Book 36, page 3 of Miscellaneous Records of said County. <u>PARCEL 2:</u> That portion of said Lot 7, described as follows: Beginning at the intersection of the easterly line of said Lot 7

and the southerly line of said northerly 17.00 feet, mentioned in Parcel 1 above; thence along said easterly line S. 0° 03' 05" E., 10.00 feet; thence in a direct line, northwesterly to a point on said southerly line distant S. 89° 57' 30" W., 10.00 feet from said point of beginning; thence along said southerly line N. 89° 57' 30" E., 10.00 feet to said point of beginning. The grantor further understands that the present intention

of the grantee is to construct and maintain a public highway on the Lands hereby conveyed in fee. Conditions not copied. Accepted by State of California, Nov. 27, 1953 VII--LA-174-A (4) Isis & Manchester Copied by Willett, Mar. 18, 1954; Cross Referenced by CUSIMANO 9-30-55

Recorded in Book 43678 Page 185, O.R., Jan. 26, 1954; #2193 Grantor: Roger M. Wilson and Sadie Wilson, h/w Grantee: <u>State of California</u> Nature of Conveyance: Grant Deed Date of Conveyance: Oct. 26, 1953 Granted for: (Purpose not stated) Granted for: Description: Lot 7 in Block 3 of Tract No. 11858, as shown on map recorded in Book 220, Pages 43 and 44 of Maps, in the office of the County Recorder of said County. Accepted by State of California, Nov. 10, 1953 VII-LA-167-A (1481) S. Side Summerdale

Copied by Willett, Mar. 18, 1954; Cross Referenced by

MM 166 DCA 10-8-54

Recorded in Book 43678 Page 183, O.R., Jan. 26, 1954; #2194 Grantor: Sellie Herring and Lola P. Herring, h/w Grantee: <u>State of California</u> Nature of Conveyance: Grant Deed Date of Conveyance: Nov. 16, 1953 (Purpose not stated) Lot 14 of Tract No. 1429 City of Los Angeles, County of Los Angeles, State of California as per map recorded in Book 18 Page 156 of Maps. Granted for: Description:

236

Recorded in Book 43678 Page 187, O. R., Jan. 26, 1954; #2195 Grantor: Esther E. Nichols and Anna Lee Nichols, both single woman Grantee: <u>State of California</u> Nature of Conveyance: Grant Deed Date of Conveyance: November 17, Granted for: (Purpose not stated 1953 Date of Conveyance: November 17, 1953 Granted for: (Purpose not stated) Description: Lot 33 of Tract No. 3467, as shown on map recorded in Book 37, page 93, of Maps, in the office of the County Recorder of said County. Accepted by State of California, Dec. 1, 1953 VII-LA-165-LA-3 (4369) N.S. 71st Street E. of Figueroa Street Copied by Willett, Mar. 18, 1954; Cross Referenced by MM172 MM172 DCA 10-8-55 Recorded in Book 43678 Page 189, O. R., Jan. 26, 1954; Grantor: Luther Carroll Ranney, an unmarried man #2196 Grantee: <u>State of California</u> Nature of Conveyance: Grant Deed Date of Conveyance: November 17, 1953 Date of Conveyance: November 17, 1993 Granted for: (Purpose not stated) Description: Lot 14 of Tract No. 3467, as shown on map recorded in Book 37, page 93, of Maps, in the office of the County Recorder of said County. Accepted by State of California, December 30, 1953 VII-LA-165-LA-3 (4352) S.S. 70th Street E. of Figueroa Street Copied by Willett, Mar. 19, 1954; Cross Referenced by MMUT2 DCA 10-8-54 MM172 DCA 10-8-54 Recorded in Book 43678 Page 191, O. R., Jan. 26, 1954; Grantor: Alfred D. Merritt and Geneva G. Merritt, h/w #2197 Grantee: <u>State of California</u> Nature of Conveyance: Grant Deed Date of Conveyance: October 26, 1953 Granted for: (Purpose not stated) Description: Lot 8 of Tract No. 3467, as shown on map recorded in Book 37, page 93, of Maps, in the office of the County Recorder of said County. Accepted by State of California, November 5, 1953 VII-LA-165-LA-3 (4344) N.S. 70th St., E. of Figueroa Street Copied by Willett, Mar. 19, 1954; Cross Referenced by MM 172 DCA 10-8-54 Recorded in Book 43678 Page 194, O.R., Jan. 26, 1954; #2198 Grantor: Ernest Mason and Katherine O. Mason, h/w; Wilbur Mason and Eugenia C. Mason, h/w; and Emily Hickman, also known as Emily Mason, and Richard E. Hickman, wife and husband Grantee: <u>State of California</u> Nature of Conveyance: Grant Deed Date of Conveyance: November 12, 1953 (Purpose not stated) Lot 14 in Block C of Walter's Moneta Ave. and Figueroa St. Tract as shown on map recorded in Book 7, Page 156 of Maps, in the office of the County Recorder of said Granted for: Description: County. Accepted by State of California, Dec. 1st, 1953 VII-LA-165--LA-3 (3633) S.S. 52nd Pl. E. of Figueroa Copied by Willett, Mar. 19, 1954; Cross Referenced by MM171 DCA 10-8-54

• •	
	Recorded in Book 43678 Page 196, O. R., Jan. 26, 1954; #2199 Grantor: Tom Tsuneki Sasahara, and Hama Sasahara, h/w
	Grantee: State of California
	Nature of Conveyance: Grant Deed Date of Conveyance: October 30, 1953
	Granted for: <u>Freeway Purpo</u> ses
	Description: That portion of Lot 3 of the San Pedro Rancho as shown on map recorded in Book 59, pages 15 and 16
	OI MISCELLANEOUS RECORDS. In the office of the
•	County Recorder of said County, described as follows: Beginning at a point in the east line of said lot,
	distant thereon S. 2° 00' 21" E., 918.41 feet from the northeast
	corner of said lot; thence along said east line, N. 2° 00' 21" W., 738.41 feet; thence parallel to the north line of said lot,
	5. 00° 00' 09" W., 25.04 feet: thence S. 0°2917" W 739 11 foot.
-	thence parallel, to said north line, N. 88° 00' 09" E., 57.21 feet to the point of beginning, EXCEPTING the South 323.41 feet thereof.
	This conveyance is made for the purposes of a freeway.a Conditions not copied.
	Accepted by State of California, December 14, 1953 VIILA-165-LA-2 (5904) 723#85 - 728#00
	VIILA-165-LA-2 (5904) 723#85 - 728#00 Copied by Willett, Mar. 19, 1954; Cross Referenced by
	MM IBA DCA 10-8-54
•	
	Recorded in Book 43677 Page 131, O.R., January 26,1954; #2252
•	THE PEOPLE OF THE STATE OF CALIFORNIA, )
	acting by and through the Department ) No.602932 of Public Works, M.M. 150
•	Plaintiff, Parcel 6
	LOIS J. MASON, as Trustee, et al.,
	Defendants)
	NOW, THEREFORE, IT IS HEREBY ORDERED, ADJUDGED AND DECREED that
,	the following described real property be, and it is hereby, condemned,
,	in fee, to become the property of plaintiff for the use and purpose set forth in said complaint, to wit, for freeway purposes, the said
	real property being situate in the County of Los Angeles, State of California, and more particularly described as follows:
• ·	PARCEL 6 Lot 2 of the Wm.J.Kitts Home Tract No.1, in the City of
-	Los Angeles, County of Los Angeles, as per map recorded in Book 4, nage 66 of Mana, of said County, Containing 6800 square feet.
	page 66 of Maps, of said County. Containing 6800 square feet. CONDITIONS NOT COPIED
	Richards 18,1954
	Judge of the Superior Court
-	Copied by Remey, Mar. 19, 1954; Cross referenced by Ehnes
	5-20-55
	Recorded in Book 43680 Fage 152, O.R., January 26,1954; #3234
	Grantor: Caroline M. Thomas, formerly known as Caroline Giovinette,
	and Fred M. Thomas, wife and husband Grantee: State of California
	Nature of Conveyance: Grant Deed
	Date of Conveyance: November 18,1953 Granted for: (Purpose not stated)
	Description: Lot 208 of Tract No. 5135, as per map recorded in Book 54, pages 29 and 30 of Maps, in the office of the
	County Recorder of said County.
	Accepted by State of California, December 14,1953
	VTI_IA_167_C (2523) W side Sydney
	VII_LA_167_C (2523) W.side Sydney Copied by Remey, Mar.19,1954; Cross referenced by
	Copied by Remey, Mar. 19, 1954; Cross referenced by MM127 DCA 10-8-54
	Copied by Remey, Mar. 19, 1954; Cross referenced by

V

238

Recorded in Book 43680 Page 154, O.R., January 26,1954; #3235 Grantor: Joseph O.Gondry and Margaret H.Gondry, h/w State of California Grantee: Nature of Conveyance: Grant Deed Date of Conveyance: December 10,1953 (Purpose not stated) Lot 31 in Block 3 of Tract No.11858, as shown on map recorded in Book 220, Pages 43 and 44 of Maps, in Granted for: Description: the office of the County Recorder of said County. Accepted by State of California, December 30,1953 VII\_LA\_167\_A\_ (1467) Rosecrans\_El Segundo Blvd. Copied by Remey, Mar. 19, 1954; Cross referenced by MM 166 DCA 10-8-54 Recorded in Book 43680 Page 156, O.R., January 26,1954; #3237 Florence A. Pomfret, a widow Grantor: Grantor: Florence A.rom Fet, a widow Grantee: <u>State of California</u> Nature of Conveyance: Grant Deed Date of Conveyance: December 22,1953 Granted for: (Purpose not stated) Description: Lot 23 of Peckham's Moneta Avenue Square No.2, as shown on map recorded in Book 10, page 186, of Maps, in the office of the County Recorder of said County. Accented by State of California, January 8,1954 Accepted by State of California, January 8,1954 VII\_LA\_165\_LA\_3 (4440) S.S.74th St., E.of Figueroa Street Copied by Remey, Mar. 19,1954; Cross referenced by DCA 10-8-54 MM 173 Recorded in Book 43680 Page 158, O.R., January 26,1954; #3238 Grantor: Bessie M. Hosman, a married woman Grantee: State of California MMITI Nature of Conveyance: Grant Deed Date of Conveyance: December 11,1953 Granted for: (Purpose not stated) Description: Lot 52 in Block D of the McCarthy Company's Moneta Avenue and Figueroa St. Tract No.2 as shown on map re-corded in Book 7, Page 137, of Maps, in the office of the County Recorder of said County. Accepted by State of California, January 8,1954 VII\_LA\_165\_LA\_3 (3686) S.S.55th St., E.of Figueroa Street Copied by Remey, Mar.19,1954; Cross referenced by W.J. Poggione 8-23-54 Recorded in Book 43680 Page 160, O.R., January 26,1954; #3239 Grantor: Mary Elnora Dunn, aka Nora Dunn, a married woman, dealing with my separate property State of California Grantee: MMITI Nature of Conveyance: Grant Deed Date of Conveyance: December 10,1953 (Purpose not stated) Granted for: Lots 15 and 16 in Block E of The McCarthy Company's Main St. Moneta Avenue and Figueroa St. Tract No.2 as shown on map recorded in Book 8, Page 159 of Maps, in the office of the County Recorder of said County. Description: Accepted by State of California, January 4,1954 VII\_LA\_165\_LA\_3 (3673)S.S.54th St., E.of Figueroa Copied by Remey, Mar.19,1954; Cross referenced by W. J. Poggione 8-23-54

Recorded in Book 43680 Page 162, O.R., January 26,1954; #3249 Grantor: Michael L.Bennett and Arcola I.Bennett, h/w State of California Conveyance: Grant Deed Grantee: MMITI Nature of Conveyance: Grant Deed Date of Conveyance: November 16,1953 Granted for: (Purpose not stated) Lot 10, in Block C of Walter's Moneta Ave. and Figueroa Description: St. Tract, as shown on map recorded in Book 7, page 156 of Ma ps, in the office of the County Recorder of said County. Accepted by State of California, December 1,1953 VII-LA-165-LA-3 (3637) S.S.52nd Pl. E.of Figueroa Copied by Remey, Mar.19,1954; Cross referenced by W. J. Poggione 8-23-54 Recorded in Book 43677 Page 354, O.R., January 26,1954; #3241 Grantor: Amelia C.Lightner and Ernest E.Lightner, a single man, mother and son Grantee: State of California MN1171 Nature of Conveyance: Grant Deed Date of Conveyance: November 23,1953 Granted for: (Purpose not stated) Lot 24 in Block B of Walter's Moneta Ave. and Figueroa St. Tract as shown on map recorded in Book 7, Page 156 of Maps, in the office of the County Recorder of Description: said County. Accepted by State of California, December 11,1953 VII-LA-165-LA-3 (3626) N.S.52nd Pl. E.of Figueroa Copied by Remey, Mar. 19, 1954; Cross referenced by W.J. Poggione 8-23-54 Recorded in Book 43677 Page 387, O.R., January 26,1954; #3242 Grantor: James Fowler and Priscilla Fowler, h/w State of California Grantee: MMITI Nature of Conveyance: Grant Deed Date of Conveyance: November 23,1953 Granted for: (Purpose not stated) Lot 19 in Block B of Walter's Monete Ave. and Figueroa Description: St. Tract, as shown on map recorded in Book 7, page 156 of Maps, in the office of the County Recorder of said County. Accepted by State of California, December 11,1953 VII-LA-165-LA-3 (3619) S.S.52nd St., E. of Figueroa St. Copied by Remey, Mar. 19, 1954; Cross referenced by NJ Poggione 8-23-5 Recorden in Book 43680 Page 164, O.R., January 26,1954; #3243 Grantor: Venella B. Toliver, a widow Grantee: <u>State</u> of California Grantee: <u>State of California</u> Nature of Conveyance: Grant Deed MINIXI Date of Conveyance: November 10,1953 Granted for: (Purpose not stated) Granted for: (Furpose not stated) Description: The east 30 feet of Lot 57 and the west 10 feet of Lot 58 of Ware Moneta Avenue and Figueroa Street Tract, as shown on map recorded in Book 13, Page 135 of Maps, in the office of the County Recorder of said County. Accepted by State of California, November 27,1953 VII-LA-165-LA-3 (3546) S.S.49th St., E.of Figueroa St.W. J. Poggione Copied by Remey. Mar. 19,1954; Cross referenced by Copied by Remey, Mar. 19, 1954; Cross referenced by E-133 \_

240 Recorded in Book 43680 Page 166, O.R., January 26,1954; #3244 Grantor: John James Hibbert and Mary Elizabeth Hibbert, h/w State of California Grantee: MM 132 Nature of Conveyance: Grant Deed Date of Conveyance: November 6,1953 Granted for: (Purpose not stated) Description: The south easterly 40 feet of the northwesterly 120 feet of Parcel 70 as shown on Licensed Surveyor's Map filed in Book 12, page 8 of Record of Surveys of said County. Accepted by State of California, December 14,1953 VII\_LA\_162\_LA (20) Larga Ave. E. of Fletcher Br. Copied by Remey, Mar. 19, 1954; Cross referenced by W.J. Poggione 6-23-54 Recorded in Book 43680 Page 168, O.R., January 26,1954; #3245 Grantor: Charles W.Pierce, a widower, by Margaret Pierce Shepherd his attorney-in-fact, and Margaret Pierce Shepherd, his daughter State of California Grantee: C.S.B. 575 Nature of Conveyance: Grant Deed Date of Conveyance: November 16,1953 Granted for: Public Highway Purposes Description: A strip of land 5.00 feet in width being the southwest-erly 5.00 feet of Lot 2 of Tract No.16097 as per map recorded in Book 141, pages 91 and 92 of Maps, records of said County. The grantor further understands that the present intention of the grantee is to construct and maintain a public highway on the lands hereby conveyed in fee. Accepted by State of California, December 2,1953 VII\_LA\_9\_A (674) NE/S Sta.636+80 to Sta.637+30 (Approx) Copied by Remey, Mar.19,1954; Cross referenced by W.J. Poggione 8-23-54 Recorded in Book 43677 Page 318, O.R., January 26,1954; #3246 Thomas H. Hodges and Lucile B. Hodges, h/w Grantor: State of California Conveyance: Grant Deed Grantee: RS 13-5 Nature of Conveyance: Date of Conveyance: December 7,1953 Granted for: (Purpose not stated) Granted for: (Purpose not stated) Description: The northeasterly 53.25 feet of those portions of Lots 2 and 3 in Block 82 of the Rancho Providencia and Scott Tract, as shown on map recorded in Book 43, Page 47, et seq., of Miscellaneous Records, in the office of the County Recorder of said County, described as follows: Beginning at the intersection of the center line of Western Avenue (formerly Vine Avenue) with the center line of Flower Street, thence along said center line of Flower Street, S. 48246150 Western Avenue (formerly vine Avenue) with the center line of Fmower Street; thence along said center line of Flower Street, S.48°46'50" E., 790.54 feet; thence S.41°28'38"W., 669.00 feet to the True Point of Beginning; thence S.41°28'38"W., 106.50 feet; thence N.48°46'50" 200.45 feet; thence N.41°20'34" E., 106.50 feet; thence S.48°46'50" E., 200.78 feet to the True Point of Beginning, being the northeast-erly 53.25 feet of Parcel 14, as shown on map recorded in Book 13, Page 5 of Record of Surveys in said office. EXCEPTING therefrom the W. Page 5 of Record of Surveys in said office. EXCEPT southeasterly 25 feet thereof now in Justin Avenue. Accepted by State of California, January 4,1954 VII\_LA\_4\_Gndl (913) Sta.32 Copied by Remey, Mar. 19, 1954; Cross referenced by W. J. Poggione 8-23-54

Recorded in Book 43677 Page 350, O.R., January 26,1954; #3247 Grantor: Floyd J.Capps and K.Leona Capps, h/w State of California Grantee: MM 190 Nature of Conveyance: Grant Deed Date of Conveyance: November 16,1953 (Purpose not stated) Lot 34 of Tract No.8132, as shown on map recorded in Book 100, pages 15 and 16, of Maps, in the office of Granted for: Description: the County Recorder of said County. Accepted by State of California, December 2,1953 VII\_LA\_4\_Gndl (816) Sta.52 Copied by Remey, Mar.19,1954; Cross referenced by W.J. Poggione 8-23-54

Recorded in Book 43680 Page 171, O.R., January 26,1954; #3248 Thomas Bernard Bayliss and Helen M. Bayliss, h/w Grantor: State of California Grantee: MMIQA Nature of Conveyance: Grant Deed Date of Conveyance: October 30,1953 Granted for: (Purpose not stated)

Description: Lot 52 of Tract No.12489, as per map recorded in Book 369, pages 7 to 10 inclusive, of Maps, in the office of the County Recorder of said County. Accepted by State of California, November 27,1953 VII\_LA\_2\_LA\_1 (1884)N. side Philiprimm St.Bet.Wilbur Ave.&Yolanda Ave

Copied by Remey, Mar. 19, 1954; Cross referenced by W.J. Poggione 8-23-54

Recorded in Book 43722 Page 424, O.R., Feb. 1, 1954; #3318 Frantor: J. Temple Hoffman, a married man, as to an undivided one-half interest: and George C. Kelsch, a married man, as Grantor: to an undivided one-half interest, and Dorothy Hoffman, wife of J. Temple Hoffman, and Margaret C. Kelsch, wife of George C. Kelsch

Grantee: <u>State of California</u> Nature of Conveyance: Grant Deed Date of Conveyance: December 8, 1953

Date of Conveyance: December 0, 1775 Granted for: <u>Public Highway Purposes</u> Description: <u>PARCEL 1:</u> That portion of Block 5 of Tract No. 159 as shown on map recorded in Book 14, pages 14 and 15 of Maps, in the office of the County Recorder of said County, described as follows: Beginning at the intersection of the northerly line of Whittier

Boulevard, 80.00 feet wide, and the northwesterly line of whittler Road, 100.00 feet wide, said Boulevard and Road being as shown on map of Tract No. 15348, recorded in Book 342, pages 43 to 46, inclusive, of said Maps; thence along said northerly line N. 69° 58' 08"W., 89.56 feet to the most southerly corner of N. 69° 58' 08"W., 89.56 feet to the most southerly corner of Tract No. 17693, as shown on map recorded in Book 451, pages 1 to 3, inclusive, of said Maps; thence Northerly, along the easterly line of said Tract 17693, to a line parallel with and distant Northerly 10.00 feet, measured at right angles, from said northerly line; thence along said parallel line, S. 69° 58' 08" E., to said northwesterly line; thence along said northwesterly line S. 31° 59' 32" W., to said point of beginning. PARCEL 2: That portion of said Tract 159, described as follows: Beginning at the intersection of said parallel line with said

F.M. 10273

242

northwesterly line; thence along said northwesterly line N. 31°59' 32" E., 15.00 feet; thence Westerly, in a direct line to a point in said parallel line, distant N. 69° 58' 08" W., 15.00 feet from said point of beginning; thence along said parallel line, S. 69° 58' 08" E., 15.00 feet to said point of beginning. The grantor further understands that the present intention of the grantee is to construct and maintain a public highway on the lands hereby conveyed in fee. Conditions not copied. Accented by State of California, Jan. 4, 1954

Accepted by State of California, Jan. 4, 1954 VII-LA-2-D (600) At Colima

Copied by Willett, March 20, 1954; Cross Referenced by CUSIMANO 10-4-55

Recorded in Book 43722 Page 421, O. R., Feb. 1, 1954; #3319 Grantor: Standard Oil Company of California State of California Grantee:

Nature of Conveyance: Quitclaim Deed

EM. 10273.

Grantee: <u>State of California</u> Nature of Conveyance: Quitclaim Deed EM 10273 Date of Conveyance: Oct. 27, 1953 Granted for: <u>Public Highway Purposes</u> Description: All right, title and interest created by Lease dated January 5, 1953, between George C. Kelsch, Margaret C. Kelsch, J. Temple Hoffman and Dorothy Hoffman and the undersigned in and to all that real property in the County of Los Angeles, State of California, described as: <u>PARCEL 1:</u> That portion of Block 5 of Tract No. 159 as shown on map recorded in Book 14, pages I4 and 15 of Maps, in the office of the County Recorder of said County, described as follows Beginning at the intersection of the northerly line of Whittier Boulevard, 80.00 feet wide, and the northwesterly line of Colima Road, 100.00 feet wide, said Boulevard and Road being as shown on map of Tract No. 15348, recorded in Book 342, pages 43 to 46, inclusive, of said Maps; thence along said northerly line N. 69° 58' 08" W., 89.56 feet to the most southerly corner of Tract No. 17693, as shown on map recorded in Book 451, pages 1 to 3, inclusive, of said Maps; thence Northerly, along the easterly line of said Tract 17693, to a line parallel with and distant Northerly 10.00 feet, measured at right angles, from said northwesterly line; thence along said northwesterly line, S. 31° 59' 32" W., to said point of beginning. <u>PARCEL 2:</u> That portion of said Tract 159, described as follows: <u>Beginning</u> at the intersection of said parallel line, with said northwesterly line; thence along said northwesterly NN. 31°59'32" E., 15.00 feet; hence westerly, in a direct line to a point in said parallel line, distant N. 69° 58' 08" W., 15.00 feet from said point of beginning; thence along said parallel line, S. 69° 58' 08" E., 15.00 feet to said point of beginning. This instrument covers only a portion of the property covered

15.00 feet to said point of beginning.

This instrument covers only a portion of the property covered by said lease dated January 5, 1953, and nothing herein contained shall affect the operation of said lease as it applies to the remaining portion of the property described therein.

It is understood that the present intentionnof the State of California is to construct and maintain a public highway on the

lands hereinabove described. Accepted by State of California Jan. 4, 1954 VII-LA-2-D (600-B) Copied by Willett, Mar. 20, 1954

CUSIMANO 10-4-55

Recorded in Book 43722 Page 257, O.R., Feb. 1, 1954; #3320 Grantor: Dorothy C. Pinkus and Fred B. Pinkus, wife and husband Grantee: <u>State of California</u> Nature of Conveyance: Grant Deed Date of Conveyance: Grant Deed Date of Conveyance: December 4, 1953 Granted for: <u>Public Highway Purposes</u> Description: A strip of Mand 5.00 feet in width being the south-westerly 5.00 feet of the westerly 25.00 feet of Lot 1 of Tract No. 10097 as per map recorded in Book 141, pages 91 and 92 of Maps, records of said County. The grantor further understands that the present intention of The grantor further understands that the present intention of the grantee is to construct and maintain a public highway on the lands hereby conveyed in fee. Conditions not copied. Accepted by State of California, Jan. 6, 1954 VII-LA-9-A (675) NE/S Sta. 637#30 to Sta. 637#55 (Approx.) Copied by Willett, Mar. 20, 1954; Cross Referenced by W.J. Fogurne 823-54 Recorded in Book 43722 Page 259, O.R., Feb. 1, 1954; #3321 Grantor: H. B. McVay and Daisy McVay, h/w Grantee: <u>State of California</u> MM196 Nature of Conveyance: Grant Deed Date of Conveyance: December 8, 1953 Date of Conveyance: December 0, 1773 Granted for: Freeway and adjacent Frontage Road Description: That portion of Lot 21 of Tract No. 3480 as shown on map recorded in Book 40, page 50, of Maps, in the office of the County Recorder of said County, described as follows: Beginning at the most northerly corner of said lot; thence Southwesterly, along the northwesterly line of said lot, a distance of 6.18 feet; thence Easterly, in a direct line to a point in the northeasterly line of said lot, distant thereon 7.23 feet Southeasterly from said point of beginning; thence Northwesterly, along said northeasterly line 7.23 feet to said point of beginning. This conveyance is made for the purposes of a freeway and adjacent Frontage Road, The grantor understands that the present intention of the grantee is to construct and maintain a public highway on the land herein conveyed in fee. CONDITIONS NOT COPIED Accepted by State of California, Jan. 4, 1954 VII-LA-26-E (1516) on Brockway E. of Meeker Copied by Willett, Mar. 20, 1954; Cross Referenced by W. Poggione 8-23-54 Recorded in Book 43722 Page 262, O.R., Feb. 1, 1954; #3322 Grantor: Rose I. Yettra, and David R. Yettra, wife and husband <u>State of California</u> Grantee: Nature of Conveyance: Grant Deed F.M. 12410 Date of Conveyance: December 2, 1953 Granted for: <u>Public Highway Purposes</u> Description: The southwesterly 20 feet of Lots 86 and 87 of Tract No. 5512, as per map recorded in Book 59, pages 1 and 2, of Maps of said County. The grantor further understands that the present intention of the grantee is to construct and maintain a public highway on the lands hereby conveyed in fee. Conditions not copied. Accepted by State of California, December 30, 1953 VII--LA-60-SMca (171) Sta. 22#50-23#42 Lt. (Approx) Copied by Willett, Mar. 20, 1954; Cross Referenced by CUSIMANO 10-4-55

**I-133** 

243 ----

244 Recorded in Book 43722 Page 264, O.R., Feb. 1, 1954; #3323 Grantor: Hessie Mann White, a married woman Grantee: <u>State of California</u> Nature of Conveyance: Grant Deed MMITI Date of Conveyance: November 12, 1953 (Purpose not stated) Granted for: Granted for: (Purpose not stated) Description: Lot 16 in Block C of the McCarthy Company's Main St. Moneta Avenue and Figueroa St. Tract, as shown on map recorded in Book 7, page 8, of Maps, in the office of the County Recorder of said County. Accepted by State of California Nov. 27, 1953 VII-LA-165-LA-3 (3645) N.S. 53rd St., E. of Figueroa St. Copied by Willett, Mar. 20, 1954; Cross Referenced byWJ. Poggione 821-54 8-21-54 Recorded in Book 43722 Page 271, O.R., Feb. 1, 1954; #3324 Grantor: Annie I. Freeman, a married woman, as my separate property Grantee: <u>State of California</u> Nature of Conveyance: Grant Deed Date of Conveyance: December 18, Granted for: (Purpose not stated 1953 Granted for: (Purpose not stated) Description: Lot 6 of Angelus Park Tract, as shown on map recorded in Book 9, page 21 of Maps, in the office of the County Recorder of said County. Accepted by State of California Jan. 8, 1954 VII-LA-165-IA-3 (3871) W.S. Olive Street S. of Slauson Ave. Conjed by Willett Map 20 1954: Cross Referenced by U. Copied by Willett, Mar. 20, 1954; Cross Referenced by U. Poggione 8-21-54 Recorded in Book 43722 Page 273, O.R., Feb. 1, 1954; #3325 Grantor: William Rasmussen, a widower Grantee: <u>State of California</u> Nature of Conveyance: Grant Deed MMITS Date of Conveyance: December 21, 1953 Granted for: (Purpose not stated) Description: Lot 4 of Peckham's Moneta Avenue Square No. 3, as shown on map recorded in Book 10, page 186, of Maps, in the office of the County Recorder of sale County, EXCEPT the north 20 feet thereof within Florence Avenue.: Florence Avenue.; Accepted by State of California, Jan. 8, 1954 VII-LA-165-LA-3 (4398) S.S.Florence Ave., E. of Figueroa Street Copied by Willett, Mar. 20, 1954; Cross Referenced by W.J. Poggione Recorded in Book 43721 Page 373, O.R., Feb. 1, 1954; #3326 Grantor: Irene Graham, a widow, and J. A. Graham, a widower, mother and son as joint tenants Grantee: <u>State of California</u> Nature of Conveyance: Grant Deed MM166 Nature of Conveyance: Grant Deed Date of Conveyance: December 4, 1953 Granted for: <u>Public Highway Purposes</u> Description: That portion of Lot 228 in Block 9 of Tract No. 6251, as shown on map recorded in Book 67, pages 7 to 12 inclusive, of Maps, in the office of the County Recorder of said County, described as follows: Beginning at a point in the west line of said lot, distant Northerly thereon 7.46 feet from the S.W. corner thereof; thence N. 80°47'18" E., 17.18 feet to a line which is parallel with and distant 10.00 feet Northerly, measured at right angles, from the south line of said

lot; thence along said parallel line, N. 89°16'20" E., 33.02 feet to the east line of said lot; thence Southerly, Westerly, and Northerly along the east, south, and west lines, respectively of said lot to the point of beginning. The grantor further understands that the present intention of the grantee is to construct and maintain a public highway on the lands hereby conveyed in fee. CONDITIONS NOT COPIED Accepted by State of California, Jan. 4, 1954 VII-LA-167-A (1371) N. Side San Mateo Copied by Willett, Mar. 20, 1954; Cross Referenced by W.J. Poggione B-21-54 Recorded in Book 43721 Page 382, O.R., Feb. 1, 1954; #3327 Grantor: Harry J. Loyd and Bonnie M. Loyd, h/w Grantee: <u>State of California</u> Nature of Conveyance: Grant Deed Date of Conveyance: November 17, 1953 Granted for: (Purpose not stated) Description: Lot 13 in Block 3 of Tract No. 11858, as shown on map recorded in Book 220, Pages 43 and 44 of Maps, in the office of the County Recorder of said County. Accepted by State of California Dec. 1, 1953 VII-LA-167-A (1475) S. Side Summerdale Copied by Willett, Mar. 20, 1954; Cross Referenced by W. J. Poggione 8-21-54 Recorded in Book 43721 Page 377, O.R., Feb. 1, 1954; #3328 Grantor: Anna Gilmore, a widow, who acquired title as Anna Blanchard, a married woman Grantee: <u>State of California</u> Nature of Conveyance: Grant Deed RS 13-5 Date of Conveyance: December 3, 1953 (Purpose not stated) Granted for: (Purpose not stated) Description: Those portions of Lots 2 and 3 in Block 82 of the Rancho Providencia and Scott Tract, as shown on map recorded in Book 43, Page 47, et seq., of Miscellaneous Records, in the office of the County Recorder of said County, described as follows: Beginning at the intersection of the center line of Vine Avenue with the center line of Flower Street, as shown on said map; thence along said center line of Flower Street S. 48° 46' 50" E., 790.54 feet; thence S. 41° 28' 38" W., 509.25 feet to the True Point of Beginning; thence S. 41° 28' 38" W., 53.25 feet; thence N. 48°46'50" W., 200.95 feet; thence N. 41° 20' 34" E., 53.25 feet; thence S. 48° 46' 50" E., 201.08 feet, more or less, to the True Point of Beginning. EXCEPTING therefrom the southeasterly 25 feet thereof now in Justin Avenue. Granted for: feet thereof now in Justin Avenue. The above described parcel of land is a portion of Parcel No. 16 as shown on Licensed Surveyor's Map filed in Book 13, Page 5 of Record of Surveys in said office. Accepted by State of California, Dec. 30, 1953 VII-LA-4-Gndl (910) Sta. 32 Copied by Willett, Mar. 20, 1954; Cross Referenced by W.J. Poggione 8-21-54

E-133

246

Grantee: State of California Nature of Conveyance: Grant Deed Date of Conveyance: December 3, 1953 Granted for: (Purpose not stated) Description: Those portions of Lots 2 and 3 in Block 82 of the Rancho Providencia and Scott Tract, as shown on map recorded in Book 43, Page 47, et seq., of Miscellaneous Records, in the office of the County Recorder of said County, described as follows: Beginning at the intersection of the center line of Vine Avenue with the center line of Flower Street as shown on said man: thence along beginning at the intersection of the center line of vine Avenue with the center line of Flower Street, as shown on said map; thence along said center line of Flower Street S. 48° 46' 50" E., 790.54 feet; thence S. 41° 28' 38" W., 509.25 feet to the True Point of Beginning; thence S. 41° 28' 38" W., 53.25 feet; thence N. 48° 46' 50" W., 200.95 feet; thence N. 41° 20' 34" E., 53.25 feet; thence S. 48°46' 50" E., 201.08 feet, more or less, to the True Point of Beginning. EXCEPTING therefrom the southeasterly 25 feet thereof now in Justin Avenue Justin Avenue. The above described parcel of land is a portion of Parcel No. 16 as shown on Licensed Surveyor's Map filed in Book 13, Page 5 of Record of Surveys in said office. Accepted by State of California, December 30, 1953 VII-LA-4-Gndl (910) Sta. 32 Copied by Willett, Mar. 20, 1954; Cross Referenced by Recorded in Book 43721 Page 379, O.R., Feb. 1, 1954; #3329 Grantor: Richard Adner Bagby and Anna Josephine Bagby, h/w Grantee: <u>State of California</u> Nature of Conveyance: Grant Deed (FM.11786-1) Date of Conveyance: November 25, 1953 Granted for: (Purpose not stated) Granted for: (Purpose not stated) That portion of the Rancho LaPuente, as per map recorded in Book 1, pages 43 and 44, of Patents, the office of the County Recorder of said County, Description: in described as follows: Commencing at the intersection of the center line of Bess Avenue with the center line of Frazier Street, as said street and avenue are shown on map of Tract No. 718, as per map recorded in Book 17, page 17 of Maps, records of said County; thence Southwesterly along said center line ofFrazier Street, 910 feet; thence Northwesterly in a straight line and at right angles from the center line of Frazier Street to a point in the southerly line of Garvey Avenue, as granted to the State of California, by deed recorded in Book 11988, page 96, Official Records of said County; thence Easterly, along the southerly line of said Garvey Avenue, 225 feet; thence Southerly at right angles to said southerly line of Garvey Avenue, 77 feet to the True Point of Beginning: thence continuing Southerly at right angles to said southerly line of Garvey Avenue, // feet to the True Point of Beginning; thence continuing Southerly at right angles to said southerly line, 88.93 feet to the most northerly corner of the land described in Parcel 2 of deed to the State of California, which deed was recorded on September 4, 1943, as Instrument No. 1155, in Book 20293, page 20, Official Records of said County; thence Southeasterly along the northeasterly line of said Parcel 2, a distance of 37.07 feet to the most easterly corner thereof; thence Easterly, parallel with said southerly line, 18.28 feet; thence Northeasterly in a direct line to the southeasterly corner of the land described in Parcel of said abovementioned deed: thence Westerly, parallel with said 1 of said abovementioned deed; thence Westerly, parallel with said southerly line, 60.37 feet to the True Point of Beginning. EXCEPTING therefrom the "precious metals and ores thereof" CONDITIONS NOT COPIED. Accepted by State of California, Jan. 4, 1954 VII-LA-26-B (409) E. of Elliot Copied by Willett, Mar. 20, 1954; Cross Referenced by E-133 STOMAW 8-15-55

Recorded in Book 43721 Page 377, O.R., Feb. 1, 1954; #3328 Grantor: Anna Gilmore, a widow, Who acquired title as Anna

Recorded in Book 43723 Page 198, O.R., Feb. 1, 1954; #3331 Grantor: Aaron B. Camp and Ida B. Camp, h/w Grantee: <u>State of California</u> Nature of Conveyance: Grant Deed FM F.M. 11786-3 Date of Conveyance: October 23, 1953 (Purpose not stated) Lot 85 of Tract No. 16472, as shown on map recorded in Book 381, pages 14 to 16 inclusive, of Maps, in the office of the County Recorder of said Granted for: Description: County. Accepted by State of California, November 16, 1953 VII-LA-26-WCov (1006) On Azusa Copied by Willett, Mar. 20, 1954; Cross Referenced by CUSIMANO 10-4-55 Recorded in Book 43721 Page 394, O.R., Feb. 1, 1954; #3332 Grantor: Romeo Boyd and Mary Boyd, h/w; and Gino Nardy and Rose Nardy, also known as Rose Agnes Nardy, h/w Grantee: <u>State of California</u> Nature of Conveyance: Grant Deed (MM 188) Date of Conveyance: November 30, 1953 Granted for: <u>Public Highway Purposes</u> Description: That portion of Lot 2 of Tract No. 7172, as per Description: That portion of Lot 2 of Tract No. 7172, as per map recorded in Book 108, page 43, of Maps of said County, described as follows: Beginning at a point in the northeasterly line of said lot distant thereon N. 56° 55' 21" W., 149.59 feet from the most easterly corner thereof; thence along said northeasterly line N. 56° 55' 21" W., 105.57 feet to the most northerly corner of said lot; thence along the northwesterly line of said lot S. 34°19'39" W., 25.01 feet to the southwesterly line of Kipling Avenue, 50.00 feet wide; thence continuing along said northwesterly S. 34°19'39" W., 25.01 feet to the southwesterly line of Apping Avenue, 50.00 feet wide; thence continuing along said northwesterly line, S. 35°52'19" W., 12.99 feet; thence S. 56° 52'03" E., 22.12 feet; thence S. 30°21'26" E., 78.26 feet; thence S. 43°07'25" E., 13.15 feet to an intersection with a line running from said point of beginning, S. 34° 28'39" W.; thence northeasterly along said last mentioned line 76.16 feet to said point of beginning. The grantor further understands that the present intention of the grantee is to construct and maintain a public highway on the lands hereby conveyed in fee. Conditions not copied. Accepted by State of California January 4, 1954 VII-LA-161-LA (891) Copied by Willett, Mar. 20, 1954; Cross Referenced by WAMOTO 7-26-55 Recorded in Book 43721 Page 397, O.R., Feb. 1, 1954; #3333 Grantor: Carrie Lincoln, a widow <u>State of California</u> Grantee: Nature of Conveyance: Grant Deed Date of Conveyance: October 30, 1953 M.B. 40 - 5 Granted for: Freeway Purpose: Granted for: <u>Freeway Purposes</u> Description: That portion of Lot 10 of Tract No. 3612, as shown on map recorded in Book 40, pages 5 and 6 of Maps, in the office of the County Recorder of said County, described as follows: Beginning at the northwest corner of said lot; thence along the west line of said lot S. 0° 04' 14" E., 248.00 feet to the north line of the south 62 feet of said lot; thence along said north line N. 89°45'39" E., 359.59 feet; thence N. 0°24'57" W., 248.00 feet to the north line of said lot; thence Westerly along said north line, 358.10 feet to the point of beginning. to the point of beginning. This conveyance is made for the purposes of a freeway. Accepted by State of California Dec. 21, 1953 10-4-55 CUSIMANO VII-LA-165-A (6547) Sta. 569+25 - 571+73 **E-133** Copied by Willett, Mar. 20, 1954; Cross Referenced by

248 Recorded in Book 43723 Page 209, O.R., Feb. 1, 1954; #3334 Grantor: Walker Coursey and Oneada Coursey, h/w Grantee: <u>State of California</u> MM171 Nature of Conveyance: Grant Deed Date of Conveyance: October 13, 1953 Granted for: (Purpose not stated) Granted for: (Purpose not stated) Description: Lot 12 of Ware Moneta Avenue and Figueroa Street Tract as shown on map recorded in Book 7, Page 81 of Maps, in the office of the County Recorder of said County. Accepted by State of California November 5, 1953 VII-LA-165-LA 3 (3585) N.S. 51st St., E. of Figueroa Copied by Willett, Mar. 20, 1954; Cross Referenced by W. J. Poggione B-2/-54 Recorded in Book 43723 Page 201, O.R., Feb. 1, 1954; #3335 Grantor: Bertha La Gourgue and Ross Eli La Gourgue, wife and husband Grantee: <u>State of California</u> Nature of Conveyance: Grant Deed Date of Conveyance: December 1, 1953 Granted for: (Purpose not stated) Description: Lot 48 of Winton & McLeod's Figueroa Street Tract No. 6, as shown on map recorded in Book 9, page 65, of Maps, in the office of the County Recorder of said County. Accepted by State of California, December 14, 1953 VII-LA-165-LA-3 (4362) N.S. 71st St., E. of Figueroa Street Copied by Willett, Mar. 20, 1954; Cross Referenced by W. Poggione 8-21-54 Recorded in Book 43721 Page 401, O.R., Feb. 1, 1954; #3337 Grantor: Oris Ray Robertson and Matilda Robertson, his wife Grantee: State of California MM/66 Nature of Conveyance: Grant Deed Date of Conveyance: December 4, 1953 Granted for: (Purpose not stated) (Purpose not stated) Lot 220 in Block 9 of Tract No. 6251, as shown on map recorded in Book 67, pages 7 to 12 inclusive, of Maps, in the office of the County Recorder of said Description: County. Accepted by State of California Dec. 30, 1953 VII-LA-167-A (1376) S. side San Vincente Copied by Willett, Mar. 20, 1954; Cross Referenced by M. J. Poggione 8-21-54 MM 163 Recorded in Book 43721 Page 403, O.R., Feb. 1, 1954; #3338 Grantor: Isadore J. Bartick and Estelle Bartick, h/w ±s ±o an undivided 1/3 interest, Hyman H. Reisman and Lee Reisman, h/w, as to an undivided 1/3 interest, and Mark Cicero Nottingham, an unmarried man, as to an undivided 1/3 interest, Grantee: State of California Nature of Conveyance: Grant Deed Granted for: (Purpose not stated) Date of Conveyance: November 5, 1952 MM. 163 Granted for: (Purpose not stated) Date of Conveyance: November 5, 1953 Description: That portion of Lot 12 of the I. Heyman Tract, as per map recorded in Book 7, page 249, of Deeds of said County, described as follows: Beginning at the point of intersection of the northerly line of Clara Street (60 feet wide) as described in deed recorded in Book 4034, page 215, Official Records with the westerly line of said Lot 127, said point being the beginning of a curve concave to the South having a radius of 530 feet (the radial line through said point, bearing N. 19° 23' E.); thence Easterly along a curve, a distance

of 58.85 feet to the beginning of a curve concave to the North, having a radius of 470 feet; thence Easterly along said curve to a point distant along said northerly line of Clara Street, 1148.60 feet from the center line of Eastern Avenue (100 feet wide), as described in the deed to the County of Los Angeles, recorded in Book 11876, page 243, Official Records; thence N. 7° 25' 28" E., to a point in the westerly line of said Lot 12; thence S. 42°04'35" W., along said westerly line to the point of beginning. Accepted by State of California Dec. 30, 1953 VII-LA-167-B (1744) Copied by Willett. Mar. 20, 1954; Cross Referenced by CUSIMANO 10-4-5 Copied by Willett, Mar. 20, 1954; Cross Referenced by CUSIMANO 10-4-55 Recorded in Book 43721 Page 434, O.R., Feb. 1, 1954; #3339 Grantor: Ralph T. Barragan and Sara Barragan, h/w Grantee: <u>State of California</u> MM144 Nature of Conveyance: Grant Deed Date of Conveyance: December 3, 1953 Granted for: (Purpose not stated) Granted for: The northerly 16.00 feet of Lot 577, and all of Lot 578, except the northerly 13.00 feet thereof, of Tract No. 8047, as per map recorded in Book 95, at pages 18 and 19, of Maps, in the office of the County Recorder of said County. Description: CONDITIONS NOT :COPIED. Accepted by State of California December 30, 1953 VII-LA-167-B (2265) W. side Hepworth St. Copied by Willett, Mar. 20, 1954; Cross Referenced by W.J. Poggione 8:23-54 Recorded in Book 43721 page 436, O.R., Feb. 1, 1954; #3340 Grantor: Roy M. Gardner and Esther I. Gardner, h/w as joint tenants Grantee: <u>State of California</u> Nature of Conveyance: Grant Deed MM 192 Date of Conveyance: Grant Deed Date of Conveyance: December 16, 1953 Granted for: (Purpose not stated) Description: Lot 8 of Tract No.5774, as shown on map recorded in EDok 63, Pages 45 and 46, of Maps, inthe office of the County Recorder of said County. Accepted by State of California, January 4, 1954 VII-LA-167-C (2576) W. side Sydney Copied by Willett, Mar. 20, 1954; Cross Referenced by W.J. Foggione 821-54 Recorded in Book 43721 Page 438, O.R., Feb. 1, 1954; Grantor: Jordan N. Stockham and Ethel Stockham, h/w Grantee: <u>State of California</u> MM190 Nature of Conveyance: Grant Deed #3341 Date of Conveyance: Dec. 1, 1953 Granted for: (Purpose not stated) Description: Lot 3 of Tract No. 4859, as shown on map recorded in Book 102, pages 10 and 11 of Maps, in the office of the County Recorder of said County. Accepted by State of California, Dec. 14, 1953 VII-LA-4-Gndl (842) Sta. 47 Copied by Willett, Mar. 20, 1954; Cross Referenced by W.J. Poggione 8-21-54 E-133

250

Recorded in Book 43721 Page 440, 0. R. Feb. 1, 1954; #3342 Grantor: Pearl E. Seabolt, a widow Grantee: <u>State of California</u> Nature of Conveyance: Grant Deed RS 13-5 Date of Conveyance: December 14, 1953 (Purpose not stated) Granted for: Description: That portion of Lot 1 in Block 82, Rancho Providencia and Scott Tract, as per map recorded in Book 43, page 47 of Miscellaneous Records, in the office of the 47 of Miscellaneous Records, in the office of the County Recorder of said County, described as follows: Beginning at the intersection of the center line of Western Avenue, with the center line of Flower Street, as said Avenue and Street are shown on said map; thence along the center line of said Flower Street, S. 48°46'50" E., 386 feet; thence S. 41°12'30" W., 512.50 feet for the True Point of Beginning; thence S. 41° 12' 30" W., 50 feet; thence N. 48° 46' 50" W., 176 feet; thence N. 41°12'30" E., 50 feet; thence S 48° 46' 50" E., 176 feet to the True Point of Beginning. The above described land is shown as the southwest 50 feet of Parcel No. 36 on Licensed Surveyor's Map filed in Book 13, page 5 Parcel No. 36 on Licensed Surveyor's Map filed in Book 13, page 5 of Record of Surveys, in said office. Excepting therefrom the southeasterly 25 feet thereof as conveyed to the City of Glendale for street Purposes, by deed recorded in :Book 4671, page 330, Official Records, in said office. Accepted by State of California, Jan. 4, 1954 VII-LA-4-Gndl (893) Sta. 36 Copied by Willett, Mar. 20, 1954; Cross Referenced by W. Poggione 8-21-54 Recorded in Book 43717 Page 437, O.R. Feb. 1, 1954; #1303 Grantor: Mae N. Lombardi, a married woman, who acquired title as Mae N. Ball, a widow; John A. Einecke and Mae Ball Einecke, h/w State of California Grantee: Nature of Conveyance: Grant Deed Date of Conveyance: November 4, 1953 F.M. 12013-2 Granted for: (Purpose not stated) Description: Beginning at a point in the Easterly line of Sanchez Street at the Northwest corner of the lot now or formerly owned by Peter Garnier; thence Northerly along said line of Sanchez Street, 18-2/12 feet, more or less, to the Southwest corner of the lot now or formerly owned by Mrs. L. M. Bigelow; thence along the Southerly line of the same, Easterly 82 feet, more or less, to the Westerly line of Los Angeles Street; thence Southerly along said line, 18 feet, more or less, to the Northeast corner of the said lot of Peter Garnier; thence Westerly 80 feet, more or less, to the point of beginning. Together with all of the Grantors' right, title and interest in and to Sanchez Street in and to Sanchez Street. SUBJECT TO: General and special County and City taxes for the second half of fiscal year 1953-54. Accepted by State of California, Nov. 25, 1953 Ucpied by Willett, Mar. 20, 1954; Cross Referenced by Ehnes 3-8-55

Recorded in Book 43721 Page 384, O.R., February 1,1954; #3330 Christine Lofstedt, a single woman and Selmer Lofstedt, who acquired title as Selmar Lofstedt, a single man Grantor:

State of California Grantee:

(FM 11786-1)

Nature of Conveyance: Grant Deed Date of Conveyance: December 2,1953

Granted for: (Purpose not stated)

Description: Lot 26 of Tract 11815xsfxCounty of Los Angelesk State of California, as per map recorded in Book 215 BEEKXX page 6 of Maps.

Accepted by State of California, December 30,1953

Copied by Remey, Mar. 20, 1959; Cross referenced by IWAMOTO 8-15-55

Recorded in Book 43743 Page 344, O.R., Feb. 3, 1954; #3533 State of California Grantor:

Grantee: <u>Ray V. Anderson and Edna V. Anderson, h/w. as joint tenants</u> Nature of Conveyance: Grant Deed Date of Conveyance: December 18. F. M. 11666-1 1953

Granted for: (Purpose not stated) Description:

Those portions of Lots 34, 35, 36, 37 and 38 of East Laguna, as shown on map marked "Exhibit A" and attached to the Decree of Partition in Action No. B-81961, of the Superior Court of the State of California, in and for the County of Los Angeles, a certified copy of which Decree is recorded in Book 122, page 162, of Official Bocords, in the office of the County Bocords, of said

а certified copy of which becree is recorded in Book 122, page 162, of Official Records, in the office of the County Recorder of said County, described as follows: Beginning at the westerly terminus of that certain curve having a radius of 2050 feet in the northerly line of the 80-foot strip of land described as Parcel 2 in deed to the State of California recorded August 11, 1949 in Book 30748, page 343, of Official Records of said County; thence Easterly from a tangent that bears S. 89° 33' 07" E., along said curve through an angle of 13° 15' 47", an arc distance of 474.54 feet to a point which is distant along said curve, 296.68 feet Westerly from the intersection thereof with the Southeasterly line of said Lot 34; thence N. 26° 45' 19" E., a distance of 117.64 feet; thence N. 40° 16' 41" W., a distance of <sup>143</sup>.33 feet to a point which is 60.00 feet southeasterly, measured at right angles from the center line of Garfield Avenue described as 100-foot strip of land in Parcel 1 of said deed to the State of California; thence S. 42° 33' 50" W., a distance of 72.50 feet to a point on the Southeasterly line of said 100-foot strip of land; thence S. 10° 51' 39" W., a distance of 72.50 feet to a point on said northerly line of said 80-foot strip of land, distant thereon, 65.08 feet Westerly from said point of beginning; thence Easterly along said northerly line, a distance of 65.08 feet to the point of beginning. of beginning.

EXCEPTING AND RESERVING unto the State of California any and all rights of ingress to or egress from the land herein conveyed, over and across those courses hereinabove described as having lengths of 443.33 feet, 425.24 feet and 72.50 feet. It is the purpose of the foregoing exception and reservation

to provide that no easement of access to Garfield Avenue and to the Santa Ana Freeway shall attach or be appurtenant to the property hereby conveyed. CONDITIONS NOT COPIED.

SUBJECT to reservations, restrictions and easements of record. AND BE IT FURTHER KNOWN: The Director of Public Works has heretofore found and determined and does hereby find and determine, that the said lands were acquired for State highway purposes and are no longer necessary, and are not now being used for highway uses or purposes

VII-LA-166-A (D-134.1)

Copied by Willett, Mar. 22, 1954; Cross Referenced by Ehnes

10-5-55

252 Recorded in Book 43770 Page 220, O.R., February 8,1954; #2925 Kenneth L.Richardson and Ruth I.Richardson, h/w Grantor: Grantee: <u>State of California</u> Nature of Conveyance: Grant Deed Date of Conveyance: December 28,1953 MM166 Granted for: (Purpose not stated) Description: Lot 15 in Block 1 of Tract No.6251, as shown on map recorded in Bock 67, pages 7 to 12 inclusive, of Mars, in the office of the County Recorder of said County. Accepted by State of California, January 20,1954 VII-LA-167-A (1453) S. side Rosecrans Copied by Remey, Mar. 22, 1954; Cross referenced by W.J. Poggione 8-21-54 Recorded in Book 43777 Page 284, O.R., February 8,1954; #2926 Grantor: Bernice Chocek, aka Bernice A. Chocek, a married woman, as her separate property State of California MMIT3 Grantee: Nature of Conveyance: Grant Deed Date of Conveyance: December 23,1953 (Purpose not stated) Lot 52 of Peckham's Moneta Avenue Square No.3, as shown on map recorded in Book 10, page 186, of Maps, in the office of the County Recorder of said County. Granted for: Description: Accepted by State of California, January 8,1954 VII-LA-165-LA-3 (4470) N.S.75th St., E. of Figueroa Street Copied by Remey, Mar. 22,1954; Cross referenced by W.J. Poggione 8-21-54 Recorded in Book 43777 Page 286, O.R., February 8,1954; #2927 Grantor: Bertram P.Tomkins and Angelina M.Tomkins,h/w as **hoiht** tenants State of California MM172 Grantee: Nature of Conveyance: Grant Deed Date of Conveyance: December 2,1953 Granted for: (Purpose not stated) Lot 38 of Tract No. 3467, as shown on map recorded in Description: Book 37, page 93, of Maps, in the office of the County Recorder of said County. Accepted by State of California, December 30,1953 VII-LA-165-LA-3(4364) N.S. 71st St., E. of Figueroa Street Copied by Remey, Mar. 22,1954; Cross referenced by W.J. Poggione 8-21-54 Recorded in Book 43777 Page 345, O.R., February 8,1954; #2928 Charles B. Slevin and Rose E. Slevin, h/w Grantor: Grantee: <u>State of California</u> Nature of Conveyance: Grant Deed MMIT2 Date of Conveyance: January 5,1954 Granted for: (Purpose not stated) Lot 83 of Angelus Park Tract, as shown on map recorded in Book 9, Page 21 of Maps, in the office of the County Recorder of said County. Description: Accepted by State of California, January 15,1954 VII\_LA\_165-LA\_3 (3925) W.S.Grand Ave., S.of Slauson Ave. Coplea by Remey, Mar. 22, 1954; Cross referenced by W. J. Poggione 8-17-54

Recorded in Book 43721 Page 442, O.R., February 1,1954; #3343 Russell P.Wise and Lillian E.Wise, aka Lillian Wise, h/w Grantor: State of California Conveyance: Grant Deed Grantee: RS |3-5 Nature of Conveyance: Date of Conveyance: December 28,1953 Granted for: (Purpose not stated) Those portions of Lots 2 and the northwesterly half Description: of Lot 3 of Block 82 of the Rancho Providencia and Scott Tract, as shown on map recorded in Book 43, Page 47, et seq., of Miscellaneous Records, in the office of the County Recorder of said County, describ-Beginning at the intersection of the center lines ed as follows: of Vine Avenue (Now Western Avenue) and Flower Street, as shown on of Vine Avenue (Now Western Avenue) and Flower Street, as shown on said map; thence along the center line of Flower Street, S.48°46'50" E., 588.27 feet; thence S.41°20'34" W., 399.50 feet to the True Point of Beginning; thence S.41°20'34" W., 56.50 feet; thence S. 48°46'50" E., 201.20 feet; thence N.41°28'38" E., 56.50 feet; thence N.48°46'50"W201.33 feet to the True Point of Beginning. EXCEPTING therefrom the southeast 25 feet thereof as conveyed to the City of Glendale for public road and highway purposes by deed recorded in Book 4440, Page 343 of Official Records in said office. The above described parcel of land is the southwest 56.50 feet of Parcel No.17 as shown on Licensed Surveyor's Map filed in Book 13, Page 5 of Record of Surveys in said office. 5 of Record of Surveys in said office. Accepted by State of California, January 8,1954 VII\_LA\_4-Gndl (908) Sta.32 Copied by Remey, Mar. 20, 1954; Cross referenced by W. J. Poggione 817-54 **R**ecorded in Book 43721 Page 444, O.R., February 1,1954; #3344 J.Gordon Moore and Helen V. Moore, h/w Grantor: MMIGE Grantee: <u>State of California</u> Nature of Conveyance: Grant Deed MM 155 Date of Conveyance: October 30,1953 (Purpose not stated) Lot 7 of Tract No.13021, as shown on map recorded in Book 252, page 28 of Maps, in the office of the Granted for: Description: County Recorder of said County. Accepted by State of California, December 30,1953 VII-LA-26-EMte (1490) W. of Meeker Copied by Remey, Mar. 20, 1954; Gross referenced by W.J. Poggione 8-17-54 Recorded in Book 43721 Page 446, O.R., February 1,1954; #3345 Grantor: Clarence Steger and Magdaline Steger, h/w Grantee: <u>State of California</u> MMI7/ Nature of Conveyance: Grant Deed Date of Conveyance: December 8,1953 (Purpose not stated) Granted for: Lot 44 in Block D of the McCarthy Company's Main St. Description: Moneta Avenue and Figueroa St. Tract No.2 as shown on map recorded in Book 8, Page 159 of Maps, in the office of the County Recorder of said County. Accepted by State of California, December 22,1953 **NII-LA-165-LA-3** (3666) N.S. 54th St., E. of Figueroa Copied by Remey, Mar. 20,1954; Cross referenced by W.J. Poggione 847-54 E-133

Recorded in Book 43721 Page 448, O.R., February 1,1954; #3346 Grantor: Nadine June Zenger and William Zenger, wife and husgand Grantee: <u>State of California</u> Nature of Conveyance: Grant Deed Date of Conveyance: December 4,1953 Granted for: (Purpose not stated) MMITI Date of Conveyance: December 4,1953 Granted for: (Purpose not stated) Description: Lot 14 in Block E of the McCarthy Company's Main St. Moneta Avenue and Figueroast.Tract No.2 as shown on map recorded in Book 8, Page 159 of Maps, in the office of the County Recorder of said County. Accepted by State of California, December 21,1953 VII\_LA\_165\_LA\_3 (3675) S.S.54th St., E. of Figueroa Copied by Remey, Mar. 20,1954; Cross referenced by W.J. Poggione 8-17-54 Recorded in Book 43723 Page 204, O.R., February 1,1954; #3347 Grantor: Harvey E. Williams and Anna L. Williams, h/w Grantee: <u>State of California</u> MM192 Nature of Conveyance: Grant Deed Date of Conveyance: December 5,1853 Gmanted for: (Europse not stated) Granted for: (Furpose not stated) Description: Lot 14 in Block 11 of Tract No.4768, as shown on map recorded in Book 52, Pages 58 and 59, of Maps, in the office of the County Recorder of said County. Accepted by State of California, January 4,1954 VII-LA-167-C (2565) E. side Eastern Copied by Remey, Mar. 20, 1954; Cross referenced by W. J. Poggione 8-17-54 Recorded in Book 43723 Page 212, O.R., February 1,1954; #3348 Grantor: Mary S.Wilbur, a widow Grantee: <u>State of California</u> Nature of Conveyance: Grant Deed MMI71 Date of Conveyance: December 12,1953 Granted for: (Purpose not stated) Description: Lot 16 in Block C of The McCarthy Company's Subdivision of the Moneta Avenue and Figueroa/Tract as shown on map recorded in Book 6, Page 164 of Maps, in the office of the County Recorder of said County. Accepted by State of California, January 4,1954 VILLA-165-LA-3 (3717) N.S.57th St., E.of Figueroa Copied by Remey, Mar. 20,1954; Cross referenced by W.J. Poggione 8-17-54 Recorded in Book 43723 Page 215, O.R., February 1,1954; #3349 Grantor: Lauros R. Milligan and Nina A. Milligan, h/w Grantee: State of California MM171 Nature of Conveyance: Grant Deed Date of Conveyance: December 8,1953 (Purpose not stated) Lot 17 in Block C of The McCarthy Company's Subdivision of the Moneta Avenue and Figueroa Street Tract as Granted for: Description: shown on map recorded in Book 6, Page-164 of Maps, in the Accepted by State of California, January 4,1954 VII\_LA\_165\_LA\_3 (3716) N.S.57th St., E.of Figueroa Copied by Remey, Mar. 20,1954; Cross referenced by W. J. Poggione 8-17-54

Recorded in Book 43777 Page 288, O.R., February 8,1954; #2929 Grantor: Giroliro Salerno, who acquired title as Girolirno Salerno, a widower State of California MMI72 Grantee: Nature of Conveyance: Grant Deed Date of Conveyance: December 30,1953 Granted for: (Purpose not stated) Granted for: (Purpose not stated) Description: Lot 68 of Angelus Park Tract, as shown on map recorded in Book 9, Page 21 of Maps, in the office of the County Recorder of said County. Accepted by State of California, January 15,1954 VII\_LA\_165\_LA\_3 (3910) W.S.Grand Ave., S.of Slauson Ave. Copied by Remey, SuprimidMar.22,1954; Cross referenced by W.J. Poggione B-17-54 r, Recorded in Book 43777 Page 299, O.R., February 8,1954; #2930 Edward Johnson, an unmarried man Grantor: State of California Grantee: MM171 Nature of Conveyance: Grant Deed Date of Conveyance: December 2,1953 Granted for: (Purpose not stated) Description: Lot 43 in Block D of The McCarthy Company's Main St. Moneta Avenue and Figueroa St. Tract No.2 as shown on map recorded in Book 8, Page 159 of Maps, in the office of the County Recorder of said County. Accepted by State of California, December 21,1953 VII\_LA\_165\_LA\_3 (3667) N.S.54th St., E.of Figueroa Copied by Remey, Mar.22,1954; Cross referenced by W.J. Poggione 8-17-54 Recorded in Book 43777 Page 292, O.R., February 8,1954; #2931 Irene D. Phillips, a widow Grantor: State of California Grantee: Nature of Conveyance: Quitclaim Deed F.M. 10587 Date of Conveyance: December 15,1953 Granted for: <u>Public Highway Purposes</u> Description: All right, title and in All right, title and interest in and to all that cer-tain real property in the County of Los Angeles, State of California, described as: PARCEL 1: That portion of the Rancho San Jose, as finally confirmed to Dalton, Palomares and Vegar, by United States Letters, Patent, dated January 20,1875, and recorded in Book 2, page 286, et seq., of Patents, in the office of the County Recorder of said County, described as follows: Beginning at the intersection of the general westerly line of Lot 2 of Tract No.4581, as shown on map recorded in Book 52, pages 2 and 3, of Maps, in said office, with the southeasterly line of Brea Canyon Road, 100.00 feet wide, as described in deed recorded in Bock 11626, page 133, of Official Records, in said office; thence Southwesterly, along a curve (concave Southeasterly and having a radius of 2950.00 feet) of Official Records, in said office; thence Southwesterly, along a curve (concave Southeasterly and having a radius of 2950.00 feet) in said southeasterly line, through an angle of 7°58'23", a distance of 410.51 feet; thence continuing along the southeasterly line of said Brea Canyon Road, Tangent to said curve, S.57°14'00" W., 124.63 feet; thence leaving said southeasterly line, S.32°46'00" E., 81.00 feet; thence N.53°08'48" E., 425.51 feet; thence S.41°51'48" E., 37.55 feet to said westerly line; thence along said westerly line, N.27°27'30" E., 119.30 feet to said point of beginning. PARCEL 2: That portion of said Bancho San Jose, described as follows PARCEL 2: That portion of said Rancho San Jose, described as follows Beginning at the point of beginning of Parcel 1 above; thence South-westerly along said southeasterly line to the most westerly conner of Parcel 1 above; thence Northwesterly, at right angles from said southeasterly line, a distance of 50.00 feet to the center line of said Brea Canyon Road; thence Northeasterly, along said center line, E-133

to said general westerly line; thence Southwesterly along said westerly line to said point of beginning. It is understood that the present intention of the State of California is to construct and maintain a public highway on the lands hereinabove described. CONDITIONS NOT COPIED Accepted by State of California, January 6,1954 VII\_LA\_19\_B (25-A) Copied by Remey, Mar. 23, 1954; Cross referenced by Ehnes 9-30-55

Recorded in Book 43777 Page 295, O.R., February 8,1954; #2932 L. Dudley Phillips, a married man, as his separate property Grantor: who acquired title as L.Dudley Phillips, awidower Grantee: <u>State of California</u> Nature of Conveyance: Grant Deed

Date of Conveyance: December 14,1953 Granted for: Description:

Public Highway Purposes <u>PARCEL 1</u>: That portion of the Rancho San Jose, as finally confirmed to Dalton, Palomares and Vejar, by United State Letters, Patent, dated January 20,1875, and recorded in Book 2, page 286, et seq., of Patents, in the office of the County Recorder of said County, Pallows: Beginning at the intersection of the general

F.M. 10587

described as follows: Beginning at the intersection of the general westerly line of Lot 2 of Tract No.4581, as shown on map recorded in Book 52; pages 2 and 3, of Maps, in said office, with the southeasterly line of Brea Canyon Read, 100.00 feet wide, as described in deed re-corded in Book 11626, page 133, of Official Records, in said office; thence Southwesterly, along a curve (concerve Southeasterly and begins corded in Book 11626, page 133, or Orficial Records, in said office; thence Southwesterly, along a curve (concave Southeasterly and having a radius of 2950.00 feet) in said southeasterly line, through an angle of 7°58'23", a distance of 410.51 feet; thence continuing along the southeasterly line of said Brea Canyon Road, tangent to said curve, S.57°14'00" W., 124.63 feet; thence leaving said southeasterTy line, S.32°46'00" E., 81.00 feet; thence N.53° 08'48" E., 425.51 feet; thence S.41°51'48" E., 37.55 feet to said westerly line; thence along said westerly line, N.27°27'30" E., 119.30 feet to said point of beginning. beginning.

PARCEL 2: That portion of said Rancho San Jose, described as follows: Beginning at the point of beginning of Parcel 1 above; thence South-westerly along said sontheasterly line to the most westerly corner of Parcel 1 above; thence Northwesterly, at right angles from said south-easterly line, a distance of 50.00 feet to the center line of said Brea Canyon Road; thence Northeasterly, along said center line, to said general westerly line; thence Southwesterly along said general westerly line to said point of beginning. The grantor further understands that the present intention of the grantee is to construct and maintain a public highway on the lands hereby converted in fee. and maintain a public highway on the lands hereby convegted in fee.

Accepted by State of California, January 6,1954; VII\_LA\_19\_B (25) Copied by Remey, Mar. 23, 1954; Cross referenced by

Ehnes 9-30-55

Recorded in Book 43777 Page 298, O.R., February 8,1954; #2933 Grantor: Shopping Bag Properties, Inc. Grantee: <u>State of California</u> Nature of Conveyance: Grant Deed F.M. 10575 Date of Conveyance: December 7,1953 Public Highway Purposes Granted for: -Description: That portion of the east half of acreage Lot 2 in Block "F" of Crescenta Canada, as per map recorded in Book 5, pages 574 and 575 of Miscellaneous Records, of said County, lying Northeasterly of a line parallel with

and distant Southwesterly 50.00 feet, measured at

right angles, from the center line of Foothill Boulevard (formerly Michigan Avenue) 66.00 feet wide, as shown on County Surveyor's Map No.7597, Sheet 1, on file in the office of the Surveyor of said The grantor further understands that the present intention County. of the grantee is to construct and maintain a public highway on the lands hereby conveyed in fee. Accepted by State of California, January 4,1954 VII\_LA\_9\_A (640) SW cor.Cloud Ave. & Foothill Blvd. Copied by Remey, Mar. 23, 1954; Cross referenced by Ehnes 8-5-55 Recorded in Book 43777 Page 301, O.R., February 8,1954; #2934 Grantor: Roland A.Nelson and Mildred S.Nelson, h/w State of California Grantee: MB 81-42 Nature of Conveyance: Grant Deed Date of Conveyance: December 1,1953 Granted for: (Purpose not stated) The northeasterly half of Lot 8 of Tract No.7389, as shown on map recorded in Book 81, Pages 42 and 43 of Description: Maps, in the office of the County Recorder of said County. Accepted by State of California, January 4,1954 VII\_LA\_4\_Gndl (945) Sta.25 Copied by Remey, Mar. 23, 1954; Cross referenced by W.J. Poggione 8-17-54 Recorded in Book 43777 Page 303, O.R., February 8,1954; #2935 Lewis H. Seeman and Hazel Seeman, h/w Grantor: State of California MM 190. Grantee: Nature of Conveyance: Quitclaim Deed Date of Conveyance: November 20,1953 Granted for: (Purpose not stated) All right, title or interest in and to all thatcersain Description: real property in the City of Glendale, County of Los Angeles, State of California, described as: The northeast one-half of Lot 2 of Tract No.4593, as shown on map recorded in Book 105, Page 48 of Maps, in the office of the County Recorder of said County. Accepted by State of California, January 15,1954 VII-LA-4-Gndl (952-A) Sta.22 Copied by Remey, Mar.23,1954; Cross referenced by W. J. Poggione 8-17-54 Recorded in Book 43777 Page 317, O.R., February 8,1954; #2936 Lewis S. Friedrichsen and Dorothy O. Friedrichsen, h/w Grantor: State of California MM190 Grantee: Nature of Conveyance: Grant Deed Date of Conveyance: December 4,1953 Granted for: (Purpose not stated) The northeast one-half of Lot 2 of Tract No.4593, as shown on map recorded in Book 105, Page 48 of Maps, in the office of the County Recorder of said County. Description: Accepted by State of California, January 15,1954 VII-LA-4-Gndl (952) Sta.22 Copied by Remey, Mar. 23, 1954; Cross referenced by W. J. Poggione 8-17-54 **E-1**33 -

258 Recorded in Book 43777 Page 319, O.R., February 8,1954; #2937 Grantor: Walter J. Marks and Dorothy Marks, Brother and Sister who acquired title as single persons who acquired State of California Convevance: Grant Deed MMITT Grantee: Nature of Conveyance: Date of Conveyance: November 10,1953 (Purpose not stated) Lot 30 in Block A of Walter's Moneta Ave.and Figueroa Tract, as shown on map recorded in Book 7; Page 156 of Maps, in the office of the County Recorder of said Granted for: Description: St County. Accepted by State of California, January 6,1954 VII-LA-165-LA-3 (3608) N.S.52nd St., E.of Figueroa St. Copied by Remey, Mar.23,1954; Cross referenced by W. Paggione 8-17-54 Recorded in Book 43777 Page 321, O.R., February 8,1954; #2938 Grantor: Adolph Horowitz and Bella Horowitz, h/w as joint tenants, 1.19 as to an undivided one-half interest, and Sam Horowitz and Helen Horowitz, h/w as joint tenants, as to an undivided one-half interest State of California MMITI Grantee: Nature of Conveyance: Grant Deed Date of Conveyance: December 21,1953 -(Purpose not stated) Granted for: Description: Lot 91 of Ware Moneta Avenue and Figueroa Street Tract, as shown on map recorded in Book 13, Page 135, of Maps in the office of the County Recorder of said County. Accepted by State of California, January 12,1954 VII-LA-165-LA-3 (3566) N.S.50th St., E.of Figueroa St. Copied by Remey, Mar. 23,1954; Cross referenced by W. Paggione 8-17-54 · • ŝ Recorded in Book 43777 Fage 323, O.R., February 8,1954; #2940 Grantor: Carl W.Hanson and Mery Hanson, h/w Grantee: <u>State of California</u> Nature of Conveyance: Grant Deed M.M. 178 Date of Conveyance: December 15,1953 Granted for: (Purpose not stated) Description: Lot 5 of Tract No.10006, as shown on map recorded in Book 143, pages 91 and 92 of Maps, in the office of the County Recorder of said County. Accepted by State of California, January 4,1954 VII.LA\_158\_LA\_1 (1140) Sta.274+00 to 276+00, 300° Lt. Copied by Remey, Mar.23,1954; Cross referenced by CUSIMANO 10-4-55 Recorded in Book 43777 Page 325, O.R., February 8,1954; #2941 Grantor: D.K.Ackerman and Billie B.Ackerman, h/w Grantee: <u>State of California</u> Nature of Conveyance: Grant Deed M.M.177 Date of Conveyance; November 30,1953 Granted for: (Purpose not stated) Description: Lot 89 of Tract No.7181 Tract, as shown on map recorded in Book 120, Page 79 of Maps, in the office of the County Recorder of said County. Accepted by State of California, December 21,1953 MII\_LA\_158\_LA\_1 (1021) Sta. 223+00 Lt. Copied by Remey, Mar. 23, 1954; Cross referenced by CUSIMANO 10-4-55

Recorded in Book 43777 Page 329, O.R., February 8,1954; #2942 Grantor: Cary A. Chappell and Bessie Bell Chappell, h/w State of California Grantee: Nature of Conveyance: Grant Deed C.S.B. 441-5 Date of Conveyance: December 8,1953 Freeway and Adjacent Frontage Road That portion of Lot 2 in Block 9 of Rosemead, Sheet Granted for: Description: No.2, as shown on map recorded in Book 21, pages 114 and 115, of Maps, in the office of the County Recorder of said County, described as follows: Beginning at tet.14 the intersection of the southerly line of said lot with the easterly line of the land conveyed to Tony Riciardi, and others, by deed recorded August 31,1922; thence along said southerly line, N.89°00/41" E., 70.00 feet to a line parallel with and distant 70.00 feet Westerly, measured at right angles, from said easterly line; thence along said parallel line, N.1°07'49" W., 92.36 feet; thence N.86°13'30" W., 39.24 feet to the point of tangency of this course with a curve concave Northerly and having a radius of S8.00 feet; thence Westerly along said curve, through an angle of 20°59' 13"Aistance of 32.23 feet to a point in said easterly line distant thereon N.1°07'49" W., 104.06 feet from said point of beginning; thence along said easterly line, S.1°07'49" E., 104.06 feet to said point of beginning. EXCEPT that portion thereof conveyed to the State of California by deed recorded February 20,1950, in Book 32322, Page 172, Official Records, in the office of said Recorder. This conveyance is made for the purposes of a freeway and adjacent frontage road. CONDITIONS NOT COPIED The grantor understands that the present intention of the grantee is to construct and maintain a public highway on the land herein conveyed in fee. CONDITIONS NOT COPIED Accepted by State of California, January 15,1954 VII-LA-26-E (1801) E. of Rosemead Copied by Remey, Mar. 23, 1954; Cross referenced by CUSIMANO 10-5-55 Recorded in Book 43814 Page 372, O.R., Feb. 11, 1954; #3478 Grantor: Letchard Abney and Lola Abney, h/w Grantee: <u>State of California</u> MM172 Nature of Conveyance: Grant Deed Date of Conveyance: December 8, 1953 Granted for: (Purpose not stated) (Purpose not stated) Lot 13 of Tract No. Granted for: (Purpose not stated) Description: Lot 13 of Tract No. 1429, as shown on map recorded in Book 18, page 156, of Maps, in the office of the County Recorder of said County. Accepted by State of California, Dec. 21, 1953 VII-LA-165-LA-3 (4372) S.S. 71st. St., E. of Figueroa Street Copied by Willett, Mar. 24, 1954; Cross Referenced by W.J. Poggione 8-17-54 8-17-54 Recorded in Book 43814 Page 374, O.R., Feb. 11, 1954; #3479 Grantor: Elizabeth Mary Backus and Louis Charles Backus, wife and husband, joint tenants with right of survivorship Grantee: State of California Nature of Conveyence (Treat Deed Nature of Conveyance: Grant Deed Date of Conveyance: December 30, Granted for: (Purpose not stated) 1953 (Purpose not stated) Lot 73 of Angelus Park Tract, as shown on map recorded in Book 9, Page 21 of Maps, in the office of the County Recorder of said County. Description: Accepted by State of California, Jan. 15, 1954 VII--LA-165-LA-3 (3915) W.S. Grand Ave., S. of Slauson Ave. Copied by Willett, Mar. 24, 1954; Cross Referenced by W.J. Poggione 817-54 E-133

260 Recorded in Book 43814 Page 376, O.R., Feb. 11, 1954; #3486 Grantor: Peter Morrison McPherson and Mary Helen McPherson, h/w Grantee: <u>State of California</u> Nature of Conveyance: Grant Deed Date of Conveyance: December 30, 1953 Granted for: (Purpose not stated) Description: Lot 71 of Angelus Park Tract, as shown on map recorded in Book 9, Page 21 of Maps, in the office of the County Recorder of said County. Accepted by State of California, Jan. 15, 1954 VII-LA-165-LA-3 (3913) W.S. Grand Ave., S. of Slauson Ave. Copied ;by Willett, Mar. 24, 1954; Cross Referenced by W.J. Poggione Recorded in Book 43814 Page 378, O.R. Feb. 11, 1954; #3481 Grantor: Eugene A. Husting and Veronica C. Husting, also known as Veronica Husting, h/w <u>State of California</u> Grantee: MM172 Nature of Conveyance: Grant Deed 1953 Date of Conveyance: December 30, Granted for: (Purpose not stated) Granted for: (Purpose not stated) Description: Lots 62 and 63 of Angelus Park Tract, as shown on map recorded in Book 9, Page 21 of Maps, in the office of the County Recorder of said County. Accepted by State of California, Jan. 15, 1954 VII-LA-165-LA-3 (3904) W.S. Grand Ave., S. of Slauson Ave. Copied by Willett, Mar. 24, 1954; Cross Referenced by W.J. Poggione 8-17-54 Recorded in Book 43814 Page 380, O.R., Feb. 11, 1954; #3482 Grantor: Aline M. Kirkland, an unmarried woman, who acquired title as Aline M. Kirkland, a widow Grantee: <u>State of California</u> Nature of Conveyance: Grant Deed MMITI Nature of Conveyance: Grant Deed Date of Conveyance: December 15, 1953 Granted for: (Purpose not stated) Description: Lot 47 in Block B of The McCarthy Company's Subdivision of the Moneta Avenue and Figueroa Street Tract as shown on map recorded in Book 6, Page 164 of Maps, in the office of the County Recorder of said County. Accepted by State of California, Jan. 15, 1954 VII-LA-165-LA-3 (3725) S.S. 57th St., E. of Figueroa Copied by Willett, Mar. 24, 1954; Cross Referenced by W.J. Poggione 8-17-50 Recorded in Book 43814 Page 382, O.R., Feb. 11, 1954; #3483 Grantor: Minnie Kirchhof, a single woman Grantee: <u>State of California</u> Nature of Conveyance: Grant Deed MMITI Date of Conveyance: December 30, 1953 Granted for: (Purpose not stated) Description: Lot 48 in Block D of The McCarthy Company's Moneta Avenue and Figueroa St. Tract No. 2 as shown on map recorded in Book 7, page 137 of Maps, in the office of the County Recorder of said County. Accepted by State of California, Jan. 20, 1954 VII-LA-165-LA--3 (3690) S.S. 55th St., E. of Figueroa Copied by Willett, Mar. 24, 1954; Cross Referenced by W.J. Poggione 8-17-5-4 8-17-54

Recorded in Book 43814 Page 384, O.R., Feb. 11, 1954; #3484 Grantor: William L. Landon, a married man, as his sole and separate property Grantee: <u>State of California</u> Nature of Conveyance: Grant Deed F.M. 11279 Date of Conveyance: December 15, 1953 Granted for: (Purpose not stated) Description: Lot 83 of the Mar Vista Tract, as per map recorded in Book 7, Page 40, of Maps, of said County. Accepted by State of California, Jan. 4, 1954 VII-LA-165-LA-1 (7144) NS of Arabic St., W. of Figueroa St. Copied by Willett, Mar. 24, 1954; Cross Referenced byCUSIMAND 10-5-55 Recorded in Book 43814 Page 388, O.R., Feb. 11, 1954; #3486 Grantor: Nellie Evans, a widow Grantee: <u>State of California</u> Nature of Conveyance: Grant Deed Date of Conveyance: January 6, 1953 Granted for: (Purpose not stated) Lot 52 of Tract No. 8132 as shown on map recorded Description: in Book 100, pages 15 and 16 of Maps, in the office of the County Recorder of said County. Accepted by State of California, January 15, 1954 VII-LA-4-Gndl (826) Sta. 51 Copied by Willett, Mar. 24, 1954; Cross Referenced by Recorded in Book 43860 Page 237, O.R., February 17,1954; #4092 Grantor: State of California Grantee: <u>Bismark Ferris</u>, Jr. and Alice Ferris, h/w as joint tenants Nature of Conveyance: Grant Deed Date of Conveyance: January 28,1954 C.F. 2220-1 Granted for: (Birbose notrestated) Description: That portion of Lot 11 of Joseph Hyans' Subdivision, as per map recorded in Book 54, page 89, of Miscellaneous Records of said County, described as follows: Beginning at the northeasterly corner of the Southerly 27 feet of said Lot 11; thence Westerly along the northerly line of said Southerly 27 feet of Lot to the northwesterly corner thereof; thence Northerly along the westerly line of said Lot, a distance of 4.3 feet; thence Easterly parallel with the northerly line of said Lot, a distance of 75.40 feet; thence Easter-ly in a direct line to a point on the easterly line of said Lot, distant thereon, 1.9 feet Northerly from said northeasterly corner of said Southerly 27 feet of said Lot; thence Southerly along said easterly line, a distance of 1.9 feet to the point of beginning. EXCEPTING and RESERVING unto the State of California all rights of ingress to or egress from the land herein conveyed, over and across the northerly line thereof. It is the purpose of the foregoing exception and reservation to provide that no easement of access to the Hollywood Freeway shall attach or be appurtenant to the property hereby conveyed. SUBJECT to reservations, restrictions and easements of record. AND BE IT FURTHER KNOWN: FIRST, the Director of Public Works has heretofore found and determined and does hereby find and determine, that the said lands were acquired for State highway purposes and are no longer necessary, and are not now being used for highway uses or purposes; SECOND, that this conveyance is executed pursuant to the authority vested in the Director of Public Works by law and, in particular, by the Streets and Highways Code. Copied by Remey, Mar. 25, 1954; Cross referenced by EhnesVII-LA-2-LA-5 (D-330) 5-20-55 5-20-55

E-133\_

Recorded in Book 43860 Page 245, O.R., February 17,1954; #4093 State of California Grantor: Grantee: California State Chamber of Commerce, Agriculture and

Industry, a non-profit corp. Nature of Conveyance: Grant Deed Date of Conveyance: January 28,1954 Granted for: (Purpose not stated)

That portion of Block 7 of Nichol's Addition to West Los Angeles, as per map recorded in Book 3, Page 569, of Miscellaneous Records of said County, described as

M. M. 150

.5-20-55

follows: Beginning at the most southerly commer of that certain property described in Deed to the State of California, recorded July 22,1948 in Book 27801, Page 355, of Official Records of said County; thence Northwesterly along the southwesterly line of the property so described, a distance of 28 feet; thence Northeasterly, in a direct line to a point on the southeasterly line of said property so described, distant thereon, 34 feet Southwesterly from the most easterly corner thereof; thence Southwest-erly along said southeasterly line to the point of beginning. EXCEPT. EXCEPT\_ ING and RESERVING unto the State of California, any and all rights of ingress to or egress from the land herein conveyed, over and across the northwesterly line thereof. It is the purpose of the foregoing exception and reservation to provide that no easement of access to the Harbor Freeway shall attach or be appurtenant to the property hereby conveyed. SUBJECT to restrictions, reservations and easements of record. AND BE IT FURTHER KNOWN: FIRST, the Director of Public Works has heretofore found and determined and does hereby find and determine, that the said lands were acquired for State highway purposes and are no longer necessary, and are not now being used for highway uses or purposes; SECOND, that this conveyance is executed pursuant to the authority vested in the Director of Public Works by law and, in particular, by the Streets and Highways Code. VII\_LA\_165-LA (D\_839)

Copied by Remey, Mar. 25, 1954; Cross referenced by Ehnes

Recorded in Book 43889 Page 34, O.R., Feb. 19, 1954; Grantor: Eddie Williams and Lillie Mae Williams, h/w #4460 Grantee: <u>State of California</u> Nature of Conveyance: Grant deed MMIT2 Date of Conveyance: December 21, 1953 Granted for: (Purpose not stated) Description: Lot 2 of Angelus Park Tract, as shown on map recorded in Book 9, Page 21 of Maps, in the office of the County Recorder of said County. Accepted by State of California, Jan. 12, 1954 VII-LA-165-LA-3 (3867) W. S. Olive St. S. of Slauson

Copied by Willett, Mar. 26, 1954; Cross Referenced by W.J. Poggione

Recorded in Book 43889 Page 36, O.R., Feb. 19, 1954; #4461 Grantor: Bennie Lawrence and Anna Lawrence, h/w Grantee: <u>State of California</u> Nature of Conveyance: Grant Deed MM172 1953

Date of Conveyance: December 29, Granted for: (Purpose not stated)

**E-133** 

PARCEL 1: Lot 105 of Angelus Park Tract as shown on map recorded in Book 9, page 21 of Maps, in the office of the County Recorder of said County. PARCEL 2: An easement for community driveway purposes over the West 81 feet, 5 inches of the North 3 feet, Description:

8 inches of Lot 104 of said Tract.

Accepted by State of California, January 12, 1954 VII-LA-165-LA-3 (3856) E.S. Flower Street S. of Slauson Ave. Copied by Willett, Mar. 26, 1954; Cross Referenced by M. Poggione B-17-54

262

Description:

Recorded in Book 43889 Page 38, O.R., Feb. 19, 1954; #4462 Grantor: Isiah Sadler, Jr. and Norise Sadler, h/w Grantee: <u>State of California</u> MM171 Nature of Conveyance: Grant Deed 1953 Date of Conveyance: December 29, Granted for: (Purpose not stated) Lot 14 in Block A of the McCarthy Company's Sub-division of the Moneta Avenue and Figueroa Street Description: Tract, as shown on map recorded in Book 6, page 164 of Maps, in the office of the County Recorder of Sald County. Accepted by State of California, Jan. 26, 1954 VII-LA-165-LA-3 (3743) S.S. 58th St., E. of Figueroa Copied by Willett, Mar. 26, 1954; Cross Referenced by W.J. Poggione 8-17-54 said County. Recorded in Book 43889 Page 40, 0.R., Beb. 19, 1954; #4463 Grantor: Delilah R. Roraback, a widow, who acquired title as an unmarried woman Grantee: <u>State of California</u> Nature of Conveyance: Grant Deed MMI71 Date of Conveyance: Jan. 12, 1954 Granted for: (Purpose not stated) Description: Lot 12 in Block E of the McCarthy Company's Moneta Avenue and Figueroa St. Tract No. 2, as shown on map recorded in Book 7, page 137, of Maps, in the office of the County Recorder of said County. Accepted by State of California, Jan. 26, 1954 VII-LA-165-LA-3 (3685) N.S. 55th St., E. of Figueroa St. Copied by Willett, Mar. 26, 1954; Cross Referenced by W.J. Poggrone 8-17-54 Recorded in Book 43889 Page 42, O.R., Feb. 19, 1954; #4464 Grantor: James W. Young and Lillie Mae Young, h/w Grantee: <u>State of California</u> MM171 Nature of Conveyance: Grant Deed Date of Conveyance: December 16, 1953 Granted for: (Purpose not stated) Description: Lot 13 in Block E of the McCarthy Company's Main St. Moneta Avenue and Figueroa St. Tract No. 2 as shown on map recorded in Book 8, Page 159 of Maps, in the office of the County Recorder of said County. Accepted by State of California, Jan. 4, 1954 VII-LA-165-LA-3 (3676) S.S. 54th St., E. of Figueroa Copied by Willett, Mar. 26, 1954; Cross Referenced by W.J. Poggione 8-17-5 Recorded in Book 43889 Page 44, O.R., Feb. 19, 1954; #4465 Grantor: Mattie Johnson and J. T. Johnson, wife and husband Grantee: <u>State of California</u> Nature of Conveyance: Grant Deed MM171 Date of Conveyance: November 24, Granted for: (Purpose not stated) 1953 Description: Lot 13 in Block C of The McCarthy Company's Main St. Moneta Avenue and Figueroa St. Tract, as shown on map recorded in Book 7, page 8 of Maps, in the office of the County Recorder of said County. Accepted by State of California, Dec. 11, 1953 VII-LA-165-LA-3 (3642) N.S. 53rd St. E. of Figueroa St. Copied by Willett, Mar. 26, 1954; Cross Referenced by W. J. Poggione 847-5 E--133

Recorded in Book 43885 Page 351, O.R., Feb. 19, 1954; #4466 Grantor: Roy L. Johnson and Elsie B. Johnson, h/w Grantee: <u>State of California</u> Nature of Conveyance: Grant Deed F. M. 10575 Date of Conveyance: December 15, Granted for: (Purpose not stated) 1953 Granted for: A strip of land 5.00 feet in width being the north-easterly 5.00 feet of Lots 21 and 22 of Tract No. Description: Accepted by State of California, January 6, 1954 VII-LA-9-A (665) SW/S Sta. 636#90 to Sta. 637#40 Copied by Willett, Mar. 26, 1954; Cross Referenced by *Ehnes* 8-4-55 Recorded in Book 43885 Page 349, O.R., Feb. 19, 1954; #4467 Grantor: Puett LaMar Jones, Jr., also known as Puett L. Jones and Evelyn F. Jones, h/w Grantee: <u>State of California</u> Nature of Conveyance: Grant Deed R5/3-5 Date of Conveyance: December 5, 1953 (Purpose not stated) That portion of the northwesterly half of Lot 3 in Block 82 of the Rancho Providencia and Scott Tract, as shown on map recorded in Book 43, Page 47 et seq. of Miscellaneous Records in the office of the County Granted for: Description: Recorder of said County, described as follows: Beginning at the intersection of the center lines of Vine Avenue and Flower Street, as shown on said map; thence along the center line of Flower Street, S. 48° 46' 50" E., 972.55 feet to the northeasterly prolongation of the southeasterly line of said northwesterly half prolongation of the southeasterly line of said northwesterly half of Lot 3; thence along said prolongation and southeasterly line S. 41° 12' W., 456.00 feet to the True Point of Beginning; thence still along said southeasterly line S. 41° 12' W., 106.50 feet; thence N. 48° 46' 50" W., 184.78 feet; thence N. 41° 28' 38" E., 106.50 feet; thence S. 48° 46' 50" E., 184.25 feet to the True Point of Beginning. EXCEPT the southwesterly 50.5 feet of said land. ALSO EXCEPTING therefrom that portion thereof included within the lines of Justin Avenue as conveyed to the City of Glendale by deed recorded in Book 4440, Page 343 of Official Records, in said office. The above described property is a portion of Parcel 6 as shown on Licensed Surveyor's Map filed in Book 13. Page 5 of Record of on Licensed Surveyor's Map filed in Book 13, Page 5 of Record of Surveys in said office. Accepted by State of California, January 4, 1954 VII-LA-4-Gndl (921) Sta. 30 Copied by Willett, Mar. 26, 1954; Cross Referenced by W.J. Paggione 8-17-54 Recorded in Book 43885 Page 347, O.R., Feb. 19, 1954; #4468 Grantor: Victor J. Billstrom and Dorothy P. Billstrom, h/w Grantee: <u>State of California</u> RS13-5 Nature of Conveyance: Grant Deed Date of Conveyance: December 1, 1953 Granted for: (Purpose not stated) Granted for: (Purpose not stated)
Description: Those portions of Lots 1 and 2 in Block 82 of the
Rancho Providencia and Scott Tract, as shown on map
recorded in Book 43, Page 47, et seq., of Miscellaneous
Records, in the office of the County Recorder of said
County, described as follows:
Beginning at the intersection of the center line of Western Avenue
(formerly Vine Avenue) with the center line of Flower Street; thence
along the center line of Flower Street, S. 48°46'50" E., 386.00 feet;
thence S. 41° 12' 30" W., 562.50 feet to the True Point of Beginning;

thence S. 41°12'30" W., 53.25 feet; thence S. 48° 46' 50" E., 200.87 feet; thence N. 41° 20' 34" E., 53.25 feet; thence N. 48° 46' 50" W., 200.95 feet to the True point of Beginning. EXCEPT therefrom the northwesterly 25 feet thereof, for street and highway purposes, as described in the deed to the City of Glendale, recorded in Book 6638, Page 201 of Official Records in said office.

The above described property is a portion of Parcel 25 as shown on Licensed Surveyor's Map filed in Book 13, Page 5 of Record of Surveys in said office.

Accepted by State of California, December 30, 1953 VII-LA-4-Gndl (901) Sta. 35 Copied by Willett, Mar. 26, 1954; Cross Referenced by W.J. Poggione 8-1754

Recorded in Book 43885 Page 345, O.R., Feb. 19, 1954; #4469 Sheldon N. Coit and Doris Coit, h/w Grantor: State of California R5-13-5 Grantee: Nature of Conveyance: Grant Deed

1953

Date of Conveyance: November 30, Granted for: (Purpose not stated)

Those portions of Lots 1 and 2 in Block 82 of the Description: Rancho Providencia and Scott Tract, as shown on map

Rancho Providencia and Scott Tract, as shown on map recorded in Book 43, Page 47, et seq., of Miscellaneous Records, in the office of the County Recorder of said County, described as follows: Beginning at the intersection of the center lines of Western Avenue (formerly Vine Avenue) and Flower Street, as shown on said map; thence along the said center line of Flower Street S. 48°46'50" E., 386.00 feet; thence S. 41° 12' 30" W., 615.75 feet to the True Point of Beginning; thence S. 41° 12' 30" W., 53.25 feet; thence S. 48° 46' 50" E., 200.70 feet; thence N. 41° 20' 34" E., 53.25 feet; thence N. 48° 46' 50" W., 200.87 feet to the True Point of Beginning. EXCEPTING therefrom the northwesterly 25 feet thereof, as conveyed to the City of Glendale for street purposes by deed as conveyed to the City of Glendale for street purposes by deed recorded in Book 4671, Page 330 of Official Records in said office and as recorded in Book 6638, Page 201, of Official Records in said office.

The above described parcel of land is shown as the southwesterly portion of Parcel 25 as shown on Licensed Surveyor's Map filed in Book 13, Page 5 of Record of Surveys in said office. Accepted by State of California, December 23, 1953 VII-LA-4-Gndl (900) Sta. 35 Copied by Willett, Mar. 26, 1954; Cross Referenced by W.J. Poggione

Recorded in Book 43889 Page 46, 0.R., Eeb. 19, 1954; #4472 Grantor: Valeria H. Albrecht also known as Valeria Albrecht, a widow Grantee: <u>State of California</u> Nature of Conveyance: Grant Deed : MM 192 Date of Conveyance: December 29, 1953

Date of Conveyance: December 29, 1953 Granted for: (Purpose not stated) Description: Lot 7 in Block 11 of Tract No. 4768, as shown on map recorded in Book 52, Pages 58 and 59 of Maps, in the office of the County Recorder of said County. Accepted by State of California, January 20, 1954 VII-LA-167-C (2582) W. side Sydney VII-LA-10/-0 (2702) w. Side byune, Copied by Willett, Mar. 26, 1954; Cross Referenced by W. J. Poggione 8-16-54

266 Recorded in Book 43889 Page 50, O.R., Feb. 19, 1954; #4473 Grantor: George Rothenstein, a widower Grantee: <u>State of California</u> MM192 Nature of Conveyance: Grant Deed Date of Conveyance: December 4, 1953 (Purpose not stated) Lot 12 in Block 11 of Tract No. 4768, as shown on map recorded in Book 52, Pages 58 and 59, of Maps, in the office of the County Recorder of said Granted for: Description: County. Accepted by State of California, December 30, 1953 VII-LA-167-C- (2563) E. side Eastern Copied by Willett, Mar. 26, 1954; Cross Referenced by W.J. Poggione 8-16-54 Recorded in Book 13855Page 385, 0 .R., Feb. 19, 1954; #4474 Granter: Joseph M. Belangerl and Ann Belangerl, h/w; said Ann Belangeri acquired title as Ann Belengeri, a married woman Grantee: <u>State of California</u> *NIMI92* Nature of Conveyance: Grant Deed Date of Conveyance: December 11,1953 Granted forP (Purpose not stated) Description: Lot 11 in Block 1A of Tract No.4768, as shown on map recorded in Book 52, Pages 58 and 59, of maps, in the office of the County Recorder of said County. Accepted by State of California, January 12,1954 VII\_LA\_167-C (2562) E. side Eastern Copied, by Remey, Mar. 26, 1954; Cross referenced by W.J. Poggione 8-16-54 Recorded in Book 43885 Page 342, O.R., February 19,1954; #4475 Grantor: Chester A. Hurst and Bessie Hurst, h/w Grantee: State of California Nature of Conveyance: Grant Deed MM 166 Date of Conveyance: January 13,1954 Granted for: (Purpose not stated) Description: Lot 3 in Block 4 of Tract No.11858, as shown on map recorded in Book 220, Pages 43 and 44 of Maps, in the office of the County Recorder of said County. Accepted by State of California, January 26,1954 VII-LA-167-A (1490) N.Side Summerdale Copied by Remey, Mar. 26, 1954; Cross referenced by W. J. Poggione 8-16-52 Recorded in Book 43880 Page 335, O.R., February 19,1954; #4476 John G. Denis, an unmarried man Grantor: MM 173 State of California Grantee: Nature of Conveyance: Grant Deed Date of Conveyance: January 8,1954 Granted for: (Purpose not stated) Granted for: (Purpose not stated) Description: Lot 46 of Peckham's Moneta Avenue Square No.3, as shown on map recorded in Book 10, page 186, of Maps, in the office of the County Recorder of said County. Accepted by State of California, January 26,1954 VII-LA-165-LA-3 (4456) S.S.75th St., E. of Figueroa Street Copied by Remey, Mar. 26, 1954; Cross referenced by W.J. Poggione 8-16-54

Recorded in Book 43880 Page 409, O.R., February 19,1954; #4477 Grantor: Fannie M.Cox, a single woman Grantee: <u>State of California</u> Nature of Conveyance: Grant Deed MM173 Date of Conveyance: December 23,1953 Granted for: (Purpose not stated) Lot 37 of Peckham's Moneta Avenue Square No.3, as shown on map recorded in Book 10, page 186, of Maps, Description: in the office of the County Recorder of said County. Accepted by State of California, January 8,1954 VII-LA-165-LA-3 (4449) N.S.75th St., E.Ex of Figueroa St. Copied by Remey, Mar. 26,1954; Cross referenced by M.J. Poggione 8-16-54 чц. Recorded in Book 43880 Page 411, O.R., February 19,1954; #4478 Ray C.Kent, aka Ray Charles Kent and Mildred Anne Kent, aka Mildred A.Kent, h/w Grantor: State of California Grantee: MM172 Nature of Conveyance: Grant Deed Date of Conveyance: January 12,1954 Recorded in Book 43880 Page 420, O.R., February 19,1954; #4479 Margaret Becker, a widow State of California Grantor: Grantee: MM172 Nature of Conveyance: Grant Deed Date of Conveyance: January 7,1954 Granted for: (Purpose not stated) Description: Lot 51 of Angelus Park Tract, as shown on map recorded in Book 9, Page 21, of Maps, in the office of the County Recorder of said County. Accepted by State of California, January 20,1954 VII-LA-165-LA-3 (3931)E.S.Grand Ave., S.of Slauson Ave. Copied by Remey, Mar. 26,1954; Cross referenced by W. J. Poggione 8-16-54 Recorded in Book 43880 Page 427, O.R., February 19,1954; #4480 Grantor: Swan P.Johnson and Annie Johnson, h/w Grantee: State of California MN172 Nature of Conveyance: Grant Deed Date of Conveyance: January 5,1954 Granted for: (Purpose not stated) Lot 60 of Angelus Park Tract, as shown on map recorded in Book 9, Page 21 of Maps, in the office of the Description: in BOOK 9, Fage 21 01 Maps, in one office County Recorder of said County. Accepted by State of California, January 12,1954 VII-LA-165-LA-3 (3902) W.S.Grand Ave., S. of Slauson Ave. Copied by Remey, Mar. 26, 1954; Cross referenced by W.J. Poggrone 8-16-54 **E-133** 

Recorded in Book 43880 Page 429, O.R., February 19,1954; #4481 Grantor: Hubert I. Martin and R.Elizabeth Martin, h/w State of California Grantee: MM 172 Nature of Conveyance: Grant Deed Date of Conveyance: December 18,1953 Granted for: (Purpose not stated) Description: Lot 11 of Angelus Park Tract, as shown on map recorded in Book 9, Page 21 of Maps, in the office of the County Recorder of said County. Accepted by State of California, January 6,1954 VII-LA-165-LA-3 (3876) W.S. Olive St. E. of Slauson Ave. Copied by Remey, Mar. 26, 1954; Cross referenced by W.J. Poggione 8-16-54 Recorded in Book 43880 Page 431, O.R., February 19,1954; #4482 Grantor: Bert Hanneman and Edna Hanneman, h/w and Emma Drumhiller a widow State of California Grantee: MM172 Nature of Conveyance: Grant Deed Date of Conveyance: January 5,1954 Granted for: (Purpose not stated) Lot 9 of Angelus Park Tract, City of Los Angeles, County of Los Angeles, State of California, as per map recorded in Book 9 page 21 of Maps. Description: Accepted by State of Californie, January 26,1954 Copied by Remey, Mar. 26, 1954; Cross referenced by WJ. Poggiovie 8-16-54 Recorded in Book 43885 Page 404, O.R., February 19,1954; #3026 Grantor: Sol Baum, aka Saul Baum, and Jule J.Baum, h/w Grantee: <u>State of California</u> Nature of Conveyance: Grant Deed MM 178 Date of Conveyance: December 17,1953 Granted for: (Purpose not stated) That portion of the Rancho San Vicente y Santa Monica Description: description: That portion of the Rancho San Vicente y Santa Monica described as follows: Beginning at the northwest corner of the land described in deed to State of California, recorded in Book 24065, page 345,Official Records of said County, said corner being in the southerly line of Sunset Boulevard, 100 feet wide, distant thereon 370.08 feet Westerly from the southwesterly line of Sepulveda Boulevard 100 feet wide: thence along the Westerly line of the law Boulevard, 100 feet wide; thence along the westerly line of sepurveda described in said deed, S. 35°30'00" E., 110.00 feet; thence S.7°27' 52" E., 151.27 feet to the westerly terminus of that course described as N.71°29'23" W., 15.00 feet, in deed to said State recorded in Book 23917, page 285, of said Official Records, said terminus lying in the northerly line of Tract No. 9226, as per map recorded in Book 133, page 66, of Maps, in the office of the County Recorder of said County; thence along said northerly line N.71°29'23" W., 405.34 feet to a point in the curved southeasterly line of said Sunset Boulevard, concave Southeasterly, having a radius of 400.00 feet, from which a tangent to said curve bears 5.48°05'34" W.; thence Northeasterly along said curve an arc distance of 81.91 feet to the point of tangency with a curve, concave Easterly, having a radius of 15.00 feet, from which a tangent common to said curves bears N.59°49'32"E.,; thence leaving said southeasterly line, southerly along said last-mentioned curve an arc distance of 28.18 feet to the point of tangency with a curve, concave Northeasterly having a radius of 80.00 feet, from which a tangent common to said curves bears S.47°48'51" E: thence Southeasterly along said last-mentioned curve an are

distance of 33.06 feet; thence tangent to said curve S.71°29'30"E., 175.78 feet to the most southerly corner of the land described in deed to Kinser, et ux., recorded in Book 22944, page 191, of said Official Records; thence along the easterly line of said land N. 7°56'20" W., 151.85 feet to a point in said southerly line of Sunset Boulevard, distant thereon S.82°03'40" W., 63.83 feet from said point of beginning; thence Northeasterly along said southerly line to said point of beginning. Accepted by State of California, January 6,1954 VII\_LA\_158\_LA\_1 (1136) Sta.262 to 265 250' Lt. Copied by Remey, Mar. 29, 1954; Cross referenced by CUSIMANO 9-30-55 Recorded in Book 43885 Page 414, O.R., February 19,1954; #3029 Jean H.Wilson, a single woman Grantor: State of California Grantee: F.M. 12037-1 Nature of Conveyance: Grant Deed September 8,1953 Date of Conveyance: Granted for: Freeway That portion of Lot 13 of the Kenoak Tract, as shown on map recorded in Book 13, page 2, of Maps, in the Description: office of the County Recorder of said County, described as follows: Beginning at the southwesterly corner of said lot; thence along the southwesterly corner said lot to the southeasterly corner of said lot; thence Northeast-erly, along the southeasterly line of said Lot, 54.15 feet; thence Southwesterly, to a point in the northwesterly line of said lot distant 9.92 feet Northeasterly, from said point of beginning; thence Southwesterly, along said northwesterly line, 9.92 feet to said point of beginning. This conveyance is made for the purposes of a point of beginning. freeway. The grantor further understands that the present intention of the grantee is to construct and maintain a public highway on the lands hereby conveyed in fee. CONDITIONS NOT COPIED Accepted by State of California, November 27,1953 VII\_LA\_26-Pom (122) On Kenoad Dr. Copied by Remey, Mar. 29, 1954; Cross referenced by Ehnes 9-30-54 Recorded in Book 43885 Page 417, O.R., February 19,1954; #3030 Jose G. Saldana and Nellie G. Saldana, aka Manuela G. Saldana, Grantor: h/w State of California Grantee: 'C.S.B-1786-1 Nature of Conveyance: Grant Deed Date of Conveyance: November 24,1953 Granted for: (Furpose not stated) That portion of Lot 29 of El Monte Walnut Place, as Description: per map recorded in Book 6, page 104, of Maps, of said County, described as follows: Beginning at the most southerly corner of said lot; thence along the south-west line of said lot, N.48°27'30" W., 402.86 feet, to the southerly line of Garvey Boulevard, as described in deed re-corded in Book 11646, page 134 of Official Records; thence along said southerly line, N.81°06'10" E., 368.14 meet to the True Point of Beginning; thence continuing N.81°06'10" E, 46.93 feet; thence S.3°15'33" E, 125.61 feet; thence S.81°06'10" W., 34.59 feet; thence N.8°53'50" W., 125.00 feet to the True Point of Beginning. Accepted by State of California, January 12,1954 VII\_LA\_26-B (504) Bet.Francisquito & Vineland Copied by Remey, Mar. 29, 1954; Cross referenced by Garcia 8-24-54

269

E-133

Recorded in Book 43880 Page 445, O.R., February 19,1954; #3031 Grantor: Grace M. Cramer, a widow State of California Grantee: · MM190 Nature of Conveyance: Grant Deed Date of Conveyance: December 7,1953 Granted for: (Purpose not stated) Lot 16 of Tract No.4593 as shown on map recorded in Book 105, Page 48 of Maps, in the office of the County Recorder of said County. EXCEPT the northeast 40 Description: feet shereof. Accepted by State of California, January 12,1959 VII\_LA\_4-Gndl (964) Sta.18+50 Copied by Remey, Mar. 29, 1954; Cross referenced by W. J. Poggione 8-16-54 Recorded in Book 43885 Page 420, O.R., February 19,1954; #3032 H.D.Young and Lucy Young, h/w State of California Conveyance: Grant Deed Grantor: MM 190 Grantee: Nature of Conveyance: Grant Deed Date of Conveyance: December 11,1953 Granted for: (Purpose not stated) The southwesterly one-half of Lot 11 of Tract No.4593 Description: as shown on map recorded in Book 105; page 48 of Maps, in the office of the County Recorder of said County. Accepted by State of California, January 12,1954 VII\_LA\_4-Gndl (961) Sta.20 Copied by Remey, Mar. 29, 1954; Cross referenced by W.J. Poggione 8-16-54 Recorded in Book 43885 Page 424, O.R., February 19,1954; #3033 Pearl M. Stevens, an unmarried woman Grantor: State of California Grantee: MB 81-42 Nature of Conveyance: Grant Deed Date of Conveyance: December 2,1953 Granted for: (Purpose not stated) The southwesterly half of Lot 24 of Tract No.7389, as Description: shown on map recorded in Book 81, Pages 42 and 43 of Maps, in the office of the County Recorder of said County. Accepted by State of California, January 8,1954 VII\_LA\_4\_Gnd1 (928) Sta.28 Copied by Remey, Mar. 29, 1954; Cross referenced by W. J. Poggione 8-16-54 Recorded in Book 43885 Page 428, O.R., February 19,1954; #3034 Grantor: Marcenas Armond Plater, aka Marcenas A.Plater, and Blanche Lorraine Plater, aka Blanche L.Plater, h/w State of Chlifornia MM190 Grantee: Nature of Conveyance: Grant Deed Date of Conveyance: December 3,1953 Granted for: (Purpose not stated) Description: Lots 13 and 14 of Tract No. 8065, as shown on map recorded in Book 110, pages 49 and 50 of Maps, in the office of the County Recorder of said County. Accepted by State of California, December 21,1953 VII\_LA\_4\_Gndl (871) Sta.40 Copied by Remey, Mar. 29, 1954; Cross referenced by W.J. Poggione 8-16-54

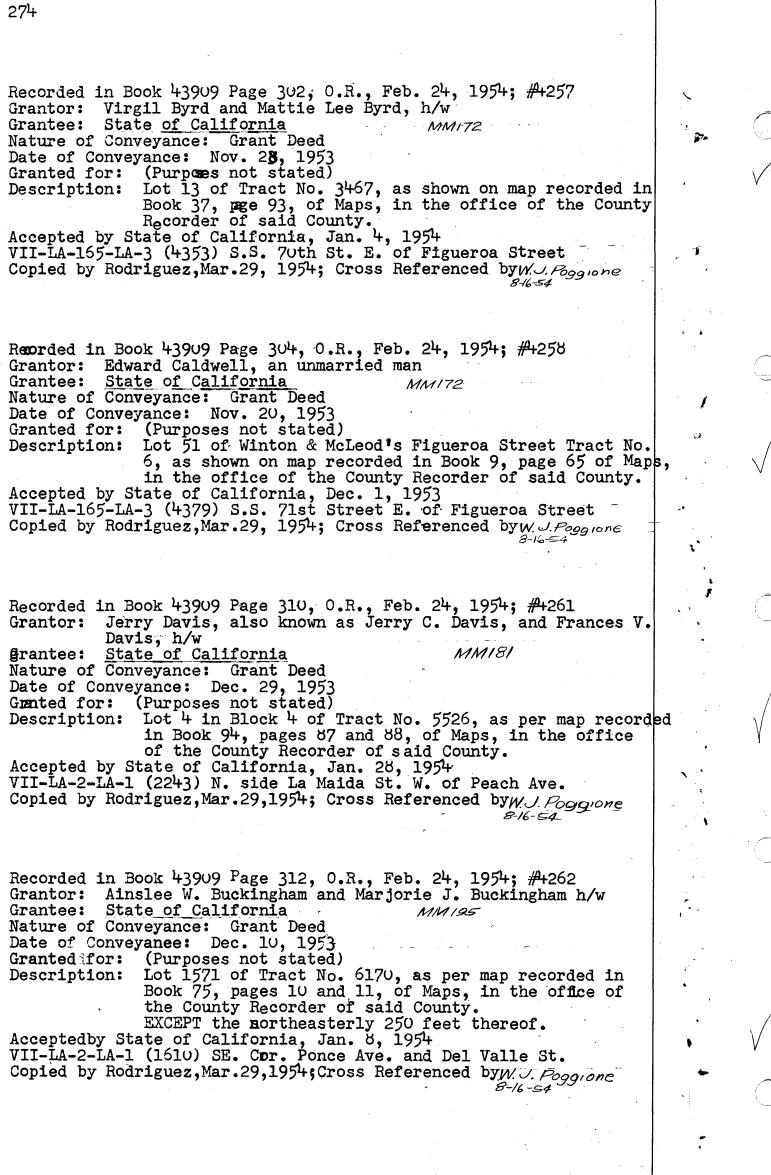
Recorded in Book 43885 Page 432, O.R., February 19,1954; #3035 Grantor: Marion E. Lyons and Joseph L. Lyons, wife and husband State of California Granter: MM 192 Nature of Conveyance: Grant Deed Ance: December 14,1953 (Purpose not stated) Date of Conveyance: Granted for: Description: That portion of Lot 16 in Block 10 of Tract No.4768, as per map recorded in Book 52 at pages 58 and 59 of Maps, in the office of the County Recorder of said County, lying Westerly of a line parallel with and distant Westerly 75.00 feet, measured at right angles, from the Easterly line of said let. Accepted by State of California, December 30,1953 VII-LA-167-C (2591) N.Side Verona Copied by Remey, Mar. 29, 1954; Cross referenced by W.J. Poggione 8-16-54 Recorded in Book 43885 Page 435, O.R., February 19,1954; #3036 Grantor: Robert Nieto and Flora Nieto, h/w Grantee: State of California MM192 Nature of Conveyance: Grant Deed Date of Conveyance: December 15,1953 Granted for: (Purpose not stated) Description: Lot 8 in Block 11 of Tract No. 4768, as shown on map recorded in Book 52, Pages 58 and 59, of Maps, in the office of the County Recorder of said County. Accepted by State of California, January 15,1954 VII-LA-167-C (2581) W.side Sydney Copied by Remey, Mar. 29, 1954; Cross referenced by M. J. Poggione 8-16-54 Recorded in Book 43909 page 442, 0.R., February 24, 1954; #4248 Grantor: Nick Boosalis and Helen I. Boosalis Grantee: <u>State of California</u> Nature of Conveyance: Quitclaim Deed <u>SB-1106</u> Date of Conveyance: February 2, 1954 Public Highway Granted for: Description: The northerly 25 feet of the westerly 34 feet of the easterly 59 feet of the southerly 100 feet of Lot 20 of Meadow Park Tract, as per map recorded in Book 15 page 60 of Miscellaneous Records in the office of the County Recorder of said County. It is understood that the present intention of the State of Califor. nia is to construct and maintain a public highway on the lands hereinabowe described. Accepted by State of California, February 11, 1954 VII LA 164-TOR (183-A) Copied by Cohen, March 29, 1954; Cross Referenced by Garcia 8-24-54 Recorded in Book 43909 page 445, O.R., February 24, 1954; #4249 Grantor: George U. Fujimoto and Kiyoko Fujimoto, h/w Grantee: <u>State of California</u> Nature of Conveyance: Grant Deed MMITI Date of Conveyance: December 18, 1953 Granted for: (purpose not stated) Description: Lot 17 in Block A of the McCarthy Company's Subdivision of the Moneta Avenue and Figueroa Street Tract, as shown on map recorded i n Book 6 page 164 of Maps in the office of the County Recorder of said County. Accepted by State of California, January 6, 1954 W. VII LA 165-LA-3 (3746) S.S. 58th St., E. of Figueroa Copied by Cohen, Mar. 29, 1954; Cross Referenced by W.U. Poggione 8-16-54 **E-133** 

272 Recorded in Book 43909 page 447, O.R., February 24, 1954; #4250 Grantor: Hoover K. Wright and Lena F. Wright, h/w Grantee: State of California C.SB.441-5 Nature of Conveyance: Grant Deed Date of Conveyance: January 5, 1954 Freeway and Adjacent Frontage Road <u>PARCEL 1:</u> The southerly 42.00 feet of the easterly 75.52 feet of Lot 4 in Block 9 of Rosemead, Sheet No. 2 as shown on map recorded in Book 21 pages 114 and Granted for: Description: 115 of Maps in the office of the County Recorder of said County. The southerly 42.00 feet of that portion of Lot 6 in PARCEL 2: PARCEL 2: The southerly 42.00 feet of that portion of Lot 6 in said Block, described as follows: Beginning at the southwesterly corner of said Lot 6; thence along the westerly line of said lot, N. 1° 07' 49" W. 555.00 feet to the northwesterly corner of said Lot 6; thence along the northerly line of said lot, N. 89° 00' 41" E. 187.76 feet; thence parallel with the westerly line of said lot, S. 1° 07' 49" E. to the southerly line of said lot; thence along said southerly line, S. 89° 00' 41" W. 187.76 feet to said point of beginning; Excepting the easterly 110.00 feet thereof. This conveyance is made for the purposes of a freeway and adjacent frontage road. adjacent frontage road. Accepted by State of California, January 26, 1954 XII LA 26-E (1813) E. of Rosemead Copied by Cohen, March 29, 1954; Cross Referenced by W.J. Poggione 8-19-54 Recorded in Book 43909 page 292, O.R., February 24, 1954; #4251-Grantor: Faye Hill Starr, a widow C.S.B. 1786-1 Grantee: State of California Nature of Conveyance: Grant Deed Date of Conveyance: October 30, 1953 (purpose not stated) Granted for: Description: Lot 23 in Block B of Tract No. 11007 as shown on map recorded in Book 193 pages 22 and 23 of Maps in the office of the County Recorder of said County. EXCEPTING the southwesterly 40.00 feet thereof. ALSO EXCEPTING the northwesterly 100.00 feet thereof. (other conditions not copied) Accepted by State of California, December 14, 1953 VII LA 26-B (632) On Baldwin Park Blvd.) Copied by Cohen, March 29, 1954; Cross Referenced by W.J. Poggione 8-19.50 Recorded in Book 43915 page 178, O.R., February 24, 1954; #4252 Grantor: Henry Hansen & Mabelle J. Hansen, who acquired title as Mabelle Hansen, h/w Gratee: <u>State of California</u> Nature of Conveyance: Grant Deed MM190 Date of Conveyance: .December 10, 1953 Granted for: (purpose not stated) Description: Lots 13 and 14 in Block A of Tract No. 7886 as shown on map recorded in Book 127 pages 47 and 48 of Maps in the office of the County Recorder of said County. Accepted by State of California, Jan. 26, 1954 VII-LA-4-Gndl (989) Sta. 17 Copied by Cohan, Mar. 29, 1954; Cross Referenced by W. J. Poggione 8-16-54

Recorded in Book 43909 Page 294, O.R., Feb. 24, 1954; #4253 Grantor: Armando G. Farias and Ines B. Farias, h/w State of California Grantee: MM 192 Nature of Conveyance: Grant Deed Date of Conveyance: Jan. 12, 1954 Granted for: (Purposes not stated (Purposes not stated) Lot 2 of Tract No. 5135, as shown on map recorded in Book 54, Pages 29 and 30, of Maps, in the office of the County Recorder of said County. Description: Accepted by State of California, Jan. 28, 1954 VII-LA-167-C (2552) E. side Eastern Copied by Rodriguez, Mar. 29, 1954; Cross Referenced by W.J. Poggione 8-16-54 Recorded in Book 43909 Page 296, O.R., Feb. 24, 1954; #4254 Walter J. Baxter, an unmarried man <u>State of California</u> Grantor: Grantee: MM166 Nature of Conveyance: Grant Deed vance: Jan. 2, 1954 (Purposes not stated) Lot 74 in Block 3 of Tract No. 6251, as shown on map recorded in Book 67, Pages 7 to 12 inclusive, of Maps, Date of Conveyance: Granted for: Description: in the office of the County Recorder of said County. Accepted by State of California, Jan. 20, 1954 VII-LA-167-A (1429) S.W. cor. San Diego and San Rafael Copied by Rodriguez, Mar.29, 1954; Cross Referenced by W.J. Poggione 8-16-54 Recorded in Book 43909 Page 298, O.R., Feb. 24, 1954; #4255 Grantor: Ira D. Cook and Hazel M. Cook, h/w Grantee: <u>State of California</u> Nature of Conveyance: Grant Deed ММ Date of Conveyance: Dec. 4, 1953 Gmanted for: (Purposes not stated) Lot 230, except the easterly 40.00 feet thereof, and all of Lot 229, in Block 9, Tract No. 6251, as per map recorded in Book 67 at pages 7 to 12 inclusive, of Maps, in the office of the County Recorder of said Description: County. Conditions not copied. Accepted by State of California, Jan. 12, 1954 VII-LA-167-A (1370) N. side San Mateo Copied by Rodriguez, Mar. 29, 1954; Cross Referenced by W. J. Poggione 8-16-54 Recorded in Book 43909 Page 300, O.R., Feb. 24, 1954; #4256 Grantor: <sup>M</sup>ary A. Davidson, an unmarried woman MM173 State of Califonnia Grantee: Nature of Conveyance: Grant Deed Date of Conveyance: Jan. 12, 1954 Granted for: (Purposes not stated Granted for: (Purposes not stated) Description: Lot 50 of Peckham's Moneta Avenue Square No. 3, as shown on map recorded in Book 10, page 186, of Maps, in the office of the County Recorder of said County. Accept ed by State of California, Jan. 26, 1954 VII-LA-165-LA-3 (4468) N.S. 76th St., E. of Figueroa Street Copied by Romriguez, Mar. 29, 1954; Cross Referenced by W. J. Poggione 8-16-54

273

E-133



Recorded in Book 43909 Page 308, O.R., Feb. 24, 1954; #+260 Grantor: Maria R. Alvarez, a widow Grantee: State<u>of California</u> Nature of Conveyance: Grant Deed

Date of Conveyance: Nov. 19, 1953 Granted for: (Purposes not stated)

Description: That portion of Lot 22 of Tract No. 3480, as per map recorded in Book 40, page 50, of Maps, in the office of the County Recorder of said County, described as follows:

Commencing at the most easterly corner of said Lot 22; thence along the northeasterly line of said lot, N. 48°54\*00" W., 50.03 feet to a line that is parallel with and distant 50 feet Northwesterly, measured at right angles, from the southeasterly line of said lot; thence along said parallel line, S. 38°59"45" W., 98.82 feet to the True Poimt of Beginning; thence continuing S. 38°59"45" W., 60 feet to a line which intersects said southeasterly line at a point distant thereon N. 38°59"45" E., 161 feet from the most southerly corner of said lot and intersects the northwesterly line of said lot at a point distant thereon N. 15°25"55" E., 180 feet from the most westerly corner of said lot; thence N. 48°26"37" W., 118478 feet to said point in said northwesterly line; thence along said northwesterly line, N. 15°25"55" E., 40 feet; thence S. 58°37"47" E., 135.85 feet to the True Point of Beginning. Accepted by State of California, Jan. 6, 1954 VII-LA-26-E (1514)

Copied by Rodriguez, Mar. 29, 1954; Cross Referenced by W.J. Poggione

Recorded in Book 43939 page 247, O.R., February 26, 1954; #587 Grantor: Quon How Shing Grantee: <u>State of California</u> F.M. 12013-2 Nature epf Conveyance: Grant Deed <u>CSB-1662-2</u> Date of Conveyance: Nugust 28, 1953 Granted for: (purpose not stated) Description: <u>PARCEL 1</u>: A parcel of land in the City of Los

<u>PARCEL 1</u>: A parcel of land in the City of Los Angeles, County of Los Angeles, State of California, desribed as follows: Beginning at the intersection of the southerly line of Plaza Street with the westerly line of Los Angeles Street: thence southerly along

of the southerly line of Plaza Street with the westerly line of Los Angeles Street; thence southerly along said Los Angeles Street 99.52 feet,more or less, to the intersection of said westerly line with the easterly prolongation of the southerly line of the land described in the deed to Josefa G. de Sepulveda, by deed recorded in Book 38 page 426 of Deeds; thence westerly along said prolongation and along said southerly line 84 feet more or less to a point in the easterly line of Sanchez Street thence northerly along said easterly line 39.67 feet, more or less to the southwest corner of the land awarded to I. W. Hellman, by the final decree of partition hadin Case No. 14482, Superior Court as shown on map recorded in Book 702 page 124 of Deeds, Records: thence easterly along the southerly line of the lands so awarded 67.97 feet to the southeast corner thereof; thence northerly along the easterly line of said land awarded to Hellman, 60 feet to a point in said southerly line of Plaza Street; thence easterly along said Plaza Street 28.01 feet to the point of beginning, together with the east half of Sanchez Street adjoining said land on the West.

<u>PARCEL 2</u>: A prcel of land in the City of Los Angeles, County of Los Angeles, State of California, described as follows: Beginning at the intersection of the easterly line of Sanchez Street with the southerly line of Plaza Street; thence along Plaza Street, South 59° 24' East 67.23 feet to the northwest corner of the Engine. House Lot (so-called)thence along the westerly line thereof South 30° 38' West 60 feet to the northerly line of the lot now or formerly owned by L. M. Bigelow; thence along said line, North 56° 27' West 67.97 feet to the line of Sanchez Street; thence along said street,

North 31° 18' East 56.52 feet to the beginning, together with the East half of Sanchez Street adjoining said land on the West. Accepted by State of California, November 20, 1953 Copied by Cohen, March 30, 1954; Cross Referenced by Garcia 8-24-54 ₩₩₩₽ Recorded in Book 43944 page 126, O.R., February 26, 1954; #440 Grantor: John D. Lusk and Helen E. Lusk, h/w, Paul L. Pierce a married man as his separate property and Helen I. Pratt a single woman Grantee: <u>State of California</u> Nature of Conveyance: Grant D -C.S.B 273 Grat Deed Date of Conveyance: December 17, 1953 Granted for: Public Highway That portion of Lot 4 of Chawner's Subdivision of part Description: Description: That portion of Lot 4 of Chawner's Subdivision of part of Block 2 of the Corona Tract, in the Rancho Santa Gertrudes, as per map recorded in Book 5 page 22 of Record of Surveys in the office of the County Recorder of said County, described as follows: Beginning at the point of intersection of the center line of Cole Road with the center line of Whittier Boulevard, formerly Los Angeles and Santa Ana Road; thence along last said center line, S. 69° 42' 08" East 501.01 feet to the intersection thereof with the northerly prolonga-tion of the easterly line of said Lot 4; thence along said prolonged line and along said lot line, S. 0° 04' 20" E. 53.34 feet to a line parallel with and distant 50.00 feet southwesterly, measured at right angles from said center line of Whittier Boulevard; thence along said parallel line, N. 69° 42' 08" W. 459.35 feet; thence S. 55° 06' 46" W. 17.13 feet; thence S. 89° 55' 40" W. 25.00 feet to a point in the center line of Cole Road, 40.00 feet wide, as conveyed to the County of Los Angeles in deed recorded in Book 4737 page 94 of Deeds, in said Office; thence along said center line N. 0° 04' 20" W. 77.63 feet to the point of beginning. EXCEPTING therefrom that portion lying within the bounds of said Cole Road. center line of Whittier Boulevard, formerly Los Angeles and Santa Cole\_Road. The grantor understands that the present intention of the grantee is to construct and maintain a public highway on the land herein conveyed in fee. herein conveyed in iee. Accepted by State of California, January 12, 1954 VII IA 2-D (841) Sta. 653 to 658 Copied by Cohen, March 30, 1954; Cross Referenced by W.J. Poggione 8-19-54 Recorded in Book 43947 page 41, O.R., February 26, 1954: 4403 Grantor: Robert E. Errington and Elzada S. Errington, h/w Grantee: <u>State of California</u> MM 181 Nature of Conveyance: Grant Deed Date of Conveyance: January 5, 1954 Granted for: (purpose not stated) Lot 17 in Block 1 of Tract No. 5526 as per map re-corded in Book 94 page 87 of Maps in the office of the County Recorder of said County. Description: Accepted by State of California, January 26, 1954 VII LA 2-LA-1 (2190) S.side Morrison St. W. of Orion Ave. Copied by Cohen, March 30, 1954; CrossReferenced by W.J. Poggione 8-16-54

Torrens Doc. 3258-W, Entered on Cert. GAY-124442, Mar. 2, 1954 Recorded in Book 43918 page 444, O.R., February 26, 1954; #4 Grantor: Arch F. Sever and Mary J. Sever, h/w #4402 State of California MB 81-42 Grantee: Nature of Conveyance: Grant Deed Date of Conveyance: December 5, Granted for: (purpose not stated 1953 (purpose not stated) The northeast half of Lot 24 of Tract No. 7389 as Description: shown onmap recorded in Book 81 pages 42 and 43 of Maps in the office of the County Recorder of said County. Accepted by State of California, January 15, 1954 VII IA 4-Gndl (927) Sta. 28 Copied by Cohen, March 30, 1954; Cross Referenced by W. J. Poggione 8-16-50 Recorded in Book 43944 page 122, 0.R., February 26, 1954; #4401 Grantor: Robert L. Brattrud, a single man Grantee: <u>State of California</u> Nature of Conveyance: Grant Deed MR 15-21 Date of Conveyance: January 5, 1954 Granted for: (purpose not stated) That portion of Lot 70 of the McDonald Tract, as per Description: map recorded in Book 15 pages 21 and 22 of Miscellaneous Records in the office of theCounty Recorder of said County, described as follows: Beginning at a point on the east line of said Lot 70, distant 570.46 feet north from the southeast corner thereof; thence north along said east line 85.78 feet; thence west parallel with the south line of said lot 626.95 feet; thence south parallel with the said east line, 85.78 feet; thence east parallel with the south line of said lot, 626.95 feet to the point of beginning. Conditions not copied Accepted State of California, January 15, 1954 VII LA 158-Tor (7236) West of Western Ave. Copied by Cohen, March 30, 1954; Cross Referenced by W.J. Poggione 8-19-54 Recorded in Book 43947 page 242, O.R., February 26, 1954; #4400 Grantor: Loren I. King, a marriedman who acquired title as a Grantee: <u>State of California</u> MM171 widower Nature of Conveyance: Grant Deed Date of Conveyance: December 16, Granted for: (purpose not stated) 1953 Granted for: (purpose not stated)
Description: Lot 18 in Block C of the McCarthy Company's Main St. Moneta Avenue and Figueroa St. Tract, as shown on map recorded in Book 7 page 8 of Maps in the office of the County Recorder of said County.
Accepted by State of California, January 12, 1954
VII IA 165-IA-3 (3647) N.S. 53rd E. of Figueroa St. Copied by Cohen, March 30, 1954; Cross Referenced by M.J. Poggione B-16-54 8-16-54 E-133

Recorded in Book 43947 page 234, O.R., February 26, 1954; #4399 Grantor: Richard Vergara and Betty Vergara, h/w State of California Grantee: MMITI Nature of Conveyance: Grant Deed 1953 Date of Conveyance: December 18, (purpose not stated) Granted for: Lot 50 in Block B of The McCarthy Company's Subdivision Description: of the Moneta Avenue and Figueroa Street Tract as Accepted by State of California, January 28, 1954 VII LA 165-LA-3 (3722) S.S. 57th St. E. of Figueroa Copied by Cohen, March 30, 1954; Cross Referenced by W.J. Poggione 8-16-54 8-16-54 Recorded in Book 43947 page 228, O.R., February 26, 1954; #4398 Grantor: Lois W. Mallory Butcher and Chester A. Butcher, h/w Grantee: <u>State of California</u> Nature of Conveyance: Grant Deed MM 166 Date of Conveyance: December 23, Granted for: (purpose not stated) 1953 Description: Lot 52 in Block 2 of Tract No. 6251 as shown on map recorded in Book 67 pages 7 to 12 inclusive of Maps in the office of the County Recorder of said County. Accepted by State of California, January 26, 1954 VII LA 167-A (1440 Borth side San Rafael Copied by Cohen, March 30, 1954; Cross Referenced by ... Poggione 8-16-54 Recorded in Book 43947 page 221, O.R., February 26, 1954; #4397 Grantor: Anna Georgeff, a widow Grantee: <u>State of California</u> <u>MM192</u> -Nature of Conveyance: Grant Deed Date of Conveyance: December 11, 1953 (purpose not stated) Lots 225 and 226 of Tract No. 5135 as per map recorded in Book 54 pages 29 and 30 of Maps in the office of the County Recorder of said County. Granted for: Description: (conditions not copied) (conditions not copied) Accepted by State of California, January 26, 1954 VII LA 167-C (2538) E.side Eastern near Olympic Copied by Cohen, March 30, 1954; Cross Referenced by W. . Poggione 8-6-54 Recorded in Book 43947 page 213, O.R., February 26, 1954; #4396 Granter: Henry A. Guion and Marguerite Guion, h/w <u>State of California</u> Grantee: . MM192 Nature of Conveyance: Grant Deed Date of Conveyance: December 12, 1953 Granted for: (purpose not stated) Lot 11 of Tract No. 5714 as shown on map recorded in Book 63 pages 45 and 46 of Maps in the office of the Description: County Recorder of said County. Accepted by State of California, January 12, 1954 VII LA 167-C (2579) W.side Sydney Copied by Cohen, March 30, 1954; Cross Referenced by . Poggione 8-16-54

E-133

Recorded in Book 43885 Page 438, O.R., Feb. 19, 1954; #3037 Grantor: Judson C. McIntosh and Constance E. McIntosh, formerly h/w State of California . M.N.192. Grantee: Nature of Conveyance: Grant Deed Date of Conveyance: January 5, 1954 Granted for: (Purpose not stated) (Purpose not stated) Lot 9 of Tract No. 5714, as shown on map recorded in Book 63, Pages 45 and 46, of Maps, in the office of the County Recorder of said County. Description: Accepted by State of California, January 20,1954 VII-LA-167-C (2577) W. side Sydney Copied by Willett, Mar. 26, 1954; Cross Referenced by *W.J. Poggione* 8-16-54 Recorded in Book 43880 Page 441, 0.R., Feb. 19, 1954; #3038 Jose Y. Castillo and Jeanette N. Castillo, h/w State of California MM192 Grantor: Grantee: <u>State of California</u> Nature of Conveyance: Grant Deed Nature of Conveyance: Grant Deed
Date of Conveyance: December 15, 1953
Granted for: (Purpose not stated)
Description: Lot 8 of Tract No. 5135, as shown on map recorded in
Book 54, Pages 29 and 30, of Maps, in the office of
the County Recorder of said County.
Accepted by State of California, January 4, 1954
VII-LA-167-C (2569) W. side Sydney
Conied by Willett.Mar. 26, 1954: Cross Referenced byW./Populate. Copied by Willett, Mar. 26, 1954; Cross Referenced by W. J. Poggione 8-16-54 Recorded in Book 43880 Page 443, O.R., Feb. 19, 1954; Grantor: Alfred S. Romero and Socorro D. Romero, h/w Grantee: <u>State of California</u> *MM192* Nature of Conveyance: Grant Deed Date of Conveyance: December 15, 1953 #3039 (Purpose not stated) Granted for: Granted for: (Purpose not stated) Description: Lot 13 in Block 11 of Tract No. 4768, as shown on map recorded in Book 52, Pages 58 and 59, of Maps, in the office of the County Recorder of said County. Accepted by State of California, January 6, 1954 VII-LA-167-C (2564) E. side Eastern Copied by Willett, Mar. 26, 1954; Cross Referenced by W.J. Poggione B-16-54 8-16-51 Recorded in Book 43880 Page 447, O.R., Feb. 19, 1954; #3041 Grantor: Jack Amos and Beulah Amos, h/w Grantee: <u>State of California</u> Nature of Conveyance: Grant Deed Date of Conveyance: December 28, 1953 MM166 Granted for: (Purpose not stated) Lot 176 and the easterly 5.00 feet of Lot 175 in Block 7 of Tract No. 6251, as shown on map recorded in Book 67, pages 7 to 12 inclusive, of Maps, in the office of the County Recorder of said County. Description: Accepted by State of California, January 15, 1954 VII-LA-167-A (1389) N. side San Miguel Copied by Willett, Mar. 26, 1954; Cross Referenced by W. C. Poggione 8-16-54 E-133

280 Recorded in Book 43880 Page 449, O.R., Feb. 19, 1954; #3042 Grantor: Nicholas Bebek and Antoinette Bebek, h/w Grantee: <u>State of California</u> MM173 Nature of Conveyance: Grant Deed Date of Conveyance: January 8, 1954 Date of Conveyance: January 0, 1994 Granted for: (Purpose not stated) Description: Lot 82 of Peckham's Moneta Avenue Square No. 3, as shown on map recorded in Book 10, page 186, of Maps, in the office of the County Recorder of said County. Accepted by State of California, January 20, 1954 VII-LA-165-LA-3 (4512) N.S. 78th Street E. of Figueroa Street Copied by Willett, Mar. 26, 1954; Cross Referenced by W. Poggione 845-54 8-16-50 Recorded in Book 43889 Page 4, O.R., Feb. 19, 1954; #3044 Grantor: Lester E. Peck, a widower Grantee: <u>State of California</u> MM173 Nature of Conveyance: Grant Deed Nature of Conveyance: Grant Leed Date of Conveyance: December 29, 1953 Granted for: (Purpose not stated) Description: Lot 33 of Peckham's Moneta Avenue Square No. 3, as shown on map recorded in Book 10, page 186, of Maps, in the office of the County Recorder of said County. Accepted by State of California, January 12, 1954 VII-LA-165-LA-3 (4437) S.S. 74th St., E. of Figueroa Street Copied by Willett, Mar. 26, 1954; Cross Referenced by W.J. Poggione 8-16-54 Recorded in Book 43889 Page 6, O.R., Feb. 19, 1954; #3045 Grantor: George R. Yeates and Opal M. Yeates, h/w Grantee: <u>State of California</u> MM173 Nature of Conveyance: Grant Deed Nature of Conveyance: Grant Deed Date of Conveyance: December 21, 1953 Granted for: (Purpose not stated) Description: Lot 32 of Peckham's Moneta Avenue Square No. 3, as shown on map recorded in Book 10, page 186, of Maps, in the office of the County Recorder of said County. Accepted by State of California, January 8, 1954 VII-LA-165-LA-3 (4436) S.S. 74th St., E. of Figueroa Street Copied by Willett, Mar. 26, 1954; Cross Referenced by W. J. Poggione 8-16-54 Recorded in Book 43889 Page 8, O.R., Feb. 19, 1954; #3046 Grantor: Edith Mandel Rubin a married woman who acquired title as Edith Mandel, a widow, dealing with her separate property Grantee: State of California MM172 Nature of Conveyance: Grant Deed Date of Conveyance: October 26, 1953 (Purpose not stated) Granted for: Lot 196 of Winton & McLeod's Figueroa Street Tract Description: No. 5, as shown on map recorded in Book 9, page 68, of Maps, in the office of the County Recorder of said County. Sald County. Accepted by State of California, November 5, 1953 VII-LA-165-LA-3 (4281) N.S. 67th Street E. of Figueroa Street Copied by Willett, Mar. 26, 1954; Cross Referenced by W. Poggione 8-16-54

Recorded in Book 43889 Page 10, O.R., Feb. 19, 1954; #3047 Grantor: Early W. Boatright and Gladys B. Boatright, h/w Grantee: <u>State of California</u> MM172 Nature of Conveyance: Grant Deed Date of Conveyance: December 30, 1993 Granted for: (Purpose not stated) Description: Lot 59 of Angelus Park Tract, as shown on map recorded in Book 9, Page 21 of Maps, in the office of the County Recorder of said County. Accepted by State of California, January 15, 1954 VII-LA-165-LA-3 (3901) W.S. Grand Ave., S. of Slauson Ave. Copied by Willett, Mar. 26, 1954; Cross Referenced by W.J. Poggione 8-16-54 Date of Conveyance: December 30, 1953 Recorded in Book 43889 Page 12, O.R., Feb. 19, 1954; #3048 Grantor: Jesse Goodlow and Mildred Goodlow, h/w Grantee: <u>State of California</u> MM172 Nature of Conveyance: Grant Deed Date of Conveyance: December 21, 1953 Granted for: (Purpose net stated) Date of Conveyance: December 21, 1993 Granted for: (Purpose not stated) Description: Lot 3 of Angelus Park Tract, as shown on map recorded in Book 9, Page 21 of Maps, in the office of the Connty Recorder of said County. Accepted by State of California, January 12, 1954 VII-LA-165-LA-3 (3868) W.S. Olive Street S. of Slauson Ave. Copied by Willett, Mar. 26, 1954; Cross Referenced by *W.J. Poggione* 8-16-54 Recorded in Book 43889 Page 14, O.R., Feb. 19, 1954; #3049 Grantor: Homer G. Wise and Lois Newton Wise, h/w, Grantee: <u>State of California</u> MM172 Nature of Conveyance: Grant Deed Date of Conveyance: January 12, 1954 Granted for: (Purpose not stated) (Purpose not stated) Lot 102 of Angelus Park Tract, as shown on map recorded in Book 9, page 21 of Maps, in the office of the County Recorder of said County. Granted for: Description: Accepted by State of California, January 26, 1954 VII-LA-165-LA-3 (3859) E.S. Flower St. S. of Slauson Ave. Copied by Willett, Mar. 26, 1954; Cross Referenced by W.J. Poggione 8-16-54 Recorded in Book 43889 Page 16, O.R. Feb. 19, 1954; #3050 Grantor: Clorean Goff and Alpha Mae Zeigler, both unmarried women Grantee: <u>State of Califonnia</u> Nature of Conveyance: Grant Deed MM172 Date of Conveyance: December 23, Granted for: (Purpose not stated) 1953 Description: Lot 109 of Angelus Park Tract, as shown on map recorded in Book 9, page 21 of Maps, in the office of the County Recorder of said County. Accepted by State of California, January 12, 1954 VII-LA-165-LA-3 (3852) E.S. Flower St., S. of Slauson Ave. Copied by Willett, Mar. 26, 1954; Cross Referenced by W.J. Poggione B-16-54 8-16-54

E-133

282 Recorded in Book 43885 Page 301, O.R., Feb. 19, 1954; #3051 Grantor: Shelby Jackson and Naomi Jackson, h/w Grantee: <u>State of California</u> Nature of Conveyance: Grant Deed MMITI 1953 Date of Conveyance: December 17, Granted for: (Purpose not stated) Description: Lot 14 in Block E of The McCarthy Company's Moneta Avenue and Figueroa St.Tract No. 2 as shown on map recorded in Book 7, Page 137 of Maps, in the office of the County Recorder of said County. Accepted by State of California, Jan. 4, 1954 VII-LA-165-LA-3 (3683) N.S. 55th St., E. of Figueroa Copied by Willett, Mar. 26, 1954; Cross Referenced by W.J. Poggione 8-16-54 Recorded in Book 43885 Page 276, O.R., Feb. 19, 1954; #3052 Grantor: Arthur Joseph Lepouce, also known as Arthur J. Lepouce, a single man Grantee: <u>State of California</u> Nature of Conveyance: Grant Deed MMITI. Date of Conveyance: January 9, 1954 Granted for: (Purpose not stated) Description: Lots 18 and 19 in Block E of the McCarthy Company's Main St. Moneta Avenue and Figueroa St. Tract No. 2, as shown on map recorded in Book 8, page 159 of Maps, in the office of the County Recorder of said County. Accepted by State of California, Jan. 26, 1954 VII-LA-165-LA-3 (3671) S.S. 54th St. E. of Figueroa St. Copied by Willett, Mar. 26, 1954; Cross Referenced by *W.J.Poggione* 8-16-54 8-16-54 Recorded in Book 43885 Page 252, O.R., Feb. 19, 1954; #3053 Grantor: Mary E. Culpepper, an unmarried woman, who acquired title as a married woman, as my separate property Grantee: <u>State of California</u> MM171 Nature of Conveyance: Grant Deed Date of Conveyance: December 17, 1953 (Purpose not stated) Lot 46 in Block D of the McCarthy Company's Main St. Moneta Avenue and Figueroa St. Tract No. 2 as shown on map recorded in Book 8, Page 159 of Maps, in the office of the County Recorder of said County. Granted for: Description: Accepted by State of California, Dec. 30, 1953 VII-IA-165-LA-3 (3664) N.S. 54th St., E. of Figueroa Copied by Willett, Mar. 26, 1954; Cross Referenced by *N.J. Poggione* 8-16-54 Recorded in Book 43885 Page 181, O.R., Feb. 19, 1954; #3054 Grantor: Samuel M. Polin and Jessie Mae Polin, h/w Grantee: <u>State of California</u> MM171 Nature of Conveyance: Grant Deed Date of Conveyance: November 24, 1953 (Purpose not stated) Lot 47 in Block D. of The McCarthy Company's Main St. Moneta Avenue and Figueroa St. Tract No. 2 as shown on map recorded in Book 8, Page 159 of Maps, in Granted for: Description: Accepted by State of California, Dec. 11, 1953 VII-LA-165-LA-3 (3663) N.S. 54th St., E. of Figueroa Copied by Willett, Mar. 26, 1954; Cross Referenced byw. J. Poggione 8/6-54 E-133

Recorded in Book 43885 Page 178, O.R., Feb. 19, 1954; #3055 Grantor: Domingo Balungay and Vivian H. Balungay, h/w Grantee: State of California MM 171 Nature of Conveyance: Grant Deed Date of Conveyance: October 7, 1953 Granted for: (Purpose not stated) The west 20 feet of Lot 79 and the east 20 feet of Lot 80 of Lennox Figueroa Street Tract, as shown on Description: map recorded in Book 7, Page 88 of Maps, in the office of the County Recorder of said County. The grantor herein Also quitclaims all right, title and interest in and to an easement for roadway purposes over and across a portion of the west 20 feet of said Lot 80. Accepted by State of California, October 22, 1953 Copied by Willett, Mar. 29, 1954; Cross Referenced by VII-LA-165-LA-3 (3541) N.S. of 49th. St., E. of Figueroa Street W.J. Poggione 8-16-54 Recorded in Book 43885 Page 43, O.R., Feb. 19, 1954; #3056 Grantor: Luke J. Castro and Catherine Castro, h/w Grantee: <u>State of California</u> Nature of Conveyance: Grant Deed MM199 Date of Conveyance: December 30, 1953 Granted for: (Purpose not stated) Description: The West 120.00 ft of the South 91.00 feet of Lot 41 of La Fresa Tract, as per map recorded in Book 6, pages 54 and 55 of Maps, in the office of the County Recorder of said County. Accepted by State of California, January 19, 1954 VII-LA-158-Tor (7024) NE corner of 171st & Prairie Ave. Copied by Willett, Mar. 29, 1954; Cross Referenced by W.J.Poggione 8-19-54 Recorded in Book 43931 Page 59, O.R., February 25,1954; #4461 Grantor: Marie M.Harston, aka Marie M.Baynes, and Paul Baynes, wife and husband, aka Paul L.Baynes Grantee: <u>State of California</u> MM166 Nature of Conveyance: Grant Deed Date of Conveyance: Becerber 5,1952 Date of Conveyance: December 5,1953 (Purpose not stated) Lots 192 and 193 in Block 8 of Tract No. 6251, as shown Granted for: Description: on map recorded in Book 67, pages 7 to 12 inclusive, of Maps, in the office of the County Recorder of said County. Accepted by State of California, January 12,1954 VII-LA-167-A (1387) S. side San Miguel Copied by Remey, Mar. 29, 1954; Cross referenced by W.J. Poggione 8-16-54 Recorded in Book 43931 Page 65, O.R., February 25,1954; #4462 Grantor: Betsy Rhee, a singlewoman State of California MM172 Grantee: Nature of Conveyance: Grant Deed Date of Conveyance: January 11,1954 granted for: (Purpose not stated) Description: Lot 29 of Winton & McLeod's Figueroa St. Tract No.5 as shown on map recorded in Book 9, Page 68 of Maps, in the office of the County Recorder of said County. Accepted by State of California, January 19,1954 VII-LA-165-LA-3 (4229) N.S.65th St., E.of Figueroa St. Copied by Remey, Mar. 29, 1954; Gross referenced by W.J. Poggione 8-16-54 E-133 \_

• 1

Recorded in Book 43931 Page 67, O.R., February 25,1954; #4463 Nora Mae Murray, an unmarried woman State of California MM Grantor: Grantee: MM172 Nature of Conveyance: Grant Deed Date of Conveyance: December 28,1953 (Purpose not stated) Lot 108 of Angelus Park Tract, as shown on map re-corded in Book 9, page 21 of Maps, in the office of the County Recorder of said County. Granted for: Description: Accepted by State of California, January 19,1954 VII-LA-165-LA-3 (3853) E.S.Flower St., S. of Slauson Ave. Copied by Remey, Mar. 29,1954; Cross referenced by W.J. Poggione 8-16-54 Recorded in Book 43931 Page 75, O.R., February 25,1954; #4464 Grantor: Bayliss D.Levrett and Virginia M.Levrett, h/w State of California R.5. 13-5 Grantee: Nature of Conveyance: Grant Deed Date of Conveyance: December 29,1953 Granted for: (Purpose not stated) That portion of Lot 2 in Block 82 of the Rancho Description: Providencia and Scott Tract, as per map recorded in BBok 43, Page 47, et seq., of Miscellaneous Records, in the office of the County Recorder of said County, being the southwest half of Parcel No.15 as shown on Licensed Surveyor's Map, filed in Book 13, Page 5 of Record of Surveys, in said office. Accepted by State of California, January 26,1954 VII\_LA\_4\_Gndl (912) Sta.32 Copied by Remey, Mar. 29, 1954; Cross referenced by W. J. Poggione 8-16-54 Redorded in Book 43931 Page 81, O.R., February 25,1954; #4465 Paul L.Baynes and Marie M.Baynes, h/w aka Paul Baynes Grantor: and Marie M. Baynes State of California Grantee: MM166 Nature of Conveyance: Quitclaim Deed Date of Conveyance: December 23,1953 Granted for: (Purpose not stated) Description: All right, title and interest, in and to all that certain real property in the County of Los Angeles, State of California, described as: Lot 194 in Block 8 of Tract No.6251, as shown on map recorded in Book 67 at pages 7 to 12 inclusive, of Maps, in the office of the County Recorder of said County. Accepted by State of California, January 12,1954 VIL-LA-167-A (1388 B) VII\_LA\_167\_A (1388\_B) Copied by Remey, Mar. 29,1954; Cross referenced by W. J. Poggione 8-16-54 Recorded in Book 43931, Page 87, O.R., February 25,1954; #4466 Grantor: Benjamin J.Grainger and May E.Grainger, h/w State of California Grantee: MM 166 Nature of Conveyance: Grant Deed Date of Conveyance: December 10,1953 (Purpose not stated) Granted for: Lot 194 mf in Block 8 of Tract No. 6251, as shown on Description: map recorded in Book 67, pages 7 to 12 inclusive, of Maps, in the office of the County Recorder of said County. Accepted by State of Calif. Jan. 12, 1954 VII\_LA\_167-A (1388) S. side San Miguel Copied by Remey, Mar. 29, 1954; Cross referenced by M. J. Poggione 8-16-54 E-133

Recorded in Book 43931 Page 89, O.R., February 25,1954; #4467 John Cimo and Carmella Cimo, h/w Grantor: State of California Grant Deed Grantee: GrantxRead MM 173 Nature of Conveyance: Date of Conveyance: January 8,1954 Granted for: (Purpose not stated) Description: Lot 40 of Peckham's Moneta Avenue Square No.2, as shown on map recorded in Book 10, page 186, of Maps, in the office of the County Recorder of said County. Accepted by State of California, January 26,1954 VII-LA-165-LA-3 (4461) S.S.75th St., E.of Figueroa St. Copied by Remey, Mar. 29, 1954; Cross referenced by W.J. Poggione 8-16-54 Recorded in Book 43931 Page 97, O.R., February 25,1954; #4468 Manual H. Perez and Maria H. Perez, h/w Grantor: Grantee: <u>State of California</u> Nature of Conveyance: Grant Deed MMITI Date of Conveyance: December 21,1953 Granted for: (Purpose not stated) Description: Lot 13 in Block A of The McCarthy Company's Subdivision of the Moneta Avenue and Figueroa Street Tract, as shown on map recorded in Book 6, page 164, of Maps, in the office of the County Recorder of said Countr. Accepted by State of California, January 12,1954 VII-LA-165-LA-3 (3742) S.S.58th St., E.of Figueroa Copied by Remey, Mar.29,1954; Cross referenced by W. J. Poggione 8-16-54 Recorded in Book 43931 Page 99, O.R., February 25,1954; #4469 Grantor: Alfred E.Edwards and Delsie L.Edwards, Ek/MXX aka Delsia L.Edwards, h/w Stateof California Grantee: MINITI Nature of Conveyance: Grant Deed Date of Conveyance: November 27,1953 Granted for: (Purpose not stated) Lot 14 in Block D of The McCarthy Company's Main St. Description: Moneta Avenue and Figueroa St. Tract as shown on map recorded in Book 7, Page 8 of Maps, in the office of the County Recorder of said County. Accepted by State of California, December 22,1953 VII-LA-165-LA-3 (6656) S.S.53rd St., E.of Figueroa Copied by Remey, Mar.29,1954; Cross referenced by W. J. Poggione 8-16-54 Recorded in Book 43931 Page 103, O.R., February 25,1954; #4470 Grantor: Shelton W.Herrin and Katherine T.Herrin, h/w State of California Grantee: MM 196 Nature of Conveyance: Grant Deed Date of Conveyance: January 13,1954 Granted for: (Purpose not stated) Lot 14 of Tract No.29, as shown on map recorded in Book Description: 12, Page 12#x 173, of Maps, in the office of the County Recorder of said County. EXCEPTING therefrom the northeasterly 125.00 feet of the northwesterly 53.80 feet thereof. Accepted by State of California, January 26,1954 VII\_LA-26-E (1551) W.of La Madera Copied by Remey, Mar. 29, 1954; Cross referenced by W.J. Poggione 8-16-54 1 E-133 -

286 Recorded in Book 43947 page 208, O.R., February 26, 1954; #4395 Grantor: Louis Csenar, a widower Grantee: <u>State of California</u> MM192 Nature of Conveyance: Grant Deed Date of Conveyance: December 28, 1953 (purpose not stated) Granted for: Granted for: (purpose not stated) Description: Lot 5 in Block 11 of Tract No. 4768 as shown onmap recorded in Book 52 pages 58 and 59 of Maps in the office of the County Recorder of said County. Accepted by State of California, January 28, 1954 VII IA 167-C (258+(W. side Sydney Copied by Cohen, March 30, 1954; Cross Referenced by W.J. Poggione 8-16-54 8-15-54 Recorded in Book 43947 page 199, O.R., February 26, 1954; #4393 Grantor: D. C. Phillips, a widower, who acquired title as Dewey C. Phillips Grantee: <u>State of California</u> Nature of Conveyance: Grant Deed MMIDO Date of Conveyance: December 16, 1953 Granted for: (purpose not stated) Description: Lot 8 of Tract No. 4593 as shown on map recorded in Book 105 page 48 of Maps in the office of the County Recorder of said County. Accepted by State of California, January 19, 1954 VII IA 4-Gndl (962) Sta. 20 Copied by Cohen, March 30, 1954; Cross Referenced by W. Poggione 8-16-54 Recorded in Book 43947 page 196, O.R., February 26, 1954; #4392 Grantor: Tom Kitagawa and Mary Yuasa Kitagawa, h/w Grantee: State of California C.S.B.III-3. Grantee: State of California Nature of Conveyance: Grant Deed Date of Conveyance: January 4, 1954 Granted for: (purpose not stated) Lot 33 of Tract No. 7177 as shown on map recorded in Book 84 page 43 of Maps in the office of theCounty Recorder of said County. EXCEPTING the northerly 305 feet thereof. Description: Accepted by State of California, January 20, 1954 VII IA 26-E (1861) At Baldwin Copied by Cohen, March 30, 1954; Cross Referenced by W.J. Poggione 8-19-64 Recorded in Book 43947 page 190, O.R., February 26, 1954; #4391 Grantor: Thomas V. Merchant and Mayves Merchant, h=w <u>State of California</u> MMITS Grantee: Nature of Conveyance: Grant Deed 1953 Date of Conveyance: December 21, (purpose not stated) Granted for: Lot 38 in Block 1 of Tract No. 12799 as shown on map Description: recorded in Book 246 pages 30 and 31 of Maps in the office of the County Recorder of said County. Accepted by State of California, January 26, 1954 VII LA 158-LA-1 (1147) Sta. 265+00 to 266+ 00,600' Rt. Copied by Cohen, March 30, 1954; Cross Referenced by W.J. Poggione 8-19-54

E-133\_

Recorded in Book 43947 page 182, 0.R., February 26, 1954; #4390 Edward Douglas Boykin and Jessie Mae Boykin, h/w Grantor: State of California Grantee: MNITI Nature of Conveyance: Grant Deed Date of Conveyance: December 18, 1953 (purpose not stated) Granted for: Lot 46 in Block D of The McCarthy Company's Moneta Avenue and Figueroa St. Tract No. 2 as shown on map Description: recorded in Book 7 page 137 of Maps in the office of the County Recorder of said County. Accepted by State of California, January 8, 1954 VII LA 165-LA-3 (3692) S.S. 55th St., E. of Figueroa Copied by Cohen, March 30, 1954; Cross Referenced by W.J. Poggione 8-13-54 8-13-54 Recorded in Book 43947 page 113, O.R., February 26, 1954; #4389 Grantor: Dory Hayden, as Executor of the Estate of Lulu Hayden, also known as Lulu Louise Hayden, deceased Grantee: <u>State of California</u> Nature of Conveyance: Grant MM172 Grant Deed Date of Conveyance: December 10, Granted for: (purpose not stated) 1953 Lot 338 of Winton & McLeod's Figueroa Street Tract Description: No. 5, as shown on map recorded in Book 9 page 68 of Maps in the office of the County Recorder of said County. This conveyance is made pursuant to Order Confirming Sale of Real property entered in the matter of the estate of Lulu Hayden, also known as Lulu Louise Hayden, deceased on December 10, 1953, Los Angeles Superior Court Case No. 343199 a certified copy of which Order is attached hereto and made a part hereof. Accepted by Statte of California, January 6, 1954 VII LA 165-LA-3 (4307) S.S. 68th St., E. of Figueroa Street Copied by Cohen, March 30, 1954; Cross Referenced by W.J. Poggione 843-54 Recorded in Book 43947 page 168, O.R., February 26, 1954; #4387 Grantor: Ruben Carabio and Geraldine Carabio, h/w Grantor: State of California Grantee: MM192 Nature of Conveyance: Grant Deed Date of Conveyance: December 29, 1953 Granted for: (purpose not stated) Description: Lot 3 of Tract No. 5714 as shown on map recorded in Book 63 pages 45 and 46 of Maps in the office of the County Recorder of said County. Accepted by State of California, January 20, 1954 VII LA 167-C (2557) E.side Eastern Copied by Cohen, March 30, 1954; Cross Referenced by W.J. Poggione 8-13-54 E-133

287

į,

Ŷ

288 Recorded in Book 43947 page 174, O.R., February 26, 1954; #4388 Grantor: Don R. Ragsdel and Elizabeth M. Ragsdel, h/w MM173 State of California Grantee: Nature of Conveyance: Grant Deed Date of Conveyance: January 16, 1954 Granted for: (purpose not stated) Description: Lot 52 of Peckham's Moneta Avenue Square No. 2 as shown on map recorded in Book 10 page 186 of Maps in the office of the County Recorder of said County. Accepted by State of California, February 1, 1954 VII LA 165-LA-3 (4465) N.S. 76th St., E. of Figueroa St. Copied by Cohen, March 30, 1954; Cross Referenced by W.S. Poggione 8-16-54 #3995 Recorded in Book 43959 page 308, O.R., March 1, 1954; Frank J. Sommer also known as Frank Joseph Sommer and Grantor: Mary M. Sommer, also known as Mary Maude Sommer, h/w State of California Grantee: MM171 Grantee: Deale C. Nature of Coneyance: Grant Deed Date of Conveyance: January 7, 1954 Granted for: (purpose not stated) Lot 9 in Block C of Walter's Moneta Ave. and Figueroa Description: St. Tract, as shown on map recorded in Book 7 page 156 of Maps in the office of the County of Said County. Accepted by State of California, January 28, 1954 VII LA 165-LA-3 (3638) S.S. 52nd Pl. E. of Figueroa St. Cqied by Cohen, March 30, 1954; Cross Referenced by W. Poggione 8-16-5 Recorded in Book 43959 page 310, O.R., March 1, 1954; #3996 Grantor: Walter Rennison and Ruth I. Rennison, h/w <u>State of California</u> MM 196 Grantee: Nature of Conveyance: Grant Deed Date of Conveyance: January 13, 1954 Granted for: Freeway That portion of Lot 13 of Tract No. 29 as RARCEL 1: Description: shown on map recorded in Book 12 page 173 of Maps in the office of the County Recorder of said County, described as follows: Beginning at the most westerly corner of said lot; thence southeasterly along the southwesterly line of said lot to the most southerly corner of said lot; thence northeasterly along the southeasterly line of said lot, a distance of 120.00 feet; thence westerly in a direct-line to a point in the northwesterly line of said lot, distant thereon 60.00 feet northeasterly from said point of beginning; thence southwesterly along said northwesterly line, 60.00 feet to said point of beginning EXCEPT that portion thereof included within the northwesterly 50.00 feet of said lot. PARCEL 2: The northeasterly 10.00 feet of said lot. EXCEPTING therefrom that portion thereof included within the northwesterly 50.00 feet of said lot. The conveyance of Parcel 1 above is made for the purposes of a freeway. Accepted by State of California, January 26, 1954 VII LA 26-E (1550) W. of La Madéra Copied by Cohen, March 30, 1954; Cross Referenced by W.J. Poggione 8-16-54

Recorded in Book 43959 page 317, O.R., March 1, 1954; #3999 Grantor: Bessie May Perrett, a widow who acquired title as Bessie M. Perrett State of California MM 190 Grantee: Nature of Conveyance: Grant Deed Date of Conveyance: December 10, 1953 Granted for: (purpose not stated) Lot 13 of Tract No. 7078 as shown on map recorded in Book 94 page 49 of Maps in the office of the County Recorder of said County. Description: Accepted by State of California, January 12, 1954 VII LA 4-Gndle (Sta. 43) (861) Copied by Cohen, March 30, 1954; Cross Referenced by W. J. Poggione 8-13-54 Recorded in Book 43959 page 319, O.R., Harch 1, 1954; #4000 Grantor: Frank M. Nakamura and Asaye Nakamura, h/w and Sam O. Nakamura and Tokiko Nakamura, h/w Grantee: <u>State of California</u> Nature of Conveyance: Grant Deed C.S.B273 Date of Conveyance: December 16, 1953 Granted for: <u>Public Highway</u> Description: That portion of Lot 2 of Beach's Subdivision of the Toler Tract, as shown on map filed in Book 3 page 19 of Record of Surveys in the office of the County Re-corder of said County, lying northerly of a line parallel with and distant 50.00 feet southerly, mea-sured at right angles from the center line of Whittier Boulevard, 80.00 feet wide. EXCEPT that portion thereof included within the westerly 230 00 feet measured parallel with the portherly line of westerly 230.00 feet, measured parallel with the northerly line of said Lot 2. The grantor understands that the present intention of the grantee is to construct and maintain a public highway on the land herein conveyed in fee. Accepted by State of California, January 26, 1954 VII LA 2-D (870) Sta. 736+20 to 740+30 Rt. Copied by Cohen, March 30, 1954; Cross Referenced by W.J. Poggione 8-19-54 Recorded in Book 43958 page 420, O.R., March 1, 1954; #4001 Grantor: Helen Barnhart, who acquired title as Helen Katheryn Martin as her separate property Grantee: <u>State of California</u> Nature of Conveyance: Grant Deed MM172 Date of Conveyance: November 15, 1953 Freeway and Adjacent Frontage Road Granted for: That portion of Lot 5 of Tract No. 3467 as shown on map recorded in Book 37 page 93 of <sup>M</sup>aps in the office of the County Recorder of said County, described as follows: Beginning at the southeasterly corner of Description: said Lot 5; thence northerly along the easterly line of said lot a distance of 10.0 feet; thence southerly in a direct line to a point in the southerly line of said lot, distant westerly thereon 5.0 feet from said southeasterly corner; thence easterly along said southerly line 5.0 feet to the said point of beginning. This conveyance is made for the purposes of a freeway and adjacent frontage road. Accepted by State of California, January 15, 1954 VII LA 165-LA-3 (4347) N.S.70th St. E. of Figueroa Street Copied by Cohen, March 30, 1954; Cross Referenced by W.J. Foggione 8-13-54 E-133

290 Recorded in Book 43958 page 436, O.R., March 1, 1954; #4002 Grantor: Angie F. Gibson ,a widow, and Lawrence F. Gibson and Gertrude V. Gibson, h/w <u>State of California</u> MM172 Grantee: Nature of Conveyance: Grant Deed Date of Conveyance: January 20, 1954 (purpose not stated) Granted for: Description: Lot 13 of Dutcher's Figueroa St. & Moneta Ave. Tract No. 1, as shown on map recorded in Book 9 page 16 of Maps in the office of the County Recorder of said County. Accepted by State of California, January 28, 1954 VII IA 165-IA-3 (3996) S.S. 61st St. E. of Figueroa St. Copied by Cohen, March 30, 1954; Cross Referenced by W.J. Poggione Recorded in Book 43958 page 438, O.R., Match 1, 1954; #4008 Grantor: C. R. Byland and Elsie Byland, h/w Grantee: <u>State of California</u> Nature of Conveyance: Grant Deed MM172 Nature of Conveyance: Grant Deed Date of Conveyance: January 7, 1954 Granted for: (purpose not stated) Description: Lot 52 of Angelus Park Tract, as shown on map recorded in Book 9, page 21 of Maps in the office of the County Recoder of said County. Accepted by State of California, January 20, 1954 VII IA 165-IA-3 (3930) E.S.Grand Ave. S. of Slauson Ave. Copied by Cohen. March 30, 1954= Cross Referenced bywe Contects Copied by Cohen, March 30, 1954= Cross Referenced by W.J. Poggione 8-13-54 Recorded in Book 43958 page 440, 0.R., March 1, 1954; #4004 Grantor: Filemon Penilla and Mary Penilla, h/w Grantee: <u>State of California</u> Nature of Conveyance: Grant Deed MM172 Date of Conveyance: December 30, 1953 (purpose not stated) Lot 79 of Angelus Park Tract, as shown on map recorded in Book 9 page 21 of Maps in the office of the County Granted for: Description: Recorder of said County. Accepted by State of California, January 15, 1954 VII LA 165-LA-3 (3921) W.S.Grand Ave. S. of Slauson Ave. Copied by Cohen, March 30, 1954; Cross Referenced by W.J. Poggione 8-13-54 Recorded in Book 43958 page 442, O.R., March 1, 1954; #4005 Grantor: Harry E. Logan and Ruth M. Logan, h/w Grantee: <u>State of California</u> MM172 Nature of Conveyance: Grant Deed Date of Conveyance: December 29, 1953 Granted for: (purpose not stated) Description: Lot 100 of Angelus Park Tract, as shown on map recorded in Book 9 page 21 of Maps in the office of the County Recorder of said County. Accepted by State of California, January 26, 1954 VII LA 165-LA-3 (3861) E.S.Flower St., S. of Slauson Ave. Copied by Cohen, March 30, 1954; Cross Referenced by M.U. Poggione 8-13-54

Recorded in Book 43958 page 444, O.R., March 1, 1954; #4006 Grantor: Louis Stelly and Edna C. Stelly, h/w State of California Grantee: MM172 Nature of Conveyance: Grant Deed Date of Conveyance: December 29, 1953 (purpose not stated) Lot 107 of Angelus Park Tract, as shown on map re-corded in Book 9 page 21 of Maps in the office of the Granted for: Description: County Recorder of said County. Accepted by State of California, January 26, 1954 VII LA 165-LA-3 (3854) E.S.Flower St., S. of Slauson Ave. Copied by Cohen, March 30, 1954; Cross Referenced by W.J. Poggione 8-13-54 Recorded in Book 43960 page 417, 0.R., March 1, 1954; #4007 Grantor: Guy Robinson, a widower Grantee: <u>State of Galifornia</u> Nature of Conveyance: Grant Deed MMITI Date of Conveyance: December 22, 1953 (purpose not stated) Granted for: Lot 20 in Block B of The McCarthy Company's Subdivi-Description: Description: Lot 20 in Block B of The McCarthy Company's Subdivision of the Moneta Avenue and Figueroa Street Tract as shown on map recorded in Book 6 page 164 of Maps in the office of the County Recorder of said County.
 Accepted by State of California, January 12, 1954
 VII LA 165-LA-3 (3732) N.S. 58th St. E. of Figueroa Copied by Cohen, March 30, 1954; Cross Referenced by W.J. Poggione 843-54 Recorded in Book 43960 page 415, O.R., March 1, 1954; Grantor: Albert Mugleston and Adelaide Mugleston, h/w #4008 Grantee: <u>State of California</u> Nature of Conveyance: Grant Deed MMITI Date of Conveyance: December 7, 1953 Granted for: (purpose not stated) Description: Lot 20 in Block D of The McCarthy Company's Moneta Avenue and Figueroa St. Tract No. 2, as shown on map recorded in Book 7 page 137 of Maps in the office of the County Recorder of said County. Accepted by State of California, January 6, 1954 VII LA 165-LA-3 (3696) N.S.56th St. E. of Figueroa Copied by Cohen, March 30, 1954; Cross Referenced by W. J. Poggione 8-13:54 Torzens Doc. 198-W, Entered on Cert. 2AW-123616, Jan. 6, 1954 Grantor: Clyde A. Rife and Adeline C. Rife, h/w Grantee: State of California MM 201 Grantee: Nature of Conveyance: Grant Deed Date of Conveyance: Nov. 10,1953 (Purposesnot stated) Lot 4 in Block C of Tract No. 10712, as shown on map recorded in Book 190, pages 38 and 39, of Maps, in the office of the County Recorder of said County. Granted for: Description: Accepted by State of California, Dec. 2, 1953 VII-LA-26-E (1564) On Whistler Copied by Rodriguez, Mar. 31, 1954; Cross Referenced by W. J. Poggione 8-15-54

E-133

292 .\*\* Torrens Doc. 199-W, Entered on Cert. 2AW-123617, Jan. 6, 1954 Gramtor: Guadalupe V. Simms, a widow State of California Grantee: MM 171 Nature of Conveyance: Grant Deed Date of Conveyance: Nov. 5, 1953 Granted for: (Purposes not stated) Lot 28 in Block A of Walter's Moneta Ave. and Description: Figueroa St. Tract, as shown on map recorded in Book 7, pge 156 of Maps, in the office of the County Recorder of said County. Accepted by State of California, Nov. 25, 1953 - -VII-LA-165-LA-3 (3607) N.S. 52nd St., E. of Figueroa Copied by Rodriguez, Mar. 31, 1954; Cross Referenced by W.J. Poggione 8-13-54 Torrens Doc. 320-W, Entered on Cert. 2AW-123648, Jan. 8, 1954 Jerrold É. Campbell and Dorothy L. Compbell, h/w Grantor: State of California Grantee: MM155 Nature of Conveyance: Grant Deed Date of Conveyance: Oct. 30, 1953 Granted for: (Purposes not stated) Description: Lot 81 of Tract No. 13034, as shown on map recorded in Book 257, Pages 14 and 15 of Maps, in the office of the County Recorder of said County. Accepted by State of California, Nov. 24, 1953 VII-LA-26-EMte (1354) Copied by Rodriguez, Mar. 31, 1954; Cross Referenced by W.J. Poggione 8-13-54 Torrens Doc. 454-W, Entered on Cert. 2AW-123684, Jan. 12, 1954 Grantor: Raymond C. Spoelstra, a widower State of California Grantee: MM155 Nature of Comveyance: Grant Deed Date of Conveyance: Oct. 29, 1953 Granted for: (Purposes not stated) Description: Lot 83 of Tract No. 13034, as shown on map recorded in Book 257, Pages 14 and 15 of Maps, in the office of the County Recorder of said County. Accepted by State of California, Dec. 2, 1953 VII-LA-26-EMte (1352) W. of Hoyt Copied by Rodriguez, Mar. 31, 1954; Cross Referenced by W.J. Poggione 8-13-54 Torrens Doc. 455-W, Entered on Cert. 2AW-123685, Jan. 12, 1954 Grantor: Jesse Sameul Hepner, also known as Jesse Samuel Hepner, and Vera Katherine Hepner, h/w Grantee: <u>State of California</u> Nature of Conveyance: Grant Deed F.M. 11786-3 Date of Conveyance: Oct. 30, 1953 Granted for: Freeway and Adjacent Frontage Road Description: PARCEL 1: That portion of Lot 7 of Block 27 of the Phillips Tract, as shown on map recorded in Book 9, pages 3 and 4, of Miscellaneous Records, in the office of the County Recorder of said County, described as follows: Beginning at the intersection of the westerly line of said lot with the northeny line of the land described in Certificate of Title No. ME-1475, on file in the office of the Registrar of Land Titles of said County, said northerly line being parallel with and distant 147 feet Northerly, measured at right angles, from the northerly line of Lot 39 of Tract No. 930, as shown on map recorded in Book 17, pages 38 and 39, of Maps, in the office of said Recorder; thence along said westerly line, N. 0°29'25" W., 67.01 feet to a line parallel with and distant 67.00 feet Northerly, measured at right angles,

from the northerly line of the land described in said certificate **f** Title No. ME-1475; thence along said last mentioned parallel line, S. 89°34'50" E., 203.28 feet; thence N. 0°25'10" E., 2.00 feet to a curve, concave to the North and having a radius of 958.00 feet; thence Easterly along said curve, from a tangent which bears S. 89°34'50" E., through an angle of 10°38'05", a distance of 177.82 feet; thence tangent to said curve, N. 79°47'05" E., 291.25 feet to the easterly line of said Lot 7; thencealong said easterly line, S. 0°29'52" E., 139.22 feet to the northerly line of the land de-scribed in said Certificate of Title No. ME-1475; thence along said last mentioned northerly line, N. 89°34'50" W., 667.49 feet to the point of beginning. point of beginning. point of beginning. <u>PARCEL 2</u>:Also granting all right, title and interest in and to that portion of said Lot 7, lying Southerly of a line which is parallel with and distant 70.00 feet Northerly, measured at right angles, from the northerly line of Lot 39 of Tract No. 930, as shown on map recorded in Book 17, pages 38 and 39, of Maps, in the office of the County Recorder of said County. Said parcel 2 being that por-tion of land condemned for public use and described in Document No. 190540, filed in the office of the Registrar of Land Titles of said County and entered on Certificate of Title No. KF-91029, in the office of said Registrar. 5-9 ŧ. C Ľ, 0 4 office of said Registrar. 19 This conveyance is made for the purposes of a freeway and adjacent frontage road. Conditions not copied. Accepted by State of California, December 7, 1953 VII-LA-26-WCov (1119) W. of Citrus Copied by Rodriguez, Mar. 31, 1954; Cross Referenced by Ehnes 18, Mar 9-30-55 2885. Recorded in Book 43959 Page 313, O.R., Mar. 1, 1954; #3997 Grantor: Ben Iverson, and Emma R. Iverson, h/w U State of California Grantee: L.S. 13-5 ្តដំ Nature of Conveyance: Grant Deed Date of Conveyance: Dec. 29, 1953 De (Purposes not stated) All that real property in the City of Glendale, in the County of Los Angeles described as follows: Those portions of Lots 1 & 2 Block 82 of the Rancho Granted for: Description: : E: : be D Providencia & Scott Tract, in the County of Los Angeles as recorded in Book 43 Page 47 of Misscellaneous 2 Records, described as follows: Beginning at the intersection of the centerline of Western Ave. (formerly Vine Ave.) with the Centerline of Flower St, as shown on said map; thence along said centerline of Flower St, S. 48°46'50"E 386.00 feet; thence S. 41°12'30" W. 509.25 feet to the true point of beginning; thence S. 41°12'30" W. 53.25 feet; thence S. 48°46' 5.200.05 feet; thence N. 41°20'34" E. 53.25 feet; thence N. 48°46' 5.201.07 feet to the trueportion of beginning. Except therefrom the Northwesterly 25 feet thereof, as conveyed the above described parcel of land is a point of the Southwesterly 1/2 of Parcel #26 as shown on Licensed survey's Map, recorded in Book 13 Page 5 in Records of Surveys. Copied by Rodriguez, Mar. 31.1954; Cross Referenced by W.J. Poopuone B-13-54 Records, described as follows: 8 Copied by Rodriguez, Mar. 31, 1954; Cross Referenced by W.J. Poggione 8-13-54. Corrected to be "W Doc. 2609, Jun. 7, 1954, O.R.44747-158 Corrected to be "E" E-133

294

Torrens Doc. 856-W, Entered on Cert. 2AW-123784, Jan. 19,1954 Grantor: Toshio Bill Ishida and Masako Ishida, h/w Grantee: State of California MMITI Nature of Conveyance: Grant Deed Date of Conveyance: Nov. 20, 1953 (Purposes not stated) Lot 15 in Block D of The McCarthy Company's Main St. Moneta Avenue and Figueroa St. Tract as shown on map recorded in Book 7, Rege 8 of Maps, in the office of the County Recorder of said County. Granted for: Description: Accepted by Stat e of California, Dec. 2, 1953 VII-LA-165-LA-3 (3655) S.S. 53rd St., E. of Figueroa Copied by Rodriguez, April 1, 1954; Cross Referenced by W.J. Poggione 8-13-5 Torrens Doc. 858-W, Entered on Cert. 2AW-123785, Jan. 19,1954 Grantor: Clarence K. Gray and Mary A. Gray, h/w <u>Sate of California</u> MM 201 Grantee: Nature of Conveyance: Grant Deed Date of Conveyance: Dct. 29, 1953 Granted for: Freeway Purposes That portion of Lot 7 of Tract No. 10843, as shown on map recorded in Book 189, page 37, of Maps, in the office of the County Recorder of said County, described Description: as follows: Commencing at a point in the center line of Cogswell Road, as shown on said map, distant thereon S. 22°38'18" W., 278.08 feet from the center line of Exline Street (shown on said map as Olive Street); thence in a direct line, S. 6**8**°32'43" E., 581.52 feet to the True Point of Beginning of this description; thence S. 76°12'29" E., 76.09 feet to the southeasterly line of said lot; thence Northeasterly along said southeasterly line 31.86 feet to thence Northeasterly, along said southeasterly line, 31.86 feet to the most easterly corner of said lot; thence Northwesterly, along the northeasterly line of said lot to the most northerly corner of said lot; theme Southwesterly, along the northwesterly line of said lot, 44.00 feet to said direct line; thence Easterlyalong the same 24.85 feet to said True Point of Beginning. This conveyance is made for the purposes of a freeway. Conditions not copied. Accepted by State of California, Dec. 2, 1953 VII-LA-26-E (1598) E. of Cogswell Copied by Rodriguez, Mpril 1, 1954; Cross Referenced by W.J. Poggione -18-54 Torrens Doc. 953-W, Entered on Cert. 2AW-123815, Jan. 20,1954 Grantor: Ora S. Morris, a widow Grantee: State of California MM190 Nature of Conveyance: Grant Deed Date of Conveyance: Nov. 24, 1953 (Purposes not stated) Granted for: The southeasterly 158 feet of Lot 6 of Tract No. 6811, as shown on map recorded in Book 74, page 40 of Maps, in the office of the County Recorder of said County. Description: Accepted by State of California, Dec. 14, 1953 VII-LA-4-Gndl (802) Sta. 56 Copied by Rodriguez, Mpril 1, 1954; Cross Referenced by W. J. Poggione 8-13-54 E-133 -

Torrens Doc. 1039-W, Entered on Cert. MD-1016, Jan. 21, 1954 Grantor: Kenneth S. Pitzer and Jean M. Pitzer, h/w Grantee: <u>State of California</u> *C.S.B. 2037-3* 

Nature of Conveyance: Quitclam Deed Date of Conveyance: Nov. 13, 1953 Granted for: Freeway Purposes\_

Granted for: Free Description: That

G

That portion of the land described in Certificates of Title Nos. MD-1016 and IV-80331 on file in the office of the Registrar of Titles of said County, lying within the following described land:

That portion of Lots 29 and 30 of Loop and Meserve Tract, as shown on map recorded in Book 52, page 1, of Miscellaneous Records, in the office of the County Recorder of said County, and of Lot 21 of the North East Pomona Tract, as shown on map recorded in Book 5, page 461, of said Miscellaneous Records, described as follows:

Commencing at a point on the center line of San Jose Avenue, distant S. 89°35'40" E., 1270 feet from the intersection of said center line with the center lineof Mountain Avenue, said center lines are as shown on map of Tract No. 3259, recorded in Book 34, page 23, of Maps, in the office of said County Recorder; thenee parallel with the westerly line of said Lot 29, S. 0°26'25" E., 411.48 feet to the true point of beginning; thence N. 88°32'15" E., 170.89 feet; thence N. 84°39'25" E., 1179.66 feet to a point in the westerly line of Alexander Avenue, as shown on said map of North East Pomena Tract, bearing S. 89°30'59" W., 30 feet from a point in the center line of said Alexander Avenue, distant S. 0°29'01" E., 348.26 feet from the intersection of said last mentioned center line with the said center line of San Jose Avenue, said intersection being the northeasterly corner of said Lot 21; thence N. 89°30'59" "., 30.00 feet to said center line of Alexander Avenue; thence along said last mentioned center line, S. 0°29'01" E., 343.64 feet; thence S. 88°53'16" W., 1376.57 feet to a point in said parallel line distant S. 0°26'25" E., 255.89 feet from the true point of beginning; thence N. 0°26'25" W., 255.89 feet to the true point of beginning.

This quitclaim deed is made for the purposes of a freeway. Conditions not copied.

Accepted by **S**tate of California, Jan. 20, 1954 VII-LA-26-CLA (6 E) Copied by Rodriguez, April 1, 1954; Cross Referencedby *N.J. Poggione* 8-18-54

Torrens Doc. 1107-W, Entered on Cert. 2AW-123855, Jan. 22, 1954 Grantor: Kenneth S. Pitzer and Jean M. Pitzer, h/w Grantee: <u>State of California</u> C.5.B 2037-3 Nature of Conveyance: Grant Deed Date of Conveyance: Nov. 13, 1953 Granted for: <u>Freeway Purposes</u> Nescription: That portion of the east half of Lot 29, Loop and

 Freeway runposes
 That portion of the east half of Lot 29, Loop and Meserve Tract, in the City of Claremont, County of Los Angeles, State of California, as shown on map recorded in Book 52, page 1, of Miscellaneous Records, in the office of the Recorder of said County, defollows:

scribed as follows:

Commencing at a point inthe center line of San Jose Avenue, as shown on map of Tract No. 3259, recorded in Book 34, page 23, of Maps, in the office of said Recorder, distant along said center line South 89°35'40" East 1270 feet from the center line of Mountain Avenue, as shown on said Tract No. 3259; theme parallel with the westerly line of said Lot 29 South 0°26'25" East 411.48 feet to the true point of beginning; thence South 88°32'15" West 610.03 feet to the westerly line of the easterly half of said Lot 29; thence along said last mentioned westerly line, South 0°26'25" West 170.03 feet to a line parallel with and distant 170 feet southerly, measured at

E-133

296

A.

said

right angles, from/course hereinabove described as having a bearing of South 88°32'15" West and a length of 610.03 feet; thence along said parallel line North 88°32'15" East 610.03 feet to a line parallel with the westerly line of said Lot 29 and which passes through the true point of beginning; thence along said parallel line North 0°26'25" West 170.03 feet to the true point of beginning. This conveyance is made for the purposes of a freeway.

Conditions not copied. Accepted by State of California, Dec. 22, 1953 VII-LA-26-Cla (3) 682+60 to 688+70 Copied by Rodriguez, April 1,1954; Cross Referenced by W. J. Pagoione

Torrens Doc. 1116-W, Entered on Cert. 2AW-123857, Jan. 22, 1954 Grantor: Joseph Sein and Ruth Sein, h/w as j/t, as to an undivided one half interest; and Max Sein and Eva Sein, h/w, as

State of California Grantee: C.S.B. 1786-2 Nature of Conveyance:

Grant Deed Date of Conveyance; Oct. 16, 1953

Granted for: Freeway Purposes Description:

Those portions of Lots 4 and 5 of the Reichard Tract, shown on map recorded in Book 10, page 121, of Maps, in the office of the County Recorder of said County,

j/t

as

shown on map recorded in Book 10, page 121, of Maps, in the office of the County Recorder of said County, described as a whole as follows: Beginning at a point in the easerly line of said Lot 5, distant North 4°20'59" East, 802.13 feet from the southeasterly corner of said Lot 4, said point being the most northerly corner of the land described in Certificate of Title No. MU-6079, on file in the office of the Registrar of Land Titles of said County; thence southerly along the westerly line of the land described in said certificate, being a curve concave westerly and tangent to said easterly line, having a radius of 795.00 feet through a central angle of 13°11'09", a distante of 182.96 feet to the end of said curve; thence continuing along said westerly line, South 20°34'22" West, 568.57 feet to a point in a line that is parallel with and distant northerly 87.00 feet, measured at right angles, from the southerly line of said Lot 4, distant along said parallel line, North 89°34'50" West 180.23 feet from the easterly line of said Lot 4; thence along said parallel line, North 89°34'50" West, 67.03 feet; thence along the westerly line of the land described in Certificate of Title No. RZ-46534, on file in the office of said Registrar of Land Titles, North 4°17'00" East, 67.15 feet to a line parallel with and distant Northerly 154.00 feet, measured at right angles, from the southerly line of said Lot 4; thence along said last described parallel line, South 89°34'50" East, 49.64 feet; thence North 22° 43'03" East, 494.11 feet to the intersection of this course with a curve, concave westerly and having aradius of 700.00 feet, said last mentioned curve being tangent to a line parallel with and distant 20 feet westerly, measured at right angles. from the easterly line mentioned curve being tangent to a line parallel with and distant 20 feet westerly, measured at right angles, from the easterly line of said Lot 5; thence northerly from a tangent which bears North 18°35'47" East along said curve through an angle of 14°14'48", a distante of 174.06 feet to said last mentioned parallel line; thence along said last mentioned parallel line, North 4°20'59" East 54.16 feet to the northerly line of said lot; thence along said northerly line, South 88°00'38" East 20.02 feet to said easterly line of Lot 5; thence along said easterly line, South 4°20'59" West, 34.87 feet to said point of beginning. said point of beginning.

This conveyance is made for the purposes of a freeway. Conditions not copied. Accepted by State of California, Dec. 21, 1953 VII-LA-26-WCov (1068) Sunset Underpass Copied by Rodriguez, April 1, 1954; Cross Referenced by W.J. Poggione

8-13-54

Torrens Doc. 1292-W, Entered on Cert. 2AX-123903, Jan. 26, 1954 Grantor: Archie O. Rutherfurd and Lilla B. Rutherfurd, h/w State of California Grantee: MM201 ... Nature of Conveyance: Nature of Conveyance: Grant Deed Date of Conveyance: Nov. 7, 1953 Granted for: Freeway Purposes That portion of Lot 8 ofTract No. 10843, as shown on map recorded in Book 189, page 37, of Maps, in the office of the County Recorder of said County, de-scribed as follows: Description: Commencing at a point in the center lineof Cogswell Road, as shown on said map, distant thereon S. 22°38'18" W., 278.08 feet from the center line of Exline Street (shown on said map as Olive Street); thence S. 68°32'43" E., to the northwesterly line of said lot and the True Point of Beginning of this description; thence continuing S. 68°32'43" E., 100.02 feet to the southeasterly line of said lot: thence Northeasterly. along said southeasterly line of said lot; thence Northeasterly, along said southeasterly line, 44.00 feet to the most easterly corner of said lot; thence Northwesterly, along the northeasterly line of said lot to the most northerly corner of said lot; thence Southwesterly, along the northwesterly line of said lot, 46.00 feet to theTrue Point of Beginning. This conveyance is made for the purposes of a freeway. Conditions not copied. Accepted by State of California, Dec. 11, 1953 VII-LA-26-E (1596) E. of Cogwell Copied by Rodriguez, Mgril 1, 1954; Cross Referenced by N.J. Poggione 8-18-54 1 I Torrens Doc. 1294-W, Entered on Cert. 2AX-123904, Jan. 26, 1954 Grantor: Maud L. McMurtrey, a widow, and Evelyn L. Smethere, a married woman. <u>State of California</u> MM 201 Grantee: Nature of Conveyance: Grant Deed Date of Conveyance: Nov. 11, 1953 Granted for: (Purposes not stated) Description: Lot 8 in Block B of Tract No. 10712, as shown on map recorded in Book 190, pages 38 and 39, of <sup>M</sup>aps, in the office of the County Recorder of said County. Accepted by State of California, Dec. 7, 1953 VII-LA-26-E (1572) On Whistler Copied by Rodriguez, April 1, 1954; Cross Referenced by W.J. Poggione 8-18-54 Torrens Doc. 1433-W, Entered on Cert. 2AX-123955, Jan. 28, 1954 Grantor: Ralph J. Schlotter, a single man, and Mildred McLaren, a married woman, who acquired title as Mildred O.H. Schlotter, an unmarried woman. Grantee: State of California MM/ Nature of Conveyance: Grant Deed MM 165 Date of Conveyance: Oct. 26, 1953 (Purposes not stated) Granted for: Description: Lot 17 in Block D of Tract No. 11342, as shown on map recorded in Book 203, pages 38 and 39 of Maps, in the office of the County Recorder of said County. Accepted by State of California, Not. 10,1953 VII-LA-167-A (1529) S. Side Fertile Copied by Rodriguez, April 1, 1954; Cross Referenced by W. J. Poppione E-133

•

298 Torrens Doc. 2529-W, Entered on Cert. 2AY-124232, Feb. 17, 1954 Grantor: Gustavo Lopez and Helen Lopez, h/w Grantee: <u>Mate of California</u> MB 8/-42 Nature of Conveyance: Grant Deed Date of Conveyance: Dec. 2, 1953 Granted for: (Purposes not stated) Description: The southwest 50 feet of Lot 14 of Tract No. 7389, as shown on map recorded in Book 81, Pages 42 and 43 of Maps, in the office of the County Recorder of said County. Accepted by State of California, Jan. 12, 1954 VII-LA-4-Gndl (936) Sta. 27 Copied by Rodriguez, April 1, 1954; Cross Referenced by W. J. Poggione -13-54 Torrens Doc. 2430-W, Entered on Cert. 2AY-124207, Feb. 16, 1954 Grantor: Elbert V. Mauck and Ruth L. Mauck, h/w Grantee: <u>State of California</u> Nature of Conveyance: Grant Deed C.S.B. 441-6 Date of Conveyance: Dec. 16, 1953 Granted for: (Purposes not stated) Description: That portion of Lot 7, of Guess Tract, as shown on map recorded in Book 21, page 63, of Maps, in the office of the Recorder of said County, described as follows: Beginning at the northeast corner of said Lot 7; thence along the northerly line of said lot, N. 88°51'35" W., 514.55 feet; thence parallel with the easterly line of said lot, S. U°45'20" E., to a point distant N. U°45'20" W., 16U.000 feet from the southerly line of said Lot 7, said last mentioned point being the True Point of Beginning; thence S. U°45'20" E., 40.000 feet; thence parallel with said southerly line, S. 89°04'00" W., 174.92 feet; thence parallel with said easterly line, N. U°45'20" W., 40.000 feet; thence N. 89°04'00" E., 174.92 feet to the True Point of Beginning. Accepted by State of California, Jan. 6, 1954 VII-LA-26-E (1838) On Brookline Copied by Rodriguez, April 1, 1954; Cross Referenced byW.J.Pogguene Granted for: (Purposes not stated) Copied by Rodriguez, April 1, 1954; Cross Referenced by W.J. Poggione 8-13-54 Torrens Doc. 2431-W, Entered on Cert. 2AY-124207, Feb. 16, 1954 Grantor: Herbert C. Forst and F. Ruth Forst, h/w Grantee: <u>State of California</u> Nature of Conveyance: Quitclaim Deed C.S. B. 44/-6 Date of Conveyance: Dec. 17, 1953 Granted for: (Purposes not stated) The easterly 25.00 feet of that portion of Lot 7, of Description: Guess Tract, as shown on map recorded in Book 21, page 63 of Maps, in the office of the Recorder ofsaid of of Maps, in the office of the Recorder ofsaid County, described as follows: Beginning at the northeast corner of said Lot 7; thence along the northerly line of said lot, N. 88°51'35" W., 514.55 feet; thence parallel with the easterly line of said lot, S. 0°45'20" E., to a point distant N. 0°45'20" W., 160.00 feet from the southerly line of said Lot 7, said last mentioned point being the True Point of Be-ginning; thence S. 0°45'20" E., 40.00 feet; thence parallel with said southerly line, S. 89°04'00" W., 174.92 feet; thence parallel with said easterly line, N. 0°45'20" W., 40.00 feet; thence N. 89° 04'00" E., 174.92 feet to the True Point of Beginning. Accepted by State of California. Jan. 6. 1954 Accepted by State of California, Jan. 6, 1954 VII-LA-26-E. (1838-A) Copied by Rodriguez, April 1, 1954; Cross Referenced by N.J. Poggione

E-133

Torrens Doc. 2532-W, Entered on Cert. 2AY-124233, Feb. 17, 1954 Grantor: Ruth Mosley, a single woman Grantee: <u>Stateof California</u> Nature of Conveyance: Grant Deed W MM173 Date of Conveyance: Dec. 15, 1953 (Purposes not stated) Granted for: Description: Lot 11 of Peckham's Moneta Avenue Square No. 3, as shown on map recorded in Book 10, page 186, of Maps, in the office of the County Recorder of said County. Accepted by State of California, Jan. 4, 1954 VII-LA-165-LA-3 (4412) N.S. 73 rd st., E. of Figueroā Street Copied by Rodriguez, April 1, 1954; CrossReferenced by Gorcia 7-8-54 Torrens Doc. 2434-W, Entered on Cert. 2AY-124208, Feb. 16, 1954 Raymond Gonzales and Maria Gonzales, h/w Grantor: State of California Grantee: MB. 81-42 Natureof Conveyance: Grant Deed Date of Conveyance: Dec. 1, 1953 Granted for: (Purposes not stated) Description: The southwest half of Lot 15 of Tract No. 7389, as shown on map recorded in Book 81, Pages 42 and 43 of Maps, in the office of the County Recorder of said County. Accepted by State of California, Jan. 4, 1954 VII-IA-4-Gndl (938) Sta. 27 Copied by Rodriguez, April 1, 1954; Cross Referenced by Garcia 7-8-54 Torrens Doc. 2962-W, Entered on Cert. 2AY-124351, Feb. 25, 1954 Grantor: George G. Porter, a widower Grantee: <u>State of California</u> Nature of Conveyance: Grant Deed MM 166 Date of Conveyance: Sept. 25, 1953 Granted for: (Purposes not stated) Lot 14 in Block E of Tract No. 11342, as shown on Description: map recorded in Book 203, Pages 38 and 39 of Maps, in the office of the County Recorder of said County. Accepted by State of California, Jan. 15, 1954 VII-LA-167-A (1509) S. Side McMillan Copied by Bodriguez April 1, 1051: 2000 D.C. Copied by Rodriguez, April 1, 1954; Cross Referenced by Garcia 7-8-54 Torrens Doc. 3089-W, Entered on Cert. 2AY-124390, Feb. 26, 1954 Grantor: Myrtle Lee White, an unmarried woman <u>State of California</u> G**z**antee: Nature of Conveyance: Grant Deed C.S. B-111-3 Date of Conveyance: Jan. 11, 1954 Granted for: (Purposes not stated) Description: The west half of Lot 31 of Tract No. 7177, as shown on map recorded in Book 84, page 43, of Maps, in the office of the County Recorder of said County. Accepted by State of California, Jan. 26, 1954 VII-LA-26-E (1858) W. of Baldwin Ave. Copied by Rodriguez, April 1, 1954; Cross Referenced by Garcia 7-8-54 E-133

300

State of <u>California</u> MM 171 Grantee: Nature of Conveyance: Grant Deed Date of Conveyance: Jan. 15, 1954 Granted for: (Purposes not stated (Purposes not stated) Page 30 of the County Lot 123 of Walnut Park, as shown on map recorded in Book 8/ Page 80 of the County Description: recorded of said County. Accepted by State of California, Feb. 1, 1954 VII-LA-165-LA-3 (3402) S.S. of Vernon Ave., E. of Figueroa Street Copied by Rodriguez, April 2, 1954; Cross Referenced by Garcia 7-8-53 Recorded in Book 43970 Page 270, 0.R., Mar. 2, 1954; #3454 Tedde Boonstra, a single man, and Peter Boonstra and Grantor: Anna Boonstra, h/w Grantee: <u>State of California</u> Nature of Conveyance: Quitc Quitclaim Deed C.S.B-2400-1 Date of Conveyance: Feb. 19, 1954 Granted for: Public Highway Purposes Description: PARCEL 1: That portion of Lot 32 of Tract No. 2895 as per map recorded in Book 33, page 94, of Maps, in the office of the County Recorder ofsaid County, de-scribed as follows: Beginning at a point in the easterly line of said Lot 32, distant N. 0°04'20" E., 160.42 feet from the southeasterly corner of said lot; thence along said easterly line N. 0°04'20" E., 100 feet to a point in the easterly prolongation of the southerly line of a concrete sidewalk as described in deed recorded in Book 29720, page 347, of Official Records, in said Recorder's office; thence S. 89° 50'05" We along said easterly prolongation the southerly line of 50'05" W., along said easterly prolongation, the southerly line of said concrete sidewalk and the westerly prolongation of said concret sidewalk, to a line parallel with and distant Westerly 59 feet, measured at right angles, from the easterly line of said lot; thence along said parallel line, S. 0°04'20" W., 100 feet; thence N. 89°50'05" E., to said point of beginning. PARCEL 2: An easement for public highway slopes upon, over and across that portion of said Lot 32, described as follows: A strip of land 5 feet wide the easterly line of which is coincident with the westerly line of Parcel 1 above and which extends Northerly from the Westerly prolongation of the southerly line of Parcel 1 to the Westerly prolongation of the northerly line of Parcel 1. Conditions not copied. It is understood that the present intention of the grantee is the construct and maintain a public highway on Parcel 1 hereinabove described. Accepted by State of California, Feb. 18, 1954 VII-LA-164-A (217-B affects 216) Copied by Rodriguez, April 2, 1954; Cross Referenced by Garcia 7-8-54 Recorded in Book 43970 Page 296, O.R., Mar. 2, 1954; #3456 Grantor: Morton Casper Haskell and Mary Alma Haskell, h/w Grantee: Z State of California Nature of Conveyance: Grant Deed MM 196 Date of Conveyance: ance: Jan. 13, 1954 (Purposes not stated) Granted for: Description: The northeasterly 125.00 feet of the northwesterly 53.80 feet of Lot 14 of Tract No. 29, as shown on map recorded in Book 12, Page 173, of Maps, in the office of the County Recorder of said County. Accepted by State of California, Jan. 26, 1954 VII-LA-26-E (1553) W. La Nadera Copied by Rodriguez, April 2, 1954; Cross Referenced by Gorcia 7-8-10 E-133

Recorded in Book 43970 Page 267, O.R., Mar. 2, 1954; #3453 Grantor: Ray M. Richards, also known as Ray D. Meighan, an

unmarried man