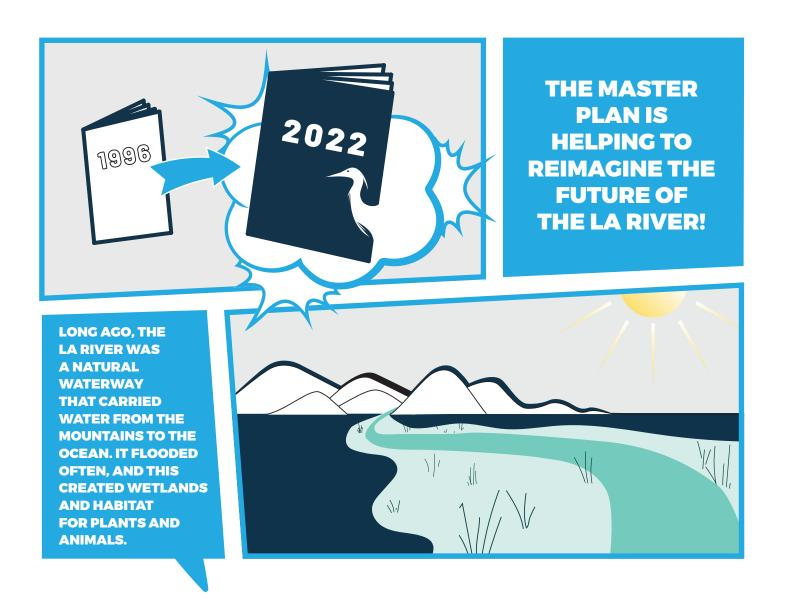


LA COUNTY HAS UPDATED ITS MASTER PLAN FOR THE LOS ANGELES RIVER! COUNTY OFFICIALS WORKED WITH COMMUNITY MEMBERS AND DESIGNERS LIKE LANDSCAPE ARCHITECTS, ARCHITECTS, AND ENGINEERS TO IMAGINE THE LA RIVER OF TOMORROW.

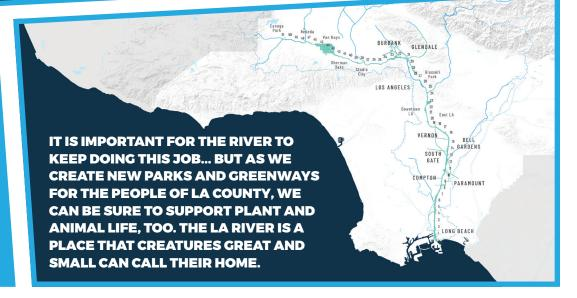
# HOW CAN THE LA RIVER CONNECT OUR COMMUNITIES, PROVIDE SPACES FOR PLAY, SUPPORT ECOSYSTEMS, AND PREVENT FLOODING THROUGHOUT THE WATERSHED?



AS CITIES DEVELOPED, THE ROLE OF THE LA RIVER
CHANGED. IT WAS LINED WITH CONCRETE SO THAT IT
COULD QUICKLY MOVE WATER OUT OF OUR COMMUNITIES
AND STOP THEM FROM FLOODING.



THE
RAINWATER
FLOWING OFF
OUR ROOFTOPS
AND STREETS
DRAINS INTO
THE LA RIVER,
WHICH CARRIES
IT TO THE
OCEAN.



WE CAN ALSO COLLECT MORE WATER BEFORE
IT GETS TO THE RIVER BY BUILDING GREEN
STREETS, RAIN GARDENS, DAMS, AND CISTERNS
THROUGHOUT THE WATERSHED. THIS WON'T
SOLVE ALL FLOODING, BUT IT WILL HELP CLEAN
THE WATER.

RAIN
GARDEN

CISTERN
BIOSWALE
PAVEMENT

AS YOU EXPLORE
THE PAGES IN
THIS BOOK,
SHARE WHAT
YOU LEARN AND
IMAGINE WITH
YOUR FAMILY AND
FRIENDS.

# LARiverMasterPlan.org

### **DESIGN YOUR OWN MURAL!**

How does the LA River inspire you? From the time when Indigenous Peoples first lived along the river, the LA River has inspired artistic creations of all kinds. It has provided the material for beautiful woven baskets and has been the setting for famous films. The Master Plan is making sure that the river will continue to be a canvas where communities and individuals express themselves through artworks like murals, installations, and performances. If you could design this pavilion art wall, how would it look?



#### **PLAN GOALS**

The Master Plan describes nine major goals for the future of the LA River. These goals were developed with the help of community members who expressed what they like about the LA River, as well as what they would want to change. Can you find words related to the nine Master Plan goals in this word search?

V	W	L	Н	0	U	S	1	N	G	D	A	1	W
W	S	A	0	0	Ε	G	E	0	N	R	E	Ε	U
F	Ε	C	Т	N	1	A	C	C	Ε	S	S	N	C
A	D	U	S	Ε	F	M	0	L	Н	N	N	G	K
E	U	0	M	A	R	S	W	A	R	Т	S	A	S
C	С	0	E	A	Y	Q	С	F	E	N	Н	G	1
0	A	Y	Т	V	N	P	U	N	S	A	C	E	R
S	Т	E	M	R	A	D	С	A	N	В	В	M	D
Y	1	R	D	N	A	V	E	U	L	R	U	E	0
S	0	Т	Ε	т	1	1	A	W	L	1	Ε	N	0
Т	N	Т	1	т	R	D	L	E	Ε	Т	Т	Т	L
E	1	L	P	A	R	K	S	S	E	W	U	Y	F
M	F	N	0	R	Ε	Н	N	N	Y	R	L	R	R
S	W	A	Т	E	R	S	U	P	P	L	Y	Z	Ε

**FLOOD RISK PARKS ECOSYSTEMS ACCESS** 

**TRAILS ARTS CULTURE** HOUSING

**EDUCATION ENGAGEMENT WATER SUPPLY WATER OUALITY** 



THIS IS AN IMAGINED VIEW OF FERRARO FIELDS, ONE OF THE EXAMPLE PROJECTS INCLUDED IN THE MASTER PLAN. THE AREA WOULD LOOK LIKE A DRY, ROCKY CREEK BED MOST OF THE YEAR. ON VERY WET DAYS, WHEN WATER IN THE LA RIVER RISES, ITS WATER COULD OVERFLOW INTO THE HABITAT AREA, FILLING THE CREEK.

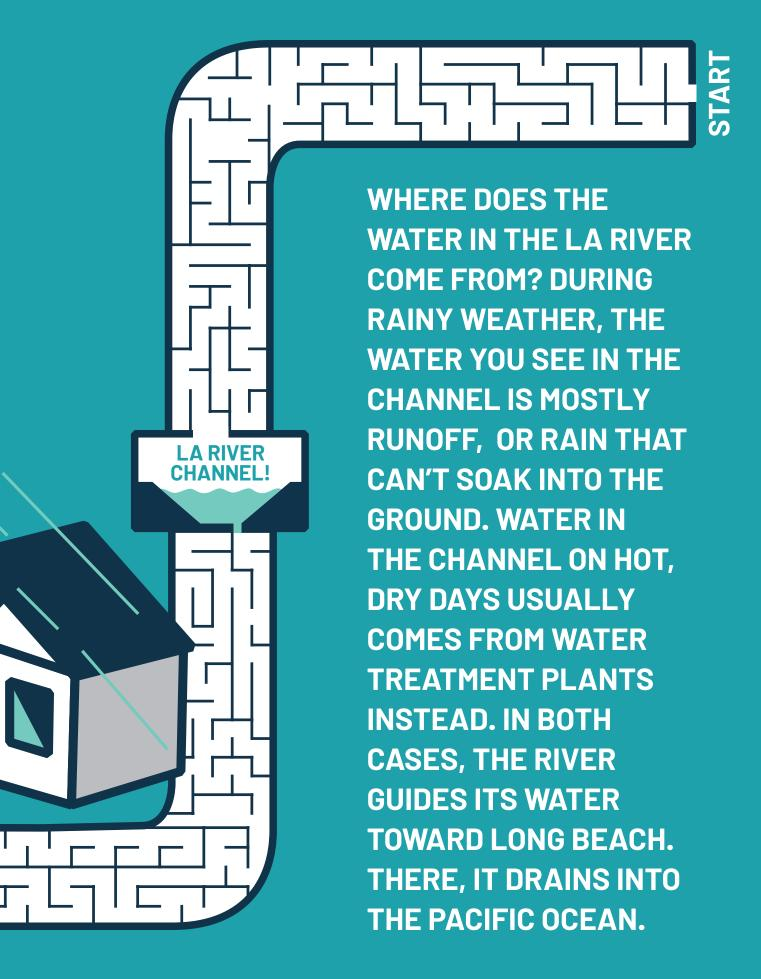



#### **HOW MANY HERONS CAN YOU FIND?**

As the Master Plan takes effect, you will start seeing a lot more of the heron, an LA River mascot. A heron icon will appear on new signs throughout the LA River corridor, helping direct you where to go. But keep your eyes peeled... you might see a real heron, too! Can you find all 11 herons hidden in this image?

## STORMWATER MANAGEMENT








#### **FAUNA OF THE LA RIVER**

All future development along the LA River needs to be sure that it is helping, not hurting, the wildlife that lives in LA County. The river corridor provides important habitat areas for a wide range of flora (plants) and fauna (animals). These range from tiny insects to gliding birds to big mammals like mountain lions. Habitat bridges like the platform below can help them get from one side of the river to the other. How many of these furry, feathered, scaly, and slimy friends have you seen along the LA River?







Geosyntec OLIN Gehry Partners, LLP