Mr. Paul Shoenberger Director of Engineering and Operations Central Basin Municipal Water District 17140 South Avalon Boulevard, Suite 210 Carson, CA 90746-1296

Attention: Mr. David Ruhl, P.E. Project Manager

Reference: Final Submittal - Contract No. W905

Central Basin Municipal Water District Water Recycling Master Plan

Dear Mr. Shoenberger:

In accordance with Task 10 of the Scope of Services, ASL Consulting Engineers, in association with Kennedy/Jenks Consultants, is pleased to submit ten (10) copies of the Final Submittal for the subject project.

This document culminates the efforts of our consultant team with the support of District staff and local purveyors. In addition, our efforts were added by the participation and assistance of the Technical Advisory Group. Through this cooperation, we received a significant amount of data related to customer demands in the study area which enabled the Project Team to identify potential recycled water customers.

This report summarizes our assessment and evaluation of the data provided, identifies new facilities to serve potential recycled water customers, and provides an economic evaluation of the relative cost effectiveness of these facilities. The report includes an implementation plan, which prioritizes groups of projects into recommended phases and stops for implementation of each phases. The findings of the report and recommendations are summarized in the Executive Summary at the beginning of the report.

Our effort also included the creation of a customer database, development of a hydraulic model of the existing and proposed facilities, and the creation of a GIS database. The electronic version of the above items will be submitted to the District under separate cover.

Central Basin Municipal Water District August 21, 2000 Page 2

We are available to address any questions you may have, provide additional information or present the report to your staff, member agencies or Board of Directors. Please call if you have any questions or need any further information.

Very truly yours,

Michael G. Hoover Director of Water Resources

Enclosure (10)

CENTRAL BASIN MUNICIPAL WATER DISTRICT RECYCLED WATER MASTER PLAN

TABLE OF CONTENTS

Executive Summary

Section I	_	Technical Memorandum No. 1 – Data Assessment
Section II	_	Technical Memorandum No. 2 – Database Development
Section III	_	Technical Memorandum No. 3 – Potential Interconnections
Section IV	_	Technical Memorandum No. 4 – Conceptual Pipeline Routing
Section V	_	Technical Memorandum No. 5 – Hydraulic Modeling
Section VI	_	Technical Memorandum No. 6 – Economic Analysis
Section VII	_	Technical Memorandum No. 7 – Phasing Plan
TABLES		
Table ES-1 Table ES-2 Table 1-1 Table 4-1 Table 6-1 Table 6-2 Table 6-3 Table 6-4		Summary of Database Information Present Worth of Revenues and Expenses Summary of Recycled Water Use Factors Pico Loop Alternatives CBMWD Declining Block Rate (Wholesale) CBMWD Projected Annual Operating/Revenue Costs Pipeline Sizes and Linear Foot Costs Financial Summary
EXHIBITS		
Exhibit I-A Exhibit I-B Exhibit II-A Exhibit II-B Exhibit II-C Exhibit V-A		Potential Customer Demand Existing Database (Users Equal and Above 50 AF) Harris Information Access Database Output – Customer Sample Access Database Output – Sorted By City Access Database Output – Sorted By Purveyor Potential Customer Demand with H2O Model Identification Number
Exhibit V-B		Hydraulic Runs Phases 1-4 Day and Night Runs

Table of Contents

(Contd.)

Exhibit VI-A Preliminary Construction Costs Exhibit VI-A Financial Analysis Summary

FIGURES

Figure 1-1	Existing Recycled Water System and Customers
Figure 3-1	Potential Interconnections
Figure 7-1	Phase I Pipelines
Figure 7-2	Phase II Pipelines
Figure 7-3	Phase III Pipelines
Figure 7-4	Phase IV Pipelines
Figure 7-5	Ultimate Pipelines

Exhibit "A"

Exhibit "B"

Exhibit "C"

Figure 1-1

Figure 3-1

Figure 5-1

Figure 7-1 – 7-5

CENTRAL BASIN MUNICIPAL WATER DISTRICT RECYCLED WATER MASTER PLAN

Introduction

The Water Recycling Program for Central Basin Municipal Water District (CBMWD) was initiated in 1989 with a study of the southern portion of the District referred to as the E. Thornton Ibbetson Century Project. This study was completed in 1990. The northern portion of the District was studied in a report entitled, "Esteban E. Torres Rio Hondo Recycled Water Project." It was completed in 1991. When connected, the two studies resulted in projects that form the current Central Basin Recycled Water System.

Today the Central Basin Recycled Water System consists of approximately 50 miles of pipelines serving a number of cities and other retail providers; cities include Downey, Paramount, Norwalk, Lynwood, South Gate, Whittier, Lakewood, Bellflower, Huntington Park, Cudahay, Bell Gardens, and Santa Fe Springs. The current system delivers over 4,000 acrefeet per year (AFY) of recycled water to over 150 customers consisting of irrigation and industrial uses. The recycled water system obtains its recycled water from two Los Angeles County Sanitation District Water Reclamation Plants, the San Jose Creek Water Reclamation Plant which supplies the Rio Hondo Pumping Station and the Los Coyotes Reclamation Plant which supplies the Cerritos Pumping Station.

Currently, the CBMWD is designing an expansion project (the Pico Loop) which will connect the central portion of the District to the Rio Hondo Pumping Station through Pico Rivera to the existing pipeline bordering Bell Gardens and Downey. In addition, District staff and consultants have prepared a number of conceptual plans for areas including service to Montebello, Commerce, East Los Angeles, Vernon, Lynwood, and Whittier.

The purpose of this CBMWD Water Recycling Program Master Plan is to identify and prioritize areas in the service area where recycled water can replace potable water. This would include areas where there are existing recycled water pipelines as well as where new pipelines and laterals need to be constructed. Accordingly, this Executive Summary highlights the findings of the study and presents conclusions and recommendations for expanding the CBMWD Water Recycling Program in phases based upon estimated benefits to customers which are economically responsible.

METHODOLOGY AND APPROACH

The requirements of the study include analysis of existing operations and possible modification or system expansion with consideration of 41 retail water providers in a service area covering 227 square miles and including 24 cities. With time and budget constraints, the approach included forming a partnership with the CBMWD, cities, and water purveyors. This approach is focused on the entire Recycled Water Program including implementation aspects such as community and customer involvement, regulatory approvals, impacts on existing facilities and neighboring agencies, funding, and overall economic viability for the CBMWD.

This partnering relationship of the "stakeholders" allowed maximum understanding and assistance in developing the plan. Following an initial kick-off meeting and strategy session with CBMWD staff, there was a CBMWD partnering meeting to solicit cooperation and input to the plan from the stakeholders. In general, the cooperation has been successful with over 1,500 potential new customers identified, totaling over 28,000 AFY.

For continuity, there were periodic meetings with CBMWD staff and follow-up meetings with the partnership group. To present the findings in an orderly manner, a number of technical memoranda (TM) were developed, which are in the attached sections. These cover specific details as follows:

- Data Assessment TM No. 1
- Database Development TM No. 2
- Potential Interconnections TM No. 3
- Conceptual Pipeline Routing TM No. 4
- Hydraulic Modeling TM No. 5
- Cost Estimates TM No. 6
- Phasing Plan for Implementation TM No. 7

DATA ASSESSMENT (CUSTOMER DEMANDS) AND DATABASE

Preliminary information from the CBMWD and the retail water purveyors was gathered and analyzed to develop realistic implementation goals for expanding the system. Data assessment is contained in Technical Memorandum No. 1 and includes the information for approximately 1,500 potential customers which have been categorized and quantified by type, including irrigation or industrial and estimated demand. Contacts by telephone and field visits of major customers was performed in evaluating the data and projecting the recycled water use.

From this information, a database was developed in the CBMWD's GIS format. By using the database including customer's names, location, contact, type of use, and projected reuse made it possible to integrate the customers into a GIS base map. The data also allows a number of different sorts of information including sorting by potential phases, water purveyors, etc.

Technical Memorandum No. 2 is a summary of the database and an electronic media of the database has been given to CBMWD.

PIPELINE ROUTING, INTERCONNECTIONS AND SIZING

With the data assessment and database files, location and classification of customers were plotted onto the existing system (Figure 1-1). Using customer groups as plotted by color and increasing size of spheres (representing estimated demands), logical extensions of existing pipelines and new pipeline routings were established. In the case of CBMWD, the initial concept level was a composite of the existing pipelines, information from the previous master plans, and sub-studies performed by CBMWD staff. Modifications were made as customer demands were developed such as the Montebello Golf Course, an extension to La Mirada, and additional customers along the Pico Loop. Further modifications, particularly to pipeline sizing, were examined regarding service to neighboring agencies including Upper San Gabriel Municipal Water District, Long Beach Water Department, and the West Basin Municipal Water District.

To develop implementation phases, consideration of the necessary capital improvements, ease of construction, and yield in terms of reclaimed water and economic benefits were analyzed. In brief, the following comprises the phases shown in Figure 7-5:

- Phase I including Sub-Phases A to L Customers along the existing pipelines with relatively minor pipeline extensions and laterals
- Phase II including Sub-Phases A and B The Pico Loop currently under design with possible modifications for significant increased customers
- Phase III including Montebello
- Phase IV including Sub-Phases A, B, C, and D Whittier, Lynwood, Commerce, and Vernon

In conjunction with expansion within CBMWD, possible service to adjacent agencies appears positive, particularly to Upper San Gabriel Valley Municipal Water District, USGVMWD and Long Beach. Table ES-1 is a summary of information from the database with potential phases and interconnections. The basis of this table is developed and detailed in the technical memoranda.

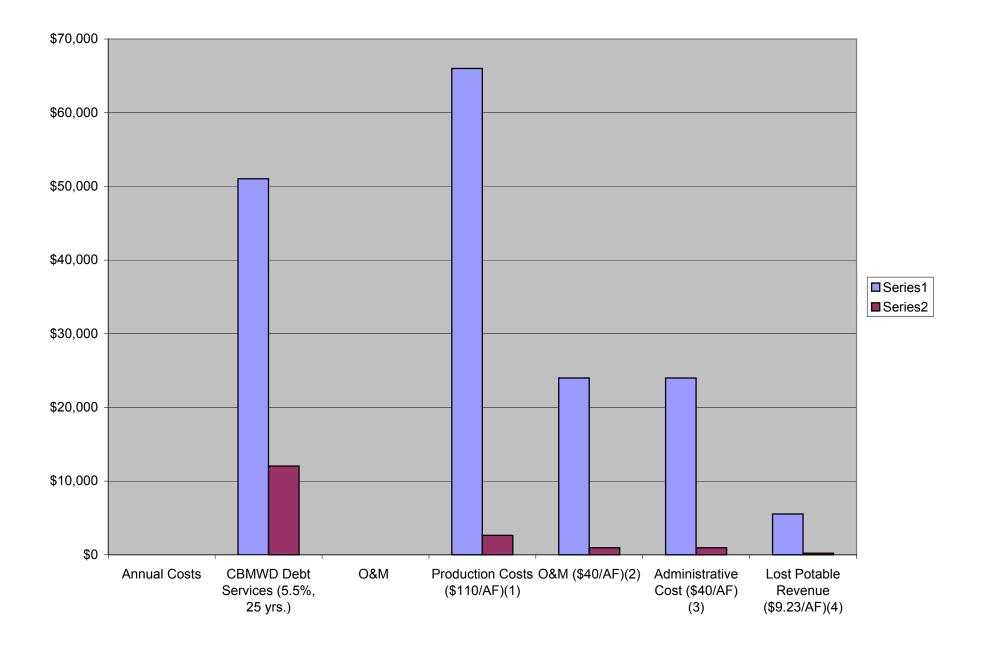
HYDRAULIC ANALYSIS/STORAGE NEEDS

Considering the supply and operational storage demands of the expanded system, the hydraulic model was used to verify sizing and pressure constraints throughout the system. With two separate sources of supply and elevation differences throughout the CBMWD, the southern area around Cerritos Pump Station will be on a separate pressure zone as compared to the rest of the District supplied by the Rio Hondo Pumping Station. As the Rio Hondo Pumping Station is the major source of water for the system, a 4 million gallon storage reservoir is necessary due — to diurnal variations in the source of supply from the Los Angeles County Sanitation District pipeline. This new reservoir needs to be constructed in the Phase 1 as the Santa Fe Springs Reservoir and Pump Station lease will be terminated as these facilities are needed by the City of Santa Fe Springs.

The new Rio Hondo Reservoir will provide the reliability necessary to furnish water to the existing system and Phase 1 additions during periods of peak flow through the existing pressure regulating station in Santa Fe Springs and to provide reliable water supply through the rest of the system including the Phase 2 Pico Loop. With the completion of Phase 2, a pressure regulating station at the connection of pipelines in the City of Paramount needs to be constructed to isolate the pressure zones. Future reservoirs are also shown on Figure 7-5 in Montebello (possibly a lease) and in Downey or South Gate near the golf course and park.

ECONOMIC ANALYSIS

Working with CBMWD staff, the economic analysis format has been developed including values for annual cost including production costs, funding of capital costs with assumed Bureau of Reclamation participation and non-rate revenue from the Metropolitan Water District of Southern California (MWD) local resources program. Considerable detail and analysis is contained in Technical Memorandum No. 6 detailing the basis of cost estimates and the economic analyses. The results represent the relative cost effectiveness of each phase based on an evaluation of the present worth of revenues and expenses (revenue/expense ratio). The following table (Table ES-2) summarizes these costs by phases and interconnections to different agencies. Included in this table is a capital cost of the project per AFY and revenue/expense ratio.



84,563 \$16 ² 28,188 \$53	5,385 1,539 3,846
84,563 \$16 ² 28,188 \$53	1,539
28,188 \$53	·
28,188 \$53	·
	3,846
51,034 \$12	
51,034 \$12	
	2,043
	, -
\$6,000 \$2,	,640
24,000 \$9	960
24,000 \$9	960
5,538 \$2	222
70,572 \$16	,824
50,000 \$6,	,000
E0 000	000
50,000 \$6,	JUUU
20,572 \$10),824
	24,000 \$9 25,538 \$2 70,572 \$16 50,000 \$6, 50,000 \$6,

- (1) Production costs are for the purchase of recycled water from CSDLAC, power and chlorine
- (2) Operation and Maintenance costs include the operation of the distribution system and contract operations
- (3) Administrative costs were based on 1998-99 actual CBMWD costs and divided by total build out demand of 15,000 AFY
- (4) The economic evaluation for the potable revenue is the RTS present worth amoritized over 25 years at a historical CPI of 6%, which equals \$9.23/AF
- (5) "Net Cost" to be recovered by Rates with sales at total potential demand for each phase
- (6) Includes construction costs of Rio Hondo Reservoir

	Phase Id	Phase le	Phase If
Total Project Costs			
Total Capital Cost ⁽⁶⁾	\$204,694	\$723,326	\$334,191
CBMWD Capital Costs (75% of Total Capital Costs)	\$153,520	\$542,495	\$250,643
USBR Capital Cost Rebate (25% of Total Capital Costs)	\$51,173	\$180,832	\$83,548
Annual Costs			
CBMWD Debt Services (5.5%, 25 yrs.) O&M	\$11,445	\$40,443	\$18,685
Production Costs (\$110/AF) ⁽¹⁾	\$1,650	\$56,430	\$2,090
O&M (\$40/AF) ⁽²⁾	\$600	\$20,520	\$760
Administrative Cost (\$40/AF) (3)	\$600	\$20,520	\$760
Lost Potable Revenue (\$9.23/AF) ⁽⁴⁾	\$138	\$4,735	\$175
Subtotal	\$14,433	\$142,648	\$22,471
Non-Rate Revenue			
MWD Local Projects Program (\$250/AF)	\$3,750	\$128,250	\$4,750
Subtotal	\$3,750	\$128,250	\$4,750
Operating (surplus)/Deficit	\$10,683	\$14,398	\$17,721
Revenue/Expense Ratio	\$712	\$28	\$933

- (1) Production costs are for the purchase of recycled water from CSDLAC, power and chlorine
- (2) Operation and Maintenance costs include the operation of the distribution system and contract operations
- (3) Administrative costs were based on 1998-99 actual CBMWD costs and divided by total build out demand of 15,000 AFY
- (4) The economic evaluation for the potable revenue is the RTS present worth amoritized over 25 years at a historical CPI of 6%, which equals \$9.23/AF
- (5) "Net Cost" to be recovered by Rates with sales at total potential demand for each phase
- (6) Includes construction costs of Rio Hondo Reservoir

Table ES-1 Summary of Database Information

Phasing Plan	Potential Customer Demand (AFY) (1)	Estimated Capital Cost	Revenue/Expense Ratio (4)
PHASE I (2)	8294 ⁽⁵⁾	\$13,159,606	1.85
PHASE II	768	\$12,248,288	0.67
PHASE III (3)	2,200	\$13,700,763	1.08
PHASE IV	9,441	\$27,792,013	1.51
SUBTOTAL	20,703		
INTERCONNECTION			
USGVMWD	1,750	\$1,506,250	2.11
LBWD	400	\$926,250	1.64
WBMWD	4,000	\$8,062,500	1.72
TOTAL	26,853		

- (1) The above conservative calculations have a total demand for Phases I through IV at 20,703 AFY and for the interconnections at 6,150 AFY.
- (2) Includes construction of the Rio Hondo Reservoir
- (3) Includes an annual lease of \$72,000.
- (4) Based on present worth evaluation.
- (5) Only 2,593 AFY of potential customer demand could be connected with no facility expansion (i.e. Pico Loop which is Phase IIa)

	Phase Ig	Phase Ih	Phase li
Total Project Costs			
Total Capital Cost ⁽⁶⁾	\$234,315	\$176,879	\$478,624
CBMWD Capital Costs (75% of Total Capital Costs)	\$175,736	\$132,659	\$358,968
USBR Capital Cost Rebate (25% of Total Capital Costs)	\$58,579	\$44,220	\$119,656
Annual Costs			
CBMWD Debt Services (5.5%, 25 yrs.)	\$13,101	\$9,890	\$26,761
O&M			
Production Costs (\$110/AF) ⁽¹⁾	\$5,060	\$4,840	\$2,970
O&M (\$40/AF) ⁽²⁾	\$1,840	\$1,760	\$1,080
Administrative Cost (\$40/AF) (3)	\$1,840	\$1,760	\$1,080
Lost Potable Revenue (\$9.23/AF) ⁽⁴⁾	\$425	\$406	\$249
Subtotal	\$22,266	\$18,656	\$32,140
		1	
MWD Local Projects Program (\$250/AF)	\$11,500	\$11,000	\$6,750
Subtotal	\$11,500	\$11,000	\$6,750
	* 40.700	A7.050	* 05.000
Operating (surplus)/Deficit	\$10,766	\$7,656	\$25,390
Net Cost of Recycled Water (\$/AF) ⁽⁵⁾	\$234	\$174	\$940

- (1) Production costs are for the purchase of recycled water from CSDLAC, power and chlorine
- (2) Operation and Maintenance costs include the operation of the distribution system and contract operations
- (3) Administrative costs were based on 1998-99 actual CBMWD costs and divided by total build out demand of 15,000 AFY
- (4) The economic evaluation for the potable revenue is the RTS present worth amoritized over 25 years at a historical CPI of 6%, which equals \$9.23/AF
- (5) "Net Cost" to be recovered by Rates with sales at total potential demand for each phase
- (6) Includes construction costs of Rio Hondo Reservoir

	Phase lj	Phase Ik	Phase II
Total Project Costs			
Total Capital Cost ⁽⁶⁾	\$345,295	\$213,626	\$1,282,506
CBMWD Capital Costs (75% of Total Capital Costs)	\$258,971	\$160,220	\$961,880
USBR Capital Cost Rebate (25% of Total Capital Costs)	\$86,324	\$53,407	\$320,627
Annual Costs			
CBMWD Debt Services (5.5%, 25 yrs.)	\$19,306	\$11,944	\$71,708
O&M			
Production Costs (\$110/AF) ⁽¹⁾	\$5,280	\$11,330	\$26,950
O&M (\$40/AF) ⁽²⁾	\$1,920	\$4,120	\$9,800
Administrative Cost (\$40/AF) (3)	\$1,920	\$4,120	\$9,800
Lost Potable Revenue (\$9.23/AF) ⁽⁴⁾	\$443	\$951	\$2,261
Subtotal	\$28,869	\$32,465	\$120,519
Capital	\$20,000	402 , 100	ψ123,010
Non-Rate Revenue			
MWD Local Projects Program (\$250/AF)	\$12,000	\$25,750	\$61,250
Subtotal	\$12,000	\$25,750	\$61,250
Cabiotal	ų .2,000	¥23,100	¥3.,200
Operating (surplus)/Deficit	\$16,869	\$6,715	\$59,269
Net Cost of Recycled Water (\$/AF) ⁽⁵⁾	\$351	\$65	\$242

- (1) Production costs are for the purchase of recycled water from CSDLAC, power and chlorine
- (2) Operation and Maintenance costs include the operation of the distribution system and contract operations
- (3) Administrative costs were based on 1998-99 actual CBMWD costs and divided by total build out demand of 15,000 AFY
- (4) The economic evaluation for the potable revenue is the RTS present worth amoritized over 25 years at a historical CPI of 6%, which equals \$9.23/AF
- (5) "Net Cost" to be recovered by Rates with sales at total potential demand for each phase
- (6) Includes construction costs of Rio Hondo Reservoir

	Phase Im	Phase In	Phase Io
Total Project Costs			
Total Capital Cost ⁽⁶⁾	\$560,625	\$112,500	\$626,038
CBMWD Capital Costs (75% of Total Capital Costs)	\$420,469	\$84,375	\$469,528
USBR Capital Cost Rebate (25% of Total Capital Costs)	\$140,156	\$28,125	\$156,509
Annual Costs			
CBMWD Debt Services (5.5%, 25 yrs.) O&M	\$31,346	\$6,290	\$35,003
Production Costs (\$110/AF) ⁽¹⁾	\$1,430	\$1,650	\$770
O&M (\$40/AF) ⁽²⁾	\$520	\$600	\$280
Administrative Cost (\$40/AF) (3)	\$520	\$600	\$280
Lost Potable Revenue (\$9.23/AF) ⁽⁴⁾	\$120	\$138	\$65
Subtotal	\$33,936	\$9,279	\$36,398
Gubtotai	ψ35,930	Ψθ,ΣΙθ	Ψ30,390
Non-Rate Revenue			
MWD Local Projects Program (\$250/AF)	\$3,250	\$3,750	\$1,750
Subtotal	\$3,250	\$3,750	\$1,750
Cubtotal	+0,-00	Ψο,. σο	Ţ ·,· • •
Operating (surplus)/Deficit	\$30,686	\$5,529	\$34,648
Net Cost of Recycled Water (\$/AF) ⁽⁵⁾	\$2,360	\$369	\$4,950

- (1) Production costs are for the purchase of recycled water from CSDLAC, power and chlorine
- (2) Operation and Maintenance costs include the operation of the distribution system and contract operations
- (3) Administrative costs were based on 1998-99 actual CBMWD costs and divided by total build out demand of 15,000 AFY
- (4) The economic evaluation for the potable revenue is the RTS present worth amoritized over 25 years at a historical CPI of 6%, which equals \$9.23/AF
- (5) "Net Cost" to be recovered by Rates with sales at total potential demand for each phase
- (6) Includes construction costs of Rio Hondo Reservoir

	Phase Ip	Phase Iq
Total Project Costs		
Total Capital Cost ⁽⁶⁾	\$5,486,494	\$1,535,625
CBMWD Capital Costs (75% of Total Capital Costs)	\$4,114,870	\$1,151,719
USBR Capital Cost Rebate (25% of Total Capital Costs)	\$1,371,623	\$383,906
Annual Costs		
CBMWD Debt Services (5.5%, 25 yrs.)	\$306,764	\$85,861
O&M		
Production Costs (\$110/AF) ⁽¹⁾	\$366,850	\$1,210
O&M (\$40/AF) ⁽²⁾	\$133,400	\$440
Administrative Cost (\$40/AF) (3)	\$133,400	\$440
Lost Potable Revenue (\$9.23/AF) ⁽⁴⁾	\$30,782	\$102
Subtotal	\$971,196	\$88,052
Non-Rate Revenue		
MWD Local Projects Program (\$250/AF)	\$833,750	\$2,750
Subtotal	\$833,750	\$2,750
Operating (surplus)/Deficit	\$137,446	\$85,302
Net Cost of Recycled Water (\$/AF) ⁽⁵⁾	\$41	\$7,755

- (1) Production costs are for the purchase of recycled water from CSDLAC, power and chlorine
- (2) Operation and Maintenance costs include the operation of the distribution system and contract operations
- (3) Administrative costs were based on 1998-99 actual CBMWD costs and divided by total build out demand of 15,000 AFY
- (4) The economic evaluation for the potable revenue is the RTS present worth amoritized over 25 years at a historical CPI of 6%, which equals \$9.23/AF
- (5) "Net Cost" to be recovered by Rates with sales at total potential demand for each phase
- (6) Includes construction costs of Rio Hondo Reservoir

	Phase II a	Phase II b
<u>Total Project Costs</u>		
Total Capital Cost	\$10,078,469	\$2,169,819
CBMWD Capital Costs (75% of Total Capital Costs)	\$7,558,852	\$1,627,364
USBR Capital Cost Rebate (25% of Total Capital Costs)	\$2,519,617	\$542,455
Annual Costs		
CBMWD Debt Services (5.5%, 25 yrs.) O&M	\$563,512	\$121,320
Production Costs (\$110/AF) ⁽¹⁾	\$26,950	\$32,340
O&M (\$40/AF) ⁽²⁾	\$9,800	\$11,760
Administrative Cost (\$40/AF) (3)	\$9,800	\$11,760
Lost Potable Revenue (\$9.23/AF) ⁽⁴⁾	\$2,261	\$2,714
Subtotal	\$612,324	\$179,894
Non-Rate Revenue		
MWD Local Projects Program (\$250/AF)	\$61,250	\$73,500
Subtotal	\$61,250	\$73,500
Operating (surplus)/Deficit	\$551,074	\$106,394
Net Cost of Recycled Water (\$/AF) ⁽⁵⁾	\$2,249	\$362

- (1) Production costs are for the purchase of recycled water from CSDLAC, power and chlorine
- (2) Operation and Maintenance costs include the operation of the distribution system and contract operations
- (3) Administrative costs were based on 1998-99 actual CBMWD costs and divided by total build out demand of 15,000 AFY
- (4) The economic evaluation for the potable revenue is the RTS present worth amoritized over 25 years at a historical CPI of 6%, which equals \$9.23/AF
- (5) "Net Cost" to be recovered by Rates with sales at total potential demand for each phase

\$3,867,063 \$2,900,297 \$966,766 \$216,217	\$8,794,056 \$6,595,542 \$2,198,514
\$2,900,297 \$966,766	\$6,595,542
\$966,766	
\$966,766	* * *
	\$2,198,514
\$216,217	
\$216,217	
	\$491,698
	, ,,,,,,
\$99,330	\$156,530
\$36,120	\$56,920
\$36,120	\$56,920
\$8,335	\$13,134
0000.400	\$775.000
\$396,122	\$775,202
\$225,750	\$225,750
#005 750	\$205.750
\$ZZ3,75U	\$225,750
\$170,372	\$549,452
	\$8,335 \$396,122 \$225,750 \$225,750

- (1) Production costs are for the purchase of recycled water from CSDLAC, power and chlorine
- (2) Operation and Maintenance costs include the operation of the distribution system and contract operations
- (3) Administrative costs were based on 1998-99 actual CBMWD costs and divided by total build out demand of 15,000 AFY
- (4) The economic evaluation for the potable revenue is the RTS present worth amoritized over 25 years at a historical CPI of 6%, which equals \$9.23/AF
- (5) "Net Cost" to be recovered by Rates with sales at total potential demand for each phase

	Phase IV a	Phase IV b	Phase IV c
Total Project Costs			
Total Capital Cost	\$7,584,425	\$7,082,663	\$13,124,925
CBMWD Capital Costs (75% of Total Capital Costs)	\$5,688,319	\$5,311,997	\$9,843,694
USBR Capital Cost Rebate (25% of Total Capital Costs)	\$1,896,106	\$1,770,666	\$3,281,231
Annual Costs			
CBMWD Debt Services (5.5%, 25 yrs.) O&M	\$424,064	\$396,009	\$733,847
Production Costs (\$110/AF) ⁽¹⁾	\$185,460	\$8,250	\$921,470
O&M (\$40/AF) ⁽²⁾	\$67,440	\$3,000	\$335,080
Administrative Cost (\$40/AF) (3)	\$67,440	\$3,000	\$335,080
Lost Potable Revenue (\$9.23/AF) ⁽⁴⁾	\$15,562	\$692	\$77,320
Cubtotal	Ф750 OCC	T #440.050	¢2.400.707
Subtotal	\$759,966	\$410,952	\$2,402,797
Non-Rate Revenue			
MWD Local Projects Program (\$250/AF)	\$421,500	\$18,750	\$2,094,250
Ouhtetell	#404 F00	#40.7F0	#2.004.050
Subtotal	\$421,500	\$18,750	\$2,094,250
Operating (surplus)/Deficit	\$338,466	\$392,202	\$308,547
Net Cost of Recycled Water (\$/AF) ⁽⁵⁾	\$201	\$5,229	\$37

- (1) Production costs are for the purchase of recycled water from CSDLAC, power and chlorine
- (2) Operation and Maintenance costs include the operation of the distribution system and contract operations
- (3) Administrative costs were based on 1998-99 actual CBMWD costs and divided by total build out demand of 15,000 AFY
- (4) The economic evaluation for the potable revenue is the RTS present worth amoritized over 25 years at a historical CPI of 6%, which equals \$9.23/AF
- (5) "Net Cost" to be recovered by Rates with sales at total potential demand for each phase

Central Basin Municipal Water District Financial Analysis Summary - Phase I - IV Summary Exhibit B

	Phase I ⁽⁶⁾	Phase II	Phase III	Phase IV	USGVMWD	LBWD	WBMWD	Existing
Total Project Costs								
Total Capital Cost	\$10,663,101	\$15,265,888	\$3,867,063	\$36,586,069	\$1,506,250	\$926,250	\$8,062,500	\$50,000,000
CBMWD Capital Costs (75% of Total Capital Costs)	\$7,997,326	\$11,449,416	\$2,900,297	\$27,439,552	\$1,129,688	\$694,688	\$6,046,875	\$37,500,000
USBR Capital Cost Rebate (25% of Total Capital Costs)	\$2,665,775	\$3,816,472	\$966,766	\$9,146,517	\$376,563	\$231,563	\$2,015,625	\$12,500,000
Annual Costs								
CBMWD Debt Services (5.5%, 25 yrs.)	\$596,201	\$853,554	\$216,217	\$2,045,619	\$84,218	\$51,789	\$450,795	\$2,795,625
O&M	. ,	. ,	,	. , ,	. ,	, ,	. ,	. , ,
Production Costs (\$110/AF) ⁽¹⁾	#VALUE!	\$84,480	\$242,000	\$1,038,510	\$192,500	\$44,000	\$440,000	\$440,000
O&M (\$40/AF) ⁽²⁾	#VALUE!	\$30,720	\$88,000	\$377,640	\$70,000	\$16,000	\$160,000	\$160,000
Administrative Cost (\$40/AF) (3)	#VALUE!	\$30,720	\$88,000	\$377,640	\$70,000	\$16,000	\$160,000	\$160,000
Lost Potable Revenue (\$9.23/AF) ⁽⁴⁾	#VALUE!	\$7,089	\$20,306	\$87,140	\$16,153	\$3,692	\$36,920	\$36,920
Lease Rate for CWSC Reservoir @ \$6,000 per month	N/A	N/A	N/A	\$72,000	N/A	N/A	N/A	N/A
Lease Rate for Santa Fe Springs Reservoir (6)	N/A	N/A	N/A	N/A	N/A	N/A	N/A	\$30,000
Subtotal	#VALUE!	\$1,006,563	\$654,523	\$3,998,549	\$432,871	\$131,481	\$1,247,715	\$3,622,545
Non-Rate Revenue								
MWD Local Projects Program (\$250/AF)	#VALUE!	\$192,000	\$550,000	\$2,360,250	\$437,500	\$100,000	\$1,000,000	\$1,000,000
Subtotal	#VALUE!	\$192,000	\$550,000	\$2,360,250	\$437,500	\$100,000	\$1,000,000	\$1,000,000
Gustata	# V/ (LOL:	ψ.02,000	Ψ000,000	Ψ2,000,200	Ψ107,000	ψ.00,000	ψ1,000,000	ψ1,000,000
Operating /Deficit	#VALUE!	\$814,563	\$104,523	\$1,638,299	-\$4,629	\$31,481	\$247,715	\$2,622,545
Net Cost of Recycled Water (\$/AF) ⁽⁵⁾	#VALUE!	\$1,061	\$48	\$174	-\$3	\$79	\$62	\$656

- (1) Production costs are for the purchase of recycled water from CSDLAC, power and chlorine
- (2) Operation and Maintenance costs include the operation of the distribution system and contract operations
- (3) Administrative costs were based on 1998-99 actual CBMWD costs and divided by total build out demand of 15,000 AFY
- (4) The economic evaluation for the potable revenue is the RTS present worth amoritized over 25 years at a historical CPI of 6%, which equals \$9.23/AF
- (5) "Net Cost" to be recovered by Rates with sales at total potential demand for each phase
- (6) An avoided cost for the Santa Fe Springs Pump Station and Reservoir has not been applied @ \$360,000 per year The estimated cost of the new 4-MG reservoir is \$0.65/gallon or \$2.6 million

FINANCIAL ANALYSIS

MWD LPP

FINANCIAL ANALYS	SIS							
(Example Analysis	s)							
						Example Analysis Data		
	Ann	nual Exp/Rev	Pres	ent Worth(1)	PW/AF	Total Capital Cost	\$10,000,000	
Expenses						USBR Grant	\$ 2,500,000	
Capital Cost (2)	\$	745,494	\$	10,000,000		Project Demand	2,000	
O&M (3)						Present Worth Analysis		
Production (\$110/af)) \$	220,000	\$	3,830,892	1,915.45	Expenses Escalate at	3%	110
O&M (\$40/af)	\$	80,000	\$	1,393,052	696.53	Rates Escalate at	2%	40
Administrative Cost (\$40/af) \$	80,000	\$	1,393,052	696.53	Number of Years	25	40
Lost Potable Revenue (\$29/af	f) \$	18,460	\$	321,447	160.72			9.23
					'			199.23
Total Expense	\$	1,143,954	\$	16,938,443		110		
						40		
Revenue						40		
USBR Grant (4)	\$	186,373	\$	2,500,000		9.23		
Maximum MWD LRP Rebate (5)	\$	500,000	\$	8,500,000	4,250.00	250.00		
Recycled Water Rate (6)	\$	480,000	\$	9,371,259	4,685.63	240		
Total Revenue	\$	1,166,373	\$	20,371,259				
Rev/Exp Ratio		1.02		1.20				
		14.52						
NOTES:		14.52						
(1) Present Worth is over a period of 25 years.								
(2) Does not Include Investment in the Existing Recycled Water System								
(3) O&M Expenses Escalate at 3% per year								
(4) USBR Grant is 25% of Capital Costs								
(5) LRP Rebate Varies on the Cost of the Program. LRP Rebate Expires in 2017								
(6) Rates Escalate at 2% per year								
Westbasin Commodity Rate to DWP (Westside)	\$	240						
•	Ψ							
LADWP Debt Service		5.70%						
		30	years					
O&M	\$	500	per Al	F	\$240	wb comodity rate to DWP		

86 1-5 years 99 6-10 years

112 11-15 years 125 16-20 years FV

\$430.00

110 40

40

9.23

139 21-25 years

86

LADWP Rate 492.23 1.13/ccf

Pipeline 13,14,15 Prorated costs

	Capital Costs	Demand	Prorated Capital
Pipeline 13	13066200) #REF!	#REF!
Pipeline 14	3038785	5 #REF!	#REF!
Pipeline 15	7421245	5 #REF!	#REF!
	23526230) #REF!	#REF!

Table ES-2
Present Worth of Revenues and Expenses

Phase and Subphase	Recycled Water Demand (AFY)	Capital Cost (\$)	Revenue/Expense Ratio
Phase I ⁽¹⁾			
Ia	600	\$686,250	2.00
Ib	24	\$206,325	0.92
Id	15	\$199,031	0.73
Ie	464	\$516,500	2.01
If	19	\$327,019	0.64
Ig	26	\$211,575	0.95
Ih	50	\$161,881	1.45
Ii	27	\$468,431	0.64
Ij	30	\$322,338	0.82
Ik	80	\$168,563	1.70
I1	204	\$1,179,000	1.12
Im	136	\$597,175	1.28
In	18	\$117,338	1.06
Io	106	\$654,525	1.09
Ip	5,684	\$5,590,075	2.06
Iq	811	\$1,753,581	1.68
Phase II			
IIa	527	\$10,078,469	0.61
IIb	241	\$2,169,819	0.90
Phase III			
IIIa	878	\$4,906,706	1.14
IIIb	1,322	\$8,794,056	1.05
Phase IV			
IVa	1,252	\$7,584,425	1.10
IVb	58	\$7,082,663	0.31
IVc	8,131	\$13,124,925	1.84
Total	20,703	\$66,900,669	

⁽¹⁾ Only 2,593 AFY of the 5,684 AFY in Phase I can be implemented immediately without facility expansion (i.e the Pico Loop which is Phase IIa)

	Phase la	Phase lb	Phase Id
Total Projected Demand (AF/Y)	600	24	15
Expenses Capital Cost (2)	\$686,250	\$206,325	\$199,031
O&M(3)			
Production(\$110/AF)	\$1,149,268	\$45,971	\$28,732
O&M (\$40/AF)	\$417,916	\$16,717	\$10,448
Adminstrative Cost (\$40/AF)	\$417,916	\$16,717	\$10,448
Lost Potable Revenue (\$9.23/AF)	\$96,434	\$3,857	\$2,411
Total Expense (Present Worth)	\$2,767,783	\$289.586	\$251,070
Total Enported (From the transfer of the trans	ψ <u>=</u> ,. σ. ,. σσ	+ 200,000	420 1,010
Revenue			
Grants (25% of Capital Costs)	\$171,563	\$51,581	\$49,758
Maximum MWD LRP Rebate (4)	\$2,550,000	\$102,000	\$63,750
Recycled Water Rate Revenue(5)	\$2,811,378	\$112,455	\$70,284
Total Revenue (Present Worth)	\$5,532,940	\$266,036	\$183,792
D	0.00	0.00	0.70
Revenue/Expense Ratio	2.00	0.92	0.73

- (1) Present Worth is over a period of 25 years.
- (2) Does not Include Investment (sunk costs) in the Existing Recycled Water System
- (3) O&M Expenses Escalate at 3% per year
- (4) LRP Rebate Varies on the Cost of the Program. LRP Rebate Available for Up to 10,500 AFY
- (5) Rates Escalate at 2% per year. Current average rate assumed at \$240/AF

	Phase le	Phase If	Phase Ig
Total Projected Demand (AF/Y)	464	19	26
Expenses Capital Cost (2)	\$516,500	\$327,019	\$211,575
O&M(3)	. ,	·	. ,
Production(\$110/AF)	\$888,767	\$36,393	\$49,802
O&M (\$40/AF)	\$323,188	\$13,234	\$18,110
Adminstrative Cost (\$40/AF)	\$323,188	\$13,234	\$18,110
Lost Potable Revenue (\$9.23/AF)	\$74,576	\$3,054	\$4,179
Total Evenance (Broscort Morth)	¢2 426 240	\$202.02 <i>4</i>	¢204.775
Total Expense (Present Worth)	\$2,126,219	\$392,934	\$301,775
Revenue			
Grants (25% of Capital Costs)	\$129,125	\$81,755	\$52,894
Maximum MWD LRP Rebate (4)	\$1,972,000	\$80,750	\$110,500
Recycled Water Rate Revenue(5)	\$2,174,132	\$89,027	\$121,826
Total Revenue (Present Worth)	\$4,275,257	\$251,532	\$285,220
Revenue/Expense Ratio	2.01	0.64	0.95

- (1) Present Worth is over a period of 25 years.
- (2) Does not Include Investment (sunk costs) in the Existing Recycled Water System
- (3) O&M Expenses Escalate at 3% per year
- (4) LRP Rebate Varies on the Cost of the Program. LRP Rebate Available for Up to 10
- (5) Rates Escalate at 2% per year. Current average rate assumed at \$240/AF

	Phase Ih	Phase li	Phase Ij
Total Projected Demand (AF/Y)	50	27	30
Total 110 Joseph Zomana (1171)	00		
Expenses			
Capital Cost (2)	\$161,881	\$468,431	\$322,338
O&M(3)	, , , , , ,	, , , ,	,,,,,,
Production(\$110/AF)	\$95,772	\$51,717	\$57,463
O&M (\$40/AF)	\$34,826	\$18,806	\$20,896
Adminstrative Cost (\$40/AF)	\$34,826	\$18,806	\$20,896
Lost Potable Revenue (\$9.23/AF)	\$8,036	\$4,340	\$4,822
Total Expense (Present Worth)	\$335,342	\$562,100	\$426,414
Revenue			
Grants (25% of Capital Costs)	\$40,470	\$117,108	\$80,584
Maximum MWD LRP Rebate (4)	\$212,500	\$114,750	\$127,500
Recycled Water Rate Revenue(5)	\$234,281	\$126,512	\$140,569
Total Revenue (Present Worth)	\$487,252	\$358,370	\$348,653
Total Notalian (1 1000lit Holill)	Ψ101,202	φοσο,στο	ψο 10,000
Revenue/Expense Ratio	1.45	0.64	0.82

- (1) Present Worth is over a period of 25 years.
- (2) Does not Include Investment (sunk costs) in the Existing Recycled Water System
- (3) O&M Expenses Escalate at 3% per year
- (4) LRP Rebate Varies on the Cost of the Program. LRP Rebate Available for Up to 10
- (5) Rates Escalate at 2% per year. Current average rate assumed at \$240/AF

	Phase Ik	Phase II	Phase Im
Total Projected Demand (AF/Y)	80	204	136
Expenses Capital Cost (2)	\$168,563	\$1,179,000	\$597,175
O&M(3)			
Production(\$110/AF)	\$153,236	\$390,751	\$260,501
O&M (\$40/AF)	\$55,722	\$142,091	\$94,728
Adminstrative Cost (\$40/AF)	\$55,722	\$142,091	\$94,728
Lost Potable Revenue (\$9.23/AF)	\$12,858	\$32,788	\$21,858
Total Expense (Present Worth)	\$446,100	\$1,886,721	\$1,068,989
Total Expense (Fresent Worth)	ψ++0,100	ψ1,000,721	Ψ1,000,303
Revenue			
Grants (25% of Capital Costs)	\$42,141	\$294,750	\$149,294
Maximum MWD LRP Rebate (4)	\$340,000	\$867,000	\$578,000
Recycled Water Rate Revenue(5)	\$374,850	\$955,868	\$637,246
Total Revenue (Present Worth)	\$756,991	\$2,117,618	\$1,364,539
Revenue/Expense Ratio	1.70	1.12	1.28

- (1) Present Worth is over a period of 25 years.
- (2) Does not Include Investment (sunk costs) in the Existing Recycled Water System
- (3) O&M Expenses Escalate at 3% per year
- (4) LRP Rebate Varies on the Cost of the Program. LRP Rebate Available for Up to 10
- (5) Rates Escalate at 2% per year. Current average rate assumed at \$240/AF

	Phase In	Phase Io	Phase Ip
Total Projected Demand (AF/Y)	18	106	5,684
Expenses Capital Cost (2)	\$117,338	\$654,525	\$5,590,075
O&M(3)			
Production(\$110/AF)	\$34,478	\$203,037	\$10,887,396
O&M (\$40/AF)	\$12,537	\$73,832	\$3,959,053
Adminstrative Cost (\$40/AF)	\$12,537	\$73,832	\$3,959,053
Lost Potable Revenue (\$9.23/AF)	\$2,893	\$17,037	\$913,552
	0470 700	T #4 000 000	1 #05.000.400
Total Expense (Present Worth)	\$179,783	\$1,022,262	\$25,309,130
Revenue			
Grants (25% of Capital Costs)	\$29,334	\$163,631	\$1,397,519
Maximum MWD LRP Rebate (4)	\$76,500	\$450,500	\$24,157,000
Recycled Water Rate Revenue(5)	\$84,341	\$496,677	\$26,633,118
Total Revenue (Present Worth)	\$190,176	\$1,110,808	\$52,187,637
Revenue/Expense Ratio	1.06	1.09	2.06

- (1) Present Worth is over a period of 25 years.
- (2) Does not Include Investment (sunk costs) in the Existing Recycled Water System
- (3) O&M Expenses Escalate at 3% per year
- (4) LRP Rebate Varies on the Cost of the Program. LRP Rebate Available for Up to 10
- (5) Rates Escalate at 2% per year. Current average rate assumed at \$240/AF

	Phase Iq	Phase IIa	Phase IIb
Total Projected Demand (AF/Y)	811	527	241
Expenses Capital Cost (2)	\$1,753,581	\$10,078,469	\$2,169,819
O&M(3)	. , ,	, , ,	. , ,
Production(\$110/AF)	\$1,553,427	\$1,009,440	\$461,623
O&M (\$40/AF)	\$564,883	\$367,069	\$167,863
Adminstrative Cost (\$40/AF)	\$564,883	\$367,069	\$167,863
Lost Potable Revenue (\$9.23/AF)	\$130,347	\$84,701	\$38,734
			•
Total Expense (Present Worth)	\$4,567,120	\$11,906,748	\$3,005,901
Revenue			
Grants (25% of Capital Costs)	\$438,395	\$2,519,617	\$542,455
Maximum MWD LRP Rebate (4)	\$3,446,750	\$2,239,750	\$1,024,250
Recycled Water Rate Revenue(5)	\$3,800,046	\$2,469,327	\$1,129,237
Total Revenue (Present Worth)	\$7,685,191	\$7,228,694	\$2,695,941
Revenue/Expense Ratio	1.68	0.61	0.90

- (1) Present Worth is over a period of 25 years.
- (2) Does not Include Investment (sunk costs) in the Existing Recycled Water System
- (3) O&M Expenses Escalate at 3% per year
- (4) LRP Rebate Varies on the Cost of the Program. LRP Rebate Available for Up to 10
- (5) Rates Escalate at 2% per year. Current average rate assumed at \$240/AF

	Phase IIIa	Phase IIIb	Phase IVa
Total Projected Demand (AF/Y)	878	1,322	1,252
Expenses Capital Cost (2)	\$4,906,706	\$8,794,056	\$7,584,425
O&M(3)	. , ,	. , ,	, , ,
Production(\$110/AF)	\$1,681,762	\$2,532,220	\$2,398,139
O&M (\$40/AF)	\$611,550	\$920,807	\$872,050
Adminstrative Cost (\$40/AF)	\$611,550	\$920,807	\$872,050
Lost Potable Revenue (\$9.23/AF)	\$141,115	\$212,476	\$201,226
Total Evnance (Present Worth)	¢7 052 602	¢12 200 267	¢11 027 900
Total Expense (Present Worth)	\$7,952,683	\$13,380,367	\$11,927,890
Revenue			
Grants (25% of Capital Costs)	\$1,226,677	\$2,198,514	\$1,896,106
Maximum MWD LRP Rebate (4)	\$3,731,500	\$5,618,500	\$5,321,000
Recycled Water Rate Revenue(5)	\$4,113,983	\$6,194,402	\$5,866,408
Total Revenue (Present Worth)	\$9,072,159	\$14,011,416	\$13,083,514
Revenue/Expense Ratio	1.14	1.05	1.10
Revenue/Expense Ratio	1.14	1.05	1.10

- (1) Present Worth is over a period of 25 years.
- (2) Does not Include Investment (sunk costs) in the Existing Recycled Water System
- (3) O&M Expenses Escalate at 3% per year
- (4) LRP Rebate Varies on the Cost of the Program. LRP Rebate Available for Up to 10
- (5) Rates Escalate at 2% per year. Current average rate assumed at \$240/AF

	Phase IVb	Phase IVc
Total Projected Demand (AF/Y)	58	8,131
Expenses		
Capital Cost (2)	\$7,082,663	\$13,124,925
O&M(3)		
Production(\$110/AF)	\$111,096	\$15,574,493
O&M (\$40/AF)	\$40,399	\$5,663,452
Adminstrative Cost (\$40/AF)	\$40,399	\$5,663,452
Lost Potable Revenue (\$9.23/AF)	\$9,322	\$1,306,842
Total Expense (Present Worth)	\$7,283,877	\$41,333,164
Revenue		
Grants (25% of Capital Costs)	\$1,770,666	\$3,281,231
Maximum MWD LRP Rebate (4)	\$246,500	\$34,556,750
Recycled Water Rate Revenue(5)	\$271,767	\$38,098,854
Total Revenue (Present Worth)	\$2,288,932	\$75,936,835
Revenue/Expense Ratio	0.31	1.84

- (1) Present Worth is over a period of 25 years.
- (2) Does not Include Investment (sunk costs) in the Existing Recycled Water System
- (3) O&M Expenses Escalate at 3% per year
- (4) LRP Rebate Varies on the Cost of the Program. LRP Rebate Available for Up to 10 $\,$
- (5) Rates Escalate at 2% per year. Current average rate assumed at \$240/AF

	Phase I	Phase II	Phase III
Total Projected Demand (AF/Y)	8,294	768	2,200
Expenses			40
Capital Cost (2)	13,159,606	12,248,288	13,700,763
O&M(3)	•		
Production(\$110/AF)	\$15,886,711	\$1,471,063	\$4,213,982
O&M (\$40/AF)	\$5,776,986	\$534,932	\$1,532,357
Adminstrative Cost (\$40/AF)	\$5,776,986	\$534,932	\$1,532,357
Lost Potable Revenue (\$9.23/AF)	\$1,333,039	\$123,436	\$353,591
Total Expense (Present Worth)	\$41,933,329	\$14,912,650	\$21,333,050
Revenue		T T	
Grants (25% of Capital Costs)	\$3,289,902	\$3,062,072	\$3,425,191
Maximum MWD LRP Rebate (4)	\$35,249,500	\$3,264,000	\$9,350,000
Recycled Water Rate Revenue(5)	\$38,862,612	\$3,598,563	\$10,308,385
Total Revenue (Present Worth)	\$77,402,013	\$9,924,635	\$23,083,576
Revenue/Expense Ratio	1.85	0.67	1.08

- (1) Present Worth is over a period of 25 years.
- (2) Does not Include Investment (sunk costs) in the Existing Recycled Water System
- (3) O&M Expenses Escalate at 3% per year
- (4) LRP Rebate Varies on the Cost of the Program. LRP Rebate Available for Up to 10,500 AFY
- (5) Rates Escalate at 2% per year. Current average rate assumed at \$240/AF

	Phase IV	USGVMWD	LBWD
Total Projected Demand (AF/Y)	9,441	1,750	400
Expenses	07 700 040	44 500 050	2000 070
Capital Cost (2)	27,792,013	\$1,506,250	\$926,250
O&M(3)			
Production(\$110/AF)	\$18,083,728	\$3,352,031	\$766,178
O&M (\$40/AF)	\$6,575,901	\$1,218,920	\$278,610
Adminstrative Cost (\$40/AF)	\$6,575,901	\$1,218,920	\$278,610
Lost Potable Revenue (\$9.23/AF)	\$1,517,389	\$281,266	\$64,289
Total Expense (Present Worth)	\$60,544,932	\$7,577,387	\$2,313,939
Revenue			
Grants (25% of Capital Costs)	\$6,948,003	\$376,563	\$231,563
Maximum MWD LRP Rebate (4)	\$40,124,250	\$7,437,500	\$1,700,000
Recycled Water Rate Revenue(5)	\$44,237,029	\$8,199,852	\$1,874,252
Total Revenue (Present Worth)	\$91,309,282	\$16,013,914	\$3,805,814
Revenue/Expense Ratio	1.51	2.11	1.64

- (1) Present Worth is over a period of 25 years.
- (2) Does not Include Investment (sunk costs) in the Existing Recycled Water System
- (3) O&M Expenses Escalate at 3% per year
- (4) LRP Rebate Varies on the Cost of the Program. LRP Rebate Available for Up to 10
- (5) Rates Escalate at 2% per year. Current average rate assumed at \$240/AF

	WBMWD
Total Projected Demand (AF/Y)	4,000
Expenses Capital Cost (2) O&M(3)	\$8,062,500
Production(\$110/AF)	\$7,661,785
O&M (\$40/AF)	\$2,786,104
Adminstrative Cost (\$40/AF)	\$2,786,104
Lost Potable Revenue (\$9.23/AF)	\$642,893
Total Expense (Present Worth)	\$21,939,386
Revenue	
Grants (25% of Capital Costs)	\$2,015,625
Maximum MWD LRP Rebate (4)	\$17,000,000
Recycled Water Rate Revenue(5)	\$18,742,518
Total Revenue (Present Worth)	\$37,758,143
David Francis Datio	4.70
Revenue/Expense Ratio	1.72

- (1) Present Worth is over a period of 25 years.
- (2) Does not Include Investment (sunk costs) in the Existing Recycled Water System
- (3) O&M Expenses Escalate at 3% per year
- (4) LRP Rebate Varies on the Cost of the Program. LRP Rebate Available for Up to 10 $\,$
- (5) Rates Escalate at 2% per year. Current average rate assumed at \$240/AF

Technical Memorandum No. 1 Exhibit "A"

Technical Memorandum No. 1 Exhibit "B"

Technical Memorandum No. 1 Exhibit "C"

SECTION I

CENTRAL BASIN MUNICIPAL WATER DISTRICT RECYCLED WATER MASTER PLAN

TECHNICAL MEMORANDUM NO. 1 – DATA ASSESSMENT

In the market assessment, potential recycled water customers were identified and specific data was collected for each customer. This data was then stored in a database constructed specifically for recycled water customers. Next, the data was sorted and assessed to develop a picture of likely and realistic recycled water systems. Maps were developed to illustrate this step.

METHODOLOGY

The methodology used to identify and assess the customer market is summarized below.

IDENTIFICATION OF IRRIGATION CUSTOMERS

As part of the master plan study, all local cities and purveyors were contacted to supply 5 years of potable water usage information on potential recycled water customers in their respective areas. Table 1-1 outlines the response of the purveyors to the information request. In summary, 22 purveyors provided information on potential residential and non-residential customers greater than 5 acre-feet per year (AFY), 29 purveyors did not respond to the request for information, and 2 purveyors indicated that they had no potential customers greater than 5 AFY. Generally, the purveyors only provided 1998 annual usage; however, if purveyors provided more than one years worth, the average demand was used.

Initially from the city and purveyor information 1,454 potential customers were identified with a potential recycled water demand of 35,292 AFY. The potential recycled customers were cross referenced with CBMWD existing recycled water customers and potential recycled water customers identified several years ago and currently in the District's database. The data assessment took into account the type of customers (i.e., irrigation, industrial, and potable) and adjusted the potential customer's demand accordingly.

In addition, if the potential customers' meter was identified as an irrigation meter, it was assumed that 100% of the usage would be available as potential recycled water demand. However, for the majority of customers, the cities and purveyors did not indicate, so only a portion of the demand could be served with recycled water. For those customers, it was assumed that only 50% to 80% of the identified usage would be available as recycled water demand.

SECTION I Technical Memorandum No. 1

Table 1-1 is a summary of the percent recycled water use for typical customers.

Table 1-1
Summary of Recycled Water Use Factors

Type of Use	Percent Recycled Use
Irrigation	
Park	80 – 90%
Schools	50 – 75%
Golf Course	85 – 95%
Cemetery	90 – 100%
Nursery	95 – 100%
Caltrans/Medians	100%
Commercial/Industrial	40 – 50%
Industrial	
Refinery	80-95%
Textile	75 – 95%
Others	65 – 90%

Based on the data assessment, the water quality needs of the potential customers indentified was reviewed. The irrigation customers identified, can utilize and are not limited by the use of the Title 22 recycled water produced from either San Jose Creek Water Reclamation Plant or the Los Coyotes Water Reclamation Plant.

Based on the conceptual level review, the potential customers were placed into four phases. The potential Phase I customers identified totaled 203 and have a potential recycled water demand of 8,294 AFY. Phase I customers have been split in 16 potential phases, however only 2,593 AFY can be connected of the 8,294 AFY without Phase IIa "Pico Loop". The Phase II customers identified totaled 33 and have potential recycled water demands of 768 AFY. The Phase III customers identified totaled 46 and have potential recycled water demands of 2,200 AFY. Phase IV customers have been split into three systems (Whittier, Lynwood, and Vernon) with potential total of 148 customers and a recycled water demand of 9,441 AFY. Refer to Exhibit "A" for the recycled water consumption including annual average, maximum day, and peak hour demands.

During the data assessment, an engineering feasibility study on a conceptual level was conducted in order to connect major potential customers to the CBMWD recycled water system. A major potential customer has been defined as a customer with a 50 AFY or greater demand. Refer to Exhibit "B" for a summary of those customers. For Phases I through IV, the number of major customers identified were 152. A private sector market information was obtained through Harper the Harris/Selectory (Harris) Online database to obtain company

SECTION I

Technical Memorandum No. 1

profiles for names from a list of potential reclaimed water customer. The Harris database claims to contain profiles of 400,000 United States manufacturers and related businesses. A fee is charged for each profile obtained. The 152 major potential customers were sorted and three categories titled "commercial/manufacturer", "public", and "unknown". "commercial/ manufacturer" category included names of businesses that would likely be included in the Harris database. The "public" category included names of schools, universities, parks, cemeteries, golf courses, public buildings, residential buildings, and road medians that were not likely included in the Harris database. The "unknown" category included those customer which were not expected to be included in the database due to an ambiguous name.

Results

Commercial/Manufacturer. Within the "commercial/manufacturer" category, 28 profiles out of 60 possible customers (47 percent) were located. Profiles were located for the following potential customers:

Charleston Tex Inc. Clougherty Packing Co. L.A. Dye & Print Works Inc. Paramount Petroleum Corp

GNB Batteries Inc. Air Products & Chemical Hayes Wheel Corp. Square-H Brands Inc.

Kaiser Hospital

Ameripride Uniform Services US Filter Recovery Services

G & K Services Anderson Litho

Service Packing, DBA

Aramark Uniform Services Inc.

Oueen Div / Shaw Ind. Packaging Advantage Corp.

No Amer Rockwell

Braun Towel Linen Service

St Francis Hospital

Cargill-Continental Commodities California Industrial Products

Red Chamber Co.

Downey Community Hosp.

Gruma Corp. Metal Surfaces Inc. Goldenberg Group, Inc.

Anaplex Corp

Profiles were not located for the following potential customers within this category:

Visy Corp. (Proposed Site) Mayflower Industries Champion Packing Co. US Namsung Textile, Inc.

Stone Blue Inc. Pinetree Textile Inc. Lafayette Textiles

Federal Ice & Cold Storage

Packers Investments Andy's Nursery

Ultra Pure Water Demineralized

DI Industries. Inc. US Filter (Polymetrics) So. Reception Ctr & Clinic

US Spectrum Textiles LLC Owens Illinois Inc.

SECTION I

Technical Memorandum No. 1

General Dyeing
L.A. County Mech
L.A. Industrial Laundry
Metropolitan State Hospital
Metro Wash & Laundry
Owens Illinois Inc.
Westerntex Industries
Orowheat Baking Company
Industry Emery

California Commerce Club Heritage Corporation Center Beverly Hospital DV Industries Pacific Fabric Finishing Summit Group Foster Wheeler Environmental (Landfill)

<u>Public</u>. Within the "public" category there were 79 possible customers. The search was conducted but only 5 profiles were located; all five were colleges or universities. Profiles were located for the following potential customers:

Biola University Whittier College Cerritos Comm College East Los Angeles Junior College L.A. Comm College Dis

<u>Unknown</u>. There were 13 names within the unknown category; the name "none" appeared nine times. Four of the names were searched while zero profiles were located. Profiles were not located for the following potential customers within this category:

ADP-2 Norwalk 3 AD-6 Norwalk 1 None

Refer to Exhibit "C" for Harris/Selectory online database profiles.

	Desveled								
			sumption (1)	4					
Customan		Average	Peak (2)						
Customer	(AFY)	(gpm)	(gpm)	Purveyor					
Phase I-a Rose Hills Cemetery	600	372	2 4 4 2	Outoida Carrias Aras					
SUBTOTAL	600 600	372 372	2,143 2143	Outside Service Area					
Phase I-b	600	312	2143						
Franklin School	17	11	61	Whittier City Of					
Guirado Park	7	4	61 25	Whittier, City Of San Gabriel Valley Wtr. CoWhittier					
				San Gabrier valley Wtr. CoWrittler					
SUBTOTAL Phase I-d	24	15	86						
Nelson School	5	3	10	San Gabriel Valley Wtr. CoWhittier					
Pioneer High School	10	6	18 36	San Gabriel Valley Wtr. CoWhittier					
		<u> </u>		Jan Gabrier valley vvii. Covviiltier					
SUBTOTAL Phase I-e	15	9	54						
	10	40	CO	Conta Fo Coningo City of					
All Pure Chemical Co. Associated Plating Co.	19 7	12	68 25	Santa Fe Springs, City of					
Liquid Air	30	4 19	107	Santa Fe Springs, City of					
Procal (formerly Air Products & Chem.)	254	157	907	Santa Fe Springs, City Of Santa Fe Springs, City of					
Rich Products Inc.	8	5	29	Santa Fe Springs, City of					
Thacker Container Co.	11	7	39	Santa Fe Springs, City of					
U.S. Gypsum - Santa Fe Springs	135	84	482	Santa Fe Springs, City Of					
SUBTOTAL			1657	Santa i e Springs, City Oi					
Phase I-f	464	288	1657						
City of Norwalk	8	5	29	Southern California Water Company					
Lakeside Park	11	7	39	Southern California Water Company					
SUBTOTAL		1		Southern Camornia Water Company					
	19	12	68						
Phase I-g	12	7	42	Park Water Co.					
City - Norwalk Westside Park	14	7 9	43 50	Park Water Co. Park Water Co.					
				Park Water Co.					
SUBTOTAL	26	16	93						
Phase I-h	6	1	04	Davinas City of					
Asst Ready Mixed Concr	6	4	21	Downey, City of					
Kirkhill Mfg Storopack Co	6 10	6	21 36	Downey, City of Downey, City of					
				J. J					
Storopack Co	13 15	8	46 54	Downey, City of					
United Drill Bushing				Downey, City of					
SUBTOTAL	50	31	179						
Phase I-I	7	A	25	Couthorn Colifornia Mater Company					
Norwalk Toyota	20	7 4		Southern California Water Company					
Norwalk Car Wash		12	71	Southern California Water Company					
SUBTOTAL	27	17	96						
Phase I-j	4=		F.4	D. I. Water O.					
Anna Glazier Park	15	9	54	Park Water Co.					
Anna Glazier School	15	9	54	Park Water Co.					
SUBTOTAL	30	19	107						

	1		(1)	
			sumption (1)	
		Average	Peak (2)	
Customer	(AFY)	(gpm)	(gpm)	Purveyor
Phase I-k				
Excelsior High School	40	25	143	Park Water Co.
Norwalk Sch Dst	40	25	143	Park Water Co.
SUBTOTAL	80	50	286	
Phase I-I				
Earl Edmonston School	10	6	36	Park Water Co.
Holifield Park	17	11	61	Park Water Co.
John Dolland School	19	12	68	Park Water Co.
Nettie Waite Elementary School	25	16	89	Norwalk, City Of
Norwalk Park	25	16	89	Norwalk, City Of
Norwalk Sch Dst	11	7	39	Park Water Co.
Norwalk Sch Dst	12	7	43	Park Water Co.
So. Reception Ctr & Clinic	73	45	261	Southern California Water Company
Walnut Elementary School	12	7	43	Norwalk, City Of
SUBTOTAL	204	126	729	
Phase I-m				
Downey Unified School	15	9	54	Downey, City of
Downey Unified School	39	24	139	Downey, City of
Furman Park	30	19	107	Downey, City Of
Griffith Elementary School	16	10	57	Downey, City Of
Price Elementary School	16	10	57	Downey, City Of
Rio Hondo Elementary School	20	12	71	Downey, City Of
SUBTOTAL	136	84	486	
SUBTOTAL Phase I-n	136	84	486	
Phase I-n	136	84	486 64	Southern California Water Co. (SCWBELL)
Phase I-n Bell High School	18	11	64	Southern California Water Co. (SCWBELL)
Phase I-n Bell High School SUBTOTAL				Southern California Water Co. (SCWBELL)
Phase I-n Bell High School SUBTOTAL Phase I-o	18	11	64 64	
Phase I-n Bell High School SUBTOTAL Phase I-o Lynwood High School	18 18 106	11 11 66	64 64 379	Southern California Water Co. (SCWBELL) Lynwood, City of
Phase I-n Bell High School SUBTOTAL Phase I-o Lynwood High School SUBTOTAL	18 18	11 11	64 64	
Phase I-n Bell High School SUBTOTAL Phase I-o Lynwood High School SUBTOTAL Phase I-p	18 18 106 106	11 11 66 66	64 64 379 379	Lynwood, City of
Phase I-n Bell High School SUBTOTAL Phase I-o Lynwood High School SUBTOTAL Phase I-p ABC Rhubarb Farms & Herbs	18 18 106 106	11 11 66 66 7	64 64 379 379	Lynwood, City of Southern California Water Co. (SCWBELL)
Phase I-n Bell High School SUBTOTAL Phase I-o Lynwood High School SUBTOTAL Phase I-p ABC Rhubarb Farms & Herbs Aeolian School	18 18 106 106 12 5	11 11 66 66 7 3	64 64 379 379 43 18	Lynwood, City of Southern California Water Co. (SCWBELL) San Gabriel Valley Wtr. CoWhittier
Phase I-n Bell High School SUBTOTAL Phase I-o Lynwood High School SUBTOTAL Phase I-p ABC Rhubarb Farms & Herbs Aeolian School Alchem Plastics Inc	18 18 106 106 12 5 7	11 11 66 66 7 3 4	64 64 379 379 43 18 25	Lynwood, City of Southern California Water Co. (SCWBELL) San Gabriel Valley Wtr. CoWhittier Suburban Water Systems
Phase I-n Bell High School SUBTOTAL Phase I-o Lynwood High School SUBTOTAL Phase I-p ABC Rhubarb Farms & Herbs Aeolian School Alchem Plastics Inc American Mobile Home Park	18 18 106 106 12 5 7 41	11 11 66 66 7 3 4 25	64 64 379 379 43 18 25 146	Lynwood, City of Southern California Water Co. (SCWBELL) San Gabriel Valley Wtr. CoWhittier Suburban Water Systems Paramount, City of
Phase I-n Bell High School SUBTOTAL Phase I-o Lynwood High School SUBTOTAL Phase I-p ABC Rhubarb Farms & Herbs Aeolian School Alchem Plastics Inc American Mobile Home Park Amusement Industry Inc	18 106 106 12 5 7 41 6	11 11 66 66 7 3 4 25 4	64 64 379 379 43 18 25 146 21	Lynwood, City of Southern California Water Co. (SCWBELL) San Gabriel Valley Wtr. CoWhittier Suburban Water Systems Paramount, City of Downey, City of
Phase I-n Bell High School SUBTOTAL Phase I-o Lynwood High School SUBTOTAL Phase I-p ABC Rhubarb Farms & Herbs Aeolian School Alchem Plastics Inc American Mobile Home Park Amusement Industry Inc Banana Dills Park	18 106 106 12 5 7 41 6 30	11 11 66 66 7 3 4 25 4	64 64 379 379 43 18 25 146 21 107	Lynwood, City of Southern California Water Co. (SCWBELL) San Gabriel Valley Wtr. CoWhittier Suburban Water Systems Paramount, City of Downey, City of Paramount, City Of
Phase I-n Bell High School SUBTOTAL Phase I-o Lynwood High School SUBTOTAL Phase I-p ABC Rhubarb Farms & Herbs Aeolian School Alchem Plastics Inc American Mobile Home Park Amusement Industry Inc Banana Dills Park Bellflwr Uni Sch	18 106 106 12 5 7 41 6 30	11 11 66 66 7 3 4 25 4 19 7	64 64 379 379 43 18 25 146 21 107 39	Lynwood, City of Southern California Water Co. (SCWBELL) San Gabriel Valley Wtr. CoWhittier Suburban Water Systems Paramount, City of Downey, City of Paramount, City Of Park Water Co.
Phase I-n Bell High School SUBTOTAL Phase I-o Lynwood High School SUBTOTAL Phase I-p ABC Rhubarb Farms & Herbs Aeolian School Alchem Plastics Inc American Mobile Home Park Amusement Industry Inc Banana Dills Park Bellflwr Uni Sch BJ Svcs. Co.	18 106 106 12 5 7 41 6 30 11 7	11 66 66 7 3 4 25 4 19 7 4	64 379 379 43 18 25 146 21 107 39 25	Lynwood, City of Southern California Water Co. (SCWBELL) San Gabriel Valley Wtr. CoWhittier Suburban Water Systems Paramount, City of Downey, City of Paramount, City Of Park Water Co. Santa Fe Springs, City of
Phase I-n Bell High School SUBTOTAL Phase I-o Lynwood High School SUBTOTAL Phase I-p ABC Rhubarb Farms & Herbs Aeolian School Alchem Plastics Inc American Mobile Home Park Amusement Industry Inc Banana Dills Park Bellflwr Uni Sch	18 106 106 12 5 7 41 6 30	11 11 66 66 7 3 4 25 4 19 7	64 64 379 379 43 18 25 146 21 107 39	Lynwood, City of Southern California Water Co. (SCWBELL) San Gabriel Valley Wtr. CoWhittier Suburban Water Systems Paramount, City of Downey, City of Paramount, City Of Park Water Co.
Phase I-n Bell High School SUBTOTAL Phase I-o Lynwood High School SUBTOTAL Phase I-p ABC Rhubarb Farms & Herbs Aeolian School Alchem Plastics Inc American Mobile Home Park Amusement Industry Inc Banana Dills Park Bellflwr Uni Sch BJ Svcs. Co. Burke Industries Calif Golf Cntr	18 106 106 12 5 7 41 6 30 11 7	11 11 66 66 7 3 4 25 4 19 7 4 11 20	64 64 379 379 43 18 25 146 21 107 39 25 61 114	Lynwood, City of Southern California Water Co. (SCWBELL) San Gabriel Valley Wtr. CoWhittier Suburban Water Systems Paramount, City of Downey, City of Paramount, City Of Park Water Co. Santa Fe Springs, City of Santa Fe Springs, City of Park Water Co.
Phase I-n Bell High School SUBTOTAL Phase I-o Lynwood High School SUBTOTAL Phase I-p ABC Rhubarb Farms & Herbs Aeolian School Alchem Plastics Inc American Mobile Home Park Amusement Industry Inc Banana Dills Park Bellflwr Uni Sch BJ Svcs. Co. Burke Industries	18 106 106 12 5 7 41 6 30 11 7 17 32	11 11 66 66 7 3 4 25 4 19 7 4 11 20 46	64 64 379 379 43 18 25 146 21 107 39 25 61	Lynwood, City of Southern California Water Co. (SCWBELL) San Gabriel Valley Wtr. CoWhittier Suburban Water Systems Paramount, City of Downey, City of Park Water Co. Santa Fe Springs, City of Santa Fe Springs, City of
Phase I-n Bell High School SUBTOTAL Phase I-o Lynwood High School SUBTOTAL Phase I-p ABC Rhubarb Farms & Herbs Aeolian School Alchem Plastics Inc American Mobile Home Park Amusement Industry Inc Banana Dills Park Bellflwr Uni Sch BJ Svcs. Co. Burke Industries Calif Golf Cntr California Industrial Products California Mobile Home	18 106 106 12 5 7 41 6 30 11 7 17 32 74	11 11 66 66 7 3 4 25 4 19 7 4 11 20 46 25	64 64 379 379 43 18 25 146 21 107 39 25 61 114 264 143	Lynwood, City of Southern California Water Co. (SCWBELL) San Gabriel Valley Wtr. CoWhittier Suburban Water Systems Paramount, City of Downey, City of Paramount, City Of Park Water Co. Santa Fe Springs, City of Santa Fe Springs, City of Park Water Co. Santa Fe Springs, City of Park Water Co. Santa Fe Springs, City of Paramount, City of
Phase I-n Bell High School SUBTOTAL Phase I-o Lynwood High School SUBTOTAL Phase I-p ABC Rhubarb Farms & Herbs Aeolian School Alchem Plastics Inc American Mobile Home Park Amusement Industry Inc Banana Dills Park Bellflwr Uni Sch BJ Svcs. Co. Burke Industries Calif Golf Cntr California Industrial Products	18 106 106 12 5 7 41 6 30 11 7 17 32 74 40	11 11 66 66 7 3 4 25 4 19 7 4 11 20 46	64 64 379 379 43 18 25 146 21 107 39 25 61 114 264	Lynwood, City of Southern California Water Co. (SCWBELL) San Gabriel Valley Wtr. CoWhittier Suburban Water Systems Paramount, City of Downey, City of Paramount, City Of Park Water Co. Santa Fe Springs, City of Santa Fe Springs, City of Park Water Co. Santa Fe Springs, City of Park Water Co. Santa Fe Springs, City of Paramount, City of Lynwood, City Of
Phase I-n Bell High School SUBTOTAL Phase I-o Lynwood High School SUBTOTAL Phase I-p ABC Rhubarb Farms & Herbs Aeolian School Alchem Plastics Inc American Mobile Home Park Amusement Industry Inc Banana Dills Park Bellflwr Uni Sch BJ Svcs. Co. Burke Industries Calif Golf Cntr California Industrial Products California Mobile Home Caltrans I-710 & Imperial Certified Plant	18 106 106 12 5 7 41 6 30 11 7 17 32 74 40 17	11 11 66 66 7 3 4 25 4 19 7 4 11 20 46 25 11	64 64 379 379 43 18 25 146 21 107 39 25 61 114 264 143 61	Lynwood, City of Southern California Water Co. (SCWBELL) San Gabriel Valley Wtr. CoWhittier Suburban Water Systems Paramount, City of Downey, City of Park Water Co. Santa Fe Springs, City of Santa Fe Springs, City of Park Water Co. Santa Fe Springs, City of Park Water Co. Santa Fe Springs, City of Paramount, City of Paramount, City of Lynwood, City of Downey, City of
Phase I-n Bell High School SUBTOTAL Phase I-o Lynwood High School SUBTOTAL Phase I-p ABC Rhubarb Farms & Herbs Aeolian School Alchem Plastics Inc American Mobile Home Park Amusement Industry Inc Banana Dills Park Bellflwr Uni Sch BJ Svcs. Co. Burke Industries Calif Golf Cntr California Industrial Products California Mobile Home Caltrans I-710 & Imperial Certified Plant City - Bellflower	18 106 106 12 5 7 41 6 30 11 7 17 32 74 40 17 6	11 66 66 7 3 4 25 4 19 7 4 11 20 46 25 11	64 379 379 43 18 25 146 21 107 39 25 61 114 264 143 61 21	Lynwood, City of Southern California Water Co. (SCWBELL) San Gabriel Valley Wtr. CoWhittier Suburban Water Systems Paramount, City of Downey, City of Park Water Co. Santa Fe Springs, City of Santa Fe Springs, City of Park Water Co. Downey, City of Park Water Co.
Phase I-n Bell High School SUBTOTAL Phase I-o Lynwood High School SUBTOTAL Phase I-p ABC Rhubarb Farms & Herbs Aeolian School Alchem Plastics Inc American Mobile Home Park Amusement Industry Inc Banana Dills Park Bellflwr Uni Sch BJ Svcs. Co. Burke Industries Calif Golf Cntr California Industrial Products California Mobile Home Caltrans I-710 & Imperial Certified Plant	18 106 106 12 5 7 41 6 30 11 7 17 32 74 40 17 6 8	11 11 66 66 7 3 4 25 4 19 7 4 11 20 46 25 11 4 5	64 64 379 379 43 18 25 146 21 107 39 25 61 114 264 143 61 21 29	Lynwood, City of Southern California Water Co. (SCWBELL) San Gabriel Valley Wtr. CoWhittier Suburban Water Systems Paramount, City of Downey, City of Park Water Co. Santa Fe Springs, City of Santa Fe Springs, City of Park Water Co. Santa Fe Springs, City of Park Water Co. Santa Fe Springs, City of Paramount, City of Paramount, City of Lynwood, City of Downey, City of

	Recycled	Water Con	sumption ⁽¹⁾								
		Average	Peak (2)								
Customer	(AFY)	(gpm)	(gpm)	- Purveyor							
Conway Western Express	16	10	57	Santa Fe Springs, City of							
County of Los Angeles	57	35	204	Downey, City of							
Daily Saw Service	6	4	21	Downey, City of							
Dexter School	30	19	107	Whittier, City Of							
Diloreto Enterprises	7	4	25	Downey, City of							
Downey Unfd Woodruff	25	16	89	Downey, City of							
Downey Unif Schl Dist	24	15	86	Downey, City of							
Downey Unified School	6	4	21	Downey, City of							
Downey Unified School	12	7	43	Downey, City of							
Downey Unified School	12	7	43	Downey, City of							
Downey Unified School	19	12	68	Downey, City of							
Downey Unified School	21	13	75	Downey, City of							
Duke Properties	6	4	21	Downey, City of							
Frigid Coil/Frick Inc.	9	6	32	Santa Fe Springs, City of							
G & K Services	84	52	300	Santa Fe Springs, City of							
	5	3	18	Santa Fe Springs, City Of							
Grainger / PM 19973 Hathaway 1, LLC	7	4	25								
	30	19		Santa Fe Springs, City of							
Hollydale School Horizon Growers		12	107	SOUTHERN CALIFORNIA WATER CO.							
	20	29	71	San Gabriel Valley Wtr. CoWhittier							
Imperial Manor	46		164	SOUTHERN CALIFORNIA WATER CO.							
Inland Container Corp.	18 9	11	64	Santa Fe Springs, City of							
Insignia Commercial GRP	15	6 9	32	Santa Fe Springs, City of							
Investment Dev. Serv. Business Park			54	Santa Fe Springs, City of							
LA County Justice Center Lederman Bros	307	190	1,096	Lynwood, City of							
	11	7	39	Santa Fe Springs, City of							
Little Lake Cemetery	23	14	82	Santa Fe Springs, City Of							
Longfellow School	340	4	21	Whittier, City Of							
Los Amigos Golf Course	11	211	1,214	Los Angeles County Rancho Los Amigos							
Los Nietos Intermediate School		7	39	Los Nietos Mutual Water Co.							
Los Nietos Park	20	12	71	San Gabriel Valley Wtr. CoWhittier							
Lucky Container Corp.	6	4	21	Vernon, City Of							
Lynwood Unified School District	6	4	21	Park Water Co.							
Manufactures Wre	8 13	5 8	29 46	Downey, City of							
Merrifield, RL				Downey, City of							
Metal Surfaces	85 57	53	304	Southern California Water Co. (SCWBELL)							
Metal Surfaces Inc.		35	204	SOUTHERN CALIFORNIA WATER CO.							
Mkt Fix Umlmtd Inc	25	16	89	Downey, City of							
MSH - Cogeneration Facility	200	124	714	SOUTHERN CALIFORNIA WATER CO.							
Neighborhood Center (Santa Fe Spgs)	5	3	18	Santa Fe Springs, City Of							
No Amer Rockwell	163	101	582	Downey, City of							
Nobbs Family Trust	8	5	29	Santa Fe Springs, City of							
Norwalk High School	44	27	157	Norwalk, City Of							
Norwalk Sch Dst	23	14	82	Park Water Co.							
Norwalk Sch Elm	18	11	64	Park Water Co.							
Norwalk Sch-Har	20	12	71	Park Water Co.							
Obregon School	8	5	29	Pico Rivera, City Of							
Orange County Nursery	10	6	36	Cerritos, City of							
Pacific Alloy Casting, Inc.	10	6	36	South Gate, City Of							

		Average	sumption ⁽¹⁾ Peak ⁽²⁾							
Customer	(AFY)	(gpm)	(gpm)	Purveyor						
Palm Growers Inc.	19	12	68	Downey, City of						
Paradise Memorial Park	20	12	71	Santa Fe Springs, City Of						
Paramount Petroleum Corp	417	259	1,489	Paramount, City of						
Park Meadows	6	4	21	Downey, City of						
Park Meadows	7	4	25	Downey, City of						
Park Meadows	8	5	29	Downey, City of						
Park Meadows	10	6	36	Downey, City of						
Philadelphia Quartz	62	38	221	South Gate, City Of						
Pico Park	25	16	89	Pico Water District						
Potential Customer to be Identified	5	3	18	Bellflower-Somerset Mutual Water Co.						
Potential Customer to be Identified	5	3	18	Bellflower-Somerset Mutual Water Co.						
Potential Customer to be Identified	5	3	18	Bellflower-Somerset Mutual Water Co.						
Potential Customer to be Identified	5	3	18	Bellflower-Somerset Mutual Water Co.						
Potential Customer to be Identified	5	3	18	Bellflower-Somerset Mutual Water Co.						
Potential Customer to be Identified	5	3	18	Bellflower-Somerset Mutual Water Co.						
Potential Customer to be Identified	5	3	18	Bellflower-Somerset Mutual Water Co.						
Potential Customer to be Identified	5	3	18	Bellflower-Somerset Mutual Water Co.						
Potential Customer to be Identified	6	4	21	Bellflower-Somerset Mutual Water Co.						
Potential Customer to be Identified	6	4	21	Bellflower-Somerset Mutual Water Co.						
Potential Customer to be Identified	6	4	21	Bellflower-Somerset Mutual Water Co.						
Potential Customer to be Identified	6	4	21	Bellflower-Somerset Mutual Water Co.						
Potential Customer to be Identified	6	4	21	Bellflower-Somerset Mutual Water Co.						
Potential Customer to be Identified	6	4	21	Bellflower-Somerset Mutual Water Co.						
Potential Customer to be Identified	6	4	21	Bellflower-Somerset Mutual Water Co.						
Potential Customer to be Identified	6	4	21	Bellflower-Somerset Mutual Water Co.						
Potential Customer to be Identified	6	4	21	Bellflower-Somerset Mutual Water Co.						
Potential Customer to be Identified	6	4	21	Bellflower-Somerset Mutual Water Co.						
Potential Customer to be Identified	6	4	21	Bellflower-Somerset Mutual Water Co.						
Potential Customer to be Identified	7	4	25	Bellflower-Somerset Mutual Water Co.						
Potential Customer to be Identified	7	4	25	Bellflower-Somerset Mutual Water Co.						
Potential Customer to be Identified	7	4	25	Bellflower-Somerset Mutual Water Co.						
Potential Customer to be Identified	7	4	25	Bellflower-Somerset Mutual Water Co.						
Potential Customer to be Identified	7	4	25	Bellflower-Somerset Mutual Water Co.						
Potential Customer to be Identified	7	4	25	Bellflower-Somerset Mutual Water Co.						
Potential Customer to be Identified	8	5	29	Bellflower-Somerset Mutual Water Co.						
Potential Customer to be Identified	10	6	36	Bellflower-Somerset Mutual Water Co.						
Potential Customer to be Identified	8	5	29	Whittier, City of						
Potential Customer to be Identified	12	7	43	Whittier, City of						

	Recycled								
		Average	Peak ⁽²⁾						
Customer	(AFY)	(gpm)	(gpm)	Purveyor					
Prentiss Properties	9	6	32	Santa Fe Springs, City of					
Queen Div / Shaw Ind.	196	122	700	Santa Fe Springs, City of					
Rancho Santa Gertrudes School	14	9	50	San Gabriel Valley Wtr. CoWhittier					
S.S. Dyeing	23	14	82	SOUTHERN CALIFORNIA WATER CO.					
Santa's Forrest XMAS	6	4	21	Downey, City of					
SEAACA	14	9	50	Downey, City of					
Senior Home	11	7	39	Paramount, City Of					
So. California Prop. Inc.	15	9	54	Santa Fe Springs, City of					
Somerset Village	55	34	196	Paramount, City of					
South Gate Park	100	62	357	South Gate, City Of					
Southern Reception Center	46	29	164	Park Water Co.					
St Francis Hospital	141	87	504	Lynwood, City of					
St. John Bosco High School	35	22	125	Peerless Water Co.					
Standard Precsion, Inc.	11	7	39	Santa Fe Springs, City of					
Stone Container Corp	8	5	29	Santa Fe Springs, City of					
Storopack Co	22	14	79	Downey, City of					
TCW Realty Advisors	9	6	32	Santa Fe Springs, City of					
Transit Mixed Concrete Co.	18	11	64	Santa Fe Springs, City Of					
Triangle Dist. Co.	9	6	32	Santa Fe Springs, City of					
Tri-City Mobil	6	4	21	Downey, City of					
Trojan Battery Company	7	4	25	Santa Fe Springs, City Of					
United Drill Bushing	23	14	82	Downey, City of					
Valley View Business Center	6	4	21	Suburban Water Systems					
Villa Santa Fe Apartments	8	5	29	Santa Fe Springs, City Of					
Viscara Nursery	6	4	21	Downey, City of					
Ward Elementary School	25	16	89	Downey, City Of					
West Whittier Elementary School	9	6	32	Whittier, City Of					
Whittier Union High School District - Cont H.S.	20	12	71	Santa Fe Springs, City of					
Will Rogers School	16	10	57	Lynwood, City of					
Wintime Ltd.	10	6	36	Santa Fe Springs, City of					
Abbot School	5	3	18	Park Water Co.					
CENCO Refinery (Powerine)	1000	620	3,571	Santa Fe Springs, City Of					
Columbus High School	33	20	118	Downey, City Of					
Cpt Unfd Sch DS (Whaley Jr High)	19	12	68	Park Water Co.					
Crockett Container Corporation	40	25	143	Santa Fe Springs, City Of					
General Dyeing	261	162	932	Santa Fe Springs, City of					
LA County Public Library	9	6	32	SOUTHERN CALIFORNIA WATER CO.					
Los Angeles Co Recorder	10	6	36	SOUTHERN CALIFORNIA WATER CO.					
Los Angeles Co Sheriff (Norwalk)	3	2	11	SOUTHERN CALIFORNIA WATER CO.					
McMaster Car Supply Company	49	30	175	Santa Fe Springs, City Of					
Norwalk Civic Center	17	11	61	SOUTHERN CALIFORNIA WATER CO.					
Pacific Nursery	40	25	143	Paramount, City Of					
Pico Rivera Municipal Golf Course	150	93	536	Pico Rivera, City Of					
U.S. Gypsum - Southgate	134	83	479	South Gate, City Of					
White Flower Nursery	20	12	71	Paramount, City Of					
SUBTOTAL	5684	3524	20299						

	1		(4)						
	Recycled	Water Con	sumption ⁽¹⁾						
	Annual	Average	Peak ⁽²⁾						
Customer	(AFY)	(gpm)	(gpm)	Purveyor					
Phase I-q									
Biola University	134	83	479	Suburban Water Systems					
Eastwood School	19	12	68	Suburban Water Systems					
El Camino High School	38	24	136	Suburban Water Systems					
Gardenhill School	21	13	75	Suburban Water Systems					
Hutchinson School	12	7	43	Suburban Water Systems					
La Mirada Golf Course	216	134	771	Suburban Water Systems					
La Mirada High School	27	17	96	Suburban Water Systems					
La Mirada Park	312	193	1,114	Suburban Water Systems					
La Pluma School	18	11	64	Suburban Water Systems					
Olive Lawn Memorial Park	14	9	50	Suburban Water Systems					
SUBTOTAL	811	503	2896	·					
Phase II-a									
ADC Truck Terminal	41	25	146	Pico Rivera, City Of					
Armenian School	5	3	18	Pico Rivera, City Of					
Bell Gardens Park	25	16	89	Bell Gardens, City of					
Cemetary Pklawn	33	20	118	California Water Service Co East LA					
Cintas Corp.	79	49	282	Pico Rivera, City Of					
City Of Pico Rvra (Smith Park Pool)	11	7	39	Pico Water District					
Durfee Elementary School	12	7	43	Pico Rivera, City Of					
Galstian Family Trust	8	5	29	Pico Water District					
LA Dye Works (Pico Rivera)	100	62	357	Pico Rivera, City Of					
Manning Beef Products	28	17	100	Pico Water District					
Mt. Carmel Cemetery	25	16	89	Commerce, City of					
MUSD Adult Education	7	4	25	SOUTHERN CALIFORNIA WATER CO.					
Newkirk Management	22	14	79	Pico Water District					
No Ranchito Elementary School	15	9	54	Pico Water District					
North Park Jr High School	14	9	50	Pico Water District					
Park Lawn Cemetery	35	22	125	Commerce, City of					
Smith Park	23	14	82	Pico Water District					
St Theresa Conv Hosp	12	7	43	Pico Water District					
Suva Intermediate School	32	20	114	Bell Gardens, City of					
SUBTOTAL	527	327	1882	, ,					
Phase II-b	02.	<u> </u>	1002						
Birney School	15	9	54	Pico Rivera, City Of					
Burke Jr. High	30	19	107	Pico Rivera, City Of					
City Of Pico Rivera/City Hall	6	4	21	Pico Rivera, City Of					
El Rancho Adult School	30	19	107	Pico Water District					
Green Acres Nursery	12	7	43	Pico Rivera, City Of					
Los Angeles Co Library	5	3	18	Downey, City of					
Magee Elementary School	15	9	54	Pico Rivera, City Of					
Rio Vista Elementary School	20	12	71	Pico Water District					
Rivera Elementary School	41	25	146	Pico Rivera, City Of					
Rivera Junior High School	20	12	71	Pico Rivera, City Of					
Rivera Park	32	20	114	Pico Rivera, City Of					
Salazar High School	5	3	18	Pico Water District					
St. Mariannes School	5	3	18	Pico Rivera, City Of					
Valencia School	5	3	18	Pico Rivera, City Of					

	Recycled	Water Con	sumption ⁽¹⁾	
		Average	Peak ⁽²⁾	
Customer	(AFY)	(gpm)	(gpm)	Purveyor
SUBTOTAL	241	149	861	
Phase III-a				
Acuna Park	15	9	54	Montebello Land and Water Co.
Cure, Inc. (Landfill)	69	43	246	Outside Service Area
Foster Wheeler Enviornmental (Landfill)	51	32	182	California Water Service Co East LA
Grant Rae Park	47	29	168	Montebello Land and Water Co.
La Merced Elementary School	3	2	11	San Gabriel Valley Wtr. CoMontebello
Mobile Home Park	41	25	146	Pico Rivera, City Of
Montebello City Hall	19	12	68	Montebello Land and Water Co.
Montebello City Park	33	20	118	Montebello Land and Water Co.
Montebello High School	30	19	107	Montebello Land and Water Co.
Montebello Intermediate School	20	12	71	Montebello Land and Water Co.
Montebello Municipal Golf Course	500	310	1,786	California Water Service Co East LA
Park Victoria	8	5	29	Montebello Land and Water Co.
Rio Hondo Park	27	17	96	Pico Rivera, City Of
Taylor Ranch	6	4	21	Montebello Land and Water Co.
Wilcox Elementary School	9	6	32	San Gabriel Valley Wtr. CoMontebello
SUBTOTAL	878	544	3136	Jan Gabrier Valley Wtr. CoWorkebello
Phase III-b	8/8	544	3136	
	00	50	200	California Water Comica Co. Foot I A
Anderson Litho	80	50	286	California Water Service Co East LA
Ashiya Park	33	20	118 71	California Water Service Co East LA
Bell Gardens High School	20	12		Bell Gardens, City of
California Commerce Club	70	43	250	California Water Service Co East LA
City of Commerce	13	8	46	California Water Service Co East LA
City of Commerce	17	11	61	California Water Service Co East LA
Damas Nursery	3	2	11	California Water Service Co East LA
Daniel Plasencia Nursery	6	4	21	Commerce, City of
Emery Industries	151	94	539	Commerce, City of
Gehr Industries Inc	16	10	57	California Water Service Co East LA
Hubbard Nursery	13	8	46	California Water Service Co East LA
Inland Container	21	13	75	California Water Service Co East LA
Kaiser Aluminum	178	110	636	Commerce, City of
Los Angeles Cnty / Commerce Refuse	245	152	875	California Water Service Co East LA
Los Angeles Dye and Wash	49	30	175	California Water Service Co East LA
Lyon Christmas Tree Nursery	8	5	29	California Water Service Co East LA
MGF Industries	9	6	32	Commerce, City of
Mimosa Nursery	6	4	21	California Water Service Co East LA
Mt. Olive Memorial Cemetery	15	9	54	Commerce, City of
New Crow	25	16	89	Commerce, City of
New Crow II	9	6	32	Commerce, City of
Pacific Paradise Nursery	36	22	129	California Water Service Co East LA
Pacific Tube Company	53	33	189	California Water Service Co East LA
Rosewood Park	12	7	43	Cerritos, City of
Takahashi Nursery	10	6	36	Commerce, City of
The Super A Investment	15	9	54	Montebello, City Of
Trammel Crow Company	15	9	54	Commerce, City of
Veteran's Memorial Park	30	19	107	Commerce, City of
Westerntex Industries	111	69	396	California Water Service Co East LA

	Recycled '	Water Con	sumption ⁽¹⁾	
		Average	Peak (2)	
Customer	(AFY)	(gpm)	(gpm)	Purveyor
Yoshi Nursery	8	5	29	Commerce, City of
Saybrook Park	45	28	161	California Water Service Co East LA
·				California Water Service Co Last LA
SUBTOTAL	1322	820	4721	
Phase IV-a	0	-	20	Cultural an Matan Cuatana
Arden Realty Incorp	8	5	29	Suburban Water Systems
Calif Domestic Water	5	3	18	Suburban Water Systems
California High School	130	81	464	Suburban Water Systems
Candlewood Country Club	44	27	157	Orchard Dale Water District
City of Whittier	19	12	68	Suburban Water Systems
East Whittier Sch Dist	10	6	36	Suburban Water Systems
East Wht Methodist Chrch	5	3	18	Suburban Water Systems
Fred Nelles School	75	47	268	Whittier, City Of
Friendly Hills Country Club	248	154	886	Suburban Water Systems
Hillview Middle School	30	19	107	Suburban Water Systems
Hrbf Whittier #2 L.T.D.	5	3	18	Suburban Water Systems
La Colma School	15	9	54	Orchard Dale Water District
La Serna High School	57	35	204	Suburban Water Systems
Lincoln School	5	3	18	Lynwood, City of
Los Angeles County Sheriff	61	38	218	Orchard Dale Water District
Mulberry School	10	6	36	Suburban Water Systems
Orchard Dale School	16	10	57	Suburban Water Systems
Potential Customer to be Indentified	5	3	18	Whittier, City of
Potential Customer to be Indentified	5	3	18	Whittier, City of
Potential Customer to be Indentified	5	3	18	Whittier, City of
Potential Customer to be Indentified	6	4	21	Whittier, City of
Potential Customer to be Indentified	6	4	21	Whittier, City of
Potential Customer to be Indentified	7	4	25	Whittier, City of
Potential Customer to be Indentified	7	4	25	Whittier, City of
Potential Customer to be Indentified	7	4	25	Whittier, City of
Potential Customer to be Indentified	8	5	29	Whittier, City of
Potential Customer to be Indentified	8	5	29	Whittier, City of
Potential Customer to be Indentified	9	6	32	Whittier, City of
Potential Customer to be Indentified	9	6	32	Whittier, City of
Potential Customer to be Indentified	9	6	32	Whittier, City of
Potential Customer to be Indentified	9	6	32	Whittier, City of
Potential Customer to be Indentified	10	6	36	Whittier, City of
Potential Customer to be Indentified	10	6	36	Whittier, City of
Potential Customer to be Indentified	11	7	39	Whittier, City of
Potential Customer to be Indentified	12	7	43	Whittier, City of
Potential Customer to be Indentified	12	7	43	Whittier, City of
Potential Customer to be Indentified	13	8	46 54	Whittier, City of
Potential Customer to be Indentified	15			Whittier, City of
Potential Customer to be Indentified	19	12	68	Whittier, City of
Potential Customer to be Indentified	22	14	79	Whittier, City of
Potential Customer to be Indentified	25	16	89	Whittier, City of
Savage Canyon Landfill	30	19	107	Whittier, City Of
Summit Group	56	35	200	Suburban Water Systems
Whittier Union High School	15	9	54	Whittier, City Of

			sumption (1)	4
		Average	Peak (2)	_
Customer	(AFY)	(gpm)	(gpm)	Purveyor
Whittier College	120	74	429	Whittier, City Of
Whittier Hospital	39	24	139	Suburban Water Systems
SUBTOTAL	1252	776	4471	
Phase IV-b				
DV Industries	58	36	207	Lynwood, City of
SUBTOTAL	58	36	207	
Phase IV-c				
26th St Industrial Park	7	4	25	Vernon, City of
Air Products & Chemicals Inc.	24	15	86	Vernon, City of
All American Manufacturing Company	4	2	14	Vernon, City Of
Allied Feather & Down	11	7	39	Vernon, City Of
Aluminum Company of America	447	277	1,596	Vernon, City Of
AMCA Plastic	22	14	79	Vernon, City of
American Pacific Rim Inc.	10	6	36	Vernon, City of
Ameripride Uniform Services	97	60	346	Vernon, City of
Angelus Sanitary Can Co.	10	6	36	Vernon, City Of
Arcadia Inc.	26	16	93	Vernon, City of
Atlantic Research Corporation	13	8	46	Vernon, City of
Baker Commodities	124	77	443	California Water Service Co East LA
Barksdale Controls	10	6	36	Vernon, City Of
Belvedere Elementary School	15	9	54	California Water Service Co East LA
Byron Jackson Pump	13	8	46	Vernon, City of
California By-Products	37	23	132	Vernon, City of
California Electro Plating	34	21	121	LADWP
California Webbing	10	6	36	Vernon, City Of
Champion Packing Co.	380	236	1,357	Vernon, City of
Chem-Tech System Inc.	11	7	39	Vernon, City Of
City of Vernon Utility Dept.	13	8	46	Vernon, City of
City of Vernon Water Dept.	6	4	21	Vernon, City of
CKM Industries Inc.	13	8	46	Vernon, City of
Coast Packing Co.	16	10	57	Vernon, City of
Container Corporation of America	31	19	111	Vernon, City of
Container Corporation of America	300	186	1,071	Vernon, City of
D/K Environmental	15	9	54	Vernon, City of
Dales Transport	6	4	21	Vernon, City of
Downey Associates	44	27	157	Vernon, City of
Dumont Industries	65	40	232	LADWP
Dumont Industries Inc.	26	16	93	LADWP
Eastman Junior High School	20	12	71	California Water Service Co East LA
Edward Roybal Comp. Health Center	20	12	71	California Water Service Co East LA
Evergreen Industries Inc.	10	6	36	Vernon, City of
Filtrol Corporation	40	25	143	Vernon, City of
Ford Boulevard School	15	9	54	California Water Service Co East LA
GNB Batteries, Inc.	90	56	321	California Water Service Co East LA
Griffith Middle School	20	12	71	California Water Service Co East LA
Grover Products Co.	8	5	29	LADWP
Gruma Corporation	73	45	261	California Water Service Co East LA
Hamasaki Elementary School	15	9	54	California Water Service Co East LA

	sumption ⁽¹⁾									
		Average	Peak (2)							
Customer	(AFY)	(gpm)	(gpm)	Purveyor						
Hollander Home Fashions Corp.	41	25	146	Vernon, City of						
Home of Peace Memorial	40	25	143	California Water Service Co East LA						
Humphrey's Ave. School	29	18	104	California Water Service Co East LA California Water Service Co East LA						
Huxtable's	15	9	54	Vernon, City of						
		5		LADWP						
HWL Enter., Inc. dba Gene's Plating	8 11	7	29 39							
Jackson, Byron Property	11	7	39	Vernon, City Of						
KB Management Co				Vernon, City of LADWP						
Keshbaff Knitting, Inc.	322 15	200 9	1,150 54							
LA Dye & Print Works Inc.				Vernon, City of						
LA Dye Works, Inc (Finish Div)	500	310	1,786	Vernon, City of LADWP						
LA Weekreek	500	310	1,786							
LA Washrack	5	3	18	Vernon, City Of						
LA Washrack Inc.	47	29	168	Vernon, City Of						
Life Like Products Inc.	16	10	57	Vernon, City of						
Light & Power Dept., City of Vernon	10	6	36	Vernon, City of						
Mayflower Industries	725	450	2,589	Vernon, City of						
Modern Pattern & Foundry Co.	6	4	21	Vernon, City of						
Norris Company	18	11	64	Vernon, City Of						
Norris Company-Building 5	194	120	693	Vernon, City Of						
Norris Industries	7	4	25	Vernon, City Of						
Obregon Park	96	60	343	California Water Service Co East LA						
OEM Corp.	75 - 2	47	268	California Water Service Co East LA						
Owens Illinois Inc. I	72	45	257	Vernon, City of						
Owens Illinois Inc. I	159	99	568	Vernon, City of						
Pabco Paper Products	200	124	714	Vernon, City of						
Pacific Anchor Chemical	5	3	18	Vernon, City of						
Pacific Fabric Finishing	58	36	207	Vernon, City of						
Pacific Fabric Printers	104	64	371	Vernon, City of						
Packaging Advantage Corp.	187	116	668	Vernon, City of						
Packaging Co of Cal	30	19	107	California Water Service Co East LA						
Packaging Company of America	20	12	71	California Water Service Co East LA						
Packers Investments	111	69	396	Vernon, City of						
Penetrate Metal Processing Service	34	21	121	LADWP						
Pinetree Textile Inc.	296	184	1,057	Vernon, City of						
PJK Inc.	11	7	39	Vernon, City of						
Pour Le Bebe, Inc.	21	13	75	California Water Service Co East LA						
Primo Corp	6	4	21	Vernon, City Of						
Prudential Insurance	6	4	21	Vernon, City Of						
Punch Press Products	1	1	4	Vernon, City Of						
Ramona High School	20	12	71	California Water Service Co East LA						
Rehrig Pacific Co	11	7	39	California Water Service Co East LA						
Reprocell	68	42	243	Vernon, City Of						
Robertson Ready Mix	16	10	57	Vernon, City of						
Santa Fe Pacific LLC	13	8	46	Vernon, City of						
Service Packing, DBA	19	12	68	Vernon, City of						
Service Packing, DBA	78	48	279	Vernon, City of						
Soco-Lynch Corp	6	4	21	Vernon, City of						
Soto Industrial Development	6	4	21	Vernon, City of						

	Recycled '	Water Con	sumption ⁽¹⁾	
	Annual	Average	Peak ⁽²⁾	
Customer	(AFY)	(gpm)	(gpm)	Purveyor
Southland Box Co.	5	3	18	Vernon, City Of
Sunlaw Coldgen Plant Cogen. Partn.	250	155	893	Vernon, City Of
Sunlaw Grogen Plant Cogen. Partn.	250	155	893	Vernon, City Of
The Clorox Company	64	40	229	California Water Service Co East LA
Tissurama	605	375	2,161	Vernon, City Of
United Parcel Service	6	4	21	Vernon, City of
US Filter Recovery Services	91	56	325	Vernon, City of
US Namsung Textile, Inc.	330	205	1,178	California Water Service Co East LA
Vernon Truck Wash	33	20	118	Vernon, City of
West Coast Rendering	33	20	118	California Water Service Co East LA
Winkler Flexible Products	35	22	125	California Water Service Co East LA
Yonekyu USA Inc.	29	18	104	Vernon, City of
SUBTOTAL	8131	5041	29037	
GRAND TOTAL	20703			

User	User								TTLAVG	IRRAVG	INDAVG	TTLPK	IRRPK	INDPK	IRRPK	INDPK
Pro.	Pro. ID NAME N	AME2 USER_NAME	ADDRESS	CITY	ZIP	Pr IRR	RIND	IRRIG_TYPE	AFY	AFY	AFY	GPM	GPM	GPM	FCTR	FCTR
179	179 R0649	229 Visy Corp. (Proposed Site)	8900 Washington Blvd.	Pico Rivera	90660	Ri∈1	0	Landscape	1000.0000	1000.00	0.00	86.80	86.80	0.00	4.00	2.00
915	919 R1460	0 Rose Hills Cemetery	3900 W. Workman Mill Rd	County of L.A.	90601	Ri ₍₁	0	Cemetery	600.0000	600.00	0.00	0.00	0.00	0.00	4.00	2.00
239	239 R0635	218 Montebello Municipal Golf Course	850 Via San Clemente	Montebello	90640	Ri ₍₁	0	Golf Course	346.0000	346.00	0.00	858.08	858.08	0.00	4.00	2.00
19	19 C0042	20 Los Amigos Golf Course	7295 E Quill Dr	Downey	90242	C€1	0	Golf Course	340.0000	340.00	0.00	843.20	843.20	0.00	4.00	2.00
579	582 R1420	505 La Mirada Park	13701 S Adelfa Dr	La Mirada	90368	Ri ₁ 1	0	Park	312.0000	312.00	0.00	773.76	773.76	0.00	4.00	2.00
592	595 R0958	319 New Calvary Cemetery	4201 Whittier Blvd	Los Angeles	90063	Ri ₁ 1	0	Cemetery	300.0000	300.00	0.00	744.00	744.00	0.00	4.00	2.00
351	353 R1331	456 L.A. County Dept. of Parks & Rec.	5041 East 1st Street	Los Angeles	90022	Ri ₍₁	0	NA	280.0000	280.00	0.00	694.40	694.40	0.00	4.00	2.00
566	569 R1413	498 Friendly Hills Country Club	8500 S Villaverde Dr	Whittier	90603	Ri ₍₁	0	Golf Course	248.0000	248.00	0.00	615.04	615.04	0.00	4.00	2.00
358		465 Los Angeles Cnty / Commerce Refuse	5900 Sheila Street	Commerce	90040	Ri ₍ 0	1	NA	245.0000	245.00	0.00	303.80	303.80	0.00	4.00	2.00
577	580 R1421	506 La Mirada Golf Course	15501 E Alicante Rd	La Mirada	90638	Ri ₍₁	0	Golf Course	216.0000	216.00	0.00	535.68	535.68	0.00	4.00	2.00
16		17 Rio Hondo Golf Course	10627 S. Old River School Rd	Downey	90241	C€1	0	Golf Course	200.0000	200.00	0.00	496.00		0.00	4.00	2.00
852	856 C1087	129 Metropolitan State Hospital	Volunteer Ave & Cyclops St	Norwalk	90625	C€1	0	Landscape	200.0000	200.00	0.00	496.00		0.00	4.00	2.00
184	184 R0772	264 Fred Nelles School	11850 East Whittier Boulevard	Whittier	90601	Ri ₍₁	0	School	75.0000	180.00	0.00	446.40	446.40	0.00	4.00	2.00
606	609 R1329	455 Orowheat Baking Company	480 South Vail Avenue	Montebello	90640	Ri ₍₁	0	NA	158.0000	158.00	0.00	391.84		0.00	4.00	2.00
11	11 C0020	11 Hollydale Park	Monroe Ave & Idaho Ave	South Gate	90280	C€1	0	Park	150.0000	150.00	0.00	372.00		0.00	4.00	2.00
535	538 R0879	296 Pico Rivera Municipal Golf Course	3260 Fairway Drive	Pico Rivera	90660	Ri ₁ 1	0	Golf Course	150.0000	150.00	0.00	372.00		0.00	4.00	2.00
235		234 Belvedere Park	4914 E. Brooklyn Ave.	Los Angeles	90040	Ri ₍₁	0	Park	138.0000	138.00	0.00	342.24		0.00	4.00	2.00
45		48 Caltrans I-710 & I-105	I-710 & I 105	Lynwood	90260	C∈1	0	Caltrans	136.0000	136.00	0.00	337.28	_	0.00	4.00	2.00
552		507 Biola University	13800 Biola Ave	La Mirada	90638	Ri ₁ 1	0	Landscape	134.0000	134.00	0.00	332.32		0.00	4.00	2.00
70		77 Caltrans Foster & Behrans	I-605 & I 105	Norwalk		C∈1	0	Caltrans	130.0000	130.00	0.00	322.40		0.00	4.00	2.00
555	558 R1433	517 California High School	9800 S. Mills Ave	Whittier	90604	Ri ₁ 1	0	School	130.0000	130.00	0.00	322.40		0.00	4.00	2.00
870		357 Whittier College	13406 East Philadelphia Street	Whittier	90608	Ri ₍ 1	0	School	120.0000	120.00	0.00	297.60		0.00	4.00	2.00
42		44 Andy's Nursery	Nichols St & Carfax Ave.	Bellflower	00000	C∈1	0	Nursery	110.0000	110.00	0.00	272.80		0.00	4.00	2.00
615		415 Ultra Pure Water Demineralized	7777 Industry Ave.	Pico Rivera	90660	Ri ₁ 1	0	NA	108.3000	108.30	0.00	268.58		0.00	4.00	2.00
14	14 C0034	15 South Gate Park	4900 Southern Ave	South Gate	90280	C∈1	0	Park	100.0000	100.00	0.00	124.00		0.00	4.00	2.00
546		320 Caltrans I-710 & 60 Hwy	I-710 & Hwy 60	Los Angeles	00200	Ri ₁ 1	0	Caltrans	98.0000	98.00	0.00	243.04		0.00	4.00	2.00
236		235 Obregon Park	4021 E. First Street	Los Angeles	90040	Ri ₁ 1	0	Park	96.0000	96.00	0.00	238.08		0.00	4.00	2.00
181	181 R0661	233 City Terrace Park	1126 N. Hazard Avenue	Los Angeles	90040	Ri ₍ 1	n	Park	85.0000	85.00	0.00	210.80		0.00	4.00	2.00
752	755 R0755	259 East Los Angeles Junior College	1301 Brooklyn	Monterey Park	91754	Ri ₍ 1	n	School	85.0000	85.00	0.00	210.80		0.00	4.00	2.00
39		41 Abbot School	5260 E. Clark St.	Lynwood	90262	C∈1	n	School	80.0000	80.00	0.00	198.40		0.00	4.00	2.00
51	51 C0106	55 Caltrans I-105 & Lakewood	I-105 & Lakewood Blvd.	Downey	90241	C∈1	0	Caltrans	80.0000	80.00	0.00	198.40		0.00	4.00	2.00
55		59 John Ford Golf Course	Gilliland Ave & Park Lane	Bell Gardens	90201	C∈1	0	Golf Course	80.0000	80.00	0.00	198.40		0.00	4.00	2.00
814	817 R1414	499 Sierra Vista High School	9401 S. Painter Ave	Whittier	90605	Ri ₍ 1	n	School	76.0000	76.00	0.00	188.48		0.00	4.00	2.00
36		38 Bellflower Golf & Tennis	9030 Compton Blvd	Bellflower	90706	C∈1	n	Golf Course	70.0000	70.00	0.00	173.60		0.00	4.00	2.00
37	37 C0073	39 Bellflower High School	15301 S McNab Ave	Bellflower	90706	C∈1	0	School	70.0000	70.00	0.00	173.60		0.00	4.00	2.00
50		54 Caltrans I-105 & Bellflower	I-105 & Bellflower Blvd.	Downey	90241	C∈1	0	Caltrans	70.0000	70.00	0.00	173.60		0.00	4.00	2.00
78		86 Caltrans Foster & Flatbush	Foster & Flatbush	Norwalk	90241	C∈1	0	Caltrans	70.0000	70.00	0.00	173.60		0.00	4.00	2.00
194	194 R0721	254 California Commerce Club	6131 East Telegraph Rd.	Commerce	90040	Ri(1	0	Landscape	70.0000	70.00	0.00	173.60		0.00	4.00	2.00
547	550 R0960	321 Caltrans I-710 & I-10	I-710 & I 10	Monterey Park	90040	Ric1	0	Caltrans	70.0000	70.00	0.00	173.60		0.00	4.00	2.00
147	147 R0414	186 Heritage Corporation Center	10350 Heritage Park Drive	Santa Fe Springs	90670	Ric1	0	Landscape	69.0000	69.00	0.00	173.00		0.00	4.00	2.00
851	855 C1086	128 Excelsior High School	Cheshire St & Pioneer Blvd	Norwalk	90625	C∈1	0	School	61.0000	61.00	0.00	151.28		0.00	4.00	2.00
67	67 C0228	74 John Glenn High School	13520 Shoemaker Ave.	Norwalk	90650	C∈1	0	School	60.0000	60.00	0.00	148.80		0.00	4.00	2.00
3	3 C0008	3 Alondra Junior High School	16200 Downey Ave	Paramount	90030	C€ 1	0	School	58.0000	58.00	0.00	143.84		0.00	4.00	2.00
	600 R1434	518 Rancho Starbuck School	16430 Woodbrier Dr	Whittier	90604	Ri(1	0	School		58.00	0.00	143.84		0.00	4.00	2.00
597	584 R1412						0		58.0000	57.00		143.64				
581		497 La Serna High School	15301 Youngwood Dr	Whittier	90604	Ric1	0	School Bronorty Mat	57.0000		0.00			0.00	4.00	2.00
880	884 R1415	500 Summit Group	14831 Whittier Blvd	Whittier	90605	Ric1	0	Property Mgt	56.0000	56.00	0.00	138.88		0.00	4.00	2.00
186		241 Grant Rea Memorial Park	600 Rea Drive	Montebello	90640	Ri ₁	0	Park	52.0000	52.00	0.00	128.96		0.00	4.00	2.00
6	6 C0013	6 Compton Golf Course	6400 Somerset Blvd.	Compton	90220	C€1	0	Golf Course	50.0000	50.00	0.00	124.00		0.00	4.00	2.00
253	254 R1005	336 Caltrans I-605 & Beverly	I-605 & Beverly Blvd	Whittier	90660	Ric1	0	Caltrans	50.0000	50.00	0.00	124.00		0.00	4.00	2.00
677	680 R2061	602 Central Park Apts	9050 Carron Dr	Pico Rivera	90660	Ri ₁	U	Apartment	48.0000	48.00	0.00	119.04		0.00	4.00	2.00
866		98 Santa Fe Springs Athletic Fields	Millergrove Dr & Jersey Ave	Santa Fe Springs	90670	C∈1	0	Landscape	47.0000	47.00	0.00	116.56		0.00	4.00	2.00
861	865 C1096	138 Southern Reception Center	13200 S Bloomfield Ave	Norwalk	90625	C€ 1	U	Landscape	46.0000	46.00	0.00	114.08	114.00	0.00	4.00	2.00

Pro Pro N. MAME MANE LISER_NAME ADDRESS CTF SIRP SIRP SIRR M. P. M.	User	User								TTLAVG	IRRAVG	INDAVG	TTLPK	IRRPK	INDPK	IRRPK	INDPK
278 178	Pro.	Pro. ID NAME N	AME2 USER NAME	ADDRESS	CITY	ZIP	Pr IRR	RIND	IRRIG TYPE	AFY	AFY	AFY	GPM	GPM	GPM	FCTR	FCTR
709 F1962 475 Seybook Park	274			6925 Salt Lake Avenue	Huntington Park	90255		0	_	20.0000	45.00	0.00	111.60	111.60	0.00	4.00	2.00
17 C00549 15 Rest Junion High School 13051 E Weedunff Ave Norways 90241 Ce1 0 School 44,000 44,00 0.00 1012 101.2 0.00 0.00 2.00	766			6300 E Olympic Blvd	•			0					111.60	111.60			
7.7 (2023) 7.7 (2023)				* ·				0					109.12	109.12			
5 5 5 5 5 5 5 5 5 5	72		•		•			0									
614 H14727			<u> </u>	<u> </u>				0									
741 KP2172 693 Niverna Hismenstrany Sucroot 7250 Catroniel Vew Pilos Niverna 9108 16 05 School 4 10 00 04 00 0 00 92 982 0 00 400 200 32 32 C0000 4 19 West Limited High School 1955 Financount Blvd. Powney 9024 0 10 0 School 40 00 0 00 92 982 0 00 400 20 00 32 40 0 20 0 0 0 0 0 0 0 0 0 0 0 0 0 0 0			ğ ğ		•			-									
18 CIDIA1 18 West Junior High School 17985 Old Filew School Hd. Downwy 19042 Cit 0 Park 4 00000 40,00 0.00 98,00 92.00 0.00 4.00 2.00 4.				•				•									
32 C0005 34 Paramount without high School 14708 S. Paramount River 1000 Imperial Havy			•					-									
43 45 C0091 46 Avika Nursery 76 76 C2264 0 ABC Nursery/Prammount 71 25 Somethant 71 25 Somethant			-		_			n									
76 C0246 76 C0246 37 Nurseny Paramount 7132 Somresset Paramount 7132 Somresset Paramount 7132 Somresset Paramount 7132 Somresset 74 Normal College 74 Normal Colle			<u> </u>					n									
767 CO251 84 Pacific Nursiny 601750 Toxaco Awa & Multis Ethics Faramount Say 40,000 40,00 0,00 92.0 90.20 0,00 4,00 2.00			•		•	30241		n	•								
183 R0793 270 Home of Peace Memorial 434 Whittiefs Bvd. Los Angeles 90023 Ri 1 0 Cemelery 40,000 40,00 0,00 90,20 90,20 0,00 4,00 2,00 20 20 20 20 20 20			•					0	•								
298 271 R1201 388 Hunfington Park Sports Complex Sait Lake Ave & Florence Ave Los Angeles 20056 Rist 0 NA 40,0000 40,00 0.00 90,20 92,00 0.00 4,00 2.00 2.00 318 320 R1278 416 So. Cal. Cast Co. 410 Rosenead Bivd. Pics Rivers 90,837 Rist 0 NA 40,0000 40,00 0.00 90,20 92,00 0.00 4,00 2.00			•			00033		0	•								
283 R1227 418 Sc. Cal Casa Co. 1911 Rosemead Bird. Fice Rivers 1912					•			0	•								
318 320 R1278 416 So. Cal. Gas Co. 5101 Rosemead Blvd. Pico Rivera Fico Ri					•			0									
565 588 R1432 516 El Camino High School 14440 Mercado Ave La Mirida 9058 Riv1 0 School 38,000 39,00 0,00 94,24 94,24 0,00 4,00 2,00 31 31 C0064 33 Paramount Park 14410 Paramount Bivd Paramount 9073 C+1 0 Park 36,000 36,00 0,00 89,28 89,28 0,00 4,00 2,00						90021		·									
571 574 R1437 521 Caracata Middles School 14421 E. Whittier Blvd Whitter 90684 Rin 0 School 37,000 37,000 0.00 91.78 91.76 0.00 4.00 2.00 56 56 C0111 60 Caltrans 1710 & Rosecrans						00630		•									
31 31 C00094 33 Paramount Park 1441 Paramount Blwd Paramount B			•					0									
Feb Best Set Collitars Set Set Collitars Set Collitars Set Collitars Set Collitars Set Collitars Set Set Collitars Set Set Collitars Set Set Collitars Set Set Set Collitars Set								0									
860 864 Clop5 137 Norwalk Park 12203 Sproul St Norwalk Schools 281 John Bosco High School 13640 Belliflower Bufflower Buff						90723		0									
878 833 C0056 28 St. John Bosco High School 1940 Bellflower Blwd Selflower School 8612 St. Norwalk Boulevard Whittier 9060 Rin 1 0 School 35,000 35,00 0.00 86,80 86,80 0.00 4.00 2.00 309 311 R1249 401 Streamland Park Kruse Road and Durfee Avenue Pico Rivera Rin 1 0 Park 35,0000 35,00 0.00 86,80 86,80 0.00 4.00 2.00 400 2.00 400 318 R1375 483 200 318 R13 318 R1375 483 200 318 R13 318 R1375 483 200 318 R13						00005		0									
132 132 R0310 171 Katherine Edwards School 8812 S. Norwalk Boulevard Whittier 90800 Ril 0 School 35.000 35.00 0.00 88.00 88.00 0.00 4.00 2.00				•				•									
309 311 R1249 401 Streamland Park Kruse Road and Durfee Avenue Pico Rivera			· · · · · · · · · · · · · · · · · · ·					•									
Feb						90660		•									
349 351 R1325 453 John Kelly Stumpus 3899 Brooklyn Avenue Los Ángeles 90063 Ril 1								0									
23 23 23 23 24 Columbus High School 12330 S. Woodruff Ave. Downey 90241 Ce1 0 School 33,000 33,00 0.00 81,84 81,84 0.00 4.00 2.00 2.00 2.00 2.02 202 202 202 202 202 203 Ashiya Park W. Beverly Bl. & Via Altamira Montebello 90640 Ri1 0 Park 33,000 33,00 0.00 81,84 81,84 0.00 4.00 2.00			•					0	•								
180 180 70660 220 Ashlya Park			· · · · · · · · · · · · · · · · · · ·		Los Angeles			0	NA								
202 202 R0881 243 Monfebello City Park 1300 Whittier Blvd. Montebello 90640 Ri 1 0 Park 33 0000 33 00 0.00 81 84 81 84 0.00 4.00 2.00	23	23 C0051	24 Columbus High School	12330 S. Woodruff Ave.	Downey	90241		0	School	33.0000		0.00		81.84	0.00	4.00	
332 334 R1299 433 Bell Gardens Manor 8424 Eastern Avenue Bell Gardens 90201 Rin 0 NA 33,0000 33,00 0.00 81,84 81,84 0.00 4.00 2.00	180	180 R0650	230 Ashiya Park	W. Beverly Bl. & Via Altamira	Montebello	90640	Ri₁1	0	Park	33.0000	33.00	0.00	81.84	81.84	0.00	4.00	2.00
20 20 C0047 21 South Junior High School 12500 Birchdale Downey 90241 Cc1 0 School 32,000 32,00 0.00 79,36 79,36 0.00 4.00 2.00 244 244 R0970 326 Rivera Park 9530 Shade Lane Pico Rivera 90660 Rii 1 0 Park 32,000 32,00 0.00 79,36 79,36 0.00 4.00 2	202	202 R0681	243 Montebello City Park	1300 Whittier Blvd.	Montebello	90640	Ri₁1	0	Park	33.0000	33.00	0.00	81.84	81.84	0.00	4.00	2.00
188 188 R0683 245 Rhone Poulene, Inc. 4990 Worth Street Los Angeles 90063 Ri-1 0 NA 32.000 32.00 79.36 79.36 0.00 4.00 2.00 244 244 R0970 326 Rivera Parik 9530 Shade Lane Pico Rivera 90660 Ri-1 0 NA 32.000 32.00 0.00 79.36 0.00 4.00 2.00 789 792 R2220 685 Suva Intermediate School 6660 E. Suva St. Bell Gardens 90201 Ri-1 0 School 32.000 32.00 0.00 79.36 79.36 0.00 4.00 2.00 26 26 C0054 27 Lewis High School 13220 Belfflower Blvd. Downey 90241 Cc1 0 School 31.000 31.00 0.00 76.88 76.88 0.00 4.00 2.00 187 187 R0679 242 Acuna Park 1700 West Victoria Avenue Monteballo 90640 Ri-1 0 Park 31.0000 31.00 0.0	332	334 R1299	433 Bell Gardens Manor	8424 Eastern Avenue	Bell Gardens	90201	Ri₁1	0	NA	33.0000	33.00	0.00	81.84	81.84	0.00	4.00	2.00
244 244 R0970 326 Rivera Park 9530 Shade Lane Pico Rivera 90660 Ri 1 0 Park 32,000 32,00 0,00 79,36 0,00 4,00 2,00 789 792 R2220 685 Suva Intermediate School 6660 E. Suva St. Bell Gardens 9021 Ri 1 0 School 32,000 32,00 0,00 79,36 0,00 4,00 2,00 26 26 C0054 27 Lewis High School 13220 Bellflower Blvd. Downey 90242 Ce1 0 School 31,0000 31,00 0,00 76,88 60,00 4,00 2,00 28 28 C0058 30 Carpenter School 9439 E. Foster Rd. Downey 90241 Ce1 0 School 31,000 31,00 0,00 76,88 76,88 0,00 4,00 2,00 187 187 R0679 242 Acuna Park 1700 West Victoria Avenue Montebello 90640 Ri 1 0 Park 31,0000 31,00 0,00 74,40 74,40 <t< td=""><td>20</td><td>20 C0047</td><td>21 South Junior High School</td><td>12500 Birchdale</td><td>Downey</td><td>90241</td><td>C€1</td><td>0</td><td>School</td><td>32.0000</td><td>32.00</td><td>0.00</td><td>79.36</td><td>79.36</td><td>0.00</td><td>4.00</td><td>2.00</td></t<>	20	20 C0047	21 South Junior High School	12500 Birchdale	Downey	90241	C€1	0	School	32.0000	32.00	0.00	79.36	79.36	0.00	4.00	2.00
297 299 R1234 388 City of L.A. Dept of Parks & Rec. 345 E. 51st St. Los Angeles 90011 Rin 0 NA 32.0000 32.00 0.00 79.36 79.36 0.00 4.00 2.00	188	188 R0683	245 Rhone Poulene, Inc.	4690 Worth Street	Los Angeles	90063	Ri∈1	0	NA	32.0000	32.00	0.00	79.36	79.36	0.00	4.00	2.00
789 792 R2220 685 Su'a Intermediate School 6660 E. Suva St. Bell Gardens 90201 Ri-1 0 School 32.0000 32.00 0.00 2.48 2.48 0.00 4.00 2.00 26 26 C0054 27 Lewis High School 13220 Bellflower Blvd. Downey 90241 C£ 1 0 School 31.0000 31.00 0.00 76.88 76.88 0.00 4.00 2.00 187 187 R0679 242 Acuna Park 1700 West Victoria Avenue Montebello 90640 Ri-1 0 Park 31.0000 31.00 0.00 76.88 76.88 0.00 4.00 2.00 10 10 C0019 10 Hollydale School 5511 Century Blvd. South Gate 90280 C£ 1 0 School 30.000 30.00 0.00 74.40 74.40 0.00 4.00 2.00 15 15 C0035 16 Rio San Gabriel School 9338 E Gotham St Downey <td>244</td> <td>244 R0970</td> <td>326 Rivera Park</td> <td>9530 Shade Lane</td> <td>Pico Rivera</td> <td>90660</td> <td>Ri₁1</td> <td>0</td> <td>Park</td> <td>32.0000</td> <td>32.00</td> <td>0.00</td> <td>79.36</td> <td>79.36</td> <td>0.00</td> <td>4.00</td> <td>2.00</td>	244	244 R0970	326 Rivera Park	9530 Shade Lane	Pico Rivera	90660	Ri₁1	0	Park	32.0000	32.00	0.00	79.36	79.36	0.00	4.00	2.00
26 26 C0054 27 Lewis High School 13220 Bellflower Blvd. Downey 90242 C∈1 0 School 31.0000 31.00 0.00 76.88 76.88 0.00 4.00 2.00 28 28 C0058 30 Carpenter School 9439 E. Foster Rd. Downey 90241 C∈1 0 School 31.0000 31.00 0.00 76.88 76.88 0.00 4.00 2.00 187 187 R0679 242 Acuna Park 1700 West Victoria Avenue Montebello 9040 Rir1 0 Park 31.0000 31.00 0.00 74.40 74.40 0.00 4.00 2.00 15 15 C0035 16 Rio San Gabriel School 9338 E Gotham St Downey 90241 C∈1 0 School 30.000 30.00 0.00 74.40 74.40 0.00 4.00 2.00 15 15 C0035 16 Rio San Gabriel School 9338 E Gotham St Downey 90241 C€1 0 Park 30.000 30.00 0.00<	297	299 R1234	388 City of L.A. Dept of Parks & Rec.	345 E. 51st St.	Los Angeles	90011	Ri₁1	0	NA	32.0000	32.00	0.00	79.36	79.36	0.00	4.00	2.00
26 26 C0054 27 Lewis High School 13220 Bellflower Blvd. Downey 90242 C£1 0 School 31.0000 31.00 0.00 76.88 76.88 0.00 4.00 2.00 28 28 C0058 30 Carpenter School 9439 E. Foster Rd. Downey 90241 C£1 0 School 31.000 31.00 0.00 76.88 76.88 0.00 4.00 2.00 187 187 R0679 242 Acuna Park 1700 West Victoria Avenue Montebello 9040 Rin 1 0 Park 31.0000 31.00 0.00 76.88 76.88 0.00 4.00 2.00 10 10 C0019 10 Hollydale School 551 Century Blvd. South Gate 90280 C£1 0 School 30.000 0.00 74.40 74.40 0.00 4.00 2.00 15 15 C0035 16 Rio San Gabriel School 9338 E Gotham St Downey 90241 C£1 0 Park 30.0000 30.00 0.00 74.40 </td <td>789</td> <td>792 R2220</td> <td>685 Suva Intermediate School</td> <td>6660 E. Suva St.</td> <td>Bell Gardens</td> <td>90201</td> <td>Ri₁1</td> <td>0</td> <td>School</td> <td>32.0000</td> <td>32.00</td> <td>0.00</td> <td>2.48</td> <td>2.48</td> <td>0.00</td> <td>4.00</td> <td>2.00</td>	789	792 R2220	685 Suva Intermediate School	6660 E. Suva St.	Bell Gardens	90201	Ri₁1	0	School	32.0000	32.00	0.00	2.48	2.48	0.00	4.00	2.00
28 28 C0058 30 Carpenter School 9439 E. Foster Rd. Downey 90241 C∈1 0 School 31.000 31.00 0.00 76.88 76.88 0.00 4.00 2.00 187 R0679 242 Acuna Park 1700 West Victoria Avenue Montebello 90640 Rirl 0 Park 31.0000 31.00 0.00 76.88 76.88 0.00 4.00 2.00 10 10 10 C0019 10 Hollydale School 5511 Century Blvd. South Gate 90280 C€1 0 School 30.000 30.00 74.40 74.40 0.00 4.00 2.00 15 15 C0035 16 Rio San Gabriel School 9338 E Gotham St Downey 90241 C€1 0 School 30.000 30.00 0.00 74.40 74.40 0.00 4.00 2.00 52 52 C0107 56 Banana Dills Park 6600 Rosecrans Ave. Paramount C€1 0 Park 30.0000 30.00 0.00 74.40 74.40 0.00 4.00 20 136	26	26 C0054	27 Lewis High School	13220 Bellflower Blvd.	Downey	90242	C∈1	0	School	31.0000	31.00	0.00	76.88	76.88	0.00	4.00	2.00
187 187 R0679 242 Acuna Park 1700 West Victoria Avenue Montebello 90640 Rii 1 0 Park 31.0000 31.00 0.00 76.88 76.88 0.00 4.00 2.00 10 10 C0019 10 Hollydale School 5511 Century Blvd. South Gate 90280 Cc1 0 School 30.000 30.00 0.00 74.40 74.40 0.00 4.00 2.00 15 15 C0035 16 Rio San Gabriel School 9338 E Gotham St Downey 90241 Cc1 0 School 30.0000 30.00 0.00 74.40 74.40 0.00 4.00 2.00 921 921 C2019 0 Furman Park 10419 Rives Ave Downey 90241 Cc1 0 Park 30.0000 30.00 0.00 74.40 74.40 0.00 4.00 2.00 136 136 R0350 175 Dexter School 11532 Floral Drive Whittier 90660 Ri 1 0 School 30.0000 30.00 0.00	28	28 C0058	•	9439 E. Foster Rd.	•	90241	C€1	0	School	31.0000	31.00	0.00	76.88	76.88	0.00	4.00	
10 10 C0019 10 Hollydale School 5511 Century Blvd. South Gate 90280 C€1 0 School 30.000 30.00 0.00 74.40 74.40 0.00 4.00 2.00 15 15 C0035 16 Rio San Gabriel School 9338 E Gotham St Downey 90241 C€1 0 School 30.0000 30.00 0.00 74.40 74.40 0.00 4.00 2.00 15 15 C0035 16 Rio San Gabriel School 9338 E Gotham St Downey 90241 C€1 0 Park 30.0000 30.00 0.00 74.40 74.40 0.00 4.00 2.00 15 15 C0035 175 Dexter School 11532 Floral Drive Downey 90241 C€1 0 Park 30.0000 30.00 0.00 0.00 74.40 74.40 0.00 4.00 2.00 13 13 13 15 R0350 175 Dexter School 11532 Floral Drive Whittier 90660 Ri₁1 0 School 30.000 30.00 0.00 74.40 74.40 0.00 4.00 2.00 14 15 15 Passons Blvd. Pico Rivera 90660 Ri₁1 0 School 30.0000 30.00 0.00 74.40 74.40 0.00 4.00 2.00 15 15 15 R0350 15			•		•			0						76.88			
15 15 C0035 16 Rio San Gabriel School 9338 E Gotham St Downey 90241 Cc1 0 School 30.000 30.00 0.00 74.40 74.40 0.00 4.00 2.00 52 52 C0107 56 Banana Dills Park 6600 Rosecrans Ave. Paramount Cc1 0 Park 30.0000 30.00 0.00 74.40 74.40 0.00 4.00 2.00 921 921 C2019 0 Furman Park 10419 Rives Ave Downey 90241 Cc1 0 Park 30.0000 30.00 0.00 0.00 0.00 0.00 0.00								0									
52 52 C0107 56 Banana Dills Park 6600 Rosecrans Ave. Paramount C∈1 0 Park 30.000 30.00 74.40 74.40 0.00 4.00 2.00 921 921 C2019 0 Furman Park 10419 Rives Ave Downey 90241 C∈1 0 Park 30.000 30.00 0.00 74.40 0.00 4.00 2.00 136 136 R0350 175 Dexter School 11532 Floral Drive Whittier 90660 Ri·1 0 School 30.000 30.00 0.00 74.40 74.40 0.00 4.00 2.00 199 199 R0760 261 El Rancho High School 6501 Passons Blvd. Pico Rivera 90660 Ri·1 0 School 30.000 30.00 0.00 74.40 74.40 0.00 4.00 2.00 532 535 R0824 285 El Rancho Adult School 6501 S. Passons Blvd Pico Rivera 90660 Ri·1 0 School 30.000 30.00 74.40 74.40 0.00 <			•					0									
921 C2019 0 Furman Park 10419 Rives Ave Downey 90241 Cc1 0 Park 30.0000 30.00 0.00 0.00 0.00 0.00 0.00					•			-									
136 136 R0350 175 Dexter School 11532 Floral Drive Whittier 90660 Ri 1 0 School 30.0000 30.000 74.40 74.40 0.00 4.00 2.00 199 199 R0760 261 El Rancho High School 6501 Passons Blvd. Pico Rivera 90660 Ri 1 0 School 30.0000 30.00 0.00 74.40 74.40 0.00 4.00 2.00 532 535 R0824 285 El Rancho Adult School 6501 S. Passons Blvd Pico Rivera 90660 Ri 1 0 School 30.0000 30.00 0.00 74.40 74.40 0.00 4.00 2.00 534 537 R0836 288 Montebello High School 2100 West Cleveland Avenue Montebello 90640 Ri 1 0 School 30.0000 30.00 0.00 74.40 74.40 0.00 4.00 2.00 298 300 R1235 389 Caltrans 1051 Euclid Ave. Los Angeles 90023 Ri 1 0 Caltrans 30.0000 30.00 0.00 74.40 74.40 0.00 4.00 2.00						90241		-									
199 199 R0760 261 El Rancho High School 6501 Passons Blvd. Pico Rivera 90660 Ri 1 0 School 30.0000 30.00 0.00 74.40 74.40 0.00 4.00 2.00 532 535 R0824 285 El Rancho Adult School 6501 S. Passons Blvd Pico Rivera 90660 Ri 1 0 School 30.0000 30.00 0.00 74.40 74.40 0.00 4.00 2.00 534 537 R0836 288 Montebello High School 2100 West Cleveland Avenue Montebello 90640 Ri 1 0 School 30.0000 30.00 0.00 74.40 74.40 0.00 4.00 2.00 298 300 R1235 389 Caltrans 1051 Euclid Ave. Los Angeles 90023 Ri 1 0 Caltrans 30.0000 30.00 0.00 74.40 74.40 0.00 4.00 2.00 313 315 R1253 405 Burke Jr. High 8101 Orange Ave. Pico Rivera Ri 1 0 School 30.0000 30.00 0.00 74.40 74.40 0.00 4.00 2.00					•			-									
532 535 R0824 285 El Rancho Adult School 6501 S. Passons Blvd Pico Rivera 90660 Ri·1 0 School 30.0000 30.00 0.00 74.40 74.40 0.00 4.00 2.00 534 537 R0836 288 Montebello High School 2100 West Cleveland Avenue Montebello 90640 Ri·1 0 School 30.0000 30.00 0.00 74.40 74.40 0.00 4.00 2.00 298 300 R1235 389 Caltrans 1051 Euclid Ave. Los Angeles 90023 Ri·1 0 Caltrans 30.0000 30.00 0.00 74.40 74.40 0.00 4.00 2.00 313 315 R1253 405 Burke Jr. High 8101 Orange Ave. Pico Rivera Ri·1 0 School 30.0000 30.00 0.00 74.40 74.40 0.00 4.00 2.00 768 771 R1377 484 Veteran's Memorial Park 6364 Zindell Ave Commerce 90040 Ri·1 0 Park 30.0000 30.00 0.00 74.40 74.40 0.00 4.00 2.00 <								0									
534 537 R0836 288 Montebello High School 2100 West Cleveland Avenue Montebello 90640 Ri 1 0 School 30.000 30.00 0.00 74.40 74.40 0.00 4.00 2.00 298 300 R1235 389 Caltrans 1051 Euclid Ave. Los Angeles 90023 Ri 1 0 Caltrans 30.0000 30.00 0.00 74.40 74.40 0.00 4.00 2.00 313 315 R1253 405 Burke Jr. High 8101 Orange Ave. Pico Rivera Ri 1 0 School 30.000 30.00 0.00 74.40 74.40 0.00 4.00 2.00 768 771 R1377 484 Veteran's Memorial Park 6364 Zindell Ave Commerce 90040 Ri 1 0 School 30.000 30.00 0.00 74.40 74.40 0.00 4.00 2.00 774 F1438 522 Hillview Middle School 10931 S Stamy Rd Whittier 90604 Ri 1 0 School 30.000 30.00 0.00 74.40 74.40 0.00 4.00 2.00 875 879 R2248 936 Savage Canyon Landfill 13919 E. Penn St Whittier 90601 Ri 1 0 Landfill 30.0000 30.00 0.00 74.40 74.40 0.00 4.00 2.00			<u> </u>					n									
298 300 R1235 389 Caltrans 1051 Euclid Ave. Los Angeles 90023 Ri 1 0 Caltrans 30.0000 30.00 0.00 74.40 74.40 0.00 4.00 2.00 313 315 R1253 405 Burke Jr. High 8101 Orange Ave. Pico Rivera Ri 1 0 School 30.000 30.00 0.00 74.40 74.40 0.00 4.00 2.00 768 771 R1377 484 Veteran's Memorial Park 6364 Zindell Ave Commerce 90040 Ri 1 0 Park 30.0000 30.00 0.00 74.40 74.40 0.00 4.00 2.00 774 577 R1438 522 Hillview Middle School 10931 S Stamy Rd Whittier 90604 Ri 1 0 School 30.000 30.00 0.00 74.40 74.40 0.00 4.00 2.00 875 879 R2248 936 Savage Canyon Landfill 13919 E. Penn St Whittier 90601 Ri 1 0 Landfill 30.0000 30.00 0.00 74.40 74.40 0.00 4.00 2.00								-									
313 315 R1253 405 Burke Jr. High 8101 Orange Ave. Pico Rivera Riv1 0 School 30.0000 30.00 0.00 74.40 74.40 0.00 4.00 2.00 768 771 R1377 484 Veteran's Memorial Park 6364 Zindell Ave Commerce 90040 Riv1 0 Park 30.0000 30.00 0.00 74.40 74.40 0.00 4.00 2.00 774 875 R1438 522 Hillview Middle School 10931 S Stamy Rd Whittier 90604 Riv1 0 School 30.0000 30.00 0.00 74.40 74.40 0.00 4.00 2.00 875 879 R2248 936 Savage Canyon Landfill 13919 E. Penn St Whittier 90601 Riv1 0 Landfill 30.0000 30.00 0.00 74.40 74.40 0.00 4.00 2.00			_					-									
768 771 R1377 484 Veteran's Memorial Park 6364 Zindell Ave Commerce 90040 Ric1 0 Park 30.0000 30.00 0.00 74.40 74.40 0.00 4.00 2.00 574 577 R1438 522 Hillview Middle School 10931 S Stamy Rd Whittier 90604 Ric1 0 School 30.0000 30.00 0.00 74.40 74.40 0.00 4.00 2.00 875 879 R2248 936 Savage Canyon Landfill 13919 E. Penn St Whittier 90601 Ric1 0 Landfill 30.0000 30.00 0.00 74.40 74.40 0.00 4.00 2.00					-	30023		Ť									
574 577 R1438 522 Hillview Middle School 10931 S Stamy Rd Whittier 90604 Ri 1 0 School 30.0000 30.00 0.00 74.40 74.40 0.00 4.00 2.00 875 879 R2248 936 Savage Canyon Landfill 13919 E. Penn St Whittier 90601 Ri 1 0 Landfill 30.0000 30.00 0.00 74.40 74.40 0.00 4.00 2.00			•	-		00040		Ť									
875 879 R2248 936 Savage Canyon Landfill 13919 E. Penn St Whittier 90601 Ri 0 Landfill 30.0000 30.00 0.00 74.40 74.40 0.00 4.00 2.00								Ť									
								_									
9 9 000 10 9 Spane Park Rosecians & Gundry Ave Paramount 90723 CET 0 Park 29.0000 29.00 0.00 71.92 71.92 0.00 4.00 2.00			•					0									
	9	9 60010	э эране ган	Nosculaiis & Guildry Ave	raiaiiiUuiil	301 Z3	Ot I	U	r-ain	29.0000	29.00	0.00	11.92	11.92	0.00	4.00	2.00

User	User								TTLAVG	IRRAVG	INDAVG	TTLPK	IRRPK	INDPK	IRRPK	INDPK
Pro.	Pro. ID NAME N	AME2 USER_NAME	ADDRESS	CITY	ZIP	Pr IRF	RIND	IRRIG_TYPE	AFY	AFY	AFY	GPM	GPM	GPM	FCTR	FCTR
63	63 C0205	70 Adult School	14800 S. Jersey	Norwalk	90650	C€1	0	School	29.0000	29.00	0.00	71.92	71.92	0.00	4.00	2.00
545	548 R0956	318 Humphrey's Ave. School	500 South Humphreys Avenue	Los Angeles	90022	Ri ₁ 1	0	School	29.0000	29.00	0.00	71.92	71.92	0.00	4.00	2.00
69	69 C0233	76 Wilderness Park	10999 Little Lake Blvd	Downey	90241	C€1	0	Park	28.0000	28.00	0.00	69.44	69.44	0.00	4.00	2.00
726	729 R2110	651 Manning Beef Products	9531 Beverly Rd	Pico Rivera	90660	Ri ₁ 1	0	NA	28.0000	28.00	0.00	69.44	69.44	0.00	4.00	2.00
610	613 R1271	409 Mobile Home Park	4139 Paramount Blvd.	Pico Rivera	90660	Ri ₁ 1	0	NA	27.2000	27.20	0.00	67.46	67.46	0.00	4.00	2.00
74	74 C0238	81 Norwalk Golf Course	13717 S. Shoemaker Ave	Norwalk	90650	C€1	0	Golf Course	27.0000	27.00	0.00	66.96	66.96	0.00	4.00	2.00
81	81 C0260	90 Santa Fe High School	10400 S. Orr and Day Rd.	Santa Fe Springs	90670	C∈1	0	School	27.0000	27.00	0.00	66.96	66.96	0.00	4.00	2.00
100	100 C1007	115 Artesia High School	12108 E. Del Amo Blvd.	Lakewood	90715	C∈1	0	School	27.0000	27.00	0.00	66.96	66.96	0.00	4.00	2.00
536	539 R0900	298 Huntington Park High School	6020 Miles Avenue	Huntington Park	90255	Ri ₁ 1	0	School	27.0000	27.00	0.00	66.96	66.96	0.00	4.00	2.00
242	242 R0967	324 Rio Hondo Park	4632 Orange Street	Pico Rivera	90660	Ri ₁ 1	0	Park	27.0000	27.00	0.00	66.96	66.96	0.00	4.00	2.00
578	581 R1429	513 La Mirada High School	13520 S Adelfa Dr	La Mirada	90638	Ri ₁ 1	0	School	27.0000	27.00	0.00	66.96	66.96	0.00	4.00	2.00
68	68 C0232	75 Vista Verde Park	McRae Av & Ratliffe St	Norwalk	90650	C∈1	0	Park	26.0000	26.00	0.00	64.48	64.48	0.00	4.00	2.00
79	79 C0258	88 Lake Center School	Florence Ave & Pioneer Blvd	Santa Fe Springs	90670	C∈1	0	School	26.0000	26.00	0.00	64.48	64.48	0.00	4.00	2.00
30	30 C0060	32 Ward Elementary School	8851 E. Adorre	Downey	90241	C∈1	0	School	25.0000	25.00	0.00	62.00	62.00	0.00	4.00	2.00
59	59 C0116	64 Caltrans I-710 & M.L. King	5465 Century Blvd.	Lynwood	90262	C∈1	0	Caltrans	25.0000	25.00	0.00	62.00	62.00	0.00	4.00	2.00
855	859 C1090	132 Nettie Waite Elementary School	14320 S. Norwalk Blvd	Norwalk	90625	C∈1	0	School	25.0000	25.00	0.00	62.00	62.00	0.00	4.00	2.00
241	241 R0467	194 Saint Paul High School	9635 South Greenleaf Avenue	Santa Fe Springs	90670	Ri ₍ 1	0	School	25.0000	25.00	0.00	62.00	62.00	0.00	4.00	2.00
757	760 R0801	273 Kold Kist, Inc.	5329 E. Washington Blvd.	Commerce	90040	Ri ₍ 1	0	NA	25.0000	25.00	0.00	62.00	62.00	0.00	4.00	2.00
596	599 R0883	297 Pico Park	Sandoval & Belverly Blvd	Pico Rivera	90660	Ri ₍ 1	0	Park	25.0000	25.00	0.00	62.00	62.00	0.00	4.00	2.00
304	306 R1243	396 Caltrans	2501 Marengo St.	Los Angeles	90033	Ri ₍ 1	0	Caltrans	25.0000	25.00	0.00	62.00	62.00	0.00	4.00	2.00
346	348 R1321	450 New Crow	5757 Peachtree Street	Commerce	90040	Ri ₍ 1	0	Property Mgt	25.0000	25.00	0.00	62.00	62.00	0.00	4.00	2.00
745	748 R1372	480 Bell Gardens Park	6662 Loveland St	Bell Gardens	90201	Ri ₍ 1	0	Park	25.0000	25.00	0.00	62.00	62.00	0.00	4.00	2.00
762	765 R1374	481 Mt. Carmel Cemetery	6501 E. Gage Ave	Commerce	90040	Ri ₍ 1	0	Cemetery	25.0000	25.00	0.00	62.00	62.00	0.00	4.00	2.00
669	672 R2053	594 Colonial Gardens	7246 Rosemead Blvd	Pico Rivera	90660	Ri ₍ 1	0	Apartment	25.0000	25.00	0.00	62.00	62.00	0.00	4.00	2.00
29	29 C0059	31 Old Downey Cemetery	9073 E Gardendale Ave	Downey	90242	C∈1	0	Cemetery	24.0000	24.00	0.00	59.52	59.52	0.00	4.00	2.00
40	40 C0083	42 Whaley High School	604 S. Tamarind Avenue	Compton	90220	C∈1	0	School	24.0000	24.00	0.00	59.52	59.52	0.00	4.00	2.00
65	65 C0220	72 Zimmerman Park	13031 S. Shoemaker Ave.	Norwalk	90651	C∈1	0	Park	24.0000	24.00	0.00	59.52	59.52	0.00	4.00	2.00
84	84 C0263	93 Little Lake Cemetery	11959 Lakeland Rd	Santa Fe Springs	90670	C∈1	0	Cemetery	23.0000	23.00	0.00	57.04	57.04	0.00	4.00	2.00
127	127 R0265	166 Heritage Park	12100 Mora Drive	Santa Fe Springs	90670	Ri ₁ 1	0	Landscape	23.0000	23.00	0.00	57.04	57.04	0.00	4.00	2.00
537	540 R0905	299 Smith Park	6016 Rosemead Blvd.	Pico Rivera	90660	Ric1	0	Park	23.0000	23.00	0.00	57.04	57.04	0.00	4.00	2.00
245	245 R0972	327 Sorenson Park	11419 Rosehedge Drive	County of L.A.	90606	Ric1	0	Park	23.0000	23.00	0.00	57.04	57.04	0.00	4.00	2.00
306	308 R1245	398 Caltrans	1051 Marietta St.	Los Angeles	90023	Ric1	0	Caltrans	23.0000	23.00	0.00	57.04	57.04	0.00	4.00	2.00
563	566 R1419	504 East Whittier Middle School	14421 E Whittier Blvd	Whittier	90605	Ric1	0	School	23.0000	23.00	0.00	57.04	57.04	0.00	4.00	2.00
13	13 C0025	14 Ernie Pyle Elementary School	14500 S Woodruff Ave	Bellflower	90706	C∈1	0	School	22.0000	22.00	0.00	54.56	54.56	0.00	4.00	2.00
339	341 R1309	440 So. Cal. Rapid Transit District	1130 East 6th Street	Los Angeles	90021	Ri ₁ 1	0	NA	22.0000	22.00	0.00	54.56	54.56	0.00	4.00	2.00
651	654 R2035	576 Newkirk Management	8615 Whittier Blvd	Pico Rivera	90660	Ric1	0	Property Mgt	22.0000	22.00	0.00	54.56	54.56	0.00	4.00	2.00
709	712 R2093	634 Tcy Investment Gp 1	9021 Beverly Rd	Pico Rivera	90660	Ric1	0	Property Mgt	22.0000	22.00	0.00	54.56	54.56	0.00	4.00	2.00
612	615 R1270	408 Mobile Park	4104 Paramount Blvd.	Pico Rivera	90660	Ric1	0	NA	21.7000	21.70	0.00	53.82	53.82	0.00	4.00	2.00
570	573 R1427	511 Gardenhill School	14607 E Gardenhill	La Mirada	90638	Ric1	0	School	21.0000	21.00	0.00	52.08	52.08	0.00	4.00	2.00
21	21 C0049	22 Independence Park	12334 S. Bellflower Blvd	Downey	90241	C€1	0	Park	20.0000	20.00	0.00	49.60	49.60	0.00	4.00	2.00
33	33 C0066	35 Paramount High School	14429 Downey Ave	Paramount	90241	C€ 1	0	School	20.0000	20.00	0.00	49.60	49.60	0.00	4.00	2.00
46	46 C0100	49 Ham Park	5300 Century Blvd.	Lynwood	90262	C∈1	0	Park	20.0000	20.00	0.00	49.60	49.60	0.00	4.00	2.00
769	772 C0255	87 White Flower Nursery	7145 Alondra Blvd	Paramount	90202	C€1	0	Nursery	20.0000	20.00	0.00	49.60	49.60	0.00	4.00	2.00
80	80 C0259	89 Paradise Memorial Park	11541 E. Florence Ave	Santa Fe Springs	90670	C∈1	0	Park	20.0000	20.00	0.00	49.60	49.60	0.00	4.00	2.00
82	82 C0261	91 Lakeview Park	Jersey Ave & Joslin St	Santa Fe Springs	90670	C∈1	0	Park	10.0000	20.00	0.00	49.60	49.60	0.00	4.00	2.00
869	873 C0518	105 Los Nietos Park	11143 Charlesworth Rd	Santa Fe Springs	90670	C€1	0	Park	20.0000	20.00	0.00	0.00	0.00	0.00	4.00	2.00
831	834 C2000	145 John Ford Park	8000 S. Scout Ave	Bell Gardens	90201	C€1	0	Park	20.0000	20.00	0.00	49.60	49.60	0.00	4.00	2.00
916	920 C2016	0 Simms Park	16614 S. Clark Ave	Bellflower	90706	Ri ₁ 1	0	Park	20.0000	20.00	0.00	0.00	0.00	0.00	4.00	2.00
560	563 R0601	207 Cudahy City Park	5200 Santa Ana St	Cudahy	90201	Ric1	0	Park	20.0000	20.00	0.00	49.60	49.60	0.00	4.00	2.00
755	758 R0638	220 Horizon Growers	9918 Springfield Drive	Whittier	90201	Ric1	0		20.0000	20.00	0.00	49.60	49.60	0.00	4.00	2.00
232	232 R0675	238 Rodriguez Park	Mines Ave & 4th St.	Montebello	90640	Ric1	0	Nursery Park	20.0000	20.00	0.00	49.60	49.60	0.00	4.00	2.00
232 214	232 R0675 214 R0714	250 Rodriguez Park 252 Belvedere Middle School	312 Record Avenue		90040	Ric1	0	School	20.0000	20.00	0.00	49.60	49.60	0.00	4.00	2.00
Z 14	414 NU/ 14	202 Delvedere Mildule Octioni	JIZ NEGGIU AVEITUE	Los Angeles	90003	IXIUI	U	SCHOOL	∠∪.∪∪∪∪	20.00	0.00	₩3.00	4 ∂.00	0.00	4.00	2.00

User	User								TTLAVG	IRRAVG	INDAVG	TTLPK	IRRPK	INDPK	IRRPK	INDPK
Pro.	Pro. ID NAME N	AME2 USER_NAME	ADDRESS	CITY	ZIP	Pr IRF	RIND	IRRIG_TYPE	AFY	AFY	AFY	GPM	GPM	GPM	FCTR	FCTR
185	185 R0775	265 Griffith Middle School	4765 East Fourth Street	Los Angeles	90022	Ri∈1	0	School	20.0000	20.00	0.00	49.60	49.60	0.00	4.00	2.00
210	210 R0817	280 Edward Roybal Comp. Health Center	245 S. Fetterly Ave.	Los Angeles	90022	Ri∈1	0	Hospital	20.0000	20.00	0.00	49.60	49.60	0.00	4.00	2.00
533	536 R0835	287 Montebello Intermediate School	1600 Whittier Blvd.	Montebello	90640	Ri₁1	0	School	20.0000	20.00	0.00	49.60	49.60	0.00	4.00	2.00
229	229 R0945	309 Rivera Junior High School	7200 Citronell Ave	Pico Rivera	90660	Ri∈1	0	School	20.0000	20.00	0.00	49.60	49.60	0.00	4.00	2.00
230	230 R0946	310 Stevenson Middle School	725 South Indiana Street	Los Angeles	90023	Ri₁1	0	School	20.0000	20.00	0.00	49.60	49.60	0.00	4.00	2.00
234	234 R0951	314 Ramona High School	231 South Alma Avenue	Los Angeles	90063	Ri∈1	0	School	20.0000	20.00	0.00	49.60	49.60	0.00	4.00	2.00
541	544 R0954	316 City Terrrace School	4350 City Terrance Drive	Los Angeles	90063	Ri ₍ 1	0	School	20.0000	20.00	0.00	49.60	49.60	0.00	4.00	2.00
548	551 R0963	322 Eastman Junior High School	1266 South Gage Avenue	Los Angeles	90023	Ri ₍ 1	0	School	20.0000	20.00	0.00	49.60	49.60	0.00	4.00	2.00
850	854 R1209	366 Salt Lake Municipal Park	Newell St & Saturn Ave	Huntington Park	000_0	Ri ₍ 1	0	Park	20.0000	20.00	0.00	49.60	49.60	0.00	4.00	2.00
319	321 R1279	417 Rivera Nursing Home	8203 Telegraph Rd.	Pico Rivera		Ri ₍ 1	0	Landscape	20.0000	20.00	0.00	49.60	49.60	0.00	4.00	2.00
744	747 R1370	479 Bell Gardens High School	6119 Agra St	Bell Gardens	90201	Ri ₍ 1	0	School	20.0000	20.00	0.00	49.60	49.60	0.00	4.00	2.00
732	735 R2116	657 Rio Vista Elementary School	8809 Coffman Pico Rd	Pico Rivera	90660	Ri ₍ 1	0	School	19.6000	19.60	0.00	48.61	48.61	0.00	4.00	2.00
66	66 C0227	73 Hargitt Elementary School	12940 E. Foster Rd.	Norwalk	90650	C∈1	0	School	19.0000	19.00	0.00	47.12	47.12	0.00	4.00	2.00
856	860 C1091	133 John Dolland School	15021 S Bloomfield Ave	Norwalk	90625	C∈1	0	School	19.0000	19.00	0.00	47.12	47.12	0.00	4.00	2.00
220	220 R0677	240 Montebello City Hall	1600 West Beverly Blvd.	Montebello	90640	Ri ₁ 1	0	Landscape	19.0000	19.00	0.00	47.12	47.12	0.00	4.00	2.00
333	335 R1300	434 Bell Gardens Convention Center	5646 Gotham St	Bell Gardens	90201	Ri ₍ 1	0	NA	19.0000	19.00	0.00	47.12	47.12	0.00	4.00	2.00
564	567 R1431	515 Eastwood School	15730 Pescados Dr	La Mirada	90638	Ri(1	0	School	19.0000	19.00	0.00	47.12	47.12	0.00	4.00	2.00
8	8 C0015	8 Los Cerritos School	14626 Gundry	Paramount	90723	C€1	0	School	18.0000	18.00	0.00	44.64	44.64	0.00	4.00	2.00
25	25 C0053	26 Zinn Park	Carfax Av & Foster Rd.	Bellflower	90723	C€1	0	Park	18.0000	18.00	0.00	44.64	44.64	0.00	4.00	2.00
146	146 R0413		9300 Santa Fe Springs Road		90700	Ri ₁ 1	0			18.00	0.00	44.64	44.64 44.64	0.00	4.00	2.00
		185 Fedco Incorporated 247 Bell High School	4328 Bell Avenue	Santa Fe Springs		Ri(1	0	Landscape	18.0000		0.00	44.64				
189	189 R0700 585 R1417	•	13550 E Lambert Rd	Bell	90201		Ţ	School	18.0000	18.00			44.64	0.00	4.00	2.00
582		502 Laurel School		Whittier	90605	Ri ₁ 1	0	School	18.0000	18.00	0.00	44.64	44.64	0.00	4.00	2.00
580	583 R1430	514 La Pluma School	14420 La Pluma Dr	La Mirada	90638	Ri(1	0	School	18.0000	18.00	0.00	44.64	44.64	0.00	4.00	2.00
772	775 R2201	668 Bristow Park	1466 S McDonnell Ave	Commerce	90022	Ri(1	0	Park	18.0000	18.00	0.00	44.64	44.64	0.00	4.00	2.00
57	57 C0112	61 Caltrans I-710 & Imperial	I-710 & Imperial Hwy	Lynwood	90262	C∈1	0	Caltrans	17.0000	17.00	0.00	42.16	42.16	0.00	4.00	2.00
71	71 C0235	78 Corvallis School	11032 E. Leffingwell	Norwalk	90650	C€1	0	School	17.0000	17.00	0.00	42.16	42.16	0.00	4.00	2.00
853	857 C1088	130 Norwalk Civic Center	Avd Manuel Salinas & Imperial	Norwalk	90625	C€1	0	Landscape	17.0000	17.00	0.00	42.16	42.16	0.00	4.00	2.00
134	134 R0330	173 Franklin School	5777 Lockheed Ave	Whittier	90660	Ri ₁	0	School	17.0000	17.00	0.00	42.16	42.16	0.00	4.00	2.00
754	757 R0676	239 Holifield Park	Wheatstone Ave & Excelsoir Dr	Norwalk	90650	Ri ₁	0	Park	17.0000	17.00	0.00	42.16	42.16	0.00	4.00	2.00
24	24 C0052	25 Rio San Gabriel Park	9612 E. Ardine	Downey	90241	C∈1	0	Park	16.0000	16.00	0.00	39.68	39.68	0.00	4.00	2.00
41	41 C0087	43 Belloso Farms - Bellflower	10503 E Rosecrans Ave.	Bellflower		C€ 1	0	Nursery	16.0000	16.00	0.00	34.72	34.72	0.00	4.00	2.00
888	892 C2007	942 Price Elementary School	9525 Tweedy St	Downey	90241	C€ 1	0	School	16.0000	16.00	0.00	2.48	2.48	0.00	4.00	2.00
892	896 C2011	946 Griffith Elementary School	9633 Tweedy Lane	Downey	90240	C€ 1	0	School	16.0000	16.00	0.00	2.48	2.48	0.00	4.00	2.00
138	138 R0370	177 Founder's Memorial Park	12340 Dorland Street	Whittier	90660	Ri∈1	0	Park	16.0000	16.00	0.00	39.68	39.68	0.00	4.00	2.00
272	274 R1204	361 Palm Park (East Side)	5709 Palm Avenue	Whittier	90660	Ri₁1	0	Park	16.0000	16.00	0.00	39.68	39.68	0.00	4.00	2.00
594	597 R1439	523 Orchard Dale School	10625 S. Cole Rd	Whittier	90604	Ri∈1	0	School	16.0000	16.00	0.00	39.68	39.68	0.00	4.00	2.00
631	634 R2015	556 Courtyard Apartments	4928 Durfee Ave	Pico Rivera	90660	Ri∈1	0	Apartment	16.0000	16.00	0.00	39.68	39.68	0.00	4.00	2.00
633	636 R2017	558 Newkirk Management	4821 Durfee Ave	Pico Rivera	90660	Ri∈1	0	Property Mgt	16.0000	16.00	0.00	39.68	39.68	0.00	4.00	2.00
54	54 C0109	58 Bell Gardens Soccer Field	8100 Park Lane	Bell Gardens		Ri∈1	0	Landscape	15.0000	15.00	0.00	37.20	37.20	0.00	4.00	2.00
64	64 C0206	71 Lampton School	14716 S. Elmcroft Ave.	Norwalk	90650	C€ 1	0	School	15.0000	15.00	0.00	37.20	37.20	0.00	4.00	2.00
99	99 C1006	114 Palms Park	207th St & Norwalk Blvd.	Lakewood	90715	C€1	0	Park	15.0000	15.00	0.00	37.20	37.20	0.00	4.00	2.00
103	103 C1077	118 Investment Dev. Serv. Business Park	12740-12870 Florence Avenue	Santa Fe Springs	90670	C€ 1	0	Landscape	15.0000	15.00	0.00	37.20	37.20	0.00	4.00	2.00
857	861 C1092	134 Anna Glazier School	10932 E Excelsior Dr	Norwalk	90625	C€ 1	0	School	15.0000	15.00	0.00	37.20	37.20	0.00	4.00	2.00
858	862 C1093	135 Anna Glazier Park	10810 E Excelsior Dr	Norwalk	90625	C€1	0	Park	15.0000	15.00	0.00	37.20	37.20	0.00	4.00	2.00
201	201 R0770	263 Ford Boulevard School	1120 South Ford Blvd.	Los Angeles	90022	Ri∈1	0	School	15.0000	15.00	0.00	37.20	37.20	0.00	4.00	2.00
182	182 R0790	269 Hammel Street School	438 N. Brannick Avenue	Los Angeles	90063	Ri₁1	0	School	15.0000	15.00	0.00	37.20	37.20	0.00	4.00	2.00
211	211 R0821	283 Maizeland Child Care Center	7601 Cord Ave.	Pico Rivera	90660	Ri₁1	0	School	15.0000	15.00	0.00	37.20	37.20	0.00	4.00	2.00
531	534 R0822	284 Magee Elementary School	8200 Serapis Ave.	Pico Rivera		Ri₁1	0	School	15.0000	15.00	0.00	37.20	37.20	0.00	4.00	2.00
543	546 R0947	311 Hamasaki Elementary School	4865 East First Street	Los Angeles	90022	Ri₁1	0	School	15.0000	15.00	0.00	37.20	37.20	0.00	4.00	2.00
544	547 R0949	312 Washington Elementary School	7804 Thornlake Avenue	Whittier	90606	Ri∈1	0	School	15.0000	15.00	0.00	37.20	37.20	0.00	4.00	2.00
542	545 R0955	317 Belvedere Elementary School	3724 East First Street	Los Angeles	90063	Ri∈1	0	School	15.0000	15.00	0.00	37.20	37.20	0.00	4.00	2.00
549	552 R0965	323 Cantwell/Sacred Heart High School	329 N. Garfield Ave.	Montebello	90640	Ri∈1	0	School	15.0000	15.00	0.00	37.20	37.20	0.00	4.00	2.00
-		3										-	-			-

Pro. Pro. ID NAME NAME2 USER_NAME ADDRESS CITY ZIP Pr IRR IND IRRIG_TYPE AFY AFY GPM GPM GPM Feb. 243 243 80969 325 Birney School 8501 Orange Ave Pico Rivera 90660 Ri-1 0 School 15.000 15.00 0.00 37.20 37.20 0.00 273 275 R1205 362 Gage Junior High School 2880 Gage Avenue Huntington Park 90802 Ri-1 0 School 15.000 15.00 0.00 37.20 37.20 0.00 278 280 R1213 368 Orange Grove School 10626 E. Orange Grove Ave Whittier 90601 Ri-1 0 School 15.000 15.00 0.00 37.20 37.20 0.00 338 340 R1307 439 ABC Nursery/Bell Gardens 6800 Darwell Ave Bell Gardens 90247 Ri-1 0 Nursery 15.000 15.00 0.00 37.20 37.20 0.00 600 603 R1375	RRPK INDPK
918 250 R1000 332 Whittier Union High School 12417 East Philadelphia Street Whittier 90601 Ri 1 0 School 15.000 15.00 0.00 37.20 37.20 0.00 273 275 R1205 362 Gage Junior High School 2880 Gage Avenue Huntington Park 90802 Ri 1 0 Landscape 15.000 15.00 0.00 37.20 37.20 0.00 278 280 R1213 368 Orange Grove School 10626 E. Orange Grove Ave Whittier 90601 Ri 1 0 School 15.000 0.00 37.20 37.20 0.00 338 340 R1307 439 ABC Nursery/Bell Gardens 6800 Darwell Ave Bell Gardens 90247 Ri 1 0 Nursery 15.0000 15.00 0.00 37.20 37.20 0.00 600 603 R1319 448 Trammel Crow Company 4900 Zambrano Street Commerce 90040 Ri 1 0 Property Mgt 15.000 15.00 0.00 37.20 37.20 0.00 763 766 R1375 482 Mt. Olive Memorial Cemetery 7231 E. Slauson Ave Commerce 90040 Ri 1 0 Cemetery 15.0000 15.00 0.00 37.20 37.20 0.00 731 734 R2115 656 No Ranchito Elementary School 8837 Olympic Blvd Pico Rivera 90660 Ri 1 0 School 15.000 15.00 0.00 37.20 37.20 0.00 731 734 R2115 656 No Ranchito Elementary School 8837 Olympic Blvd Pico Rivera 90660 Ri 1 0 School 15.000 15.00 0.00 37.20 37.20 0.00 731 734 R2115 656 No Ranchito Elementary School 8837 Olympic Blvd Pico Rivera 90660 Ri 1 0 School 15.000 15.00 0.00 37.20 37.20 0.00 731 734 R2115 656 No Ranchito Elementary School 8837 Olympic Blvd Pico Rivera 90660 Ri 1 0 School 15.000 15.00 0.00 34.72 34.72 0.00 731 734 R2115 656 No Ranchito Elementary School 1600 Civic Center Drive Bellflower 90760 Cc 1 0 Park 14.0000 14.00 0.00 34.72 34.72 0.00 731 734 R215 R215 R215 R215 R215 R215 R215 R215	CTR FCTR
273 275 R1205 362 Gage Junior High School 2880 Gage Avenue Huntington Park y0802 Ri 1 villed 0 Landscape 15.000 15.00 villed 37.20 villed 37.20 villed 0.00 villed 37.20 villed 0.00 villed 37.20 villed 0.00 villed 0.00 villed 37.20 villed 0.00 villed <th< td=""><td>4.00 2.00</td></th<>	4.00 2.00
278 280 R1213 368 Orange Grove School 10626 E. Orange Grove Ave Whittier 90601 Ri 1 0 School 15.000 15.00 0.00 37.20 37.20 0.00 338 340 R1307 439 ABC Nursery/Bell Gardens 6800 Darwell Ave Bell Gardens 90247 Rii 1 0 Nursery 15.000 15.00 0.00 37.20 37.20 0.00 600 603 R1319 448 Trammel Crow Company 4900 Zambrano Street Commerce 90040 Rii 1 0 Property Mgt 15.000 15.00 0.00 37.20 37.20 0.00 763 766 R1375 482 Mt. Olive Memorial Cemetery 7231 E. Slauson Ave Commerce 90040 Rii 1 0 Cemetery 15.000 15.00 0.00 37.20 37.20 0.00 731 734 R2115 656 No Ranchito Elementary School 8837 Olympic Blvd Pico Rivera 90660 Rii 1 0 School 15.000 15.00 0.00 37.20 37.20 0.00	4.00 2.00
338 340 R1307 439 ABC Nursery/Bell Gardens 6800 Darwell Ave Bell Gardens 90247 Ri 1 0 Nursery 15.0000 15.00 0.00 37.20 37.20 0.00 600 603 R1319 448 Trammel Crow Company 4900 Zambrano Street Commerce 90040 Ri 1 0 Property Mgt 15.0000 15.00 0.00 37.20 37.20 0.00 763 766 R1375 482 Mt. Olive Memorial Cemetery 7231 E. Slauson Ave Commerce 90040 Ri 1 0 Cemetery 15.0000 15.00 0.00 37.20 37.20 0.00 731 734 R2115 656 No Ranchito Elementary School 8837 Olympic Blvd Pico Rivera 90660 Ri 1 0 School 15.0000 15.00 0.00 37.20 37.20 0.00 731 734 R2115 656 No Ranchito Elementary School 8837 Olympic Blvd Pico Rivera 90660 Ri 1 0 School 15.0000 15.00 0.00 37.20 37.20 0.00 731 734 R2115 656 No Ranchito Elementary School 8837 Olympic Blvd Pico Rivera 90660 Ri 1 0 School 15.0000 15.00 0.00 37.20 37.20 0.00 731 734 R2115 656 No Ranchito Elementary School 8837 Olympic Blvd Pico Rivera 90660 Ri 1 0 School 15.0000 15.00 0.00 37.20 37.20 0.00 731 734 R2115 656 No Ranchito Elementary School 8837 Olympic Blvd Pico Rivera 90660 Ri 1 0 School 15.0000 15.00 0.00 37.20 37.20 0.00 731 734 R2115 656 No Ranchito Elementary School 8837 Olympic Blvd Pico Rivera 90660 Ri 1 0 School 15.0000 14.00 0.00 34.72 34.72 0.00 731 734 R2115 656 No Ranchito Elementary School 14821 S. Jersey Ave. Norwalk 90650 Cc1 0 Caltrans 14.0000 14.00 0.00 34.72 34.72 0.00 868 872 C0520 106 Rancho Santa Gertrudes School 11233 E Charlesworth Rd Santa Fe Springs 90670 Cc1 0 School 14.0000 14.00 0.00 34.72 34.72 0.00 864 868 C1099 141 Westside Park 12120 Hoxie Ave Norwalk 90625 Cc1 0 Park 14.0000 14.00 0.00 34.72 34.72 0.00 347 349 R1322 451 Emery Industry 5568 East 61st Street Commerce 90040 Ri 1 0 NA 14.000 14.00 0.00 34.72 34.72 0.00	4.00 2.00
338 340 R1307 439 ABC Nursery/Bell Gardens 6800 Darwell Ave Bell Gardens 90247 Ri 1 0 Nursery 15.0000 15.00 0.00 37.20 37.20 0.00 600 603 R1319 448 Trammel Crow Company 4900 Zambrano Street Commerce 90040 Ri 1 0 Property Mgt 15.0000 15.00 0.00 37.20 37.20 0.00 763 766 R1375 482 Mt. Olive Memorial Cemetery 7231 E. Slauson Ave Commerce 90040 Ri 1 0 Cemetery 15.0000 15.00 0.00 37.20 37.20 0.00 731 734 R2115 656 No Ranchito Elementary School 8837 Olympic Blvd Pico Rivera 90660 Ri 1 0 School 15.0000 15.00 0.00 37.20 37.20 0.00 731 734 R2115 656 No Ranchito Elementary School 8837 Olympic Blvd Pico Rivera 90660 Ri 1 0 School 15.0000 15.00 0.00 37.20 37.20 0.00 731 734 R2115 656 No Ranchito Elementary School 8837 Olympic Blvd Pico Rivera 90660 Ri 1 0 School 15.0000 15.00 0.00 37.20 37.20 0.00 731 734 R2115 656 No Ranchito Elementary School 8837 Olympic Blvd Pico Rivera 90660 Ri 1 0 School 15.0000 14.00 0.00 34.72 34.72 0.00 733 53 C0108 57 Caltrans I-105 & Edison I-105 & Garfield Paramount Ce1 0 Caltrans 14.0000 14.00 0.00 34.72 34.72 0.00 74.72 0.	4.00 2.00
600 603 R1319	4.00 2.00
763 766 R1375 482 Mt. Olive Memorial Cemetery 7231 E. Slauson Ave Commerce 90040 Ri 1 0 Cemetery 15.0000 15.00 0.00 37.20 37.20 0.00 731 734 R2115 656 No Ranchito Elementary School 8837 Olympic Blvd Pico Rivera 90660 Ri 1 0 School 15.0000 15.00 0.00 37.20 37.20 0.00 97.20 15.00 15.00 0.00 37.20 37.20 0.00 97.20 15.00 15.00 0.00 37.20 37.20 0.00 97.20 15.00 15.00 0.00 37.20 37.20 0.00 97.20 15.00 0.00 37.20 37.20 0.00 97.20 15.00 0.00 15.00 0.00 37.20 37.20 0.00 97.20 15.00 0.00 15.00 0.00 37.20 37.20 0.00 97.20 15.00 0.00 15.00 0.00 37.20 37.20 0.00 97.20 15.00 0.00 15.00 0.00 37.20 37.20 0.00 97.20 15.00 0.00 15.00 0.00 37.20 37.20 0.00 97.20 15.00 0.00 15.00 0.00 37.20 37.20 0.00 97.20 15.00 0.00 15.00 0.00 37.20 37.20 0.00 97.20 15.00 0.00 97.20 15.00 0.00 37.20 37.20 0.00 97.20 15.00 0.00 97.20 15.00 0.00 97.20 15.00 0.00 97.20 15.00 0.00 97.20 15.00 0.00 97.2	4.00 2.00
731 734 R2115 656 No Ranchito Elementary School 8837 Olympic Blvd Pico Rivera 90660 Ri 1 0 School 15.000 15.00 0.00 37.20 37.20 0.00 27 27 C0057 29 Thompson Park 16600 Civic Center Drive Bellflower 90706 C€1 0 Park 14.0000 14.00 0.00 34.72 34.72 0.00 53 53 C0108 57 Caltrans I-105 & Edison I-105 & Garfield Paramount C€1 0 Caltrans 14.0000 14.00 0.00 34.72 34.72 0.00 62 62 C0204 69 Nuffer School 14821 S. Jersey Ave. Norwalk 90650 C€1 0 School 14.0000 14.00 0.00 34.72 34.72 0.00 868 872 C0520 106 Rancho Santa Gertrudes School 11233 E Charlesworth Rd Santa Fe Springs 90670 C€1 0 School 14.0000 14.00 0.00 34.72 34.72 0.00 864 868 C1099 141 Westside Park 12120 Hoxie Ave Norwalk 90625 C€1 0 Park 14.0000 14.00 0.00 34.72 34.72 0.00 14.01 14.01 14.01 152 Walnut Tree Med: 12215 Whittier Blvd Whittier 90660 Ri 1 0 NA 14.0000 14.00 0.00 34.72 34.72 0.00 347 349 R1322 451 Emery Industry 5568 East 61st Street Commerce 90040 Ri 1 0 NA 14.0000 14.00 0.00 34.72 34.72 0.00	4.00 2.00
27 C0057 29 Thompson Park 16600 Civic Center Drive Bellflower 90706 Cε1 0 Park 14.0000 14.00 0.00 34.72 34.72 0.00 53 53 C0108 57 Caltrans I-105 & Edison I-105 & Garfield Paramount Cε1 0 Caltrans 14.0000 14.00 0.00 34.72 34.72 0.00 62 62 C0204 69 Nuffer School 14821 S. Jersey Ave. Norwalk 90650 Cε1 0 School 14.0000 14.00 0.00 34.72 34.72 0.00 868 872 C0520 106 Rancho Santa Gertrudes School 11233 E Charlesworth Rd Santa Fe Springs 90670 Cε1 0 School 14.0000 14.00 0.00 34.72 34.72 0.00 864 868 C1099 141 Westside Park 12120 Hoxie Ave Norwalk 90625 Cε1 0 Park 14.0000 14.00 0.00 34.72 34.72 0.00 14.01 14 R0150 152 Walnut Tree Med: 12215 Whittier Bl 12215 Whittier Blvd Whittier 90660 Ri 1 0 NA 14.0000 14.00 0.00 34.72 34.72 0.00 347 349 R1322 451 Emery Industry 5568 East 61st Street Commerce 90040 Ri 1 0 NA 14.0000 14.00 0.00 34.72 34.72 0.00	4.00 2.00
53 53 C0108 57 Caltrans I-105 & Edison I-105 & Garfield Paramount Cε1 0 Caltrans 14.0000 14.00 0.00 34.72 34.72 0.00 62 62 C0204 69 Nuffer School 14821 S. Jersey Ave. Norwalk 90650 Cε1 0 School 14.0000 14.00 0.00 34.72 34.72 0.00 868 872 C0520 106 Rancho Santa Gertrudes School 11233 E Charlesworth Rd Santa Fe Springs 90670 Cε1 0 School 14.0000 14.00 0.00 34.72 34.72 0.00 864 868 C1099 141 Westside Park 12120 Hoxie Ave Norwalk 90625 Cε1 0 Park 14.0000 14.00 0.00 34.72 34.72 0.00 14 14 R0150 152 Walnut Tree Med: 12215 Whittier Blvd Whittier 90660 Ri 1 0 Landscape 14.0000 14.00 0.00 34.72 34.72 0.00 347 349 R1322 451 Emery Industry 5568 East 61st Street Commerce 90040 Ri 1 0 NA 14.0000 14.00 0.00 34.72 34.72 0.00	4.00 2.00
62 62 C0204 69 Nuffer School 14821 S. Jersey Ave. Norwalk 90650 Cε1 0 School 14.0000 14.00 0.00 34.72 34.72 0.00 868 872 C0520 106 Rancho Santa Gertrudes School 11233 E Charlesworth Rd Santa Fe Springs 90670 Cε1 0 School 14.0000 14.00 0.00 34.72 34.72 0.00 864 868 C1099 141 Westside Park 1210 Hoxie Ave Norwalk 90625 Cε1 0 Park 14.0000 14.00 0.00 34.72 34.72 0.00 14.01 114 R0150 152 Walnut Tree Med: 12215 Whittier Bl 12215 Whittier Blvd Whittier 90660 Ri 1 0 NA 14.0000 14.00 0.00 34.72 34.72 0.00 14.00 347 34.72 0.00 14.00 347 34.72 0.00 14.00 0.00 34.72 34.72 0.00 14.00 347 349 R1322 451 Emery Industry 5568 East 61st Street Commerce 90040 Ri 1 0 NA 14.0000 14.00 0.00 34.72 34.72 0.00	4.00 2.00
868 872 C0520 106 Rancho Santa Gertrudes School 11233 E Charlesworth Rd Santa Fe Springs 90670 Cε1 0 School 14.0000 14.00 0.00 34.72 34.72 0.00 864 868 C1099 141 Westside Park 12120 Hoxie Ave Norwalk 90625 Cε1 0 Park 14.0000 14.00 0.00 34.72 34.72 0.00 114 R0150 152 Walnut Tree Med: 12215 Whittier Bl 12215 Whittier Blvd Whittier 90660 Ri 1 0 Landscape 14.0000 14.00 0.00 34.72 34.72 0.00 347 349 R1322 451 Emery Industry 5568 East 61st Street Commerce 90040 Ri 1 0 NA 14.0000 14.00 0.00 34.72 34.72 0.00	4.00 2.00
864 868 C1099 141 Westside Park 12120 Hoxie Ave Norwalk 90625 Cε1 0 Park 14.0000 14.00 0.00 34.72 34.72 0.00 114 114 R0150 152 Walnut Tree Med: 12215 Whittier Bl 12215 Whittier Blvd Whittier 90660 Ri 1 0 Landscape 14.0000 14.00 0.00 34.72 34.72 0.00 347 349 R1322 451 Emery Industry 5568 East 61st Street Commerce 90040 Ri 1 0 NA 14.0000 14.00 0.00 34.72 34.72 0.00	4.00 2.00
114 114 R0150 152 Walnut Tree Med: 12215 Whittier Bl 12215 Whittier Blvd Whittier 90660 Ri 1 0 Landscape 14.0000 14.00 0.00 34.72 34.72 0.00 347 349 R1322 451 Emery Industry 5568 East 61st Street Commerce 90040 Ri 1 0 NA 14.0000 14.00 0.00 34.72 34.72 0.00	4.00 2.00
347 349 R1322 451 Emery Industry 5568 East 61st Street Commerce 90040 Ri 1 0 NA 14.0000 14.00 0.00 34.72 34.72 0.00	4.00 2.00
, ,	4.00 2.00
395 390 K 1475 300 O U VE LAWI WELI O IA WI ALA BOO KILL O FAIK 14 O IA WI ALA BOO KILL O FAIK 14 O IA WI ALA BOO KILL O FAIK 15970 A 77 O I I I I I I I I I I I I I I I I I	4.00 2.00
	4.00 2.00
730 733 R2114 655 Pio Pico School 4211 Columbia Ave Pico Rivera 90660 Ri 1 0 School 13.8000 13.80 0.00 34.22 34.22 0.00	4.00 2.00
44 44 C0094 47 Alameda School 8613 E. Alameda St Downey 90241 Cε1 0 School 13.0000 13.00 0.00 32.24 32.24 0.00	4.00 2.00
60 60 C0127 67 New River Elementary School 13432 S. Halcourt Ave. Norwalk 90650 C€1 0 School 13.000 13.00 0.00 32.24 32.24 0.00	4.00 2.00
867 871 C0462 101 Jersey Ave School 9400 Jersey Ave Santa Fe Springs 90670 C€1 0 School 13.000 13.00 0.00 32.24 32.24 0.00	4.00 2.00
271 273 R1203 360 Palm Park (West Side) 5780 El Rancho Drive Whittier 90660 Ri 1 0 Park 13.0000 13.00 0.00 32.24 32.24 0.00	4.00 2.00
334 336 R1301 435 Bell Garden Association 6919 Eastern Avenue Bell Gardens 90201 Ri 1 0 NA 13.0000 13.00 0.00 32.24 32.24 0.00	4.00 2.00
756 759 R1364 477 Hubbard Nursery 655 Saybrook Ave Montebello Ri 1 0 Nursery 13.0000 13.00 0.00 32.24 32.24 0.00	4.00 2.00
584 587 R1416 501 Leffingwell School 10625 S. Santa Gertrudes Whittier 90603 Ri 1 0 School 13.0000 13.00 0.00 32.24 32.24 0.00	4.00 2.00
683 686 R2067 608 St Theresa Conv Hosp 9140 Verner St Pico Rivera 90660 Ri 1 0 Hospital 12.4000 12.40 0.00 30.75 30.75 0.00	4.00 2.00
4 4 C0009 4 Progress Park 15500 Downey Ave Paramount 90723 C€1 0 Park 12.0000 12.00 0.00 29.76 29.76 0.00	4.00 2.00
22 22 C0050 23 Gauldin School 9724 E. Spry Downey 90241 C€1 0 School 12.0000 12.00 0.00 29.76 29.76 0.00	4.00 2.00
73 73 C0237 80 Morrison School 13510 Maidstone Norwalk 90650 C€1 0 School 12.0000 12.00 0.00 29.76 29.76 0.00	4.00 2.00
101 101 C1008 116 Palms Elementary School 12445 E. 207th St. Lakewood 90715 C€1 0 School 12.0000 12.00 0.00 29.76 29.76 0.00	4.00 2.00
104 104 C1078 119 Lam Kin Nursery 8700 Alondra Blvd. Paramount 90723 C€1 0 Nursery 12.0000 12.00 0.00 29.76 29.76 0.00	4.00 2.00
106 106 C1080 121 Senh-Hau Liu Nursery 13890 Orange Ave Paramount 90723 C€1 0 Nursery 12.0000 12.00 0.00 29.76 29.76 0.00	4.00 2.00
854 858 C1089 131 Walnut Elementary School 12110 E Walnut St Norwalk 90625 Cε1 0 School 12.0000 12.00 0.00 29.76 29.76 0.00	4.00 2.00
130 130 R0300 169 Sorenson School 11493 Rosehedge Drive Whittier 90660 Ri 1 0 School 12.0000 12.00 0.00 29.76 29.76 0.00	4.00 2.00
329 331 R1296 430 Green Acres Nursery 9941 La Docena Ln. Pico Rivera Ri 1 0 Nursery 12.0000 12.00 0.00 29.76 29.76 0.00	4.00 2.00
348 350 R1323 452 Prudential Overal 6920 Bandini Blvd. Commerce 90040 Ri 1 0 Property Mgt 12.0000 12.00 0.00 29.76 29.76 0.00	4.00 2.00
742 745 R1353 469 ABC Rhubarb Farms & Herbs 8100 Park Lane Bell Gardens C€1 0 Nursery 12.0000 12.00 0.00 29.76 29.76 0.00	4.00 2.00
590 593 R1418 503 Murphy Ranch School 16021 Janine Dr Whittier 90603 Ri 1 0 School 12.0000 12.00 0.00 29.76 29.76 0.00	4.00 2.00
575 578 R1428 512 Hutchinson School 13900 Estero Rd La Mirada 90638 Ri 1 0 School 12.0000 12.00 0.00 29.76 29.76 0.00	4.00 2.00
599 602 R1441 525 Scott Avenue School 11701 Scott Ave Whittier 90604 Ri 1 0 School 12.0000 12.00 0.00 29.76 29.76 0.00	4.00 2.00
586 589 R1442 526 Meadow Green School 12025 Grovedale Whittier 90604 Ri 1 0 School 12.0000 12.00 0.00 29.76 29.76 0.00	4.00 2.00
729 732 R2113 654 Durfee Elementary School 4220 Durfee Ave Pico Rivera 90660 Riv1 0 School 12.0000 12.00 0.00 29.76 29.76 0.00	4.00 2.00
773 776 R2202 669 Rosewood Park 5600 Harbor St Commerce 90040 Ri 1 0 Park 12.0000 12.00 0.00 29.76 29.76 0.00	4.00 2.00
690 693 R2074 615 Crossroads Plaza 9290 Whittier Blvd Pico Rivera 90660 Riv1 0 NA 11.5000 12.500 0.00 25.70 25.70 0.00	4.00 2.00
862 866 C1097 139 Thomas Moffit School 13323 S. Goller Ave Norwalk 90625 C€1 0 School 11.0000 11.00 0.00 27.28 27.28 0.00	4.00 2.00
·	
	4.00 2.00
237 237 R0664 236 Atlantic Avenue Park 570 Atlantic Avenue Los Angeles 90022 Ri 1 0 Park 11.0000 11.00 0.00 27.28 27.28 0.00	4.00 2.00
193 193 R0720 253 Jackson, Byron Property 2300 Vernon Ave. Vernon 90058 Ri 1 0 NA 11.0000 11.00 0.00 27.28 27.28 0.00	4.00 2.00
714 717 R2098 639 Elbert Miles 8335 Washington Blvd Pico Rivera 90660 Riv1 0 Property Mgt 11.0000 11.00 0.00 27.28 27.28 0.00	4.00 2.00
733 736 R2117 658 City Of Pico Rvra (Smith Park Pool) 9000 Mines Ave Pico Rivera 90660 Riv1 0 Park 11.0000 11.00 0.00 27.28 27.28 0.00	4.00 2.00
623 626 R2007 548 Rivera Gardens Co. 5107 Passons Blvd Pico Rivera 90660 Ri 1 0 NA 10.9000 10.90 0.00 27.03 27.03 0.00	4.00 2.00

User	User								TTLAVG	IRRAVG	INDAVG	TTLPK	IRRPK	INDPK	IRRPK	INDPK
Pro.	Pro. ID NAME N	IAME2 USER_NAME	ADDRESS	CITY	ZIP	Pr IRF	R IND	IRRIG_TYPE	AFY	AFY	AFY	GPM	GPM	GPM	FCTR	FCTR
609	612 R1275	413 Mexican Food Mfg.	7654 Serapis Ave.	Pico Rivera	90660	Ri ₍₁	0	NA	10.3000	10.30	0.00	25.54	25.54	0.00	4.00	2.00
0	0 C0043	0 Temple Park	11985 Old River Scholol Rd.	Downey	90242	C€1	0	Park	10.0000	10.00	0.00	24.80	24.80	0.00	4.00	2.00
34	34 C0067	36 Wirtz Elementary School	14428 Downey Ave	Paramount		C€1	0	School	10.0000	10.00	0.00	24.80	24.80	0.00	4.00	2.00
38	38 C0075	40 Keppel School	6630 Mark Keppel	Paramount		C€1	0	School	10.0000	10.00	0.00	24.80	24.80	0.00	4.00	2.00
49	49 C0104	53 Orange County Nursery	13249 E. Firestone Blvd.	Norwalk	90651	C€1	0	Nursery	10.0000	10.00	0.00	24.80	24.80	0.00	4.00	2.00
75	75 C0244	82 Johnston School	13421 S. Fairford	Norwalk	90651	C€1	0	School	10.0000	10.00	0.00	24.80	24.80	0.00	4.00	2.00
94	94 C1001	109 Medians - Telegraph	11800 Telegraph Rd.	Santa Fe Springs	90670	C∈1	0	Landscape	10.0000	10.00	0.00	24.80	24.80	0.00	4.00	2.00
105	105 C1079	120 Billy Lee Nursery	8601 Jefferson St	Paramount	90723	C€1	0	Nursery	10.0000	10.00	0.00	24.80	24.80	0.00	4.00	2.00
107	107 C1081	122 Menh-Hau Liu Nursery	14002 Garfield Ave	Paramount	90723	C€1	0	Nursery	10.0000	10.00	0.00	24.80	24.80	0.00	4.00	2.00
849	853 C1085	127 Little Lake Park	10900 Pioneer Blvd	Santa Fe Springs	90670	C€1	0	Park	10.0000	10.00	0.00	24.80	24.80	0.00	4.00	2.00
859	863 C1094	136 Earl Edmonston School	15121 S Grayland Ave	Norwalk	90625	C€1	0	School	10.0000	10.00	0.00	24.80	24.80	0.00	4.00	2.00
203	203 R0682	244 Potrero Heights Park	8100 Hill Dr.	Montebello	91770	Ri ₍ 1	0	Park	10.0000	10.00	0.00	24.80	24.80	0.00	4.00	2.00
321	323 R1282	420 Nursery	8500 Spruce	Pico Rivera		Ri ₁ 1	0	Nursery	10.0000	10.00	0.00	24.80	24.80	0.00	4.00	2.00
767	770 R1356	470 Takahashi Nursery	·	Commerce		Ri ₁ 1	0	Nursery	10.0000	10.00	0.00	24.80	24.80	0.00	4.00	2.00
588	591 R1440	524 Mulberry School	14029 Mulberry Dr	Whittier	90605	Ri ₍ 1	0	School	10.0000	10.00	0.00	24.80	24.80	0.00	4.00	2.00
771	774 R2200	667 Bandini Park	Leonis St & Astor Ave	Commerce	90040	Ri ₍ 1	0	Park	10.0000	10.00	0.00	24.80	24.80	0.00	4.00	2.00
724	727 R2108	649 J Flick/r Hamley	4731 Citrus Dr	Pico Rivera	90660	Ri ₍ 1	0	Property Mgt	9.5000	9.50	0.00	23.56	23.56	0.00	4.00	2.00
2	2 C0007	2 Mokler School	8571 Flower	Paramount		C∈1	0	School	9.0000	9.00	0.00	22.32	22.32	0.00	4.00	2.00
85	85 C0266	94 Medians - Florence & Maidstone	11700 Florence Ave.	Santa Fe Springs	90670	C∈1	0	Landscape	9.0000	9.00	0.00	22.32	22.32	0.00	4.00	2.00
93	93 C1000	108 Medians - Orr & Day S/o Florence	Orr and Day Rd & Florence Ave	Santa Fe Springs	90670	C∈1	0	Landscape	9.0000	9.00	0.00	22.32	22.32	0.00	4.00	2.00
119	119 R0200	157 York Field	9110 Santa Fe Springs Road	Whittier	90660	Ri ₍ 1	0	Park	9.0000	9.00	0.00	22.32	22.32	0.00	4.00	2.00
133	133 R0320	172 West Whittier Elementary School	6411 Norwalk Boulevard	Whittier	90660	Ric1	0	School	9.0000	9.00	0.00	22.32	22.32	0.00	4.00	2.00
345	347 R1320	449 New Crow II	6201 Randolph Street	Commerce	90040	Ric1	0	Property Mgt	9.0000	9.00	0.00	22.32	22.32	0.00	4.00	2.00
685	688 R2069	610 Albertson's Inc	9100 Whittier Blvd	Pico Rivera	90660	Ri ₍ 1	0	Store	8.8000	8.80	0.00	21.82	21.82	0.00	4.00	2.00
720	723 R2104	645 Snak King Corp	9525 Brasher St	Pico Rivera	90660	Ri ₍ 1	0	Restaurant	8.3000	8.30	0.00	20.58	20.58	0.00	4.00	2.00
740	743 R2124	665 So Ranchito School	5241 Passons Blvd	Pico Rivera	90660	Ri ₍ 1	0	School	8.1000	8.10	0.00	20.09	20.09	0.00	4.00	2.00
88	88 C0439	99 Villa Santa Fe Apartments	11800 E. Florence Avenue	Santa Fe Springs	90670	C∈1	0	Landscape	8.0000	8.00	0.00	19.84	19.84	0.00	4.00	2.00
112	112 R0130	150 Median: 11017 East Whittier Blvd.	11017 E. Whittier Blvd	Whittier	90660	Ri ₁ 1	0	Landscape	8.0000	8.00	0.00	19.84	19.84	0.00	4.00	2.00
256	257 R1052	339 Field - Norwalk & Telegraph	Norwalk Blvd & Telegraph Rd	Santa Fe Springs	90670	Ric1	0	Landscape	8.0000	8.00	0.00	19.84	19.84	0.00	4.00	2.00
270	272 R1202	359 Huntington Park Civic Center Park	6550 Miles Avenue	Huntington Park	90255	Ric1	0	Park	8.0000	8.00	0.00	19.84	19.84	0.00	4.00	2.00
310	312 R1250	402 Obregon School	3530 Sandoval Avenue	Pico Rivera	00200	Ric1	0	School	8.0000	8.00	0.00	19.84	19.84	0.00	4.00	2.00
311	313 R1251	403 Montebello Gardens Elem. School	4700 Pine St.	Pico Rivera	90660	Ric1	0	School	8.0000	8.00	0.00	19.84	19.84	0.00	4.00	2.00
770	773 R1357	471 Yoshi Nursery	47001 me ot.	1 100 1 (17014	00000	Ric1	0	Nursery	8.0000	8.00	0.00	19.84	19.84	0.00	4.00	2.00
759	762 R1359	473 Lyon Christmas Tree Nursery	6215 Telegraph Rd	Commerce		Ric1	0	Nursery	8.0000	8.00	0.00	19.84	19.84	0.00	4.00	2.00
608	611 R1274	412 Meat Packers	5201 Industry Ave.	Pico Rivera	90660	Ri ₁ 1	0	NA	7.7000	7.70	0.00	19.10	19.10	0.00	4.00	2.00
657	660 R2041	582 Galstian Family Trust	8600 Whittier Blvd	Pico Rivera	90660	Ri ₁ 1	0	Property Mgt	7.6000	7.60	0.00	18.85	18.85	0.00	4.00	2.00
674	677 R2058	599 Dal Rae	9023 Washington Blvd	Pico Rivera	90660	Ri ₁ 1	0	Property Mgt	7.2000	7.20	0.00	17.86	17.86	0.00	4.00	2.00
813	816 C0102	51 Ramona School	14616 Dinard Ave	Norwalk	90650	C∈1	0	School	7.0000	7.00	0.00	17.36	17.36	0.00	4.00	2.00
58	58 C0113	62 Caltrans I-5 & Shoemaker	I-5 & Shoemaker Avenue	Norwalk	30030	C∈1	0	Caltrans	7.0000	7.00	0.00		17.36	0.00	4.00	2.00
61	61 C0201	68 Gerdes Park	Gridley Rd & Sibley St.	Norwalk	90650	C∈1	0	Park	7.0000	7.00	0.00		17.36	0.00	4.00	2.00
109	109 R0100	147 Median: 12451 East Whittier Blvd.	12451 E. Whittier Blvd	Whittier	90660	Ri ₁ 1	0	Landscape	7.0000	7.00	0.00		17.36	0.00	4.00	2.00
111	111 R0120	149 Median: 10520 Dorland Street	10520 Dorland Street	Whittier	90660	Ri ₁ 1	n	Landscape	7.0000	7.00	0.00		17.36	0.00	4.00	2.00
135	135 R0340	174 Guirado Park	5760 Pioneer Boulevard	Whittier	90660	Ric1	0	Park	7.0000	7.00	0.00		17.36	0.00	4.00	2.00
159	159 R0521	201 Caltrans I-605 & I-5	I-605 & I-5	Santa Fe Springs	90670	Ric1	0	Caltrans	7.0000	7.00	0.00	0.00	0.00	0.00	4.00	2.00
573	576 R1400	485 Hacienda Park	Hacienda Blvd & Encanada Dr	La Habra Heights	90631	Ric1	0	Park	7.0000	7.00	0.00	17.36	17.36	0.00	4.00	2.00
712	715 R2096	637 The Beaumont Co	8423 Washington Blvd	Pico Rivera	90660	Ric1	0	Property Mgt	7.0000	7.00	0.00		17.36	0.00	4.00	2.00
712	719 R2100	641 Lee Smith	7553 Serapis Ave	Pico Rivera	90660	Ric1	0	Property Mgt	7.0000	7.00	0.00	17.36	17.36	0.00	4.00	2.00
632	635 R2016	557 William Moguel	4904 Durfee Ave	Pico Rivera	90660	Ric1	0	. , ,	6.3000	6.30	0.00	15.62	15.62	0.00	4.00	2.00
655	658 R2016	580 Pico Rivera Mobil Park	8526 Whittier Blvd	Pico Rivera Pico Rivera	90660	Ric1	0	Property Mgt Park	6.1000	6.10	0.00	15.02	15.02	0.00	4.00	2.00
000 1	1 C0006	1 Crawford Park	7000 E. Dinwiddie St	Downey	90000	C€1	0	Park	6.0000	6.00	0.00	14.88	14.88	0.00	4.00	2.00
108	108 C1082	123 Lan-Vong Nursery	7901 Rosecrans Ave	Paramount	90241	C€1	0	Nursery	6.0000	6.00	0.00	14.88	14.88	0.00	4.00	2.00
110	110 R0110	148 Median: 10700 Dorland Street	10700 Dorland Street	Whittier	90660	Ri ₁ 1	0	Landscape	6.0000	6.00	0.00	14.88	14.88	0.00	4.00	2.00
110	110 10110	170 Median. 10700 Donally Stieet	10700 Donaila Stiest	vvintuei	30000	TXIV I	U	Lanuscape	0.0000	0.00	0.00	17.00	17.00	0.00	4.00	2.00

User	User								TTLAVG	IRRAVG	INDAVG	TTLPK	IRRPK	INDPK	IRRPK	INDPK
Pro.	Pro. ID NAME NA	AME2 USER_NAME	ADDRESS	CITY	ZIP	Pr IRF	RIND	IRRIG_TYPE	AFY	AFY	AFY	GPM	GPM	GPM	FCTR	FCTR
137	137 R0360	176 Longfellow School	6005 Magnolia Avenue	Whittier	90660	Ri∈1	0	School	6.0000	6.00	0.00	14.88	14.88	0.00	4.00	2.00
231	231 R0665	237 County of Los Angeles Women's Jail	1317 Rollins Drive	Los Angeles	90063	Ri∈1	0	Landscape	6.0000	6.00	0.00	14.88	14.88	0.00	4.00	2.00
206	206 R0800	272 Treder Park	6250 Pine Ave.	Bell	90201	Ri∈1	0	Park	6.0000	6.00	0.00	14.88	14.88	0.00	4.00	2.00
254	255 R1039	337 Field - Norwalk & Telegraph	Telegraph Rd & Norwalk Blvd	Santa Fe Springs	90670	Ri∈1	0	Landscape	6.0000	6.00	0.00	14.88	14.88	0.00	4.00	2.00
315	317 R1269	407 Rio Vista Estates	3921 Calico Ave.	Pico Rivera		Ri₁1	0	Landscape	6.0000	6.00	0.00	14.88	14.88	0.00	4.00	2.00
320	322 R1280	418 Rio Hondo Hospital	8337 Telegraph Rd.	Pico Rivera		Ri₁1	0	Hospital .	6.0000	6.00	0.00	14.88	14.88	0.00	4.00	2.00
337	339 R1306	438 Bell Gardens School	5620 Quinn St	Bell Gardens	90201	Ri₁1	0	School	6.0000	6.00	0.00	14.88	14.88	0.00	4.00	2.00
751	754 R1358	472 Daniel Plasencia Nursery		Commerce		Ri₁1	0	Nursery	6.0000	6.00	0.00	14.88	14.88	0.00	4.00	2.00
761	764 R1363	476 Mimosa Nursery	6271 Allston St	Commerce		Ri₁1	0	Nursery	6.0000	6.00	0.00	14.88	14.88	0.00	4.00	2.00
663	666 R2047	588 Rosemead Retirement	6525 Rosemead Blvd	Pico Rivera	90660	Ri₁1	0	Apartment	6.0000	6.00	0.00	14.88	14.88	0.00	4.00	2.00
680	683 R2064	605 Pete - 102 Nijjar	5430 Rosemead Blvd	Pico Rivera	90660	Ri₁1	0	Property Mgt	6.0000	6.00	0.00	14.88	14.88	0.00	4.00	2.00
695	698 R2079	620 Lancer Motel	4335 Rosemead Blvd	Pico Rivera	90660	Ri₁1	0	Motel	6.0000	6.00	0.00	14.88	14.88	0.00	4.00	2.00
719	722 R2103	644 Newkirk Management	7466 Rosemead Blvd	Pico Rivera	90660	Ri₁1	0	Property Mgt	6.0000	6.00	0.00	14.88	14.88	0.00	4.00	2.00
736	739 R2120	661 City Of Pico Rivera/City Hall	6615 Passons Blvd	Pico Rivera	90660	Ri₁1	0	NA	6.0000	6.00	0.00	14.88	14.88	0.00	4.00	2.00
617	620 R2001	542 Clearman's Steak 'n	9545 Whittier Blvd	Pico Rivera	90660	Ri₁1	0	Restaurant	5.4000	5.40	0.00	13.39	13.39	0.00	4.00	2.00
666	669 R2050	591 Olga Burget	9033 Burma Rd	Pico Rivera	90660	Ri₁1	0	Property Mgt	5.3000	5.30	0.00	13.14	13.14	0.00	4.00	2.00
650	653 R2034	575 Mc Donalds #7371	8715 Whittier Blvd	Pico Rivera	90660	Ri₁1	0	Restaurant	5.2000	5.20	0.00	12.90	12.90	0.00	4.00	2.00
613	616 R1281	419 Motel	8477 Telegraph Rd.	Pico Rivera	90660	Ri∈1	0	NA	5.1000	5.10	0.00	12.65	12.65	0.00	4.00	2.00
614	617 R1294	429 Motel	9118 Slauson Ave.	Pico Rivera	90660	Ri₁1	0	NA	5.1000	5.10	0.00	12.65	12.65	0.00	4.00	2.00
0	0 C0044	0 Palm Growers Nursery	Foster Road	Downey		C∈1	0	Nursery	5.0000	5.00	0.00	0.00	0.00	0.00	4.00	2.00
902	906 C2015	Belloso Farms - Paramount	7200 Cortland Ave	Paramount	90723	C∈1	0	Nursery	5.0000	5.00	0.00	0.00	0.00	0.00	4.00	2.00
113	113 R0140	151 Walnut Tree Med: 12215 Whittier Bl	12215 Whittier Blvd	Whittier	90660	Ri ₍₁	0	Landscape	5.0000	5.00	0.00	12.40	12.40	0.00	4.00	2.00
141	141 R0390	180 Lincoln School	12620 Broadway	Whittier	90660	Ri∈1	0	School	5.0000	5.00	0.00	12.40	12.40	0.00	4.00	2.00
162	162 R0525	204 Neighborhood Center (Santa Fe Spgs)	9255 Pioneer Boulevard	Santa Fe Springs	90670	Ri∈1	0	Landscape	5.0000	5.00	0.00	12.40	12.40	0.00	4.00	2.00
540	543 R0953	315 Valencia School	9241 Cosgrove St.	Pico Rivera	90660	Ri∈1	0	School	5.0000	5.00	0.00	12.40	12.40	0.00	4.00	2.00
246	246 R0974	328 Nelson School	8140 Vicki Drive	Whittier	90660	Ri∈1	0	School	5.0000	5.00	0.00	12.40	12.40	0.00	4.00	2.00
260	261 R1074	345 Grainger / PM 19973	10712 Bloomfield Avenue	Santa Fe Springs	90670	Ri∈1	0	Landscape	5.0000	5.00	0.00	12.40	12.40	0.00	4.00	2.00
276	278 R1208	365 Aeolian School	11600 Aeolian Street	Whittier	90606	Ri∈1	0	School	5.0000	5.00	0.00	12.40	12.40	0.00	4.00	2.00
312	314 R1252	404 St. Mariannes School	7922 Passons Blvd.	Pico Rivera		Ri∈1	0	School	5.0000	5.00	0.00	12.40	12.40	0.00	4.00	2.00
314	316 R1254	406 Armenian School	8110 Paramount Blvd.	Pico Rivera		Ri₁1	0	School	5.0000	5.00	0.00	12.40	12.40	0.00	4.00	2.00
679	682 R2063	604 Alex Chapple	5640 Rosemead Blvd	Pico Rivera	90660	Ri₁1	0	Property Mgt	5.0000	5.00	0.00	12.40	12.40	0.00	4.00	2.00
681	684 R2065	606 Lonnie Kaplan	5400 Rosemead Blvd	Pico Rivera	90660	Ri₁1	0	Property Mgt	5.0000	5.00	0.00	12.40	12.40	0.00	4.00	2.00
734	737 R2118	659 Los Angeles Co Library	9001 Mines Ave	Pico Rivera	90660	Ri∈1	0	Library	5.0000	5.00	0.00	12.40	12.40	0.00	4.00	2.00
739	742 R2123	664 Salazar High School	6519 Millux Ave	Pico Rivera	90660	Ri∈1	0	School	5.0000	5.00	0.00	12.40	12.40	0.00	4.00	2.00
622	625 R2006	547 Standard Brands Paint #	9300 Whittier Blvd	Pico Rivera	90660	Ri∈1	0	Store	4.9000	4.90	0.00	12.15	12.15	0.00	4.00	2.00
620	623 R2004	545 City Of Pico Rivera	9456 Whittier Blvd	Pico Rivera	90660	Ri₁1	0	NA	4.4000	4.40	0.00	10.91	10.91	0.00	4.00	2.00
626	629 R2010	551 Capri Apartments	4941 Passons Blvd	Pico Rivera	90660	Ri₁1	0	Apartment	4.4000	4.40	0.00	10.91	10.91	0.00	4.00	2.00
735	738 R2119	660 City Of Pico Rivera	9200 Mines Ave	Pico Rivera	90660	Ri₁1	0	NA	4.2000	4.20	0.00	10.42	10.42	0.00	4.00	2.00
47	47 C0101	50 Circle Park	Karmont Ave & Garfield Ave.	South Gate	90280	C∈1	0	Park	4.0000	4.00	0.00	9.92	9.92	0.00	4.00	2.00
48	48 C0103	52 Ramona Park	14700 Dinard Ave	Norwalk	90651	C∈1	0	Park	4.0000	4.00	0.00	9.92	9.92	0.00	4.00	2.00
95	95 C1002	110 Clarkman Walkway	Clarkman St & Roseton Ave.	Santa Fe Springs	90670	C∈1	0	Landscape	4.0000	4.00	0.00	9.92	9.92	0.00	4.00	2.00
96	96 C1003	111 Santa Fe Springs Police Station	11576 E. Telegraph Rd	Santa Fe Springs	90670	C€ 1	0	Landscape	4.0000	4.00	0.00	9.92	9.92	0.00	4.00	2.00
97	97 C1004	112 Pioneer Aquatic & Town Center	10200 Pioneer Blvd.	Santa Fe Springs	90670	C€ 1	0	Landscape	4.0000	4.00	0.00	9.92	9.92	0.00	4.00	2.00
142	142 R0400	181 Broadway Park	12820 Broadway	Whittier	90660	Ri₁1	0	Park	4.0000	4.00	0.00	9.92	9.92	0.00	4.00	2.00
233	233 R0950	313 Nueva Vista Elementary School	4412 Randolph St.	Bell	90201	Ri₁1	0	School	4.0000	4.00	0.00	9.92	9.92	0.00	4.00	2.00
704	707 R2088	629 El Rancho Vista	8925 Mines Ave	Pico Rivera	90660	Ri₁1	0	NA	4.0000	4.00	0.00	9.92	9.92	0.00	4.00	2.00
717	720 R2101	642 Investors Property Serv	7541 Serapis Ave	Pico Rivera	90660	Ri₁1	0	Property Mgt	3.9000	3.90	0.00	9.67	9.67	0.00	4.00	2.00
721	724 R2105	646 Snak King Corp.	9535 Brasher St	Pico Rivera	90660	Ri∈1	0	Restaurant	3.8000	3.80	0.00	9.42	9.42	0.00	4.00	2.00
618	621 R2002	543 99 Only Store	9535 Whittier Blvd	Pico Rivera	90660	Ri₁1	0	Store	3.7000	3.70	0.00	9.18	9.18	0.00	4.00	2.00
646	649 R2030	571 Fernando & Elsa Chagoll	4802 Deland Ave	Pico Rivera	90660	Ri₁1	0	Property Mgt	3.7000	3.70	0.00	9.18	9.18	0.00	4.00	2.00
723	726 R2107	648 Operon Distributors	4901 Gregg Rd	Pico Rivera	90660	Ri₁1	0	NA	3.6000	3.60	0.00	8.93	8.93	0.00	4.00	2.00
684	687 R2068	609 Home Depot #689	9200 Whittier Blvd	Pico Rivera	90660	Ri₁1	0	Store	3.5000	3.50	0.00	8.68	8.68	0.00	4.00	2.00
		•														

User	User								TTLAVG	IRRAVG	INDAVG	TTLPK	RRPK	INDPK	IRRPK	INDPK
Pro.	Pro. ID NAME N	AME2 USER_NAME	ADDRESS	CITY	ZIP	Pr IRF	RINE	IRRIG_TYPE	AFY	AFY	AFY	GPM	GPM	GPM	FCTR	FCTR
711	714 R2095	636 Arnulfo Nino	6726 Keltonview Dr	Pico Rivera	90660	Ri ₁ 1	0	Property Mgt	3.5000	3.50	0.00	8.68	8.68	0.00	4.00	2.00
741	744 R2125	666 City Of Pico Rivera	7246 Rosemead Blvd	Pico Rivera	90660	Ri ₁ 1	0	NA	3.5000	3.50	0.00	8.68	8.68	0.00	4.00	2.00
670	673 R2054	595 Travelodge	7222 Rosemead Blvd	Pico Rivera	90660	Ri ₍₁	0	Motel	3.4000	3.40	0.00	8.43	8.43	0.00	4.00	2.00
691	694 R2075	616 Jacmar Pacific Pizza	9290 Whittier Blvd	Pico Rivera	90660	Ri ₁ 1	0	Restaurant	3.4000	3.40	0.00	8.43	8.43	0.00	4.00	2.00
718	721 R2102	643 Maria E Silva	7541 Serapis Ave	Pico Rivera	90660	Ri ₁ 1	0	Property Mgt	3.4000	3.40	0.00	8.43	8.43	0.00	4.00	2.00
692	695 R2076	617 H Erwin	4732 Walnut Ave	Pico Rivera	90660	Ri ₁ 1	0	Property Mgt	3.2000	3.20	0.00	7.94	7.94	0.00	4.00	2.00
643	646 R2027	568 Jacmar Builders Inc	9302 Whittier Blvd	Pico Rivera	90660	Ri ₁ 1	0	NA	3.1000	3.10	0.00	7.69	7.69	0.00	4.00	2.00
12	12 C0022	12 Bellflower Civic Center	16600 Civic Center Drive	Bellflower	90706	C€1	0	Landscape	3.0000	3.00	0.00	7.44	7.44	0.00	4.00	2.00
865	869 C1100	142 Orr Park	Dune St & Jersey Ave	Norwalk	90625	C€1	0	Park .	3.0000	3.00	0.00	7.44	7.44	0.00	4.00	2.00
145	145 R0412	184 Active Sales	8743 Sorenson Avenue	Santa Fe Springs	90670	Ri ₁ 1	0	Landscape	3.0000	3.00	0.00	7.44	7.44	0.00	4.00	2.00
261	262 R1080	347 Sorenson II / PM 21685	8940 Sorenson	Santa Fe Springs	90670	Ri ₁ 1	0	Landscape .	3.0000	3.00	0.00	7.44	7.44	0.00	4.00	2.00
267	269 R1107	355 Southern California Edison	9901 Geary Avenue	Santa Fe Springs	90670	Ri ₁ 1	0	Landscape	3.0000	3.00	0.00	7.44	7.44	0.00	4.00	2.00
750		474 Damas Nursery	Hereford Dr & Saybrook Ave	Commerce		Ri ₁ 1	0	Nursery	3.0000	3.00	0.00	7.44	7.44	0.00	4.00	2.00
653		578 Irene Diaz	8535 Whittier Blvd	Pico Rivera	90660	Ri ₁ 1	0	Property Mgt	3.0000	3.00	0.00	7.44	7.44	0.00	4.00	2.00
700		625 Pei Gen Wu	8729 Olympic Blvd	Pico Rivera	90660	Ri ₁ 1	0	Property Mgt	3.0000	3.00	0.00	7.44	7.44	0.00	4.00	2.00
708		633 Regency Apts - 504	, .	Pico Rivera	90660	Ri ₁ 1	0	Apartment	3.0000	3.00	0.00	7.44	7.44	0.00	4.00	2.00
658		583 Viva #570		Pico Rivera	90660	Ri ₍₁	0	Store	2.9000	2.90	0.00	7.19	7.19	0.00	4.00	2.00
621	624 R2005	546 K D Patel	9431 Whittier Blvd	Pico Rivera	90660	Ri ₁ 1	0	Property Mgt	2.8000	2.80	0.00	6.94	6.94	0.00	4.00	2.00
656		581 R Talamantes		Pico Rivera	90660	Ri ₍ 1	0	Property Mgt	2.8000	2.80	0.00	6.94	6.94	0.00	4.00	2.00
715		640 Clovis Kitchen	8301 Washington Blvd	Pico Rivera	90660	Ri ₍ 1	0	Restaurant	2.8000	2.80	0.00	6.94	6.94	0.00	4.00	2.00
629		554 Dave Grotte	4853 (1/2) Passons Blvd	Pico Rivera	90660	Ri ₍ 1	0	Property Mgt	2.7000	2.70	0.00	6.70	6.70	0.00	4.00	2.00
639		564 Nijjar Realty - 101	5330 Lindsey Ave	Pico Rivera	90660	Ri ₍ 1	0	Property Mgt	2.7000	2.70	0.00	6.70	6.70	0.00	4.00	2.00
722		647 Grace Properties Ltd	4796 Gregg Rd	Pico Rivera	90660	Ri ₍ 1	0	Property Mgt	2.7000	2.70	0.00	6.70	6.70	0.00	4.00	2.00
619		544 James S Price	9515 Whittier Blvd	Pico Rivera	90660	Ri ₍ 1	0	Property Mgt	2.6000	2.60	0.00	6.45	6.45	0.00	4.00	2.00
642		567 Nijjar Realty - 101	5244 Lindsey Ave	Pico Rivera	90660	Ric1	0	Property Mgt	2.6000	2.60	0.00	6.45	6.45	0.00	4.00	2.00
627	630 R2011	552 Vasken Papazian	4921 Passons Blvd	Pico Rivera	90660	Ric1	0	Property Mgt	2.5000	2.50	0.00	6.20	6.20	0.00	4.00	2.00
641	644 R2025	566 Nijjar Realty - 101	5310 Lindsey Ave	Pico Rivera	90660	Ri ₁ 1	0	Property Mgt	2.5000	2.50	0.00	6.20	6.20	0.00	4.00	2.00
638		563 Havenwood Village #186	9025 Havenwood Dr	Pico Rivera	90660	Ri ₁ 1	0	Property Mgt	2.4000	2.40	0.00	5.95	5.95	0.00	4.00	2.00
671	674 R2055	596 Dunes Motel	7116 Rosemead Blvd	Pico Rivera	90660	Ri ₍ 1	0	Motel	2.4000	2.40	0.00	5.95	5.95	0.00	4.00	2.00
705		630 I R Equip Corp	5211 Paramount Blvd	Pico Rivera	90660	Ri ₁ 1	0	NA	2.4000	2.40	0.00	5.95	5.95	0.00	4.00	2.00
636		561 Havenwood Village #186		Pico Rivera	90660	Ri ₁ 1	0	Property Mgt	2.3000	2.40	0.00	5.70	5.70	0.00	4.00	2.00
637	640 R2021	562 Havenwood Village #186	•	Pico Rivera	90660	Ri ₁ 1	0	Property Mgt	2.3000	2.30	0.00	5.70	5.70	0.00	4.00	2.00
640		565 Nijjar Realty - 101	5322 Lindsey Ave	Pico Rivera	90660	Ric1	0	Property Mgt	2.3000	2.30	0.00	5.70	5.70	0.00	4.00	2.00
644		569 Tommy's Hamburgers	9301 Whittier Blvd	Pico Rivera	90660	Ric1	0	Restaurant	2.3000	2.30	0.00	5.70	5.70	0.00	4.00	2.00
654	657 R2038	579 Irene Diaz	8527 Whittier Blvd	Pico Rivera	90660	Ric1	0		2.3000	2.30	0.00	5.70	5.70	0.00	4.00	2.00
		650 Adela Valdez	4632 Walnut Ave	Pico Rivera	90660	Ric1	0	Property Mgt		2.30	0.00	5.70	5.70	0.00	4.00	2.00
725 625		550 Frank Ortiz	5017 Church St	Pico Rivera	90660	Ric1	0	Property Mgt	2.3000		0.00	5.46	5.46	0.00	4.00	2.00
			7314 Rosemead Blvd		90660		0	Property Mgt	2.2000	2.20		5.46 5.46	5.46		4.00	
668 673		593 Rosemead Apartments		Pico Rivera	90660	Ric1	0	Apartment	2.2000	2.20 2.20	0.00 0.00	5.46 5.46	5.46 5.46	0.00	4.00	2.00 2.00
		598 M.d. Shneidman 614 Taco Bell # 3670	9049 Washington Blvd	Pico Rivera Pico Rivera		Ric1	0	Property Mgt	2.2000			5.46 5.46	5.46 5.46	0.00		
689 616		541 Kater Crafts	9180 Whittier Blvd		90660	Ric1 Ric1	0	Restaurant Store	2.2000	2.20	0.00	5.46 5.21	5.46 5.21	0.00	4.00	2.00
			4860 Gregg Rd	Pico Rivera	90660		0		2.1000	2.10	0.00			0.00	4.00	2.00
628		553 Naheeh A Benjameen	4905 Passons Blvd	Pico Rivera	90660	Ric1	0	Property Mgt	2.1000	2.10	0.00	5.21	5.21	0.00	4.00	2.00
645		570 El Atacor	9145 Whittier Blvd	Pico Rivera	90660	Ric1	0	NA Dank	2.1000	2.10	0.00	5.21	5.21	0.00	4.00	2.00
647		572 Home Savings Of America	9125 Whittier Blvd	Pico Rivera	90660	Ri ₁ 1	0	Bank	2.1000	2.10	0.00	5.21	5.21	0.00	4.00	2.00
115	7 C0014	7 Steam Engine Park	14699 Gundry Ave.	Paramount	90723	C€1	0	Park	2.0000	2.00	0.00	4.96	4.96	0.00	4.00	2.00
115		153 Median: 12483 Whittier Blvd.	12483 Whittier Blvd.	Whittier	90660	Ric1	0	Landscape	2.0000	2.00	0.00	4.96	4.96	0.00	4.00	2.00
116		154 Median: 12601 Washington Blvd.	12601 Washington Blvd.	Whittier	90660	Ric1	U	Landscape	2.0000	2.00	0.00	4.96	4.96	0.00	4.00	2.00
117		155 Median: Santa Fe Sprgs & Whittier	Santa Fe Springs & Whittier	Whittier	90660	Ric1	U	Landscape	2.0000	2.00	0.00	4.96	4.96	0.00	4.00	2.00
126		165 CSFS-SW corner Telegraph/Norwalk	Norwalk & Telegraph	Santa Fe Springs	90670	Ric1	0	Landscape	2.0000	2.00	0.00	4.96	4.96	0.00	4.00	2.00
144		183 Trinity School	11716 East Floral Drive	Whittier	90601	Ric1	0	School	2.0000	2.00	0.00	4.96	4.96	0.00	4.00	2.00
238		217 Calabasas Distribution	9919 Springland Drive	Whittier	90660	Ric1	0	Nursery	2.0000	2.00	0.00	4.96	4.96	0.00	4.00	2.00
247	247 R0976	329 Los Nietos School Dist. Educat. Ctr	8324 S Westman Avenue	Whittier	90606	Ri ₁ 1	0	School	2.0000	2.00	0.00	4.96	4.96	0.00	4.00	2.00

User	User								TTLAVG	IRRAVG	INDAVG	TTLPK	IRRPK	INDPK	IRRPK	INDPK
Pro.	Pro. ID NAME N	AME2 USER_NAME	ADDRESS	CITY	ZIP	Pr IRF	RINE	IRRIG_TYPE	AFY	AFY	AFY	GPM	GPM	GPM	FCTR	FCTR
255	256 R1040	338 Redev Property	Norwalk Blvd & Los Nietos Rd	Santa Fe Springs	90670	Ri ₁ 1	0	Landscape	2.0000	2.00	0.00	4.96	4.96	0.00	4.00	2.00
258	259 R1065	342 Pedco Parts	9911 Norwalk Boulevard	Santa Fe Springs	90670	Ri ₁ 1	0	Landscape	2.0000	2.00	0.00	4.96	4.96	0.00	4.00	2.00
630	633 R2014	555 Elizabeth Portillo	4912 Tobias Ave	Pico Rivera	90660	Ri ₁ 1	0	Property Mgt	2.0000	2.00	0.00	4.96	4.96	0.00	4.00	2.00
661	664 R2045	586 Galstian Family Trust	8818 Whittier Blvd	Pico Rivera	90660	Ri ₁ 1	0	Property Mgt	2.0000	2.00	0.00	4.96	4.96	0.00	4.00	2.00
667	670 R2051	592 Casa Rivera	7320 Rosemead Blvd	Pico Rivera	90660	Ri ₁ 1	0	Apartment	2.0000	2.00	0.00	4.96	4.96	0.00	4.00	2.00
682	685 R2066	607 Mona Lisa Apts.	5132 San Gabriel Pl	Pico Rivera	90660	Ri ₍₁	0	Apartment	2.0000	2.00	0.00	4.96	4.96	0.00	4.00	2.00
693	696 R2077	618 H Erwin	4728 Walnut Ave	Pico Rivera	90660	Ri ₍ 1	0	Property Mgt	2.0000	2.00	0.00	4.96	4.96	0.00	4.00	2.00
703	706 R2087	628 C & N Investments	8915 Dunlap Crossing Rd	Pico Rivera	90660	Ri ₍ 1	0	Property Mgt	2.0000	2.00	0.00	4.96	4.96	0.00	4.00	2.00
727	730 R2111	652 Jan Lyn Apts/r. Masino	4542 Durfee Ave	Pico Rivera	90660	Ri ₍ 1	0	Apartment	2.0000	2.00	0.00	4.96	4.96	0.00	4.00	2.00
0	0 C0096	0 Foster @ Premier Ave	Foster and Premier	Downey	00000	C∈1	0	Caltrans	1.0000	1.00	0.00	0.00	0.00	0.00	4.00	2.00
83	83 C0262	92 Town Center Walkway	Joslin St. & Flallon Ave.	Santa Fe Springs	90670	C∈1	0	Landscape	1.0000	1.00	0.00	2.48	2.48	0.00	4.00	2.00
91	91 C0508	104 St. Pius Tenth Church	10827 S. Pioneer Road	Santa Fe Springs	90670	C∈1	n	Landscape	1.0000	1.00	0.00	2.48	2.48	0.00	4.00	2.00
871	875 C1101	143 Arturo Sanchez School	11960 E. 162nd St	Norwalk	90650	C∈1	0	School	1.0000	1.00	0.00	2.48	2.48	0.00	4.00	2.00
872	876 C1101	144 Hermosillo Park	12000 L. 10211d St 12000 162nd St	Norwalk	90650	C∈1	0	Park	1.0000	1.00	0.00	2.48	2.48	0.00	4.00	2.00
884	888 C2003	938 Cesar Chavez School	12110 E Walnut St	Norwalk	90650	C€1	0	School	1.0000	1.00	0.00	2.48	2.48	0.00	4.00	2.00
885	889 C2004	939 Gallatin Elementary School	9513 Brookshire Ave	Downey	90030	C€1	0	School	15.0000	1.00	0.00	2.48	2.48	0.00	4.00	2.00
886	890 C2005	940 Imperial Elementary School		•	90241		0	School		1.00		2.48	2.48	0.00	4.00	2.00
		·	8133 Imperial Hwy 9625 Van Ruiten St.	Downey		C€1	-		20.0000		0.00	2.48				
887	891 C2006	941 Lynn L. Pace Elementary School		Bellflower	90706	C∈1	0	School	1.0000	1.00	0.00		2.48	0.00	4.00	2.00
889	893 C2008	943 Rio Hondo Elementary School	7731 Muller St	Downey	90241	C∈1	0	School	20.0000	1.00	0.00	2.48	2.48	0.00	4.00	2.00
890	894 C2009	944 Unsworth Elementary School	9001 Lindsey Ave	Downey	90240	C∈1	0	School	30.0000	1.00	0.00	2.48	2.48	0.00	4.00	2.00
891	895 C2010	945 Williams Elementary School	7530 Arnett	Downey	90241	C€ 1	0	School	15.0000	1.00	0.00	2.48	2.48	0.00	4.00	2.00
893	897 C2012	947 Downey High School	11040 Brookshire Ave	Downey	90241	C€ 1	0	School	35.0000	1.00	0.00	2.48	2.48	0.00	4.00	2.00
894	898 C2013	948 Warren High School	8141 De Palma St.	Downey	90241	C€1	0	School	60.0000	1.00	0.00	2.48	2.48	0.00	4.00	2.00
895	899 C2014	949 Physically Handicapped Center	7601 E. Imperial Hwy	Downey	90242	C€ 1	0	School	9.0000	1.00	0.00	2.48	2.48	0.00	4.00	2.00
118	118 R0190	156 Walnut Tree Med: 12349 Whittier Bl	12349 Whittier Blvd	Whittier	90660	Ri ₁ 1	0	Landscape	1.0000	1.00	0.00	2.48	2.48	0.00	4.00	2.00
125	125 R0263	164 CSFS-NE corner Telegraph/Norwalk	Norwalk & Telegraph	Santa Fe Springs	90670	Ri ₁ 1	0	Landscape	1.0000	1.00	0.00	2.48	2.48	0.00	4.00	2.00
149	149 R0421	188 Whittier Hills Park	Orange Dr. & Greenleaf Ave.	Whittier	90660	Ri ₁ 1	0	Preserve	1.0000	1.00	0.00	2.48	2.48	0.00	4.00	2.00
152	152 R0429	191 Boone Fetter Associates	11841 East Telegraph Road	Santa Fe Springs	90670	Ri ₁ 1	0	Landscape	1.0000	1.00	0.00	2.48	2.48	0.00	4.00	2.00
155	155 R0500	196 Lugo Park	4250 Elizabeth St	Cudahy	90255	Ri ₁ 1	0	Park	1.0000	1.00	0.00	2.48	2.48	0.00	4.00	2.00
160	160 R0523	202 Pioneer Garden Apartments	9039 Pioneer Boulevard	Santa Fe Springs	90670	Ri ₁ 1	0	Apartment	1.0000	1.00	0.00	2.48	2.48	0.00	4.00	2.00
161	161 R0524	203 Placita Park Apartments	9353 Pioneer Boulevard	Santa Fe Springs	90670	Ri ₁ 1	0	Apartment	1.0000	1.00	0.00	2.48	2.48	0.00	4.00	2.00
164	164 R0600	206 (Clara School) Teresa High School	1500 East 14th Street	Los Angeles	90051	Ri ₁ 1	0	School	1.0000	1.00	0.00	2.48	2.48	0.00	4.00	2.00
257	258 R1061	341 Median - Bloomfield S/o Clark St.	Bloomfield & Clark Street	Santa Fe Springs	90670	Ri ₁ 1	0	Landscape	1.0000	1.00	0.00	2.48	2.48	0.00	4.00	2.00
816	819 R1456	540 Pioneer High School	10800 E. Benavon St	Whittier	90606	Ri ₁ 1	0	School	1.0000	1.00	0.00	2.48	2.48	0.00	4.00	2.00
634	637 R2018	559 M Corral	5316 Rosemead Blvd	Pico Rivera	90660	Ri ₁ 1	0	Property Mgt	1.0000	1.00	0.00	2.48	2.48	0.00	4.00	2.00
635	638 R2019	560 Frank Bullard	5260 Rosemead Blvd	Pico Rivera	90660	Ri ₁ 1	0	Property Mgt	1.0000	1.00	0.00	2.48	2.48	0.00	4.00	2.00
648	651 R2032	573 Sanwa Bank California #	9001 Whittier Blvd	Pico Rivera	90660	Ri ₁ 1	0	Bank	1.0000	1.00	0.00	2.48	2.48	0.00	4.00	2.00
660	663 R2044	585 Galstein Family Trust	8800 Whittier Blvd	Pico Rivera	90660	Ri ₁ 1	0	Property Mgt	1.0000	1.00	0.00	2.48	2.48	0.00	4.00	2.00
662	665 R2046	587 Coast Asset Management	6505 Rosemead Blvd	Pico Rivera	90660	Ri ₁ 1	0	Property Mgt	1.0000	1.00	0.00	2.48	2.48	0.00	4.00	2.00
672	675 R2056	597 L D Thomason	9316 Washington Blvd	Pico Rivera	90660	Ri ₁ 1	0	Property Mgt	1.0000	1.00	0.00	2.48	2.48	0.00	4.00	2.00
699	702 R2083	624 Richard Duran	4707 Rosemead Blvd	Pico Rivera	90660	Ri ₁ 1	0	Property Mgt	1.0000	1.00	0.00	2.48	2.48	0.00	4.00	2.00
710	713 R2094	635 Nijjar Realty - 101	5327 Rosemead Blvd	Pico Rivera	90660	Ri ₍₁	0	Property Mgt	1.0000	1.00	0.00	2.48	2.48	0.00	4.00	2.00
713	716 R2097	638 George Sehremelis	8407 Washington Blvd	Pico Rivera	90660	Ri ₍₁	0	Property Mgt	1.0000	1.00	0.00	2.48	2.48	0.00	4.00	2.00
737	740 R2121	662 La Co Mech Dept	6631 Passons Blvd	Pico Rivera	90660	Ri ₍ 1	0	NA	1.0000	1.00	0.00	2.48	2.48	0.00	4.00	2.00
774	777 R2203	670 Rosewood Park Elementary School	2353 S. Commerce Wy	Commerce	90040	Ri ₍ 1	0	School	1.0000	1.00	0.00	2.48	2.48	0.00	4.00	2.00
775	777 R2200 778 R2204	671 Bandini Elementary School	2318 Couts Ave	Commerce	90040	Ric1	0	School	1.0000	1.00	0.00	2.48	2.48	0.00	4.00	2.00
776	779 R2205	672 Colmar Elementary School	6139 Loveland St	Bell Gardens	90201	Ri ₍ 1	n	School	1.0000	1.00	0.00	2.48	2.48	0.00	4.00	2.00
777	780 R2206	673 Eastmont Elementary School	630 S. Leonard Ave.	Los Angeles	90022	Ri ₁ 1	0	School	1.0000	1.00	0.00	2.48	2.48	0.00	4.00	2.00
778	780 R2200 781 R2207	674 Fremont Elementary School	200 W Madison Ave	Montebello	90640	Ric1	0	School	1.0000	1.00	0.00	2.48	2.48	0.00	4.00	2.00
779	781 R2207 782 R2208	675 Garfield Elementary School	7425 Garfield Ave	Bell Gardens	90040	Ric1	0	School	1.0000	1.00	0.00	2.48	2.48	0.00	4.00	2.00
779 780	782 R2208 783 R2209	676 Greenwood Elementary School	900 S. Greenwood Ave.		90201	Ric1	0				0.00	2.48	2.48 2.48	0.00	4.00	2.00
	783 R2209 784 R2210			Montebello Montebello		Ric1	0	School	1.0000	1.00	0.00	2.48		0.00		2.00
781	104 RZZIU	677 La Merced Elementary School	724 N. Poplar Ave	Montebello	90640	LXII I	U	School	1.0000	1.00	0.00	2.40	2.48	0.00	4.00	2.00

User	User								TTLAVG	IRRAVG	NDAVG	TTLPK	RRPK	INDPK	IRRPK	INDPK
Pro.	Pro. ID NAME NA	AME2 USER_NAME	ADDRESS	CITY	ZIP	Pr IRR	RIND	IRRIG_TYPE	AFY	AFY	AFY	GPM	GPM	GPM	FCTR	FCTR
782	785 R2212	678 Montebello Park Elementary School	6300 Northside Dr	Los Angeles	90022	Ri ₍₁	0	School	1.0000	1.00	0.00	2.48	2.48	0.00	4.00	2.00
783	786 R2213	679 Suva Elementary School	6740 E. Suva St	Bell Gardens	90201	Ri ₍₁	0	School	1.0000	1.00	0.00	2.48	2.48	0.00	4.00	2.00
784	787 R2214	680 Washington Elementary School	1400 W. Madison Ave	Montebello	90640	Ri ₍₁	0	School	1.0000	1.00	0.00	2.48	2.48	0.00	4.00	2.00
785	788 R2215	681 Wilcox Elementary School	816 Donna Wy	Montebello	90640	Ri ₁ 1	0	School	1.0000	1.00	0.00	2.48	2.48	0.00	4.00	2.00
786	789 R2216	682 Winter Gardens Elementary School	1277 S. Clela Ave	Los Angeles	90022	Ri ₍₁	0	School	1.0000	1.00	0.00	2.48	2.48	0.00	4.00	2.00
787	790 R2217	683 Eastmont Intermediate School	400 N. Bradshawe St.	Montebello	90640	Ri ₍₁	0	School	1.0000	1.00	0.00	2.48	2.48	0.00	4.00	2.00
788	791 R2218	684 La Merced Intermediate School	215 E. Avenida De La Merced	Montebello	90640	Ri ₍₁	0	School	1.0000	1.00	0.00	2.48	2.48	0.00	4.00	2.00
790	793 R2222	686 Schurr High School	820 Wilcox Ave	Montebello	90640	Ri ₍₁	0	School	1.0000	1.00	0.00	2.48	2.48	0.00	4.00	2.00
791	794 R2223	687 Futures High School	2100 W. Cleveland Ave	Montebello	90640	Ri ₍₁	0	School	1.0000	1.00	0.00	2.48	2.48	0.00	4.00	2.00
792	795 R2224	688 Horizons High School	5840 Florence Ave	Bell Gardens	90201	Ri ₍₁	0	School	1.0000	1.00	0.00	2.48	2.48	0.00	4.00	2.00
793	796 R2225	689 Vail High School	1230 S. Vail Ave.	Montebello	90640	Ri ₁ 1	0	School	1.0000	1.00	0.00	2.48	2.48	0.00	4.00	2.00
794	797 R2226	690 Adult Education Office	149 N. 21st St	Montebello	90640	Ri ₁ 1	0	School	1.0000	1.00	0.00	2.48	2.48	0.00	4.00	2.00
795	798 R2227	691 Bell Gardens Adult School	6119 Agra St	Bell Gardens	90201	Ri ₁ 1	0	School	1.0000	1.00	0.00	2.48	2.48	0.00	4.00	2.00
796	799 R2228	692 Ford Park Adult School	7800 Scout Ave	Bell Gardens	90201	Ri ₍ 1	0	School	1.0000	1.00	0.00	2.48	2.48	0.00	4.00	2.00
817	820 R2232	693 Andrew's, Wallen Elementary School	1010 S. Caraway Dr	Whittier	90601	Ri ₍ 1	0	School	1.0000	1.00	0.00	2.48	2.48	0.00	4.00	2.00
818	821 R2233	694 Hoover, Lou Henry Elementary School	6302 S. Alta Ave	Whittier	90601	Ri ₁ 1	0	School	1.0000	1.00	0.00	2.48	2.48	0.00	4.00	2.00
819	822 R2234	695 Jackson, Lydia Elementary School	8015 S. Painter Ave.	Whittier	90602	Ri ₍ 1	0	School	1.0000	1.00	0.00	2.48	2.48	0.00	4.00	2.00
820	823 R2235	696 Lincoln, Abraham Elementary School	12620 E. Broadway	Whittier	90601	Ri ₍ 1	0	School	1.0000	1.00	0.00	2.48	2.48	0.00	4.00	2.00
821	824 R2236	697 Mill Elementary School	4030 S. Workman Mill Rd	Whittier	90601	Ri ₍ 1	0	School	1.0000	1.00	0.00	2.48	2.48	0.00	4.00	2.00
822	825 R2237	698 Phelan Elementary School	7150 S. Cully Ave	Whittier	90606	Ri ₍ 1	0	School	1.0000	1.00	0.00	2.48	2.48	0.00	4.00	2.00
823	826 R2239	699 Carmela Children's Center	13000 Lakeland Rd	Whittier	90605	Ri(1	0	School	1.0000	1.00	0.00	2.48	2.48	0.00	4.00	2.00
824	827 R2240	700 Lake Marie Elementary School	10001 Carmenita Rd	Whittier	90605	Ri(1	0	School	1.0000	1.00	0.00	2.48	2.48	0.00	4.00	2.00
825	828 R2241	700 Lake Marie Elementary School	13463 E. Meyer Rd	Whittier	90605	Ri(1	0	School	1.0000	1.00	0.00	2.48	2.48	0.00	4.00	2.00
	829 R2242	•	12001 Bonavista Lane			Ri(1	0					2.48				
826		702 Los Altos Elementary School		Whittier	90605		•	School	1.0000	1.00	0.00		2.48	0.00	4.00	2.00
827	830 R2243	703 McKibben, Howard Elementary School	10550 Mills Ave	Whittier	90604	Ric1	0	School	1.0000	1.00	0.00	2.48	2.48	0.00	4.00	2.00
828	831 R2244	704 Monte Vista Elementary School	12000 Loma Dr	Whittier	90604	Ri ₁	0	School	1.0000	1.00	0.00	2.48	2.48	0.00	4.00	2.00
829	832 R2245	705 Telechron Elementary School	11200 Telechron Ave	Whittier	90604	Ri ₁	0	School	1.0000	1.00	0.00	2.48	2.48	0.00	4.00	2.00
830	833 R2246	706 South Whittier Intermediate School	13243 E. Los Nietos Rd	Whittier	90605	Ri ₁	0	School	1.0000	1.00	0.00	2.48	2.48	0.00	4.00	2.00
35	35 C0069	37 Paramount Petroleum	14700 Downey Avenue	Paramount	90242	C∈0	1	NA	300.0000	0.00	300.00	372.00	0.00	372.00	4.00	2.00
0	0 C0095	0 Treasure Island Park	400541 1 1 1 1 1 1 1 1 1 1 1 1 1 1 1 1 1 1	Downey	00070	CE 1	0	Park	0.0000	0.00	0.00	0.00	0.00	0.00	0.00	0.00
86	86 C0401	95 Powerine Refinery	12354 Lakeland Rd	Santa Fe Springs	90670	C∈0	1	NA	500.0000	0.00	500.00	620.00	0.00	620.00	4.00	2.00
87	87 C0410	97 Maruichi American Corp.	11529 S. Greenstone Avenue	Santa Fe Springs	90670	C∈0	1	NA	3.0000	0.00	3.00	3.72	0.00	3.72	4.00	2.00
881	885 C0455	100 Transit Mixed Concrete Co.	Florence Ave & Norwalk Blvd	Santa Fe Springs	90670	C∈0	1	NA	18.0000	0.00	18.00	22.32	0.00	22.32	4.00	2.00
89	89 C0486	102 RHS Carpets	15180 Spring Avenue	Santa Fe Springs	90670	C∈0	1	NA	0.0000	0.00	0.00	0.00	0.00	0.00	4.00	2.00
90	90 C0494	103 Tuftex Industries	15305 Valley View Avenue	Santa Fe Springs	90670	C∈0	1	NA	720.0000	0.00	720.00	892.80	0.00	892.80	4.00	2.00
92	92 C0532	107 Conway Western Express	12903 Lakeland Road	Santa Fe Springs	90670	C∈0	1	NA	16.0000	0.00	16.00	19.84	0.00	19.84	4.00	2.00
0	0 C0640	Barksdale Controls		Vernon		СВ			10.0000	0.00	10.00	0.00	0.00	0.00	0.00	0.00
0	0 C0644	0 Primo Corp		Vernon		СВ			6.0000	0.00	6.00	0.00	0.00	0.00	0.00	0.00
0	0 C0647	0 Dales Transport		Vernon		СВ			6.0000	0.00	6.00	0.00	0.00	0.00	0.00	0.00
98	98 C1005	113 Pacific Alloy Casting, Inc.	5900 E. Firestone Blvd	Downey	90241	C∈0	1	NA	10.0000	0.00	10.00	12.40	0.00	12.40	4.00	2.00
102	102 C1009	117 Robertson's Ready Mix	12311 Greenstone Avenue	Santa Fe Springs	90670	C∈0	1	NA	20.0000	0.00	20.00	24.80	0.00	24.80	4.00	2.00
847	851 C1083	125 Formosa Dyeing	15125 Marquardt Ave	Santa Fe Springs	90670	C€0	1	NA	60.0000	0.00	60.00	74.40	0.00	74.40	4.00	2.00
848	852 C1084	126 S.S. Dyeing	11217 Shoemaker Ave	Santa Fe Springs	90670	C∈0	1	NA	23.0000	0.00	23.00	28.52	0.00	28.52	4.00	2.00
838	842 C2001	146 Stone Container Corporation	13833 E Freeway Drive	Santa Fe Springs	90670	C€0	1	NA	25.0000	0.00	25.00	50.84	19.84	31.00	4.00	2.00
876	880 C2002	937 MSH - Cogeneration Facility	11400 Norwalk Blvd	Norwalk	90650	C€0	1	NA	200.0000	0.00	200.00	248.00	0.00	248.00	4.00	2.00
839	843 C2021	124 Paramount Ready-Mix	7277 E. Rosecrans Ave	Paramount	90723	C∈0	1	NA	15.0000	0.00	15.00	18.60	0.00	18.60	4.00	2.00
120	120 R0210	158 Med: Santa Fe Sprgs Rd N/O Cullen	Santa Fe Sprgs Rd & Cullen	Whittier	90660	Ri₁1	0	Landscape	0.0000	0.00	0.00	0.00	0.00	0.00	4.00	2.00
121	121 R0230	160 Med: Santa Fe Springs Rd N/O Adler	Santa Fe Sprgs Rd & Adler	Whittier	90660	Ri ₍₁	0	Landscape	0.0000	0.00	0.00	0.00	0.00	0.00	4.00	2.00
122	122 R0240	161 Med: Santa Fe Springs Rd N/O Nobal	Santa Fe Sprgs Rd & Nogal	Whittier	90660	Ri ₍₁	0	Landscape	0.0000	0.00	0.00	0.00	0.00	0.00	4.00	2.00
123	123 R0250	162 Med: Santa Fe Springs Rd S/O Foxley	Santa Fe Sprgs Rd & Foxley	Whittier	90660	Ri ₁ 1	0	Landscape	0.0000	0.00	0.00	0.00	0.00	0.00	4.00	2.00
124	124 R0260	163 Med: Santa Fe Sprgs Rd N/O Shreve	Santa Fe Sprgs Rd. & Shreve	Whittier	90660	Ri ₁ 1	0	Landscape	0.0000	0.00	0.00	0.00	0.00	0.00	4.00	2.00
128	128 R0270	167 13000 Mulberry Landscape	13105 Mulberry	Whittier	90660	Ri ₁ 1	0	Landscape	0.0000	0.00	0.00	0.00	0.00	0.00	4.00	2.00

User	User								TTLAVG	IRRAVG	INDAVG	TTLPK I	RRPK	INDPK	IRRPK	INDPK
Pro.	Pro. ID NAME NA	AME2 USER_NAME	ADDRESS	CITY	ZIP	Pr IRR	RIND	IRRIG_TYPE	AFY	AFY	AFY	GPM	GPM	GPM	FCTR	FCTR
129	129 R0280	168 12000 Mulberry Landscape	12910/12735 Mulberry	Whittier	90660	Ri ₍₁	0	Landscape	0.0000	0.00	0.00	0.00	0.00	0.00	4.00	2.00
131	131 R0301	170 U.S. Gypsum	4500 Ardine Street	South Gate	90280	Ri₁0	1	NA	134.0000	0.00	134.00	166.16	0.00	166.16	4.00	2.00
140	140 R0384	179 U.S. Gypsum	9306 Sorenson Road	Santa Fe Springs	90670	Ri₁0	1	NA	135.0000	0.00	135.00	167.40	0.00	167.40	4.00	2.00
143	143 R0401	182 Philadelphia Quartz	8401 Quartz Avenue	South Gate	90280	Ri ₍ 0	1	NA	62.0000	0.00	62.00	76.88	0.00	76.88	4.00	2.00
148	148 R0420	187 T-Chem	9028 Dice Road	Santa Fe Springs	90670	Ri ₍ 0	1	NA	1.0000	0.00	1.00	1.24	0.00	1.24	4.00	2.00
150	150 R0425	189 Wt. Billiard Inc.	10261 Matern Place	Santa Fe Springs	90670	Ri ₍ 0	1	Landscape	2.0000	0.00	2.00	7.48	5.00	2.48	4.00	2.00
151	151 R0427	190 Cascade Pump Company	10107 Norwalk Boulevard	Santa Fe Springs	90670-0767	Ri ₍ 0	1	NA .	0.0000	0.00	0.00	0.00	0.00	0.00	4.00	2.00
153	153 R0430	192 McMaster Car Supply Company	9630 Norwalk Boulevard	Santa Fe Springs	90670	Ri ₍ 0	1	Landscape	49.0000	0.00	49.00	182.28	121.52	60.76	4.00	2.00
240	240 R0447	193 Crockett Container Corporation	9211 Norwalk Boulevard	Santa Fe Springs	90670	Ri ₍ 0	1	NA .	40.0000	0.00	40.00	49.60	0.00	49.60	4.00	2.00
154	154 R0471	195 Trojan Battery Company	12380 Clark Street	Santa Fe Springs	90670	Ri ₍ 0	1	NA	7.0000	0.00	7.00	8.68	0.00	8.68	4.00	2.00
156	156 R0501	197 Barnett Tool & Engineering	9920 Freeman Avenue	Santa Fe Springs	90670	Ri ₀	1	NA	3.0000	0.00	3.00	3.72	0.00	3.72	4.00	2.00
157	157 R0502	198 Med: Santa Fe Sprgs Rd S/O Cullen	Santa Fe Sprgs Rd & Cullen	Whittier	90660	Ri ₍₁	0	Landscape	0.0000	0.00	0.00	0.00	0.00	0.00	4.00	2.00
749	752 R0503	199 Clara Street Park	4800 Clara St	Cudahy	90255	Ri ₍ 1	0	Park	0.0000	0.00	0.00	0.00	0.00	0.00	4.00	2.00
158	158 R0506	200 Mission Clay Products	10009 South Painter Avenue	Santa Fe Springs	90670	Ri ₀	1	NA	2.0000	0.00	2.00	2.48	0.00	2.48	4.00	2.00
551	554 R0602	208 Bicknell Park	850 Via San Clemente	Montebello	90640	Ri ₍ 1	0	Park	0.0000	0.00	0.00	0.00	0.00	0.00	4.00	2.00
165	165 R0618	209 Amvac Chemical	4100 East Washington Blvd.	Commerce	90023	Ri ₍ 0	1	NA	0.0000	0.00	0.00	0.00	0.00	0.00	4.00	2.00
166	166 R0619	210 Garfield High School	5101 East 6th Street	Los Angeles	90022	Ri ₍ 1	0	School	0.0000	0.00	0.00	0.00	0.00	0.00	4.00	2.00
553	556 R0620	211 Cal. State University L.A.	5151 State University Dr	Los Angeles	90032	Ri ₍ 1	0	Landscape	0.0000	0.00	0.00	0.00	0.00	0.00	4.00	2.00
167	167 R0621	212 Monterey Park Golf Course	3600 Ramona Blvd.	Monterey Park	91754	Ri ₍ 1	0	Golf Course	0.0000	0.00	0.00	0.00	0.00	0.00	4.00	2.00
168	168 R0622	213 Allied Feather & Down	2661 E. 46th St.	Vernon	90058	Ri ₍ 0	1	NA	11.0000	0.00	11.00	13.64	0.00	13.64	4.00	2.00
169	169 R0625	214 Aratex Services, Inc.	4422 Dunham Street	Commerce	90022	Ri ₁ 0	1	NA	140.0000	0.00	140.00	173.60	0.00	173.60	4.00	2.00
170	170 R0627	215 Certified Grocers of California	2601 South Eastern Avenue	Bell Gardens	90040	Ri ₁ 0	1	NA	0.0000	0.00	0.00	0.00	0.00	0.00	4.00	2.00
0	0 R0628	0 Metal Surfaces	2001 Coult Edotom / Worldo	Bell Gardens	00010	CE 0	1	14/ (85.0000	0.00	85.00	0.00	0.00	0.00	0.00	0.00
171	171 R0629	216 Container Corporation of America	2001 East 57th Street	Vernon	90058	Ri ₁ 0	1	NA	300.0000	0.00	300.00	372.00	0.00	372.00	4.00	2.00
172	172 R0637	219 Reprocell	5600 S. Alameda St	Vernon	90058	Ri ₍ 0	1	NA	68.0000	0.00	68.00	84.32	0.00	84.32	4.00	2.00
173	172 R0667	222 Packaging Company of America	4240 Bandini Boulevard	Vernon	90058	Ri ₍ 0	1	NA	20.0000	0.00	20.00	24.80	0.00	24.80	4.00	2.00
174	174 R0642	223 Precision Spec Metal	3301 Medford Street	Los Angeles	90063	Ri ₍ 0	1	NA	11.0000	0.00	11.00	13.64	0.00	13.64	4.00	2.00
175	175 R0643	224 Punch Press Products	1911 E. 51st St.	Vernon	90058	Ri ₀ 0	1	NA	1.0000	0.00	1.00	1.24	0.00	1.24	4.00	2.00
176	176 R0645	225 Welch's Uniform Rental	5950 Alcoa Avenue	Vernon	90058	Ri ₀ 0	1	NA	77.0000	0.00	77.00	95.48	0.00	95.48	4.00	2.00
177	177 R0646	226 West Coast Rendering	4105 Bandini Boulevard	Vernon	90023	Ri ₀ 0	1	NA	33.0000	0.00	33.00	40.92	0.00	40.92	4.00	2.00
178	177 R0040 178 R0648	228 Livingston Graham Co.	2822 South Soto Street	Vernon	90023	Ri ₀ 0	1	NA	10.0000	0.00	10.00	12.40	0.00	12.40	4.00	2.00
556	559 R0691	246 Caltrans I-710 & I-5	I-710 & I 5	Commerce	90023	Ri ₁ 1	0	Caltrans	0.0000	0.00	0.00	0.00	0.00	0.00	4.00	2.00
190	190 R0704	248 All American Manufacturing Company	2201 E. 51st St.	Vernon	90058	Ri ₍ 0	1	NA	4.0000	0.00	4.00	4.96	0.00	4.96	4.00	2.00
190	191 R0705	249 Aluminum Company of America	5151 Alcoa Avenue	Vernon	90058	Ri ₀ 0	1	NA	447.0000	0.00	447.00	554.28	0.00	554.28	4.00	2.00
212	212 R0706	250 Angelus Sanitary Can Co.	4900 Pacific Blvd.	Vernon	90058-2297		1	NA	10.0000	0.00	10.00	12.40	0.00	12.40	4.00	2.00
212	212 R0700 213 R0711	251 Baker Commodities	4020 Bandini Blvd.	Vernon	90036-2297	Ri ₀ 0	1	NA	124.0000	0.00	124.00	153.76	0.00	153.76	4.00	2.00
192	192 R0724	255 California Webbing	4560 Pacific Blvd	Vernon	90058-0165		1	NA	10.0000	0.00	10.00	12.40	0.00	12.40	4.00	2.00
192	192 R0724 195 R0737	256 Chem-Tech System Inc.	3650 E. 26th St.		90038-0103	Ri ₀	1	NA NA	11.0000	0.00	11.00	13.64	0.00	13.64	4.00	2.00
195	196 R0752	257 Dower Associates	5401 Downey Rd.	Vernon Vernon	90023	Ri ₀ 0	1	NA	2.0000	0.00	2.00	2.48	0.00	2.48	4.00	2.00
190	197 R0754	258 Colortex Dye-finish	4500 East Dunham Street		90038	Ri ₀ 0	1	NA	333.0000	0.00	333.00	412.92	0.00	412.92	4.00	2.00
197	197 R0754 198 R0757	260 Eastman Kodak Company	12100 East Dufffall Street	Commerce Whittier	90023	Ri ₀	1	NA NA	0.0000	0.00	0.00	0.00	0.00	0.00	4.00	2.00
200	200 R0768	262 Filtrol Corporation	3200 East Washington		90058	Ri ₀ 0	1	NA	40.0000	0.00	40.00	49.60	0.00	49.60	4.00	2.00
	200 R0708 204 R0781	•	4116 Whiteside Street	Vernon		Ri ₀	1	NA NA			163.00	202.12				
204		267 George Industries	2717 South Indiana Street	Los Angeles	90063 90023	Ri ₀	1	NA NA	163.0000	0.00			0.00	202.12	4.00	2.00
205	205 R0782	268 GNB Batteries, Inc.		Vernon			1		90.0000	0.00	90.00	111.60	0.00	111.60	4.00	2.00
207	207 R0804	276 LA Dye Works (Pico Rivera)	6849 Washington Blvd.	Pico Rivera	90660	Ri ₁ 0	1	NA	100.0000	0.00	100.00	124.00	0.00	124.00	4.00	2.00
208	208 R0806	277 LA Washrack	4417 Downey Road	Vernon	90058	Ri ₁ 0	1	NA	5.0000	0.00	5.00	6.20	0.00	6.20	4.00	2.00
209	209 R0814	279 Lever Brothers	6500 Sheila Street	Commerce	90040	Ri ₁ 0	1	NA	0.0000	0.00	0.00	0.00	0.00	0.00	4.00	2.00
811	814 R0819	281 Manufacturing Clearance	4601 S. Soto St.	Vernon	90058	Ri ₁ 0	1	NA	5.0000	0.00	5.00	6.20	0.00	6.20	4.00	2.00
215	215 R0840	289 Norris Company	2909 East 54th Street	Vernon	90058	Ri ₁ 0	1	NA	18.0000	0.00	18.00	22.32	0.00	22.32	4.00	2.00
216	216 R0841	290 Norris Company-Building 5	4400 South Boyle Ave.	Vernon	90058	Ri ₁ 0	T	NA	194.0000	0.00	194.00	240.56	0.00	240.56	4.00	2.00
217	217 R0844	291 OEM Corp.	4053 Union Pacific Ave.	Los Angeles	90023	Ri ₁ 0	1	NA	75.0000	0.00	75.00	93.00	0.00	93.00	4.00	2.00
218	218 R0848	292 Owens Brockway	2901 East Fruitland Avenue	Vernon	90058	Ri₁0	ı	NA	0.0000	0.00	0.00	0.00	0.00	0.00	4.00	2.00

User	User							TTLAVG	IRRAVG	INDAVG	TTLPK I	RRPK	INDPK	IRRPK	NDPK
Pro.		NAME2 USER_NAME	ADDRESS	CITY	ZIP	Pr IRR IN	ND IRRIG_TYPE	AFY	AFY	AFY	GPM	GPM			FCTR
219	219 R0850	293 Pacific Anchor Chemical	3305 East 26th Street	Los Angeles	90023	Ri ₀ 1	NA _	5.0000	0.00	5.00	6.20	0.00	6.20	4.00	2.00
221	221 R0853	294 Pacific Fabric Printers	5164 Alcoa Avenue	Vernon	90058	Ri ₀ 1	NA	104.0000	0.00	104.00	128.96	0.00	128.96	4.00	2.00
222	222 R0912	300 Southland Box Co.	4955 Maywood Ave.	Vernon	90058	Ri ₀ 1	NA	5.0000	0.00	5.00	6.20	0.00	6.20	4.00	2.00
223	223 R0914	301 Specific Plating Co.	1350 S. Eastern Ave.	Commerce	90022	Ri ₀ 1	NA	28.0000	0.00	28.00	34.72	0.00	34.72	4.00	2.00
224	224 R0916	302 Sunlaw Coldgen Plant Cogen. Partn.	4151 Fruitland Avenue	Vernon	90058	Ri ₀ 1	NA	250.0000	0.00	250.00	310.00	0.00	310.00	4.00	2.00
225	225 R0917	303 Sunlaw Grogen Plant Cogen. Partn.	3470 East Vernon Avenue	Vernon	90058	Ri ₀ 1	NA	250.0000	0.00	250.00	310.00	0.00	310.00	4.00	2.00
226	226 R0918	304 Tissurama	3001 Sierra Pine Avenue	Vernon	90023	Ri ₀ 1	NA	605.0000	0.00	605.00	750.20	0.00	750.20	4.00	2.00
227	227 R0927	305 US Boys	2121 East 37th Street	Vernon	90058	Ri ₀ 1	NA	29.0000	0.00	29.00	35.96	0.00	35.96	4.00	2.00
228	228 R0929	306 Light & Power Dept., City of Vernon	2715 E. 50th St.	Vernon	90058	Ri ₀ 1	NA	10.0000	0.00	10.00	12.40	0.00	12.40	4.00	2.00
538	541 R0930	307 Vernon Truck Wash	3308 Bandini Boulevard	Vernon	90058	Ri ₍ 0 1	NA	33.0000	0.00	33.00	40.92	0.00	40.92	4.00	2.00
539	542 R0941	308 Winkler Flexible Products	5400 E. Olympic Blvd.	Commerce	90022	Ri ₍ 0 1	NA	35.0000	0.00	35.00	43.40	0.00	43.40	4.00	2.00
248	248 R0978	330 Pabco Paper Products	4444 Pacific Boulevard	Vernon	90058	Ri ₍ 0 1	NA	200.0000	0.00	200.00	248.00	0.00	248.00	4.00	2.00
249	249 R0980	331 Lucky Container Corp.	6160 Malburg Wy.	Vernon	90058	Ri ₍ 0 1	NA	6.0000	0.00	6.00	7.44	0.00	7.44	4.00	2.00
250	251 R1001	333 LA Dye Works, Inc (Rainbow Div)	1800 East 50th Street	Los Angeles	90058	Ri ₍ 0 1	NA	500.0000	0.00	500.00	620.00	0.00	620.00	4.00	2.00
251	252 R1002	334 LA Dye Works, Inc (Finish Div)	2300 East 52nd Street	Vernon	90058	Ri ₍ 0 1	NA	500.0000	0.00	500.00	620.00	0.00	620.00	4.00	2.00
252	253 R1003	335 Liquid Carbon Specialty Gas Corp.	5700 S. Alameda St.	Vernon	90058	Ri₁0 1	NA	3.0000	0.00	3.00	3.72	0.00	3.72	4.00	2.00
259	260 R1073	344 Sabine Production Company Dalco?	10025 Bloomfield Avenue	Santa Fe Springs	90670	Ri₁0 1	NA	20.0000	0.00	20.00	24.80	0.00	24.80	4.00	2.00
917	263 R1081	348 Liquid Air	8832 Dice Road	Santa Fe Springs	90670	Ri₁0 1	NA	30.0000	0.00	30.00	37.20	0.00	37.20	4.00	2.00
262	264 R1084	349 Diversey Corporation	8921 Dice Road	Santa Fe Springs	90670	Ri₁0 1	NA	0.0000	0.00	0.00	0.00	0.00	0.00	4.00	2.00
812	815 R1086	350 Pressure Vessel Service, Inc.	12522 Los Nietos Rd.	Santa Fe Springs	90670	Ri₁0 1	NA	0.0000	0.00	0.00	0.00	0.00	0.00	4.00	2.00
263	265 R1095	351 Penetrate Metal Processing Service	3517 E. Olympic Blvd.	Los Angeles	90023	Ri₁0 1	NA	34.0000	0.00	34.00	42.16	0.00	42.16	4.00	2.00
264	266 R1099	352 Keshbaff Knitting, Inc.	3014 E. 11th St.	Los Angeles	90023	Ri₁0 1	NA	322.0000	0.00	322.00	399.28	0.00	399.28	4.00	2.00
265	267 R1101	353 HWL Enter., Inc. dba Gene's Plating	3498 E. 14th St.	Los Angeles	90023	Ri ₍ 0 1	NA	8.0000	0.00	8.00	9.92	0.00	9.92	4.00	2.00
266	268 R1102	354 Grover Products Co.	3432 E. Olympic Blvd.	Los Angeles	90023	Ri ₍ 0 1	NA	8.0000	0.00	8.00	9.92	0.00	9.92	4.00	2.00
268	270 R1120	356 California Electro Plating	3510 E. Pico Blvd.	Los Angeles	90023	Ri ₍ 0 1	NA	34.0000	0.00	34.00	42.16	0.00	42.16	4.00	2.00
275	277 R1207	364 Roy Allen Slurry Seal	12643 Emmens Way	Santa Fe Springs	90670	Ri ₍ 0 1	NA	4.0000	0.00	4.00	4.96	0.00	4.96	4.00	2.00
277	279 R1212	367 LA Dye Works	2065 S. Santa Fe Avenue	Los Angeles	90021	Ri ₍ 0 1	NA	1000.0000	0.00	1000.00	1240.00	0.00	1240.00	4.00	2.00
279	281 R1215	369 Teddy's Cho	1753 E. 21st St.	Los Angeles	90058	Ri ₁ 0 1	NA	230.0000	0.00	230.00	285.20	0.00	285.20	4.00	2.00
280	282 R1216	370 Lyle D. Foreman Cont. Uniform Rent	1449 E. Adams Blvd.	Los Angeles	90011	Ri ₁ 0 1	NA	152.0000	0.00	152.00	188.48	0.00	188.48	4.00	2.00
281	283 R1217	371 American Laundry Co.	1701 Hooper Ave.	Los Angeles	90021	Ri ₁ 0 1	NA	140.0000	0.00	140.00	173.60	0.00	173.60	4.00	2.00
282	284 R1218	372 Sung Jin Oh	2416 E. 16th St.	Los Angeles	90021	Ri ₁ 0 1	NA	125.0000	0.00	125.00	155.00	0.00	155.00	4.00	2.00
283	285 R1219	373 Dye-Tex Industries Inc.	1711 Griffith Ave	Los Angeles	90021	Ri ₁ 0 1	NA	107.0000	0.00	107.00	132.68	0.00	132.68	4.00	2.00
284	286 R1220	374 Dong Hwi Kim DBA L A Wash	1102 E. 18th St.	Los Angeles	90021	Ri ₀ 1	NA	101.0000	0.00	101.00	125.24	0.00	125.24	4.00	2.00
285		375 Kook Hyun Ro USA Ind. Laundry	1440 Walnut St.	Los Angeles	90011	Ri ₁ 0 1	NA	94.0000	0.00		116.56	0.00	116.56	4.00	2.00
286	288 R1222	376 Dumont Industries	3436 E Olympic Blvd.	Los Angeles	90023	Ri ₁ 0 1	NA	65.0000	0.00	65.00	80.60	0.00	80.60	4.00	2.00
287	289 R1223	377 Washington Garment Dyeing & Finish.	1341 E. Washington Blvd.	Los Angeles	90021	Ri ₁ 0 1	NA	63.0000	0.00	63.00	78.12	0.00	78.12	4.00	2.00
288	290 R1224	378 ABC Dye House Inc.	1546 E. 14th St.	Los Angeles	90021	Ri ₁ 0 1	NA	52.0000	0.00	52.00	64.48	0.00	64.48	4.00	2.00
289	291 R1225	379 National Serv. Ind., Inc.	1225 Rio Vista Ave.	Los Angeles	90023	Ri ₁ 0 1	NA	44.0000	0.00	44.00	54.56	0.00	54.56	4.00	2.00
290	292 R1226	380 National Railroad Passenger Corp.	2472 E. 8th St.	Los Angeles	90021	Ri ₁ 0 1	NA	32.0000	0.00	32.00	39.68	0.00	39.68	4.00	2.00
292	294 R1228	382 American Laundry Co.	1516 E. Adams Blvd.	Los Angeles	90011	Ri ₍ 0 1	NA	40.0000	0.00	40.00	49.60	0.00	49.60	4.00	2.00
293	295 R1230	384 Domestic Linen Supply	1620 Compton Ave.	Los Angeles	90021	Ri ₍ 0 1	NA	38.0000	0.00	38.00	47.12	0.00	47.12	4.00	2.00
294	296 R1231	385 Super Yarn Markets	1600 E. 25th St.	Los Angeles	90011	Ri ₍ 0 1	NA	36.0000	0.00	36.00	44.64	0.00	44.64	4.00	2.00
295	297 R1232	386 Moon Ji Kim	196 E. Jefferson Blvd.	Los Angeles	90011	Ri ₁ 0 1	NA	34.0000	0.00	34.00	42.16	0.00	42.16	4.00	2.00
296	298 R1233	387 Seymour Antman	635 Stanford Ave.	Los Angeles	90021	Ri ₁ 0 1	NA	33.0000	0.00	33.00	40.92	0.00	40.92	4.00	2.00
299	301 R1237	390 Eshag & Eskandar Kahen DBA Morris	2932 E. 11th St.	Los Angeles	90023	Ri ₁ 0 1	NA	29.0000	0.00	29.00	35.96	0.00	35.96	4.00	2.00
300	302 R1239	392 U Yul Ku	1201 E. Washington Blvd.	Los Angeles	90021	Ri ₁ 0 1	NA	26.0000	0.00	26.00	32.24	0.00	32.24	4.00	2.00
301	303 R1240	393 Sealmaster World Trade Co. Inc.	160 S. Mission Rd.	Los Angeles	90033	Ri ₁ 0 1	NA	26.0000	0.00	26.00	32.24	0.00	32.24	4.00	2.00
302	304 R1241	394 Dumont Industries Inc.	3440 E. Olympic Blvd.	Los Angeles	90023	Ri ₁ 0 1	NA	26.0000	0.00	26.00	32.24	0.00	32.24	4.00	2.00
303	305 R1242	395 Isaac & Israel Abelsky	1701 S. Santa Fe Ave.	Los Angeles	90021	Ri ₁ 0 1	NA	25.0000	0.00	25.00	31.00	0.00	31.00	4.00	2.00
305	307 R1244	397 Ideal Garment Dyers, Inc.	905 E. 8th St.	Los Angeles	90021	Ri ₁ 0 1	NA	23.0000	0.00	23.00	28.52	0.00	28.52	4.00	2.00
307	309 R1246	399 Bruck Braid Co.	2416 E. 8th St.	Los Angeles	90021	Ri ₁ 0 1	NA	22.0000	0.00	22.00	27.28	0.00	27.28	4.00	2.00
308	310 R1247	400 Silk Rose Company Inc.	768 Ceres Ave.	Los Angeles	90021	Ri ₁ 0 1	NA	21.0000	0.00	21.00	26.04	0.00	26.04	4.00	2.00

User	User									IRRAVG			RRPK			INDPK
Pro.		AME2 USER_NAME	ADDRESS	CITY	ZIP		RIND	IRRIG_TYPE	AFY	AFY	AFY		GPM			FCTR
316	318 R1273	411 Montebello Container Co.	5150 Industry Ave.	Pico Rivera	90660	Ri ₀	1	NA	8.0000	0.00	8.00	9.92	0.00	9.92	4.00	2.00
317	319 R1276	414 Cintas Corp.	7735 Paramount Blvd.	Pico Rivera	90660	Ri ₁ 0	1	NA	79.0000	0.00	79.00	97.96	0.00	97.96	4.00	2.00
607	610 R1283	421 Coin Laundry	9004-06 Slauson Ave.	Pico Rivera	90660	Ri ₁ 0	1	NA	11.0000	0.00	11.00	13.64	0.00	13.64	4.00	2.00
322	324 R1284	422 Pico Plating	9307 Bermudez St.	Pico Rivera	90660	Ri ₀	1	NA	49.0000	0.00	49.00	60.76	0.00	60.76	4.00	2.00
323	325 R1286	423 Shell Station & Car Wash	9411 Washington Blvd.	Pico Rivera	90660	Ri ₀	1	NA	6.0000	0.00	6.00	7.44	0.00	7.44	4.00	2.00
324	326 R1287	424 Whittier Fertilizer	9415 Kruse Rd.	Pico Rivera	90660	Ri₁0	1	NA	16.0000	0.00	16.00	19.84	0.00	19.84	4.00	2.00
325	327 R1290	425 X-Ray Products (Closed)	7829 Industry Ave.	Pico Rivera	90660	Ri₁0	1	NA	7.0000	0.00	7.00	8.68	0.00	8.68	4.00	2.00
326	328 R1291	426 General Felt	8320 Rex Rd.	Pico Rivera	90660	Ri₁0	1	NA	0.0000	0.00	0.00	0.00	0.00	0.00	4.00	2.00
327	329 R1292	427 M.L. Winters Co.	8467 Loch Lomond Dr.	Pico Rivera	90660	Ri₁0	1	NA	6.0000	0.00	6.00	7.44	0.00	7.44	4.00	2.00
328	330 R1293	428 Windsor Art Products	9101 Perkins St.	Pico Rivera	90660	Ri₁0	1	NA	5.0000	0.00	5.00	6.20	0.00	6.20	4.00	2.00
330	332 R1297	431 Westco Products	7351 Crider Ave.	Pico Rivera	90660	Ri₁0	1	NA	0.0000	0.00	0.00	0.00	0.00	0.00	4.00	2.00
331	333 R1298	432 Aurora Clayton	7813 Eastern Avenue	Bell Gardens	90201	Ri₁0	1	NA	23.0000	0.00	23.00	28.52	0.00	28.52	4.00	2.00
335	337 R1302	436 Metal Plating	6709 E Florence Avenue	Bell Gardens	90201	Ri₁0	1	NA	10.0000	0.00	10.00	12.40	0.00	12.40	4.00	2.00
336	338 R1303	437 James P. Berg	7449 Scout Avenue	Bell Gardens	90201	Ri₁0	1	NA	10.0000	0.00	10.00	12.40	0.00	12.40	4.00	2.00
815	818 R1312	441 The Alexander Haagen	1401 Montebello Blvd	Montebello	90640	Ri ₀ 0	1	Property Mgt	48.0000	0.00	48.00	59.52	0.00	59.52	4.00	2.00
340	342 R1313	442 Cure, Inc.	1400 Via Roma	Montebello	90640	Ri₁0	1	NA	69.0000	0.00	69.00	85.56	0.00	85.56	4.00	2.00
341	343 R1314	443 The Super A Investment	7709 Telegraph Road	Montebello	90640	Ri₁0	1	NA	15.0000	0.00	15.00	18.60	0.00	18.60	4.00	2.00
342	344 R1315	444 ADC Truck Terminal	8130 Slauson Ave	Montebello	90640	Ri₁0	1	NA	41.0000	0.00	41.00	50.84	0.00	50.84	4.00	2.00
343	345 R1316	445 Kaiser Aluminum	6250 Bandini Blvd.	Commerce	90040	Ri ₀ 0	1	NA	178.0000	0.00	178.00	220.72	0.00	220.72	4.00	2.00
344	346 R1317	446 MGF Industries	6430 Canning Street	Commerce	90040	Ri₁0	1	NA	9.0000	0.00	9.00	11.16	0.00	11.16	4.00	2.00
605	608 R1318	447 Jerseymaid Milk Products	3361 South Boxford Avenue	Los Angeles	90040	Ri ₁ 0	1	NA	110.0000	0.00	110.00	136.40	0.00	136.40	4.00	2.00
350	352 R1328	454 Gruma Corporation	5505 East Olympic Blvd.	Commerce	90022	Ri₁0	1	Property Mgt	73.0000	0.00	73.00	90.52	0.00	90.52	4.00	2.00
352	354 R1332	457 Darigold, Inc.	1474 North Indiana Street	Boyle Heights	90033	Ri ₀ 0	1	NA	53.0000	0.00	53.00	65.72	0.00	65.72	4.00	2.00
353	355 R1334	458 Color America Textile	4101 Whiteside Street	Los Angeles	90063	Ri ₀ 0	1	NA	240.0000	0.00	240.00	297.60	0.00	297.60	4.00	2.00
354	356 R1338	459 The Clorox Company	4333 Bandini Blvd.	Vernon	90040	Ri ₀ 0	1	NA	64.0000	0.00	64.00	79.36	0.00	79.36	4.00	2.00
355	357 R1342	461 Smithway Associates	5743 Smithway Street	Commerce	90040	Ri ₀ 0	1	NA	53.0000	0.00	53.00	65.72	0.00	65.72	4.00	2.00
356	358 R1343	462 Pacific Tube Company	5710 Smithway Street	Commerce	90040	Ri ₀ 0	1	NA	53.0000	0.00	53.00	65.72	0.00	65.72	4.00	2.00
357	359 R1345	463 Los Angeles Dye and Wash	6849 East Washington Blvd.	Commerce	90040	Ri ₀ 0	1	NA	49.0000	0.00	49.00	60.76	0.00	60.76	4.00	2.00
602	605 R1346	464 Westerntex Industries	6913 East Acco Street	Commerce	90040	Ri ₀ 0	1	NA	111.0000	0.00	111.00	137.64	0.00	137.64	4.00	2.00
359	361 R1350	466 Union Ice & Storage	6100 Sheila Street	Commerce	90040	Ri ₀ 1	0	NA	0.0000	0.00	0.00	0.00	0.00	0.00	4.00	2.00
360	362 R1352	467 Container Corporation of America	2601 S Malt Ave	Commerce	90040	Ri ₀ 0	1	NA	31.0000	0.00	31.00	38.44	0.00	38.44	4.00	2.00
758	761 R1366	478 Landscaping (Via Acosta to Wilcox)	2625 Via Acosta	Montebello		Ri ₁ 1	0	NA	0.0000	0.00	0.00	0.00	0.00	0.00	4.00	2.00
743	746 R1443	527 Behringer Park	Alicante Rd & Avenida Espana	La Mirada	90638	Ri ₁ 1	0	Park	0.0000	0.00	0.00	0.00	0.00	0.00	4.00	2.00
569	572 R1444	528 Gardenhill Park	Valeda Dr & Crete Dr	La Mirada	90638	Ri ₁ 1	0	Park	0.0000	0.00	0.00	0.00	0.00	0.00	4.00	2.00
591	594 R1445	529 Neff Park	San Ardo Dr & Castellon Rd	La Mirada	90638	Ri ₁ 1	0	Park	0.0000	0.00	0.00	0.00	0.00	0.00	4.00	2.00
603	606 R1446	530 Wildermere Park	Barnwall St & La Barca Dr	La Mirada	90638	Ri ₁ 1	0	Park	0.0000	0.00	0.00	0.00	0.00	0.00	4.00	2.00
567	570 R1447	531 Frontier Park	Marquardt Ave & Foster Rd	La Mirada	90638	Ri ₁ 1	0	Park	0.0000	0.00	0.00	0.00	0.00	0.00	4.00	2.00
550	553 R1449	533 Amelia Mayberry County Park	13201 E Meyer Rd	County of L.A.	90605	Ri ₁ 1	0	Park	0.0000	0.00	0.00	0.00	0.00	0.00	4.00	2.00
558	561 R1450	534 Candlewood Country Club	14000 E Telegraph Rd.	County of L.A.	90605	Ri ₁ 1	0	Golf Course	0.0000	0.00	0.00	0.00	0.00	0.00	4.00	2.00
572	575 R1451	535 Gunn Avenue Park	10130 S. Gunn Ave	County of L.A.	90605	Ri ₁ 1	0	Park	0.0000	0.00	0.00	0.00	0.00	0.00	4.00	2.00
595	598 R1452	536 Parnell Park	Mulberry Dr & Scott Ave	Whittier	90604	Ri ₁ 1	0	Park	0.0000	0.00	0.00	0.00	0.00	0.00	4.00	2.00
587	590 R1453	537 Michigan Park	La Cuarta St & Michigan Ave	Whittier	90605	Ri ₁ 1	0	Park	0.0000	0.00	0.00	0.00	0.00	0.00	4.00	2.00
589	592 R1454	538 Murphy Ranch Park	Youngwood Dr. & Las Cumbres Dr	Whittier	90603	Ri ₁ 1	0	Park	0.0000	0.00	0.00	0.00	0.00	0.00	4.00	2.00
583	586 R1455	539 Leffingwell Ranch Park	Starbuck St & Santa Gertrudes	Whittier	90603	Ri ₁ 1	0	Park	0.0000	0.00	0.00	0.00	0.00	0.00	4.00	2.00
624	627 R2008	549 Gateway Laundromat	9528 Whittier Blvd	Pico Rivera	90660	Ri ₀ 0	1	NA	21.8000	0.00	21.80	27.03	0.00	27.03	4.00	2.00
649	652 R2033	574 Andy Coin Laundry	8739 Whittier Blvd	Pico Rivera	90660	Ri ₀ 0	1	NA	5.6000	0.00	5.60	6.94	0.00	6.94	4.00	2.00
652	655 R2036	577 Barney's Coffee Shop	4923 Rosemead Blvd	Pico Rivera	90660	Ri ₁ 1	0	Coffee Shop	0.0000	0.00	0.00	0.00	0.00	0.00	4.00	2.00
659	662 R2043	584 Montgomery Ward	8800 Whittier Blvd	Pico Rivera	90660	Ri ₁ 1	0	Store	0.0000	0.00	0.00	0.00	0.00	0.00	4.00	2.00
664	667 R2048	589 Angel Motel	6623 Rosemead Blvd	Pico Rivera	90660	Ri ₍ 1	0	Motel	0.0000	0.00	0.00	0.00	0.00	0.00	4.00	2.00
665	668 R2049	590 K Mart Corp. 3440	8909 Washington Blvd	Pico Rivera	90660	Ri ₍ 1	0	Store	0.0000	0.00	0.00	0.00	0.00	0.00	4.00	2.00
675	678 R2059	600 Jack In The Box 3175	6750 Rosemead Blvd	Pico Rivera	90660	Ri ₍ 1	0	Restaurant	0.0000	0.00	0.00	0.00	0.00	0.00	4.00	2.00
676	679 R2060	601 Sizzler Steak House	6730 Rosemead Blvd	Pico Rivera	90660	Ri ₍ 1	0	Restaurant	0.0000	0.00	0.00	0.00	0.00	0.00	4.00	2.00
3. 3						•	-						-	3.00		

User	User							TTLAVG	IRRAVG I	NDAVG	TTLPK	IRRPK	INDPK	IRRPK I	NDPK
Pro.	Pro. ID NAME	NAME2 USER_NAME	ADDRESS	CITY	ZIP	Pr IRR	IND IRRIG_TYPE	AFY	AFY	AFY	GPM	GPM	GPM	FCTR I	FCTR
678	681 R2062	603 Roadway Inn's	6540 Rosemead Blvd	Pico Rivera	90660	Ri ₍₁	0 Motel	0.0000	0.00	0.00	0.00	0.00	0.00	4.00	2.00
686	689 R2070	611 El Pollo Loco	5090 Rosemead Blvd	Pico Rivera	90660	Ri ₁ 1	0 Restaurant	0.0000	0.00	0.00	0.00	0.00	0.00	4.00	2.00
687	690 R2071	612 Quick Wok	5070 Rosemead Blvd	Pico Rivera	90660	Ri ₁ 1	0 Restaurant	0.0000	0.00	0.00	0.00	0.00	0.00	4.00	2.00
688	691 R2072	613 In-n-out Burger Inc.	9070 Whittier Blvd	Pico Rivera	90660	Ri ₁ 1	0 Restaurant	0.0000	0.00	0.00	0.00	0.00	0.00	4.00	2.00
694	697 R2078	619 Coin Laundry	4500 (d) Rosemead Blvd	Pico Rivera	90660	Ri ₍ 0	1 NA	0.0000	0.00	0.00	0.00	0.00	0.00	4.00	2.00
696	699 R2080	621 Sloan Dry Cleaners	8923 Beverly Blvd	Pico Rivera	90660	Ri ₁ 1	0 Dry Cleaners	0.0000	0.00	0.00	0.00	0.00	0.00	4.00	2.00
697	700 R2081	622 Michaels Auto Center	4525 Rosemead Blvd	Pico Rivera	90660	Ri ₁ 1	0 Auto Shop	0.0000	0.00	0.00	0.00	0.00	0.00	4.00	2.00
698	701 R2082	623 Paes Coin Laundry # 2	4621 Rosemead Blvd	Pico Rivera	90660	Ri ₍ 0	1 NA	0.0000	0.00	0.00	0.00	0.00	0.00	4.00	2.00
701	704 R2085	626 Showbiz Pizza Time Inc	6005 Rosemead Blvd	Pico Rivera	90660	Ri ₁ 1	0 Restaurant	0.0000	0.00	0.00	0.00	0.00	0.00	4.00	2.00
702	705 R2086	627 Coin Op Laundry	6019 Rosemead Blvd	Pico Rivera	90660	Ri ₍ 0	1 NA	0.0000	0.00	0.00	0.00	0.00	0.00	4.00	2.00
706	709 R2090	631 Chefs Coffee Shop	4640 Rosemead Blvd	Pico Rivera	90660	Ri ₁ 1	0 Coffee Shop	0.0000	0.00	0.00	0.00	0.00	0.00	4.00	2.00
707	710 R2091	632 P Patel	4634 Rosemead Blvd	Pico Rivera	90660	Ri ₁ 1	0 NA	0.0000	0.00	0.00	0.00	0.00	0.00	4.00	2.00
C	0	0				CB		0.0000	0.00	0.00	0.00	0.00	0.00	0.00	0.00
C	0	0				CB		0.0000	0.00	0.00	0.00	0.00	0.00	0.00	0.00
C	0	0				CB		0.0000	0.00	0.00	0.00	0.00	0.00	0.00	0.00
77	77 C0252					CB									
139	139 R0380					CB									

User	User	FUTURE	IRRIG							
Pro.	Pro. ID NAME	AFY	ACRES SER Dor	m Pro Date	ACT Date CNTCT_PURV	CNTCT_USER	DATA_SOURC	QUESTIONAR	WELL	TENYR_RULE
179	179 R0649	300.00	0.00 1	12/31/95	00000000 Water purveyor has been contacted.		Based on acreage. Nd to verify			
915	919 R1460	0.00	0.00	00000000	0000000					
239	239 R0635	346.00	0.00 1	12/31/95			HYA Feasibility Study Report.			
19	19 C0042	340.00	0.00 1		00000000 Water purveyor has been contacted.	User has been contacted.		Questionaire is on file.		Meets 10-year rule.
579	582 R1420	0.00	0.00 1		0000000					
592	595 R0958	300.00	0.00 1		00000000 Water purveyor has been contacted.					
351	353 R1331	0.00	0.00 3		0000000					
566	569 R1413	0.00	0.00 1		0000000					
358	360 R1348	0.00	0.00 3		0000000					
577	580 R1421	0.00	0.00 1		0000000					
16	16 C0038	200.00	0.00 2		####### Water purveyor has been contacted.	User has been contacted.		Questionaire is on file.	Uses private well water.	Does not meet 10-year rule.
852	856 C1087	0.00	0.00 1		00000000 Water purveyor has been contacted.	User has been contacted.				
184	184 R0772	180.00	0.00 1	11/29/95	00000000 Water purveyor has been contacted.	User has been contacted.	HYA Feasibility Study Report.			Meets 10-year rule.
606	609 R1329	0.00	0.00 0		0000000					
11	11 C0020	150.00	0.00 2		####### Water purveyor has been contacted.	User has been contacted.	10/4 5 11 1111 0/ 1 5	Questionaire is on file.		Meets 10-year rule.
535	538 R0879	150.00	0.00 1	40/04/05	00000000 Water purveyor has been contacted.	User has been contacted.	HYA Feasibility Study Report.			Meets 10-year rule.
235	235 R0662	138.00	0.00 1	12/31/95	00000000 Water purveyor has been contacted.	Harabar kara santastad	HYA Feasibility Study Report.	Owner Character to the City		Marata 40 arasınıla
45	45 C0098	136.00	0.00 2		####### Water purveyor has been contacted.	User has been contacted.		Questionaire is on file.		Meets 10-year rule.
552	555 R1422	0.00	0.00 1		0000000			Overtinanian in our file		Masta 40 wasanila
70	70 C0234	130.00	0.00 2		####### Water purveyor has been contacted.	User has been contacted.		Questionaire is on file.		Meets 10-year rule.
555	558 R1433	0.00	0.00 1		00000000	Hear has been contacted	LIVA Fatimation			Monto 10 year mile
870	874 R1200	120.00	0.00 1		00000000 Water purveyor has been contacted.	User has been contacted.	HYA Estimation.	Ougationaire is an file		Meets 10-year rule.
42 61 5	42 C0088	110.00	0.00 2		######## Water purveyor has been contacted.	User has been contacted.		Questionaire is on file.		Meets 10-year rule.
615	618 R1277	0.00	0.00 3		00000000	Hear has been contacted		Ougationaire is an file		Mooto 10 year rule
14 546	14 C0034	50.00	0.00 1		00000000 Water purveyor has been contacted.	User has been contacted.	LIVA Faccibility Study Danort	Questionaire is on file.		Meets 10-year rule.
546 236	549 R0959 236 R0663	98.00 96.00	0.00 1 0.00 1	12/31/95	00000000 Water purveyor has been contacted.		HYA Feasibility Study Report			
230 181	181 R0661	85.00	0.00 1		00000000 Water purveyor has been contacted. 00000000 Water purveyor has been contacted.		HYA Feasibility Study Report.			
752	755 R0755	0.00	0.00 1	12/31/93	00000000 Water purveyor has been contacted.					
39	39 C0081	80.00	0.00 1		00000000 Water purveyor has been contacted.	User has been contacted.		Questionaire is on file.		Meets 10-year rule.
59 51	51 C0106	80.00	0.00 1		######## Water purveyor has been contacted.	User has been contacted.		Questionaire is on file.		Meets 10-year rule.
55	55 C0110	100.00	0.00 2		######## Water purveyor has been contacted.	User has been contacted.		Questionaire is on file.		Meets 10-year rule.
814	817 R1414	0.00	0.00 1		00000000	Oser has been contacted.		Questionaire is on file.		Meets 10-year rule.
36	36 C0070	70.00	0.00 1		####### Water purveyor has been contacted.	User has been contacted.		Questionaire is on file.		Meets 10-year rule.
37	37 C0073	70.00	0.00 2		######## Water purveyor has been contacted.	User has been contacted.		Questionaire is on file.		Meets 10-year rule.
50	50 C0105	70.00	0.00 2		######## Water purveyor has been contacted.	User has been contacted.		Questionaire is on file.		Meets 10-year rule.
78	78 C0253	70.00	0.00 2		######## Water purveyor has been contacted.	User has been contacted.		Questionaire is on file.		Meets 10-year rule.
194	194 R0721	70.00	0.00 1		0000000 Water purveyor has been contacted.	Osci nas been contacted.	HYA Feasibility Study Report.	Questionaire is on file.		wicets ro-year raie.
547	550 R0960	70.00	0.00 1		00000000 Water purveyor has been contacted.		HYA Feasibility Study Report.			
147	147 R0414	69.00	0.00 1		00000000 Water purveyor has been contacted.	User has been contacted.	From User.	Questionaire is on file.		Meets 10-year rule.
851	855 C1086	0.00	0.00 1	8/29/95	00000000 Water purveyor has been contacted.	User has been contacted.	From Water Utility.	Quodionano lo om mo.		Meets 10-year rule.
67	67 C0228	60.00	0.00 1	0/20/00	######## Water purveyor has been contacted.	User has been contacted.	Train trater stancy.	Questionaire is on file.		Meets 10-year rule.
3	3 C0008	58.00	0.00 2		####### Water purveyor has been contacted.	User has been contacted.		Questionaire is on file.		Meets 10-year rule.
597	600 R1434	0.00	0.00 3		0000000					, , , , , , , , , , , , , , , , , , ,
581	584 R1412	0.00	0.00 1		0000000					
880	884 R1415	0.00	0.00 1		0000000					
186	186 R0678	52.00	0.00 3		0000000					
6	6 C0013	144.00	0.00 2		####### Water purveyor has been contacted.	User has been contacted.		Questionaire is on file.		Meets 10-year rule.
253	254 R1005	50.00	0.00 2		######## Water purveyor has been contacted.	User has been contacted.	ASL list.	Questionaire is on file.		Meets 10-year rule.
677	680 R2061	0.00	0.00 0		00000000			20000010101010101		
866	870 C0413	0.00	0.00 1		######## Water purveyor has been contacted.					
861	865 C1096	0.00	0.00 1		0000000 Water purveyor has been contacted.					
50 1	000 01000	0.00	0.00 1		Trace partagor has been contacted.					

Page	User	User	FUTURE I	RRIG								
769 F1362 769 F1362 769	Pro.	Pro. ID NAME	AFY A	ACRES SEI	R Dom	Pro Date	ACT Date CNTCT_PURV	CNTCT_USER	DATA_SOURC	QUESTIONAR	WELL	TENYR_RULE
17 COUNT 17 COUNT 17 COUNT 18 COUNT 18	274	276 R1206	45.00	0.00 1		11/29/95	#######		Based on acreage.			
72 72 72 73 73 73 73 73	766	769 R1362	0.00	0.00 1			00000000 Water purveyor has been contacted.					
S S Control Contro	17	17 C0040	44.00	0.00 2			####### Water purveyor has been contacted.	User has been contacted.		Questionaire is on file.		Meets 10-year rule.
614 614 712 712 713 714 712 715 714 714 715 714 715 714 715 714 715 714 714 715 714 714 715 714 714 715 714 715 714 715 714 715 714 715	72	72 C0236	44.00	0.00 1			####### Water purveyor has been contacted.	User has been contacted.		Questionaire is on file.	Uses private well water.	Meets 10-year rule.
74 R-14 21 20 00 00 00 00 00 00	5	5 C0012	42.00	0.00 1			00000000 Water purveyor has been contacted.	User has been contacted.		Questionaire is on file.		Meets 10-year rule.
18 18 18 18 18 18 18 18	611	614 R1272	0.00	0.00 3			· · · · · · · · · · · · · · · · · · ·					·
32 20056 40.00 00 2 2 20056 40.00 00 2 20056 40.00 4	738	741 R2122	0.00	0.00 0			0000000					
32 20056 40.00 00 2 2 20056 40.00 00 2 20056 40.00 4	18	18 C0041	40.00	0.00 2			####### Water purveyor has been contacted.	User has been contacted.		Questionaire is on file.		Meets 10-year rule.
43 00004 40.00 0.00 1 11/2905 000000000 Water purveyor has been contacted. 14 00004 76 7 02055 1 11/2905 000000000 Water purveyor has been contacted. 15 00000000 Water purveyor has been contacted. 16 00000000 Water purveyor has been contacted. 17 000000000 Water purveyor has been contacted. 18 00000000 Water purveyor has been contacted. 18 00000000 Water purveyor has been contacted. 19 00000000 Water purveyor has been contacted. 20 0000000 Water purveyor has been contacted. 20 0000000000000000000000000000000000							· · ·	User has been contacted.				•
76 C3C2 4 0.0 0.0 1 1/29/65 0.0000000 Water purveyor has been contracted. User has been contra							· · ·			Questionaire is on file.		•
767 CIZ-15 40 0 0.00 1 123 195 0.000000 Water purveyor has been contracted. See National Part See National						11/29/95	· · · · · · · · · · · · · · · · · · ·			Questionaire is on file.		
183 187							· · · · · · · · · · · · · · · · · · ·					
271 R1201						12/31/95	· · · · · · · · · · · · · · · · · · ·		HYA Feasibility Study Report.			, , , , , , , , , , , , , , , , , , ,
293 R12277 0.00								User has been contacted.				Meets 10-vear rule.
318 328 1278 3												,,,,,,,,,,,,,,,,,,,,,,,,,,,,,,,,,,,,,,,
588 Fix437 0.00 0.00 0.00 0.00 0.00 0.00 0.000 0.000 0.000 0.000 0.000 0.000 0.000 0.000 0.0000 0.					1				From Water Utility.			
574 574 574 576 576 577 576 576 577 576 576 576 577 576					-							
31 C0004 36.00 0.00 2												
56 56 CO1111 S6.00 CO102 CO1000000 CO10000000 CO100000000 CO1000000000 CO1000000000000000000000000000000000000								User has been contacted		Questionaire is on file		Meets 10-year rule
884 C1095							. ,					•
Region R							• •			Queenane le en me.		mode to your raid.
132 R0310 35.00 0.00 1							· · · · · · · · · · · · · · · · · · ·			Questionaire is on file	Uses private well water	Meets 10-vear rule
Neets 10-year rule Neets 10-year rule							· · · · · · · · · · · · · · · · · · ·		Based on acreage	Quodionano lo dir mo.	Good private wen water.	
F65 768 R1376							· · ·		<u> </u>			
348								Osci nas been soniastea.	Trom water Stinty.			weets to year rule.
23 2 C0051 33.00												
180 180 R0650 33.00 0.00 1 12/31/95 00000000 12/31/95 00000000 12/31/95 00000000 14/31/95 00000000 00000000 14/31/95 00000000 00000000 14/31/95 00000000 00000000 00000000 14/31/95 00000000 00000000 000000000 000000								User has been contacted		Ouestionaire is on file		Meets 10-year rule
202 202 R0881 33.0 0.00 3 1 0.0000000 Mater purveyor has been contacted. See National Contacted. See Nat						12/31/05	· · · · · · · · · · · · · · · · · · ·	Osci nas been contacted.		Questionaire is on file.		wicets ro-year rule.
332 334 R1299 0.00 0.00 3 1 00000000 Water purveyor has been contacted. User has bee						12/31/93			HVA Feasibility Study Report			
20					1							
188 188 Ro863 0.00 0.00 1 00000000 Water purveyor has been contacted. 000000000 Water purveyor has been cont					ı		· · · · · · · · · · · · · · · · · · ·	Hear has been contacted	Trom water office.	Ouestionaire is on file		Meets 10 year rule
244 247 R0970 32,00 0.00 1 000000000 Water purveyor has been contacted. User has been contacted. HYA Feasibility Study Report. HYA Feasibility Study Report. HYA Feasibility Study Report. HYA Feasibility Study Report. Meets 10-year rule. 187 187 0.00 0.00 0.00 0.0000000 Water purveyor has been contacted. User has been contacted. User has been contacted. HYA Feasibility Study Report. HYA Feasibility Study Report. HYA Feasibility Study Report. Questionaire is on file. Questionaire is on file. Meets 10-year rule. 10 10 0.00 0.00 0.00 0.00 User has been contacted. HYA Feasibility Study Report. HYA							• • •	Oser has been contacted.		Questionaire is on file.		ividets 10-year rule.
298 R1234												
792 R2220 0.00 0.00 0 0.00 0 0 0.000 0 0.000000 Water purveyor has been contacted. User has been contacted. Use							· · · · · · · · · · · · · · · · · · ·					
26									Domand data not available			
28							· · · · · · · · · · · · · · · · · · ·	Llear has been contacted	Demand data not available.	Ougetionaire is on file		Moote 10 year rule
187 187 R0679 31.00 0.00 3 0.000000 HYA Feasibility Study Report. 10 10 C0019 30.00 0.00 1 0.000000 Water purveyor has been contacted. User has been contacted. User has been contacted. User has been contacted. Questionaire is on file. Meets 10-year rule. 921 921 C2019 0.00 0.00 1 11/29/95 00000000 Water purveyor has been contacted. User has been contacted. User has been contacted. Questionaire is on file. Meets 10-year rule. 921 921 C2019 0.00 0.00 1 0.000000 Water purveyor has been contacted. User has been contacted. User has been contacted. Questionaire is on file. Meets 10-year rule. 921 S2019 0.00 0.00 1 12/31/95 00000000 Water purveyor has been contacted. User has been contacted. User has been contacted. HYA Feasibility Study Report. 136 136 R0350 30.00 0.00 0 0.00 1 12/31/95 00000000 Water purveyor has been contacted. User has been contacted. HYA Feasibility Study Report. 532 S3 R0824 73.00 0 0.00 3 0.00							· · ·					_
10 10 C0019 30.00 0.00 1 0000000 Water purveyor has been contacted. User has been cont							· · · · · · · · · · · · · · · · · · ·	Oser has been contacted.	HVA Essaibility Study Banart	Questionaire is on file.		ivieets 10-year rule.
15 15 C0035 30.00 0.00 2 ######## Water purveyor has been contacted. User has been contacted. Questionaire is on file. Meets 10-year rule. 52 52 C0107 30.00 0.00 1 11/29/95 00000000 Water purveyor has been contacted. User has been contacted. Questionaire is on file. Meets 10-year rule. 921 921 C2019 0.00 0.00 1 00000000 0000000 User has been contacted. User has been contacted. User has been contacted. 199 199 R0760 0.00 0.00 1 12/31/95 00000000 Water purveyor has been contacted. User has been contacted. HYA Feasibility Study Report. 532 535 R0824 73.00 0.00 3 00000000 Water purveyor has been contacted. HYA Feasibility Study Report. HYA Feasibility Study Report. 534 537 R0836 30.00 0.00 3 00000000 Water purveyor has been contacted. From Water Utility. 298 300 R1235 0.00 0.00 3 00000000 Water purveyor has been contacted. From Water Utility. 574 577 R1438 0.00<								Llear has been contacted	TTA reasibility Study Report.	Ougetionaire is on file		Moote 10 year rule
52 52 C0107 30.00 0.00 1 11/29/95 00000000 0000000 Water purveyor has been contacted. User has been contacted. Questionaire is on file. Meets 10-year rule. 921 921 C2019 0.00 0.00 1 00000000 ######## Water purveyor has been contacted. User has been contacted. Based on acreage. Meets 10-year rule. 199 199 R0760 0.00 0.00 1 12/31/95 00000000 Water purveyor has been contacted. User has been contacted. HYA Feasibility Study Report. 532 535 R0824 73.00 0.00 3 0.00 3 00000000 Water purveyor has been contacted. HYA Feasibility Study Report. 534 537 R0836 30.00 0.00 3 0.00 0.00 3 00000000 Water purveyor has been contacted. HYA Feasibility Study Report. 598 313 315 R1253 30.00 0.00 3 1 0.00 000000 Water purveyor has been contacted. From Water Utility. 768 77 R1438 0.00 0.00 1 0.00 00000 0.00 000000 Water purveyor has been contacted. User has been contacted. From Water Utility. 875 879 R2248 25.00 0.00 3 0.00 00000000												_
921						11/20/05	· · ·					•
136 R0350 30.00 0.00 1 ######## Water purveyor has been contacted. User has been contacted. Based on acreage. Meets 10-year rule. 199 R0760 0.00 0.00 1 12/31/95 00000000 Water purveyor has been contacted. HYA Feasibility Study Report. 532 535 R0824 73.00 0.00 3 0.00 3 00000000 Water purveyor has been contacted. HYA Feasibility Study Report. 534 S37 R0836 30.00 R1235 0.00 0.00 3 0.00 3 00000000 Water purveyor has been contacted. HYA Feasibility Study Report. 313 315 R1253 30.00 0.00 3 0.00 3 00000000 Water purveyor has been contacted. From Water Utility. 574 577 R1438 0.00 0.00 1 00000000 Water purveyor has been contacted. User has been contacted. User has been contacted. 875 879 R2248 25.00 0.00 3 00000000 Water purveyor has been contacted. User has been contacted.							· · · · · · · · · · · · · · · · · · ·	Oser has been contacted.		Questionaire is on file.		weets 10-year rule.
199						00000000		Hear has been contacted	Daned on goroogo			Moote 10 year rule
532 535 R0824 73.00 0.00 1 00000000 Water purveyor has been contacted. HYA Feasibility Study Report. 534 537 R0836 30.00 0.00 3 00000000 HYA Feasibility Study Report. 298 300 R1235 0.00 0.00 3 0000000 Water purveyor has been contacted. From Water Utility. 313 315 R1253 30.00 0.00 3 0.00 3 00000000 574 771 R1377 0.00 0.00 3 00000000 574 577 R1438 0.00 0.00 1 00000000 875 879 R2248 25.00 0.00 3 00000000						10/21/05	· · ·	Oser has been contacted.	Based on acreage.			weets 10-year rule.
534 537 R0836 30.00 0.00 3 00000000 HYA Feasibility Study Report. 298 300 R1235 0.00 0.00 3 00000000 Water purveyor has been contacted. From Water Utility. 313 315 R1253 30.00 0.00 3 00000000 Water purveyor has been contacted. From Water Utility. 768 771 R1377 0.00 0.						12/31/95	· · · · · · · · · · · · · · · · · · ·		LIVA Faccibility Study Danort			
298 300 R1235 0.00 0.00 3 00000000 313 315 R1253 30.00 0.00 3 1 00000000 Water purveyor has been contacted. From Water Utility. 768 771 R1377 0.00 0.00 3 00000000 574 577 R1438 0.00 0.00 1 00000000 875 879 R2248 25.00 0.00 3 0000000 Water purveyor has been contacted. User has been contacted.							• •					
313 315 R1253 30.00 0.00 3 1 00000000 Water purveyor has been contacted. From Water Utility. 768 771 R1377 0.00 0.00 3 00000000 574 577 R1438 0.00 0.00 1 00000000 875 879 R2248 25.00 0.00 3 0000000 Water purveyor has been contacted. User has been contacted.									пта геаѕівіну біййу кероп.			
768 771 R1377 0.00 0.00 3 00000000 574 577 R1438 0.00 0.00 1 00000000 574 577 R1438 0.00 0.00 1 00000000 574 579 R2248 25.00 0.00 3 00000000 Water purveyor has been contacted. User has been contacted.					4				From Motor Hills			
574 577 R1438					1				riom water Utility.			
875 879 R2248 25.00 0.00 3 00000000 Water purveyor has been contacted. User has been contacted.												
								Hambaa kaasa a Color				
9 9 COUTO 29.00 0.00 2 ######### water purveyor has been contacted. User has been contacted. Questionaire is on file. Meets 10-year rule.							· · · · · · · · · · · · · · · · · · ·			Overtinania to see 69		Manta 40
	9	9 00016	∠9.00	0.00 2			**************** vvater purveyor has been contacted.	user has been contacted.		Questionaire is on file.		ivieets Tu-year rule.

Pro Pro ID NAME AFY ACRES SER Dom Pro Date ACT Date CNTCT_PURV CNTCT_USER CNTCT_U	
545 548 R0956 29.00 0.00 1 00000000 Water purveyor has been contacted. User has been contacted. HYA Feasibility Study Report. 69 69 C0233 28.00 0.00 2 ######## Water purveyor has been contacted. User has been contacted. HYA Feasibility Study Report. 726 729 R2110 0.00 0.00 0 0.00 0 0.00 0000000 0.00 0 0.00 0 0.00 0 0.00 0000000 0.00 0 <td< td=""><td></td></td<>	
69 69 C0233 28.00 0.00 2 ####### Water purveyor has been contacted. User has been contacted. User has been contacted. Questionaire is on file. Meets 10-year rule 726 729 R2110 0.00 0.00 0 0.00 0 0.000000 74 74 C0238 27.00 0.00 2 00000000 Water purveyor has been contacted. User has been contac	
726 729 R2110 0.00 0.00 0 0.00 0 0.00 0000000 610 613 R1271 0.00 0.00 3 00000000 00000000 Water purveyor has been contacted. User has been contacted. Questionaire is on file. Weets 10-year rule 81 81 C0260 27.00 0.00 2 ######## Water purveyor has been contacted. User has been contacted. Questionaire is on file. Uses private well water. Meets 10-year rule 100 100 C1007 27.00 0.00 1 ######## Water purveyor has been contacted. User has been contacted. Questionaire is on file. Uses private well water. Meets 10-year rule 536 539 R0900 27.00 0.00 1 9/30/95 00000000 Water purveyor has been contacted. User has been contacted. LAUSD LAUSD From Water Utility. 578 581 R1429 0.00 0.00 1 00000000 Water purveyor has been contacted. User has been contacted. Questionaire is on file. Meets 10-year rule 68 68 C0232 26.00 0.00 2 ######### Water purveyor has been contacted. User has been contacted. <	
610 613 R1271 0.00 0.00 3 00000000	ı
74 C0238 27.00 0.00 2 0000000 Water purveyor has been contacted. 81 81 C0260 27.00 0.00 2 ####### Water purveyor has been contacted. 100 100 C1007 27.00 0.00 2 ####### Water purveyor has been contacted. 536 539 R0900 27.00 0.00 1 0000000 Water purveyor has been contacted. 538 R1 R1429 0.00 0.00 1 0000000 Water purveyor has been contacted. 538 R0900 27.00 0.00 1 0000000 Water purveyor has been contacted. 538 R1 R1429 0.00 0.00 1 0000000 Water purveyor has been contacted. 539 R0900 27.00 0.00 1 0000000 Water purveyor has been contacted. 540 E85 S81 R1429 0.00 0.00 1 0000000 Water purveyor has been contacted. 550 S9 C0116 25.00 0.00 1 0000000 Water purveyor has been contacted. 550 S85 R1 R1429 0.00 0.00 1 0000000 Water purveyor has been contacted. 550 S85 R1 R1429 0.00 0.00 1 0000000 Water purveyor has been contacted. 550 S85 R1 R1429 0.00 0.00 1 0000000 Water purveyor has been contacted. 550 S85 R1 R1429 0.00 0.00 1 0000000 Water purveyor has been contacted. 550 S85 R1 R1429 0.00 0.00 1 0000000 Water purveyor has been contacted. 550 S85 R1 R1429 0.00 0.00 1 0000000 Water purveyor has been contacted. 550 S85 R1 R1429 0.00 0.00 1 00000000 Water purveyor has been contacted. 560 S85 R1 R1429 0.00 0.00 1 0000000 Water purveyor has been contacted. 570 S9 C0116 25.00 0.00 1 0000000 Water purveyor has been contacted. 570 S9 C0116 25.00 0.00 1 0000000 Water purveyor has been contacted. 585 R1 R1480 0.00 0.00 0.00 1 0000000 Water purveyor has been contacted. 585 R1 R1480 0.00 0.00 0.00 1 0000000 Water purveyor has been contacted. 585 R1 R1480 0.00 0.00 0.00 0.00 0.00 0.00 0.00 0	
81 81 C0260 27.00 0.00 2 ####### Water purveyor has been contacted. 100 100 C1007 27.00 0.00 2 ####### Water purveyor has been contacted. 100 100 C1007 27.00 0.00 1 0000000 Water purveyor has been contacted. 100 100 C1007 27.00 0.00 1 0000000 Water purveyor has been contacted. 100 100 C1007 27.00 0.00 1 0000000 Water purveyor has been contacted. 100 100 C1007 27.00 0.00 1 0000000 Water purveyor has been contacted. 100 100 C1007 27.00 0.00 1 0000000 Water purveyor has been contacted. 100 100 C1007 27.00 0.00 1 0000000 Water purveyor has been contacted. 100 100 C1007 27.00 0.00 1 0000000 Water purveyor has been contacted. 100 100 C1007 27.00 0.00 1 0000000 Water purveyor has been contacted. 100 100 C1007 27.00 0.00 1 0000000 Water purveyor has been contacted. 100 100 C1007 27.00 0.00 1 0000000 Water purveyor has been contacted. 100 100 C1007 27.00 0.00 1 0000000 Water purveyor has been contacted. 100 100 C1007 27.00 0.00 1 0000000 Water purveyor has been contacted. 100 100 C1007 27.00 0.00 1 0000000 Water purveyor has been contacted. 100 100 C1007 27.00 0.00 1 0000000 Water purveyor has been contacted. 100 100 C1007 27.00 0.00 1 00000000 Water purveyor has been contacted. 100 100 C1007 1 00000000 Water purveyor has been contacted. 100 100 C1007 1 0000000 Water purveyor has been contacted. 100 100 C1007 1 0000000 Water purveyor has been contacted. 100 100 C1007 1 0000000 Water purveyor has been contacted. 100 100 C1007 1 0000000 Water purveyor has been contacted. 100 100 C1007 1 0000000 Water purveyor has been contacted. 100 100 C1007 1 0000000 Water purveyor has been contacted. 100 100 C1007 1 0000000 Water purveyor has been contacted. 100 100 C1007 1 0000000 Water purveyor has been contacted. 100 100 C1007 1 0000000 Water purveyor has been contacted. 100 100 C1007 1 0000000 Water purveyor has been contacted. 100 100 C1007 1 0000000 Water purveyor has been contacted. 100 C1007 1 0000000 Water purveyor has been contacted. 100 C1007 1 0000000 Water purveyor has been contacted. 100 C1007 1 0000000 Water purveyor has	
100 100 C1007 27.00 0.00 2 ######## Water purveyor has been contacted. User has been contacted.	
536 539 R0900 27.00 0.00 1 00000000 Water purveyor has been contacted. User has been contacted. LAUSD Meets 10-year rule 242 242 R0967 27.00 0.00 1 9/30/95 00000000 Water purveyor has been contacted. User has been contacted. From Water Utility. 578 581 R1429 0.00 0.00 1 00000000 00000000 Water purveyor has been contacted. User has been contacted. Questionaire is on file. Meets 10-year rule 68 68 C0232 26.00 0.00 2 ######### Water purveyor has been contacted. User has been contacted. Questionaire is on file. Meets 10-year rule 79 79 C0258 26.00 0.00 2 ######### Water purveyor has been contacted. User has been contacted. Questionaire is on file. Meets 10-year rule 30 30 C0060 25.00 0.00 2 ######### Water purveyor has been contacted. User has been contacted. Questionaire is on file. Meets 10-year rule 59 59 C0116 25.00 0.00 1 00000000 Water purveyor has been contacted. User has been contacted. Questionaire is on file.	
242 242 R0967 27.00 0.00 1 9/30/95 00000000 Water purveyor has been contacted. User has been contacted. From Water Utility. 578 581 R1429 0.00 0.00 1 00000000 00000000 0000000 0000000 0000000 0000000 0000000 0000000 0000000 0000000 0000000 0000000 00000000 0000000 0000000 0000000 0000000 0000000 00000000 00000000 00000000 <td></td>	
578 581 R1429 0.00 0.00 1 00000000 00000000 00000000 0000000 0000000 0000000 0000000 00000000 00000000 00000000 00000000 0000000 00000000 0000000 0000000 00000000 00000000 00000000 0000000 0000000 0000000 0000000 0000000 00000000 0000000 0000000 0000000 0000000 0000000 00000000 00000000 00000000 00000000 00000000 00	
68 68 C0232 26.00 0.00 2 ####### Water purveyor has been contacted. User has been contacted.	
79 79 C0258 26.00 0.00 2 ####### Water purveyor has been contacted. User has been contacted. User has been contacted. 30 30 C0060 25.00 0.00 1 00000000 Water purveyor has been contacted. User has been contacted. User has been contacted. User has been contacted. User has been contacted. Questionaire is on file. Meets 10-year rule 30 C0060 0.00 0.00 0.00 0.00 0.00 0.00 0.	
30 30 C0060 25.00 0.00 1 00000000 Water purveyor has been contacted. User has been contacted.	
59 59 C0116 25.00 0.00 2 ####### Water purveyor has been contacted. User has been contacted. Questionaire is on file. Meets 10-year rule 00000000 Water purveyor has been contacted. User has been contacted. User has been contacted. 241 R0467 25.00 0.00 0.00 0.00 Water purveyor has been contacted. User has been contacted. User has been contacted. Does not meet 10-year rule 00000000 Water purveyor has been contacted. User has been contacted.	
855 859 C1090 0.00 0.00 1 00000000 Water purveyor has been contacted. User has been contacted. 241 R0467 25.00 0.00 0 00000000 Water purveyor has been contacted. User has been contacted. Does not meet 10-	
241 241 R0467 25.00 0.00 0 00000000 Water purveyor has been contacted. User has been contacted.	
	ear rule
	ear ruie.
596 599 R0883 25.00 0.00 1 00000000 Water purveyor has been contacted. Meets 10-year rule	
304 306 R1243 0.00 0.00 3 00000000	
346 348 R1321 82.00 0.00 1 00000000 From Water Utility.	
745 748 R1372 0.00 0.00 3 00000000 Water purveyor has been contacted.	
762 765 R1374 0.00 0.00 1 00000000	
669 672 R2053 0.00 0.00 0 00000000	
29 29 C0059 24.00 0.00 2 ######## Water purveyor has been contacted. User has been contacted. Questionaire is on file. Meets 10-year rule	
40 40 C0083 24.00 0.00 1 00000000 Water purveyor has been contacted. User has been contacted. Questionaire is on file. Meets 10-year rule	
65 65 C0220 24.00 0.00 2 ####### Water purveyor has been contacted. User has been contacted. Questionaire is on file. Meets 10-year rule	
84 84 C0263 23.00 0.00 1 00000000 Water purveyor has been contacted. User has been contacted. Questionaire is on file. Uses private well water. Meets 10-year rule	
127 127 R0265 23.00 0.00 1 6/29/95 ####### Water Purveyor has been contacted. User has been contacted. From User. Questionaire is on file. Meets 10-year rule	
537 540 R0905 23.00 0.00 1 12/31/95 00000000 Water purveyor has been contacted. HYA Feasibility Study Report.	
245 R0972 23.00 0.00 1 ####### Water purveyor has been contacted. User has been contacted. ASL list. Questionaire is on file. Meets 10-year rule	1
306 308 R1245 0.00 0.00 3 00000000	
563 566 R1419 0.00 0.00 1 00000000	
13 13 C0025 22.00 0.00 2 ######## Water purveyor has been contacted. User has been contacted. Questionaire is on file. Meets 10-year rule	
339 341 R1309 0.00 0.00 3 00000000	
651 654 R2035 0.00 0.00 0 00000000	
709 712 R2093 0.00 0.00 0 00000000	
612 615 R1270 0.00 0.00 3 00000000	
570 573 R1427 0.00 0.00 1 00000000 21 21 C0040 20 00 0.00 2 ######### Water purpoyer has been centrated. Hear has been centrated.	
21 C0049 20.00 0.00 2 ####### Water purveyor has been contacted. User has been contacted. User has been contacted. Questionaire is on file. Meets 10-year rule 33 33 C0066 20.00 0.00 2 ####### Water purveyor has been contacted. User has been contacted. Questionaire is on file. Meets 10-year rule	
33 33 C0066 20.00 0.00 2 ######## Water purveyor has been contacted. User has been contacted. User has been contacted. Questionaire is on file. Meets 10-year rule 46 46 C0100 20.00 0.00 1 11/29/95 ####### Water purveyor has been contacted. User has been contacted. Questionaire is on file. Meets 10-year rule	
769 772 C0255 20.00 0.00 3 00000000 Water purveyor has been contacted. User has been contacted. User has been contacted. User has been contacted. Questionaire is on file. Meets 10-year rule	
80 80 C0259 20.00 0.00 3 00000000 Water purveyor has been contacted. User has been contacted. User has been contacted. User has been contacted. Questionaire is on file. Uses private well water. Meets 10-year rule	
82 82 C0261 20.00 0.00 2 ######## Water purveyor has been contacted. User has been contacted. User has been contacted. User has been contacted. Questionaire is on file. Meets 10-year rule	
869 873 C0518 0.00 0.00 1 ######## Water purveyor has been contacted.	
831 834 C2000 0.00 0.00 1 ######## Water purveyor has been contacted. User has been contacted. Questionaire is on file. Meets 10-year rule	
916 920 C2016 0.00 0.00 1 00000000 00000000	
560 563 R0601 0.00 0.00 3 00000000	
755 758 R0638 20.00 0.00 1 00000000 Water purveyor has been contacted. User has been contacted. Questionaire is on file. Meets 10-year rule	
232 232 R0675 20.00 0.00 3 00000000 HYA Feasibility Study Report.	
214 214 R0714 20.00 0.00 1 00000000 Water purveyor has been contacted. User has been contacted. HYA Feasibility Study Report.	

User	User	FUTURE	IRRIG							
Pro.	Pro. ID NAME	AFY	ACRES SER	Dom Pro Date	ACT Date CNTCT_PURV	CNTCT_USER	DATA_SOURC	QUESTIONAR	WELL	TENYR_RULE
185	185 R0775	20.00	0.00 1		00000000 Water purveyor has been contacted.	User has been contacted.	HYA Feasibility Study Report.			_
210	210 R0817	0.00	0.00 1	12/31/95	00000000 Water purveyor has been contacted.		HYA Feasibility Study Report.			
533	536 R0835	20.00	0.00 3		0000000		HYA Feasibility Study Report.			
229	229 R0945	20.00	0.00 1		00000000 Water purveyor has been contacted.					
230	230 R0946	20.00	0.00 1		00000000 Water purveyor has been contacted.	User has been contacted.				
234	234 R0951	20.00	0.00 1		00000000 Water purveyor has been contacted.	User has been contacted.	HYA Feasibility Study Report.			
541	544 R0954	20.00	0.00 1		00000000 Water purveyor has been contacted.	User has been contacted.	HYA Feasibility Study Report.			
548	551 R0963	20.00	0.00 1	9/30/95	00000000 Water purveyor has been contacted.	User has been contacted.	HYA Feasibility Study Report.			
850	854 R1209	0.00	0.00 1		####### Water purveyor has been contacted.	User has been contacted.	From Water Utility.	Questionaire is on file.		Meets 10-year rule.
319	321 R1279	0.00	0.00 3	1	00000000 Water purveyor has been contacted.		From Water Utility.			-
744	747 R1370	0.00	0.00 1		00000000 Water purveyor has been contacted.					
732	735 R2116	0.00	0.00 0		0000000					
66	66 C0227	19.00	0.00 1		####### Water purveyor has been contacted.	User has been contacted.		Questionaire is on file.		Meets 10-year rule.
856	860 C1091	0.00	0.00 1		00000000 Water purveyor has been contacted.	User has been contacted.				
220	220 R0677	19.00	0.00 3		0000000		HYA Feasibility Study Report.			
333	335 R1300	0.00	0.00 3		00000000 Water purveyor has been contacted.					
564	567 R1431	0.00	0.00 1		0000000					
8	8 C0015	18.00	0.00 2		####### Water purveyor has been contacted.	User has been contacted.		Questionaire is on file.		Meets 10-year rule.
25	25 C0053	18.00	0.00 2		####### Water purveyor has been contacted.	User has been contacted.		Questionaire is on file.		Meets 10-year rule.
146	146 R0413	18.00	0.00 1		00000000 Water purveyor has been contacted.	User has been contacted.	From User.	Questionaire is on file.		Meets 10-year rule.
189	189 R0700	18.00	0.00 1	12/31/95	00000000 Water purveyor has been contacted.	User has been contacted.	LAUSD			Meets 10-year rule.
582	585 R1417	0.00	0.00 1		0000000					
580	583 R1430	0.00	0.00 1		0000000					
772	775 R2201	0.00	7.00 0		00000000 Water purveyor has been contacted.		Demand data not available.			
57	57 C0112	17.00	0.00 1		00000000 Water purveyor has been contacted.	User has been contacted.		Questionaire is on file.		Meets 10-year rule.
71	71 C0235	17.00	0.00 1		####### Water purveyor has been contacted.	User has been contacted.		Questionaire is on file.		Meets 10-year rule.
853	857 C1088	0.00	0.00 1		00000000 Water purveyor has been contacted.	User has been contacted.	From Water Utility.			
134	134 R0330	17.00	0.00 1		00000000 Water purveyor has been contacted.	User has been contacted.	Based on acreage.			Meets 10-year rule.
754	757 R0676	17.00	0.00 3		0000000					
24	24 C0052	16.00	0.00 2		####### Water purveyor has been contacted.	User has been contacted.		Questionaire is on file.		Meets 10-year rule.
41	41 C0087	14.00	0.00 2		####### Water purveyor has been contacted.	User has been contacted.		Questionaire is on file.		Meets 10-year rule.
888	892 C2007	0.00	0.00 0		00000000 Water purveyor has been contacted.	User has been contacted.				
892	896 C2011	0.00	0.00 0		00000000 Water purveyor has been contacted.	User has been contacted.				
138	138 R0370	8.00	0.00 1		######## Water purveyor has been contacted.	User has been contacted.		0 " ' "		Meets 10-year rule.
272	274 R1204	16.00	0.00 1		00000000 Water purveyor has been contacted.	User has been contacted.		Questionaire is on file.		Does not meet 10-year rule.
594	597 R1439	0.00	0.00 1		0000000					
631	634 R2015	0.00	0.00 0		0000000					
633	636 R2017	0.00	0.00 0		0000000					
54	54 C0109	15.00	0.00 1		######################################	lleer bee been contacted		Overtionaire is an file		Manta 10 year mile
64 99	64 C0206	15.00 15.00	0.00 1		######## Water purveyor has been contacted.	User has been contacted.		Questionaire is on file.		Meets 10-year rule.
103	99 C1006 103 C1077	15.00	0.00 2		####### Water purveyor has been contacted.	User has been contacted.		Questionaire is on file. Questionaire is on file.		Meets 10-year rule.
857	861 C1092	0.00	0.00 1 0.00 1		00000000 Water purveyor has been contacted.	User has been contacted. User has been contacted.		Questionaire is on file.		Meets 10-year rule.
858	862 C1093	0.00	0.00 1		00000000 Water purveyor has been contacted. 00000000 Water purveyor has been contacted.	User has been contacted.				
	201 R0770	15.00	0.00 1	9/30/95	00000000 Water purveyor has been contacted.	User has been contacted.	HYA Feasibility Study Report.			
201 182	182 R0790	15.00	0.00 1	9/30/93	00000000 Water purveyor has been contacted.	User has been contacted.	HYA Feasibility Study Report.			
211	211 R0821	15.00	0.00 1		00000000 Water purveyor has been contacted.	טשבו וומש שבכוו טטוונמטנפע.	TIA I casibility Study Report.			
531	534 R0822	15.00	0.00 1		00000000 Water purveyor has been contacted.					
543	546 R0947	15.00	0.00 1		00000000 Water purveyor has been contacted.	User has been contacted.	HYA Feasibility Study Report.			
544	547 R0949	15.00	0.00 1		######## Water purveyor has been contacted.	User has been contacted.	HYA Feasibility Study Report.	Questionaire is on file.		Meets 10-year rule.
542	545 R0955	15.00	0.00 2		00000000 Water purveyor has been contacted.	User has been contacted.	HYA Feasibility Study Report.	gassionant is on ille.		mooto to your rule.
549	552 R0965	15.00	0.00 0	12/31/95		To has been contacted.	From Water Utility.			Meets 10-year rule.
		. 5.00	2.000		The state of the s					j

User	User	FUTURE	IRRIG							
Pro.	Pro. ID NAME	AFY	ACRES SER Don	n Pro Date	ACT Date CNTCT_PURV	CNTCT_USER	DATA_SOURC	QUESTIONAR	WELL	TENYR_RULE
243	243 R0969	15.00	0.00 1		0000000 Water purveyor has been contacted.		HYA Feasibility Study Report.			
918	250 R1000	15.00	0.00 1		0000000 Water purveyor has been contacted.	User has been contacted.		Questionaire is on file.		Meets 10-year rule.
273	275 R1205	15.00	0.00 3		0000000		HYA Estimation			
278	280 R1213	15.00	0.00 1		####### Water purveyor has been contacted.	User has been contacted.				Meets 10-year rule.
338	340 R1307	0.00	0.00 3		00000000 Water purveyor has been contacted.		From Water Utility.			
600	603 R1319	0.00	0.00 3		0000000					
763	766 R1375	0.00	0.00 3		0000000					
731	734 R2115	0.00	0.00 0		0000000					
27	27 C0057	14.00	0.00 2		####### Water purveyor has been contacted.	User has been contacted.		Questionaire is on file.		Meets 10-year rule.
53	53 C0108	14.00	0.00 2		####### Water purveyor has been contacted.	User has been contacted.		Questionaire is on file.		Meets 10-year rule.
62	62 C0204	14.00	0.00 1		####### Water purveyor has been contacted.	User has been contacted.		Questionaire is on file.		Meets 10-year rule.
868	872 C0520	0.00	0.00 1	8/29/95	00000000 Water purveyor has been contacted.					
864	868 C1099	0.00	0.00 1		00000000 Water purveyor has been contacted.	User has been contacted.				
114	114 R0150	14.00	0.00 0		00000000 Water purveyor has been contacted.	User has been contacted.				Does not meet 10-year rule.
347	349 R1322	45.00	0.00 1		0000000		From Water Utility.			
593	596 R1423	0.00	0.00 1		0000000					
728	731 R2112	0.00	0.00 0		0000000					
730	733 R2114	0.00	0.00 0		0000000					
44	44 C0094	13.00	0.00 3		00000000 Water purveyor has been contacted.	User has been contacted.		Questionaire is on file.	Uses private well water.	Does not meet 10-year rule.
60	60 C0127	0.00	0.00 3		####### Water purveyor has been contacted.	User has been contacted.		Questionaire is on file.		Meets 10-year rule.
867	871 C0462	0.00	0.00 1		####### Water purveyor has been contacted.					
271	273 R1203	13.00	0.00 1		####### Water purveyor has been contacted.	User has been contacted.		Questionaire is on file.		Meets 10-year rule.
334	336 R1301	0.00	0.00 3		00000000 Water purveyor has been contacted.		From Water Utility.			
756	759 R1364	0.00	0.00 1		00000000 Water purveyor has been contacted.					
584	587 R1416	0.00	0.00 1		0000000					
683	686 R2067	0.00	0.00 0		0000000					
4	4 C0009	12.00	0.00 1	11/29/95	. ,	User has been contacted.		Questionaire is on file.		Meets 10-year rule.
22	22 C0050	12.00	0.00 2		####### Water purveyor has been contacted.	User has been contacted.		Questionaire is on file.		Meets 10-year rule.
73	73 C0237	12.00	0.00 1		####### Water purveyor has been contacted.	User has been contacted.		Questionaire is on file.		Meets 10-year rule.
101	101 C1008	12.00	0.00 2		####### Water purveyor has been contacted.	User has been contacted.		Questionaire is on file.		Meets 10-year rule.
104	104 C1078	12.00	0.00 2		####### Water purveyor has been contacted.	User has been contacted.		Questionaire is on file.		Meets 10-year rule.
106	106 C1080	12.00	0.00 2		######## Water purveyor has been contacted.	User has been contacted.		Questionaire is on file.		Meets 10-year rule.
854	858 C1089	0.00	0.00 1		00000000 Water purveyor has been contacted.	User has been contacted.				
130	130 R0300	12.00	0.00 1		####### Water purveyor has been contacted.	User has been contacted.	Based on acreage.			Meets 10-year rule.
329	331 R1296	0.00	0.00 3		00000000 Water purveyor has been contacted.		From Water Utility.			
348	350 R1323	41.00	0.00 1		0000000		From Water Utility.			
742	745 R1353	0.00	0.00 1		0000000					
590	593 R1418	0.00	0.00 1		0000000					
575	578 R1428	0.00	0.00 1		0000000					
599	602 R1441	0.00	0.00 1		0000000					
586	589 R1442	0.00	0.00 1		0000000					
729	732 R2113	0.00	0.00 0		0000000		Daniela data a at avallable			
773	776 R2202	0.00	4.80 0		00000000 Water purveyor has been contacted.		Demand data not available.			
690	693 R2074	0.00	0.00 0		00000000	Heenbee been soutested				
862	866 C1097	0.00	0.00 1		00000000 Water purveyor has been contacted.	User has been contacted.				
863	867 C1098	0.00	0.00 1	0/20/05	00000000 Water purveyor has been contacted.	User has been contacted.		Ougationaire is an file		Mosto 10 year mile
163	163 R0570	11.00	0.00 1	8/29/95	00000000 Water purveyor has been contacted.	User has been contacted.	HVA Eggsibility Study Danad	Questionaire is on file.		Meets 10-year rule.
237	237 R0664	11.00	0.00 3		00000000 Water purveyor has been contacted.	Hear has been contacted	HYA Feasibility Study Report.	Ougotionaire is an file	Lloop private well weter	Door not most 40 year rule
193	193 R0720 717 R2098	0.00	0.00 3		00000000 Water purveyor has been contacted. 00000000	User has been contacted.		Questionaire is on file.	oses private well water.	Does not meet 10-year rule.
714 733	717 R2098 736 R2117	0.00	0.00 0 0.00 0		00000000					
	626 R2007	0.00	0.00 0		00000000					
623	020 R2007	0.00	0.00 0		0000000					

Part	User	User	FUTURE I	RRIG							
12 12 12 13 13 13 13 13	Pro.	Pro. ID NAME	AFY A	ACRES SEF	R Dom Pro Date	ACT Date CNTCT PURV	CNTCT USER	DATA SOURC	QUESTIONAR	WELL	TENYR RULE
O COUNTY	609	612 R1275	0.00	0.00 3		-	_	_			_
38 00075 1000 0.00 0		0 C0043	10.00	0.00 2		0000000					
38 00075 1000 0.00 0	34	34 C0067	10.00	0.00 2		####### Water purveyor has been contacted.	User has been contacted.		Questionaire is on file.		Meets 10-year rule.
49 C0104 1,000 0,000 1	38	38 C0075	10.00	0.00 2		· · · ·	User has been contacted.		Questionaire is on file.		•
To Could 10,00			10.00			· · · ·	User has been contacted.		Questionaire is on file.		
94 CT CT CT CT CT CT CT CT						· · · ·					•
105 C1079 100 00 00 00 2						· · · ·					
107 C1	105	105 C1079	10.00			• • •	User has been contacted.		Questionaire is on file.		•
Mest 10						• • •			Questionaire is on file.		•
898 C1094	849	853 C1085	0.00			• •	User has been contacted.	From Water Utility.			•
203 R0882	859	863 C1094	0.00			· · · ·		•			•
323 R1282		203 R0682	0.00			· · · ·					Meets 10-year rule.
770 770 774 722 727		323 R1282	0.00			• • •					•
Sept		770 R1356	0.00			· · · ·					
72	588	591 R1440	0.00								
724 727 R2108		774 R2200	0.00					Demand data not available.			
2 2 2 2 2 2 2 2 2 2	724	727 R2108	0.00								
Method M	2	2 C0007	9.00			####### Water purveyor has been contacted.	User has been contacted.		Questionaire is on file.		Meets 10-year rule.
93 93 71000 9.0	85	85 C0266	9.00	0.00 2		####### Water purveyor has been contacted.	User has been contacted.		Questionaire is on file.		
119 119 R0200 9.00 0.00 0 0.0000000 Water purveyor has been contacted. User has been conta	93	93 C1000	9.00	0.00 2		####### Water purveyor has been contacted.	User has been contacted.		Questionaire is on file.		
131 313 R0320 9.00 0.00 1 00000000 Mater purveyor has been contacted. User has been co	119	119 R0200	9.00	0.00 0		· · · ·	User has been contacted.				Does not meet 10-year rule.
347 R1320 29.00 0.00 0.00 0.0000000 From Water Utility.	133	133 R0320	9.00	0.00 1		• • •	User has been contacted.	Based on acreage.			•
720 723 R-214 0.00 0.00 0.00000000000000000000	345	347 R1320	29.00	0.00 1				From Water Utility.			•
740 743 R-21-24 0.00 0.00 0.00 0.0000000 0.00 0.00000000	685	688 R2069	0.00	0.00 0		0000000		•			
88 88 Co43 9 8.00 0.00 0.00 0.0000000 Water purveyor has been contacted. User has be	720	723 R2104	0.00	0.00 0		0000000					
112 112 R0130 8.00 0.00 0 0.0000000 0.0000000 0.0000000 0.0000000 0.0000000 0.0000000 0.0000000 0.0000000 0.00000000	740	743 R2124	0.00	0.00 0		0000000					
256 257 R1052 1.00 0.00 1 0.0000000 0.0000000000	88	88 C0439	8.00	0.00 1		00000000 Water purveyor has been contacted.	User has been contacted.		Questionaire is on file.		Meets 10-year rule.
270 272 R1202 8.00 0.00 3 0.0000000 0.0000000 0.0000000 0.0000000 0.0000000 0.0000000 0.0000000 0.00000000	112	112 R0130	8.00	0.00 0		00000000 Water purveyor has been contacted.	User has been contacted.				Does not meet 10-year rule.
310 312 R1250 8.00 0.00 0 0 1 0.0000000 Water purveyor has been contacted. User has been contacted. From Water Utility. From Water Utility	256	257 R1052	1.00	0.00 1		00000000 Water purveyor has been contacted.	User has been contacted.	From User.			Meets 10-year rule.
311 313 R1251 8.00 0.00 0.00 1 0.0000000 Water purveyor has been contacted. From Water Utility.	270	272 R1202	8.00	0.00 3		0000000		Based on acreage.			
770 773 R1357 0.00 0.00 1 0.0000000 Water purveyor has been contacted. 759 762 R1359 0.00 0.00 1 0.0000000 Water purveyor has been contacted. 688 611 R1274 0.00 0.00 0 0.00 0 0.0000000 657 660 R2041 0.00 0.00 0 0.0000000 0.0000000 813 816 C0102 2.00 0.00 1 ######## Water purveyor has been contacted. User has been contacted. Questionaire is on file. Meets 10-year rule. 61 61 C0201 7.00 0.00 2 ######## Water purveyor has been contacted. User has been contacted. Questionaire is on file. Meets 10-year rule. 109 109 R0100 7.00 0.00 2 ####################################	310	312 R1250	8.00	0.00 0	1	00000000 Water purveyor has been contacted.	User has been contacted.	From Water Utility.			Does not meet 10-year rule.
759 762 R1359 0.00 0.00 1 00000000 Water purveyor has been contacted. 608 611 R1274 0.00 0.00 0.00 0.0000000 677 R2058 0.00 0.00 0.0000000 0.0000000 813 816 C0102 2.00 0.00 1 ####### Water purveyor has been contacted. User has been contacted. Questionaire is on file. Meets 10-year rule. 58 58 C0113 7.00 0.00 2 ######## Water purveyor has been contacted. User has been contacted. Questionaire is on file. Meets 10-year rule. 61 61 C0201 7.00 0.00 2 ############ Water purveyor has been contacted. User has been contacted. Questionaire is on file. Meets 10-year rule. 111 111 R0120 7.00 0.00 0 0.0000000 Water purveyor has been contacted. User has been contacted. SL list. Meets 10-year rule. 159 159 R0521 0.00 0.00 1 8/30/95 ####################################	311	313 R1251	8.00	0.00 3	1	00000000 Water purveyor has been contacted.		From Water Utility.			
608 611 R1274 0.00 0.00 3 00000000 00000000000000000	770	773 R1357	0.00	0.00 1		00000000 Water purveyor has been contacted.					
657 660 R2041 0.00 0.00 0.00 00000000 000000000 000000000 User has been contacted. Questionaire is on file. Meets 10-year rule. 813 816 C0102 2.00 0.00 0 0.00 1 ######## Water purveyor has been contacted. User has been contacted. Questionaire is on file. Meets 10-year rule. 58 58 C0113 7.00 0.00 2 ######## Water purveyor has been contacted. User has been contacted. Questionaire is on file. Meets 10-year rule. 109 109 R0100 7.00 0.00 2 ######## Water purveyor has been contacted. User has been contacted. Questionaire is on file. Meets 10-year rule. 111 111 R0120 7.00 0.00 0 00000000 Water purveyor has been contacted. User has been contacted. <	759	762 R1359	0.00	0.00 1		00000000 Water purveyor has been contacted.					
674 677 R2058 0.00 0.00 0 0000000 0000000000000000	608	611 R1274	0.00	0.00 3		0000000					
813 816 C0102 2.00 0.00 1 ######## Water purveyor has been contacted. User has been contacted. Questionaire is on file. Meets 10-year rule. 68 58 C0113 7.00 0.00 2 ######## Water purveyor has been contacted. User has been contacted. Questionaire is on file. Meets 10-year rule. 61 61 C0201 7.00 0.00 2 ######## Water purveyor has been contacted. User has been contacted. Questionaire is on file. Meets 10-year rule. 109 R0100 7.00 0.00 0 00000000 Water purveyor has been contacted. User has been contacted. User has been contacted. User has been contacted. User has been contacted. Does not meet 10-year rule. 135 135 R0340 7.00 0.00 1 8/30/95 ######## Water purveyor has been contacted. User has been contacted. ASL list. Meets 10-year rule. 159 159 R0521 0.00 0.00 1 00000000 ######## Water purveyor has been contacted. User has been contacted. From User. From User. 712 715 R2096 0.00 0.00 0 00000000 Weets 10-year rule. User has been co	657	660 R2041	0.00	0.00 0		0000000					
58 58 C0113 7.00 0.00 2 ####### Water purveyor has been contacted. User has been contacted. Questionaire is on file. Meets 10-year rule. 61 61 C0201 7.00 0.00 2 ####### Water purveyor has been contacted. User has been contacted.<			0.00			0000000					
61 61 C0201 7.00 0.00 2 ####### Water purveyor has been contacted. User has been contact						• •	User has been contacted.				<u> </u>
109 109 R0100 7.00 0.00 0 0000000 Water purveyor has been contacted. User has been conta	58					· · · ·					•
111						• • •			Questionaire is on file.		
135 R0340 7.00 0.00 1 0000000 Water purveyor has been contacted. User has been contacted. ASL list. Meets 10-year rule. 159 R0521 0.00 0.00 1 8/30/95 ####### Water purveyor has been contacted. User has been contacted. From User. 573 576 R1400 0.00 0.00 1 00000000 712 715 R2096 0.00 0.00 0.00 0 00000000 716 719 R2100 0.00 0.00 0 00000000 632 635 R2016 0.00 0.00 0 00000000 655 658 R2039 0.00 0.00 0 0000000 1 1 C0006 6.00 0.00 2 ######## Water purveyor has been contacted. User has been contacted. User has been contacted. ASL list. 1 1 C0006 6.00 0.00 1 00000000 ######### Water purveyor has been contacted. User has been contacted. Questionaire is on file. Meets 10-year rule. 1 1 C0006 6.00 0.00 2 ######## Water purveyor has been contacted. User has been contacted. User has been contacted. User has been contacted. User has been contacted. Questionaire is on file. Meets 10-year rule.						• •					•
159 159 R0521 0.00 0.00 1 8/30/95 ####### Water purveyor has been contacted. User has been contacted. From User. 573 576 R1400 0.00 0.00 1 00000000 712 715 R2096 0.00 0.00 0 00000000 716 719 R2100 0.00 0.00 0 00000000 632 635 R2016 0.00 0.00 0 00000000 655 658 R2039 0.00 0.00 0 00000000 1 1 C0006 6.00 0.00 2 ####### Water purveyor has been contacted. User has been contacted. User has been contacted. Questionaire is on file. Meets 10-year rule. 108 108 C1082 5.70 0.00 2 ######## Water purveyor has been contacted. User has been contacted. User has been contacted. User has been contacted. Questionaire is on file. Meets 10-year rule.						• •					•
573 576 R1400 0.00 0.00 1 00000000 712 715 R2096 0.00 0.00 0 00000000 716 719 R2100 0.00 0.00 0 00000000 632 635 R2016 0.00 0.00 0 00000000 655 658 R2039 0.00 0.00 0 00000000 1 1 C0006 6.00 0.00 2 ####### Water purveyor has been contacted. User has been contacted. 108 108 C1082 5.70 0.00 2 ####### Water purveyor has been contacted. User has been contacted. Questionaire is on file. Meets 10-year rule.											•
712 715 R2096 0.00 0.00 0 0000000 0000000000000000					8/30/95		User has been contacted.	From User.			Meets 10-year rule.
716 719 R2100 0.00 0.00 0 00000000 00000000000000											
632 635 R2016 0.00 0.00 0 00000000 000000000000000											
655 658 R2039 0.00 0.00 0 00000000 1 1 C0006 6.00 0.00 2 ####### Water purveyor has been contacted. User has been contacted. User has been contacted. Questionaire is on file. Meets 10-year rule. 108 108 C1082 5.70 0.00 2 ####### Water purveyor has been contacted. User has been contacted. Questionaire is on file. Meets 10-year rule.											
1 1 C0006 6.00 0.00 2 ######## Water purveyor has been contacted. User has been contacted. Questionaire is on file. Meets 10-year rule. 108 108 C1082 5.70 0.00 2 ######## Water purveyor has been contacted. User has been contacted. Questionaire is on file. Meets 10-year rule.											
108 108 C1082 5.70 0.00 2 ####### Water purveyor has been contacted. User has been contacted. Questionaire is on file. Meets 10-year rule.	655										
· · ·	1					· · · ·					<u> </u>
110 110 R0110 6.00 0.00 0 00000000 Water purveyor has been contacted. User has been contacted. Does not meet 10-year rule.						· · · ·			Questionaire is on file.		•
	110	110 R0110	6.00	0.00 0		00000000 Water purveyor has been contacted.	User has been contacted.				Does not meet 10-year rule.

User	User	FUTURE	IRRIG								
Pro.	Pro. ID NAME	AFY	ACRES SI	ER Dor	m Pro Date	ACT Date CNTCT_PURV	CNTCT_USER	DATA_SOURC	QUESTIONAR	WELL	TENYR_RULE
137	137 R0360	6.00	0.00 1			####### Water purveyor has been contacted.	User has been contacted.	Based on acreage.			Meets 10-year rule.
231	231 R0665	6.00	0.00 1			00000000 Water purveyor has been contacted.		HYA Feasibility Study Report.			
206	206 R0800	6.00	0.00 1		12/31/95	0000000	User has been contacted.				Meets 10-year rule.
254	255 R1039	1.00	0.00 1			####### Water purveyor has been contacted.	User has been contacted.	From User.			Meets 10-year rule.
315	317 R1269	0.00		1		00000000 Water purveyor has been contacted.		From Water Utility.			
320	322 R1280	0.00		1		00000000 Water purveyor has been contacted.		From Water Utility.			
337	339 R1306	0.00		1		00000000 Water purveyor has been contacted.		From Water Utility.			
751	754 R1358	0.00				00000000 Water purveyor has been contacted.					
761	764 R1363	0.00				00000000 Water purveyor has been contacted.					
663	666 R2047	0.00				0000000					
680	683 R2064	0.00				0000000					
695	698 R2079	0.00				0000000					
719	722 R2103	0.00				0000000					
736	739 R2120	0.00				0000000					
617	620 R2001	0.00				0000000					
666	669 R2050	0.00				0000000					
650	653 R2034	0.00				0000000					
613	616 R1281	0.00				0000000					
614	617 R1294	0.00				0000000					
0	0 C0044	5.00				0000000	Handra bankan sastastad				Manta 40 am an mila
902	906 C2015	0.00				######## Water purveyor has been contacted.	User has been contacted.				Meets 10-year rule.
113	113 R0140	5.00				00000000 Water purveyor has been contacted.	User has been contacted.	Daned on access			Does not meet 10-year rule.
141	141 R0390	5.00				00000000 Water purveyor has been contacted.	User has been contacted.	Based on acreage.	Overstiensies is an file		Meets 10-year rule.
162	162 R0525	5.00				00000000 Water purveyor has been contacted.	User has been contacted.		Questionaire is on file.		Does not meet 10-year rule.
540	543 R0953	5.00				00000000 Water purveyor has been contacted.	Hear has been contacted		Ougationaire is an file		Doos not most 10 year rule
246	246 R0974	5.00				00000000 Water purveyor has been contacted.	User has been contacted.		Questionaire is on file.		Does not meet 10-year rule.
260 276	261 R1074 278 R1208	5.00 5.00			8/29/95	00000000 Water purveyor has been contacted.	User has been contacted. User has been contacted.		Questionaire is on file.		Does not meet 10-year rule.
312	314 R1252	5.00		1	0/29/90	00000000 Water purveyor has been contacted. 00000000 Water purveyor has been contacted.	Oser has been contacted.	From Water Utility.	Questionaire is on file.		Does not meet 10-year rule.
314	316 R1254	5.00		1		00000000 Water purveyor has been contacted.		From Water Utility.			
679	682 R2063	0.00		1		00000000 Water purveyor has been contacted.		From Water Othity.			
681	684 R2065	0.00				0000000					
734	737 R2118	0.00				0000000					
739	742 R2113	0.00				0000000					
622	625 R2006	0.00				0000000					
620	623 R2004	0.00				0000000					
626	629 R2010					0000000					
735	738 R2119					0000000					
47	47 C0101	4.00				######## Water purveyor has been contacted.	User has been contacted.		Questionaire is on file.		Meets 10-year rule.
48	48 C0103					######## Water purveyor has been contacted.	User has been contacted.		Questionaire is on file.		Meets 10-year rule.
95	95 C1002					######## Water purveyor has been contacted.	User has been contacted.		Questionaire is on file.		Meets 10-year rule.
96	96 C1003					######## Water purveyor has been contacted.	User has been contacted.		Questionaire is on file.		Meets 10-year rule.
97	97 C1004	4.00				00000000 Water purveyor has been contacted.	User has been contacted.		Questionaire is on file.		Meets 10-year rule.
142	142 R0400					00000000 Water purveyor has been contacted.	User has been contacted.				Meets 10-year rule.
233	233 R0950	4.00			12/31/95		User has been contacted.	HYA Estimation.			Meets 10-year rule.
704	707 R2088	0.00				0000000					-
717	720 R2101	0.00				0000000					
721	724 R2105	0.00				0000000					
618	621 R2002	0.00				0000000					
646	649 R2030	0.00	0.00 0			0000000					
723	726 R2107	0.00	0.00 0			0000000					
684	687 R2068	0.00	0.00 0			0000000					

User	User	FUTURE	IRRIG						
Pro.	Pro. ID NAME		ACRES SER Dom Pro Date	ACT Date CNTCT_PURV	CNTCT_USER	DATA_SOURC	QUESTIONAR	WELL	TENYR_RULE
711	714 R2095	0.00	0.00 0	00000000	_	_			_
741	744 R2125	0.00	0.00 0	0000000					
670	673 R2054	0.00	0.00 0	0000000					
691	694 R2075		0.00 0	0000000					
718	721 R2102		0.00 0	0000000					
692	695 R2076		0.00 0	0000000					
643	646 R2027	0.00	0.00 0	0000000					
12	12 C0022		0.00 3	00000000 Water purveyor has been contacted.	User has been contacted.		Questionaire is on file.		Meets 10-year rule.
865	869 C1100		0.00 1	00000000 Water purveyor has been contacted.	User has been contacted.				,
145	145 R0412		0.00 0	00000000 Water purveyor has been contacted.			Questionaire is on file.		Meets 10-year rule.
261	262 R1080		0.00 0	00000000 Water purveyor has been contacted.	User has been contacted.				Does not meet 10-year rule.
267	269 R1107	3.00	0.00 0	00000000 Water purveyor has been contacted.					Does not meet 10-year rule.
750	753 R1360		0.00 1	00000000 Water purveyor has been contacted.					
653	656 R2037		0.00 0	00000000					
700	703 R2084		0.00 0	0000000					
708	711 R2092		0.00 0	0000000					
658	661 R2042		0.00 0	0000000					
621	624 R2005		0.00 0	0000000					
656	659 R2040		0.00 0	0000000					
715	718 R2099		0.00 0	0000000					
629	632 R2013		0.00 0	0000000					
639	642 R2023		0.00 0	0000000					
722	725 R2106		0.00 0	0000000					
619	622 R2003		0.00 0	0000000					
642	645 R2026		0.00 0	0000000					
627	630 R2011		0.00 0	0000000					
641	644 R2025		0.00 0	0000000					
638	641 R2022		0.00 0	0000000					
671	674 R2055		0.00 0	0000000					
705	708 R2089		0.00 0	0000000					
636	639 R2020		0.00 0	0000000					
637	640 R2021	0.00	0.00 0	0000000					
640	643 R2024	0.00	0.00 0	0000000					
644	647 R2028		0.00 0	0000000					
654	657 R2038		0.00 0	0000000					
725	728 R2109		0.00 0	0000000					
625	628 R2009		0.00 0	0000000					
668	671 R2052		0.00 0	0000000					
673	676 R2057	0.00	0.00 0	0000000					
689	692 R2073		0.00 3	00000000 Water purveyor has been contacted.					
616	619 R2000		0.00 0	0000000					
628	631 R2012		0.00 0	0000000					
645	648 R2029		0.00 0	0000000					
647	650 R2031		0.00 0	0000000					
7	7 C0014		0.00 2	######## Water purveyor has been contacted.	User has been contacted.		Questionaire is on file.		Meets 10-year rule.
115	115 R0160		0.00 0	00000000 Water purveyor has been contacted.	User has been contacted.				Does not meet 10-year rule.
116	116 R0170		0.00 0	00000000 Water purveyor has been contacted.	User has been contacted.				Does not meet 10-year rule.
117	117 R0180		0.00 0	00000000 Water purveyor has been contacted.	User has been contacted.				Does not meet 10-year rule.
126	126 R0264		0.00 1	00000000 Water parveyer has been contacted.	223. 1.00 20011 001100100.				
144	144 R0410		0.00 1	00000000 Water purveyor has been contacted.	User has been contacted.	HYA Estimation.			Meets 10-year rule.
238	238 R0630		0.00 1	00000000 Water purveyor has been contacted.		From User.	Questionaire is on file.		Meets 10-year rule.
247	247 R0976		0.00 1	00000000 Water purveyor has been contacted.	User has been contacted.		Questionaire is on file.		Meets 10-year rule.
	1.0070	2.00		Titition participation and book confidence.					

User	User	FUTURE	IRRIG							
	Pro. ID NAME			R Dom Pro Date	ACT Date CNTCT PURV	CNTCT_USER	DATA_SOURC	QUESTIONAR	WELL	TENYR RULE
255	256 R1040		0.00 1		00000000 Water purveyor has been contacted.	User has been contacted.	From User.			Meets 10-year rule.
258	259 R1065	2.00	0.00 1		00000000 Water purveyor has been contacted.		From User.			,
630	633 R2014	0.00	0.00 0		00000000					
661	664 R2045		0.00 0		0000000					
667	670 R2051	0.00	0.00 0		0000000					
682	685 R2066	0.00	0.00 0		0000000					
693	696 R2077	0.00	0.00 0		0000000					
703	706 R2087	0.00	0.00 0		0000000					
727	730 R2111	0.00	0.00 0		0000000					
0	0 C0096	1.00	0.00 2		0000000					
83	83 C0262	4.00	0.00 2		####### Water purveyor has been contacted.	User has been contacted.		Questionaire is on file.		Meets 10-year rule.
91	91 C0508	1.00	0.00 1		00000000 Water purveyor has been contacted.	User has been contacted.		Questionaire is on file.		Meets 10-year rule.
871	875 C1101	0.00	0.00 1	8/29/95	00000000 Water purveyor has been contacted.	User has been contacted.				,
872	876 C1102	0.00	0.00 1	8/29/95	00000000 Water purveyor has been contacted.	User has been contacted.				
884	888 C2003	0.00	0.00 0		00000000 Water purveyor has been contacted	User has been contacted.				
885	889 C2004	0.00	0.00 0		00000000					
886	890 C2005	0.00	0.00 0		00000000 Water purveyor has been contacted.	User has been contacted.				
887	891 C2006	0.00	0.00 0		00000000 Water purveyor has been contacted.	User has been contacted.				
889	893 C2008	0.00	0.00 0		00000000 Water purveyor has been contacted.	User has been contacted.				
890	894 C2009	0.00	0.00 0		00000000 Water purveyor has been contacted.	User has been contacted.				
891	895 C2010	0.00	0.00 0		00000000 Water purveyor has been contacted.	User has been contacted.				
893	897 C2012	0.00	0.00 0		00000000 Water purveyor has been contacted.	User has been contacted.				
894	898 C2013	0.00	0.00 0		00000000 Water purveyor has been contacted.	User has been contacted.				
895	899 C2014	0.00	0.00 0		00000000 Water purveyor has been contacted.	User has been contacted.				
118	118 R0190	1.00	0.00 0		00000000 Water purveyor has been contacted.	User has been contacted.				Does not meet 10-year rule.
125	125 R0263	1.00	0.00 1		00000000					ŕ
149	149 R0421	0.00	0.00 3		00000000 Water purveyor has been contacted.	User has been contacted.	Based on acreage.			Meets 10-year rule.
152	152 R0429	1.00	0.00 0		00000000 Water purveyor has been contacted.		G	Questionaire is on file.		Does not meet 10-year rule.
155	155 R0500	1.00	0.00 1		00000000	User has been contacted.	HYA Estimation.			Meets 10-year rule.
160	160 R0523	1.00	0.00 0		00000000 Water purveyor has been contacted.	User has been contacted.		Questionaire is on file.		Does not meet 10-year rule.
161	161 R0524	1.00	0.00 0		00000000 Water purveyor has been contacted.	User has been contacted.		Questionaire is on file.		Does not meet 10-year rule.
164	164 R0600	1.00	0.00 0		0000000 Water purveyor has been contacted.	User has been contacted.				Does not meet 10-year rule.
257	258 R1061	0.00	0.00 0		00000000 Water purveyor has been contacted.	User has been contacted.				Does not meet 10-year rule.
816	819 R1456	0.00	0.00 0		0000000 Water purveyor has been contacted.	User has been contacted.				Meets 10-year rule.
634	637 R2018	0.00	0.00 0		0000000					-
635	638 R2019	0.00	0.00 0		0000000					
648	651 R2032	0.00	0.00 0		0000000					
660	663 R2044	0.00	0.00 0		0000000					
662	665 R2046	0.00	0.00 0		0000000					
672	675 R2056	0.00	0.00 0		0000000					
699	702 R2083	0.00	0.00 0		0000000					
710	713 R2094	0.00	0.00 0		0000000					
713	716 R2097	0.00	0.00 0		0000000					
737	740 R2121	0.00	0.00 0		0000000					
774	777 R2203	0.00	0.00 0		00000000 Water purveyor has been contacted.		Demand data not available.			
775	778 R2204	0.00	0.00 0		00000000 Water purveyor has been contacted.		Demand data not available.			
776	779 R2205	0.00	0.00 0		00000000 Water purveyor has been contacted.		Demand data not available.			
777	780 R2206	0.00	0.00 0		00000000 Water purveyor has been contacted.		Demand data not available.			
778	781 R2207	0.00	0.00 0		00000000 Water purveyor has been contacted.		Demand data not available.			
779	782 R2208	0.00	0.00 0		00000000 Water purveyor has been contacted.		Demand data not available.			
780	783 R2209		0.00 0		00000000 Water purveyor has been contacted.		Demand data not available.			
781	784 R2210	0.00	0.00 0		00000000 Water purveyor has been contacted.		Demand data not available.			

User	User	FUTURE	IRRIG							
Pro. F	Pro. ID NAME	AFY	ACRES SER Dom I	Pro Date	ACT Date CNTCT_PURV	CNTCT_USER	DATA_SOURC	QUESTIONAR	WELL	TENYR_RULE
782	785 R2212		0.00 0		00000000 Water purveyor has been contacted.		Demand data not available.			
783	786 R2213	0.00	0.00 0		00000000 Water purveyor has been contacted.		Demand data not available.			
784	787 R2214	0.00	0.00 0		00000000 Water purveyor has been contacted.		Demand data not available.			
785	788 R2215	0.00	0.00 0		00000000 Water purveyor has been contacted.		Demand data not available.			
786	789 R2216	0.00	0.00 0		00000000 Water purveyor has been contacted.		Demand data not available.			
787	790 R2217	0.00	0.00 0		00000000 Water purveyor has been contacted.		Demand data not available.			
788	791 R2218	0.00	0.00 0		00000000 Water purveyor has been contacted.		Demand data not available.			
790	793 R2222	0.00	0.00 0		00000000 Water purveyor has been contacted.		Demand data not available.			
791 700	794 R2223	0.00	0.00 0		00000000 Water purveyor has been contacted.		Demand data not available.			
792	795 R2224	0.00	0.00 0		00000000 Water purveyor has been contacted.		Demand data not available.			
793	796 R2225	0.00	0.00 0		00000000 Water purveyor has been contacted.		Demand data not available.			
794 795	797 R2226	0.00 0.00	0.00 0		00000000 Water purveyor has been contacted.		Demand data not available.			
795 796	798 R2227 799 R2228	0.00	0.00 0 0.00 0		00000000 Water purveyor has been contacted. 00000000 Water purveyor has been contacted.		Demand data not available. Demand data not available.			
817	820 R2232	0.00	0.00 0		00000000 Water purveyor has been contacted.		Demand data not available.			
818	821 R2233	0.00	0.00 0		00000000 Water purveyor has been contacted.		Demand data not available.			
819	822 R2234	0.00	0.00 0		00000000 Water purveyor has been contacted.		Demand data not available.			
820	823 R2235	0.00	0.00 0		00000000 Water purveyor has been contacted.		Demand data not available.			
821	824 R2236	0.00	0.00 0		00000000 Water purveyor has been contacted.		Demand data not available.			
822	825 R2237	0.00	0.00 0		00000000 Water purveyor has been contacted.		Demand data not available.			
823	826 R2239	0.00	0.00 0		00000000 Water purveyor has been contacted.		Demand data not available.			
824	827 R2240	0.00	0.00 0		0000000 Water purveyor has been contacted.		Demand data not available.			
825	828 R2241	0.00	0.00 0		00000000 Water purveyor has been contacted.		Demand data not available.			
826	829 R2242	0.00	0.00 0		00000000 Water purveyor has been contacted.		Demand data not available.			
827	830 R2243	0.00	0.00 0		00000000 Water purveyor has been contacted.		Demand data not available.			
828	831 R2244	0.00	0.00 0		00000000 Water purveyor has been contacted.		Demand data not available.			
829	832 R2245	0.00	0.00 0		00000000 Water purveyor has been contacted.		Demand data not available.			
830	833 R2246	0.00	0.00 0		00000000 Water purveyor has been contacted.		Demand data not available.			
35	35 C0069	600.00	0.00 1		00000000 Water purveyor has been contacted.	User has been contacted.		Questionaire is on file.		Meets 10-year rule.
0	0 C0095	0.00	0.00		0000000					
86	86 C0401	500.00	0.00 1		00000000 Water purveyor has been contacted.	User has been contacted.		Questionaire is on file.		Meets 10-year rule.
87	87 C0410	3.00	0.00 0		00000000 Water purveyor has been contacted.	User has been contacted.			Uses private well water.	Does not meet 10-year rule.
881	885 C0455	18.00	0.00 3		00000000 Water purveyor has been contacted.	User has been contacted.		Questionaire is on file.		Meets 10-year rule.
89	89 C0486	0.00			00000000 Water purveyor has been contacted.				Uses private well water.	Does not meet 10-year rule.
90	90 C0494	720.00	0.00 2		####### Water purveyor has been contacted.	User has been contacted.		Questionaire is on file.		Meets 10-year rule.
92	92 C0532	16.00	0.00 1		00000000 Water purveyor has been contacted.	User has been contacted.		Questionaire is on file.		Meets 10-year rule.
0	0 C0640	0.00	0.00		0000000					
0	0 C0644	0.00	0.00		0000000					
0	0 C0647	0.00	0.00		00000000	Lloor has been contacted		Ougationaire is an file		Mooto 10 year rule
98 102	98 C1005 102 C1009	10.00 20.00	0.00 1 0.00 2		0000000 Water purveyor has been contacted. ######## Water purveyor has been contacted.	User has been contacted. User has been contacted.		Questionaire is on file. Questionaire is on file.		Meets 10-year rule. Meets 10-year rule.
847	851 C1083	0.00		11/20/05	00000000 Water purveyor has been contacted.	User has been contacted.		Questionaire is on file.		weets 10-year rule.
848	852 C1084	0.00	0.00 1	11/23/33	00000000 Water purveyor has been contacted.	User has been contacted.	From Water Litility			Meets 10-year rule.
838	842 C2001	0.00	0.00 1		00000000 Water purveyor has been contacted.	Coor had been contacted.	. Tom Water Othicy.			mooto to your rule.
876	880 C2002	0.00	0.00 1		00000000 Water purveyor has been contacted	User has been contacted				
839	843 C2021	15.00	0.00 1		######## Water purveyor has been contacted.	User has been contacted.		Questionaire is on file.		Meets 10-year rule.
120	120 R0210	0.00	0.00 0		00000000 Water purveyor has been contacted.	User has been contacted.				Does not meet 10-year rule.
121	121 R0230	0.00	0.00 0		0000000 Water purveyor has been contacted.	User has been contacted.				Does not meet 10-year rule.
122	122 R0240	0.00	0.00 0		00000000 Water purveyor has been contacted.	User has been contacted.				Does not meet 10-year rule.
123	123 R0250	0.00	0.00 0		0000000 Water purveyor has been contacted.	User has been contacted.				Does not meet 10-year rule.
124	124 R0260	0.00	0.00 0		00000000 Water purveyor has been contacted.	User has been contacted.				Does not meet 10-year rule.
128	128 R0270	0.00	0.00 0		00000000 Water purveyor has been contacted.	User has been contacted.				Does not meet 10-year rule.
										-

User	User	FUTURE	IRRIG							
Pro.	Pro. ID NAME	AFY	ACRES SER Dom	Pro Date	ACT Date CNTCT_PURV	CNTCT_USER	DATA_SOURC	QUESTIONAR	WELL	TENYR_RULE
129	129 R0280	0.00	0.00 0		00000000 Water purveyor has been contacted.	User has been contacted.	_			Does not meet 10-year rule.
131	131 R0301	134.00	0.00 1		00000000 Water purveyor has been contacted.	User has been contacted.	From Water Utility.			Meets 10-year rule.
140	140 R0384	135.00	0.00 1		00000000 Water purveyor has been contacted.	User has been contacted.	ASL list.	Questionaire is on file.		Meets 10-year rule.
143	143 R0401	62.00	0.00 1		00000000 Water purveyor has been contacted.	User has been contacted.	From Water Utility.			Meets 10-year rule.
148	148 R0420	80.00	0.00 1		00000000 Water purveyor has been contacted.	User has been contacted.	•	Questionaire is on file.		Meets 10-year rule.
150	150 R0425	2.00	0.00 0		00000000 Water purveyor has been contacted.			Questionaire is on file.		Does not meet 10-year rule.
151	151 R0427	0.00	0.00 1		00000000 Water purveyor has been contacted.	User has been contacted.		Questionaire is on file.		Meets 10-year rule.
153	153 R0430	49.00	0.00 1		00000000 Water purveyor has been contacted.	User has been contacted.	HYA Feasibility Study Report.	Questionaire is on file.		Meets 10-year rule.
240	240 R0447	40.00	0.00 3		00000000 Water purveyor has been contacted.	User has been contacted.	HYA Feasibility Study Report.	Questionaire is on file.		Meets 10-year rule.
154	154 R0471	7.00	0.00 0		00000000 Water purveyor has been contacted.	User has been contacted.	The second may be an an arrange of the second may be a second	Questionaire is on file.		Does not meet 10-year rule.
156	156 R0501	3.00	0.00 0		00000000 Water purveyor has been contacted.	User has been contacted.		Questionaire is on file.		Does not meet 10-year rule.
157	157 R0502	0.00	0.00 0		00000000 Water purveyor has been contacted.	User has been contacted.				Does not meet 10-year rule.
749	752 R0503	0.00	0.00 3		00000000					2000 1101 111001 10 your ruier
158	158 R0506	2.00	0.00 0		00000000 Water purveyor has been contacted.	User has been contacted.		Questionaire is on file.		Does not meet 10-year rule.
551	554 R0602	0.00	0.00 1	12/31/95	00000000					2000
165	165 R0618	0.00	0.00 1	12/01/00	00000000 Water purveyor has been contacted.	User has been contacted.		Questionaire is on file.	Uses private well water	Does not meet 10-year rule.
166	166 R0619	0.00	0.00 1		00000000 Water purveyor has been contacted.	User has been contacted.			•	Does not meet 10-year rule.
553	556 R0620	0.00	0.00 1		00000000 Water purveyor has been contacted.	cool had book contacted.		Quodionano lo dir mo.	Good private wen water.	Bede net meet to year tale.
167	167 R0621	0.00	0.00 1		00000000 Water purveyor has been contacted.					
168	168 R0622	0.00	0.00 0		00000000 Water purveyor has been contacted.	User has been contacted.		Questionaire is on file.		Does not meet 10-year rule.
169	169 R0625	0.00	0.00 1		0000000	cool had book contacted.	From Water Utility.	Quodionano lo dir mo.		Bede net meet to year tale.
170	170 R0627	0.00	0.00 3		00000000 Water purveyor has been contacted.		From Water Utility.			
0	0 R0628	0.00	0.00		0000000		Trom Water Stinty.			
171	171 R0629	300.00	0.00 1		00000000 Water purveyor has been contacted.	User has been contacted.		Questionaire is on file	Uses private well water.	Meets 10-vear rule
172	171 R0623	0.00	0.00 0		00000000 Water purveyor has been contacted.	User has been contacted.				Does not meet 10-year rule.
173	172 R0667	20.00	0.00 1		00000000 Water purveyor has been contacted.	User has been contacted.		Questionaire is on file.	Osco private wen water.	Meets 10-year rule.
173	174 R0642	0.00	0.00 1		00000000 Water purveyor has been contacted.	Osci nas been contacted.	From Water Utility.	Questionaire is on file.		weets to year rule.
175	175 R0643	0.00	0.00 0		00000000 Water purveyor has been contacted.	User has been contacted.	Trom water ounty.	Questionaire is on file.		Does not meet 10-year rule.
176	176 R0645	0.00	0.00 1		00000000 Water purveyor has been contacted.	Osci nas been contacted.	HYA Feasibility Study Report.	Questionaire is on file.		Meets 10-year rule.
177	177 R0646	33.00	0.00 1		00000000 Water purveyor has been contacted.	User has been contacted.	ASL list.			Meets 10-year rule.
178	177 R0048	0.00	0.00 0		00000000 Water purveyor has been contacted.	Osci nas been contacted.	AGE list.			Does not meet 10-year rule.
556	559 R0691	0.00	0.00 1	9/30/95	00000000 Water purveyor has been contacted.					bocs not meet 10-year raie.
190	190 R0704	0.00	0.00 0	3/30/33	00000000 Water purveyor has been contacted.			Questionaire is on file.		Does not meet 10-year rule.
191	191 R0705	447.00	0.00 3		00000000 Water purveyor has been contacted.	User has been contacted.		Questionaire is on file.		Does not meet 10-year rule.
212	212 R0706	0.00	0.00 3		00000000 Water purveyor has been contacted.	Oser has been contacted.	HYA Feasibility Study Report.	Questionaire is on file.		Meets 10-year rule.
213	213 R0711	100.00	0.00 1		00000000 Water purveyor has been contacted.	User has been contacted.	HYA Feasibility Study Report.	Questionaire is on file.		Meets 10-year rule.
192	192 R0724	10.00	0.00 1		00000000 Water purveyor has been contacted.	User has been contacted.	TTAT easibility Study Report.	Questionaire is on file.		Meets 10-year rule.
195	195 R0737	0.00	0.00 3		00000000 Water purveyor has been contacted.	User has been contacted.		Questionaire is on file.		Does not meet 10-year rule.
196	196 R0752	0.00	0.00 0		00000000 Water purveyor has been contacted.	User has been contacted.			Uses private well water.	Does not meet 10-year rule.
197	190 R0754	0.00	0.00 1		00000000 Water purveyor has been contacted.	User has been contacted.		Questionaire is on file.	Oses private well water.	Does not meet 10-year rule.
198	197 R0754	0.00	0.00 0		00000000 Water purveyor has been contacted.	User has been contacted.				Does not meet 10-year rule.
200	200 R0768	40.00	0.00 0		00000000 Water purveyor has been contacted.	User has been contacted.				Meets 10-year rule.
204	204 R0781	0.00	0.00 1		00000000 Water purveyor has been contacted.	Oser has been contacted.	From Water Utility.			weets 10-year rule.
205	205 R0782	90.00	0.00 1		00000000 Water purveyor has been contacted.	User has been contacted.	From User.	Ouestionaire is on file	Uses private well water.	Meets 10-year rule
207	207 R0804	100.00	0.00 1		00000000 Water purveyor has been contacted.	Oser has been contacted.	rioni oser.	Questionaire is on file.	Oses private well water.	weets 10-year rule.
208	208 R0806	0.00	0.00 0		00000000 Water purveyor has been contacted.					Does not meet 10-year rule.
209	209 R0814	0.00	0.00 0		00000000 Water purveyor has been contacted.					2003 Hot meet 10-year rule.
811	814 R0819	0.00	0.00 0		00000000 Water purveyor has been contacted.	User has been contacted.		Ouestionaire is on file	Uses private well water.	Does not meet 10-year rule.
215	215 R0840	18.00	0.00 0		00000000 Water purveyor has been contacted.	User has been contacted.		Questionaire is on file.	OSOS Private Well Water.	Meets 10-year rule.
216	216 R0841	194.00	0.00 0		00000000 Water purveyor has been contacted.	User has been contacted.				Meets 10-year rule.
217	217 R0844	0.00	0.00 0	9/30/95	00000000 Water purveyor has been contacted.	Oser has been contacted.	HYA Feasibility Study Report.			wieets 10-year fule.
217	217 R0644 218 R0848	0.00	0.00 1	3130133	00000000 Water purveyor has been contacted.		TITA I Gasibility Study Nepolt.	Questionaire is on file.		Meets 10-year rule.
210	210 110040	0.00	0.00 0		viater parveyor has been contacted.			Questionaire is on life.		Modio 10-year fule.

					Central Basin Municipal Water	Distrct - Existing Database	(Final from S. Surbey 12/16/99)			
User	User	FUTURE	IRRIG							
	Pro. ID NAME			Pro Date	ACT Date CNTCT PURV	CNTCT USER	DATA SOURC	QUESTIONAR	WELL	TENYR RULE
219	219 R0850	5.00	0.00 0		00000000 Water purveyor has been contacted.	User has been contacted.		Questionaire is on file.		Does not meet 10-year rule.
221	221 R0853	104.00		9/30/95	00000000 Water purveyor has been contacted.	User has been contacted.	From User.			Meets 10-year rule.
222	222 R0912	0.00	0.00 0		00000000 Water purveyor has been contacted.	User has been contacted.		Questionaire is on file.		Does not meet 10-year rule.
223	223 R0914	0.00	0.00 1		0000000 Water purveyor has been contacted.		HYA Feasibility Study Report.			•
224	224 R0916	250.00	0.00 1		0000000 Water purveyor has been contacted.	User has been contacted.	From User.	Questionaire is on file.		Meets 10-year rule.
225	225 R0917	250.00	0.00 1		0000000 Water purveyor has been contacted.	User has been contacted.	From User.	Questionaire is on file.		Meets 10-year rule.
226	226 R0918	605.00	0.00 1		00000000 Water purveyor has been contacted.	User has been contacted.	ASL list.	Questionaire is on file.		Meets 10-year rule.
227	227 R0927	0.00	0.00 0		00000000 Water purveyor has been contacted.	User has been contacted.		Questionaire is on file.		Does not meet 10-year rule.
228	228 R0929	0.00	0.00 0		00000000 Water purveyor has been contacted.	User has been contacted.		Questionaire is on file.		Does not meet 10-year rule.
538	541 R0930	33.00	0.00 1		00000000 Water purveyor has been contacted.	User has been contacted.	HYA Feasibility Study Report.			Meets 10-year rule.
539	542 R0941	0.00	0.00 1		00000000 Water purveyor has been contacted.		HYA Feasibility Study Report.			
248	248 R0978	200.00	0.00 1		00000000 Water purveyor has been contacted.	User has been contacted.	ASL list.	Questionaire is on file.		Meets 10-year rule.
249	249 R0980	0.00	0.00 0		00000000 Water purveyor has been contacted.	User has been contacted.		Questionaire is on file.		Does not meet 10-year rule.
250	251 R1001	1000.00	0.00 1		00000000 Water purveyor has been contacted.	User has been contacted.	From User.			Meets 10-year rule.
251	252 R1002	500.00	0.00 1		00000000 Water purveyor has been contacted.	User has been contacted.	From User.			Meets 10-year rule.
252	253 R1003	0.00	0.00 0		00000000 Water purveyor has been contacted.	User has been contacted.		Questionaire is on file.		Does not meet 10-year rule.
259	260 R1073	20.00	0.00 0		0000000					
917	263 R1081	300.00	0.00 1		00000000 Water purveyor has been contacted.	User has been contacted.	ASL list.	Questionaire is on file.		Meets 10-year rule.
262	264 R1084	5.00	0.00 0		00000000 Water purveyor has been contacted.	User has been contacted.				Does not meet 10-year rule.
812	815 R1086	0.00	0.00 0		00000000 Water purveyor has been contacted.	User has been contacted.				Does not meet 10-year rule.
263	265 R1095	0.00	0.00 1		00000000 Water purveyor has been contacted.					
264	266 R1099	0.00	0.00 1	0.100.10=	00000000 Water purveyor has been contacted.					
265	267 R1101	0.00		9/30/95	00000000 Water purveyor has been contacted.	User has been contacted.				
266	268 R1102	0.00	0.00 1	0/00/05	00000000 Water purveyor has been contacted.					
268	270 R1120	0.00		9/30/95	00000000 Water purveyor has been contacted.	Handra bases and stad		Occasion to the file		D
275	277 R1207	4.00	0.00 0		00000000 Water purveyor has been contacted.	User has been contacted.		Questionaire is on file.		Does not meet 10-year rule.
277	279 R1212	0.00	0.00 1		0000000					
279	281 R1215	0.00	0.00 3		0000000					
280	282 R1216 283 R1217	0.00	0.00 3 0.00 3		0000000 0000000					
281 282	284 R1218	0.00	0.00 3		00000000					
283	285 R1219	0.00	0.00 3		00000000					
284	286 R1220	0.00	0.00 3		00000000					
285	287 R1221	0.00	0.00 3		00000000					
286	288 R1222	0.00	0.00 3		00000000					
287	289 R1223	0.00	0.00 3		00000000					
288	290 R1224	0.00	0.00 3		00000000					
289	290 R1224 291 R1225	0.00	0.00 3		00000000					
290	291 R1225 292 R1226	0.00	0.00 3		0000000					
250	292 17 1220	0.00	0.00 3		0000000					

0.00 3

0.00 3

0.00 3

0.00 3

0.00 3

0.00 3

0.00 3

0.00 3

0.00 3

0.00 3

0.00 3

0.00 3

0.00 3

0.00

0.00

0.00

0.00

0.00

0.00

0.00

0.00

0.00

0.00

0.00

0.00

0.00

00000000

00000000

00000000

00000000

00000000

00000000

00000000

00000000

00000000 00000000

00000000

00000000

00000000

294 R1228

295 R1230

296 R1231

297 R1232

298 R1233

301 R1237

302 R1239

303 R1240

304 R1241

305 R1242

307 R1244

309 R1246

310 R1247

292

293

294

295

296

299

300

301

302

303

305

307

						Central Basın Municipal Water	Distrct - Existing Databas	se (Final from S. Surbey 12/16/99)			
User	User	FUTURE	RRIG								
	Pro. ID NAME			R Dom Pro Date	ACT Date	CNTCT PURV	CNTCT_USER	DATA SOURC	QUESTIONAR	WELL	TENYR_RULE
316		0.00	0.00 3	1		Water purveyor has been contacted.	CITICT_OOLIC	From Water Utility.	QUESTIONAIN	VVLLL	TENTIN_ROLL
317	319 R1276	0.00	0.00 3	1		Water purveyor has been contacted.		From Water Utility.			
607	610 R1283	0.00	0.00 3	ı	00000000	water purveyor has been contacted.		Trom water office.			
322		0.00	0.00 3	1		Water purveyor has been contacted.		From Water Utility.			
323	325 R1286	0.00	0.00 3	1		Water purveyor has been contacted.		From Water Utility.			
324	326 R1287	0.00	0.00 3	1		Water purveyor has been contacted.		From Water Utility.			
325	327 R1290	0.00	0.00 3	1		Water purveyor has been contacted.		From Water Utility.			
326		0.00	0.00 3	1		Water purveyor has been contacted.		From Water Utility.			
327	329 R1292	0.00	0.00 3	1		Water purveyor has been contacted.		From Water Utility.			
328	330 R1293	0.00	0.00 3	1		Water purveyor has been contacted.		From Water Utility.			
330		0.00	0.00 3	1		Water purveyor has been contacted.		From Water Utility.			
331	333 R1298	0.00	0.00 3	ı		Water purveyor has been contacted.		From Water Utility.			
335		0.00	0.00 3			Water purveyor has been contacted.		From Water Utility.			
336		0.00	0.00 3	1		Water purveyor has been contacted.		From Water Utility.			
815		0.00	0.00 3	I	00000000	water purveyor has been contacted.		From water office.			
340		0.00	0.00 3		00000000						
341	343 R1314	50.00	0.00 3		00000000			From Water Utility.			
342		41.00	0.00 1		00000000			From Water Utility.			
343		178.00	0.00 1		00000000			From Water Utility.			
344	346 R1317	30.00	0.00 1		00000000						
605		0.00	0.00 1		00000000			From Water Utility.			
	352 R1328	73.00	0.00 0		00000000			From Water Litility			
350 352		0.00	0.00 1		00000000			From Water Utility.			
			0.00 3		00000000						
353	355 R1334 356 R1338	0.00 0.00	0.00 1		00000000						
354	357 R1342	106.00	0.00 3		00000000			Food Processor, non compatible			
355		53.00	0.00 0		00000000			Food Processor, non-compatible From Water Utility.			
356 357	359 R1345	49.00	0.00 1		00000000			From Water Utility.			
602		111.00	0.00 1		00000000			From water office.			
359		24.00	0.00 1		00000000			Food Processor, non-compatible			
360		31.00	0.00 0		00000000			From Water Utility.			
758	761 R1366	0.00	0.00 1			Water purveyor has been contacted.		From water office.			
743	746 R1443	0.00	0.00 1		00000000	water purveyor has been contacted.					
569	572 R1444	0.00	0.00 3		00000000						
591	594 R1445	0.00	0.00 3		00000000						
603	606 R1446	0.00	0.00 3		00000000						
567	570 R1447	0.00	0.00 3		00000000						
550	553 R1449	0.00	0.00 3		00000000						
558	561 R1450	0.00	0.00 3		00000000						
572		0.00	0.00 3		00000000						
595	598 R1452	0.00	0.00 3		00000000						
587	590 R1452	0.00	0.00 3		00000000						
589	590 R1453	0.00	0.00 3		00000000						
583	586 R1455	0.00	0.00 3		00000000						
624	627 R2008	0.00	0.00 3		00000000						
649	652 R2033	0.00	0.00 0		00000000						
652		0.00	0.00 0		00000000						
659	662 R2043	0.00	0.00 0		00000000						
664	667 R2048	0.00	0.00 0		00000000						
665			0.00 0		00000000						

0.00

0.00

0.00

0.00 0

0.00 0

0.00 0

00000000

00000000

00000000

665

675 676

668 R2049

678 R2059

679 R2060

User	User	FUTURE	IRRIG						
Pro.	Pro. ID NAME	AFY	ACRES SER Dom Pro Date	ACT Date CNTCT_PURV	CNTCT_USER	DATA_SOURC	QUESTIONAR	WELL	TENYR_RULE
678	681 R2062	0.00	0.00 0	0000000					
686	689 R2070	0.00	0.00 0	0000000					
687	690 R2071	0.00	0.00 0	0000000					
688	691 R2072	0.00	0.00 0	0000000					
694	697 R2078	0.00	0.00 0	0000000					
696	699 R2080	0.00	0.00 0	0000000					
697	700 R2081	0.00	0.00 0	0000000					
698	701 R2082	0.00	0.00 0	0000000					
701	704 R2085	0.00	0.00 0	0000000					
702	705 R2086	0.00	0.00 0	0000000					
706	709 R2090	0.00	0.00 0	0000000					
707	710 R2091	0.00	0.00 0	0000000					
0	0	0.00	0.00	0000000					
0	0	0.00	0.00	0000000					
0	0	0.00	0.00	0000000					
77	77 C0252			0000000					
139	139 R0380			0000000					

Fig. 10, ID NAME. DisKNAL_OK. 178 179 187649 179 179 187649 179 179 179 179 179 179 179 179 179 179	User	User						
919 Fix1400 929 1928 Pix1403 93 238 Fix331 94 25 Pix1403 93 238 Fix331 95 25 Pix1403 95 25 Pix14033 95 25 Pix	Pro.	Pro. ID NAME DEMAND_OK	SITE_VISIT	RCD_DRWG	RETROFIT	STUBOUT	FACIL_DRWG	IND_REPORT
239 R0395 19 C1012 Potental demand confirmed. Site visit complete. 62 E11420 630 R1431 630 R0 R1432 630 R1432 630 R1432 630 R0 R1433 63	179	179 R0649						
19 COV42 Potential demand confirmed. Site visit complete. Pecord drawings are on file. Site visit complete. Pecord drawings are on file. Site visit complete. Pecord drawings are not available. Periofit has been evaluated. Sub-out is included in pipeline plans. Pacifity drawing is complete. Pacifity drawing is complete. Pecifity drawin	915	919 R1460						
982 R1420 986 R1986 987 R1981 988 R1	239							
969 R098 3 398 R1413 3 398 R14			Site visit complete.	Record drawings are on file.	Retrofit has been evaluated.	Stub-out is included in pipeline plans.	Facility drawing is complete.	
358 R1331 558 558 R1433 558 858 R1433 558 85								
568 181413 577 580 R1421 15 10038 Potential demand confirmed. Site visit complete. Site visit								
388 800 R1348 77 590 R1421 16 10 C0038 Potential demand confirmed. Site visit complete. 18 R0772 Made a site visit. 19 11 C0020 Potential demand confirmed. 25 25 50 F1422 26 70 C0024 Potential demand confirmed. 25 25 51 St R1422 27 70 C0024 Potential demand confirmed. 26 26 87 R1200 27 70 C0024 Potential demand confirmed. 27 87 R1200 28 87 R1200 39 S008 Potential demand confirmed. 30 Site visit complete. 31 Record drawings are on file. 32 Record drawings are on file. 33 Executed drawings are on file. 34 R1200 Made a site visit. 35 Site visit complete. 36 Site visit complete. 37 R1200 Made a site visit. 38 R1415 39 S0070 Potential demand confirmed. 30 Site visit complete. 30 Site visit complete. 30 Site visit complete. 30 Site visit complete. 31 Record drawings are on file. 32 Site visit complete. 33 Site visit complete. 34 Site visit complete. 35 Site visit complete. 36 Site visit complete. 37 Site visit complete. 38 Site visit complete. 39 Site visit complete. 30 Site visit complete. 30 Site visit complete. 30 Site visit complete. 30 Site visit complete. 31 Site visit complete. 32 Site visit complete. 33 Site visit complete. 34 Site visit complete. 35 Site visit complete. 36 Site visit complete. 37 Site visit complete. 38 Site visit complete. 39 Site visit complete. 30 Site visit complete. 30 Site visit complete. 30 Site visit complete. 30 Site visit complete. 31 Site visit complete. 32 Site visit complete. 33 Site visit complete. 34 Site visit complete. 35 Site visit complete. 36 Site visit complete. 37 Site visit complete. 38 Site visit complete. 39 Site visit complete. 39 Site visit complete. 39 Site visit complete. 39 Site visit complete. 30 Site visit complete. 31 Site visit complete. 32 Site visit complete. 33 Site visit complete. 34 Site visit complete. 35 Site visit complete. 36 Site visit complete. 37 Site visit complete. 38 Site visit complete. 39 Site visit complete. 39 Site visit complete. 39 Site visit								
567 150039 Potential demand confirmed. 578 150039 Potential demand confirmed. 579 150039 Potential demand confirmed. 570 15								
16 16 C0038 Potential demand confirmed. Site visit complete. Second drawings are on file. Record drawings are on file. Second drawings are on file. Second drawings are on file. Record drawings are on file. Record drawings are on file. Second drawings are on file. Second drawings are on file. Record drawings are on file. Record drawings are on file. Second drawings are on file. Record drawin								
## Made a site visit. ## Made a site visit complete. ## Made a site visit. ## Made a sit			Otto dell'accordate	December of the control of the contr	Data 6t haar kaasa saabaata d	Otak and in its shaded in a in all an all and	Essella describe de la consellata	En an ann ant to be to a man and
14 14 R0772 Made a site visit. 15 10002 Potential demand confirmed. 15 10002 Potential demand confirmed. 15 10002 Potential demand confirmed. 15 235 R08629 16 235 R08629 17 70 70 0224 Potential demand confirmed. 15 25 55 R1422 18 10 100324 Potential demand confirmed. 15 25 55 R1422 18 10 100324 Potential demand confirmed. 15 25 55 R1422 18 10 100324 Potential demand confirmed. 15 25 55 R1422 18 10 100324 Potential demand confirmed. 15 25 55 R1422 18 10 100324 Potential demand confirmed. 15 25 55 R1422 18 10 100324 Potential demand confirmed. 15 25 55 R1422 18 10 100324 Potential demand confirmed. 15 25 55 R1422 18 10 100324 Potential demand confirmed. 15 25 55 R1422 18 10 100324 Potential demand confirmed. 15 25 F0 R0863 18 10 10 R0861 18 1			Site visit complete.	Record drawings are not available.	Retrotit has been evaluated.	Stub-out is included in pipeline plans.	Facility drawing is complete.	Engr report is being prepared.
608 PR1329 11 11 10 0020 Potential demand confirmed. 535 538 R0879 538 R0879 54 45 0099 Potential demand confirmed. 55 55 R1422 70 70 00234 Potential demand confirmed. 55 55 R1422 70 70 00234 Potential demand confirmed. 55 55 R1432 870 874 R1200 Made a site visit. 56 618 R1277 57 61 0034 Potential demand confirmed. 56 618 R1277 58 78 R0879 59 39 39 0089 Potential demand confirmed. 56 54 67 R0893 39 0089 Potential demand confirmed. 57 78 70 0079 Potential demand confirmed. 58 78 78 R0879 59 78 R0879 59 78 78 R0879 59			Mada a sita visit			Ctub out is included in singline slane	Facility drawing 25% complete	
1 1 1 C0020 Potential demand confirmed. 5 236 R08679 7 7 C00234 Potential demand confirmed. 5 556 R14227 7 7 C00234 Potential demand confirmed. 5 558 R14237 6 24 2 C0088 Potential demand confirmed. 5 558 R14237 6 24 2 C0088 Potential demand confirmed. 5 558 R14237 6 24 2 C0088 Potential demand confirmed. 5 558 R14237 6 24 2 C0088 Potential demand confirmed. 5 558 R14237 6 258 R08679 6 278 R08679 6 278 R08679 6 278 R08679 6 288 R08679 6 298 R08			Made a Site visit.			Stub-out is included in pipeline plans.	racility drawing 25% complete.	
536 58 R0879 Site visit complete. 54 5 C0098 Potential demand confirmed. 55 56 R1422 70 70 C0234 Potential demand confirmed. 56 61 R1277 71 C024 C0088 Potential demand confirmed. 56 61 R1277 71 C034 Potential demand confirmed. 56 61 R1277 71 C034 Potential demand confirmed. 56 65 R0853 73 70 C0091 Potential demand confirmed. 56 65 C0110 Potential demand confirmed. 57 70 C073 Potential demand confirmed. 58 77 R0414 78 70 R1414 78 77 R0414 78 78 R0419 79 For C0223 Potential demand confirmed. 58 Very Structure of Potential demand confirmed. 59 For R0600 79 For C0223 Potential demand confirmed. 59 For R0600 79 For C0223 Potential demand confirmed. 50 Structure of Potential demand confirmed. 50 Structure of Potential demand confirmed. 51 Structure of Potential demand confirmed. 52 For R075			Site visit complete	Decord drawings are on file	Detrofit has been evaluated	Stub out is included in pipeline plans	Facility drawing is complete	
235 Ro862 45 45 C0088 Potential demand confirmed. 552 555 R1422 70 70 C0234 Potential demand confirmed. 555 568 R1423 71 74 C00234 Potential demand confirmed. 556 57 R1420 842 C0088 Potential demand confirmed. 851 visit complete. 852 655 R1423 853 874 R1200 853 874 R1200 854 874 R1200 855 874 R1200 855 568 R1433 855 874 R1200 856 874 R1200 857 876 875 876			•	•				
45 C0008 Potential demand confirmed. 55 56 F81422 70 70 C0224 Potential demand confirmed. 55 56 F81423 870 874 R1200 Made a site visit. 42 42 C0008 Potential demand confirmed. 51 61 R1277 14 14 C00034 Potential demand confirmed. 56 56 F8 R0659 236 R0663 181 181 R0661 752 755 R0755 55 56 R0759 39 30 C00014 Potential demand confirmed. 51 51 C0106 Potential demand confirmed. 51 55 C0101 Potential demand confirmed. 51 56 C0101 Potential demand confirmed. 51 57 C0102 Potential demand confirmed. 51 58 C0010 Potential demand confirmed. 51 50 C010 Potential demand confirmed. 51 50 C010 Potential demand confirmed. 51 50 C010 Potential demand confirmed. 52 50 C010 Potential demand confirmed. 53 60 C0070 Potential demand confirmed. 54 64 C0253 Potential demand confirmed. 55 55 C010 Potential demand confirmed. 56 56 C010 Potential demand confirmed. 57 76 C00728 Potential demand confirmed. 58 56 C010 Potential demand confirmed. 59 76 C0228 Potential demand confirmed. 50 56 C010 Potential demand confirmed. 51 56 Visit complete. 51 64 C0253 Potential demand confirmed. 51 56 Visit visit complete. 52 Facility drawing is complete. 53 Facility drawing is complete. 54 Facility drawing is complete. 55 Facility drawing is complete. 56 Facility drawing is complete. 57 76 C0228 Potential demand confirmed. 58 Facility drawing is complete. 59 76 C0228 Potential demand confirmed. 50 Facility drawing is complete. 50 Facility drawing is complete. 50 Facility drawing is complete. 51 Facility drawing is complete. 52 Facility drawing is complete. 53 Facility drawing is complete. 54 Facility drawing is complete. 55 Facility drawing is complete. 56 Fac			Oite visit complete.	Record drawings are on life.	Netront has been evaluated.	Stub-out is included in pipeline plans.	r acinty drawings complete.	
555 R1422 70 70 C0234 Potential demand confirmed. Site visit complete. 556 R1433 870 874 R1200 42 42 C0088 Potential demand confirmed. Site visit complete. 557 878 R1201 558 R1433 570 874 R1200 575 R0755 57			Site visit complete	Record drawings are on file	Retrofit has been evaluated	Stub-out is included in pipeline plans	Facility drawing is complete	
70 C0234 Potential demand confirmed. Site visit complete. Secord drawings are on file. Set visit complete. Secord drawings are on file. Secord drawings a			one vien complete.	record arawings are on me.	real on ride been evaluated.	ctub cut le moladed in pipeline piane.	r domey drawing to complete.	
555 55 675 675 55 67010 Potential demand confirmed. Site visit complete.			Site visit complete.	Record drawings are on file.	Retrofit has been evaluated.	Stub-out is included in pipeline plans.	Facility drawing is complete.	
870 874 R1200 Made a site visit. 42 42 C0088 Potential demand confirmed. 516 818 R1277 14 14 C0034 Potential demand confirmed. 516 878 R0959 236 236 R0663 131 181 R0661 752 755 R0755 39 20081 Potential demand confirmed. 51 51 C0106 Potential demand confirmed. 51 57 C0107 Potential demand confirmed. 52 50 C0107 Potential demand confirmed. 53 37 37 C0073 Potential demand confirmed. 54 68 76 R0959 55 C0107 Potential demand confirmed. 55 50 C0107 Potential demand confirmed. 56 50 C0105 Potential demand confirmed. 57 76 R0755 58 R0959 59 76 R0959 59 77 R095							The second secon	
42 C C008R Potential demand confirmed. Site visit complete. 615 618 R1277 14 14 C0034 Potential demand confirmed. 546 549 R0959 236 236 R0663 181 181 R0661 752 755 R0755 39 39 C0081 Potential demand confirmed. 5ite visit complete. 75 C0105 Potential demand confirmed. 5ite visit complete. 75 C0107 Potentia			Made a site visit.				Facility drawing 25% complete.	
618 R1277 14		42 C0088 Potential demand confirmed.	Site visit complete.	Record drawings are on file.	Retrofit has been evaluated.	Stub-out is included in pipeline plans.		
546 549 R0959 236 236 R0663 181 181 R0661 752 755 R0755 2755 R0755 39 30 C0081 Potential demand confirmed. 51 C0106 Potential demand confirmed. 51 St C0107 Potential demand confirmed. 53 36 C0070 Potential demand confirmed. 54 817 R1414 36 36 C0070 Potential demand confirmed. 57 87 C00273 Potential demand confirmed. 58 78 C0225 Potential demand confirmed. 59 78 F0 C0228 Potential demand confirmed. 59 60 R1434 581 584 R1412 580 884 R1415 58 81 84 R1412 580 884 R1415 58 81 84 R1412 58 20 R0863 58 R1461 58 81 84 R1412 58 20 R0863 58 R1461 58 81 88 R1415	615	618 R1277	·	· ·			, , ,	
236 R0663 181 181 R0661 752 755 R0755 39 30 C0081 Potential demand confirmed. Site visit complete. 51 51 C0106 Potential demand confirmed. Site visit complete. 55 55 C0110 Potential demand confirmed. Site visit complete. 814 817 R1414 86 836 C0070 Potential demand confirmed. Site visit complete. 75 50 C0105 Potential demand confirmed. Site visit complete. 78 C0253 Potential demand confirmed. Site visit complete. 78 C0253 Potential demand confirmed. Site visit complete. 85 65 C0106 Potential demand confirmed. Site visit complete. 86 36 C0070 Potential demand confirmed. Site visit complete. 87 F1 R1414 88 F1 R1414 89 F1 R141	14	14 C0034 Potential demand confirmed.	Site visit complete.	Record drawings are on file.	Retrofit has been evaluated.	Stub-out is included in pipeline plans.	Facility drawing is complete.	
181 181 R0661 752 755 R0755 755 R0755 750 R0756 750 R0756 750 R0757 750 R075	546	549 R0959						
755 R0755 39 30 C0081 Potential demand confirmed. 51 C0106 Potential demand confirmed. 51 C0106 Potential demand confirmed. 52 55 C0110 Potential demand confirmed. 53 6 C0070 Potential demand confirmed. 54 817 R1414 55 50 C0105 Potential demand confirmed. 56 50 C0105 Potential demand confirmed. 57 8 C0253 Potential demand confirmed. 58 4 R1412 58 50 R078 59 C00 R1434 50 3 C0007 Potential demand confirmed. 50 C0105 Potential demand confirmed. 50 C0105 Potential demand confirmed. 50 C0105 Potential demand confirmed. 51 Evisit complete. 52 Facility drawing is complete. 53 Rocord drawings are on file. 54 Record drawings are on file. 55 Rocord drawings are on file. 56 Record drawings are on file. 57 Rocord drawings are on file. 58 Record drawings are on file. 59 Rocord drawings are on file. 60 Rocord drawings are on file. 61 Facility drawing is complete. 62 Retrofit has been evaluated. 63 Retrofit has been evaluated. 64 Retrofit has been evaluated. 65 Stub-out is included in pipeline plans. 65 Stub-out is included in pipeline plans. 66 Rocord drawings are on file. 76 Rocord drawings are on file. 77 Rocord drawings are on file. 78 Rocord drawings are on file. 78 Rocord drawings are on file. 89 Rocord drawings are on file. 80 Rocord	236	236 R0663						
39 C0081 Potential demand confirmed. 51 C0106 Potential demand confirmed. 55 C0110 Potential demand confirmed. 56 C0110 Potential demand confirmed. 57 C0110 Potential demand confirmed. 58 C0110 Potential demand confirmed. 58 C0110 Potential demand confirmed. 59 C0110 Potential demand confirmed. 50 C0110 Potential demand confirmed. 50 C0105 Potential demand confirmed. 50 C0105 Potential demand confirmed. 50 C0106 Potential demand confirmed. 50 C0106 Potential demand confirmed. 50 C0107 Potential demand confirmed. 50 C0108 Potential demand confirmed. 51 Evisit complete. 52 Evisit complete. 53 C0108 Potential demand confirmed. 54 Facility drawing is complete. 55 Evisit complete. 56 Evisit complete. 57 Facility drawing is complete. 58 Evisit has been evaluated. 59 Evisit has been evaluated. 50 Evisit has been evaluated. 50 Evisit has been evaluated. 50 Evisit has been								
51 C0106 Potential demand confirmed. 55 C0110 Potential demand confirmed. 56 C0110 Potential demand confirmed. 57 C0110 Potential demand confirmed. 58 Alt 317 R1414 38 36 C0070 Potential demand confirmed. 39 C0073 Potential demand confirmed. 59 C0105 Potential demand confirmed. 50 C0105 Potential demand confirmed. 50 C0105 Potential demand confirmed. 50 C0105 Potential demand confirmed. 51 Evisit complete. 52 C0105 Potential demand confirmed. 53 C0205 Potential demand confirmed. 54 R0721 55 C0106 67 C0228 Potential demand confirmed. 55 C1086 67 C0228 Potential demand confirmed. 56 C0108 Potential demand confirmed. 57 C0208 Potential demand confirmed. 58 Evisit complete. 58 Evisit complete. 58 Evisit complete. 58 Evisit complete. 59 Rogeo 60 R1434 58 88 R14115 88 Stub-out is included in pipeline plans. 58 Evisit complete. 58 Evisit complete. 59 Rogeo 60 R1434 50 C0105 Potential demand confirmed. 51 Evisit complete. 58 Evisit complete. 58 Evisit complete. 58 Evisit complete. 59 Facility drawing is complete. 59 Rogeo 60 R1434 50 C0105 Potential demand confirmed. 50 Evisit complete.								
55 C0110 Potential demand confirmed. 814 817 R1414 36 36 C0070 Potential demand confirmed. 37 C0073 Potential demand confirmed. 38 C0070 Potential demand confirmed. 39 C0070 Potential demand confirmed. 30 C0070 Potential demand confirmed. 30 C0070 Potential demand confirmed. 31 C0070 Potential demand confirmed. 32 C0070 Potential demand confirmed. 33 C0070 Potential demand confirmed. 35 C0070 Potential demand confirmed. 36 C0070 Potential demand confirmed. 37 C0073 Potential demand confirmed. 38 C0253 Potential demand confirmed. 39 C0070 Potential demand confirmed. 30 C0070 Potential demand confirmed. 30 C0070 Potential demand confirmed. 30 C0070 Potential demand confirmed. 31 C0070 Potential demand confirmed. 31 C0070 Potential demand confirmed. 32 C0070 Potential demand confirmed. 33 C0070 Potential demand confirmed. 34 C0070 Potential demand confirmed. 35 C0070 Potential demand confirmed. 36 C0070 Potential demand confirmed. 36 C0070 Potential demand confirmed. 37 C0073 Potential demand confirmed. 38 C00253 Potential demand confirmed. 39 C0070 Potential demand confirmed. 30 C0070 Potential demand confirmed. 31 C0070 Potential demand confirmed. 32 C0070 Potential demand confirmed. 31 C0070 Potential demand confirmed. 32 C0070 Potential demand confirmed. 33 C0070 Potential demand confirmed. 34 C0070 Potential demand confirmed. 35 C0070 Potential demand confirmed. 36 Vite visit complete. 37 C0073 Potential demand confirmed. 37 C0073 Potential demand confirmed. 38 Ecord drawings are on file. 39 Potential demand confirmed. 30 C0070 Potential demand confirmed. 30 C0070 Potential demand confirmed. 30 C0070 Potential demand confirmed. 31 C0070 Potential demand confirmed. 32 C0070 Potential demand confirmed. 34 C0070 Potential demand confirmed. 35 Ecord drawings are on file. 36 Potential demand confirmed. 37 C0070 Potential demand confirmed. 38 C0070 Potential demand confirmed. 39 Potential demand confirmed.	39		•	•				
814 817 R1414 36 C0070 Potential demand confirmed. 37 C0073 Potential demand confirmed. 38 C0070 Potential demand confirmed. 39 C0073 Potential demand confirmed. 39 C0073 Potential demand confirmed. 30 C0075 Potential demand confirmed. 30 C0076 Potential demand confirmed. 30 C0076 Potential demand confirmed. 31 C0077 Potential demand confirmed. 32 C0077 Potential demand confirmed. 33 C0078 Potential demand confirmed. 36 C0258 Potential demand confirmed. 37 C0079 Potential demand confirmed. 38 C0259 Potential demand confirmed. 38 C0259 Potential demand confirmed. 38 Siture visit complete. 39 Potential demand confirmed. 30 C0070 Site visit complete. 30 C0070 Potential demand confirmed. 30 C0070 Potential demand confirmed. 31 C0073 Potential demand confirmed. 32 Siture visit complete. 33 C0078 Potential demand confirmed. 34 C0259 Potential demand confirmed. 35 C0078 Potential demand confirmed. 36 C0258 Potential demand confirmed. 37 C0079 Potential demand confirmed. 38 Siture visit complete. 39 Potential demand confirmed. 30 C008 Potential demand confirmed. 30 C008 Potential demand confirmed. 31 C0078 Potential demand confirmed. 32 C0078 Potential demand confirmed. 31 C0078 Potential demand confirmed. 32 C0078 Potential demand confirmed. 33 C0078 Potential demand confirmed. 34 Siture visit complete. 35 C0078 Potential demand confirmed. 36 Siture visit complete. 37 C0079 Potential demand confirmed. 38 Siture visit complete. 39 Potential demand confirmed. 30 C008 Potential demand confirmed. 30 C008 Potential demand confirmed. 31 C008 Potential demand confirmed. 32 C008 Potential demand confirmed. 33 C008 Potential demand confirmed. 36 Siture visit complete. 37 Record drawings are on file. 38 Record drawings are on file. 39 Record drawings are on file. 40 Retrofit has been evaluated. 40 Stub-out is included in pipeline plans. 41 Facility drawing is complete. 41 Retrofit has been evaluated. 41 Stub-out is included in pipeline plans. 42 Facility drawing is complete. 42 Facility drawing is complete. 43 Retrofit has been			•	•		• • • •		
36 C0070 Potential demand confirmed. 37 C0073 Potential demand confirmed. 38 C0073 Potential demand confirmed. 39 C0070 Potential demand confirmed. 30 C0070 Potential demand confirmed. 30 C0070 Potential demand confirmed. 30 C0070 Potential demand confirmed. 31 C0070 Potential demand confirmed. 32 C0070 Potential demand confirmed. 33 C0070 Potential demand confirmed. 34 C0070 Potential demand confirmed. 35 Potential demand confirmed. 36 C0070 Potential demand confirmed. 37 C0073 Potential demand confirmed. 38 C0070 Potential demand confirmed. 39 C0070 Potential demand confirmed. 30 C0070 Potential demand confirmed. 30 C0070 Potential demand confirmed. 30 C0070 Potential demand confirmed. 31 C0070 Potential demand confirmed. 32 C0070 Potential demand confirmed. 33 C0070 Potential demand confirmed. 34 C0070 Potential demand confirmed. 35 C0070 Potential demand confirmed. 36 C0070 Potential demand confirmed. 37 C0073 Potential demand confirmed. 38 C0070 Potential demand confirmed. 39 C0070 Potential demand confirmed. 30 C0070 Potential demand confirmed. 31 C0070 Potential demand confirmed. 32 C0070 Potential demand confirmed. 33 C0070 Potential demand confirmed. 34 C0070 Potential demand confirmed. 35 C0070 Potential demand confirmed. 36 C0070 Potential demand confirmed. 37 C0070 Potential demand confirmed. 38 C0070 Potential demand confirmed. 39 C0070 Potential demand confirmed. 30 C0070 Potential demand confirmed. 31 C0070 Potential demand confirmed. 31 C0070 Potential demand confirmed. 32 C0070 Potential demand confirmed. 31 C0070 Potential demand confirmed. 32 C0070 Potential demand confirmed. 33 C0070 Potential demand confirmed. 34 C0070 Potential demand confirmed. 35 C0070 Potential demand confirmed. 36 Potential demand confirmed. 37 C0070 Potential demand confirmed. 38 C0070 Potential dema			Site visit complete.	Record drawings are on file.	Retrofit has been evaluated.	Stub-out is included in pipeline plans.	Facility drawing is complete.	
37 C0073 Potential demand confirmed. 50 C0105 Potential demand confirmed. 51 Record drawings are on file. 52 C0105 Potential demand confirmed. 53 C0253 Potential demand confirmed. 54 Facility drawing is complete. 55 Record drawings are on file. 56 Record drawings are on file. 57 Record drawings are on file. 58 Record drawings are on file. 58 Record drawings are on file. 59 Record drawings are on file. 50 Record drawings are on file. 51 Record drawings are on file. 52 Record drawings are on file. 53 Record drawings are on file. 54 Retrofit has been evaluated. 55 Stub-out is included in pipeline plans. 55 Cub-out is included in pipeline plans. 56 Stub-out is included in pipeline plans. 57 Record drawings are on file. 58 Record drawings are on file. 59 Record drawings are on file. 60 Retrofit has been evaluated. 61 Stub-out is included in pipeline plans. 62 Stub-out is included in pipeline plans. 63 Retrofit has been evaluated. 64 Stub-out is included in pipeline plans. 65 Stub-out is included in pipeline			0	B	D (C)		- "	
50 C0105 Potential demand confirmed. 78 78 C0253 Potential demand confirmed. 79 78 C0253 Potential demand confirmed. 79 78 C0253 Potential demand confirmed. 70 194 R0721 50 R0960 147 R0414 85 C1086 67 67 C0228 Potential demand confirmed. 3 C0008 Potential demand confirmed. 5 Site visit complete. 5 Site visit complete. 7 Record drawings are on file. 7 Record drawings are on file. 7 Record drawings are on file. 8 Record drawings are on file. 8 Retrofit has been evaluated. 8 Stub-out is included in pipeline plans. 8 Stub-out is								
78 C0253 Potential demand confirmed. Site visit complete. Record drawings are on file. Patrofit has been evaluated. Stub-out is included in pipeline plans. Facility drawing is complete.						• • • •		
194 R0721 547 550 R0960 147 147 R0414 Site visit complete. Record drawings are on file. 851 855 C1086 67 67 C0228 Potential demand confirmed. Site visit complete. Record drawings are on file. 3 3 C0008 Potential demand confirmed. Site visit complete. Record drawings are on file. 597 600 R1434 581 584 R1415 186 186 R0678			•					
550 R0960 147 R0414 Site visit complete. Record drawings are on file. 851 855 C1086 67 67 C0228 Potential demand confirmed. Site visit complete. Record drawings are on file. 3 3 C0008 Potential demand confirmed. Site visit complete. Record drawings are on file. 597 600 R1434 581 584 R1412 880 884 R1415 186 R0678			Site visit complete.	Record drawings are on lile.	Retrollt has been evaluated.	Stub-out is included in pipeline plans.	racility drawing is complete.	
147 R0414 Site visit complete. Record drawings are on file. 851 855 C1086 67 67 C0228 Potential demand confirmed. Site visit complete. Record drawings are on file. 3 3 C0008 Potential demand confirmed. Site visit complete. Record drawings are on file. 597 600 R1434 581 584 R1412 880 884 R1415 186 186 R0678								
851 855 C1086 67 67 C0228 Potential demand confirmed. Site visit complete. Record drawings are on file. 3 3 C0008 Potential demand confirmed. Site visit complete. Record drawings are on file. 597 600 R1434 581 584 R1412 880 884 R1415 186 R0678			Site visit complete	Record drawings are on file		Stub-out is included in nineline plans	Facility drawing complete	
67 C0228 Potential demand confirmed. Site visit complete. Record drawings are on file. Retrofit has been evaluated. Stub-out is included in pipeline plans. Facility drawing is complete. 3 C0008 Potential demand confirmed. Site visit complete. Record drawings are on file. Retrofit has been evaluated. Stub-out is included in pipeline plans. Facility drawing is complete. 597 600 R1434 588 R1412 880 884 R1415 186 R0678			Oite visit complete.	record drawings are on lie.		Stub-out is included in pipeline plans.	r acmity drawing complete.	
3 C0008 Potential demand confirmed. Site visit complete. Record drawings are on file. Retrofit has been evaluated. Stub-out is included in pipeline plans. Facility drawing is complete. 597 600 R1434 581 584 R1412 880 884 R1415 186 R0678			Site visit complete	Record drawings are on file	Retrofit has been evaluated	Stub-out is included in pipeline plans	Facility drawing is complete	
597 600 R1434 581 584 R1412 880 884 R1415 186 186 R0678			•	<u> </u>				
581 584 R1412 880 884 R1415 186 186 R0678						тем синстинент пределение решение	a demand to demiproces	
880 884 R1415 186 186 R0678								
6 C0013 Detential demand confirmed. Site visit complete. Record drawings are on file. Detentit has been evaluated. Stub out is included in pipeline plans. Excility drawing is complete.	186	186 R0678						
6 C0013 Potential demand confirmed. Site visit complete. Record drawings are on file. Retrofit has been evaluated. Stub-out is included in pipeline plans. Facility drawing is complete.	6	6 C0013 Potential demand confirmed.	Site visit complete.	Record drawings are on file.	Retrofit has been evaluated.	Stub-out is included in pipeline plans.	Facility drawing is complete.	
253 254 R1005 Site visit complete. Record drawings are on file. Stub-out is included in pipeline plans. Facility drawing is complete.			Site visit complete.	Record drawings are on file.		Stub-out is included in pipeline plans.		
677 680 R2061								
866 870 C0413								
861 865 C1096	861	865 C1096						

User	User						
Pro.	Pro. ID NAME DEMAND_OK	SITE_VISIT	RCD_DRWG	RETROFIT	STUBOUT	FACIL_DRWG	IND_REPORT
274	276 R1206	_	_			_	_
766	769 R1362						
17	17 C0040 Potential demand confirmed.	Site visit complete.	Record drawings are on file.	Retrofit has been evaluated.	Stub-out is included in pipeline plans.	Facility drawing is complete.	
72	72 C0236 Potential demand confirmed.	Site visit complete.	Record drawings are on file.	Retrofit has been evaluated.	Stub-out is included in pipeline plans.	Facility drawing is complete.	
5	5 C0012 Potential demand confirmed.	Site visit complete.	Record drawings are on file.	Retrofit has been evaluated.	Stub-out is included in pipeline plans.	Facility drawing is complete.	
611	614 R1272	•	· ·			, , ,	
738	741 R2122						
18	18 C0041 Potential demand confirmed.	Site visit complete.	Record drawings are on file.	Retrofit has been evaluated.	Stub-out is included in pipeline plans.	Facility drawing is complete.	
32	32 C0065 Potential demand confirmed.	Site visit complete.	Record drawings are on file.		Stub-out is included in pipeline plans.	Facility drawing is complete.	
43	43 C0091 Potential demand confirmed.	Site visit complete.	Record drawings are on file.	Retrofit has been evaluated.	Stub-out is included in pipeline plans.	Facility drawing is complete.	
76	76 C0246 Potential demand confirmed.	Site visit complete.	Record drawings are on file.	Retrofit has been evaluated.	Stub-out is included in pipeline plans.	Facility drawing is complete.	
764	767 C0251 Potential demand confirmed.	Site visit complete.	Record drawings are on file.	Retrofit has been evaluated.	Stub-out is included in pipeline plans.	Facility drawing is complete.	
183	183 R0793						
269	271 R1201	Site visit complete.	Record drawings are on file.	Retrofit has been evaluated.	Stub-out is included in pipeline plans.	Facility drawing complete.	
291	293 R1227						
318	320 R1278						
565	568 R1432						
571	574 R1437						
31	31 C0064 Potential demand confirmed.	Site visit complete.	Record drawings are on file.		Stub-out is included in pipeline plans.	Facility drawing is complete.	
56	56 C0111 Potential demand confirmed.	Site visit complete.	Record drawings are on file.	Retrofit has been evaluated.	Stub-out is included in pipeline plans.	Facility drawing is complete.	
860	864 C1095				-		
879	883 C0056 Potential demand confirmed.	•	Record drawings are on file.	Retrofit has been evaluated.	Stub-out is included in pipeline plans.	Facility drawing is complete.	
132	132 R0310	Site visit complete.	Record drawings are on file.		Stub-out is included in pipeline plans.	Facility drawing complete.	
309	311 R1249						
765	768 R1376						
349	351 R1325	0'' ''' ''	5 11 : 61	D (%)			
23	23 C0051 Potential demand confirmed.	Site visit complete.	Record drawings are on file.	Retrofit has been evaluated.	Stub-out is included in pipeline plans.	Facility drawing is complete.	
180	180 R0650						
202	202 R0681						
332	334 R1299	Oita viiait aansulata	December of the control of the contr	Detrofit has been evaluated		Escilito descrisos is socialete	
20	20 C0047 Potential demand confirmed.	Site visit complete.	Record drawings are on file.	Retrotit has been evaluated.	Stub-out is included in pipeline plans.	Facility drawing is complete.	
188	188 R0683						
244 297	244 R0970 299 R1234						
789	792 R2220						
26	26 C0054 Potential demand confirmed.	Site vicit complete	Record drawings are on file.	Petrofit has been evaluated	Stub-out is included in pipeline plans.	Facility drawing is complete.	
28	28 C0058 Potential demand confirmed.	•	Record drawings are on file.		Stub-out is included in pipeline plans.	Facility drawing is complete.	
187	187 R0679	Office visit complete.	record drawings are on lie.	retroit has been evaluated.	Otab-out is included in pipeline plans.	r domey drawing is complete.	
107	10 C0019 Potential demand confirmed.	Site visit complete	Record drawings are on file.	Retrofit has been evaluated	Stub-out is included in pipeline plans.	Facility drawing is complete.	
15	15 C0035 Potential demand confirmed.	Site visit complete.	Record drawings are on file.		Stub-out is included in pipeline plans.	Facility drawing is complete.	
52	52 C0107 Potential demand confirmed.	•	Record drawings are on file.		Stub-out is included in pipeline plans.	Facility drawing is complete.	
921	921 C2019	Olto viole complete.	record drawings are on inc.	real one had been evaluated.	ctab cat le moladea in pipeline piane.	r domey drawing to domplete.	
136	136 R0350	Site visit complete.	Record drawings are on file.		Stub-out is included in pipeline plans.	Facility drawing complete.	
199	199 R0760					The state of the s	
532	535 R0824						
534	537 R0836						
298	300 R1235						
313	315 R1253						
768	771 R1377						
574	577 R1438						
875	879 R2248						
9	9 C0016 Potential demand confirmed.	Site visit complete.	Record drawings are on file.	Retrofit has been evaluated.	Stub-out is included in pipeline plans.	Facility drawing is complete.	

Hoor	Hoor							
User Pro.	User Pro. ID NAME DEMANI	ח הא	SITE_VISIT	RCD DRWG	RETROFIT	STUBOUT	FACIL DRWG	IND_REPORT
63	63 C0205 Potential	_	Site visit complete.	Record drawings are on file.	Retrofit has been evaluated.		Facility drawing is complete.	IND_INEL OIN
545	548 R0956	domana comminica.	Cito viole complete.	record didwings are on me.	Notion find book evaluation.	Ctab dat lo moladod in pipolino piano.	r domey drawing to complete.	
69	69 C0233 Potential	demand confirmed.	Site visit complete.	Record drawings are on file.	Retrofit has been evaluated.	Stub-out is included in pipeline plans.	Facility drawing is complete.	
726	729 R2110		·	3			, , ,	
610	613 R1271							
74	74 C0238 Potential	demand confirmed.	Site visit complete.	Record drawings are on file.	Retrofit has been evaluated.	Stub-out is included in pipeline plans.	Facility drawing is complete.	
81	81 C0260 Potential	demand confirmed.	Site visit complete.	Record drawings are on file.	Retrofit has been evaluated.	Stub-out is included in pipeline plans.	Facility drawing is complete.	
100	100 C1007 Potential	demand confirmed.	Site visit complete.	Record drawings are on file.	Retrofit has been evaluated.	Stub-out is included in pipeline plans.	Facility drawing is complete.	
536	539 R0900		Made a site visit.	Record drawings are on file.	Retrofit has been evaluated.	Stub-out is included in pipeline plans.	Facility drawing complete.	
242	242 R0967							
578	581 R1429							
68	68 C0232 Potential		Site visit complete.	Record drawings are on file.	Retrofit has been evaluated.	• • • •	Facility drawing is complete.	
79	79 C0258 Potential		Site visit complete.	Record drawings are on file.	Retrofit has been evaluated.	Stub-out is included in pipeline plans.	Facility drawing is complete.	
30	30 C0060 Potential		Site visit complete.	Record drawings are on file.	Retrofit has been evaluated.	Stub-out is included in pipeline plans.	Facility drawing is complete.	
59 855	59 C0116 Potential 859 C1090	demand confirmed.	Site visit complete.	Record drawings are on file.	Retrollt has been evaluated.	Stub-out is included in pipeline plans.	Facility drawing is complete.	
855 241	241 R0467							
757	760 R0801							
596	599 R0883							
304	306 R1243							
346	348 R1321							
745	748 R1372							
762	765 R1374							
669	672 R2053							
29	29 C0059 Potential	demand confirmed.	Site visit complete.	Record drawings are on file.	Retrofit has been evaluated.	Stub-out is included in pipeline plans.	Facility drawing is complete.	
40	40 C0083 Potential	demand confirmed.	Site visit complete.	Record drawings are on file.	Retrofit has been evaluated.	Stub-out is included in pipeline plans.	Facility drawing is complete.	
65	65 C0220 Potential		Site visit complete.	Record drawings are on file.	Retrofit has been evaluated.	• • • • • • • • • • • • • • • • • • • •	Facility drawing is complete.	
84	84 C0263 Potential	demand confirmed.	Site visit complete.	Record drawings are on file.	Retrofit has been evaluated.	Stub-out is included in pipeline plans.	Facility drawing is complete.	
127	127 R0265		Site Visit Complete.	Record drawings are on file.		Stub-out is included in pipeline plans.		
537	540 R0905		0	D				
245	245 R0972		Site visit complete.	Record drawings are on file.		Stub-out is included in pipeline plans.	Facility drawing complete.	
306 563	308 R1245 566 R1419							
13		demand confirmed	Site visit complete	Record drawings are on file.	Petrofit has been evaluated	Stub-out is included in pipeline plans.	Facility drawing is complete	
339	341 R1309	demand commined.	one visit complete.	Necold drawings are on life.	itelioni nas been evaluateu.	Stub-out is included in pipeline plans.	r acinty drawing is complete.	
651	654 R2035							
709	712 R2093							
612	615 R1270							
570	573 R1427							
21	21 C0049 Potential	demand confirmed.	Site visit complete.	Record drawings are on file.	Retrofit has been evaluated.	Stub-out is included in pipeline plans.	Facility drawing is complete.	
33		demand confirmed.	•	Record drawings are on file.		Stub-out is included in pipeline plans.	Facility drawing is complete.	
46		demand confirmed.	•	Record drawings are on file.		Stub-out is included in pipeline plans.	Facility drawing is complete.	
769	772 C0255 Potential		•	Record drawings are on file.		Stub-out is included in pipeline plans.	Facility drawing is complete.	
80		demand confirmed.	•	Record drawings are on file.		Stub-out is included in pipeline plans.	Facility drawing is complete.	
82	82 C0261 Potential	demand confirmed.	Site visit complete.	Record drawings are on file.	Retrotit has been evaluated.	Stub-out is included in pipeline plans.	Facility drawing is complete.	
869	873 C0518	domonal assistance	Cita viait assessed	December of the second december of the	Detrofit has been eveluated	Of the partie in already deal in the alleast of the	Casility describe in a secolate	
831	834 C2000 Potential	demand confirmed.	Site visit complete.	Record drawings are on file.	Retrollt has been evaluated.	Stub-out is included in pipeline plans.	Facility drawing is complete.	
916 560	920 C2016 563 R0601							
755	758 R0638		Made a site visit.	Record drawings are not available.			Facility drawing 50% complete.	
232	232 R0675		Made a site visit.	1.00014 drawings are not available.			i domity drawing 50 /0 complete.	
214	214 R0714							

User	User						
Pro.	Pro. ID NAME DEMAND_OK	SITE_VISIT	RCD_DRWG	RETROFIT	STUBOUT	FACIL_DRWG	IND_REPORT
185	185 R0775	_	_			_	_
210	210 R0817						
533	536 R0835						
229	229 R0945						
230	230 R0946						
234	234 R0951						
541	544 R0954						
548	551 R0963						
850	854 R1209 Potential demand confirmed.						
319							
744	747 R1370						
732	735 R2116						
66	66 C0227 Potential demand confirmed.	Site visit complete.	Record drawings are on file.	Retrofit has been evaluated.	Stub-out is included in pipeline plans.	Facility drawing is complete.	
856	860 C1091	•	C			, ,	
220	220 R0677						
333	335 R1300						
564	567 R1431						
8	8 C0015 Potential demand confirmed.	Site visit complete.	Record drawings are on file.	Retrofit has been evaluated.	Stub-out is included in pipeline plans.	Facility drawing is complete.	
25	25 C0053 Potential demand confirmed.	Site visit complete.	Record drawings are on file.		Stub-out is included in pipeline plans.	Facility drawing is complete.	
146	146 R0413	•	C			, ,	
189	189 R0700	Made a site visit.	Record drawings are on file.			Facility drawing 0% complete.	
582	585 R1417		C			, ,	
580	583 R1430						
772	775 R2201						
57	57 C0112 Potential demand confirmed.	Site visit complete.	Record drawings are on file.	Retrofit has been evaluated.	Stub-out is included in pipeline plans.	Facility drawing is complete.	
71	71 C0235 Potential demand confirmed.	•	Record drawings are on file.		Stub-out is included in pipeline plans.	Facility drawing is complete.	
853		,	Ç			, , ,	
134	134 R0330	Made a site visit.				Facility drawing 50% complete.	
754	757 R0676					, ,	
24	24 C0052 Potential demand confirmed.	Site visit complete.	Record drawings are on file.	Retrofit has been evaluated.	Stub-out is included in pipeline plans.	Facility drawing is complete.	
41	41 C0087 Potential demand confirmed.	Site visit complete.	Record drawings are on file.		Stub-out is included in pipeline plans.	Facility drawing is complete.	
888	892 C2007	•	-				
892	896 C2011						
138	138 R0370		Record drawings are on file.		Stub-out is included in pipeline plans.	Facility drawing 75% complete.	
272	274 R1204	Made a site visit.	Record drawings are on file.			Facility drawing 25% complete.	
594	597 R1439		-				
631	634 R2015						
633	636 R2017						
54	54 C0109						
64	64 C0206 Potential demand confirmed.	Site visit complete.	Record drawings are on file.	Retrofit has been evaluated.	Stub-out is included in pipeline plans.	Facility drawing is complete.	
99	99 C1006 Potential demand confirmed.	Site visit complete.	Record drawings are on file.	Retrofit has been evaluated.	Stub-out is included in pipeline plans.	Facility drawing is complete.	
103	103 C1077						
857	861 C1092						
858	862 C1093						
201	201 R0770						
182							
211	211 R0821						
531	534 R0822						
543	546 R0947						
544	547 R0949	Made a site visit.	Record drawings are on file.		Stub-out is included in pipeline plans.	Facility drawing complete.	
542							
549	552 R0965						

User	User						
Pro.	Pro. ID NAME DEMAND_OK	SITE_VISIT	RCD_DRWG	RETROFIT	STUBOUT	FACIL_DRWG	IND_REPORT
243	243 R0969	_	_			_	_
918	250 R1000 Potential Demand Confirmed	Site visit complete.	Record drawings are not available.	Retrofit has been evaluated.	Stub-out is included in pipeline plans.	Facility drawing complete.	
273	275 R1205						
278	280 R1213	Site visit complete.	Record drawings are on file.		Stub-out is included in pipeline plans.	Facility drawing complete.	
338	340 R1307						
600	603 R1319						
763	766 R1375						
731	734 R2115						
27	27 C0057 Potential demand confirmed.	Site visit complete.	Record drawings are on file.		Stub-out is included in pipeline plans.	Facility drawing is complete.	
53	53 C0108 Potential demand confirmed.	Site visit complete.	Record drawings are on file.		Stub-out is included in pipeline plans.	Facility drawing is complete.	
62		Site visit complete.	Record drawings are on file.	Retrofit has been evaluated.	Stub-out is included in pipeline plans.	Facility drawing is complete.	
868	872 C0520						
864	868 C1099		B				
114	114 R0150		Record drawings are on file.				
347	349 R1322						
593	596 R1423						
728	731 R2112 733 R2114						
730	44 C0094 Potential demand confirmed.	Site visit complete.	Record drawings are on file.	Detrofit has been evaluated	Stub-out is included in pipeline plans.	Escility drawing is complete	Engr report is being prepared
44 60	60 C0127 Potential demand confirmed.	Site visit complete.	Record drawings are on file.		Stub-out is included in pipeline plans.	Facility drawing is complete. Facility drawing is complete.	Engr report is being prepared.
867	871 C0462	Site visit complete.	Record drawings are on life.	Retiont has been evaluated.	Stub-out is included in pipeline plans.	racility drawing is complete.	
271	273 R1203	Site visit complete.	Record drawings are on file.	Retrofit has been evaluated	Stub-out is included in pipeline plans.	Facility drawing complete.	
334	336 R1301	Oite visit complete.	record drawings are on life.	retront has been evaluated.	Otab-out is included in pipeline plans.	r domity drawing complete.	
756	759 R1364						
584	587 R1416						
683	686 R2067						
4	4 C0009 Potential demand confirmed.	Site visit complete.	Record drawings are on file.	Retrofit has been evaluated	Stub-out is included in pipeline plans.	Facility drawing is complete.	
22	22 C0050 Potential demand confirmed.	Site visit complete.	Record drawings are on file.		Stub-out is included in pipeline plans.	Facility drawing is complete.	
73	73 C0237 Potential demand confirmed.	Site visit complete.	Record drawings are on file.		Stub-out is included in pipeline plans.	Facility drawing is complete.	
101	101 C1008 Potential demand confirmed.	Site visit complete.	Record drawings are on file.		Stub-out is included in pipeline plans.	Facility drawing is complete.	
104	104 C1078 Potential demand confirmed.	Site visit complete.	Record drawings are on file.		Stub-out is included in pipeline plans.	Facility drawing is complete.	
106	106 C1080 Potential demand confirmed.	Site visit complete.	Record drawings are on file.		Stub-out is included in pipeline plans.	Facility drawing is complete.	
854	858 C1089	·	· ·			,	
130	130 R0300	Site visit complete.	Record drawings are on file.		Stub-out is included in pipeline plans.	Facility drawing complete.	
329	331 R1296						
348	350 R1323						
742	745 R1353						
590	593 R1418						
575	578 R1428						
599	602 R1441						
586	589 R1442						
729	732 R2113						
773	776 R2202						
690	693 R2074						
862	866 C1097						
863	867 C1098	Mada a sita viisit	Doord drawings are an file	Detrofit has been evaluated		Equility drawing is secondate	
163	163 R0570 Potential demand confirmed. 237 R0664	iviaue a sile visit.	Record drawings are on file.	Retrofit has been evaluated.		Facility drawing is complete.	
237		Sita visit complete	Pocord drawings are not available	Potrofit has been evaluated	Stub out is included in singling stans	Eacility drawing is complete	Engr report is being prepared
193 714	193 R0720 Potential demand confirmed. 717 R2098	one visit complete.	necord drawings are not available.	Netront has been evaluated.	Stub-out is included in pipeline plans.	Facility drawing is complete.	Engr report is being prepared.
733	717 R2096 736 R2117						
623	626 R2007						
020	020 1(200)						

User	User						
Pro.	Pro. ID NAME DEMAND_OK	SITE_VISIT	RCD_DRWG	RETROFIT	STUBOUT	FACIL_DRWG	IND_REPORT
609	612 R1275	_	_			_	_
0	0 C0043						
34	34 C0067 Potential demand confirmed.	Site visit complete.	Record drawings are on file.	Retrofit has been evaluated.	Stub-out is included in pipeline plans.	Facility drawing is complete.	
38	38 C0075 Potential demand confirmed.	•	Record drawings are on file.		Stub-out is included in pipeline plans.	Facility drawing is complete.	
49	49 C0104 Potential demand confirmed.	•	Record drawings are on file.		Stub-out is included in pipeline plans.	Facility drawing is complete.	
75	75 C0244 Potential demand confirmed.	•	<u> </u>		Stub-out is included in pipeline plans.		
		•	Record drawings are on file.			Facility drawing is complete.	
94	94 C1001 Potential demand confirmed.	•	Record drawings are on file.		Stub-out is included in pipeline plans.	Facility drawing is complete.	
105	105 C1079 Potential demand confirmed.	•	Record drawings are on file.		Stub-out is included in pipeline plans.	Facility drawing is complete.	
107	107 C1081 Potential demand confirmed.	Site visit complete.	Record drawings are on file.	Retrofit has been evaluated.	Stub-out is included in pipeline plans.	Facility drawing is complete.	
849	853 C1085						
859	863 C1094						
203	203 R0682						
321	323 R1282						
767	770 R1356						
588	591 R1440						
771	774 R2200						
724	727 R2108						
2	2 C0007 Potential demand confirmed.	Site visit complete.	Record drawings are on file.	Retrofit has been evaluated.	Stub-out is included in pipeline plans.	Facility drawing is complete.	
85	85 C0266 Potential demand confirmed.	Site visit complete.	Record drawings are on file.	Retrofit has been evaluated.	Stub-out is included in pipeline plans.	Facility drawing is complete.	
93	93 C1000 Potential demand confirmed.	Site visit complete.	Record drawings are on file.	Retrofit has been evaluated.	Stub-out is included in pipeline plans.	Facility drawing is complete.	
119	119 R0200	·	· ·				
133	133 R0320	Site visit complete.	Record drawings are on file.			Facility drawing 75% complete.	
345	347 R1320		3			3 p	
685	688 R2069						
720	723 R2104						
740	743 R2124						
88	88 C0439 Potential demand confirmed.	Site visit complete	Record drawings are on file.	Retrofit has been evaluated	Stub-out is included in pipeline plans.	Facility drawing is complete.	
112	112 R0130	Cito viole complete.	Record drawings are on file.	restont has been evaluated.	Ctab dat le moladed in pipeline plane.	r domity drawing to complete.	
256	257 R1052		Record drawings are on file.				
270	272 R1202		record drawings are on me.				
310	312 R1250						
311	313 R1251						
770	773 R1357						
770 759	762 R1359						
608	611 R1274						
657	660 R2041						
674	677 R2058	0	D	D (C)	0.1 1.1		
813	816 C0102 Potential demand confirmed.	•	Record drawings are on file.		Stub-out is included in pipeline plans.	Facility drawing is complete.	
58	58 C0113 Potential demand confirmed.	•	Record drawings are on file.		Stub-out is included in pipeline plans.	Facility drawing is complete.	
61	61 C0201 Potential demand confirmed.	Site visit complete.	Record drawings are on file.	Retrofit has been evaluated.	Stub-out is included in pipeline plans.	Facility drawing is complete.	
109	109 R0100		Record drawings are on file.				
111	111 R0120		Record drawings are on file.				
135	135 R0340	Made a site visit.	Record drawings are on file.			Facility drawing 25% complete.	
159	159 R0521						
573	576 R1400						
712	715 R2096						
716	719 R2100						
632	635 R2016						
655	658 R2039						
1	1 C0006 Potential demand confirmed.	Site visit complete.	Record drawings are on file.	Retrofit has been evaluated.	Stub-out is included in pipeline plans.	Facility drawing is complete.	
108	108 C1082 Potential demand confirmed.	Site visit complete.	Record drawings are on file.		Stub-out is included in pipeline plans.	Facility drawing is complete.	
110	110 R0110		Record drawings are on file.			-	

Po D NAME DeMAND_OK Structure	User	User							
137 R03300			DEMAND OK	SITE VISIT	RCD DRWG	RETROFIT	STUBOUT	FACIL DRWG	IND REPORT
231 R0800 Site visit complete. 232 St R1030 Site visit complete. 233 R1030 Site visit complete. 234 R1030 Site visit complete. 235 R1030 Site visit complete. 236 R1030 Site visit complete. 237 R201 Site visit complete. 238 R1030 Site visit complete. 239 R201 Site visit complete. 230 R201 Site visit complete. 230 R201 Site visit complete. 231 R1030 Site visit complete. 232 R203 Site visit complete. 233 R2034 Site visit complete. 234 R203 Site visit complete. 235 R1030 Site visit complete. 236 R203 Site visit complete. 237 R203 R203 Site visit complete. 238 R203 Site visit complete. 239 R203 Site visit complete. 240 R203 Site visit complete. 241 R1030 Site visit complete. 242 R203 Site visit complete. 243 R203 Site visit complete. 244 R203 Site visit complete. 245 R203 Site visit complete. 246 R203 Site visit complete. 247 R203 Site visit complete. 248 R203 Site visit complete. 249 R203 Site visit complete. 249 R203 Site visit complete. 240 R203 Site visit complete. 240 R203 Site visit complete. 241 R203 Site visit complete. 242 R203 Site visit complete. 243 R203 Site visit complete. 244 R203 Site visit complete. 245 R203 Site visit complete. 246 R203 R203 Site visit complete. 247 R203 R203 Site visit complete. 248 R203 Site visit complete. 249 R203 Site visit complete. 249 R203 Site visit complete. 240 R203 Site visit complete. 240 R203 Site visit complete. 241 R203 Site visit complete. 242 R203 Site visit complete. 243 R203 Site visit complete. 244 R203 Site visit complete. 245 R203 Site visit complete. 246 R203 Site visit complete. 247 R203 R203 Site visit complete. 248 R203 Site visit complete. 249 R203 Site visit complete. 249 R203 Site visit complete. 240 R203 Site visit complete. 241 R203 Site visit complete. 242 R203 Site visit complete. 243 R203 Site visit complete. 244 R203 Site visit complete. 245 R203 Site visit complete. 246 R203 Site visit complete. 247 R203 R203 Site visit complet			_	_				_	_
266 R1/039 Record drawings are on file. 327 R1/280 Record drawings are on file. 328 R1/280 Record drawings are on file. 329 R1/280 Record drawings are on file. 320 R1/280 Record drawings are on file. 320 R1/280 Record drawings are on file. 321 R1/280 Record drawings are on file. 322 R1/280 Record drawings are on file. 323 R1/280 Record drawings are on file. 324 R1/280 Record drawings are on file. 325 R1/280 Record drawings are on file. 326 R2/280 Record drawings are on file. 327 R1/280 Record drawings are on file. 328 R1/280 Record drawings are on file. 329 R1/280 Record drawings are on file. 320 R2/280 Record drawings are on file. 320 R2/280 Record drawings are on file. 320 R2/280 Record drawings are on file. 321 R1/280 Record drawings are on file. 322 R1/280 Record drawings are on file. 323 R1/280 Record drawings are on file. 324 R1/280 Record drawings are on file. 325 R2/280 Record drawings are on file. 326 R2/280 Record drawings are on file. 327 R2/180 Record drawings are on file. 328 R2/190 Record drawings are on file. 329 R2/190 Record drawings are on file. 320 R2/280 Record drawings are on file. 320 R2/280 Record drawings are on file. 320 R2/280 Record drawings are on file. 321 R1/280 Record drawings are on file. 322 R2/190 Record drawings are on file. 323 R2/190 Record drawings are on file. 324 R2/190 Record drawings are on file. 325 R2/190 Record drawings are on file. 326 R2/190 Record drawings are on file. 327 R2/280 Record drawings are on file. 328 R2/190 Record drawings are on file. 329 R2/190 Record drawings are on file. 320 R2/280 Record drawings are on file. 321 R2/280 Record drawings are on file. 322 R2/280 Record drawi				•	G			, , ,	
317 17.1289 32 32 17.1289 33 17.1289 33 17.1289 33 17.1289 33 17.1289 33 17.1289 33 17.1289 33 17.1289 33 17.1289 34 17.1289 35 17.1289 35 17.1289 36 17.1289 37 17.1289 38 17.1289 39 17.1	206	206 R0800		Site visit complete.				Facility drawing 0% complete.	
322 R1280 33 339 R1306 34 R1308 35 R1308 36 R1308 36 R1308 37 R1308 38 R2024 39 R203 39 R120 30 R204 30 R204 30 R204 30 R204 30 R206 3	254	255 R1039			Record drawings are on file.				
339 R1306 781 R1368 781 R1368 781 R1368 888 R2079 782 R2103 783 R2120 888 R2079 783 R2120 888 R2079 784 R1368 888 R2079 785 R22103 888 R2079 786 R2070 888 R2080 888 R	315	317 R1269							
754 R1358 663 R68 R2047 668 R2047 679 722 R2103 679 738 R2120 670 659 R2050 670 670 R2050 670 R2050 670 67	320	322 R1280							
768 1783									
683 688 R2054 685 698 R2079 732 R2120 738 R2120 739 R2120 740 R2013 740 R201									
680 688 R2079 719 722 R2103 73 738 R2120 617 620 R2001 618 686 R2050 685 R2034 619 618 R2050 685 R2034 610 10 00044 61 01 0004									
666 688 R2078 736 R2120 737 R2121 738 R22120 739 R2120 739 R2120 739 R2120 739 R2200 739 R2200 739 R2000 730 R2000 739 R2000 730 R2000 7									
719 722 R2103 730 739 R2120 740 R2204 751 820 R2204 752 R2305 753 R2304 754 R2304 755 R2304 755 R2304 755 R2304 755 R2304 755 R2305 755 R2306 755 R2307 755 R2306 755									
738 739 R2120 617 620 R2001 686 869 R2050 683 R20304 613 616 R1281 614 617 R1294 0 0 00044 0 0 00044 0 113 113 R0140 0 114 14 R0309 140 R0303 141 141 R0309 150 R1209									
667 R2001 668 669 R2050 659 R2050 650 R3 R2034 614 617 R1294 0									
666 659 R2050 650 653 R2034 613 616 R1281 614 617 R1294 0 0 C0044 0 0 C0044 0 1 R1074 14 11 R0390 15 R1081 15 R1081 16 R1081 17 R1081 18 Record drawings are on file. Retrofit has been evaluated. Stub-out is included in pipeline plans. Record drawings are on file. Retrofit has been evaluated. Record drawings are on file. Retrofit has been evaluated. Record drawings are on file. Retrofit has been evaluated. Stub-out is included in pipeline plans. Retrofit has been evaluated. Stub-out is included in pipeline plans. Retrofit has been evaluated. Stub-out is included in pipeline plans. Retrofit has been evaluated. Stub-out is included in pipeline plans. Retrofit has been evaluated. Stub-out is included in pipeline plans. Retrofit has been evaluated. Stub-out is included in pipeline plans. Retrofit has been evaluated. Stub-out is included in pipeline plans. Retrofit has been evaluated. Stub-out is included in pipeline plans. Retrofit has been evaluated. Stub-out is included in pipeline plans. Retrofit has been evaluated. Stub-out is included in pipeline plans. Retrofit has been evaluated. Stub-out is included in pipeline plans. Retrofit has been evaluated. Stub-out is included in pipeline plans. Retrofit has been evaluated. Stub-out is included in pipeline plans. Retrofit has been evaluated. Stub-out is included in pipeline plans. Retrofit has been evaluated. Stub-out is included in pipeline plans. Retrofit has been evaluated. Stub-out is included in pipeline plans. Retrofit has been evaluated. Stub-out is included in pipeline plans. Retrofit has been evaluated. Stub-out is included in pipeline plans. Retrofit has been									
660 653 R2034 613 616 R1281 614 617 R1294 0 0 C0044 902 906 C2015 Site visit complete. 70 806 C2015 Site visit complete. 80 Record drawings are on file. 141 141 R0390 R1295 R1296 154 R0855 1540 543 R0953 155 R1296 R1296 154 R1296 154 R1296 154 R1296 154 R1296 155 R1296 Made a site visit. 80 Record drawings are on file. 80 Retrofit has been evaluated. 81 Stub-out is included in pipeline plans. 82 Facility drawing 57% complete. 83 Facility drawing 57% complete. 84 R1296 85 R2063 86 R2064 86 R2096 87 R2196 88 R2119 89 R2119 80 R2119 80 R2119 80 R2109 80 R2109 80 R2109 80 R2109 80 R2010 80									
613 616 R1281 614 617 R1294 0 0 C0044 0 0 C0045									
614 617 R1294 0 0 C0044 902 906 C2015 131 118 R0140 141 R0390 152 R6255 1540 643 R0963 256 R9074 256 276 R1208 251 R1074 256 276 R1208 251 R1252 252 S14 R1252 253 R1258 2540 648 R0974 255 276 R1208 257 R1208 258 R1208 259 R1208 259 R1208 250 R1207 250 R1208 250 R1208 250 R1207 250 R1208 250 R120									
0 0 C0044 902 906 C2015 113 113 R0140 Record drawings are on file. 141 141 R0390 141 R0390 142 R0525 143 R0853 146 246 R0974 147 R1293 148 R1293 148 R1293 149 R1293 149 R1293 149 R1293 149 R1293 149 R1293 149 R2065 159 R2006 159 R2006 159 R2010 1									
900 C2015 131 18 Rol140 141 R0390 142 R0325 143 R0343 144 R0390 154 R0934 155 R0935 156 R0937 157 R109 158 R2109 158 R2208 159									
113 R0140 Record drawings are on file. 141 141 R0390 Record drawings are on file. 152 R0525 1540 F3 R0503 1546 P0974 1550 F3 R0503 1540 F3 R05				Cita vioit complete		Detrofit has been evaluated	Stub out is included in sincline plane	Cocility drawing in complete	
141 141 R0390 Record drawings are on file. 162 Record drawings are on file. 246 246 R08974 Record drawings are on file. 246 246 R08974 Record drawings are on file. 276 R1208 Made a site visit. Record drawings are on file. 276 R1208 Made a site visit. Record drawings are on file. 276 R1208 R2063 R2063 R2063 R2064 R2065 R2064 R206				Site visit complete.	Doord drawings are on file	Retrolli has been evaluated.	Stub-out is included in pipeline plans.	racility drawing is complete.	
162 R0525 540 543 R0953 246 246 R0974 276 278 R1208 314 R1252 314 R1252 314 R1252 314 R1254 679 682 R2008 681 684 R2065 734 737 R2118 739 742 R2123 622 625 R2006 626 629 R2010 735 738 R2119 47 47 C0101 Potential demand confirmed. Site visit complete. 818 68 C0103 Potential demand confirmed. Site visit complete. 95 95 C1002 Potential demand confirmed. Site visit complete. 96 96 C1003 Potential demand confirmed. Site visit complete. 97 97 C1004 Potential demand confirmed. Site visit complete. 98 97 C1004 Potential demand confirmed. Site visit complete. 99 97 C1004 Potential demand confirmed. Site visit complete. 91 97 C1004 Potential demand confirmed. Site visit complete. 92 97 C1004 Potential demand confirmed. Site visit complete. Record drawings are on file. R								Eacility drawing 75% complete	
543 R0953 246 246 R0974 278 178 R1208 314 R1252 314 R1252 314 R1252 314 R1252 315 R1264 679 682 R2063 681 884 R2065 739 734 R2118 739 742 R2123 622 625 R2006 620 623 R2004 626 629 R2010 737 87 R2118 47 47 C0101 Potential demand confirmed. 8 Ket visit complete. 8 Record drawings are on file. 8 Retrofit has been evaluated. 9 Stub-out is included in pipeline plans. 9 Facility drawing is complete. 9 Retrofit has been evaluated. 9 Stub-out is included in pipeline plans. 9 Facility drawing is complete. 9 Retrofit has been evaluated. 9 Stub-out is included in pipeline plans. 9 Facility drawing is complete. 9 Retrofit has been evaluated. 9 Stub-out is included in pipeline plans. 9 Facility drawing is complete. 9 Retrofit has been evaluated. 9 Stub-out is included in pipeline plans. 9 Facility drawing is complete. 9 Retrofit has been evaluated. 9 Stub-out is included in pipeline plans. 9 Facility drawing is complete. 9 Retrofit has been evaluated. 9 Retrofit has been evaluated. 9 Stub-out is included in pipeline plans. 9 Retrofit has been evaluated. 9 Retrofit has been evaluated. 9 Stub-out is included in pipeline plans. 9 Retrofit has been evaluated. 9 Stub-out is included in pipeline plans. 9 Retrofit has been evaluated. 9 Stub-out is included in pipeline plans. 9 Retrofit has been evaluated. 9 Stub-out is included in pipeline plans. 9 Facility drawing is complete. 9 Retrofit has been evaluated. 9 Retrofit has been evaluated. 9 Stub-out is included in pipeline plans. 9 Retrofit has been evaluated. 9 Stub-out is included in pipeline plans. 9 Retrofit has been evaluated. 9 Stub-out is included in pipeline plans. 9 Retrofit has been evaluated. 9 Stub-out is included in pipeline plans. 9 Retrofit has been evaluated. 9					Record drawings are on life.			racility drawing 75% complete.	
246 286 R9074 Record drawings are on file. 250 281 R1074 278 R1208 Made a site visit. Record drawings are on file. 312 314 R1252 314 R1252 4679 682 R2003 681 684 R2065 734 737 R2118 739 742 R2123 622 625 R2006 620 623 R2004 626 626 R2010 735 738 R2119 47 C1011 Potential demand confirmed. Site visit complete. Record drawings are on file. Record drawings are									
260 261 R1074 276 278 R1208					Decord drawings are on file				
278 R1208 Made a site visit. Record drawings are on file. Retrofit has been evaluated. Facility drawing complete. 314 316 R1254 319 81 R252 319 81 R254 319 R2118 329 R22006 320 C25 R2006 320 C20 R22004 320 R2					Necold drawings are on life.				
314 3152 314 R1252 314 316 R1254 4 315 314 R1254 4 315 314 R1255 4 315 314 R1255 4 315 314 R1256 315 315 315 315 315 315 315 315 315 315				Made a site visit	Record drawings are on file	Retrofit has been evaluated		Facility drawing complete	
314 316 R1254 679 682 R2063 681 684 R2065 734 737 R2118 739 742 R2123 622 625 R2006 620 629 R2010 735 738 R2119 47 47 C0101 Potential demand confirmed. 8				Made a Site visit.	record drawings are on me.	retroit has been evaluated.		r domey drawing complete.	
681 682 R2005 681 684 R2065 734 737 R2118 739 742 R2123 622 625 R2006 620 623 R2004 626 629 R2010 735 738 R2119 47 47 C0101 Potential demand confirmed. 95 95 C1002 Potential demand confirmed. 96 97 97 C1004 Potential demand confirmed. 97 97 C1004 Potential demand confirmed. 98 96 C1003 Potential demand confirmed. 99 97 C1004 Potential demand confirmed. 91 97 C1004 Potential demand confirmed. 92 98 C1003 Potential demand confirmed. 93 98 C1003 Potential demand confirmed. 94 98 C1003 Potential demand confirmed. 95 96 C1003 Potential demand confirmed. 96 97 C1004 Potential demand confirmed. 97 97 C1004 Potential demand confirmed. 98 98 C1003 Potential demand confirmed. 99 S1 C1002 Potential demand confirmed. 90 S1 C1003 Potential demand confirmed. 91 Site visit complete. 92 Potential demand confirmed. 93 S1 C1003 Potential demand confirmed. 94 S1 C2003 Potential demand confirmed. 95 S1 C1003 Potential demand confirmed. 96 S1 C1003 Potential demand confirmed. 97 97 C1004 Potential demand confirmed. 98 S1 C1003 Potential demand confirmed. 99 S1 C1003 Potential demand confirmed. 90 S1 C1003 Potential demand confirmed. 91 Site visit complete. 91 Record drawings are on file. 92 Record drawings are on file. 93 R0950 S1 Site visit complete. 94 S2000 Potential demand confirmed. 95 S1 C1003 Potential demand confirmed. 96 S1 C1003 Potential demand confirmed. 97 S1 C1004 Potential demand confirmed. 98 S1 C1005 S1 Site visit complete. 99 S1 C1005 Potential demand confirmed. 99 S1 C1005 Potential demand confirmed. 90 S1 C1005 Potential demand confirmed. 90 S1 C1005 Potential demand confirmed. 91 Site visit complete. 91 Record drawings are on file. 92 Retrofit has been evaluated. 90 S1 C1005 S1 Site visit complete. 90 S1 C1005 Potential demand confirmed. 91 Site visit complete. 91 Record drawings are on file. 91 Record drawings are on file. 92 Retrofit has been evaluated. 93 Stub-out is included in pipeline plans. 94 Retrofit has been evaluated. 95 Stub-out is included in pipeline plans. 96 Retrofit has been evaluated. 96 Stub-									
681 884 R2055 734 737 R2118 739 742 R2123 622 625 R2006 620 623 R2004 626 629 R2010 735 738 R2119 47 C0101 Potential demand confirmed. Site visit complete. 48 C0103 Potential demand confirmed. Site visit complete. 96 96 C1003 Potential demand confirmed. Site visit complete. 97 97 C1004 Potential demand confirmed. Site visit complete. 98 97 C1004 Potential demand confirmed. Site visit complete. 99 C1004 Potential demand confirmed. Site visit complete. 90 Potential demand confirmed. Site visit complete. 91 Site visit complete. 92 Site visit complete. Site visit complete. 93 Site visit complete. Site visit complete. Record drawings are on file. 94 R2000 Made a site visit. 142 R2105 154 R2105 154 R2105 155 R2107 155 R2107 155 R2107 156 R25 R2204 157 R208 158 R2004 159 R2005 150 R2004 150 R2005 150 R2006 150 R									
737 R2118 739 742 R2123 622 625 R2006 620 629 R2010 735 738 R2119 47 C0101 Potential demand confirmed. 48 C0103 Potential demand confirmed. 95 96 C1002 Potential demand confirmed. 96 C1003 Potential demand confirmed. 97 C1004 Potential demand confirmed. 98 96 C1003 Potential demand confirmed. 99 C1004 Potential demand confirmed. 142 R2 R0400 142 R2 R0400 152 R2101 152 R2101 153 R2219 154 R2105 156 R21 R2002 156 R2107 157 724 R2105 158 P2107 158 P2119 159 P20101 Potential demand confirmed. 158 P20101 Potential demand confirmed. 159 P3 C1002 P3									
739 742 R2123 622 625 R2006 620 623 R2004 626 629 R2010 735 738 R2119 47 C0101 Potential demand confirmed. 48 & C0103 Potential demand confirmed. 95 95 C1002 Potential demand confirmed. 96 C1003 Potential demand confirmed. 97 C1004 Potential demand confirmed. 142 R0400 Moderate and the second drawings are on file. 142 R0400 Moderate and the second drawings are on file. 142 R0400 Moderate and the second drawings are on file. 143 R0400 Moderate and the second drawings are on file. 144 R0400 Moderate and the second drawings are on file. 145 R0400 Moderate and the second drawings are on file. 146 R0400 Moderate and the second drawings are on file. 147 R0400 Moderate and the second drawings are on file. 148 R0400 Moderate and the second drawings are on file. 149 R0400 Moderate and the second drawings are on file. 140 R0400 Moderate and the second drawings are on file. 141 R0400 Moderate and the second drawings are on file. 142 R0400 Moderate and the second drawings are on file. 143 R0400 Moderate and the second drawings are on file. 144 R0400 Moderate and the second drawings are on file. 145 R0400 Moderate and the second drawings are on file. 146 R0400 Moderate and the second drawings are on file. 147 R0400 Moderate and the second drawings are on file. 148 R0400 Moderate and the second drawings are on file. 149 R0400 Moderate and the second drawings are on file. 140 R0400 Moderate and the second drawings are on file. 141 R0400 Moderate and the second drawings are on file. 142 R0400 Moderate and the second drawings are on file. 143 R0400 Moderate and the second drawings are on file. 144 R0400 Moderate and the second drawings are on file. 145 R0400 Moderate and the second drawings are on file. 148 R0400 Moderate and the second drawings are on file. 149 R0400 Moderate and the second drawings are on file. 140 R0400 Moderate and the second drawings are on file. 140 R0400 Moderate and the second drawings are on file. 141 R0400 Moderate and the second drawings are on file. 142 R0400 Moderate and the second drawings are on									
620 623 R2004 626 629 R2010 735 738 R2119 47 C0101 Potential demand confirmed. 48 C0103 Potential demand confirmed. 95 C1002 Potential demand confirmed. 96 C1003 Potential demand confirmed. 97 C1004 Potential demand confirmed. 97 C1004 Potential demand confirmed. 142 R0400 Made a site visit. 707 R2088 717 720 R2101 721 724 R2105 618 621 R2002 646 649 R2030 723 726 R2107									
620 623 R2004 626 629 R2010 735 738 R2119 47 C0101 Potential demand confirmed. 48 C0103 Potential demand confirmed. 95 C1002 Potential demand confirmed. 96 C1003 Potential demand confirmed. 97 C1004 Potential demand confirmed. 97 C1004 Potential demand confirmed. 142 R0400 Made a site visit. 707 R2088 717 720 R2101 721 724 R2105 618 621 R2002 646 649 R2030 723 726 R2107									
735 738 R2119 47 C0101 Potential demand confirmed. 48 C0103 Potential demand confirmed. 95 C1002 Potential demand confirmed. 96 C1003 Potential demand confirmed. 96 C1003 Potential demand confirmed. 97 C1004 Potential demand confirmed. 142 R0400 170 R2088 177 720 R2101 1721 724 R2105 618 621 R2002 646 649 R2030 723 726 R2107		623 R2004							
47 C0101 Potential demand confirmed. 48 C0103 Potential demand confirmed. 48 C0103 Potential demand confirmed. 51 Evisit complete. 52 Site visit complete. 53 Site visit complete. 54 Site visit complete. 55 Site visit complete. 56 Site visit complete. 57 Potential demand confirmed. 58 Site visit complete. 59 SC1002 Potential demand confirmed. 59 SC1002 Potential demand confirmed. 50 Site visit complete. 51 Site visit complete. 52 Site visit complete. 53 Site visit complete. 54 Site visit complete. 55 Site visit complete. 56 Site visit complete. 67 Site visit complete. 68 Site visit complete. 69 Site visit complete. 70 Site visit complete. 71 Site visit complete. 72 Site visit complete. 73 Site visit complete. 74 Site visit complete. 75 Site visit complete. 75 Site visit complete. 75 Site visit complete. 76 Site	626	629 R2010							
48 C0103 Potential demand confirmed. 95 C1002 Potential demand confirmed. 96 G1003 Potential demand confirmed. 97 C1004 Potential demand confirmed. 142 R0400 Potential demand confirmed. 233 R0950 Site visit complete. 24 R2105 618 621 R2002 646 649 R2030 723 726 R2107 Record drawings are on file. Site visit complete. Record drawings are on file. Record drawings are on file. Retrofit has been evaluated. Stub-out is included in pipeline plans.	735	738 R2119							
95 C1002 Potential demand confirmed. 96 96 C1003 Potential demand confirmed. 97 97 C1004 Potential demand confirmed. 142 R0400 Potential demand confirmed. 233 233 R0950 Site visit complete. 246 707 R2088 251 724 R2105 253 648 621 R2002 254 R2107	47			Site visit complete.	Record drawings are on file.	Retrofit has been evaluated.	Stub-out is included in pipeline plans.	Facility drawing is complete.	
96 C1003 Potential demand confirmed. 97 G1004 Potential demand confirmed. 142 R0400 233 R0950 707 R2088 717 720 R2101 721 724 R2105 618 621 R2002 646 649 R2030 723 726 R2107	48			Site visit complete.					
97 C1004 Potential demand confirmed. Site visit complete. Record drawings are on file. 142 R0400 Made a site visit. Record drawings are on file. 233 233 R0950 Site visit complete. Record drawings are on file. 704 707 R2088 717 720 R2101 721 724 R2105 618 621 R2002 646 649 R2030 723 726 R2107				•					
142 142 R0400 Made a site visit. Record drawings are on file. 233 233 R0950 Site visit complete. Record drawings are on file. 704 707 R2088 717 720 R2101 721 724 R2105 618 621 R2002 646 649 R2030 723 726 R2107				-					
233 R0950 Site visit complete. Record drawings are on file. 704 707 R2088 717 720 R2101 721 724 R2105 618 621 R2002 646 649 R2030 723 726 R2107			Potential demand confirmed.	•		Retrofit has been evaluated.	Stub-out is included in pipeline plans.	Facility drawing is complete.	
704 707 R2088 717 720 R2101 721 724 R2105 618 621 R2002 646 649 R2030 723 726 R2107									
717 720 R2101 721 724 R2105 618 621 R2002 646 649 R2030 723 726 R2107				Site visit complete.	Record drawings are on file.				
721 724 R2105 618 621 R2002 646 649 R2030 723 726 R2107									
618 621 R2002 646 649 R2030 723 726 R2107									
646 649 R2030 723 726 R2107									
723 726 R2107									
	004	007 112000							

User	User							
	Pro. ID NAME	DEMAND OK	SITE_VISIT	RCD_DRWG	RETROFIT	STUBOUT	FACIL_DRWG	IND_REPORT
711	714 R2095	_	_	_			_	_
741	744 R2125							
670	673 R2054							
691	694 R2075							
718	721 R2102							
692	695 R2076							
643	646 R2027							
12		Potential demand confirmed.	Site visit complete.	Record drawings are on file.	Retrofit has been evaluated.	Stub-out is included in pipeline plans.	Facility drawing is complete.	
865	869 C1100					- 100 - 100	a compared	
145	145 R0412							
261	262 R1080							
267	269 R1107							
750	753 R1360							
653	656 R2037							
700	703 R2084							
708	711 R2092							
658	661 R2042							
621	624 R2005							
656	659 R2040							
715	718 R2099							
629	632 R2013							
639	642 R2023							
722	725 R2106							
619	622 R2003							
642	645 R2026							
627	630 R2011							
641	644 R2025							
638	641 R2022							
671	674 R2055							
705	708 R2089							
636	639 R2020							
637	640 R2021							
640	643 R2024							
644	647 R2028							
654	657 R2038							
725	728 R2109							
625	628 R2009							
668	671 R2052							
673	676 R2057							
689	692 R2073							
616	619 R2000							
628	631 R2012							
645	648 R2029							
647	650 R2031							
7		Potential demand confirmed.		Record drawings are on file.	Retrofit has been evaluated.	Stub-out is included in pipeline plans.	Facility drawing is complete.	
115	115 R0160			Record drawings are on file.				
116	116 R0170			Record drawings are on file.				
117	117 R0180			Record drawings are on file.				
126	126 R0264							
144	144 R0410		Made a site visit.					
238	238 R0630			Record drawings are not available.			Facility drawing 50% complete.	
247	247 R0976	Potential Demand Confirmed	Site visit complete.	Record drawings are on file.	Retrofit has been evaluated.		Facility Drawings are complete	

Heor	User						
	Pro. ID NAME DEMAND_OK	SITE_VISIT	RCD_DRWG	RETROFIT	STUBOUT	FACIL_DRWG	IND_REPORT
255	256 R1040	SITE_VISIT	Record drawings are on file.	RETROITI	3100001	I ACIL_DITWG	IND_INLFORT
258	259 R1065		record drawings are on me.				
630	633 R2014						
661	664 R2045						
667	670 R2051						
682	685 R2066						
693	696 R2077						
	706 R2087						
703 727	730 R2111						
	0 C0096						
0 83	83 C0262 Potential demand confirmed.	Site vicit complete	Pacard drawings are on file	Potrofit has been evaluated	Stub-out is included in pipeline plans.	Eacility drawing is complete	
91	91 C0508 Potential demand confirmed.	-	Record drawings are on file. Record drawings are on file.		Stub-out is included in pipeline plans.	Facility drawing is complete.	
871	875 C1101	Site visit complete.	Record drawings are on life.	Retiont has been evaluated.	Stub-out is included in pipeline plans.	Facility drawing is complete.	
872	876 C1102						
884	888 C2003						
885	889 C2004						
886	890 C2005						
887	891 C2006						
889	893 C2008						
890	894 C2009						
891	895 C2010						
893	897 C2012						
894	898 C2013						
895	899 C2014						
118	118 R0190		Record drawings are on file.				
125	125 R0263		3				
149	149 R0421						
152	152 R0429						
155	155 R0500	Site visit complete.	Record drawings are not available.		Stub-out is included in pipeline plans.	Facility drawing complete.	
160	160 R0523						
161	161 R0524						
164	164 R0600	Site visit complete.					
257	258 R1061		Record drawings are on file.				
816	819 R1456		Record Drawings on file.	Retrofit has been evaluated.		Facility drawing complete.	
634	637 R2018						
635	638 R2019						
648	651 R2032						
660	663 R2044						
662	665 R2046						
672	675 R2056						
699	702 R2083						
710	713 R2094						
713	716 R2097						
737 774	740 R2121 777 R2203						
77 4 775	777 R2203 778 R2204						
776	779 R2205						
777	780 R2206						
778	781 R2207						
779	782 R2208						
780	783 R2209						
781	784 R2210						

	User Pro. ID NAME DEMAND_OK	SITE_VISIT	RCD_DRWG	RETROFIT	STUBOUT	FACIL_DRWG	IND_REPORT
782	785 R2212	_	_			_	_
783	786 R2213						
784	787 R2214						
785	788 R2215						
786	789 R2216						
787	790 R2217						
788	791 R2218						
790	793 R2222						
791	794 R2223						
792	795 R2224						
793	796 R2225						
794	797 R2226						
795	798 R2227						
796	799 R2228						
817	820 R2232						
818	821 R2233						
819	822 R2234 823 R2235						
820 821	824 R2236						
822	825 R2237						
823	826 R2239						
824	827 R2240						
825	828 R2241						
826	829 R2242						
827	830 R2243						
828	831 R2244						
829	832 R2245						
830	833 R2246						
35	35 C0069 Potential demand confirmed.	Site visit complete.	Record drawings are on file.	Retrofit has been evaluated.	Stub-out is included in pipeline plans.	Facility drawing is complete.	Engr report is being prepared.
0	0 C0095	'	Ğ			, , ,	3 1 31 1
86	86 C0401 Potential demand confirmed.	Site visit complete.	Record drawings are on file.	Retrofit has been evaluated.	Stub-out is included in pipeline plans.	Facility drawing is complete.	
87	87 C0410 Potential demand confirmed.	Site visit complete.	Record drawings are not available.	Retrofit has been evaluated.	Stub-out is included in pipeline plans.	Facility drawing is complete.	Engr report is being prepared.
881	885 C0455 Potential demand confirmed.	Site visit complete.	Record drawings are on file.	Retrofit has been evaluated.	Stub-out is included in pipeline plans.		Engr report is being prepared.
89	89 C0486 Potential demand confirmed.		Record drawings are not available.		Stub-out is included in pipeline plans.	Facility drawing is complete.	Engr report is being prepared.
90	90 C0494 Potential demand confirmed.	•	Record drawings are on file.		Stub-out is included in pipeline plans.	Facility drawing is complete.	
92	92 C0532 Potential demand confirmed.	Site visit complete.	Record drawings are on file.	Retrofit has been evaluated.	Stub-out is included in pipeline plans.	Facility drawing is complete.	Engr report is being prepared.
0	0 C0640						
0	0 C0644						
0	0 C0647						
98	98 C1005 Potential demand confirmed.	•	Record drawings are on file.		Stub-out is included in pipeline plans.	Facility drawing is complete.	Engr report is being prepared.
102	102 C1009 Potential demand confirmed.	Site visit complete.	Record drawings are on file.	Retrofit has been evaluated.	Stub-out is included in pipeline plans.	Facility drawing is complete.	Engr report is being prepared.
847	851 C1083						
848 838	852 C1084 842 C2001						
876	880 C2002						
839	843 C2021 Potential demand confirmed.	Site visit complete.	Record drawings are on file.	Retrofit has been evaluated.			Engr report is being prepared.
120	120 R0210	Made a site visit.	Record drawings are on file.	Retront has been evaluated.			Engliteport is being prepared.
121	121 R0230	Made a site visit.	1.00014 drawings are on life.				
122	122 R0240	Made a site visit.	Record drawings are on file.				
123	123 R0250	Made a site visit.	Record drawings are on file.				
124	124 R0260	Made a site visit.	Record drawings are on file.				
128	128 R0270	Made a site visit.	Record drawings are on file.				
-			5				

User	User						
Pro.	Pro. ID NAME DEMAND_OK	SITE_VISIT	RCD DRWG	RETROFIT	STUBOUT	FACIL_DRWG	IND_REPORT
129	129 R0280	Made a site visit.	Record drawings are on file.			_	_
131	131 R0301	Made a site visit.	ŭ	Retrofit has been evaluated.	Stub-out is included in pipeline plans.	Facility drawing 0% complete.	Engr report is being prepared.
140	140 R0384					, , ,	3 1 31 1
143	143 R0401	Made a site visit.			Stub-out is included in pipeline plans.	Facility drawing 0% complete.	
148	148 R0420	Site visit complete.	Record drawings are on file.		Stub-out is included in pipeline plans.	, , ,	Engr report is being prepared.
150	150 R0425	•	Ŭ				3 1 31 1
151	151 R0427	Made a site visit.	Record drawings are not available.				
153	153 R0430	Made a site visit.	Record drawings are on file.			Facility drawing 50% complete.	
240	240 R0447	Made a site visit.	Record drawings are not available.			Facility drawing 25% complete.	
154	154 R0471		Ŭ			, , ,	
156	156 R0501						
157	157 R0502	Made a site visit.	Record drawings are on file.				
749	752 R0503		ŭ				
158	158 R0506						
551	554 R0602						
165	165 R0618 Potential demand confirmed.	Site visit complete.	Record drawings are not available.	Retrofit has been evaluated.	Stub-out is included in pipeline plans.	Facility drawing is complete.	Engr report is being prepared.
166		•			Stub-out is included in pipeline plans.	Facility drawing is complete.	Engr report is being prepared.
553	556 R0620	·	ŭ			, , ,	
167	167 R0621						
168	168 R0622						
169	169 R0625						
170	170 R0627						
0	0 R0628						
171	171 R0629 Potential demand confirmed.	Site visit complete.	Record drawings are on file.	Retrofit has been evaluated.	Stub-out is included in pipeline plans.	Facility drawing is complete.	Engr report is being prepared.
172	172 R0637 Potential demand confirmed.	Site visit complete.	Record drawings are not available.	Retrofit has been evaluated.	Stub-out is included in pipeline plans.	Facility drawing is complete.	Engr report is being prepared.
173	173 R0641	Made a site visit.	Record drawings are on file.		Stub-out is included in pipeline plans.	Facility drawing 0% complete.	
174	174 R0642		· ·		• • • •	, , ,	
175	175 R0643						
176	176 R0645						
177	177 R0646	Made a site visit.	Record drawings are on file.		Stub-out is included in pipeline plans.	Facility drawing 0% complete.	
178	178 R0648		•				
556	559 R0691						
190	190 R0704						
191	191 R0705	Made a site visit.			Stub-out is included in pipeline plans.	Facility drawing 0% complete.	
212	212 R0706						
213	213 R0711				Stub-out is included in pipeline plans.	Facility drawing 0% complete.	
192	192 R0724	Made a site visit.			Stub-out is included in pipeline plans.	Facility drawing 0% complete.	
195	195 R0737						
196	196 R0752 Potential demand confirmed.	Site visit complete.	Record drawings are not available.	Retrofit has been evaluated.	Stub-out is included in pipeline plans.	Facility drawing is complete.	Engr report is being prepared.
197	197 R0754						
198	198 R0757						
200	200 R0768					Facility drawing 0% complete.	
204	204 R0781						
205	205 R0782	Made a site visit.			Stub-out is included in pipeline plans.	Facility drawing 0% complete.	
207	207 R0804						
208	208 R0806						
209	209 R0814						
811	814 R0819 Potential demand confirmed.	Site visit complete.	Record drawings are not available.	Retrofit has been evaluated.	Stub-out is included in pipeline plans.	Facility drawing is complete.	Engr report is being prepared.
215	215 R0840					Facility drawing 0% complete.	
216	216 R0841					Facility drawing 0% complete.	
217	217 R0844						
218	218 R0848						

	Central Basin Municipal Water Distrct - Existing Database (Final from S. Surbey 12/16/99)									
User	User									
Pro.	Pro. ID NAME DEMAND_OK	SITE_VISIT	RCD_DRWG	RETROFIT	STUBOUT	FACIL_DRWG	IND_REPORT			
219	219 R0850		Record drawings are on file.			Facility drawing 0% complete.				
221	221 R0853	Made a site visit.	Record drawings are on file.		Stub-out is included in pipeline plans.					
222	222 R0912									
223	223 R0914									
224	224 R0916 Potential demand confirmed.	Site visit complete.	Record drawings are on file.		Stub-out is included in pipeline plans.		Engr report is being prepared.			
225	225 R0917 Potential demand confirmed.	Site visit complete.	Record drawings are on file.	Retrofit has been evaluated.	Stub-out is included in pipeline plans.		Engr report is being prepared.			
226	226 R0918	Made a site visit.			Stub-out is included in pipeline plans.					
227	227 R0927									
228	228 R0929									
538	541 R0930	Made a site visit.			Stub-out is included in pipeline plans.					
539	542 R0941									
248	248 R0978	Made a site visit.			Stub-out is included in pipeline plans.					
249	249 R0980									
250	251 R1001	Site visit complete.	Record drawings are on file.		Stub-out is included in pipeline plans.		Engr report is being prepared.			
251	252 R1002	Site visit complete.	Record drawings are on file.	Retrofit has been evaluated.	Stub-out is included in pipeline plans.		Engr report is being prepared.			
252	253 R1003									
259	260 R1073									
917	263 R1081	Made a site visit.								
262	264 R1084									
812	815 R1086									
263	265 R1095									
264	266 R1099									
265	267 R1101									
266	268 R1102									
268	270 R1120									
275	277 R1207									
277	279 R1212									
279	281 R1215									
280	282 R1216									
281	283 R1217									
282	284 R1218									
283	285 R1219									
284	286 R1220									

287 R1221

288 R1222 289 R1223

290 R1224

291 R1225

292 R1226 294 R1228

295 R1230

296 R1231

297 R1232

298 R1233

301 R1237

302 R1239 303 R1240

304 R1241

305 R1242

307 R1244

309 R1246 310 R1247

285 286

287 288

289

290

292

294

295

296

299

300

302

303

305

307

				·		•	
User	User						
	Pro. ID NAME	DEMAND_OK	SITE_VISIT	RCD_DRWG	RETROFIT	STUBOUT	FACIL_DRWG
316	318 R1273						
317	319 R1276						
607	610 R1283						
322	324 R1284						
323	325 R1286						
324	326 R1287						
325	327 R1290						
326	328 R1291						
327	329 R1292						
328	330 R1293						
330	332 R1297						
331	333 R1298						
335	337 R1302						
336	338 R1303						
815	818 R1312						
340	342 R1313						
341	343 R1314						
342	344 R1315						
343	345 R1316						
344	346 R1317						
605	608 R1318						
350	352 R1328						
352	354 R1332						
353	355 R1334						
354	356 R1338						
355	357 R1342						
356	358 R1343						
357	359 R1345						
602	605 R1346						
359	361 R1350						
360	362 R1352						
758	761 R1366						
743	746 R1443						
569	572 R1444						
591	594 R1445						
603	606 R1446						
567	570 R1447						
550	553 R1449						
558	561 R1450						
572	575 R1451						
595	598 R1452						
587	590 R1453						
589	592 R1454						
583	586 R1455						
624	627 R2008						
649	652 R2033						
652	655 R2036						
659	662 R2043						
664	667 R2048						
665	668 R2049						
675	678 R2059						
676	679 R2060						

IND_REPORT

User		OITE MOIT	DOD DDWO	DETROCIT	OTUDOUT	FACIL DDWO	IND DEDODT
	Pro. ID NAME DEMAND_OK	SITE_VISIT	RCD_DRWG	RETROFIT	STUBOUT	FACIL_DRWG	IND_REPORT
678							
686	689 R2070						
687	690 R2071						
688	691 R2072						
694	697 R2078						
696	699 R2080						
697	700 R2081						
698	701 R2082						
701	704 R2085						
702	705 R2086						
706	709 R2090						
707	710 R2091						
C	0						
C	0						
C	0						
77							
139							

	User												
Pro. F	Pro. ID NAME SUBMIT_DHS	APPRVL_DHS	RETRO_COST	FINANCING	SLCTCNCTF	CONTRACTOR PRE_DHSVST	X_CONNECT	BACKFLOW	MTR_INSTL	RETRO_DONE	SIGNS TEST	FNL_DHSVS1	USR_CONN
179	179 R0649	FALSE	FALSE	FALSE	FALSE	FALSE	FALSE	FALSE	FALSE	FALSE	FALSE FALSE	FALSE	FALSE
915	919 R1460	FALSE	FALSE	FALSE	FALSE	FALSE	FALSE	FALSE	FALSE	FALSE	FALSE FALSE	FALSE	FALSE
239	239 R0635	FALSE	FALSE	FALSE	FALSE	FALSE	FALSE	FALSE	FALSE	FALSE	FALSE FALSE	FALSE	FALSE
19	19 C0042 Info submitted to DHS.	TRUE	FALSE	FALSE	FALSE	FALSE	FALSE	FALSE	FALSE	FALSE	FALSE FALSE	FALSE	FALSE
579	582 R1420	FALSE	FALSE	FALSE	FALSE	FALSE	FALSE	FALSE	FALSE	FALSE	FALSE FALSE	FALSE	FALSE
592	595 R0958	FALSE	FALSE	FALSE	FALSE	FALSE	FALSE	FALSE	FALSE	FALSE	FALSE FALSE	FALSE	FALSE
351	353 R1331	FALSE	FALSE	FALSE	FALSE	FALSE	FALSE	FALSE	FALSE	FALSE	FALSE FALSE	FALSE	FALSE
566	569 R1413	FALSE	FALSE	FALSE	FALSE	FALSE	FALSE	FALSE	FALSE	FALSE	FALSE FALSE	FALSE	FALSE
358	360 R1348	FALSE	FALSE	FALSE	FALSE	FALSE	FALSE	FALSE	FALSE	FALSE	FALSE FALSE	FALSE	FALSE
577	580 R1421	FALSE	FALSE	FALSE	FALSE	FALSE	FALSE	FALSE	FALSE	FALSE	FALSE FALSE	FALSE	FALSE
16	16 C0038 Info submitted to DHS.	TRUE	TRUE	FALSE	TRUE	TRUE	TRUE	TRUE	TRUE	TRUE	TRUE TRUE	TRUE	TRUE
852	856 C1087	FALSE	FALSE	FALSE	FALSE	FALSE	FALSE	FALSE	FALSE	FALSE	FALSE FALSE	FALSE	FALSE
184	184 R0772	FALSE	FALSE	FALSE	FALSE	FALSE	FALSE	FALSE	FALSE	FALSE	FALSE FALSE	FALSE	FALSE
606	609 R1329	FALSE	FALSE	FALSE	FALSE	FALSE	FALSE	FALSE	FALSE	FALSE	FALSE FALSE	FALSE	FALSE
11	11 C0020 Info submitted to DHS.	TRUE	TRUE	FALSE	TRUE	TRUE	TRUE	TRUE	TRUE	TRUE	TRUE TRUE	TRUE	TRUE
535	538 R0879 Info submitted to DHS.	FALSE	FALSE	FALSE	FALSE	FALSE	FALSE	FALSE	FALSE	FALSE	FALSE FALSE	FALSE	FALSE
235	235 R0662	FALSE	FALSE	FALSE	FALSE	FALSE	FALSE	FALSE	FALSE	FALSE	FALSE FALSE	FALSE	FALSE
45	45 C0098 Info submitted to DHS.	TRUE	TRUE	FALSE	TRUE	TRUE	TRUE	TRUE	TRUE	TRUE	TRUE TRUE	TRUE	TRUE
552	555 R1422	FALSE	FALSE	FALSE	FALSE	FALSE	FALSE	FALSE	FALSE	FALSE	FALSE FALSE	FALSE	FALSE
70	70 C0234 Info submitted to DHS.	TRUE	TRUE	FALSE	TRUE	TRUE	TRUE	TRUE	TRUE	TRUE	TRUE TRUE	TRUE	TRUE
555	558 R1433	FALSE	FALSE	FALSE	FALSE	FALSE	FALSE	FALSE	FALSE	FALSE	FALSE FALSE	FALSE	FALSE
870	874 R1200	FALSE	FALSE	FALSE	FALSE	FALSE	FALSE	FALSE	FALSE	FALSE	FALSE FALSE	FALSE	FALSE
42	42 C0088 Info submitted to DHS.	TRUE	TRUE	FALSE	TRUE	TRUE	TRUE	TRUE	TRUE	TRUE	TRUE TRUE	TRUE	TRUE
615	618 R1277	FALSE	FALSE	FALSE	FALSE	FALSE	FALSE	FALSE	FALSE	FALSE	FALSE FALSE	FALSE	FALSE
14	14 C0034 Info submitted to DHS.	TRUE	FALSE	FALSE	FALSE	FALSE	FALSE	FALSE	FALSE	FALSE	FALSE FALSE	FALSE	FALSE
546	549 R0959	FALSE	FALSE	FALSE	FALSE	FALSE	FALSE	FALSE	FALSE	FALSE	FALSE FALSE	FALSE	FALSE
236	236 R0663	FALSE	FALSE	FALSE	FALSE	FALSE	FALSE	FALSE	FALSE	FALSE	FALSE FALSE	FALSE	FALSE
181	181 R0661	FALSE	FALSE	FALSE	FALSE	FALSE	FALSE	FALSE	FALSE	FALSE	FALSE FALSE	FALSE	FALSE
752	755 R0755	FALSE	FALSE	FALSE	FALSE	FALSE	FALSE	FALSE	FALSE	FALSE	FALSE FALSE	FALSE	FALSE
39	39 C0081 Info submitted to DHS.	TRUE	FALSE	FALSE	FALSE	FALSE	FALSE	FALSE	FALSE	FALSE	FALSE FALSE	FALSE	FALSE
51	51 C0106 Info submitted to DHS.	TRUE	TRUE	FALSE	TRUE	TRUE	TRUE	TRUE	TRUE	TRUE	TRUE TRUE	TRUE	TRUE
55	55 C0110 Info submitted to DHS.	TRUE	TRUE	FALSE	TRUE	TRUE	TRUE	TRUE	TRUE	TRUE	TRUE TRUE	TRUE	TRUE
814	817 R1414	FALSE	FALSE	FALSE	FALSE	FALSE	FALSE	FALSE	FALSE	FALSE	FALSE FALSE	FALSE	FALSE
36	36 C0070 Info submitted to DHS.	TRUE	TRUE	FALSE	TRUE	TRUE	TRUE	TRUE	TRUE	TRUE	TRUE TRUE	TRUE	TRUE
37	37 C0073 Info submitted to DHS.	TRUE	TRUE	FALSE	TRUE	TRUE	TRUE	TRUE	TRUE	TRUE	TRUE TRUE	TRUE	TRUE
50	50 C0105 Info submitted to DHS.	TRUE	TRUE	FALSE	TRUE	TRUE	TRUE	TRUE	TRUE	TRUE	TRUE TRUE	TRUE	TRUE
78	78 C0253 Info submitted to DHS.	TRUE	TRUE	FALSE	TRUE	TRUE	TRUE	TRUE	TRUE	TRUE	TRUE TRUE	TRUE	TRUE
194	194 R0721	FALSE	FALSE	FALSE	FALSE	FALSE	FALSE	FALSE	FALSE	FALSE	FALSE FALSE	FALSE	FALSE
547	550 R0960	FALSE	FALSE	FALSE	FALSE	FALSE	FALSE	FALSE	FALSE	FALSE	FALSE FALSE	FALSE	FALSE
147	147 R0414 Info submitted to DHS.	FALSE	FALSE	FALSE	FALSE	FALSE	FALSE	FALSE	FALSE	FALSE	FALSE FALSE	FALSE	FALSE
851	855 C1086	FALSE	FALSE	FALSE	FALSE	FALSE	FALSE	FALSE	FALSE	FALSE	FALSE FALSE	FALSE	FALSE
67	67 C0228 Info submitted to DHS.	TRUE	TRUE	TRUE	TRUE	TRUE	TRUE	TRUE	TRUE	TRUE	TRUE TRUE	TRUE	TRUE
3	3 C0008 Info submitted to DHS.	TRUE	TRUE	FALSE	TRUE	TRUE	TRUE	TRUE	TRUE	TRUE	TRUE TRUE	TRUE	TRUE
597	600 R1434	FALSE	FALSE	FALSE	FALSE	FALSE	FALSE	FALSE	FALSE	FALSE	FALSE FALSE	FALSE	FALSE
581	584 R1412	FALSE	FALSE	FALSE	FALSE	FALSE	FALSE	FALSE	FALSE	FALSE	FALSE FALSE	FALSE	FALSE
880	884 R1415	FALSE	FALSE	FALSE	FALSE	FALSE	FALSE	FALSE	FALSE	FALSE	FALSE FALSE	FALSE	FALSE
186	186 R0678	FALSE	FALSE	FALSE	FALSE	FALSE	FALSE	FALSE	FALSE	FALSE	FALSE FALSE	FALSE	FALSE
6	6 C0013 Info submitted to DHS.	TRUE	TRUE	FALSE	TRUE	TRUE	TRUE	TRUE	TRUE	TRUE	TRUE TRUE	TRUE	TRUE
253	254 R1005 Info submitted to DHS.	TRUE	TRUE	FALSE	TRUE	TRUE	TRUE	TRUE	TRUE	TRUE	TRUE TRUE	TRUE	TRUE
677	680 R2061	FALSE	FALSE	FALSE	FALSE	FALSE	FALSE	FALSE	FALSE	FALSE	FALSE FALSE	FALSE	FALSE
866	870 C0413	FALSE	FALSE	FALSE	FALSE	FALSE	FALSE	FALSE	FALSE	FALSE	FALSE FALSE	FALSE	FALSE
861	865 C1096	FALSE	FALSE	FALSE	FALSE	FALSE	FALSE	FALSE	FALSE	FALSE	FALSE FALSE	FALSE	FALSE

User	User												
Pro.	Pro. ID NAME SUBMIT_DHS	APPRVL_DHS	RETRO_COST	FINANCING	SLCTCNCTF	R CONTRACTOR PRE_DHSVST	X_CONNECT	BACKFLOW	MTR_INSTL	RETRO_DONE	SIGNS TEST	FNL_DHSVS1	USR_CONN
274	276 R1206	FALSE	FALSE	FALSE	FALSE	FALSE	FALSE	FALSE	FALSE	FALSE	FALSE FALSE	FALSE	FALSE
766	769 R1362	FALSE	FALSE	FALSE	FALSE	FALSE	FALSE	FALSE	FALSE	FALSE	FALSE FALSE	FALSE	FALSE
17	17 C0040 Info submitted to DHS.	TRUE	TRUE	FALSE	TRUE	TRUE	TRUE	TRUE	TRUE	TRUE	TRUE TRUE	TRUE	TRUE
72	72 C0236 Info submitted to DHS.	TRUE	TRUE	TRUE	TRUE	TRUE	FALSE	FALSE	FALSE	FALSE	FALSE FALSE	FALSE	FALSE
5	5 C0012 Info submitted to DHS.	TRUE	FALSE	FALSE	FALSE	TRUE	TRUE	TRUE	TRUE	FALSE	TRUE TRUE	TRUE	FALSE
611	614 R1272	FALSE	FALSE	FALSE	FALSE	FALSE	FALSE	FALSE	FALSE	FALSE	FALSE FALSE	FALSE	FALSE
738	741 R2122	FALSE	FALSE	FALSE	FALSE	FALSE	FALSE	FALSE	FALSE	FALSE	FALSE FALSE	FALSE	FALSE
18	18 C0041 Info submitted to DHS.	TRUE	TRUE	TRUE	TRUE	TRUE	TRUE	TRUE	TRUE	TRUE	TRUE TRUE	TRUE	TRUE
32	32 C0065 Info submitted to DHS.	TRUE	TRUE	FALSE	TRUE	TRUE	TRUE	TRUE	TRUE	TRUE	TRUE TRUE	TRUE	TRUE
43	43 C0091 Info submitted to DHS.	TRUE	TRUE	FALSE	TRUE	TRUE	TRUE	TRUE	TRUE	TRUE	TRUE TRUE	TRUE	TRUE
76	76 C0246 Info submitted to DHS.	TRUE	FALSE	FALSE	FALSE	FALSE	FALSE	FALSE	FALSE	FALSE	FALSE FALSE	FALSE	FALSE
764	767 C0251 Info submitted to DHS.	TRUE	FALSE	FALSE	FALSE	FALSE	FALSE	FALSE	FALSE	FALSE	FALSE FALSE	FALSE	FALSE
183	183 R0793	FALSE	FALSE	FALSE	FALSE	FALSE	FALSE	FALSE	FALSE	FALSE	FALSE FALSE	FALSE	FALSE
269	271 R1201 Info submitted to DHS.	FALSE	FALSE	FALSE	FALSE	FALSE	FALSE	FALSE	FALSE	FALSE	FALSE FALSE	FALSE	FALSE
291	293 R1227	FALSE	FALSE	FALSE	FALSE	FALSE	FALSE	FALSE	FALSE	FALSE	FALSE FALSE	FALSE	FALSE
318	320 R1278	FALSE	FALSE	FALSE	FALSE	FALSE	FALSE	FALSE	FALSE	FALSE	FALSE FALSE	FALSE	FALSE
565	568 R1432	FALSE	FALSE	FALSE	FALSE	FALSE	FALSE	FALSE	FALSE	FALSE	FALSE FALSE	FALSE	FALSE
571	574 R1437	FALSE	FALSE	FALSE	FALSE	FALSE	FALSE	FALSE	FALSE	FALSE	FALSE FALSE	FALSE	FALSE
31	31 C0064 Info submitted to DHS.	TRUE	TRUE	FALSE	TRUE	TRUE	TRUE	TRUE	TRUE	TRUE	TRUE TRUE	TRUE	TRUE
56	56 C0111 Info submitted to DHS.	TRUE	TRUE	FALSE	TRUE	TRUE	TRUE	TRUE	TRUE	TRUE	TRUE TRUE	TRUE	TRUE
860	864 C1095	FALSE	FALSE	FALSE	FALSE	FALSE	FALSE	FALSE	FALSE	FALSE	FALSE FALSE	FALSE	FALSE
879	883 C0056 Info submitted to DHS.	TRUE	FALSE	FALSE	FALSE	FALSE	FALSE	FALSE	FALSE	FALSE	FALSE FALSE	FALSE	FALSE
132	132 R0310 Info submitted to DHS.	TRUE	TRUE	FALSE	TRUE	TRUE	TRUE	TRUE	TRUE	TRUE	TRUE TRUE	TRUE	TRUE
309	311 R1249	FALSE	FALSE	FALSE	FALSE	FALSE	FALSE	FALSE	FALSE	FALSE	FALSE FALSE	FALSE	FALSE
765	768 R1376	FALSE	FALSE	FALSE	FALSE	FALSE	FALSE	FALSE	FALSE	FALSE	FALSE FALSE	FALSE	FALSE
349	351 R1325	FALSE	FALSE	FALSE	FALSE	FALSE	FALSE	FALSE	FALSE	FALSE	FALSE FALSE	FALSE	FALSE
23	23 C0051 Info submitted to DHS.	TRUE	TRUE	FALSE	TRUE	TRUE	TRUE	TRUE	TRUE	TRUE	TRUE TRUE	TRUE	FALSE
180	180 R0650	FALSE	FALSE	FALSE	FALSE	FALSE	FALSE	FALSE	FALSE	FALSE	FALSE FALSE	FALSE	FALSE
202	202 R0681	FALSE	FALSE	FALSE	FALSE	FALSE	FALSE	FALSE	FALSE	FALSE	FALSE FALSE	FALSE	FALSE
332	334 R1299	FALSE	FALSE	FALSE	FALSE	FALSE	FALSE	FALSE	FALSE	FALSE	FALSE FALSE	FALSE	FALSE
20	20 C0047 Info submitted to DHS.	TRUE	TRUE	TRUE	TRUE	TRUE	TRUE	TRUE	TRUE	TRUE	TRUE TRUE	TRUE	TRUE
188	188 R0683	FALSE	FALSE	FALSE	FALSE	FALSE	FALSE	FALSE	FALSE	FALSE	FALSE FALSE	FALSE	FALSE
244	244 R0970	FALSE	FALSE	FALSE	FALSE	FALSE	FALSE	FALSE	FALSE	FALSE	FALSE FALSE	FALSE	FALSE
297	299 R1234	FALSE	FALSE	FALSE	FALSE	FALSE	FALSE	FALSE	FALSE	FALSE	FALSE FALSE	FALSE	FALSE
789	792 R2220	FALSE	FALSE	FALSE	FALSE	FALSE	FALSE	FALSE	FALSE	FALSE	FALSE FALSE	FALSE	FALSE
26	26 C0054 Info submitted to DHS.	TRUE	TRUE	TRUE	TRUE	TRUE	TRUE	TRUE	TRUE	TRUE	TRUE TRUE	TRUE	TRUE
28	28 C0058 Info submitted to DHS.	TRUE	TRUE	TRUE	TRUE	TRUE	TRUE	TRUE	TRUE	TRUE	TRUE TRUE	TRUE	TRUE
187	187 R0679	FALSE	FALSE	FALSE	FALSE	FALSE	FALSE	FALSE	FALSE	FALSE	FALSE FALSE	FALSE	FALSE
10	10 C0019 Info submitted to DHS.	TRUE	FALSE	FALSE	FALSE	FALSE	TRUE	FALSE	FALSE	FALSE	FALSE FALSE	FALSE	FALSE
15	15 C0035 Info submitted to DHS.	TRUE	TRUE	FALSE	TRUE	TRUE	TRUE	TRUE	TRUE	TRUE	TRUE TRUE	TRUE	TRUE
52	52 C0107 Info submitted to DHS.	TRUE	FALSE	FALSE	FALSE	FALSE	FALSE	FALSE	FALSE	FALSE	FALSE FALSE	FALSE	FALSE
921	921 C2019	FALSE	FALSE	FALSE	FALSE	FALSE	FALSE	FALSE	FALSE	FALSE	FALSE FALSE	FALSE	FALSE
136	136 R0350 Info submitted to DHS.	FALSE	FALSE	FALSE	FALSE	FALSE	FALSE	FALSE	FALSE	FALSE	FALSE FALSE	FALSE	FALSE
199	199 R0760	FALSE	FALSE	FALSE	FALSE	FALSE	FALSE	FALSE	FALSE	FALSE	FALSE FALSE	FALSE	FALSE
532	535 R0824	FALSE	FALSE	FALSE	FALSE	FALSE	FALSE	FALSE	FALSE	FALSE	FALSE FALSE	FALSE	FALSE
534	537 R0836	FALSE	FALSE	FALSE	FALSE	FALSE	FALSE	FALSE	FALSE	FALSE	FALSE FALSE	FALSE	FALSE
298	300 R1235	FALSE	FALSE	FALSE	FALSE	FALSE	FALSE	FALSE	FALSE	FALSE	FALSE FALSE	FALSE	FALSE
313	315 R1253	FALSE	FALSE	FALSE	FALSE	FALSE	FALSE	FALSE	FALSE	FALSE	FALSE FALSE	FALSE	FALSE
768	771 R1377	FALSE	FALSE	FALSE	FALSE	FALSE	FALSE	FALSE	FALSE	FALSE	FALSE FALSE	FALSE	FALSE
574	577 R1438	FALSE	FALSE	FALSE	FALSE	FALSE	FALSE	FALSE	FALSE	FALSE	FALSE FALSE	FALSE	FALSE
875	879 R2248	FALSE	FALSE	FALSE	FALSE	FALSE	FALSE	FALSE	FALSE	FALSE	FALSE FALSE	FALSE	FALSE
9	9 C0016 Info submitted to DHS.	TRUE	TRUE	FALSE	TRUE	TRUE	TRUE	TRUE	TRUE	TRUE	TRUE TRUE	TRUE	TRUE

User	User												
	Pro. ID NAME SUBMIT_DHS	APPRVL DHS	RETRO COST	FINANCING	SLCTCNCTF	R CONTRACTOR PRE_DHSVST	X CONNECT	BACKFLOW	MTR INSTL	RETRO DONI	E SIGNS TEST	FNL DHSVST	USR_CONN
63	63 C0205 Info submitted to DHS.	TRUE	TRUE	TRUE	TRUE	TRUE	TRUE	TRUE	TRUE	TRUE	TRUE TRUE	TRUE	TRUE
545	548 R0956	FALSE	FALSE	FALSE	FALSE	FALSE	FALSE	FALSE	FALSE	FALSE	FALSE FALSE	FALSE	FALSE
69	69 C0233 Info submitted to DHS.	TRUE	TRUE	FALSE	TRUE	TRUE	TRUE	TRUE	TRUE	TRUE	TRUE TRUE	TRUE	TRUE
726	729 R2110	FALSE	FALSE	FALSE	FALSE	FALSE	FALSE	FALSE	FALSE	FALSE	FALSE FALSE	FALSE	FALSE
610	613 R1271	FALSE	FALSE	FALSE	FALSE	FALSE	FALSE	FALSE	FALSE	FALSE	FALSE FALSE	FALSE	FALSE
74	74 C0238 Info submitted to DHS.	TRUE	FALSE	FALSE	FALSE	FALSE	FALSE	FALSE	FALSE	FALSE	FALSE FALSE	FALSE	FALSE
81	81 C0260 Info submitted to DHS.	TRUE	TRUE	FALSE	TRUE	TRUE	TRUE	TRUE	TRUE	TRUE	TRUE TRUE	TRUE	TRUE
100	100 C1007 Info submitted to DHS.	TRUE	TRUE	FALSE	TRUE	TRUE	TRUE	TRUE	TRUE	TRUE	TRUE TRUE	TRUE	TRUE
536	539 R0900 Info submitted to DHS.	FALSE	FALSE	FALSE	FALSE	FALSE	FALSE	FALSE	FALSE	FALSE	FALSE FALSE	FALSE	FALSE
242	242 R0967	FALSE	FALSE	FALSE	FALSE	FALSE	FALSE	FALSE	FALSE	FALSE	FALSE FALSE	FALSE	FALSE
578	581 R1429	FALSE	FALSE	FALSE	FALSE	FALSE	FALSE	FALSE	FALSE	FALSE	FALSE FALSE	FALSE	FALSE
68	68 C0232 Info submitted to DHS.	TRUE	TRUE	FALSE	TRUE	TRUE	TRUE	TRUE	TRUE	TRUE	TRUE TRUE	TRUE	TRUE
79	79 C0258 Info submitted to DHS.	TRUE	TRUE	FALSE	TRUE	TRUE	TRUE	TRUE	TRUE	TRUE	TRUE TRUE	TRUE	TRUE
30	30 C0060 Info submitted to DHS.	TRUE	FALSE	FALSE	FALSE	FALSE	FALSE	FALSE	FALSE	FALSE	FALSE FALSE	FALSE	FALSE
59	59 C0116 Info submitted to DHS.	TRUE	TRUE	FALSE	TRUE	TRUE	TRUE	TRUE	TRUE	TRUE	TRUE TRUE	TRUE	TRUE
855	859 C1090	FALSE	FALSE	FALSE	FALSE	FALSE	FALSE	FALSE	FALSE	FALSE	FALSE FALSE	FALSE	FALSE
241	241 R0467	FALSE	FALSE	FALSE	FALSE	FALSE	FALSE	FALSE	FALSE	FALSE	FALSE FALSE	FALSE	FALSE
757	760 R0801	FALSE	FALSE	FALSE	FALSE	FALSE	FALSE	FALSE	FALSE	FALSE	FALSE FALSE	FALSE	FALSE
596	599 R0883	FALSE	FALSE	FALSE	FALSE	FALSE	FALSE	FALSE	FALSE	FALSE	FALSE FALSE	FALSE	FALSE
304	306 R1243	FALSE	FALSE	FALSE	FALSE	FALSE	FALSE	FALSE	FALSE	FALSE	FALSE FALSE	FALSE	FALSE
346	348 R1321	FALSE	FALSE	FALSE	FALSE	FALSE	FALSE	FALSE	FALSE	FALSE	FALSE FALSE	FALSE	FALSE
745	748 R1372	FALSE	FALSE	FALSE	FALSE	FALSE	FALSE	FALSE	FALSE	FALSE	FALSE FALSE	FALSE	FALSE
762	765 R1374	FALSE	FALSE	FALSE	FALSE	FALSE	FALSE	FALSE	FALSE	FALSE	FALSE FALSE	FALSE	FALSE
669	672 R2053	FALSE	FALSE	FALSE	FALSE	FALSE	FALSE	FALSE	FALSE	FALSE	FALSE FALSE	FALSE	FALSE
29	29 C0059 Info submitted to DHS.	TRUE	TRUE	FALSE	TRUE	TRUE	TRUE	TRUE	TRUE	TRUE	TRUE TRUE	TRUE	TRUE
40	40 C0083 Info submitted to DHS.	TRUE	FALSE	FALSE	FALSE	FALSE	FALSE	FALSE	FALSE	FALSE	FALSE FALSE	FALSE	FALSE
65	65 C0220 Info submitted to DHS.	TRUE	TRUE	FALSE	TRUE	TRUE	TRUE	TRUE	TRUE	TRUE	TRUE TRUE	TRUE	TRUE
84	84 C0263 Info submitted to DHS.	TRUE	FALSE	FALSE	FALSE	FALSE	FALSE	FALSE	FALSE	FALSE	FALSE FALSE	FALSE	FALSE
127	127 R0265 Info submitted to DHS.	TRUE	TRUE	FALSE	TRUE	FALSE	FALSE	FALSE	FALSE	FALSE	FALSE FALSE	FALSE	TRUE
537	540 R0905	FALSE	FALSE	FALSE	FALSE	FALSE	FALSE	FALSE	FALSE	FALSE	FALSE FALSE	FALSE	FALSE
245	245 R0972 Info submitted to DHS.	FALSE	FALSE	FALSE	FALSE	FALSE	FALSE	FALSE	FALSE	FALSE	FALSE FALSE	FALSE	FALSE
306	308 R1245	FALSE	FALSE	FALSE	FALSE	FALSE	FALSE	FALSE	FALSE	FALSE	FALSE FALSE	FALSE	FALSE
563	566 R1419	FALSE	FALSE	FALSE	FALSE	FALSE	FALSE	FALSE	FALSE	FALSE	FALSE FALSE	FALSE	FALSE
13	13 C0025 Info submitted to DHS.	TRUE	TRUE	FALSE	TRUE	TRUE	TRUE	TRUE	TRUE	TRUE	TRUE TRUE	TRUE	TRUE
339	341 R1309	FALSE	FALSE	FALSE	FALSE	FALSE	FALSE	FALSE	FALSE	FALSE	FALSE FALSE	FALSE	FALSE
651	654 R2035	FALSE	FALSE	FALSE	FALSE	FALSE	FALSE	FALSE	FALSE	FALSE	FALSE FALSE	FALSE	FALSE
709	712 R2093	FALSE	FALSE	FALSE	FALSE	FALSE	FALSE	FALSE	FALSE	FALSE	FALSE FALSE	FALSE	FALSE
612	615 R1270	FALSE	FALSE	FALSE	FALSE	FALSE	FALSE	FALSE	FALSE	FALSE	FALSE FALSE	FALSE	FALSE
570	573 R1427	FALSE	FALSE	FALSE	FALSE	FALSE	FALSE	FALSE	FALSE	FALSE	FALSE FALSE	FALSE	FALSE
21	21 C0049 Info submitted to DHS.	TRUE	TRUE	FALSE	TRUE	TRUE	TRUE	TRUE	TRUE	TRUE	TRUE TRUE	TRUE	TRUE
33	33 C0066 Info submitted to DHS.	TRUE	TRUE	FALSE	TRUE	TRUE	TRUE	TRUE	TRUE	TRUE	TRUE TRUE	TRUE	TRUE
46	46 C0100 Info submitted to DHS.	TRUE	TRUE	TRUE	TRUE	TRUE	TRUE	TRUE	TRUE	TRUE	TRUE TRUE	TRUE	TRUE
769	772 C0255 Info submitted to DHS.	TRUE	FALSE	FALSE	FALSE	FALSE	FALSE	FALSE	FALSE	FALSE	FALSE FALSE	FALSE	FALSE
80	80 C0259 Info submitted to DHS.	TRUE	FALSE	FALSE	FALSE	FALSE	FALSE	FALSE	FALSE	FALSE	FALSE FALSE	FALSE	FALSE
82	82 C0261 Info submitted to DHS.	TRUE	TRUE	FALSE	TRUE	TRUE	TRUE	TRUE	TRUE	TRUE	TRUE TRUE	TRUE	TRUE
869	873 C0518	FALSE	FALSE	FALSE	FALSE	FALSE	FALSE	FALSE	FALSE	FALSE	FALSE FALSE	FALSE	FALSE
831	834 C2000 Info submitted to DHS.	TRUE	TRUE	FALSE	TRUE	TRUE	TRUE	TRUE	TRUE	TRUE	TRUE TRUE	TRUE	TRUE
916	920 C2016	FALSE	FALSE	FALSE	FALSE	FALSE	FALSE	FALSE	FALSE	FALSE	FALSE FALSE	FALSE	FALSE
560	563 R0601	FALSE	FALSE	FALSE	FALSE	FALSE	FALSE	FALSE	FALSE	FALSE	FALSE FALSE	FALSE	FALSE
755	758 R0638	FALSE	FALSE	FALSE	FALSE	FALSE	FALSE	FALSE	FALSE	FALSE	FALSE FALSE	FALSE	FALSE
232	232 R0675	FALSE	FALSE	FALSE	FALSE	FALSE	FALSE	FALSE	FALSE	FALSE	FALSE FALSE	FALSE	FALSE
214	214 R0714	FALSE	FALSE	FALSE	FALSE	FALSE	FALSE	FALSE	FALSE	FALSE	FALSE FALSE	FALSE	FALSE

User	User												
Pro.	Pro. ID NAME SUBMIT_DHS	APPRVL_DHS	RETRO_COST	FINANCING	SLCTCNCTF	R CONTRACTOR PRE_DHSVST	X_CONNECT	BACKFLOW	MTR_INSTL	RETRO_DONE	SIGNS TEST	FNL_DHSVS1	USR_CONN
185	185 R0775	FALSE	FALSE	FALSE	FALSE	FALSE	FALSE	FALSE	FALSE	FALSE	FALSE FALSE	FALSE	FALSE
210	210 R0817	FALSE	FALSE	FALSE	FALSE	FALSE	FALSE	FALSE	FALSE	FALSE	FALSE FALSE	FALSE	FALSE
533	536 R0835	FALSE	FALSE	FALSE	FALSE	FALSE	FALSE	FALSE	FALSE	FALSE	FALSE FALSE	FALSE	FALSE
229	229 R0945	FALSE	FALSE	FALSE	FALSE	FALSE	FALSE	FALSE	FALSE	FALSE	FALSE FALSE	FALSE	FALSE
230	230 R0946	FALSE	FALSE	FALSE	FALSE	FALSE	FALSE	FALSE	FALSE	FALSE	FALSE FALSE	FALSE	FALSE
234	234 R0951	FALSE	FALSE	FALSE	FALSE	FALSE	FALSE	FALSE	FALSE	FALSE	FALSE FALSE	FALSE	FALSE
541	544 R0954	FALSE	FALSE	FALSE	FALSE	FALSE	FALSE	FALSE	FALSE	FALSE	FALSE FALSE	FALSE	FALSE
548	551 R0963	FALSE	FALSE	FALSE	FALSE	FALSE	FALSE	FALSE	FALSE	FALSE	FALSE FALSE	FALSE	FALSE
850	854 R1209	FALSE	FALSE	FALSE	FALSE	FALSE	FALSE	FALSE	FALSE	FALSE	FALSE FALSE	FALSE	FALSE
319	321 R1279	FALSE	FALSE	FALSE	FALSE	FALSE	FALSE	FALSE	FALSE	FALSE	FALSE FALSE	FALSE	FALSE
744	747 R1370	FALSE	FALSE	FALSE	FALSE	FALSE	FALSE	FALSE	FALSE	FALSE	FALSE FALSE	FALSE	FALSE
732	735 R2116	FALSE	FALSE	FALSE	FALSE	FALSE	FALSE	FALSE	FALSE	FALSE	FALSE FALSE	FALSE	FALSE
66	66 C0227 Info submitted to DHS.	TRUE	TRUE	TRUE	TRUE	TRUE	TRUE	TRUE	TRUE	TRUE	TRUE TRUE	TRUE	TRUE
856	860 C1091	FALSE	FALSE	FALSE	FALSE	FALSE	FALSE	FALSE	FALSE	FALSE	FALSE FALSE	FALSE	FALSE
220	220 R0677	FALSE	FALSE	FALSE	FALSE	FALSE	FALSE	FALSE	FALSE	FALSE	FALSE FALSE	FALSE	FALSE
333	335 R1300	FALSE	FALSE	FALSE	FALSE	FALSE	FALSE	FALSE	FALSE	FALSE	FALSE FALSE	FALSE	FALSE
564	567 R1431	FALSE	FALSE	FALSE	FALSE	FALSE	FALSE	FALSE	FALSE	FALSE	FALSE FALSE	FALSE	FALSE
8	8 C0015 Info submitted to DHS.	TRUE	TRUE	FALSE	TRUE	TRUE	TRUE	TRUE	TRUE	TRUE	TRUE TRUE	TRUE	TRUE
25	25 C0053 Info submitted to DHS.	TRUE	TRUE	FALSE	TRUE	TRUE	TRUE	TRUE	TRUE	TRUE	TRUE TRUE	TRUE	TRUE
146	146 R0413	FALSE	FALSE	FALSE	FALSE	FALSE	FALSE	FALSE	FALSE	FALSE	FALSE FALSE	FALSE	FALSE
189	189 R0700	FALSE	FALSE	FALSE	FALSE	FALSE	FALSE	FALSE	FALSE	FALSE	FALSE FALSE	FALSE	FALSE
582	585 R1417	FALSE	FALSE	FALSE	FALSE	FALSE	FALSE	FALSE	FALSE	FALSE	FALSE FALSE	FALSE	FALSE
580	583 R1430	FALSE	FALSE	FALSE	FALSE	FALSE	FALSE	FALSE	FALSE	FALSE	FALSE FALSE	FALSE	FALSE
772	775 R2201	FALSE	FALSE	FALSE	FALSE	FALSE	FALSE	FALSE	FALSE	FALSE	FALSE FALSE	FALSE	FALSE
57	57 C0112 Info submitted to DHS.	TRUE	FALSE	FALSE	FALSE	FALSE	FALSE	FALSE	FALSE	FALSE	FALSE FALSE	FALSE	FALSE
71	71 C0235 Info submitted to DHS.	TRUE	TRUE	TRUE	TRUE	TRUE	TRUE	TRUE	TRUE	TRUE	TRUE TRUE	TRUE	TRUE
853	857 C1088	FALSE	FALSE	FALSE	FALSE	FALSE	FALSE	FALSE	FALSE	FALSE	FALSE FALSE	FALSE	FALSE
134	134 R0330	FALSE	FALSE	FALSE	FALSE	FALSE	FALSE	FALSE	FALSE	FALSE	FALSE FALSE	FALSE	FALSE
754	757 R0676	FALSE	FALSE	FALSE	FALSE	FALSE	FALSE	FALSE	FALSE	FALSE	FALSE FALSE	FALSE	FALSE
24	24 C0052 Info submitted to DHS.	TRUE	TRUE	FALSE	TRUE	TRUE	TRUE	TRUE	TRUE	TRUE	TRUE TRUE	TRUE	TRUE
41	41 C0087 Info submitted to DHS.	TRUE	TRUE	FALSE	TRUE	TRUE	TRUE	TRUE	TRUE	TRUE	TRUE TRUE	TRUE	TRUE
888	892 C2007	FALSE	FALSE	FALSE	FALSE	FALSE	FALSE	FALSE	FALSE	FALSE	FALSE FALSE	FALSE	FALSE
892	896 C2011	FALSE	FALSE	FALSE	FALSE	FALSE	FALSE	FALSE	FALSE	FALSE	FALSE FALSE	FALSE	FALSE
138	138 R0370	TRUE	TRUE	TRUE	TRUE	TRUE	TRUE	TRUE	TRUE	TRUE	TRUE TRUE	TRUE	TRUE
272	274 R1204	FALSE	FALSE	FALSE	FALSE	FALSE	FALSE	FALSE	FALSE	FALSE	FALSE FALSE	FALSE	FALSE
594	597 R1439	FALSE	FALSE	FALSE	FALSE	FALSE	FALSE	FALSE	FALSE	FALSE	FALSE FALSE	FALSE	FALSE
631	634 R2015	FALSE	FALSE	FALSE	FALSE	FALSE	FALSE	FALSE	FALSE	FALSE	FALSE FALSE	FALSE	FALSE
633	636 R2017	FALSE	FALSE	FALSE	FALSE	FALSE	FALSE	FALSE	FALSE	FALSE	FALSE FALSE	FALSE	FALSE
54	54 C0109	FALSE	FALSE	FALSE	FALSE	FALSE	FALSE	FALSE	FALSE	FALSE	FALSE FALSE	FALSE	FALSE
64	64 C0206 Info submitted to DHS.	TRUE	TRUE	TRUE	TRUE	TRUE	TRUE	TRUE	TRUE	TRUE	TRUE TRUE	TRUE	TRUE
99	99 C1006 Info submitted to DHS.	TRUE	TRUE	FALSE	TRUE	TRUE	TRUE	TRUE	TRUE	TRUE	TRUE TRUE	TRUE	TRUE
103	103 C1077	FALSE	FALSE	FALSE	FALSE	FALSE	FALSE	FALSE	FALSE	FALSE	FALSE FALSE	FALSE	FALSE
857	861 C1092	FALSE	FALSE	FALSE	FALSE	FALSE	FALSE	FALSE	FALSE	FALSE	FALSE FALSE	FALSE	FALSE
858	862 C1093	FALSE	FALSE	FALSE	FALSE	FALSE	FALSE	FALSE	FALSE	FALSE	FALSE FALSE	FALSE	FALSE
201	201 R0770	FALSE	FALSE	FALSE	FALSE	FALSE	FALSE	FALSE	FALSE	FALSE	FALSE FALSE	FALSE	FALSE
182	182 R0790	FALSE	FALSE	FALSE	FALSE	FALSE	FALSE	FALSE	FALSE	FALSE	FALSE FALSE	FALSE	FALSE
211	211 R0821	FALSE	FALSE	FALSE	FALSE	FALSE	FALSE	FALSE	FALSE	FALSE	FALSE FALSE	FALSE	FALSE
531	534 R0822	FALSE	FALSE	FALSE	FALSE	FALSE	FALSE	FALSE	FALSE	FALSE	FALSE FALSE	FALSE	FALSE
543	546 R0947	FALSE	FALSE	FALSE	FALSE	FALSE	FALSE	FALSE	FALSE	FALSE	FALSE FALSE	FALSE	FALSE
544 542	547 R0949 Info submitted to DHS.	TRUE	TRUE	FALSE	TRUE	TRUE	TRUE	TRUE	TRUE	TRUE	TRUE TRUE	TRUE	TRUE
542	545 R0955	FALSE	FALSE	FALSE	FALSE	FALSE	FALSE	FALSE	FALSE	FALSE	FALSE FALSE	FALSE	FALSE
549	552 R0965	FALSE	FALSE	FALSE	FALSE	FALSE	FALSE	FALSE	FALSE	FALSE	FALSE FALSE	FALSE	FALSE

User	User												
	Pro. ID NAME SUBMIT_DHS	APPRVL DHS	RETRO COST	FINANCING	SLCTCNCTF	R CONTRACTOR PRE_DHSV	ST X CONNEC	T BACKFLOW	MTR INSTL	RETRO DON	E SIGNS TEST F	NL DHSVST	USR CONN
243	243 R0969	FALSE	FALSE	FALSE	FALSE	FALSE	FALSE	FALSE	FALSE	FALSE	FALSE FALSE	FALSE	FALSE
918	250 R1000 Info submitted to DHS.	TRUE	FALSE	FALSE	FALSE	FALSE	FALSE	FALSE	FALSE	FALSE	FALSE FALSE	FALSE	FALSE
273	275 R1205	FALSE	FALSE	FALSE	FALSE	FALSE	FALSE	FALSE	FALSE	FALSE	FALSE FALSE	FALSE	FALSE
278	280 R1213 Info submitted to DHS.	TRUE	TRUE	FALSE	TRUE	TRUE	TRUE	TRUE	TRUE	TRUE	TRUE TRUE	TRUE	TRUE
338	340 R1307	FALSE	FALSE	FALSE	FALSE	FALSE	FALSE	FALSE	FALSE	FALSE	FALSE FALSE	FALSE	FALSE
600	603 R1319	FALSE	FALSE	FALSE	FALSE	FALSE	FALSE	FALSE	FALSE	FALSE	FALSE FALSE	FALSE	FALSE
763	766 R1375	FALSE	FALSE	FALSE	FALSE	FALSE	FALSE	FALSE	FALSE	FALSE	FALSE FALSE	FALSE	FALSE
731	734 R2115	FALSE	FALSE	FALSE	FALSE	FALSE	FALSE	FALSE	FALSE	FALSE	FALSE FALSE	FALSE	FALSE
27	27 C0057 Info submitted to DHS.	TRUE	TRUE	FALSE	TRUE	TRUE	TRUE	TRUE	TRUE	TRUE	TRUE TRUE	TRUE	TRUE
53	53 C0108 Info submitted to DHS.	TRUE	TRUE	FALSE	TRUE	TRUE	TRUE	TRUE	TRUE	TRUE	TRUE TRUE	TRUE	TRUE
62	62 C0204 Info submitted to DHS.	TRUE	TRUE	TRUE	TRUE	TRUE	TRUE	TRUE	TRUE	TRUE	TRUE TRUE	TRUE	TRUE
868	872 C0520	FALSE	FALSE	FALSE	FALSE	FALSE	FALSE	FALSE	FALSE	FALSE	FALSE FALSE	FALSE	FALSE
864	868 C1099	FALSE	FALSE	FALSE	FALSE	FALSE	FALSE	FALSE	FALSE	FALSE	FALSE FALSE	FALSE	FALSE
114	114 R0150	FALSE	FALSE	FALSE	FALSE	FALSE	FALSE	FALSE	FALSE	FALSE	FALSE FALSE	FALSE	FALSE
347	349 R1322	FALSE	FALSE	FALSE	FALSE	FALSE	FALSE	FALSE	FALSE	FALSE	FALSE FALSE	FALSE	FALSE
593	596 R1423	FALSE	FALSE	FALSE	FALSE	FALSE	FALSE	FALSE	FALSE	FALSE	FALSE FALSE	FALSE	FALSE
728	731 R2112	FALSE	FALSE	FALSE	FALSE	FALSE	FALSE	FALSE	FALSE	FALSE	FALSE FALSE	FALSE	FALSE
730	733 R2114	FALSE	FALSE	FALSE	FALSE	FALSE	FALSE	FALSE	FALSE	FALSE	FALSE FALSE	FALSE	FALSE
44	44 C0094 Info submitted to DHS.	TRUE	FALSE	FALSE	FALSE	FALSE	FALSE	FALSE	FALSE	FALSE	FALSE FALSE	FALSE	FALSE
60	60 C0127 Info submitted to DHS.	TRUE	TRUE	TRUE	TRUE	TRUE	TRUE	TRUE	TRUE	TRUE	TRUE TRUE	TRUE	TRUE
867	871 C0462	FALSE	FALSE	FALSE	FALSE	FALSE	FALSE	FALSE	FALSE	FALSE	FALSE FALSE	FALSE	FALSE
271	273 R1203 Info submitted to DHS.	TRUE	TRUE	FALSE	TRUE	TRUE	TRUE	TRUE	TRUE	TRUE	TRUE TRUE	TRUE	TRUE
334	336 R1301	FALSE	FALSE	FALSE	FALSE	FALSE	FALSE	FALSE	FALSE	FALSE	FALSE FALSE	FALSE	FALSE
756	759 R1364	FALSE	FALSE	FALSE	FALSE	FALSE	FALSE	FALSE	FALSE	FALSE	FALSE FALSE	FALSE	FALSE
584	587 R1416	FALSE	FALSE	FALSE	FALSE	FALSE	FALSE	FALSE	FALSE	FALSE	FALSE FALSE	FALSE	FALSE
683	686 R2067	FALSE	FALSE	FALSE	FALSE	FALSE	FALSE	FALSE	FALSE	FALSE	FALSE FALSE	FALSE	FALSE
4	4 C0009 Info submitted to DHS.	TRUE	FALSE	FALSE	FALSE	TRUE	TRUE	TRUE	TRUE	FALSE	TRUE TRUE	TRUE	FALSE
22	22 C0050 Info submitted to DHS.	TRUE	TRUE	FALSE	TRUE	TRUE	TRUE	TRUE	TRUE	TRUE	TRUE TRUE	TRUE	TRUE
73	73 C0237 Info submitted to DHS.	TRUE	TRUE	TRUE	TRUE	TRUE	TRUE	TRUE	TRUE	TRUE	TRUE TRUE	TRUE	TRUE
101	101 C1008 Info submitted to DHS.	TRUE	TRUE	FALSE	TRUE	TRUE	TRUE	TRUE	TRUE	TRUE	TRUE TRUE	TRUE	TRUE
104	104 C1078 Info submitted to DHS.	TRUE	TRUE	FALSE	TRUE	TRUE	TRUE	TRUE	TRUE	TRUE	TRUE TRUE	TRUE	TRUE
106	106 C1080 Info submitted to DHS.	TRUE	TRUE	FALSE	TRUE	TRUE	TRUE	TRUE	TRUE	TRUE	TRUE TRUE	TRUE	TRUE
854	858 C1089	FALSE	FALSE	FALSE	FALSE	FALSE	FALSE	FALSE	FALSE	FALSE	FALSE FALSE	FALSE	FALSE
130	130 R0300	TRUE	TRUE	FALSE	TRUE	TRUE	TRUE	TRUE	TRUE	TRUE	TRUE TRUE	TRUE	TRUE
329	331 R1296	FALSE	FALSE	FALSE	FALSE	FALSE	FALSE	FALSE	FALSE	FALSE	FALSE FALSE	FALSE	FALSE
348	350 R1323	FALSE	FALSE	FALSE	FALSE	FALSE	FALSE	FALSE	FALSE	FALSE	FALSE FALSE	FALSE	FALSE
742	745 R1353	FALSE	FALSE	FALSE	FALSE	FALSE	FALSE	FALSE	FALSE	FALSE	FALSE FALSE	FALSE	FALSE
590	593 R1418	FALSE	FALSE	FALSE	FALSE	FALSE	FALSE	FALSE	FALSE	FALSE	FALSE FALSE	FALSE	FALSE
575	578 R1428	FALSE	FALSE	FALSE	FALSE	FALSE	FALSE	FALSE	FALSE	FALSE	FALSE FALSE	FALSE	FALSE
599	602 R1441	FALSE	FALSE	FALSE	FALSE	FALSE	FALSE	FALSE	FALSE	FALSE	FALSE FALSE	FALSE	FALSE
586	589 R1442	FALSE	FALSE	FALSE	FALSE	FALSE	FALSE	FALSE	FALSE	FALSE	FALSE FALSE	FALSE	FALSE
729	732 R2113	FALSE	FALSE	FALSE	FALSE	FALSE	FALSE	FALSE	FALSE	FALSE	FALSE FALSE	FALSE	FALSE
773	776 R2202	FALSE	FALSE	FALSE	FALSE	FALSE	FALSE	FALSE	FALSE	FALSE	FALSE FALSE	FALSE	FALSE
690	693 R2074	FALSE	FALSE	FALSE	FALSE	FALSE	FALSE	FALSE	FALSE	FALSE	FALSE FALSE	FALSE	FALSE
862	866 C1097	FALSE	FALSE	FALSE	FALSE	FALSE	FALSE	FALSE	FALSE	FALSE	FALSE FALSE	FALSE	FALSE
863	867 C1098	FALSE	FALSE	FALSE	FALSE	FALSE	FALSE	FALSE	FALSE	FALSE	FALSE FALSE	FALSE	FALSE
163	163 R0570	FALSE	FALSE	FALSE	FALSE	FALSE	FALSE	FALSE	FALSE	FALSE	FALSE FALSE	FALSE	FALSE
237	237 R0664	FALSE	FALSE	FALSE	FALSE	FALSE	FALSE	FALSE	FALSE	FALSE	FALSE FALSE	FALSE	FALSE
193	193 R0720 Info submitted to DHS.	TRUE	FALSE	FALSE	FALSE	TRUE	TRUE	TRUE	TRUE	FALSE	TRUE TRUE	TRUE	FALSE
714	717 R2098	FALSE	FALSE	FALSE	FALSE	FALSE	FALSE	FALSE	FALSE	FALSE	FALSE FALSE	FALSE	FALSE
733	736 R2117	FALSE	FALSE	FALSE	FALSE	FALSE	FALSE	FALSE	FALSE	FALSE	FALSE FALSE	FALSE	FALSE
623	626 R2007	FALSE	FALSE	FALSE	FALSE	FALSE	FALSE	FALSE	FALSE	FALSE	FALSE FALSE	FALSE	FALSE
											· · · · · ·		

User	User												
Pro.	Pro. ID NAME SUBMIT_DHS	APPRVL_DHS	RETRO_COST	FINANCING	SLCTCNCTF	R CONTRACTOR PRE_DHSVST	X_CONNECT	BACKFLOW	MTR_INSTL	RETRO_DONE	SIGNS TEST F	NL_DHSVST	USR_CONN
609	612 R1275	FALSE	FALSE	FALSE	FALSE	FALSE	FALSE	FALSE	FALSE	FALSE	FALSE FALSE	FALSE	FALSE
0	0 C0043	TRUE	TRUE	TRUE	TRUE	TRUE	TRUE	TRUE	TRUE	TRUE	TRUE TRUE	TRUE	TRUE
34	34 C0067 Info submitted to DHS.	TRUE	TRUE	FALSE	TRUE	TRUE	TRUE	TRUE	TRUE	TRUE	TRUE TRUE	TRUE	TRUE
38	38 C0075 Info submitted to DHS.	TRUE	TRUE	FALSE	TRUE	TRUE	TRUE	TRUE	TRUE	TRUE	TRUE TRUE	TRUE	TRUE
49	49 C0104 Info submitted to DHS.	TRUE	FALSE	FALSE	FALSE	FALSE	FALSE	FALSE	FALSE	FALSE	FALSE FALSE	FALSE	FALSE
75	75 C0244 Info submitted to DHS.	TRUE	TRUE	TRUE	TRUE	TRUE	TRUE	TRUE	TRUE	TRUE	TRUE TRUE	TRUE	TRUE
94	94 C1001 Info submitted to DHS.	TRUE	TRUE	FALSE	TRUE	TRUE	TRUE	TRUE	TRUE	TRUE	TRUE TRUE	TRUE	TRUE
105	105 C1079 Info submitted to DHS.	TRUE	TRUE	FALSE	TRUE	TRUE	TRUE	TRUE	TRUE	TRUE	TRUE TRUE	TRUE	TRUE
107	107 C1081 Info submitted to DHS.	TRUE	TRUE	FALSE	TRUE	TRUE	TRUE	TRUE	TRUE	TRUE	TRUE TRUE	TRUE	TRUE
849	853 C1085	TRUE	TRUE	FALSE	TRUE	TRUE	TRUE	TRUE	TRUE	TRUE	TRUE TRUE	TRUE	TRUE
859	863 C1094	FALSE	FALSE	FALSE	FALSE	FALSE	FALSE	FALSE	FALSE	FALSE	FALSE FALSE	FALSE	FALSE
203	203 R0682	FALSE	FALSE	FALSE	FALSE	FALSE	FALSE	FALSE	FALSE	FALSE	FALSE FALSE	FALSE	FALSE
321	323 R1282	FALSE	FALSE	FALSE	FALSE	FALSE	FALSE	FALSE	FALSE	FALSE	FALSE FALSE	FALSE	FALSE
767	770 R1356	FALSE	FALSE	FALSE	FALSE	FALSE	FALSE	FALSE	FALSE	FALSE	FALSE FALSE	FALSE	FALSE
588	591 R1440	FALSE	FALSE	FALSE	FALSE	FALSE	FALSE	FALSE	FALSE	FALSE	FALSE FALSE	FALSE	FALSE
771	774 R2200	FALSE	FALSE	FALSE	FALSE	FALSE	FALSE	FALSE	FALSE	FALSE	FALSE FALSE	FALSE	FALSE
724	727 R2108	FALSE	FALSE	FALSE	FALSE	FALSE	FALSE	FALSE	FALSE	FALSE	FALSE FALSE	FALSE	FALSE
2	2 C0007 Info submitted to DHS.	TRUE	TRUE	FALSE	TRUE	TRUE	TRUE	TRUE	TRUE	TRUE	TRUE TRUE	TRUE	TRUE
85	85 C0266 Info submitted to DHS.	TRUE	TRUE	FALSE	TRUE	TRUE	TRUE	TRUE	TRUE	TRUE	TRUE TRUE	TRUE	TRUE
93	93 C1000 Info submitted to DHS.	TRUE	TRUE	FALSE	TRUE	TRUE	TRUE	TRUE	TRUE	TRUE	TRUE TRUE	TRUE	TRUE
119	119 R0200	FALSE	FALSE	FALSE	FALSE	FALSE	FALSE	FALSE	FALSE	FALSE	FALSE FALSE	FALSE	FALSE
133	133 R0320	FALSE	FALSE	FALSE	FALSE	FALSE	FALSE	FALSE	FALSE	FALSE	FALSE FALSE	FALSE	FALSE
345	347 R1320	FALSE	FALSE	FALSE	FALSE	FALSE	FALSE	FALSE	FALSE	FALSE	FALSE FALSE	FALSE	FALSE
685	688 R2069	FALSE	FALSE	FALSE	FALSE	FALSE	FALSE	FALSE	FALSE	FALSE	FALSE FALSE	FALSE	FALSE
720	723 R2104	FALSE	FALSE	FALSE	FALSE	FALSE	FALSE	FALSE	FALSE	FALSE	FALSE FALSE	FALSE	FALSE
740	743 R2124	FALSE	FALSE	FALSE	FALSE	FALSE	FALSE	FALSE	FALSE	FALSE	FALSE FALSE	FALSE	FALSE
88	88 C0439 Info submitted to DHS.	TRUE	FALSE	FALSE	FALSE	FALSE	FALSE	FALSE	FALSE	FALSE	FALSE FALSE	FALSE	FALSE
112	112 R0130	FALSE	FALSE	FALSE	FALSE	FALSE	FALSE	FALSE	FALSE	FALSE	FALSE FALSE	FALSE	FALSE
256	257 R1052	FALSE	FALSE	FALSE	FALSE	FALSE	FALSE	FALSE	FALSE	FALSE	FALSE FALSE	FALSE	FALSE
270	272 R1202	FALSE	FALSE	FALSE	FALSE	FALSE	FALSE	FALSE	FALSE	FALSE	FALSE FALSE	FALSE	FALSE
310	312 R1250	FALSE	FALSE	FALSE	FALSE	FALSE	FALSE	FALSE	FALSE	FALSE	FALSE FALSE	FALSE	FALSE
311	313 R1251	FALSE	FALSE	FALSE	FALSE	FALSE	FALSE	FALSE	FALSE	FALSE	FALSE FALSE	FALSE	FALSE
770	773 R1357	FALSE	FALSE	FALSE	FALSE	FALSE	FALSE	FALSE	FALSE	FALSE	FALSE FALSE	FALSE	FALSE
759	762 R1359	FALSE	FALSE	FALSE	FALSE	FALSE	FALSE	FALSE	FALSE	FALSE	FALSE FALSE	FALSE	FALSE
608	611 R1274	FALSE	FALSE	FALSE	FALSE	FALSE	FALSE	FALSE	FALSE	FALSE	FALSE FALSE	FALSE	FALSE
657	660 R2041	FALSE	FALSE	FALSE	FALSE	FALSE	FALSE	FALSE	FALSE	FALSE	FALSE FALSE	FALSE	FALSE
674	677 R2058	FALSE	FALSE	FALSE	FALSE	FALSE	FALSE	FALSE	FALSE	FALSE	FALSE FALSE	FALSE	FALSE
813	816 C0102 Info submitted to DHS.	TRUE	TRUE	TRUE	TRUE	TRUE	TRUE	TRUE	TRUE	TRUE	TRUE TRUE	TRUE	TRUE
58	58 C0113 Info submitted to DHS.	TRUE	TRUE	FALSE	TRUE	TRUE	TRUE	TRUE	TRUE	TRUE	TRUE TRUE	TRUE	TRUE
61	61 C0201 Info submitted to DHS.	TRUE	TRUE	FALSE	TRUE	TRUE	TRUE	TRUE	TRUE	TRUE	TRUE TRUE	TRUE	TRUE
109	109 R0100	FALSE	FALSE	FALSE	FALSE	FALSE	FALSE	FALSE	FALSE	FALSE	FALSE FALSE	FALSE	FALSE
111	111 R0120	FALSE	FALSE	FALSE	FALSE	FALSE	FALSE	FALSE	FALSE	FALSE	FALSE FALSE	FALSE	FALSE
135	135 R0340	FALSE	FALSE	FALSE	FALSE	FALSE	FALSE	FALSE	FALSE	FALSE	FALSE FALSE	FALSE	FALSE
159	159 R0521	TRUE	TRUE	TRUE	TRUE	TRUE	TRUE	TRUE	TRUE	TRUE	TRUE TRUE	TRUE	TRUE
573	576 R1400	FALSE	FALSE	FALSE	FALSE	FALSE	FALSE	FALSE	FALSE	FALSE	FALSE FALSE	FALSE	FALSE
712	715 R2096	FALSE	FALSE	FALSE	FALSE	FALSE	FALSE	FALSE	FALSE	FALSE	FALSE FALSE	FALSE	FALSE
716	719 R2100	FALSE	FALSE	FALSE	FALSE	FALSE	FALSE	FALSE	FALSE	FALSE	FALSE FALSE	FALSE	FALSE
632	635 R2016	FALSE	FALSE	FALSE	FALSE	FALSE	FALSE	FALSE	FALSE	FALSE	FALSE FALSE	FALSE	FALSE
655	658 R2039	FALSE	FALSE	FALSE	FALSE	FALSE	FALSE	FALSE	FALSE	FALSE	FALSE FALSE	FALSE	FALSE
1	1 C0006 Info submitted to DHS.	TRUE	TRUE	FALSE	TRUE	TRUE	TRUE	TRUE	TRUE	TRUE	TRUE TRUE	TRUE	TRUE
108	108 C1082 Info submitted to DHS.	TRUE	TRUE	FALSE	TRUE	TRUE	TRUE	TRUE	TRUE	TRUE	TRUE TRUE	TRUE	TRUE
110	110 R0110	FALSE	FALSE	FALSE	FALSE	FALSE	FALSE	FALSE	FALSE	FALSE	FALSE FALSE	FALSE	FALSE
110	TIO NOTIO	IALUL	IALUL	IALUL	IALUL	IALOL	IALUL	IALOL	IALUL	IALUL	TALUL TALUE	IALUL	IALUL

8:59 AM

User	User												
	Pro. ID NAME SUBMIT_DHS	APPRVL DHS	RETRO COST	FINANCING	SLCTCNCTF	R CONTRACTOR PRE_DHSVS	T X CONNECT	BACKFLOW	MTR INSTL	RETRO DON	E SIGNS TEST F	NL DHSVST	USR_CONN
137	137 R0360 Info submitted to DHS.	FALSE	FALSE	FALSE	FALSE	FALSE	FALSE	FALSE	FALSE	FALSE	FALSE FALSE	_ FALSE	FÄLSE
231	231 R0665	FALSE	FALSE	FALSE	FALSE	FALSE	FALSE	FALSE	FALSE	FALSE	FALSE FALSE	FALSE	FALSE
206	206 R0800	FALSE	FALSE	FALSE	FALSE	FALSE	FALSE	FALSE	FALSE	FALSE	FALSE FALSE	FALSE	FALSE
254	255 R1039	TRUE	TRUE	FALSE	TRUE	TRUE	TRUE	TRUE	TRUE	TRUE	TRUE TRUE	TRUE	TRUE
315	317 R1269	FALSE	FALSE	FALSE	FALSE	FALSE	FALSE	FALSE	FALSE	FALSE	FALSE FALSE	FALSE	FALSE
320	322 R1280	FALSE	FALSE	FALSE	FALSE	FALSE	FALSE	FALSE	FALSE	FALSE	FALSE FALSE	FALSE	FALSE
337	339 R1306	FALSE	FALSE	FALSE	FALSE	FALSE	FALSE	FALSE	FALSE	FALSE	FALSE FALSE	FALSE	FALSE
751	754 R1358	FALSE	FALSE	FALSE	FALSE	FALSE	FALSE	FALSE	FALSE	FALSE	FALSE FALSE	FALSE	FALSE
761	764 R1363	FALSE	FALSE	FALSE	FALSE	FALSE	FALSE	FALSE	FALSE	FALSE	FALSE FALSE	FALSE	FALSE
663	666 R2047	FALSE	FALSE	FALSE	FALSE	FALSE	FALSE	FALSE	FALSE	FALSE	FALSE FALSE	FALSE	FALSE
680	683 R2064	FALSE	FALSE	FALSE	FALSE	FALSE	FALSE	FALSE	FALSE	FALSE	FALSE FALSE	FALSE	FALSE
695	698 R2079	FALSE	FALSE	FALSE	FALSE	FALSE	FALSE	FALSE	FALSE	FALSE	FALSE FALSE	FALSE	FALSE
719	722 R2103	FALSE	FALSE	FALSE	FALSE	FALSE	FALSE	FALSE	FALSE	FALSE	FALSE FALSE	FALSE	FALSE
736	739 R2120	FALSE	FALSE	FALSE	FALSE	FALSE	FALSE	FALSE	FALSE	FALSE	FALSE FALSE	FALSE	FALSE
617	620 R2001	FALSE	FALSE	FALSE	FALSE	FALSE	FALSE	FALSE	FALSE	FALSE	FALSE FALSE	FALSE	FALSE
666	669 R2050	FALSE	FALSE	FALSE	FALSE	FALSE	FALSE	FALSE	FALSE	FALSE	FALSE FALSE	FALSE	FALSE
650	653 R2034	FALSE	FALSE	FALSE	FALSE	FALSE	FALSE	FALSE	FALSE	FALSE	FALSE FALSE	FALSE	FALSE
613	616 R1281	FALSE	FALSE	FALSE	FALSE	FALSE	FALSE	FALSE	FALSE	FALSE	FALSE FALSE	FALSE	FALSE
614	617 R1294	FALSE	FALSE	FALSE	FALSE	FALSE	FALSE	FALSE	FALSE	FALSE	FALSE FALSE	FALSE	FALSE
0	0 C0044	TRUE	TRUE	TRUE	TRUE	TRUE	TRUE	TRUE	TRUE	TRUE	TRUE TRUE	TRUE	TRUE
902	906 C2015 Info submitted to DHS.	TRUE	TRUE	FALSE	TRUE	TRUE	TRUE	TRUE	TRUE	TRUE	FALSE FALSE	FALSE	TRUE
113	113 R0140	FALSE	FALSE	FALSE	FALSE	FALSE	FALSE	FALSE	FALSE	FALSE	FALSE FALSE	FALSE	FALSE
141	141 R0390	FALSE	FALSE	FALSE	FALSE	FALSE	FALSE	FALSE	FALSE	FALSE	FALSE FALSE	FALSE	FALSE
162	162 R0525	FALSE	FALSE	FALSE	FALSE	FALSE	FALSE	FALSE	FALSE	FALSE	FALSE FALSE	FALSE	FALSE
540	543 R0953	FALSE	FALSE	FALSE	FALSE	FALSE	FALSE	FALSE	FALSE	FALSE	FALSE FALSE	FALSE	FALSE
246	246 R0974	FALSE	FALSE	FALSE	FALSE	FALSE	FALSE	FALSE	FALSE	FALSE	FALSE FALSE	FALSE	FALSE
260	261 R1074	FALSE	FALSE	FALSE	FALSE	FALSE	FALSE	FALSE	FALSE	FALSE	FALSE FALSE	FALSE	FALSE
276	278 R1208	FALSE	FALSE	FALSE	FALSE	FALSE	FALSE	FALSE	FALSE	FALSE	FALSE FALSE	FALSE	FALSE
312	314 R1252	FALSE	FALSE	FALSE	FALSE	FALSE	FALSE	FALSE	FALSE	FALSE	FALSE FALSE	FALSE	FALSE
314	316 R1254	FALSE	FALSE	FALSE	FALSE	FALSE	FALSE	FALSE	FALSE	FALSE	FALSE FALSE	FALSE	FALSE
679	682 R2063	FALSE	FALSE	FALSE	FALSE	FALSE	FALSE	FALSE	FALSE	FALSE	FALSE FALSE	FALSE	FALSE
681	684 R2065	FALSE	FALSE	FALSE	FALSE	FALSE	FALSE	FALSE	FALSE	FALSE	FALSE FALSE	FALSE	FALSE
734	737 R2118	FALSE	FALSE	FALSE	FALSE	FALSE	FALSE	FALSE	FALSE	FALSE	FALSE FALSE	FALSE	FALSE
739	742 R2123	FALSE	FALSE	FALSE	FALSE	FALSE	FALSE	FALSE	FALSE	FALSE	FALSE FALSE	FALSE	FALSE
622	625 R2006	FALSE	FALSE	FALSE	FALSE	FALSE	FALSE	FALSE	FALSE	FALSE	FALSE FALSE	FALSE	FALSE
620	623 R2004	FALSE	FALSE	FALSE	FALSE	FALSE	FALSE	FALSE	FALSE	FALSE	FALSE FALSE	FALSE	FALSE
626	629 R2010	FALSE	FALSE	FALSE	FALSE	FALSE	FALSE	FALSE	FALSE	FALSE	FALSE FALSE	FALSE	FALSE
735	738 R2119	FALSE	FALSE	FALSE	FALSE	FALSE	FALSE	FALSE	FALSE	FALSE	FALSE FALSE	FALSE	FALSE
47	47 C0101 Info submitted to DHS.	TRUE	TRUE	FALSE	TRUE	TRUE	TRUE	TRUE	TRUE	TRUE	TRUE TRUE	TRUE	TRUE
48	48 C0103 Info submitted to DHS.	TRUE	TRUE	FALSE	TRUE	TRUE	TRUE	TRUE	TRUE	TRUE	TRUE TRUE	TRUE	TRUE
95	95 C1002 Info submitted to DHS.	TRUE	TRUE	FALSE	TRUE	TRUE	TRUE	TRUE	TRUE	TRUE	TRUE TRUE	TRUE	TRUE
96	96 C1003 Info submitted to DHS.	TRUE	TRUE	FALSE	TRUE	TRUE	TRUE	TRUE	TRUE	TRUE	TRUE TRUE	TRUE	TRUE
97	97 C1004 Info submitted to DHS.	TRUE	FALSE	FALSE	FALSE	TRUE	TRUE	TRUE	TRUE	FALSE	TRUE TRUE	TRUE	FALSE
142	142 R0400	FALSE	FALSE	FALSE	FALSE	FALSE	FALSE	FALSE	FALSE	FALSE	FALSE FALSE	FALSE	FALSE
233	233 R0950	FALSE	FALSE	FALSE	FALSE	FALSE	FALSE	FALSE	FALSE	FALSE	FALSE FALSE	FALSE	FALSE
704	707 R2088	FALSE	FALSE	FALSE	FALSE	FALSE	FALSE	FALSE	FALSE	FALSE	FALSE FALSE	FALSE	FALSE
717	720 R2101	FALSE	FALSE	FALSE	FALSE	FALSE	FALSE	FALSE	FALSE	FALSE	FALSE FALSE	FALSE	FALSE
721	724 R2105	FALSE	FALSE	FALSE	FALSE	FALSE	FALSE	FALSE	FALSE	FALSE	FALSE FALSE	FALSE	FALSE
618	621 R2002	FALSE	FALSE	FALSE	FALSE	FALSE	FALSE	FALSE	FALSE	FALSE	FALSE FALSE	FALSE	FALSE
646	649 R2030	FALSE	FALSE	FALSE	FALSE	FALSE	FALSE	FALSE	FALSE	FALSE	FALSE FALSE	FALSE	FALSE
723	726 R2107	FALSE	FALSE	FALSE	FALSE	FALSE	FALSE	FALSE	FALSE	FALSE	FALSE FALSE	FALSE	FALSE
684	687 R2068	FALSE	FALSE	FALSE	FALSE	FALSE	FALSE	FALSE	FALSE	FALSE	FALSE FALSE	FALSE	FALSE

User	User												
Pro.	Pro. ID NAME SUBMIT_DHS	APPRVL_DHS	RETRO_COST	FINANCING	SLCTCNCTF	R CONTRACTOR PRE_DHSVST	X_CONNECT	BACKFLOW	MTR_INSTL	RETRO_DONE	SIGNS TEST	FNL_DHSVS7	USR_CONN
711	714 R2095	FALSE	FALSE	FALSE	FALSE	FALSE	FALSE	FALSE	FALSE	FALSE	FALSE FALSE	FALSE	FALSE
741	744 R2125	FALSE	FALSE	FALSE	FALSE	FALSE	FALSE	FALSE	FALSE	FALSE	FALSE FALSE	FALSE	FALSE
670	673 R2054	FALSE	FALSE	FALSE	FALSE	FALSE	FALSE	FALSE	FALSE	FALSE	FALSE FALSE	FALSE	FALSE
691	694 R2075	FALSE	FALSE	FALSE	FALSE	FALSE	FALSE	FALSE	FALSE	FALSE	FALSE FALSE	FALSE	FALSE
718	721 R2102	FALSE	FALSE	FALSE	FALSE	FALSE	FALSE	FALSE	FALSE	FALSE	FALSE FALSE	FALSE	FALSE
692	695 R2076	FALSE	FALSE	FALSE	FALSE	FALSE	FALSE	FALSE	FALSE	FALSE	FALSE FALSE	FALSE	FALSE
643	646 R2027	FALSE	FALSE	FALSE	FALSE	FALSE	FALSE	FALSE	FALSE	FALSE	FALSE FALSE	FALSE	FALSE
12	12 C0022 Info submitted to DHS.	TRUE	FALSE	FALSE	FALSE	FALSE	TRUE	FALSE	FALSE	FALSE	FALSE FALSE	FALSE	FALSE
865	869 C1100	FALSE	FALSE	FALSE	FALSE	FALSE	FALSE	FALSE	FALSE	FALSE	FALSE FALSE	FALSE	FALSE
145	145 R0412	FALSE	FALSE	FALSE	FALSE	FALSE	FALSE	FALSE	FALSE	FALSE	FALSE FALSE	FALSE	FALSE
261	262 R1080	FALSE	FALSE	FALSE	FALSE	FALSE	FALSE	FALSE	FALSE	FALSE	FALSE FALSE	FALSE	FALSE
267	269 R1107	FALSE	FALSE	FALSE	FALSE	FALSE	FALSE	FALSE	FALSE	FALSE	FALSE FALSE	FALSE	FALSE
750	753 R1360	FALSE	FALSE	FALSE	FALSE	FALSE	FALSE	FALSE	FALSE	FALSE	FALSE FALSE	FALSE	FALSE
653	656 R2037	FALSE	FALSE	FALSE	FALSE	FALSE	FALSE	FALSE	FALSE	FALSE	FALSE FALSE	FALSE	FALSE
700	703 R2084	FALSE	FALSE	FALSE	FALSE	FALSE	FALSE	FALSE	FALSE	FALSE	FALSE FALSE	FALSE	FALSE
708	711 R2092	FALSE	FALSE	FALSE	FALSE	FALSE	FALSE	FALSE	FALSE	FALSE	FALSE FALSE	FALSE	FALSE
658	661 R2042	FALSE	FALSE	FALSE	FALSE	FALSE	FALSE	FALSE	FALSE	FALSE	FALSE FALSE	FALSE	FALSE
621	624 R2005	FALSE	FALSE	FALSE	FALSE	FALSE	FALSE	FALSE	FALSE	FALSE	FALSE FALSE	FALSE	FALSE
656	659 R2040	FALSE	FALSE	FALSE	FALSE	FALSE	FALSE	FALSE	FALSE	FALSE	FALSE FALSE	FALSE	FALSE
715	718 R2099	FALSE	FALSE	FALSE	FALSE	FALSE	FALSE	FALSE	FALSE	FALSE	FALSE FALSE	FALSE	FALSE
629	632 R2013	FALSE	FALSE	FALSE	FALSE	FALSE	FALSE	FALSE	FALSE	FALSE	FALSE FALSE	FALSE	FALSE
639	642 R2023	FALSE	FALSE	FALSE	FALSE	FALSE	FALSE	FALSE	FALSE	FALSE	FALSE FALSE	FALSE	FALSE
722	725 R2106	FALSE	FALSE	FALSE	FALSE	FALSE	FALSE	FALSE	FALSE	FALSE	FALSE FALSE	FALSE	FALSE
619	622 R2003	FALSE	FALSE	FALSE	FALSE	FALSE	FALSE	FALSE	FALSE	FALSE	FALSE FALSE	FALSE	FALSE
642	645 R2026	FALSE	FALSE	FALSE	FALSE	FALSE	FALSE	FALSE	FALSE	FALSE	FALSE FALSE	FALSE	FALSE
627	630 R2011	FALSE	FALSE	FALSE	FALSE	FALSE	FALSE	FALSE	FALSE	FALSE	FALSE FALSE	FALSE	FALSE
641	644 R2025	FALSE	FALSE	FALSE	FALSE	FALSE	FALSE	FALSE	FALSE	FALSE	FALSE FALSE	FALSE	FALSE
638	641 R2022	FALSE	FALSE	FALSE	FALSE	FALSE	FALSE	FALSE	FALSE	FALSE	FALSE FALSE	FALSE	FALSE
671	674 R2055	FALSE	FALSE	FALSE	FALSE	FALSE	FALSE	FALSE	FALSE	FALSE	FALSE FALSE	FALSE	FALSE
705	708 R2089	FALSE	FALSE	FALSE	FALSE	FALSE	FALSE	FALSE	FALSE	FALSE	FALSE FALSE	FALSE	FALSE
636	639 R2020	FALSE	FALSE	FALSE	FALSE	FALSE	FALSE	FALSE	FALSE	FALSE	FALSE FALSE	FALSE	FALSE
637	640 R2021	FALSE	FALSE	FALSE	FALSE	FALSE	FALSE	FALSE	FALSE	FALSE	FALSE FALSE	FALSE	FALSE
640	643 R2024	FALSE	FALSE	FALSE	FALSE	FALSE	FALSE	FALSE	FALSE	FALSE	FALSE FALSE	FALSE	FALSE
644	647 R2028	FALSE	FALSE	FALSE	FALSE	FALSE	FALSE	FALSE	FALSE	FALSE	FALSE FALSE	FALSE	FALSE
654	657 R2038	FALSE	FALSE	FALSE	FALSE	FALSE	FALSE	FALSE	FALSE	FALSE	FALSE FALSE	FALSE	FALSE
725	728 R2109	FALSE	FALSE	FALSE	FALSE	FALSE	FALSE	FALSE	FALSE	FALSE	FALSE FALSE	FALSE	FALSE
625	628 R2009	FALSE	FALSE	FALSE	FALSE	FALSE	FALSE	FALSE	FALSE	FALSE	FALSE FALSE	FALSE	FALSE
668	671 R2052	FALSE	FALSE	FALSE	FALSE	FALSE	FALSE	FALSE	FALSE	FALSE	FALSE FALSE	FALSE	FALSE
673	676 R2057	FALSE	FALSE	FALSE	FALSE	FALSE	FALSE	FALSE	FALSE	FALSE	FALSE FALSE	FALSE	FALSE
689	692 R2073	FALSE	FALSE	FALSE	FALSE	FALSE	FALSE	FALSE	FALSE	FALSE	FALSE FALSE	FALSE	FALSE
616	619 R2000	FALSE	FALSE	FALSE	FALSE	FALSE	FALSE	FALSE	FALSE	FALSE	FALSE FALSE	FALSE	FALSE
628	631 R2012	FALSE	FALSE	FALSE	FALSE	FALSE	FALSE	FALSE	FALSE	FALSE	FALSE FALSE	FALSE	FALSE
645	648 R2029	FALSE	FALSE	FALSE	FALSE	FALSE	FALSE	FALSE	FALSE	FALSE	FALSE FALSE	FALSE	FALSE
647	650 R2031	FALSE	FALSE	FALSE	FALSE	FALSE	FALSE	FALSE	FALSE	FALSE	FALSE FALSE	FALSE	FALSE
7	7 C0014 Info submitted to DHS.	TRUE	TRUE	FALSE	TRUE	TRUE	TRUE	TRUE	TRUE	TRUE	TRUE TRUE	TRUE	TRUE
115	115 R0160	FALSE	FALSE	FALSE	FALSE	FALSE	FALSE	FALSE	FALSE	FALSE	FALSE FALSE	FALSE	FALSE
116	116 R0170	FALSE	FALSE	FALSE	FALSE	FALSE	FALSE	FALSE	FALSE	FALSE	FALSE FALSE	FALSE	FALSE
117	117 R0180	FALSE	FALSE	FALSE	FALSE	FALSE	FALSE	FALSE	FALSE	FALSE	FALSE FALSE	FALSE	FALSE
126	126 R0264	FALSE	FALSE	FALSE	FALSE	FALSE	FALSE	FALSE	FALSE	FALSE	FALSE FALSE	FALSE	FALSE
144	144 R0410	FALSE	FALSE	FALSE	FALSE	FALSE	FALSE	FALSE	FALSE	FALSE	FALSE FALSE	FALSE	FALSE
238	238 R0630	FALSE	FALSE	FALSE	FALSE	FALSE	FALSE	FALSE	FALSE	FALSE	FALSE FALSE	FALSE	FALSE
247	247 R0976	FALSE	FALSE	FALSE	FALSE	FALSE	FALSE	FALSE	FALSE	FALSE	FALSE FALSE	FALSE	FALSE
	=:: ''**'					.,							

User	User												
Pro.	Pro. ID NAME SUBMIT_DHS	APPRVL_DHS	RETRO_COST	FINANCING	SLCTCNCTF	R CONTRACTOR PRE_DHSVST	X_CONNECT	BACKFLOW	MTR_INSTL	RETRO_DONE	SIGNS TEST	FNL_DHSVS7	USR_CONN
255	256 R1040	FALSE	FALSE	FALSE	FALSE	FALSE	FALSE	FALSE	FALSE	FALSE	FALSE FALSE	FALSE	FALSE
258	259 R1065	FALSE	FALSE	FALSE	FALSE	FALSE	FALSE	FALSE	FALSE	FALSE	FALSE FALSE	FALSE	FALSE
630	633 R2014	FALSE	FALSE	FALSE	FALSE	FALSE	FALSE	FALSE	FALSE	FALSE	FALSE FALSE	FALSE	FALSE
661	664 R2045	FALSE	FALSE	FALSE	FALSE	FALSE	FALSE	FALSE	FALSE	FALSE	FALSE FALSE	FALSE	FALSE
667	670 R2051	FALSE	FALSE	FALSE	FALSE	FALSE	FALSE	FALSE	FALSE	FALSE	FALSE FALSE	FALSE	FALSE
682	685 R2066	FALSE	FALSE	FALSE	FALSE	FALSE	FALSE	FALSE	FALSE	FALSE	FALSE FALSE	FALSE	FALSE
693	696 R2077	FALSE	FALSE	FALSE	FALSE	FALSE	FALSE	FALSE	FALSE	FALSE	FALSE FALSE	FALSE	FALSE
703	706 R2087	FALSE	FALSE	FALSE	FALSE	FALSE	FALSE	FALSE	FALSE	FALSE	FALSE FALSE	FALSE	FALSE
727	730 R2111	FALSE	FALSE	FALSE	FALSE	FALSE	FALSE	FALSE	FALSE	FALSE	FALSE FALSE	FALSE	FALSE
0	0 C0096	TRUE	TRUE	TRUE	TRUE	TRUE	TRUE	TRUE	TRUE	TRUE	TRUE TRUE	TRUE	TRUE
83	83 C0262 Info submitted to DHS.	TRUE	TRUE	FALSE	TRUE	TRUE	TRUE	TRUE	TRUE	TRUE	TRUE TRUE	TRUE	TRUE
91	91 C0508 Info submitted to DHS.	TRUE	FALSE	FALSE	FALSE	FALSE	FALSE	FALSE	FALSE	FALSE	FALSE FALSE	FALSE	FALSE
871	875 C1101	FALSE	FALSE	FALSE	FALSE	FALSE	FALSE	FALSE	FALSE	FALSE	FALSE FALSE	FALSE	FALSE
872	876 C1102	FALSE	FALSE	FALSE	FALSE	FALSE	FALSE	FALSE	FALSE	FALSE	FALSE FALSE	FALSE	FALSE
884	888 C2003	FALSE	FALSE	FALSE	FALSE	FALSE	FALSE	FALSE	FALSE	FALSE	FALSE FALSE	FALSE	FALSE
885	889 C2004	FALSE	FALSE	FALSE	FALSE	FALSE	FALSE	FALSE	FALSE	FALSE	FALSE FALSE	FALSE	FALSE
886	890 C2005	FALSE	FALSE	FALSE	FALSE	FALSE	FALSE	FALSE	FALSE	FALSE	FALSE FALSE	FALSE	FALSE
887	891 C2006	FALSE	FALSE	FALSE	FALSE	FALSE	FALSE	FALSE	FALSE	FALSE	FALSE FALSE	FALSE	FALSE
889	893 C2008	FALSE	FALSE	FALSE	FALSE	FALSE	FALSE	FALSE	FALSE	FALSE	FALSE FALSE	FALSE	FALSE
890	894 C2009	FALSE	FALSE	FALSE	FALSE	FALSE	FALSE	FALSE	FALSE	FALSE	FALSE FALSE	FALSE	FALSE
891	895 C2010	FALSE	FALSE	FALSE	FALSE	FALSE	FALSE	FALSE	FALSE	FALSE	FALSE FALSE	FALSE	FALSE
893	897 C2012	FALSE	FALSE	FALSE	FALSE	FALSE	FALSE	FALSE	FALSE	FALSE	FALSE FALSE	FALSE	FALSE
894	898 C2013	FALSE	FALSE	FALSE	FALSE	FALSE	FALSE	FALSE	FALSE	FALSE	FALSE FALSE	FALSE	FALSE
895	899 C2014	FALSE	FALSE	FALSE	FALSE	FALSE	FALSE	FALSE	FALSE	FALSE	FALSE FALSE	FALSE	FALSE
118	118 R0190	FALSE	FALSE	FALSE	FALSE	FALSE	FALSE	FALSE	FALSE	FALSE	FALSE FALSE	FALSE	FALSE
125	125 R0263	FALSE	FALSE	FALSE	FALSE	FALSE	FALSE	FALSE	FALSE	FALSE	FALSE FALSE	FALSE	FALSE
149	149 R0421	FALSE	FALSE	FALSE	FALSE	FALSE	FALSE	FALSE	FALSE	FALSE	FALSE FALSE	FALSE	FALSE
152	152 R0429	FALSE	FALSE	FALSE	FALSE	FALSE	FALSE	FALSE	FALSE	FALSE	FALSE FALSE	FALSE	FALSE
155	155 R0500 Info submitted to DHS.	FALSE	FALSE	FALSE	FALSE	FALSE	FALSE	FALSE	FALSE	FALSE	FALSE FALSE	FALSE	FALSE
160	160 R0523	FALSE	FALSE	FALSE	FALSE	FALSE	FALSE	FALSE	FALSE	FALSE	FALSE FALSE	FALSE	FALSE
161	161 R0524	FALSE	FALSE	FALSE	FALSE	FALSE	FALSE	FALSE	FALSE	FALSE	FALSE FALSE	FALSE	FALSE
164	164 R0600	FALSE	FALSE	FALSE	FALSE	FALSE	FALSE	FALSE	FALSE	FALSE	FALSE FALSE	FALSE	FALSE
257	258 R1061	FALSE	FALSE	FALSE	FALSE	FALSE	FALSE	FALSE	FALSE	FALSE	FALSE FALSE	FALSE	FALSE
816	819 R1456	FALSE	FALSE	FALSE	FALSE	FALSE	FALSE	FALSE	FALSE	FALSE	FALSE FALSE	FALSE	FALSE
634	637 R2018	FALSE	FALSE	FALSE	FALSE	FALSE	FALSE	FALSE	FALSE	FALSE	FALSE FALSE	FALSE	FALSE
635	638 R2019	FALSE	FALSE	FALSE	FALSE	FALSE	FALSE	FALSE	FALSE	FALSE	FALSE FALSE	FALSE	FALSE
648	651 R2032	FALSE	FALSE	FALSE	FALSE	FALSE	FALSE	FALSE	FALSE	FALSE	FALSE FALSE	FALSE	FALSE
660	663 R2044	FALSE	FALSE	FALSE	FALSE	FALSE	FALSE	FALSE	FALSE	FALSE	FALSE FALSE	FALSE	FALSE
662	665 R2046	FALSE	FALSE	FALSE	FALSE	FALSE	FALSE	FALSE	FALSE	FALSE	FALSE FALSE	FALSE	FALSE
672	675 R2056	FALSE	FALSE	FALSE	FALSE	FALSE	FALSE	FALSE	FALSE	FALSE	FALSE FALSE	FALSE	FALSE
699	702 R2083	FALSE	FALSE	FALSE	FALSE	FALSE	FALSE	FALSE	FALSE	FALSE	FALSE FALSE	FALSE	FALSE
710	713 R2094	FALSE	FALSE	FALSE	FALSE	FALSE	FALSE	FALSE	FALSE	FALSE	FALSE FALSE	FALSE	FALSE
713	716 R2097	FALSE	FALSE	FALSE	FALSE	FALSE	FALSE	FALSE	FALSE	FALSE	FALSE FALSE	FALSE	FALSE
737	740 R2121	FALSE	FALSE	FALSE	FALSE	FALSE	FALSE	FALSE	FALSE	FALSE	FALSE FALSE	FALSE	FALSE
774	777 R2203	FALSE	FALSE	FALSE	FALSE	FALSE	FALSE	FALSE	FALSE	FALSE	FALSE FALSE	FALSE	FALSE
775	777 R2203 778 R2204	FALSE	FALSE	FALSE	FALSE	FALSE	FALSE	FALSE	FALSE	FALSE	FALSE FALSE	FALSE	FALSE
776	779 R2205	FALSE	FALSE	FALSE	FALSE	FALSE	FALSE	FALSE	FALSE	FALSE	FALSE FALSE	FALSE	FALSE
777	780 R2206	FALSE	FALSE	FALSE	FALSE	FALSE	FALSE	FALSE	FALSE	FALSE	FALSE FALSE	FALSE	FALSE
778	781 R2207	FALSE	FALSE	FALSE	FALSE	FALSE	FALSE	FALSE	FALSE	FALSE	FALSE FALSE	FALSE	FALSE
779	782 R2208	FALSE	FALSE	FALSE	FALSE	FALSE	FALSE	FALSE	FALSE	FALSE	FALSE FALSE	FALSE	FALSE
780	783 R2209	FALSE	FALSE	FALSE	FALSE	FALSE	FALSE	FALSE	FALSE	FALSE	FALSE FALSE	FALSE	FALSE
780 781	784 R2210	FALSE	FALSE	FALSE	FALSE	FALSE	FALSE	FALSE	FALSE	FALSE	FALSE FALSE	FALSE	FALSE
701	IOT INCLIO	IALUL	IALOL	IALOL	IALUL	IALOL	IALUL	IALUL	IALUL	IALUL	I ALUL I ALUL	IALUL	IALUL

User	User												
Pro.	Pro. ID NAME SUBMIT_DHS	APPRVL_DHS	RETRO_COST	FINANCING	SLCTCNCT	R CONTRACTOR PRE_DHSVST	X_CONNECT	BACKFLOW	MTR_INSTL	RETRO_DONE	SIGNS TEST	FNL_DHSVS7	USR_CONN
782	785 R2212	FALSE	FALSE	FALSE	FALSE	FALSE	FALSE	FALSE	FALSE	FALSE	FALSE FALSE	FALSE	FALSE
783	786 R2213	FALSE	FALSE	FALSE	FALSE	FALSE	FALSE	FALSE	FALSE	FALSE	FALSE FALSE	FALSE	FALSE
784	787 R2214	FALSE	FALSE	FALSE	FALSE	FALSE	FALSE	FALSE	FALSE	FALSE	FALSE FALSE	FALSE	FALSE
785	788 R2215	FALSE	FALSE	FALSE	FALSE	FALSE	FALSE	FALSE	FALSE	FALSE	FALSE FALSE	FALSE	FALSE
786	789 R2216	FALSE	FALSE	FALSE	FALSE	FALSE	FALSE	FALSE	FALSE	FALSE	FALSE FALSE	FALSE	FALSE
787	790 R2217	FALSE	FALSE	FALSE	FALSE	FALSE	FALSE	FALSE	FALSE	FALSE	FALSE FALSE	FALSE	FALSE
788	791 R2218	FALSE	FALSE	FALSE	FALSE	FALSE	FALSE	FALSE	FALSE	FALSE	FALSE FALSE	FALSE	FALSE
790	793 R2222	FALSE	FALSE	FALSE	FALSE	FALSE	FALSE	FALSE	FALSE	FALSE	FALSE FALSE	FALSE	FALSE
791	794 R2223	FALSE	FALSE	FALSE	FALSE	FALSE	FALSE	FALSE	FALSE	FALSE	FALSE FALSE	FALSE	FALSE
792	795 R2224	FALSE	FALSE	FALSE	FALSE	FALSE	FALSE	FALSE	FALSE	FALSE	FALSE FALSE	FALSE	FALSE
793	796 R2225	FALSE	FALSE	FALSE	FALSE	FALSE	FALSE	FALSE	FALSE	FALSE	FALSE FALSE	FALSE	FALSE
794	797 R2226	FALSE	FALSE	FALSE	FALSE	FALSE	FALSE	FALSE	FALSE	FALSE	FALSE FALSE	FALSE	FALSE
795	798 R2227	FALSE	FALSE	FALSE	FALSE	FALSE	FALSE	FALSE	FALSE	FALSE	FALSE FALSE	FALSE	FALSE
796	799 R2228	FALSE	FALSE	FALSE	FALSE	FALSE	FALSE	FALSE	FALSE	FALSE	FALSE FALSE	FALSE	FALSE
817	820 R2232	FALSE	FALSE	FALSE	FALSE	FALSE	FALSE	FALSE	FALSE	FALSE	FALSE FALSE	FALSE	FALSE
818	821 R2233	FALSE	FALSE	FALSE	FALSE	FALSE	FALSE	FALSE	FALSE	FALSE	FALSE FALSE	FALSE	FALSE
819	822 R2234	FALSE	FALSE	FALSE	FALSE	FALSE	FALSE	FALSE	FALSE	FALSE	FALSE FALSE	FALSE	FALSE
820	823 R2235	FALSE	FALSE	FALSE	FALSE	FALSE	FALSE	FALSE	FALSE	FALSE	FALSE FALSE	FALSE	FALSE
821	824 R2236	FALSE	FALSE	FALSE	FALSE	FALSE	FALSE	FALSE	FALSE	FALSE	FALSE FALSE	FALSE	FALSE
822	825 R2237	FALSE	FALSE	FALSE	FALSE	FALSE	FALSE	FALSE	FALSE	FALSE	FALSE FALSE	FALSE	FALSE
823	826 R2239	FALSE	FALSE	FALSE	FALSE	FALSE	FALSE	FALSE	FALSE	FALSE	FALSE FALSE	FALSE	FALSE
824	827 R2240	FALSE	FALSE	FALSE	FALSE	FALSE	FALSE	FALSE	FALSE	FALSE	FALSE FALSE	FALSE	FALSE
825	828 R2241	FALSE	FALSE	FALSE	FALSE	FALSE	FALSE	FALSE	FALSE	FALSE	FALSE FALSE	FALSE	FALSE
826	829 R2242	FALSE	FALSE	FALSE	FALSE	FALSE	FALSE	FALSE	FALSE	FALSE	FALSE FALSE	FALSE	FALSE
827	830 R2243	FALSE	FALSE	FALSE	FALSE	FALSE	FALSE	FALSE	FALSE	FALSE	FALSE FALSE	FALSE	FALSE
828	831 R2244	FALSE	FALSE	FALSE	FALSE	FALSE	FALSE	FALSE	FALSE	FALSE	FALSE FALSE	FALSE	FALSE
829	832 R2245	FALSE	FALSE	FALSE	FALSE	FALSE	FALSE	FALSE	FALSE	FALSE	FALSE FALSE	FALSE	FALSE
830	833 R2246	FALSE	FALSE	FALSE	FALSE	FALSE	FALSE	FALSE	FALSE	FALSE	FALSE FALSE	FALSE	FALSE
35	35 C0069	FALSE	FALSE	FALSE	FALSE	FALSE	FALSE	FALSE	TRUE	FALSE	FALSE FALSE	FALSE	FALSE
0	0 C0095	FALSE	FALSE	FALSE	FALSE	FALSE	FALSE	FALSE	FALSE	FALSE	FALSE FALSE	FALSE	FALSE
86	86 C0401	FALSE	FALSE	FALSE	FALSE	FALSE	FALSE	FALSE	FALSE	FALSE	FALSE FALSE	FALSE	FALSE
87	87 C0410 Info submitted to DHS.	TRUE	FALSE	FALSE	FALSE	TRUE	TRUE	TRUE	TRUE	FALSE	TRUE TRUE	TRUE	FALSE
881	885 C0455	FALSE	FALSE	FALSE	FALSE	FALSE	FALSE	FALSE	FALSE	FALSE	FALSE FALSE	FALSE	FALSE
89	89 C0486 Info submitted to DHS.	TRUE	FALSE	FALSE	FALSE	TRUE	TRUE	TRUE	TRUE	FALSE	TRUE TRUE	TRUE	FALSE
90	90 C0494 Info submitted to DHS.	TRUE	TRUE	FALSE	TRUE	TRUE	TRUE	TRUE	TRUE	TRUE	TRUE TRUE	TRUE	TRUE
92	92 C0532 Info submitted to DHS.	TRUE	FALSE	FALSE	FALSE	FALSE	FALSE	FALSE	FALSE	FALSE	FALSE FALSE	FALSE	FALSE
0	0 C0640	FALSE	FALSE	FALSE	FALSE	FALSE	FALSE	FALSE	FALSE	FALSE	FALSE FALSE	FALSE	FALSE
0	0 C0644	FALSE	FALSE	FALSE	FALSE	FALSE	FALSE	FALSE	FALSE	FALSE	FALSE FALSE	FALSE	FALSE
0	0 C0647	FALSE	FALSE	FALSE	FALSE	FALSE	FALSE	FALSE	FALSE	FALSE	FALSE FALSE	FALSE	FALSE
98	98 C1005 Info submitted to DHS.	TRUE	FALSE	FALSE	FALSE	FALSE	FALSE	FALSE	FALSE	FALSE	FALSE FALSE	FALSE	FALSE
102	102 C1009 Info submitted to DHS.	TRUE	TRUE	FALSE	TRUE	TRUE	TRUE	TRUE	TRUE	TRUE	TRUE TRUE	TRUE	TRUE
847	851 C1083	FALSE	FALSE	FALSE	FALSE	FALSE	FALSE	FALSE	FALSE	FALSE	FALSE FALSE	FALSE	FALSE
848	852 C1084	FALSE	FALSE	FALSE	FALSE	FALSE	FALSE	FALSE	FALSE	FALSE	FALSE FALSE	FALSE	FALSE
838	842 C2001	FALSE	FALSE	FALSE	FALSE	FALSE	FALSE	FALSE	FALSE	FALSE	FALSE FALSE	FALSE	FALSE
876	880 C2002	FALSE	FALSE	FALSE	FALSE	FALSE	FALSE	FALSE	FALSE	FALSE	FALSE FALSE	FALSE	FALSE
839	843 C2021	TRUE	TRUE	TRUE	TRUE	TRUE	TRUE	TRUE	TRUE	TRUE	FALSE FALSE	FALSE	TRUE
120	120 R0210	FALSE	FALSE	FALSE	FALSE	FALSE	FALSE	FALSE	FALSE	FALSE	FALSE FALSE	FALSE	FALSE
121	121 R0230	FALSE	FALSE	FALSE	FALSE	FALSE	FALSE	FALSE	FALSE	FALSE	FALSE FALSE	FALSE	FALSE
122	122 R0240	FALSE	FALSE	FALSE	FALSE	FALSE	FALSE	FALSE	FALSE	FALSE	FALSE FALSE	FALSE	FALSE
123	123 R0250	FALSE	FALSE	FALSE	FALSE	FALSE	FALSE	FALSE	FALSE	FALSE	FALSE FALSE	FALSE	FALSE
124	124 R0260	FALSE	FALSE	FALSE	FALSE	FALSE	FALSE	FALSE	FALSE	FALSE	FALSE FALSE	FALSE	FALSE
128	128 R0270 Info submitted to DHS.	FALSE	FALSE	FALSE	FALSE	FALSE	FALSE	FALSE	FALSE	FALSE	FALSE FALSE	FALSE	FALSE
0						.,							

User	User												
Pro.	Pro. ID NAME SUBMIT_DHS	APPRVL_DHS	RETRO_COST	FINANCING	SLCTCNCTF	R CONTRACTOR PRE_DHSVST	X_CONNECT	BACKFLOW	MTR_INSTL	RETRO_DONE	SIGNS TEST	FNL_DHSVS	USR_CONN
129	129 R0280	FALSE	FALSE	FALSE	FALSE	FALSE	FALSE	FALSE	FALSE	FALSE	FALSE FALSE	FALSE	FALSE
131	131 R0301	TRUE	TRUE	FALSE	FALSE	FALSE	FALSE	FALSE	FALSE	FALSE	FALSE FALSE	FALSE	FALSE
140	140 R0384	FALSE	FALSE	FALSE	FALSE	FALSE	FALSE	FALSE	FALSE	FALSE	FALSE FALSE	FALSE	FALSE
143	143 R0401	FALSE	FALSE	FALSE	FALSE	FALSE	FALSE	FALSE	FALSE	FALSE	FALSE FALSE	FALSE	FALSE
148	148 R0420	FALSE	FALSE	FALSE	FALSE	FALSE	FALSE	FALSE	FALSE	FALSE	FALSE FALSE	FALSE	FALSE
150	150 R0425	FALSE	FALSE	FALSE	FALSE	FALSE	FALSE	FALSE	FALSE	FALSE	FALSE FALSE	FALSE	FALSE
151	151 R0427	FALSE	FALSE	FALSE	FALSE	FALSE	FALSE	FALSE	FALSE	FALSE	FALSE FALSE	FALSE	FALSE
153	153 R0430	FALSE	FALSE	FALSE	FALSE	FALSE	FALSE	FALSE	FALSE	FALSE	FALSE FALSE	FALSE	FALSE
240	240 R0447	FALSE	FALSE	FALSE	FALSE	FALSE	FALSE	FALSE	FALSE	FALSE	FALSE FALSE	FALSE	FALSE
154	154 R0471	FALSE	FALSE	FALSE	FALSE	FALSE	FALSE	FALSE	FALSE	FALSE	FALSE FALSE	FALSE	FALSE
156	156 R0501	FALSE	FALSE	FALSE	FALSE	FALSE	FALSE	FALSE	FALSE	FALSE	FALSE FALSE	FALSE	FALSE
157	157 R0502	FALSE	FALSE	FALSE	FALSE	FALSE	FALSE	FALSE	FALSE	FALSE	FALSE FALSE	FALSE	FALSE
749	752 R0503	FALSE	FALSE	FALSE	FALSE	FALSE	FALSE	FALSE	FALSE	FALSE	FALSE FALSE	FALSE	FALSE
158	158 R0506	FALSE	FALSE	FALSE	FALSE	FALSE	FALSE	FALSE	FALSE	FALSE	FALSE FALSE	FALSE	FALSE
551	554 R0602	FALSE	FALSE	FALSE	FALSE	FALSE	FALSE	FALSE	FALSE	FALSE	FALSE FALSE	FALSE	FALSE
165	165 R0618 Info submitted to DHS.	TRUE	FALSE	FALSE	FALSE	TRUE	TRUE	TRUE	TRUE	FALSE	TRUE TRUE	TRUE	FALSE
166	166 R0619 Info submitted to DHS.	TRUE	FALSE	FALSE	FALSE	TRUE	TRUE	TRUE	TRUE	FALSE	TRUE TRUE	TRUE	FALSE
553	556 R0620	FALSE	FALSE	FALSE	FALSE	FALSE	FALSE	FALSE	FALSE	FALSE	FALSE FALSE	FALSE	FALSE
167	167 R0621	FALSE	FALSE	FALSE	FALSE	FALSE	FALSE	FALSE	FALSE	FALSE	FALSE FALSE	FALSE	FALSE
168	168 R0622	FALSE	FALSE	FALSE	FALSE	FALSE	FALSE	FALSE	FALSE	FALSE	FALSE FALSE	FALSE	FALSE
169	169 R0625	FALSE	FALSE	FALSE	FALSE	FALSE	FALSE	FALSE	FALSE	FALSE	FALSE FALSE	FALSE	FALSE
170	170 R0627	FALSE	FALSE	FALSE	FALSE	FALSE	FALSE	FALSE	FALSE	FALSE	FALSE FALSE	FALSE	FALSE
0	0 R0628	FALSE	FALSE	FALSE	FALSE	FALSE	FALSE	FALSE	FALSE	FALSE	FALSE FALSE	FALSE	FALSE
171	171 R0629	FALSE	FALSE	FALSE	FALSE	FALSE	FALSE	FALSE	FALSE	FALSE	FALSE FALSE	FALSE	FALSE
172	172 R0637 Info submitted to DHS.	TRUE	FALSE	FALSE	FALSE	TRUE	TRUE	TRUE	TRUE	FALSE	TRUE TRUE	TRUE	FALSE
173	173 R0641	FALSE	FALSE	FALSE	FALSE	FALSE	FALSE	FALSE	FALSE	FALSE	FALSE FALSE	FALSE	FALSE
174	174 R0642	FALSE	FALSE	FALSE	FALSE	FALSE	FALSE	FALSE	FALSE	FALSE	FALSE FALSE	FALSE	FALSE
175	175 R0643	FALSE	FALSE	FALSE	FALSE	FALSE	FALSE	FALSE	FALSE	FALSE	FALSE FALSE	FALSE	FALSE
176	176 R0645	FALSE	FALSE	FALSE	FALSE	FALSE	FALSE	FALSE	FALSE	FALSE	FALSE FALSE	FALSE	FALSE
177	177 R0646	FALSE	FALSE	FALSE	FALSE	FALSE	FALSE	FALSE	FALSE	FALSE	FALSE FALSE	FALSE	FALSE
178	178 R0648	FALSE	FALSE	FALSE	FALSE	FALSE	FALSE	FALSE	FALSE	FALSE	FALSE FALSE	FALSE	FALSE
556	559 R0691	FALSE	FALSE	FALSE	FALSE	FALSE	FALSE	FALSE	FALSE	FALSE	FALSE FALSE	FALSE	FALSE
190	190 R0704	FALSE	FALSE	FALSE	FALSE	FALSE	FALSE	FALSE	FALSE	FALSE	FALSE FALSE	FALSE	FALSE
191	191 R0705	FALSE	FALSE	FALSE	FALSE	FALSE	FALSE	FALSE	FALSE	FALSE	FALSE FALSE	FALSE	FALSE
212	212 R0706	FALSE	FALSE	FALSE	FALSE	FALSE	FALSE	FALSE	FALSE	FALSE	FALSE FALSE	FALSE	FALSE
213	213 R0711	FALSE	FALSE	FALSE	FALSE	FALSE	FALSE	FALSE	FALSE	FALSE	FALSE FALSE	FALSE	FALSE
192	192 R0724	FALSE	FALSE	FALSE	FALSE	FALSE	FALSE	FALSE	FALSE	FALSE	FALSE FALSE	FALSE	FALSE
195	195 R0737	FALSE	FALSE	FALSE	FALSE	FALSE	FALSE	FALSE	FALSE	FALSE	FALSE FALSE	FALSE	FALSE
196	196 R0752 Info submitted to DHS.	TRUE	FALSE	FALSE	FALSE	TRUE	TRUE	TRUE	TRUE	FALSE	TRUE TRUE	TRUE	FALSE
197	197 R0754	FALSE	FALSE	FALSE	FALSE	FALSE	FALSE	FALSE	FALSE	FALSE	FALSE FALSE	FALSE	FALSE
198	198 R0757	FALSE	FALSE	FALSE	FALSE	FALSE	FALSE	FALSE	FALSE	FALSE	FALSE FALSE	FALSE	FALSE
200	200 R0768	FALSE	FALSE	FALSE	FALSE	FALSE	FALSE	FALSE	FALSE	FALSE	FALSE FALSE	FALSE	FALSE
204	204 R0781	FALSE	FALSE	FALSE	FALSE	FALSE	FALSE	FALSE	FALSE	FALSE	FALSE FALSE	FALSE	FALSE
205	205 R0782	FALSE	FALSE	FALSE	FALSE	FALSE	FALSE	FALSE	FALSE	FALSE	FALSE FALSE	FALSE	FALSE
207	207 R0804	FALSE	FALSE	FALSE	FALSE	FALSE	FALSE	FALSE	FALSE	FALSE	FALSE FALSE	FALSE	FALSE
208	208 R0806	FALSE	FALSE	FALSE	FALSE	FALSE	FALSE	FALSE	FALSE	FALSE	FALSE FALSE	FALSE	FALSE
209	209 R0814	FALSE	FALSE	FALSE	FALSE	FALSE	FALSE	FALSE	FALSE	FALSE	FALSE FALSE	FALSE	FALSE
811	814 R0819 Info submitted to DHS.	TRUE	FALSE	FALSE	FALSE	TRUE	TRUE	TRUE	TRUE	FALSE	TRUE TRUE	TRUE	FALSE
215	215 R0840	FALSE	FALSE	FALSE	FALSE	FALSE	FALSE	FALSE	FALSE	FALSE	FALSE FALSE	FALSE	FALSE
216	216 R0841	FALSE	FALSE	FALSE	FALSE	FALSE	FALSE	FALSE	FALSE	FALSE	FALSE FALSE	FALSE	FALSE
217	217 R0844	FALSE	FALSE	FALSE	FALSE	FALSE	FALSE	FALSE	FALSE	FALSE	FALSE FALSE	FALSE	FALSE
218	218 R0848	FALSE	FALSE	FALSE	FALSE	FALSE	FALSE	FALSE	FALSE	FALSE	FALSE FALSE	FALSE	FALSE
210	210 10070	IALUL	IALUL	IALUL	IALUL	IALOL	IALUL	IALUL	IALUL	IALUL	TALUL TALUL	IALUL	IALUL

	User												
Pro. F	Pro. ID NAME SUBMIT_DHS					R CONTRACTOR PRE_DHSVST						_	USR_CONN
219	219 R0850	FALSE	FALSE	FALSE	FALSE	FALSE	FALSE	FALSE	FALSE	FALSE	FALSE FALSE	FALSE	FALSE
221	221 R0853	FALSE	FALSE	FALSE	FALSE	FALSE	FALSE	FALSE	FALSE	FALSE	FALSE FALSE	FALSE	FALSE
222	222 R0912	FALSE	FALSE	FALSE	FALSE	FALSE	FALSE	FALSE	FALSE	FALSE	FALSE FALSE	FALSE	FALSE
223	223 R0914	FALSE	FALSE	FALSE	FALSE	FALSE	FALSE	FALSE	FALSE	FALSE	FALSE FALSE	FALSE	FALSE
224	224 R0916	FALSE	FALSE	FALSE	FALSE	FALSE	FALSE	FALSE	FALSE	FALSE	FALSE FALSE	FALSE	FALSE
225	225 R0917	FALSE	FALSE	FALSE	FALSE	FALSE	FALSE	FALSE	FALSE	FALSE	FALSE FALSE	FALSE	FALSE
226	226 R0918	FALSE	FALSE	FALSE	FALSE	FALSE	FALSE	FALSE	FALSE	FALSE	FALSE FALSE	FALSE	FALSE
227	227 R0927	FALSE	FALSE	FALSE	FALSE	FALSE	FALSE	FALSE	FALSE	FALSE	FALSE FALSE	FALSE	FALSE
228	228 R0929	FALSE	FALSE	FALSE	FALSE	FALSE	FALSE	FALSE	FALSE	FALSE	FALSE FALSE	FALSE	FALSE
538	541 R0930	FALSE	FALSE	FALSE	FALSE	FALSE	FALSE	FALSE	FALSE	FALSE	FALSE FALSE	FALSE	FALSE
539	542 R0941	FALSE	FALSE	FALSE	FALSE	FALSE	FALSE	FALSE	FALSE	FALSE	FALSE FALSE	FALSE	FALSE
248	248 R0978	FALSE	FALSE	FALSE	FALSE	FALSE	FALSE	FALSE	FALSE	FALSE	FALSE FALSE	FALSE	FALSE
249	249 R0980	FALSE	FALSE	FALSE	FALSE	FALSE	FALSE	FALSE	FALSE	FALSE	FALSE FALSE	FALSE	FALSE
250	251 R1001	FALSE	FALSE	FALSE	FALSE	FALSE	FALSE	FALSE	FALSE	FALSE	FALSE FALSE	FALSE	FALSE
251	252 R1002	FALSE	FALSE	FALSE	FALSE	FALSE	FALSE	FALSE	FALSE	FALSE	FALSE FALSE	FALSE	FALSE
252	253 R1003	FALSE	FALSE	FALSE	FALSE	FALSE	FALSE	FALSE	FALSE	FALSE	FALSE FALSE	FALSE	FALSE
259	260 R1073	FALSE	FALSE	FALSE	FALSE	FALSE	FALSE	FALSE	FALSE	FALSE	FALSE FALSE	FALSE	FALSE
917	263 R1081	FALSE	FALSE	FALSE	FALSE	FALSE	FALSE	FALSE	FALSE	FALSE	FALSE FALSE	FALSE	FALSE
262	264 R1084	FALSE	FALSE	FALSE	FALSE	FALSE	FALSE	FALSE	FALSE	FALSE	FALSE FALSE	FALSE	FALSE
812	815 R1086	FALSE	FALSE	FALSE	FALSE	FALSE	FALSE	FALSE	FALSE	FALSE	FALSE FALSE	FALSE	FALSE
263	265 R1095	FALSE	FALSE	FALSE	FALSE	FALSE	FALSE	FALSE	FALSE	FALSE	FALSE FALSE	FALSE	FALSE
264	266 R1099	FALSE	FALSE	FALSE	FALSE	FALSE	FALSE	FALSE	FALSE	FALSE	FALSE FALSE	FALSE	FALSE
265	267 R1101	FALSE	FALSE	FALSE	FALSE	FALSE	FALSE	FALSE	FALSE	FALSE	FALSE FALSE	FALSE	FALSE
266	268 R1102	FALSE	FALSE	FALSE	FALSE	FALSE	FALSE	FALSE	FALSE	FALSE	FALSE FALSE	FALSE	FALSE
268	270 R1120	FALSE	FALSE	FALSE	FALSE	FALSE	FALSE	FALSE	FALSE	FALSE	FALSE FALSE	FALSE	FALSE
275	277 R1207	FALSE	FALSE	FALSE	FALSE	FALSE	FALSE	FALSE	FALSE	FALSE	FALSE FALSE	FALSE	FALSE
277	279 R1212	FALSE	FALSE	FALSE	FALSE	FALSE	FALSE	FALSE	FALSE	FALSE	FALSE FALSE	FALSE	FALSE
279	281 R1215	FALSE	FALSE	FALSE	FALSE	FALSE	FALSE	FALSE	FALSE	FALSE	FALSE FALSE	FALSE	FALSE
280	282 R1216	FALSE	FALSE	FALSE	FALSE	FALSE	FALSE	FALSE	FALSE	FALSE	FALSE FALSE	FALSE	FALSE
281	283 R1217	FALSE	FALSE	FALSE	FALSE	FALSE	FALSE	FALSE	FALSE	FALSE	FALSE FALSE	FALSE	FALSE
282	284 R1218	FALSE	FALSE	FALSE	FALSE	FALSE	FALSE	FALSE	FALSE	FALSE	FALSE FALSE	FALSE	FALSE
283	285 R1219	FALSE	FALSE	FALSE	FALSE	FALSE	FALSE	FALSE	FALSE	FALSE	FALSE FALSE	FALSE	FALSE
284	286 R1220	FALSE	FALSE	FALSE	FALSE	FALSE	FALSE	FALSE	FALSE	FALSE	FALSE FALSE	FALSE	FALSE
285	287 R1221	FALSE	FALSE	FALSE	FALSE	FALSE	FALSE	FALSE	FALSE	FALSE	FALSE FALSE	FALSE	FALSE
286	288 R1222	FALSE	FALSE	FALSE	FALSE	FALSE	FALSE	FALSE	FALSE	FALSE	FALSE FALSE	FALSE	FALSE
287	289 R1223	FALSE	FALSE	FALSE	FALSE	FALSE	FALSE	FALSE	FALSE	FALSE	FALSE FALSE	FALSE	FALSE
288	290 R1224	FALSE	FALSE	FALSE	FALSE	FALSE	FALSE	FALSE	FALSE	FALSE	FALSE FALSE	FALSE	FALSE
289	291 R1225	FALSE	FALSE	FALSE	FALSE	FALSE	FALSE	FALSE	FALSE	FALSE	FALSE FALSE	FALSE	FALSE
290	292 R1226	FALSE	FALSE	FALSE	FALSE	FALSE	FALSE	FALSE	FALSE	FALSE	FALSE FALSE	FALSE	FALSE
292	294 R1228	FALSE	FALSE	FALSE	FALSE	FALSE	FALSE	FALSE	FALSE	FALSE	FALSE FALSE	FALSE	FALSE
293	295 R1230	FALSE	FALSE	FALSE	FALSE	FALSE	FALSE	FALSE	FALSE	FALSE	FALSE FALSE	FALSE	FALSE
294	296 R1231	FALSE	FALSE	FALSE	FALSE	FALSE	FALSE	FALSE	FALSE	FALSE	FALSE FALSE	FALSE	FALSE
295	297 R1232	FALSE	FALSE	FALSE	FALSE	FALSE	FALSE	FALSE	FALSE	FALSE	FALSE FALSE	FALSE	FALSE
296	298 R1233	FALSE	FALSE	FALSE	FALSE	FALSE	FALSE	FALSE	FALSE	FALSE	FALSE FALSE	FALSE	FALSE
299	301 R1237	FALSE	FALSE	FALSE	FALSE	FALSE	FALSE	FALSE	FALSE	FALSE	FALSE FALSE	FALSE	FALSE
300	302 R1239	FALSE	FALSE	FALSE	FALSE	FALSE	FALSE	FALSE	FALSE	FALSE	FALSE FALSE	FALSE	FALSE
301	303 R1240	FALSE	FALSE	FALSE	FALSE	FALSE	FALSE	FALSE	FALSE	FALSE	FALSE FALSE	FALSE	FALSE
302	304 R1241	FALSE	FALSE	FALSE	FALSE	FALSE	FALSE	FALSE	FALSE	FALSE	FALSE FALSE	FALSE	FALSE
303	305 R1242	FALSE	FALSE	FALSE	FALSE	FALSE	FALSE	FALSE	FALSE	FALSE	FALSE FALSE	FALSE	FALSE
305	307 R1244	FALSE	FALSE	FALSE	FALSE	FALSE	FALSE	FALSE	FALSE	FALSE	FALSE FALSE	FALSE	FALSE
307	309 R1246	FALSE	FALSE	FALSE	FALSE	FALSE	FALSE	FALSE	FALSE	FALSE	FALSE FALSE	FALSE	FALSE
308	310 R1247	FALSE	FALSE	FALSE	FALSE	FALSE	FALSE	FALSE	FALSE	FALSE	FALSE FALSE	FALSE	FALSE

	User												
	Pro. ID NAME SUBMIT_DHS	_	_			R CONTRACTOR PRE_DHSVST	_		_			_	USR_CONN
316	318 R1273	FALSE	FALSE	FALSE	FALSE	FALSE	FALSE	FALSE	FALSE	FALSE	FALSE FALSE	FALSE	FALSE
317	319 R1276	FALSE	FALSE	FALSE	FALSE	FALSE	FALSE	FALSE	FALSE	FALSE	FALSE FALSE	FALSE	FALSE
607	610 R1283	FALSE	FALSE	FALSE	FALSE	FALSE	FALSE	FALSE	FALSE	FALSE	FALSE FALSE	FALSE	FALSE
322	324 R1284	FALSE	FALSE	FALSE	FALSE	FALSE	FALSE	FALSE	FALSE	FALSE	FALSE FALSE	FALSE	FALSE
323	325 R1286	FALSE	FALSE	FALSE	FALSE	FALSE	FALSE	FALSE	FALSE	FALSE	FALSE FALSE	FALSE	FALSE
324	326 R1287	FALSE	FALSE	FALSE	FALSE	FALSE	FALSE	FALSE	FALSE	FALSE	FALSE FALSE	FALSE	FALSE
325	327 R1290	FALSE	FALSE	FALSE	FALSE	FALSE	FALSE	FALSE	FALSE	FALSE	FALSE FALSE	FALSE	FALSE
326	328 R1291	FALSE	FALSE	FALSE	FALSE	FALSE	FALSE	FALSE	FALSE	FALSE	FALSE FALSE	FALSE	FALSE
327	329 R1292	FALSE	FALSE	FALSE	FALSE	FALSE	FALSE	FALSE	FALSE	FALSE	FALSE FALSE	FALSE	FALSE
328	330 R1293	FALSE	FALSE	FALSE	FALSE	FALSE	FALSE	FALSE	FALSE	FALSE	FALSE FALSE	FALSE	FALSE
330	332 R1297	FALSE	FALSE	FALSE	FALSE	FALSE	FALSE	FALSE	FALSE	FALSE	FALSE FALSE	FALSE	FALSE
331	333 R1298	FALSE	FALSE	FALSE	FALSE	FALSE	FALSE	FALSE	FALSE	FALSE	FALSE FALSE	FALSE	FALSE
335	337 R1302	FALSE	FALSE	FALSE	FALSE	FALSE	FALSE	FALSE	FALSE	FALSE	FALSE FALSE	FALSE	FALSE
336	338 R1303	FALSE	FALSE	FALSE	FALSE	FALSE	FALSE	FALSE	FALSE	FALSE	FALSE FALSE	FALSE	FALSE
815	818 R1312	FALSE	FALSE	FALSE	FALSE	FALSE	FALSE	FALSE	FALSE	FALSE	FALSE FALSE	FALSE	FALSE
340	342 R1313	FALSE	FALSE	FALSE	FALSE	FALSE	FALSE	FALSE	FALSE	FALSE	FALSE FALSE	FALSE	FALSE
341	343 R1314	FALSE	FALSE	FALSE	FALSE	FALSE	FALSE	FALSE	FALSE	FALSE	FALSE FALSE	FALSE	FALSE
342	344 R1315	FALSE	FALSE	FALSE	FALSE	FALSE	FALSE	FALSE	FALSE	FALSE	FALSE FALSE	FALSE	FALSE
343	345 R1316	FALSE	FALSE	FALSE	FALSE	FALSE	FALSE	FALSE	FALSE	FALSE	FALSE FALSE	FALSE	FALSE
344	346 R1317	FALSE	FALSE	FALSE	FALSE	FALSE	FALSE	FALSE	FALSE	FALSE	FALSE FALSE	FALSE	FALSE
605	608 R1318	FALSE	FALSE	FALSE	FALSE	FALSE	FALSE	FALSE	FALSE	FALSE	FALSE FALSE	FALSE	FALSE
350	352 R1328	FALSE	FALSE	FALSE	FALSE	FALSE	FALSE	FALSE	FALSE	FALSE	FALSE FALSE	FALSE	FALSE
352	354 R1332	FALSE	FALSE	FALSE	FALSE	FALSE	FALSE	FALSE	FALSE	FALSE	FALSE FALSE	FALSE	FALSE
353	355 R1334	FALSE	FALSE	FALSE	FALSE	FALSE	FALSE	FALSE	FALSE	FALSE	FALSE FALSE	FALSE	FALSE
354	356 R1338	FALSE	FALSE	FALSE	FALSE	FALSE	FALSE	FALSE	FALSE	FALSE	FALSE FALSE	FALSE	FALSE
355	357 R1342	FALSE	FALSE	FALSE	FALSE	FALSE	FALSE	FALSE	FALSE	FALSE	FALSE FALSE	FALSE	FALSE
356	358 R1343	FALSE	FALSE	FALSE	FALSE	FALSE	FALSE	FALSE	FALSE	FALSE	FALSE FALSE	FALSE	FALSE
357	359 R1345	FALSE	FALSE	FALSE	FALSE	FALSE	FALSE	FALSE	FALSE	FALSE	FALSE FALSE	FALSE	FALSE
602	605 R1346	FALSE	FALSE	FALSE	FALSE	FALSE	FALSE	FALSE	FALSE	FALSE	FALSE FALSE	FALSE	FALSE
359	361 R1350	FALSE	FALSE	FALSE	FALSE	FALSE	FALSE	FALSE	FALSE	FALSE	FALSE FALSE	FALSE	FALSE
360	362 R1352	FALSE	FALSE	FALSE	FALSE	FALSE	FALSE	FALSE	FALSE	FALSE	FALSE FALSE	FALSE	FALSE
758	761 R1366	FALSE	FALSE	FALSE	FALSE	FALSE	FALSE	FALSE	FALSE	FALSE	FALSE FALSE	FALSE	FALSE
743	746 R1443	FALSE	FALSE	FALSE	FALSE	FALSE	FALSE	FALSE	FALSE	FALSE	FALSE FALSE	FALSE	FALSE
569	572 R1444	FALSE	FALSE	FALSE	FALSE	FALSE	FALSE	FALSE	FALSE	FALSE	FALSE FALSE	FALSE	FALSE
591	594 R1445	FALSE	FALSE	FALSE	FALSE	FALSE	FALSE	FALSE	FALSE	FALSE	FALSE FALSE	FALSE	FALSE
603	606 R1446	FALSE	FALSE	FALSE	FALSE	FALSE	FALSE	FALSE	FALSE	FALSE	FALSE FALSE	FALSE	FALSE
567	570 R1447	FALSE	FALSE	FALSE	FALSE	FALSE	FALSE	FALSE	FALSE	FALSE	FALSE FALSE	FALSE	FALSE
550	553 R1449	FALSE	FALSE	FALSE	FALSE	FALSE	FALSE	FALSE	FALSE	FALSE	FALSE FALSE	FALSE	FALSE
558	561 R1450	FALSE	FALSE	FALSE	FALSE	FALSE	FALSE	FALSE	FALSE	FALSE	FALSE FALSE	FALSE	FALSE
572	575 R1451	FALSE	FALSE	FALSE	FALSE	FALSE	FALSE	FALSE	FALSE	FALSE	FALSE FALSE	FALSE	FALSE
595	598 R1452	FALSE	FALSE	FALSE	FALSE	FALSE	FALSE	FALSE	FALSE	FALSE	FALSE FALSE	FALSE	FALSE
587	590 R1453	FALSE	FALSE	FALSE	FALSE	FALSE	FALSE	FALSE	FALSE	FALSE	FALSE FALSE	FALSE	FALSE
589	592 R1454	FALSE	FALSE	FALSE	FALSE	FALSE	FALSE	FALSE	FALSE	FALSE	FALSE FALSE	FALSE	FALSE
583	586 R1455	FALSE	FALSE	FALSE	FALSE	FALSE	FALSE	FALSE	FALSE	FALSE	FALSE FALSE	FALSE	FALSE
624	627 R2008	FALSE	FALSE	FALSE	FALSE	FALSE	FALSE	FALSE	FALSE	FALSE	FALSE FALSE	FALSE	FALSE
649	652 R2033	FALSE	FALSE	FALSE	FALSE	FALSE	FALSE	FALSE	FALSE	FALSE	FALSE FALSE	FALSE	FALSE
652	655 R2036	FALSE	FALSE	FALSE	FALSE	FALSE	FALSE	FALSE	FALSE	FALSE	FALSE FALSE	FALSE	FALSE
659	662 R2043	FALSE	FALSE	FALSE	FALSE	FALSE	FALSE	FALSE	FALSE	FALSE	FALSE FALSE	FALSE	FALSE
664	667 R2048	FALSE	FALSE	FALSE	FALSE	FALSE	FALSE	FALSE	FALSE	FALSE	FALSE FALSE	FALSE	FALSE
665	668 R2049	FALSE	FALSE	FALSE	FALSE	FALSE	FALSE	FALSE	FALSE	FALSE	FALSE FALSE	FALSE	FALSE
675	678 R2059	FALSE	FALSE	FALSE	FALSE	FALSE	FALSE	FALSE	FALSE	FALSE	FALSE FALSE	FALSE	FALSE
676	679 R2060	FALSE	FALSE	FALSE	FALSE	FALSE	FALSE	FALSE	FALSE	FALSE	FALSE FALSE	FALSE	FALSE
370	3.3 RE000	· / LOL	171202	. /OL	. , .LOL	17 COL	. , , , , ,	. , .LOL	. ,	. , .LOL	. ALOL IALOL	.,	1 / LOL

User	User												
Pro.	Pro. ID NAME SUBMIT_DHS	APPRVL_DHS	RETRO_COST	FINANCING	SLCTCNCTR	CONTRACTOR PRE_DHSVST	X_CONNEC	T BACKFLOW	MTR_INSTL	RETRO_DONE	SIGNS TEST	FNL_DHSVST	USR_CONN
678	681 R2062	FALSE	FALSE	FALSE	FALSE	FALSE	FALSE	FALSE	FALSE	FALSE	FALSE FALSE	FALSE	FALSE
686	689 R2070	FALSE	FALSE	FALSE	FALSE	FALSE	FALSE	FALSE	FALSE	FALSE	FALSE FALSE	FALSE	FALSE
687	690 R2071	FALSE	FALSE	FALSE	FALSE	FALSE	FALSE	FALSE	FALSE	FALSE	FALSE FALSE	FALSE	FALSE
688	691 R2072	FALSE	FALSE	FALSE	FALSE	FALSE	FALSE	FALSE	FALSE	FALSE	FALSE FALSE	FALSE	FALSE
694	697 R2078	FALSE	FALSE	FALSE	FALSE	FALSE	FALSE	FALSE	FALSE	FALSE	FALSE FALSE	FALSE	FALSE
696	699 R2080	FALSE	FALSE	FALSE	FALSE	FALSE	FALSE	FALSE	FALSE	FALSE	FALSE FALSE	FALSE	FALSE
697	700 R2081	FALSE	FALSE	FALSE	FALSE	FALSE	FALSE	FALSE	FALSE	FALSE	FALSE FALSE	FALSE	FALSE
698	701 R2082	FALSE	FALSE	FALSE	FALSE	FALSE	FALSE	FALSE	FALSE	FALSE	FALSE FALSE	FALSE	FALSE
701	704 R2085	FALSE	FALSE	FALSE	FALSE	FALSE	FALSE	FALSE	FALSE	FALSE	FALSE FALSE	FALSE	FALSE
702	705 R2086	FALSE	FALSE	FALSE	FALSE	FALSE	FALSE	FALSE	FALSE	FALSE	FALSE FALSE	FALSE	FALSE
706	709 R2090	FALSE	FALSE	FALSE	FALSE	FALSE	FALSE	FALSE	FALSE	FALSE	FALSE FALSE	FALSE	FALSE
707	710 R2091	FALSE	FALSE	FALSE	FALSE	FALSE	FALSE	FALSE	FALSE	FALSE	FALSE FALSE	FALSE	FALSE
0	0	FALSE	FALSE	FALSE	FALSE	FALSE	FALSE	FALSE	FALSE	FALSE	FALSE FALSE	FALSE	FALSE
0	0	FALSE	FALSE	FALSE	FALSE	FALSE	FALSE	FALSE	FALSE	FALSE	FALSE FALSE	FALSE	FALSE
0	0	FALSE	FALSE	FALSE	FALSE	FALSE	FALSE	FALSE	FALSE	FALSE	FALSE FALSE	FALSE	FALSE
77	77 C0252	FALSE	FALSE	FALSE	FALSE	FALSE	FALSE	FALSE	FALSE	FALSE	FALSE FALSE	FALSE	FALSE
139	139 R0380	FALSE	FALSE	FALSE	FALSE	FALSE	FALSE	FALSE	FALSE	FALSE	FALSE FALSE	FALSE	FALSE

	User				
	Pro. ID NAME STATUS	ACTION1	ACTION2	ACTION3	TMPCONN
179	179 R0649 State Loan				No
915	919 R1460			CINICO identifica a demand of 200 of	No
239 19	239 R0635 Commerce Expans 19 C0042 State Loan			CWSC identifies a demand of 222 afy.	No No
579	582 R1420	La Mirada			No
592	595 R0958	La Milada			No
351	353 R1331				No
566	569 R1413	East Whittier area			No
358	360 R1348 Commerce Expans				No
577	580 R1421	La Mirada			No
16	16 C0038	Retrofit in progress.			Yes
852	856 C1087				No
184	184 R0772	Design lateral to serve user.	Contact Paul Vetter, central facility planning contact.		No
606	609 R1329				No
11	11 C0020				Yes
535	538 R0879	Design lateral to serve user.			No
235	235 R0662				No
45	45 C0098				Yes
552	555 R1422	La Mirada			No
70	70 C0234				Yes
555	558 R1433	Los Angeles County			No
870	874 R1200				No
42 615	42 C0088 618 R1277				Yes No
615 14	14 C0034 State Loan				No
546	549 R0959				No
236	236 R0663				No
181	181 R0661				No
752	755 R0755				No
39	39 C0081				No
51	51 C0106				Yes
55	55 C0110				Yes
814	817 R1414	East Whittier area			No
36	36 C0070				Yes
37	37 C0073				Yes
50	50 C0105				Yes
78	78 C0253				Yes
194	194 R0721 Commerce Expans				No
547	550 R0960				No
147	147 R0414				No
851 67	855 C1086				No You
67 3	67 C0228 3 C0008				Yes Yes
597	600 R1434	Los Angeles County			No
581	584 R1412	East Whittier area			No
880	884 R1415	East Whittier area			No
186	186 R0678				No
6	6 C0013				Yes
253	254 R1005				Yes
677	680 R2061				No
866	870 C0413				Yes
861	865 C1096				No

User	User				
Pro.	Pro. ID NAME STATUS	ACTION1	ACTION2	ACTION3	TMPCONN
274	276 R1206				Yes
766	769 R1362				No
17	17 C0040				Yes
72	72 C0236	School needs board approval for retrofit work.			Yes
5	5 C0012				No
611	614 R1272				No
738	741 R2122				No
18	18 C0041				Yes
32	32 C0065				Yes
43	43 C0091				Yes
76	76 C0246	User has water quality concerns.			No
764	767 C0251				No
183	183 R0793				No
269	271 R1201	Huntington Park requesting funds from Council for retrofit.	Main distribution line on hold.		Yes
291	293 R1227				No
318	320 R1278	l No. 1			No
565	568 R1432	La Mirada			No
571	574 R1437	Los Angeles County			No
31	31 C0064	Detrofit work heiner dene			Yes
56	56 C0111 864 C1095	Retrofit work being done.			Yes
860 879	883 C0056	Thou numn contaminated groundwater from basin	Durvovor wents them to continue		No No
132	132 R0310	They pump contaminated groundwater from basin.	Purveyor wants them to continue.		Yes
309	311 R1249	Near golf course. Requires lateral extension from Fairway	Dr. on Bradgate Dr., Sandoval Ave., Narrows Dr., and Kruse	Rd. (10-yr. marginal, ok if Whittier Fertilizer is a user.)	No
765	768 R1376 State Loan	iveal goll course. Ivequiles lateral extension from Fallway	Dr. on Braugate Dr., Sandoval Ave., Narrows Dr., and Nidse	True (10-yr. marginal, ok il vvilitiel i ettilizer is a user.)	No
349	351 R1325				No
23	23 C0051				No
180	180 R0650 Commerce Expans				No
202	202 R0681				No
332	334 R1299				No
20	20 C0047				Yes
188	188 R0683				No
244	244 R0970				No
297	299 R1234				No
789	792 R2220 State Loan				No
26	26 C0054				Yes
28	28 C0058				Yes
187	187 R0679				No
10	10 C0019				No
15	15 C0035				Yes
52	52 C0107	Need Paramount to set meter.			No
921	921 C2019 State Loan				
136	136 R0350	Contact new assistant superintendent.	Design lateral to serve user. Lateral construction on hold.	Need updated irrigation plans.	Yes
199	199 R0760			Serviced by 3 meters.	No
532	535 R0824				No
534	537 R0836				No
298	300 R1235				No
313	315 R1253				No
768	771 R1377 Commerce Expans				No
574	577 R1438	Los Angeles County			No
875	879 R2248	POC is at 670 ft elev. @ rsrvr behind college athletic field	Max site eleve is 900 ft - need to consider hydraulics	Closure expected in 30 yrs (2025 a.d)	No
9	9 C0016	Retrofit to befin during week of 07/25/94			Yes

User	User				
	Pro. ID NAME STATUS	ACTION1	ACTION2	ACTION3	TMPCONN
	63 C0205	School needs board approval for retrofit work.	ACTIONZ	ACTIONS	Yes
63 545	548 R0956	School fleeds board approval for retrollt work.			
	69 C0233				No
69 736	729 R2110 State Loan				Yes
726					No
610	613 R1271	Name allowed for an elektrone			No
74	74 C0238	Norwalk needs financial assistance.			No
81	81 C0260				Yes
100	100 C1007				Yes
536	539 R0900	Main pipeline on hold.			No
242	242 R0967	Need short lateral extension from Beverly Blvd. along Pine	St. and Beverly Road to serve park.		No
578	581 R1429	La Mirada			No
68	68 C0232	Needs financial assistance to do retrofit work.			Yes
79	79 C0258				Yes
30	30 C0060	Schl Dst to extend pipe on property to connect to irrig sys.			No
59	59 C0116	Retrofit work being done.			Yes
855	859 C1090				No
241	241 R0467				No
757	760 R0801				No
596	599 R0883 State Loan				No
304	306 R1243				No
346	348 R1321 Commerce Expans				No
745	748 R1372 State Loan				No
762	765 R1374				No
669	672 R2053				No
29	29 C0059				Yes
40	40 C0083	Need financial assistance for retrofit work.			No
65	65 C0220	Need financial assistance to do retrofit work.			Yes
84	84 C0263	Need infancial assistance to do retiont work.			No
127	127 R0265				Yes
	540 R0905 State Loan				
537					No
245	245 R0972				Yes
306	308 R1245	E - AAAA-MC			No
563	566 R1419	East Whittier area			No
13	13 C0025				Yes
339	341 R1309				No
651	654 R2035				No
709	712 R2093				No
612	615 R1270				No
570	573 R1427	La Mirada			No
21	21 C0049				Yes
33	33 C0066				Yes
46	46 C0100	Need financial assistance.			Yes
769	772 C0255	Follow up site visit 2/9/94. Need meter put in.			No
80	80 C0259	Well water is more cost effective for them to use.			No
82	82 C0261				Yes
869	873 C0518				Yes
831	834 C2000				Yes
916	920 C2016				
560	563 R0601				No
755	758 R0638	Design lateral to serve user.			No
232	232 R0675				No
214	214 R0714				No
	- •				-

User	User				
	Pro. ID NAME STATUS	ACTION1	ACTION2	ACTION3	TMPCONN
185	185 R0775				No
210	210 R0817				No
533	536 R0835				No
229	229 R0945				No
230	230 R0946				No
234	234 R0951				No
541	544 R0954				No
548	551 R0963				No
850	854 R1209				Yes
319	321 R1279				No
744	747 R1370				No
732	735 R2116				No
66	66 C0227	School needs board approval for retrofit work.			Yes
856	860 C1091				No
220	220 R0677				No
333	335 R1300 567 R1431	La Mirada			No No
564 8	8 C0015	La Mirada			No Yes
25	25 C0053				Yes
146	146 R0413				No
189	189 R0700	Design lateral to serve user.			No
582	585 R1417	East Whittier area			No
580	583 R1430	La Mirada			No
772	775 R2201	La Milada			No
57	57 C0112	Retrofit work being done.			No
71	71 C0235	School needs board approval for retrofit work.			Yes
853	857 C1088				No
134	134 R0330		Design lateral to serve user.	Need updated irrigation plans.	No
754	757 R0676		· ·	·	No
24	24 C0052				Yes
41	41 C0087				Yes
888	892 C2007 State Loan				No
892	896 C2011 State Loan				No
138	138 R0370				Yes
272	274 R1204	Design lateral to serve user.			No
594	597 R1439	Los Angeles County			No
631	634 R2015				No
633	636 R2017				No
54	54 C0109	Waiting for DHS approval.			Yes
64	64 C0206	School needs board approval for retrofit work.			Yes
99	99 C1006				Yes
103	103 C1077				No
857 858	861 C1092 862 C1093				No No
201	201 R0770				No No
182	182 R0790				No No
211	211 R0821				No
531	534 R0822				No
543	546 R0947				No
544	547 R0949				Yes
542	545 R0955				No
549	552 R0965				No
					-

User	User				
	Pro. ID NAME STATUS	ACTION1	ACTION2	ACTION3	TMPCONN
243	243 R0969				No
918	250 R1000	Design lateral to serve user.			No
273	275 R1205	•			No
278	280 R1213				Yes
338	340 R1307	3 meters at one site.	Need to verify additional meters.	User has water quality concerns.	No
600	603 R1319 Commerce Expans				No
763	766 R1375				No
731	734 R2115 State Loan				No
27	27 C0057				Yes
53	53 C0108	Retrofit work being done.			Yes
62	62 C0204	School needs board approval for retrofit work.			Yes
868	872 C0520				No
864	868 C1099				No
114	114 R0150				No
347	349 R1322 Commerce Expans 596 R1423	La Mirada			No
593 728	731 R2112 State Loan	La Mirada			No No
730	731 R2112 State Loan 733 R2114				No No
44	44 C0094	Does not meet ten-year rule without Rockwell Int'l.	No distribution system extension has been constructed.		No
60	60 C0127	boes not meet ten-year rule without Nockwell litt.	No distribution system extension has been constitucted.		Yes
867	871 C0462				Yes
271	273 R1203				Yes
334	336 R1301				No
756	759 R1364 Commerce Expans				No
584	587 R1416	East Whittier area			No
683	686 R2067				No
4	4 C0009				No
22	22 C0050				Yes
73	73 C0237	School needs board approval for retrofit work.			Yes
101	101 C1008				Yes
104	104 C1078				Yes
106	106 C1080				Yes
854	858 C1089				No
130	130 R0300				Yes
329	331 R1296				No
348	350 R1323 Commerce Expans				No
742	745 R1353	Fred Malle West and a			No
590	593 R1418	East Whittier area			No
575 599	578 R1428 602 R1441	La Mirada Los Angeles County			No No
586	589 R1442	Los Angeles County Los Angeles County			No No
729	732 R2113	Los Angeles County			No
773	776 R2202 Commerce Expans				No
690	693 R2074				No
862	866 C1097				No
863	867 C1098				No
163	163 R0570				No
237	237 R0664				No
193	193 R0720				No
714	717 R2098				No
733	736 R2117				No
623	626 R2007				No

User	User				
	Pro. ID NAME STATUS	ACTION1	ACTION2	ACTION3	TMPCONN
609	612 R1275				No
0	0 C0043				Yes
34	34 C0067				Yes
38	38 C0075				Yes
49	49 C0104				No
75	75 C0244	School needs board approval for retrofit work.			Yes
94	94 C1001	Control Hoods Bodia approvarior rollong work.			Yes
105	105 C1079				Yes
107	107 C1081				Yes
849	853 C1085				Yes
859	863 C1094				No
203	203 R0682				No
321	323 R1282				No
767	770 R1356				No
588	591 R1440	Los Angeles County			No
771	774 R2200	2007 mgclob County			No
724	727 R2108				No
2	2 C0007				Yes
85	85 C0266				Yes
93	93 C1000				Yes
119	119 R0200				No
133	133 R0320				No
345	347 R1320				No
685	688 R2069				No
720	723 R2104				No
740	743 R2124				No
88	88 C0439				No
112	112 R0130				No
256	257 R1052				No
270	272 R1202				No
310	312 R1250				No
311	313 R1251				No
770	773 R1357				No
759	762 R1359 Commerce Expans				No
608	611 R1274				No
657	660 R2041				No
674	677 R2058				No
813	816 C0102	Board approval has not been obtained for retrofit costs.			Yes
58	58 C0113	Retrofit work being done.			Yes
61	61 C0201	Need financial assistance to do retrofit work.			Yes
109	109 R0100				No
111	111 R0120				No
135	135 R0340		Design lateral to serve user.		No
159	159 R0521		· ·		Yes
573	576 R1400				No
712	715 R2096				No
716	719 R2100				No
632	635 R2016				No
655	658 R2039				No
1	1 C0006	Confirm potential demand, complete site visit.			Yes
108	108 C1082				Yes
110	110 R0110				No

User	User				
Pro.	Pro. ID NAME STATUS	ACTION1	ACTION2	ACTION3	TMPCONN
137	137 R0360	Contact new assistant superintendent.	Design lateral to serve user. Lateral construction on hold.	Need updated irrigation plans.	Yes
231	231 R0665			CWSC identifies a demand of 364 afy.	No
206	206 R0800			·	No
254	255 R1039				Yes
315	317 R1269				No
320	322 R1280				No
337	339 R1306				No
751	754 R1358 Commerce Expans				No
761	764 R1363 Commerce Expans				No
663	666 R2047				No
680	683 R2064				No
695	698 R2079				No
719	722 R2103				No
736	739 R2120				No
617	620 R2001				No
666	669 R2050				No
650	653 R2034				No
613	616 R1281				No
614	617 R1294				No
0	0 C0044				Yes
902	906 C2015				Yes
113	113 R0140				No
141	141 R0390		Design lateral to serve user.	Need updated irrigation plans.	No
162	162 R0525				No
540	543 R0953				No
246	246 R0974				No
260	261 R1074		User informed us: RW is property owner's responsibility.		No
276	278 R1208				No
312	314 R1252				No
314	316 R1254				No
679	682 R2063				No
681	684 R2065				No
734	737 R2118 State Loan				No
739	742 R2123				No
622	625 R2006				No
620	623 R2004				No
626	629 R2010				No
735	738 R2119				No
47	47 C0101				Yes
48	48 C0103	Need financial assistance for retrofit.			Yes
95	95 C1002				Yes
96	96 C1003				Yes
97	97 C1004				No
142	142 R0400		Design lateral to serve user.		No
233	233 R0950				No
704	707 R2088				No
717	720 R2101				No
721	724 R2105				No
618	621 R2002				No
646	649 R2030				No
723	726 R2107				No
684	687 R2068				No

User	User				
	Pro. ID NAME STATUS	ACTION1	ACTION2	ACTION3	TMPCONN
711	714 R2095			,,,,,,,,,,,,,,,,,,,,,,,,,,,,,,,,,,,,,,,	No
741	744 R2125				No
670	673 R2054				No
691	694 R2075				No
718	721 R2102				No
692	695 R2076				No
643	646 R2027				No
12	12 C0022				No
865	869 C1100				No
145	145 R0412		User is unresponsive.		No
261	262 R1080		·		No
267	269 R1107				No
750	753 R1360 Commerce Expans				No
653	656 R2037				No
700	703 R2084				No
708	711 R2092				No
658	661 R2042				No
621	624 R2005				No
656	659 R2040				No
715	718 R2099				No
629	632 R2013				No
639	642 R2023				No No
722	725 R2106				No No
619 642	622 R2003 645 R2026				No No
627	630 R2011				No
641	644 R2025				No
638	641 R2022				No
671	674 R2055				No
705	708 R2089				No
636	639 R2020				No
637	640 R2021				No
640	643 R2024				No
644	647 R2028				No
654	657 R2038				No
725	728 R2109				No
625	628 R2009				No
668	671 R2052				No
673	676 R2057				No
689	692 R2073				No
616	619 R2000				No
628	631 R2012				No
645	648 R2029				No
647	650 R2031				No
7	7 C0014				Yes
115	115 R0160				No No
116 117	116 R0170 117 R0180				No No
117	117 R0180 126 R0264				No No
144	144 R0410	Meet with school representatives to discuss program and pick	up piping plans.		No
238	238 R0630	Design lateral to serve user.	ap piping plans.		No
247	247 R0976	Mr. Rick Vasquez recommends not to use recycled wtr at site.	He states that kids utilize adjacent field for gardening.		No
		,	,		

User	User				
	Pro. ID NAME STATUS	ACTION1	ACTION2	ACTION3	TMPCONN
255	256 R1040				No
258	259 R1065		User is unresponsive.		No
630	633 R2014				No
661	664 R2045				No
667	670 R2051				No
682	685 R2066				No
693	696 R2077				No
703	706 R2087				No
727	730 R2111				No
0	0 C0096				Yes
83	83 C0262				Yes
91 971	91 C0508				No No
871 872	875 C1101 876 C1102				No No
884	888 C2003				No
885	889 C2004				No
886	890 C2005				No
887	891 C2006				No
889	893 C2008 State Loan				No
890	894 C2009				No
891	895 C2010				No
893	897 C2012				No
894	898 C2013				No
895	899 C2014				No
118	118 R0190				No
125	125 R0263			0,, 1, 1, 5, 1, 1, 1, 2, 20, 11, 14, 1	No
149	149 R0421	Small landscaped area is expected; demand unknown.	Park will run from Workman Mill Rd to Sycamore Cyn Colima Rd	City interested in fire line w/ hydrants. POC will be Wrkman	No
152 155	152 R0429 155 R0500				No No
160	160 R0523				No No
161	161 R0524				No
164	164 R0600		No grass area for irrigation.		No
257	258 R1061		No grado area for infigurion.		No
816	819 R1456				No
634	637 R2018				No
635	638 R2019				No
648	651 R2032				No
660	663 R2044				No
662	665 R2046				No
672	675 R2056				No
699	702 R2083				No
710	713 R2094				No
713 737	716 R2097 740 R2121				No No
774	777 R2203 Commerce Expans				No No
775	777 R2203 Commerce Expans 778 R2204				No
776	779 R2205				No
777	780 R2206				No
778	781 R2207				No
779	782 R2208				No
780	783 R2209				No
	704 D2240				No
781	784 R2210				. 10

User	User				
	Pro. ID NAME STATUS	ACTION1	ACTION2	ACTION3	TMPCONN
782	785 R2212				No
783	786 R2213 State Loan				No
784	787 R2214				No
785	788 R2215				No
786	789 R2216				No
787	790 R2217				No
788	791 R2218				No
790	793 R2222				No
791	794 R2223				No
792	795 R2224				No
793	796 R2225				No
794	797 R2226				No
795	798 R2227				No
796	799 R2228				No
817	820 R2232				No
818	821 R2233				No
819 820	822 R2234 823 R2235				No No
820 821	824 R2236				No No
822	825 R2237				No
823	826 R2239				No
824	827 R2240				No
825	828 R2241				No
826	829 R2242				No
827	830 R2243				No
828	831 R2244				No
829	832 R2245				No
830	833 R2246				No
35	35 C0069	Pilot test being conducted.	Engineering report in progress.		No
0	0 C0095 State Loan	•			
86	86 C0401				No
87	87 C0410		Not interested.		No
881	885 C0455				No
89	89 C0486		Out of business. Previous demand of 230 afy.		No
90	90 C0494				Yes
92	92 C0532	Waiting for approval from DHS.	Does not meet 10-year rule.		No
0	0 C0640 Vernon Exp.				
0	0 C0644 Vernon Exp.				
0	0 C0647 Vernon Exp.				
98	98 C1005	Waiting for final approval from DHS.	Investigating 10-year rule / Pays back in 7 years.		No
102	102 C1009				Yes
847	851 C1083				No
848	852 C1084				No
838	842 C2001				No No
876 839	880 C2002 843 C2021	Contact City to remove fire hydrant & cap line in vault.			No Yes
120	120 R0210	Contact Oity to remove the hydrant & cap line in vault.			res No
120	120 R0210 121 R0230				No
121	121 R0230 122 R0240				No
123	123 R0250				No
123	124 R0260				No
128	128 R0270				No
0	.=••=. •				

User	User				
Pro.	Pro. ID NAME STATUS	ACTION1	ACTION2	ACTION3	TMPCONN
129	129 R0280				No
131	131 R0301 State Loan	User is concerned about water pricing from City/South Gate.			No
140	140 R0384		User checking on acceptability of water quality.		No
143	143 R0401 State Loan				No
148	148 R0420	Complete engineering report.	Conducting water quality tests.		No
150	150 R0425				No
151	151 R0427				No
153	153 R0430	Investigate cooling tower use.	Irrigation record dwgs on file. Need cooling tower plans.	49 AFY is based on current user water record (11/12/93)	No
240	240 R0447	Revise estimated demand.	District will contact.		No
154	154 R0471				No
156	156 R0501				No
157	157 R0502				No
749	752 R0503				No
158	158 R0506				No
551	554 R0602 Commerce Expans				No No
165 166	165 R0618 166 R0619				No No
553	556 R0620				No No
167	167 R0621				No
168	168 R0622				No
169	169 R0625				No
170	170 R0627				No
0	0 R0628				110
171	171 R0629 Vernon Exp.	Conduct analysis of fire system	Develope pipe tagging schedule.	Main pipeline on hold.	No
172	172 R0637	Moved, no longer in Vernon.	zorolopo pipo tagging contocato.	mani pipomio on nota.	No
173	173 R0641	o.co.go romoni			No
174	174 R0642				No
175	175 R0643	Considering closing plant.			No
176	176 R0645	Check if user can use Recycled water for cleaning uniforms.			No
177	177 R0646	,			No
178	178 R0648				No
556	559 R0691				No
190	190 R0704				No
191	191 R0705 Vernon Exp.				No
212	212 R0706	Determine if user can use reclaimed water in cooling towers.			No
213	213 R0711				No
192	192 R0724 Vernon Exp.				No
195	195 R0737				No
196	196 R0752	No listing for this user in telephone directory.			No
197	197 R0754			CWSC indentifies a demand of 333 afy.	No
198	198 R0757				No
200	200 R0768 Vernon Exp.		User is unresponsive.		No
204	204 R0781		Deinverten mand in minnem, anymon of water	OMOO identifies a demand of 2022 of .	No
205	205 R0782		Rainwater pond is primary source of water.	CWSC identifies a demand of 283 afy.	No No
207 208	207 R0804 State Loan 208 R0806				No No
208 209	208 R0806 209 R0814	Going out of business.			No No
811	814 R0819	No listing for this user in telephone directory.			No
215	215 R0840	Needs demineralized water.			No
216	216 R0841	Needs demineralized water.		Serviced by 2 meters.	No
217	217 R0844	110000 dominioranzou water.		33.1.000 by 2 motoro.	No
218	218 R0848	User not interested.	They have a closed loop system and don't use a lot of water.		No
	=		may make a disect toop by them and don't doo a lot of water.		

8:59 AM

Haan	Haan				
	User Pro.ID NAME STATUS	ACTION1	ACTION2	ACTION3	TMPCONN
219	219 R0850 Vernon Exp.	ACTION	ACTIONZ	ACTIONS	No
221	221 R0853 Vernon Exp.			Serviced by 2 meters.	No
222	222 R0912			Oct viced by 2 meters.	No
223	223 R0914				No
224	224 R0916 Vernon Exp.	Main pipeline on hold.			No
225	225 R0917 Vernon Exp.	Main pipeline on hold.			No
226	226 R0918 Vernon Exp.	· Ph.			No
227	227 R0927				No
228	228 R0929				No
538	541 R0930 Vernon Exp.		User is unresponsive.		No
539	542 R0941				No
248	248 R0978 Vernon Exp.		User is unresponsive.		No
249	249 R0980				No
250	251 R1001	Main pipeline on hold.			No
251	252 R1002 Vernon Exp.	Main pipeline is on hold.			No
252	253 R1003				No
259	260 R1073	HYA to follow-up. User may not exist.			No
917	263 R1081	User believes retrofit will be too expensive.			No
262	264 R1084		Strictly shipping. No longer manufac. Won't use RW.		No
812	815 R1086		User doesn't want RW.		No
263	265 R1095				No
264	266 R1099			LADWP identifies a demand of 294 afy.	No
265	267 R1101				No
266	268 R1102				No
268	270 R1120				No
275	277 R1207	The safe to the same dead to the same shall be safe at the to the safe at the total safe at the safe a	Maratara da antara a maratara da Cita LA DIA/D		No
277	279 R1212	User is interested in recycled water at this facility.	Must work out arrangement with LADWP.		No
279	281 R1215				No No
280	282 R1216 283 R1217				No No
281 282	284 R1218				No No
283	285 R1219				No
284	286 R1220				No
285	287 R1221				No
286	288 R1222				No
287	289 R1223				No
288	290 R1224				No
289	291 R1225				No
290	292 R1226				No
292	294 R1228				No
293	295 R1230				No
294	296 R1231				No
295	297 R1232				No
296	298 R1233				No
299	301 R1237				No
300	302 R1239				No
301	303 R1240				No
302	304 R1241				No
303	305 R1242				No
305	307 R1244				No
307	309 R1246				No
308	310 R1247				No

User	User				
	Pro. ID NAME STATUS	ACTION1	ACTION2	ACTION3	TMPCONN
316	318 R1273				No
317	319 R1276 State Loan				No
607	610 R1283				No
322	324 R1284				No
323	325 R1286				No
324	326 R1287	Near golf course. Would be served by lateral extension to	Streamland park.	Serviced by 3 meters.	No
325	327 R1290	Confirm that user is not in operation.	Oli Garriana park.	Corvided by Ciffictors.	No
326	328 R1291 State Loan	Committed addition to not in operation.			No
327	329 R1292				No
328	330 R1293				No
330	332 R1297				No
331	333 R1298				No
335	337 R1302				No
336	338 R1303	Determine if this is a real potential user.			No
815	818 R1312	Botomino il tino lo di rodi potoritali door.			No
340	342 R1313				No
341	343 R1314				No
342	344 R1315 State Loan				No
343	345 R1316 Commerce Expans				No
344	346 R1317 Commerce Expans				No
605	608 R1318				No
350	352 R1328				No
352	354 R1332				No
353	355 R1334				No
354	356 R1338				No
355	357 R1342 Commerce Expans				No
356	358 R1343 Commerce Expans				No
357	359 R1345 Commerce Expans				No
602	605 R1346 Commerce Expans				No
359	361 R1350 Commerce Expans				No
360	362 R1352 Vernon				No
758	761 R1366 Commerce Expans				No
743	746 R1443	City of La Mirada			No
569	572 R1444	City of La Mirada			No
591	594 R1445	City of La Mirada			No
603	606 R1446	City of La Mirada			No
567	570 R1447	City of La Mirada			No
550	553 R1449	Los Angeles County			No
558	561 R1450	Los Angeles County			No
572	575 R1451	Los Angeles County			No
595	598 R1452	Los Angeles County			No
587	590 R1453	East Whittier area			No
589	592 R1454	East Whittier area			No
583	586 R1455	East Whittier area			No
624	627 R2008				No
649	652 R2033				No
652	655 R2036				No
659	662 R2043				No
664	667 R2048				No
665	668 R2049				No
675	678 R2059				No No
676	679 R2060				No

User	User				
Pro.	Pro. ID NAME STATUS	ACTION1	ACTION2	ACTION3	TMPCONN
678	681 R2062				No
686	689 R2070				No
687	690 R2071				No
688	691 R2072				No
694	697 R2078				No
696	699 R2080				No
697	700 R2081				No
698	701 R2082				No
701	704 R2085				No
702	705 R2086				No
706	709 R2090				No
707	710 R2091				No
0	0				
0	0				
0	0				
77	77 C0252				
139	139 R0380				

User	User			
Pro.	Pro. ID	NAME	USER ID	TEMP TYPE
179	179	R0649	_	_ 0
915	919	R1460		0
239	239	R0635		0
19		C0042		1
579		R1420		0
592		R0958		0
351		R1331		0
566		R1413		0
358		R1348		0
577	580	R1421		0
16	16	C0038		0
852	856	C1087		0
184	184	R0772		0
606	609	R1329		0
11	11	C0020		0
535	538	R0879		0
235		R0662		0
45	_	C0098		0
552		R1422		0
70		C0234		0
555		R1433		0
870		R1200		0
42		C0088		0
615		R1277		0
14		C0034		0
546		R0959		0
236		R0663		0
181		R0661		0
752		R0755		0
39		C0081		0
51 55		C0106		0
814		C0110 R1414		0
36		C0070		0
37		C0070		0
50		C0073		0
78		C0253		0
194		R0721		0
547		R0960		0
147		R0414		0
851		C1086		0
67		C0228		0
3		C0008		0
597		R1434		0
581		R1412		0
880		R1415		0
186		R0678		0
6	6	C0013		0
253		R1005		0
677	680	R2061		0
866		C0413		0
861	865	C1096		0

	ME USER ID	TEMP TYPE
769 R13 17 C00 72 C02 5 C00 614 R12 741 R21 18 C00 32 C00 43 C00 43 C00 76 C02 767 C02 183 R07 271 R12 293 R12 320 R12 320 R12 320 R12 368 R14 574 R14 31 C00 56 C01 864 C10 883 C00 132 R03 311 R12 768 R13 351 R13 23 C00 180 R06 202 R06 334 R12 20 C00 188 R06 244 R09 299 R12 792 R22 26 C00 28 C00 187 R06 10 C00 15 C00 52 C01 921 C20 136 R03	06 62 40 36 12 72 22 41 65 91 46 51 93 01 27 78 32 37 64 11 95 56 10 49 76 25 51 50 81 99 47 83 70 83 70 83 70 83 83 83 84 85 85 86 86 87 87 87 88 87 87 87 87 87 87 87 87 87	
10 C00 15 C00 52 C01 921 C20 136 R03	19 35 07 19 50	0 0 0 1 0
535 R08 537 R08 300 R12 315 R12 771 R13 577 R14 879 R22	24 36 35 53 77 38 48	0 0 0 0 0 0
	276 R12 769 R13 17 C00 72 C02 5 C00 614 R12 741 R21 18 C00 32 C00 43 C00 76 C02 767 C02 183 R07 271 R12 293 R12 320 R12 568 R14 574 R14 31 C00 883 C00 132 R03 311 R12 768 R13 351 R13 23 C00 180 R06 202 R06 334 R12 20 C00 188 R06 244 R09 299 R12 792 R22 26 C00 187 R06 10 C00 15 C00 17 C00 17 C00 18 R03 19 R07 18 R08	769 R1362 17 C0040 72 C0236 5 C0012 614 R1272 741 R2122 18 C0041 32 C0065 43 C0091 76 C0246 767 C0251 183 R0793 271 R1201 293 R1227 320 R1278 568 R1432 574 R1437 31 C0064 56 C0111 864 C1095 883 C0056 132 R0310 311 R1249 768 R1376 351 R1325 23 C0051 180 R0650 202 R0681 334 R1299 20 C0047 188 R0683 244 R0970 299 R1234 792 R2220 26 C0054 28 C0058 187 R0679 10 C0019 15 C0035 52 C0107 921 C2019 136 R0350 199 R0760 535 R0824 537 R0836 300 R1235 315 R1253 771 R1377 577 R1438 879 R2248 9 C0016

User	User		
Pro.	Pro. ID NAM	IE USER_ID	TEMP_TYPE
63	63 C020	05	0
545	548 R095	56	0
69	69 C023	33	0
726	729 R211	10	1
610	613 R127		0
74	74 C023		0
81	81 C026		0
100	100 C100		0
536	539 R090		0
242	242 R096		0
578	581 R142		0
68	68 C023		0
79 30	79 C025		0
59	59 C011		0
855	859 C109		0
241	241 R046		0
757	760 R080		0
596	599 R088		1
304	306 R124		0
346	348 R132		0
745	748 R137		1
762	765 R137		0
669	672 R205		0
29	29 C005	59	0
40	40 C008	33	0
65	65 C022	20	0
84	84 C026		0
127	127 R026	65	0
537	540 R090		1
245	245 R097		0
306	308 R124		0
563	566 R141		0
13	13 C002		0
339	341 R130		0
651 709	654 R203 712 R209		0
612	615 R127		0
570	573 R142		0
21	21 C004		0
33	33 C006		0
46	46 C010		0
769	772 C025	55	0
80	80 C025	59	0
82	82 C026	31	0
869	873 C051	18	0
831	834 C200		0
916	920 C201		0
560	563 R060		0
755	758 R063		0
232	232 R067		0
214	214 R071	14	0

User Pro. 185 210 533 229 230 234 541 548 850 319 744 732 66 856 220 333 564 8 25 146 189 582 580 772 57 71 853 134 754 41 888 892 138 272 594 631 633 54 64 99 103 857 858 201 182 211	185 210 536 229 230 234 544 551 854 321 747 735 66 860 220 335 567 8 25 146 189 585 583 775 71 857 71 857 71 857 41 892 896 138 274 636 64 99 103 861 862 201 182	R0775 R0817 R0835 R0945 R0946 R0951 R0954 R0963 R1209 R1279 R1370 R2116 C0227 C1091 R0677 R1300 R1431 C0015 C0053 R0413 R0700 R1417 R1430 R2201 C0112 C0235 C1088 R0330 R0676 C0052 C0087 C2011 R0370 R1417 R1439 R2015 R2017 C1092 C1093 R0770 R0790	USER_ID	000000000000000000000000000110000000000
857 858 201	861 862 201	C1092 C1093 R0770		0 0 0
211 531 543 544 542	534 546 547	R0821 R0822 R0947 R0949 R0955		0 0 0 0
542 549		R0965		0

User Pro. 243 918 273 278 338 600 763 731 27 53 62 868 864 114 347 593 728 730 44 60 867 271 334	User Pro. ID NAME 243 R0969 250 R1000 275 R1205 280 R1213 340 R1307 603 R1319 766 R1375 734 R2115 27 C0057 53 C0108 62 C0204 872 C0520 868 C1099 114 R0150 349 R1322 596 R1423 731 R2112 733 R2114 44 C0094 60 C0127 871 C0462 273 R1203 336 R1301	USER_ID	TEMP_TYPE 0 0 0 0 0 0 1 0 0 0 0 1 0 0 0 0 0 0 0
600 763 731 27 53 62	603 R1319 766 R1375 734 R2115 27 C0057 53 C0108 62 C0204		0 0 1 0 0
864	868 C1099		0
114	114 R0150		0
347	349 R1322		0
728	731 R2112		1
730	733 R2114		0
44	44 C0094		0
867 271	871 C0462 273 R1203		0
584	587 R1416		0
683	686 R2067		0
4	4 C0009		0
22	22 C0050		0
73	73 C0237		0
101	101 C1008		0
104	104 C1078		0
106	106 C1080		0
854	858 C1089		0
130	130 R0300		0
329	331 R1296		0
348	350 R1323		0
742	745 R1353		0
590	593 R1418		0
575	578 R1428		0
599	602 R1441		0
586	589 R1442		0
729	732 R2113		0
773	776 R2202		0
690	693 R2074		0
862	866 C1097		0
863	867 C1098		0
163	163 R0570		0
237	237 R0664		0
193	193 R0720		0
714	717 R2098		0
733	736 R2117		0
623	626 R2007		0

User	User		
Pro.		USER_ID	TEMP_TYPE
609 0	612 R1275 0 C0043		0
34	34 C0067		0
38	38 C0075		0
49	49 C0104		0
75 04	75 C0244		0
94 105	94 C1001 105 C1079		0
107	107 C1081		0
849	853 C1085		0
859 203	863 C1094 203 R0682		0
321	323 R1282		0
767	770 R1356		0
588	591 R1440		0
771 724	774 R2200 727 R2108		0
2	2 C0007		0
85	85 C0266		0
93	93 C1000		0
119 133	119 R0200 133 R0320		0
345	347 R1320		0
685	688 R2069		0
720	723 R2104		0
740 88	743 R2124 88 C0439		0
112	112 R0130		0
256	257 R1052		0
270 310	272 R1202 312 R1250		0
311	312 R1250		0
770	773 R1357		0
759	762 R1359		0
608 657	611 R1274 660 R2041		0
674	677 R2058		0
813	816 C0102		0
58	58 C0113		0
61 109	61 C0201 109 R0100		0
111	111 R0120		0
135	135 R0340		0
159	159 R0521		0
573 712	576 R1400 715 R2096		0
716	719 R2100		0
632	635 R2016		0
655	658 R2039		0
1 108	1 C0006 108 C1082		0
110	110 R0110		0

				_		
866 144 266 266 75 655 707 707 655 652 655 707 707 655 655 655 707 707 655 655 655 655 655 655 655 655 655 65	1114709188223312255515775008888216551575008888216556677404454525588873391688457771561617	714 744 673 694 721 695 646 12 869 145 262 269 753 656 703 711 661 624 659 718 632 642 725 622 645 630 644 641 674 708 639 640 643 657 728 628 671 676 676 677 676 677 678 679 679 679 679 679 679 679 679 679 679	NAME R2095 R2125 R2054 R2075 R2102 R2076 R2027 C0022 C1100 R0412 R1080 R1107 R1360 R2037 R2084 R2099 R2013 R2026 R2011 R2025 R2022 R2055 R2089 R2020 R2021 R2024 R2028 R2038 R2109 R2052 R2057 R2073 R2000 R2012 R2029 R2031 C0014 R0160 R0170 R0180 R0160 R0170 R0180 R0264	USER_ID	TEMP_TYPE	m 000000000000000000000000000000000000
11 11 12 14	16 17 26 14	116 117 126 144	R0170 R0180 R0264 R0410			0 0 0 0
23 24	38 17		R0630 R0976			0

User User	
Pro. Pro. ID NAI	
255 256 R10	
258 259 R10 630 633 R20	
661 664 R20	
667 670 R20	
682 685 R20	
693 696 R20	
703 706 R20	
727 730 R21	
0 0 C00 83 83 C02	
91 91 C05	
871 875 C11	
872 876 C11	
884 888 C20	
885 889 C20	
886 890 C20 887 891 C20	
889 893 C20	
890 894 C20	
891 895 C20	
893 897 C20	
894 898 C20	
895 899 C20 118 118 R01	
125 125 R02	
149 149 R04	
152 152 R04	
155 155 R05	
160 160 R05	
164 164 R06	
257 258 R10	
816 819 R14	156 0
634 637 R20	
635 638 R20	
648 651 R20 660 663 R20	
662 665 R20	
672 675 R20	
699 702 R20	
710 713 R20	
713 716 R20	
737 740 R21 774 777 R22	
774 777 R22	
776 779 R22	
777 780 R22	
778 781 R22	
779 782 R22	
780 783 R22 781 784 R22	
101 104 RZZ	110 0

User Pro.	User Pro. ID NAME	USER ID	TEMP TYPE
782	785 R2212	_	_ 0
783	786 R2213		1
784	787 R2214		0
785	788 R2215		0
786	789 R2216		0
787	790 R2217		0
788	791 R2218		0
790	793 R2222		0
791	794 R2223		0
792	795 R2224		0
793 794	796 R2225 797 R2226		0
79 4 795	797 R2220 798 R2227		0
796	799 R2228		0
817	820 R2232		0
818	821 R2233		0
819	822 R2234		0
820	823 R2235		0
821	824 R2236		0
822	825 R2237		0
823	826 R2239		0
824	827 R2240		0
825	828 R2241		0
826	829 R2242		0
827 828	830 R2243 831 R2244		0
829	832 R2245		0
830	833 R2246		0
35	35 C0069		0
0	0 C0095		0
86	86 C0401		0
87	87 C0410		0
881	885 C0455		0
89	89 C0486		0
90	90 C0494		0
92	92 C0532		0
0	0 C0640		0
0 0	0 C0644 0 C0647		0
98	98 C1005		0
102	102 C1009		0
847	851 C1083		0
848	852 C1084		0
838	842 C2001		0
876	880 C2002		0
839	843 C2021		0
120	120 R0210		0
121	121 R0230		0
122	122 R0240		0
123	123 R0250		0
124 128	124 R0260 128 R0270		0
120	120 RUZ/U		U

User		
	USER_ID	TEMP_TYPE
129 R0280		0
		1
		0
		0
		0
		0
		0
		0
154 R0471		0
156 R0501		0
157 R0502		0
752 R0503		0
158 R0506		0
		0
		0
		0
		0
		0
		0
		0
0 R0628		0
171 R0629		0
172 R0637		0
173 R0641		0
		0
		0
		0
		0
		0
		0
		0
212 R0706		0
213 R0711		0
192 R0724		0
		0
		0
		0
		0
		0
		0
		1
		0
209 R0814		0
814 R0819		0
215 R0840		0
216 R0841		0
		0
218 R0848		0
	Pro. ID NAME 129 R0280 131 R0301 140 R0384 143 R0401 148 R0420 150 R0425 151 R0427 153 R0430 240 R0447 154 R0471 156 R0501 157 R0502 752 R0503 158 R0506 554 R0602 165 R0618 166 R0619 556 R0620 167 R0621 168 R0622 169 R0625 170 R0627 0 R0628 171 R0629 172 R0637 173 R0641 174 R0642 175 R0643 176 R0645 177 R0646 178 R0648 559 R0691 190 R0704 191 R0705 212 R0706 213 R0711 192 R0724 195 R0737 196 R0752 197 R0754 198 R0757 200 R0768 204 R0781 205 R0782 207 R0804 208 R0806 209 R0814 814 R0819 215 R0840	Pro. ID NAME USER_ID 129 R0280 131 R0301 140 R0384 143 R0401 148 R0420 150 R0425 151 R0427 153 R0430 240 R0447 154 R0471 156 R0501 157 R0502 752 R0503 158 R0506 554 R0602 165 R0618 166 R0619 556 R0620 167 R0621 168 R0622 169 R0625 170 R0627 0 R0628 171 R0629 172 R0637 173 R0641 174 R0642 175 R0643 176 R0645 177 R0646 178 R0648 559 R0691 190 R0704 191 R0705 212 R0706 213 R0711 192 R0724 195 R0737 196 R0752 197 R0754 198 R0757 200 R0768 204 R0781 205 R0782 207 R0804 208 R0806 209 R0814 814 R0819 215 R0840 216 R0841 217 R0844

User Pro.	User	N 4 🗁 - I	ICED ID	TEMP TYPE	_
219	219 R0		JOEK_ID	TEMP_TYPE	0
221	221 R0				0
222	222 R0				0
223 224	223 R09 224 R09				0
225	225 R0				0
226	226 R0	918			0
227	227 R0				0
228 538	228 R09 541 R09				0
539	542 R0				0
248	248 R0				0
249	249 R0				0
250 251	251 R1 252 R1				0
252	253 R1				0
259	260 R1				0
917	263 R1				0
262 812	264 R1 815 R1				0
263	265 R1				0
264	266 R1	099			0
265	267 R1				0
266 268	268 R1 270 R1				0
275	277 R1				0
277	279 R1				0
279	281 R1				0
280 281	282 R1: 283 R1:				0
282	284 R1				0
283	285 R1				0
284	286 R1				0
285	287 R1: 288 R1:				0
286 287	289 R1				0
288	290 R1				0
289	291 R1				0
290 292	292 R1: 294 R1:				0
293	294 R1				0
294	296 R1				0
295	297 R1				0
296 299	298 R1: 301 R1:				0
300	302 R1				0
301	303 R1	240			0
302	304 R1:				0
303 305	305 R1: 307 R1:				0
307	309 R1				0
308	310 R1				0

User Pro. 316 317 607 322 323 324 325 326 327 328 330 331 335 340 341 342 343 344 605 350 352	User Pro. ID NAME 318 R1273 319 R1276 610 R1283 324 R1284 325 R1286 326 R1287 327 R1290 328 R1291 329 R1292 330 R1293 332 R1297 333 R1298 337 R1302 338 R1303 818 R1312 342 R1313 343 R1314 344 R1315 345 R1316 346 R1317 608 R1318 352 R1328 354 R1332	USER_ID	TEMP_TYPE 0 1 0 0 0 0 0 0 0 0 0 0 0 0 0 1 0
341 342 343 344 605 350 352 353 354 355 356 357 602 359 360 758 743 569 591	343 R1314 344 R1315 345 R1316 346 R1317 608 R1318 352 R1328 354 R1332 355 R1334 356 R1338 357 R1342 358 R1343 359 R1345 605 R1346 361 R1350 362 R1352 761 R1366 746 R1443 572 R1444 594 R1445		0 1 0 0 0 0 0 0 0 0 0 0 0 0 0
603 567 550 558 572 595 587 589 583 624 649 652 659 664 665 675 676	606 R1446 570 R1447 553 R1449 561 R1450 575 R1451 598 R1452 590 R1453 592 R1454 586 R1455 627 R2008 652 R2033 655 R2036 662 R2043 667 R2048 668 R2049 678 R2059 679 R2060		0 0 0 0 0 0 0 0 0 0

User	User			
Pro.	Pro. ID	NAME	USER_ID	TEMP_TYPE
678	681	R2062		C
686	689	R2070		C
687	690	R2071		C
688	691	R2072		(
694	697	R2078		(
696	699	R2080		(
697	700	R2081		(
698	701	R2082		(
701	704	R2085		(
702	705	R2086		(
706				(
707	710	R2091		(
0	0			C
0	0			(
0	0			(
77	= =			(
139	139	R0380		C
	Pro. 678 686 687 688 694 696 697 698 701 702 706 707 0 0	Pro. Pro. ID 678 681 686 689 687 690 688 691 694 697 696 699 697 700 698 701 701 704 702 705 706 709 707 710 0 0 0 0 0 77 77	Pro. Pro. ID NAME 678 681 R2062 686 689 R2070 687 690 R2071 688 691 R2072 694 697 R2078 696 699 R2080 697 700 R2081 698 701 R2082 701 702 705 R2086 706 709 R2090 707 710 R2091 0 0 0 0 0 0 77 C0252	Pro. Pro. ID NAME USER_ID 678 681 R2062 686 689 R2070 687 690 R2071 688 691 R2072 694 697 R2078 696 699 R2080 697 700 R2081 698 701 R2082 701 704 R2085 702 705 R2086 706 709 R2090 707 710 R2091 0 0 0 0 0 0 77 77 C0252

NAME	USER_NAME	ADDRESS NO.	STREET	CITY	ZIP	TTLAVG AFY
R0649	Visy Corp. (Proposed Site)	8900	Washington Blvd.	Pico Rivera	90660	1000
MP154	Charleston Tex Inc.	2807	Santa Fe Av	Long Beach	90810	798
MP155	Mayflower Industries	3501	E Vernon Av	Vernon	90058	725
R1460	Rose Hills Cemetery	3900	W. Workman Mill Rd	County of L.A.	90601	600
MP156	Clougherty Packing Co.	3049	E Vernon Av	Vernon	90058	454
MP157	L A Dye & Print Works Inc.	2300	E 52nd St	Vernon	90040	433
MP645	City of Lakewood	5050	Clark Av	Lakewood	90712	432
MP312	Paramount Petroleum Corp	14700	Downey Av	Paramount	90723	417
MP930	CITY OF MONTEBELLO (GOLF COURSE)	901	Via San Clemente	Montebello	90640	381
MP158	Champion Packing Co.	3461	Vernon Av	Vernon	90058	380
MP980	GNB BATTERIES INC	2717	Indiana St	East Los Angeles	90063	360
R0635	Montebello Municipal Golf Course	850	Via San Clemente	Montebello	90640	346
C0042	Los Amigos Golf Course	7295	E Quill Dr	Downey	90242	340
MP978	US NAMSUNG TEXTILE, INC	4212	26th St	East Los Angeles	90023	330
R1420	La Mirada Park	13701	S Adelfa Dr	La Mirada	90368	312
MP1452	LA County Justice Center	7285	E Quill Dr	Downey	90242	307
MP160	Stone Blue Inc.	2501	E 28th St	Vernon	90058	304
R0958	New Calvary Cemetery	4201	Whittier Blvd	Los Angeles	90063	300
MP161	Pinetree Textile Inc.	3300	Bandini Blvd	Vernon	90023	296
MP960	LAFAYETTE TEXTILES (OFFICE METER)	4500	Dunham St	East Los Angeles	90023	292
R1331	L.A. County Dept. of Parks & Rec.	5041	East 1st Street	Los Angeles	90022	280
MP1297	CITY OF LKWD - SOUTH ST			Cerritos	90703	275
MP162	US Spectrum Textiles LLC	4900	E 50th St	Vernon	90058	264
MP1	None	17901	Clark Av	Bellflower	90706	262

Central Basin Municipal Water Distrct Water Recycling Master Plan Existing Database (Users Equal and Above 50 AF) Exhibit B

No.	NAME	USER NAME	ADDRESS NO.	ADDRESS	CITY	ZIP	TTLAVG AFY
1	MP154	Charleston Tex Inc.	2807	Santa Fe Av	Long Beach	90810	798
2	MP155	Mayflower Industries	3501	E Vernon Av	Vernon	90058	725
3	R1460	Rose Hills Cemetery	3900	W. Workman Mill Rd	County of L.A.	90601	600
4	MP156	Clougherty Packing Co.	3049	E Vernon Av	Vernon	90058	454
5	MP157	L A Dye & Print Works Inc.	2300	E 52nd St	Vernon	90040	433
6	MP645	City of Lakewood	5050	Clark Av	Lakewood	90712	432
7 8	MP312 MP158	Paramount Petroleum Corp Champion Packing Co.	14700 3461	Downey Av Vernon Av	Paramount Vernon	90723 90058	417 380
9	MP980	GNB BATTERIES INC	2717	Indiana St	East Los Angeles	90063	360
10	R0635	Montebello Municipal Golf Course	850	Via San Clemente	Montebello	90640	346
11	C0042	Los Amigos Golf Course	7295	E Quill Dr	Downey	90242	340
12	MP978	US NAMSUNG TEXTILE, INC	4212	26th St	East Los Angeles	90023	330
13	R1420	La Mirada Park	13701	S Adelfa Dr	La Mirada	90368	312
14	MP1452	LA County Justice Center	7285	E Quill Dr	Downey	90242	307
15	MP160	Stone Blue Inc.	2501	E 28th St	Vernon	90058	304
16	R0958	New Calvary Cemetery	4201	Whittier Blvd	Los Angeles	90063	300
17	MP161	Pinetree Textile Inc.	3300	Bandini Blvd	Vernon	90023	296
18	MP960	LAFAYETTE TEXTILES (OFFICE METER)	4500	Dunham St	East Los Angeles	90023	292
19	R1331	L.A. County Dept. of Parks & Rec.	5041	East 1st Street	Los Angeles	90022	280
20		CITY OF LKWD - SOUTH ST			Cerritos	90703	275
21	MP162	US Spectrum Textiles LLC	4900	E 50th St	Vernon	90058	264
22	MP1	None	17901	Clark Av	Bellflower	90706	262
23	MP614	CO-LOS ANGELES General Dyeing	45405	120th/Wilmington	Compton	90222	262
24 25	MP398 MP772	L A COUNTY MECH	15125 15200	Marquardt Av Foster Rd	Santa Fe Springs La Mirada	90670 90638	261 258
26	MP918	L.A. INDUSTRIAL LAUNDRY	412	Roosevelt Av	Montebello	90636	257
27	MP399	Air Products & Chemical	8934	Dice Rd	Santa Fe Springs	90670	254
28	R1413	Friendly Hills Country Club	8500	S Villaverde Dr	Whittier	90603	248
29	MP1389	None	0000	O VIIIAVOI GO DI	VVIIILIOI	00000	247
30	R1348	Los Angeles Cnty / Commerce Refuse	5900	Sheila Street	Commerce	90040	245
31	MP959	ARAMARK UNIFORM SERVICES INC	4422	Dunham St	East Los Angeles	90023	230
32	R1421	La Mirada Golf Course	15501	E Alicante Rd	La Mirada	90638	216
33	MP735	FRIENDLY HILLS C C	8500	Villaverde Dr	Whittier	90605	209
34	C1087	Metropolitan State Hospital		Volunteer Ave & Cyclops St	Norwalk	90625	200
35	MP400	Queen Div / Shaw Ind.	15305	Valley View Av	Santa Fe Springs	90670	196
36	MP163	Metro Wash & Laundry	6270	S Boyle Av	Vernon	90058	194
37	MP164	Packaging Advantage Corp.	4633	Downey Rd	Vernon	90058	187
38	MP1257	MEDIANS/PARKWAYS	0500		Cerritos	90703	185
39		None	8500	Villa Verde Dr	Whittier	90605	166
40		NO AMER ROCKWELL Lindbergh School	12214 3300	Lakewood Blvd Cedar Av	Downey Lynwood	90242 90262	163 160
42	MP1432	State traffic Circle Imed1	3300	Cedal Av	Lynwood	90262	160
43	MP165	Owens Illinois Inc.	2923	Fruitland Av	Vernon	90058	159
44	MP986	WESTERNTEX INDUSTRIES	6913	Acco St	Montebello	90640	158
45	R1329	Orowheat Baking Company	480	South Vail Avenue	Montebello	90640	158
46		CITY OF LKWD - DEL AMO	1,00		Cerritos	90703	155
47		Braun Towel Linen Service			Paramount	90723	151
48	MP944	INDUSTRY EMERY	5568	61st St Gate #7	Commerce	90040	151
49		Pico Rivera Municipal Golf Course	3260	Fairway Drive	Pico Rivera	90660	150
50	C0020	Hollydale Park		Monroe Ave & Idaho Ave	South Gate	90280	150
51	MP1447	St Francis Hospital	3630	E Imperial Hwy	Lynwood	90242	141
52	MP646	Mayfair Highschool	6000	Woodruff Av	Lakewood	90713	140
53	MP486	The Park	12350	Del Amo Blvd	Lakewood	90715	139
54	R0662	Belvedere Park	4914	E. Brooklyn Ave.	Los Angeles	90040	138
55	C0098	Caltrans I-710 & I-105	12000	I-710 & I 105	Lynwood	90260	136
56 57	R1422 R1433	Biola University California High School	13800 9800	Biola Ave S. Mills Ave	La Mirada Whittier	90638 90604	134 130
58	C0234	California High School Caltrans Foster & Behrans	9000	I-605 & I 105	Norwalk	50004	130
59	R1200	Whittier College	13406	East Philadelphia Street	Whittier	90608	120
60	MP1422	Lynwood High School	4050	E Imperial Hwy	Lynwood	90262	118
61	MP487	City of Norwalk		Hermes and Fairford	Norwalk	90650	115
62	MP169	Federal Ice & Cold Storage	4224	District Blvd	Vernon	90058	111
63	MP170	Packers Investments	4215	Exchange Av	Vernon	90058	111
64	MP751	HAYES WHEEL CORP	14500	Firestone Blvd	La Mirada	90638	109
65	R1277	Ultra Pure Water Demineralized	7777	Industry Ave.	Pico Rivera	90660	108
66	MP647	Long Beach Unified School District			Lakewood	90714	108
67	MP172	Square-H Brands Inc.	2731	S Soto St	Vernon	90023	101
68	MP626	KAISER HOSPITAL	9400	Rosecrans Av	Bellflower	90706	101
69	C0034	South Gate Park	4900	Southern Ave	South Gate	90280	100
70		DI Industries, Inc			Lynwood	90262	100
71	R0959	Caltrans I-710 & 60 Hwy		I-710 & Hwy 60	Los Angeles		98

Central Basin Municipal Water Distrct Water Recycling Master Plan Existing Database (Users Equal and Above 50 AF) Exhibit B

			ADDDECC				TTI AVC
No.	NAME	USER NAME	ADDRESS NO.	ADDRESS	CITY	ZIP	TTLAVG AFY
72	MP173	Ameripride Uniform Services	5950	Alcoa Av	Vernon	90058	97
73	MP1299		11850	Whittier Blvd	Whittier	90601	97
74	R0663	Obregon Park	4021	E. First Street	Los Angeles	90040	96
75		None	12401	Washington Blvd	Whittier	90606	95
76	MP1253	ADP-2			Cerritos	90703	95
77		CALTRANS - 91			Cerritos	90703	94
78	MP149	US Filter (Polymetrics)	1700	E 28th St	Signal Hill	90806	92
79	MP174	US Filter Recovery Services	5375	Boyle Av	Vernon	90058	91
80	MP333 R0755	Somerset Village	8635	Somerset Blvd Brooklyn	Paramount Mantagay Dark	90723	85 85
81 82	R0661	East Los Angeles Junior College City Terrace Park	1301 1126	N. Hazard Avenue	Monterey Park Los Angeles	91754 90040	85
83	MP402	G & K Services	14700	Spring Av	Santa Fe Springs	90040	84
84	MP403	Norwalk 3	14000	Carmenita Rd	Santa Fe Springs	90670	84
85	MP564	City of Bell Gardens	8000	Scout Av	Bell Gardens	90201	84
86	MP1449	Cal Trans	0000		Lynwood	90262	83
87	MP1256	AD-6			Cerritos	90703	83
88	C0110	John Ford Golf Course		Gilliland Ave & Park Lane	Bell Gardens	90201	80
89	C0106	Caltrans I-105 & Lakewood		I-105 & Lakewood Blvd.	Downey	90241	80
90	C0081	Abbot School	5260	E. Clark St.	Lynwood	90262	80
91	MP933	ANDERSON LITHO	3217	Garfield Av	Commerce	90040	80
92	MP336	Century Place Apts	13801	Paramount Blvd	Paramount	90723	75
93	R0772	Fred Nelles School	11850	East Whittier Boulevard	Whittier	90601	75
94	MP178	Cargill-Continental Commondities	2750	Jewel Av	Vernon	90058	74
95	MP404	California Industrial Products	11526	Greenstone Av	Santa Fe Springs	90670	74
96	MP1293	CERRITOS REG CNTY PK		Bloomfield Av & 195th St	Cerritos	90703	73
97	MP489	So. Reception Ctr & Clinic	13200	Bloomfield Av	Norwalk	90650	73
98	MP179	Red Chamber Co.	4510	S Alameda St	Vernon	90058	72
99	MP180	Owens Illinois Inc.	2828	E 50th St	Vernon	90058	72
100	MP634 MP1010	NORWALK SCH DST	15711 11500	Pioneer BI Brookshire Av	Norwalk Downev	90650 90241	72 71
101	MP350	DOWNEY COMMUNITY HOSP Country Club	11500	Brookshire Av	Paramount	90241	71
103	R0960	Caltrans I-710 & I-10		I-710 & I 10	Monterey Park	90723	70
103	R0721	California Commerce Club	6131	East Telegraph Rd.	Commerce	90040	70
105		LIBERTY PARK	0101	Bigelow St & Studebaker Rd	Cerritos	90703	70
106	MP966	GRUMA CORP	5505	Olympic Blvd	East Los Angeles	90022	69
107	MP899	WHIT UNION HI SCH DIST		Mills/Hawes Av	Whittier	90604	69
108	MP971	LA COMM COLLEGE DIS	1301	Avenida Cesar Chavez	East Los Angeles	90022	67
109	MP1252	SPORTS COMPLEX			Cerritos	90703	65
110	MP1444	Dymally Park			Lynwood	90262	64
111	MP911	BEVERLY HOSPITAL	309	W Beverly Blvd	Montebello	90640	62
112	MP1301	None	13507	Earlham Dr	Whittier	90602	62
113	C1086	Excelsior High School		Cheshire St & Pioneer Blvd	Norwalk	90625	61
114	MP483	Los Angeles County Sheriff	11515	Colima Rd	Whittier	90604	61
115		Adventist Church			Lynwood	90262	60
116	R1434	Rancho Starbuck School	16430	Woodbrier Dr	Whittier	90604	58
117		DV Industries	2605	Industry Wy	Lynwood	90262	58
118	MP181	Pacific Fabric Finishing	3308	Fruitland Av	Vernon	90058	58
119 120		COUNTY OF LOS ANGELES CALTRANS - 605	9150	Imperial Hwy	Downey	90242	57 57
		La Serna High School	15301	Youngwood Dr	Cerritos Whittier	90703 90604	
121 122	R1412 MP405	Norwalk 1	10001	r oungwood DI	Santa Fe Springs	90670	57 57
123	MP566	Metal Surfaces Inc.	6060	Shull St	Bell Gardens	90201	57
124	R1415	Summit Group	14831	Whittier Blvd	Whittier	90605	56
125	MP1302	None	15151	Janine Dr	Whittier	90605	56
126	MP1303	None	15301	Youngwood Dr	Whittier	90605	55
127	MP391	Dominguez High School	15301	San Jose Av	Paramount	90723	55
128	MP816	NRWK LM SCHOOL DISTRICT	13520	Adelfa Dr	La Mirada	90638	53
129	MP1438	Goldenberg Group, Inc	11852	S Alameda St	Lynwood	90262	53
130	MP314	Anaplex Corp	15547	Garfield Av	Paramount	90723	53
131	MP395	Paramount Unified School Dist			Paramount	90723	52
132	R0678	Grant Rea Memorial Park	600	Rea Drive	Montebello	90640	52
133	MP396	City of Paramount			Paramount	90723	51
134	MP931	FOSTER WHEELER ENVIRONMENTAL (LANDFILL)	1400	Via Roma	Montebello	90640	51
135	R1005	Caltrans I-605 & Beverly	0500	I-605 & Beverly Blvd	Whittier	90660	50
136	MP1304	None	8500	Villa Verde Dr	Whittier	90605	50
<u> </u>	TOTAL						21,074

Harris ID: 103796 Employment: 4500

Company: Air Products & Chemicals Inc Employment Change% 0%

Sales Range:

Address: 7201 Hamilton Blvd Plant Size: 0

Allentown, PA 18195-1502 Foreign Trade: Export

Year Established: 1940

Ownership: Public

County: Lehigh HeadquartersStatus HQ

Phone: 610-481-4911

Fax: 610-481-5900

Web Address: <u>www.airproducts.com</u>

Personnel: Mr Harold A Wagner - Ch Of Brd

Mr Leo J Daley - V P Fin

Mr Joseph McAndrew - V P Hum R

Primary SIC

Code:

2813 - Industrial Gases

Other SIC

Codes:

2819 - Indl Inorganic Chemicals, NEC

2821 - Plastics, Mtrls & Nonvulcanizable

Elastomers

2865 - Cyclic-Crudes, Intermediates,

Dyes & Org Pigments

2869 - Industrial Organic Chemicals,

NEC

ProductDesc: Industrial gases & related equipment; industrial organic & inorganic chemicals

Product(s): CHEMICALS: Inorganic, NEC

CHEMICALS: Organic, NEC

CHEMICALS: NEC

GASES: Indl

Home | Logout | Edit User Info | Contact Us

Harris ID: 9031310 Employment: 200

Company: AmeriPride Uniform Services Employment Change% 0%

Sales Range: \$25MM-49.9MM

Address: 5950 Alcoa Ave Plant Size: 0

Vernon, CA 90058-3925

Year Established:

1911

Ownership: Private

County: Los Angeles HeadquartersStatus: NH

Phone: 323-587-3941

Fax: 323-587-6609

800#: 800-287-5355

Personnel: Mr Larry Steiner -

President

Ms Harriet Coleman - Dr

Hmn Rs

Mr Garry Harris - Gen

Mgr

Mr Louie Lopez - Chief

Eng

Mr Thomas Skaife - Sales

Mgr

Primary SIC 7218 - Industrial Code: Launderers

Other SIC Codes:

7213 - Linen Sply

ProductDesc:

Rental & laundering of industrial shirts & trousers; all styles of uniforms, coats

& coveralls

Product(s): LAUNDRY SVCS: Indl

Home | Logout | Edit User Info | Contact Us

Fax:

Employment: Harris ID: 9027434 45

Employment Company: **Anaplex Corp** 0% Change%

Sales Range: \$1MM-4.9MM

Address: 15547 Garfield Ave Plant Size: 0

> Paramount, CA 90723-4033 Year Established: 1962

Ownership: Private

HeadquartersStat NH County: Los Angeles us:

Phone:

800#: 800-200-7528

562-634-5700

562-634-2867

Personnel: Mr Bernie Kerper - President

Mrs Christina Guerrero - Purch Agt

Mrs Carmen Campbell - Contrlr

Mr Randy Crowther - Gen Mgr

Mr Julio Valdivieso - Sales Mgr

Primary SIC 3471 - Electroplating, Plating, Polishing,

Anodizing & Coloring Code:

Other SIC Codes:

ProductDesc: Chemical processing, metal finishing, hard anodizing; chromic anodizing

Product(s): ANODIZING SVC

METAL FINISHERS

PLATING SVC: Chrome, Hard

Home | Logout | Edit User Info | Contact Us

Harris ID: 9027440 Employment: 400

Company: Anderson Lithograph Co

Employment
Change%

0%

Sales Range:

Address: PO Box 919026 Plant Size: 200,000

Los Angeles, CA 90040

Location: 3217 Garfield Ave Year Established: 1951

Cy Of Commerce, CA 90040-3219 Ownership: Private

County: Los Angeles HeadquartersStatus: HQ

Phone: 323-727-7767

Fax: 323-722-2328

800#: 800-727-5846

Personnel: Mr John Fosmire - President

Mr Alan Pemberton - V P Fin

Ms Betty Miyahira - Pers Mgr

Mr Ed Binder - Plant Mgr

Mr Chuck Super - V P Sales

Primary SIC Code: 2752 - Commercial Printing: Lithographic

Other SIC Codes:

ProductDesc: Lithographic printing

Product(s): PRINTING: Lithograph

Home | Logout | Edit User Info | Contact Us

Harris ID: 9051450 Employment: 225

Company: ARAMARK Uniform Services Employment Change% 0%

Sales Range:

Address: PO Box 7891 Plant Size: 0

Burbank, CA 91510-7891

Location: 115 N 1st St Year Established: 1890

Burbank, CA 91502-1856 Ownership: Private

County: Los Angeles HeadquartersStatus: NH

Phone: 818-973-3700

Fax: 818-973-3545

Web Address: <u>www.aramark-uniform.com</u>

Personnel: Mr Judith Rogala - President

Mr Borah Perlmutter - Mtls Mgr

Mr David Michaelson - Contrlr

Primary SIC

Code: 7218 - Industrial Launderers

Other SIC 7299 - Miscellaneous Personal

Codes: Svcs, NEC

ProductDesc: Laundry service; textile rentals, uniforms, towels, dust control, entry mats

Product(s): LAUNDRY SVCS: Indl

Home | Logout | Edit User Info | Contact Us

Harris ID: 9043611 Employment: 50

Company: Beverly Center Employment Change% 0%

Sales Range: \$5MM-9.9MM

Address: 8500 Beverly Blvd Ste 501 Plant Size: 0

Los Angeles, CA 90048-6277

Year Established: 1982

Ownership: Private

County: Los Angeles HeadquartersStatus: NH

Phone: 310-854-0071

Fax: 310-854-6376

Web Address: <u>www.bevcenter.com</u>

Personnel:

Ms Laurel Crary-Globus - Gen Mgr

Ms Evette Caceres - Mktg Mgr

Primary SIC Code: 6512 - Operators of Nonresidental Bldgs

Other SIC Codes:

ProductDesc: Nonresidential building operators

Product(s): BUILDING OWNER-OPERATOR:

Special Events

Home | Logout | Edit User Info | Contact Us

Employment: Harris ID: 9034695 600

Employment Company: Biola University Inc 0% Change%

\$10MM-Sales Range: 24.9MM

Year Established: 1908

Private

Ownership:

Address: 13800 Biola Ave Plant Size: 0

La Mirada, CA 90639-0001

HeadquartersStat NH

County: Los Angeles us:

Phone: 562-903-6000

Fax: 562-906-4500

800#: 800-652-4652

Web Address: www.biola.edu

Dr Clyde Cook - President Personnel:

Mr Pete Meader - Dir Purch

Mr Carl Schreiber - V P Fin

Mr Ron Mooradian - Dr Hmn Rs

Ms Irene Neller - Mktg Mgr

Primary SIC 8221 - Colleges, Universities & Professional

Code: Schools

Other SIC Codes:

ProductDesc: Education

Product(s): COLLEGES, UNIVERSITIES & PROFESSIONAL SCHOOLS

Home | Logout | Edit User Info | Contact Us

Harris ID: 9034730 Employment: 150

Company: Braun Linen Service Inc Employment Change% 0%

Sales Range:

Address: PO Box 348 Plant Size: 0

Paramount, CA 90723-0348

Location: 16514 Garfield Ave Year Established: 1929

Paramount, CA 90723-5304 Ownership: Private

County: Los Angeles HeadquartersStatus: NH

Phone: 562-531-3440

Fax: 562-531-2050

800#: 800-272-8657

Personnel: Mr R A Cornwell - President

Mr Scott Cornwell - Gen Mgr

Primary SIC Code: 7213 - Linen Sply

Other SIC Codes:

ProductDesc: Linen supply

Product(s): LINEN & TOWEL SPLY SVC

Harris ID: 9027860 Employment: 200

Company: California Industrial Products Employment Change% 0%

Sales Range:

Address: PO Box 2261 Plant Size: 215,000

Santa Fe Spgs, CA 90670-0099 Foreign Trade: Import

Location: 11525 Shoemaker Ave Year Established: 1953

Santa Fe Spgs, CA 90670-4612 Ownership: Private

County: Los Angeles HeadquartersStatus: HQ

Phone: 562-941-3281

Fax: 562-941-4967

Personnel: Mr Ed Allen - President

Mr John Fischer - V P Mktg

Primary SIC 3452 - Bolts, Nuts, Screws, Rivets

Code: & Washers

Other SIC

Codes: 3465 - Automotive Stampings

ProductDesc: Manufactures spring clips & fasteners, automotive metal fasteners & metal

stampings

Product(s): FASTENERS

STAMPINGS: Automotive

Harris ID: 9130221 Employment: 40

Company: Cargill Refined Oils Employment Change% 0%

Sales Range: \$5MM-9.9MM

Address: 2750 Jewel Ave Plant Size: 0

Los Angeles, CA 90058-1224

Year Established: 0

Ownership: Private

County: Los Angeles HeadquartersStatus: NH

Phone: 323-588-2274

Fax: 323-588-9675

Personnel: Mr Ron Collins - Br Mgr

Ms Heather Holly - Contrlr

Primary SIC Code: 2077 - Animal, Marine Fats & Oils

Other SIC Codes:

ProductDesc: Manufactures beef shortening

Product(s): FOOD PRDTS: Oils & Fats, Animal

Harris ID: 9034850 Employment: 1200

Company: Cerritos Community College Dst Employment Change% 0%

Sales Range: \$25MM-49.9MM

Address: 11110 Alondra Blvd Plant Size: 0

Norwalk, CA 90650-6298

Year Established: 1956

Ownership:

County: Los Angeles HeadquartersStatus NH

:

Phone: 562-860-2451

Fax: 562-467-5005

Web Address: <u>www.cerritos.edu</u>

Personnel: Dr Fred Gaskin - President

Primary SIC

Code: 8222 - Junior Colleges & Technical Institutes

Other SIC Codes:

ProductDesc: Community college

Product(s): JUNIOR COLLEGES

Harris ID: 9131970 Employment: 180

Company: Charleston Textile Inc Employment Change% 0%

Sales Range: \$25MM-49.9MM

Address: 2807 S Santa Fe Ave Plant Size: 0

Vernon, CA 90058-1408

Year Established: 1994

Ownership: Private

County: Los Angeles HeadquartersStatus: NH

Phone: 323-582-1500

Fax: 323-582-9478

Personnel: Choon Hwang - President

Mr Chris Cho - Contrlr

Primary SIC Code: 2262 - Silk & Man-Made Fabric Finishers

Other SIC Codes:

ProductDesc: Textile dyeing & finishing services

Product(s): TEXTILE: Finishing, Manmade, Fiber &

Silk

Harris ID: 9043108 Employment: 1000

Company: Clougherty Packing Co

Employment
Change%

0%

Sales Range: \$100MM-499.9MM

Address: PO Box 58870 Plant Size: 0

Los Angeles, CA 90058-0870

Location: 3049 E Vernon Ave Year Established: 1945

Los Angeles, CA 90058-1800 Ownership: Private

County: Los Angeles HeadquartersStatus: NH

Phone: 323-583-4621

Fax: 323-584-1699

800#: 800-432-7637

Personnel: Mr Joseph Clougherty - President

Ms Debbie Foster - Purch Agt

Mr Jim Stephenson - CFO

Mr Peter Auer - Plant Mgr

Mr Reid Delphy - Plant Eng

Mr Tom Clougherty - Mktg Mgr

Primary SIC Code: 2011 - Meat Packing Plants

Other SIC Codes: 5147 - Meats & Meat Prdts

Wholesale

ProductDesc: Meat packing plant; distributes fresh pork products

Product(s): MEAT CUTTING & PACKING

Home | Logout | Edit User Info | Contact Us

Harris ID: 9045427 Employment: 1500

Company: Downey Community Hospital Employment Change% 0%

Sales Range: 499.9MM

\$100MM-

Address: PO Box 7010 Plant Size: 0

Downey, CA 90241-7010

Location: 11500 Brookshire Ave Year Established: 1922

Downey, CA 90241-4990 Ownership:

County: Los Angeles HeadquartersStatus NH

Phone: 562-904-5000

Fax: 562-904-5309

Personnel: Mr Allen R Korneff - President

Ms Kathy Bailey - Dir Purch

Mr Don Carrico - V P Fin

Ms Janet Brooks - Dr Hmn Rs

Mr Don H Miller - V P Oprs

Primary SIC 8062 - General Medical & Surgical

Code: Hospitals

Other SIC Codes:

ProductDesc: Acute care facility

Product(s): HOSPITALS: Medical & Surgical

Home | Logout | Edit User Info | Contact Us

Harris ID: 9040044 Employment: 2236

Company: East Los Angeles College Employment Change% 0%

Sales Range: \$100MM-499.9MM

Address: 1301 Avenida Cesar Chavez Plant Size: 0

Monterey Park, CA 91754-6001

Year Established: 1945

Ownership: Private

County: Los Angeles HeadquartersStatu NH

Phone: 323-265-8650

Fax: 323-265-8829

Web Address: www.laccd.edu

Personnel: Mr Ernest Moreno - President

Mr Bob Isomoto - V P Admin

Primary SIC 8222 - Junior Colleges & Technical

Code: Institutes

Other SIC Codes:

ProductDesc: College

Product(s): JUNIOR COLLEGES

Harris ID: 9034792 Employment: 68

Company: G & K Services Inc Employment Change% 0%

Sales Range:

Address: 14700 Spring Ave Plant Size: 0

Santa Fe Spgs, CA 90670-

5108

Year Established: 1877

Ownership: Public

County: Los Angeles HeadquartersStatus: NH

Phone: 562-921-3505

Fax: 562-921-7660

800#: 800-655-1362

Web Address: www.gkservices.com

Personnel:

Mr Jim Obbink - Gen Mgr

Ms Christine Hahn - Sales

Mgr

Primary SIC 5719 - Home Furnishings

Code: Stores, Misc

Other SIC 5023 - Home Furnishings

Codes: Wholesale

7218 - Industrial Launderers

ProductDesc: Sells, leases & maintains uniform & related textile products--floor mats, dust

mops, towels & linens

Product(s): HOME FURNISHINGS

STORES, NEC

Home | Logout | Edit User Info | Contact Us

Harris ID: 519876 Employment: 290

Company: GNB Technologies Inc Employment Change% -6%

Industrial Battery Div Sales Range: \$50MM-99.9MM

Address: 2475 W Station St Plant Size: 287,500

Kankakee, IL 60901-3080 Foreign Trade: Export

Year Established: 1952

Ownership: Public

County: Kankakee HeadquartersStatus: NH

Phone: 815-937-6925

Fax: 815-937-6932

Headquarters: GNB Technologies Inc

829 Parkview Blvd

Lombard IL 60148-3230

630-629-5200

Personnel:

Mr Ted C Theesfeld - Mtls Mgr

Mr Glen Uthe - Contrlr

Mr Kevin Smith - Oprs Mgr

Mr Brian Springfield - Q C Mgr

Primary SIC Code: 3691 - Storage Batteries

Other SIC Codes: 3692 - Primary Batteries: Dry & Wet

ProductDesc: Large industrial & lead-acid storage batteries

Product(s): BATTERIES: Dry

BATTERIES: Storage

Harris ID: 9131709 Employment: 20

Company: GNB Co Employment Change% 0%

Sales Range:

Address: 713 E 61st St Plant Size: 0

Los Angeles, CA 90001-1022

Year Established: 0

Ownership: Private

County: Los Angeles HeadquartersStatus: NH

Phone: 323-235-5809

Personnel: Mr Jose Reyes - President

Primary SIC Code: 7389 - Business Svcs, NEC

Other SIC Codes:

ProductDesc: Sewing contractor

Product(s): BUSINESS SERVICES, NEC

DRAFTING SERVICES

SEWING CONTRACTORS

Harris ID: 9037090 Employment: 138

Company: Goldenberg Group Inc Employment Change% 10%

Sales Range:

Address: PO Box 190 Plant Size: 250,000

Lynwood, CA 90262-0190

Location: 11852 Alameda St Year Established: 0

Lynwood, CA 90262-4019 Ownership: Private

County: Los Angeles HeadquartersStatus: NH

Phone: 310-537-9870

Fax: 310-537-4914

800#: 800-873-9663

Personnel: Mr Steve Byers - President

Mr Harry Hem - Dir Purch

Mr Vince Bargados - Mfg Mgr

Primary SIC 5031 - Lumber, Plywood &

Code: Millwork Wholesale

Other SIC 2426 - Hardwood Dimension &

Codes: Flooring Mills

3993 - Signs & Advertising

Displays

ProductDesc: Manufactures flat panel lamination, drawer sides, furniture components & point of purchase displays

Product(s): DISPLAYS: Point Of Purchase

FURNITURE PARTS &

FRAMES: Wood

Home | Logout | Edit User Info | Contact Us

Harris ID: 9104734 Employment: 350

Employment Company: Mission Foods Corp 0% Change%

> \$50MM-Div Gruma Corp Sales Range: 99.9MM

> > Year Established: 1987

Address: 5445 E Olympic Blvd Plant Size: 0

Los Angeles, CA 90022-5112

Ownership: Public

HeadquartersStatu NH County: Los Angeles s:

Phone: 323-887-6600

Fax: 323-724-3646

800#: 800-676-0403

Gruma Corp Headquarters:

1159 Cottonwood Ln # 200

Irving TX 75038-6109

972-232-5000

Personnel:

Mr Jim Needles - Dr Hmn Rs

Mr Jack Napoli - V P Oprs

Mr Ron Anderson - V P Sales

Primary SIC

2099 - Food Preparations, NEC Code:

Other SIC Codes: 2096 - Potato Chips & Similar Prdts

ProductDesc: Manufactures tortillas & tortilla chips

Product(s): FOOD PRDTS: Potato & Corn Chips &

Similar Prdts

FOOD PRDTS: Tortillas, Tacos

Home | Logout | Edit User Info | Contact Us

Harris ID: Employment: 500 9131887

Employment Company: Hayes Wheels International 0% Change%

> \$100MM-Sales Range: 499.9MM

Address: 14500 Firestone Blvd Plant Size: 0

La Mirada, CA 90638-5913

Year Established:

Ownership: Private

County: HeadquartersStatus: NH Los Angeles

Phone: 714-994-0150

Fax: 714-670-1227

Personnel:

Mr Armando Pueblos - Dr Hmn Rs

Mr Jesus Bonilla - Plant Mgr

Primary SIC Code: 3714 - Motor Vehicle Parts &

Other SIC Codes:

ProductDesc: Manufactures aluminum wheels & brake controls for cars

Product(s): **AUTOMOTIVE: Wheels**

BRAKES

Harris ID: 9129637 Employment: 80609

Company: Kaiser Foundation Hospital Employment Change% 0%

Sales Range: \$500MM and

over

Address: 9400 Rosecrans Ave Plant Size: 0

Bellflower, CA 90706-2200

Year Established: 1954

Ownership: Private

County: Los Angeles HeadquartersStatus_{NH}

Phone: 562-461-3000

Fax: 562-461-4587

Web Address: www.cakaiserpermanente.com

Personnel:

Mr John Gelso - Fin Mgr

Primary SIC 8062 - General Medical & Surgical

Code: Hospitals

Other SIC Codes:

Harris ID: 9040043 Employment: 487

Company: LA Community College District Employment Change% 0%

Sales Range:

Address: 770 Wilshire Blvd Plant Size: 0

Los Angeles, CA 90017-3856

Year Established: 1969

Ownership:

County: Los Angeles HeadquartersStatus: NH

Phone: 213-891-2000

Fax: 213-891-2393

Web Address: <u>www.laccd.edu</u>

Personnel:

Primary SIC Code: 8222 - Junior Colleges & Technical Institutes

Other SIC Codes:

ProductDesc: Community college district

Product(s): JUNIOR COLLEGES

Harris ID: 9131478 Employment: 150

Employment Company: LA Dye & Print Works Inc -25% Change%

> \$10MM-Sales Range: 24.9MM

Address: 8340 Washington Blvd Plant Size: 0

Pico Rivera, CA 90660-3722

Year 0 Established:

Ownership: Private

HeadquartersSta NH County: Los Angeles tus:

Phone: 562-948-3375

Fax: 562-948-3472

Personnel:

Mr Peter Walcker - Plant Mgr

Primary SIC 2396 - Automotive Trimmings, Apparel Findings,

Code: Related Prdts

Other SIC Codes:

Textile printing ProductDesc:

PRINTING: Screen, Commercial Product(s):

Visy Corp. (Proposed Site)
Charleston Tex Inc.
Mayflower Industries
Rose Hills Cemetery
Clougherty Packing Co.
L A Dye & Print Works Inc.
City of Lakewood
Paramount Petroleum Corp
CITY OF MONTEBELLO (GOLF COURSE)
Champion Packing Co.
GNB BATTERIES INC
Montebello Municipal Golf Course
Los Amigos Golf Course
"US NAMSUNG TEXTILE, INC"

Harris ID: 9042698 Employment: 160

Company: Metal Surfaces Inc Employment Change% 0%

Sales Range:

Address: PO Box 5001 Plant Size: 0

Bell Gardens, CA 90202

Location: 6060 Shull St Year Established: 1955

Bell Gardens, CA 90201-6297 Ownership: Private

County: Los Angeles HeadquartersStat us: HeadquartersStat

Phone: 562-927-1331

Fax: 562-927-5114

Web Address: www.metalsurfaces.com

Personnel: Mr Donald P Brown - President

Mr Herb Smith - Purch Agt

Mr Craig Snyder - CFO

Mr Bob Clark - Gen Mgr

Mr Jerry Margolin - V P Sales

Primary SIC 3471 - Electroplating, Plating, Polishing,

Code: Anodizing & Coloring

Other SIC Codes:

ProductDesc: Electroplating-- barrel, rack, continuous passivation & electropolishing

Product(s): PLATING SVC: Electro

Home | Logout | Edit User Info | Contact Us

Harris ID: 9116706 Employment: 200

Company: Packaging Advantage Corp Employment Change% 0%

Sales Range: \$25MM-49.9MM

Address: 4633 S Downey Rd Plant Size: 0

Los Angeles, CA 90058-2590

Year Established: 0

Ownership: Private

County: Los Angeles HeadquartersStatus: NH

Phone: 323-589-8181

Fax: 323-771-1469

Personnel: Mr Edward Zolla - President

Ms Rose Bourassa - Dir Purch

Ms Emerita Celis - V P Fin

Ms Gloria Fernandez - Dr Hmn Rs

Mr Donald Gordon - V P Mfg

Mr Vincent Pisani - V P Sales

Primary SIC 2844 - Perfumes, Cosmetics & Toilet

Code: Preparations

Other SIC

Codes: 2834 - Pharmaceuticals

2841 - Soap & Detergents

ProductDesc: Contract manufacturing; toiletries, pharmaceuticals & household cleaning

products

Product(s): PHARMACEUTICALS

SOAPS & DETERGENTS

Home | Logout | Edit User Info | Contact Us

Harris ID: 9133033 Employment: 150

Company: Paramount Petroleum Corp Employment Change% 0%

Sales Range: \$100MM-499.9MM

Address: 14700 Downey Ave Plant Size: 0

Paramount, CA 90723-4526

Year Established: 0

Ownership: Private

County: Los Angeles HeadquartersStatus: NH

Phone: 562-531-2060

Fax: 562-633-8211

Personnel: Mr Scott Lovejoy - CEO

Ms Colleen Harris - Gen Mgr

Primary SIC Code: 2911 - Petroleum Refining

Other SIC Codes:

ProductDesc: Petroleum refining

Product(s): REFINING: Petroleum

Harris ID: 9139267 Employment: 0

Company: Red Chamber Co

Red Chamber Co

Change%

Employment
Change%

Sales Range:

Address: 1912 E Vernon Ave Plant Size: 0

Vernon, CA 90058-1611

Year Established: 0

Ownership: Private

County: Los Angeles HeadquartersStatus: NH

Phone: 323-234-9000

Fax: 323-231-8888

Personnel: Mr Shan Kou - President

Primary SIC Code: 5142 - Packaged Frozen Foods Wholesale

Other SIC Codes:

ProductDesc: Wholesales frozen seafoods

Product(s): PACKAGED FROZEN FOODS

WHOLESALE

Harris ID: 6234835 Employment: 1900

Company: Rockwell International Employment Change% 0%

World Headquarters Sales Range:

Address: PO Box 4250 Plant Size: 0

Costa Mesa, CA 92626 Foreign Trade: Import/Export

Location: 600 Anton Blvd # 700 Year Established: 1928

Costa Mesa, CA 90740- Ownership: Public

5603

County: Orange HeadquartersStatus: PA

Phone: 714-424-4200

Fax: 714-424-4251

Personnel: Mr Don H Davis Jr -

CEO

Mr W M Barnes - V P

Fin

Mr Joel R Stone - V P

Hum R

Primary SIC 3714 - Motor Vehicle

Code: Parts & Access

Other SIC 3555 - Printing Trades Codes: Machinery & Egpt

- ---

3728 - Aircraft Parts &

Eqpt, NEC

3679 - Electronic Components, NEC

ProductDesc: Automotive parts, electronic components, aircraft parts & printing presses, automation equipment, avionics, modems, guidance & space surveillance systems

AUTOMOTIVE

Product(s): PARTS, ACCESS &

SPLYS

ELECTRONIC

COMPONENTS, NEC

AUTOMOTIVE & TRUCK PARTS:

Electronic

AIRCRAFT PARTS & AUXILIARY EQPT, ELECTRONIC

PRESSES: Printing

Home | Logout | Edit User Info | Contact Us

Harris ID: 9043290 Employment: 300

Company: Service Packing Co

Employment
Change%

0%

Sales Range: \$10MM-24.9MM

Address: PO Box 58506 Plant Size: 0

Los Angeles, CA 90058-0506

Location: 3425 E Vernon Ave Year Established: 1957

Vernon, CA 90058-1878 Ownership: Private

County: Los Angeles HeadquartersStatus: NH

Phone: 323-588-5286

Fax: 323-588-9284

Personnel: Mr Sam J Cohen - President

Mr Gary Hauben - Contrlr

Primary SIC Code: 2013 - Sausages & Meat Prdts

Other SIC Codes:

ProductDesc: Processes ground beef

Product(s): MEAT PROCESSED FROM PURCHASED CARCASSES

Harris ID: 9047101 Employment: 125

Company: Shaw Industries Employment Change% 0%

Sales Range: \$25MM-49.9MM

Address: 11411 Valley View St Plant Size: 0

Cypress, CA 90630-5368

Year Established: 1989

Ownership: Private

County: Orange HeadquartersStatus: NH

Phone: 800-233-1614

Fax: 562-799-7513

800#: 800-233-1614

Personnel:

Mr Don Laymer - Gen Mgr

Primary SIC Code: 2273 - Carpets & Rugs

Other SIC Codes: 5023 - Home Furnishings Wholesale

ProductDesc: Manufactures & distributes carpets & rugs

Product(s): CARPETS, RUGS & FLOOR

COVERING

Harris ID: 9098949 Employment: 150

Company: Square-H Brands Inc Employment Change% 0%

Sales Range: \$25MM-49.9MM

Address: PO Box 58623 Plant Size: 0

Los Angeles, CA 90058-0623

Location: 2731 S Soto St Year Established: 1937

Los Angeles, CA 90023-4226 Ownership: Private

County: Los Angeles HeadquartersStatus: NH

Phone: 323-267-4600

Fax: 323-261-7350

800#: 800-424-4633

Personnel: Mr Henry Hascell - President

Mr Louie Velsco - Plt Spvr

Primary SIC Code: 2013 - Sausages & Meat Prdts

Other SIC Codes:

ProductDesc: Processes pork, sausage, ham & bacon

Product(s): MEAT PROCESSED FROM

PURCHASED CARCASSES

MEAT PRDTS: Sausage

Harris ID: 9046825 Employment: 1500

Company: St Francis Medical Ctr/Lynwood Employment Change% 0%

Sales Range: \$100MM-499.9MM

Address: 3630 E Imperial Hwy Plant Size: 0

Lynwood, CA 90262-2636

Year Established: 1945

Ownership:

County: Los Angeles HeadquartersStatus NH

Phone: 310-603-6350

Fax: 310-603-6290

Personnel: Ms Carol Lee Thorpe - COO

Ms Silvia Gardner - Dr Hmn Rs

Primary SIC 8062 - General Medical & Surgical

Code: Hospitals

Other SIC Codes:

ProductDesc: Medical service hospital

Product(s): HOSPITALS: Medical & Surgical

Harris ID: 9033272 Employment: 22

Company: US Filter Corp Employment Change% 0%

Sales Range: \$5MM-9.9MM

Address: 5375 S Boyle Ave Plant Size: 0

Vernon, CA 90058-3923

Year Established: 1956

Ownership: Private

County: Los Angeles HeadquartersStatus: NH

Phone: 323-277-1500

Fax: 323-277-4184

800#: 800-266-7747

Web Address: www.usfilter.com

Headquarters: US Filter Corp

40004 Cook St

Palm Desert CA 92211-3299

760-340-0098

Personnel:

Ms Pam Betterbide - Purch Agt

Ms Debra D Ringo - Dr Hmn

Rs

Mr Charles Wells - VP Gen Mg

Dr James Graham - Tech Mgr

Primary SIC 2819 - Indl Inorganic Code: Chemicals, NEC

Other SIC

Codes:

3564 - Blowers & Fans

ProductDesc:

Manufactures activated carbon & equipment for water, air & odor pollution

control

Product(s):

AIR CLEANING &

PURIFYING EQPT & SYSTS

CARBON: Activated

POLLUTION CONTROL

EQPT

Home | Logout | Edit User Info | Contact Us

Harris ID: 9036642 Employment: 335

Company: Whittier College Employment Change% 0%

Sales Range: \$10MM-24.9MM

Address: PO Box 634 Plant Size: 0

Whittier, CA 90608-0634

Location: 13406 Philadelphia St Year Established: 1887

Whittier, CA 90601-4413 Ownership: Private

County: Los Angeles HeadquartersStat us: NH

Phone: 562-907-4200

Fax: 562-907-4987

Personnel: Mr James L Ash Jr - President

Ms Joann Hankin - V P Fin

Primary SIC 8221 - Colleges, Universities & Professional

Code: Schools

Other SIC Codes:

ProductDesc: Education

Product(s): COLLEGES, UNIVERSITIES & PROFESSIONAL SCHOOLS

Technical Memorandum No. 2 Exhibit "A"

Technical Memorandum No. 2 Exhibit "B"

Technical Memorandum No. 2 Exhibit "C"

SECTION II

CENTRAL BASIN MUNICIPAL WATER DISTRICT RECYCLED WATER MASTER PLAN

TECHNICAL MEMORANDUM NO. 2 – DATABASE DEVELOPMENT

The District's existing database which contains existing and potential recycled water customers was downloaded into an Access 98 database. The outline for the new database was reviewed by District staff and the format was completed based on the District's comments. The major information fields are Summary Information, Contact Information, Economic Evaluation, Site Information, and Site Evaluation Status.

At the introduction sheet of the Access database, four major reports can be generated and new customers can be inputted directly into the database. The four major reports include a report by customer identification number, by Board Member, by purveyor, and by local City.

Attached in Exhibit A are three reports generated by the customer identification number and include Tuftex Industries, MSH-Cogeneration Facilities, and Robertson's Ready Mix. Attached in Exhibit B and C is the complete printout of the CBMWD database produced in a report by City and Purveyor respectively. The report generated by City and Purveyor included the following fields. Customer identification number, customer name, potential or existing customer identification, projected connection date, total average demand (AFY), total peak demand (gpm), and future demand (AFY).

Report By City (CENTRAL BASIN)

- 10 0	IT BY CITY (CENTRAL	2, (0)
No	City	No of Customers
1	Artesia	5
2	Bell	4
3	Bell Gardens	29
4	Bellflower	97
5	Cerritos	76
6	Commerce	56
7	Compton	15
8	County of L.A.	14
9	Cudahy	6
10	Downey	137
11	East Los Angeles	30
12	Huntington Park	6
13	La Habra Heights	6
14	La Mirada	114
15	Lakewood	10
16	Long Beach	3
17	Lynwood	41
18	Montebello	54
19	Norwalk	78
20	Paramount	89
21	Pico Rivera	171
22	Santa Fe Springs	123
23	Signal Hill	4
24	South Gate	6
25	Vernon	125
26	Whittier	244
27	Unknown	14
	Total	1557

Report By Purveyor (CENTRAL BASIN)

1.000	ort By Purveyor (CENTRAL BASIN)	
		No of
No	City	Customers
1	Bells Gardens, City of	6
2	Bellflower-Somerset Mutual Water Co.	86
3	California American Water Co.	1
4	California Water Service Co East LA	60
5	Cerritos, City of	65
6	Commerce, City of	15
7	Compton, City of	4
8	County Water Co.	1
9	Downey, City of	127
10	Huntington Park, City of	4
11	La Habra Heights County Water District	7
12	Lakewood, City of	5
13	Long Beach, City of	4
14	Los Angeles County Rancho Los Amigos	3
15	Los Nietos Mutual Water Co.	1
16	Lynwood, City of	38
17	Maywood Mutual Water Company No. 2	1
18	Maywood Mutual Water Company No. 3	2
19	Montbello Land and Water Co.	18
20	Montebello, City of	2
21	Norwalk, City of	19
22	Orchard Dale Water District	9
23	Paramount, City of	87
24	Park Water Co.	69
25	Peerless Water Co.	1
26	Pico Rivera, City of	54
27	Pico Water District	113
28	San Gabriel Valley Wtr. Co Montebello	4
29	San Gabriel Valley Wtr. Co Whittier	23
30	Santa Fe Springs, City of	114
31	Signal Hill, City of	5
32	South Gate, City of	7
	South Montebello Irrigation District	8
34	Southern California Water Co. (SCWBELL)	22
35	Suburban Water Systems	207
36	Tract 180 Mutual Water Co.	3
37	Tract 349 Mutual Water Co.	1
38	Vernon, City of	125
39	Whittier, City of	123
40	Outside Service Area	9
41	Unknown	15
	Total	1468

SECTION III

CENTRAL BASIN MUNICIPAL WATER DISTRICT RECYCLED WATER MASTER PLAN

TECHNICAL MEMORANDUM NO. 3 – POTENTIAL INTERCONNECTIONS

As part of the master plan study, the conceptual pipeline routing and interconnections with other recycled water systems was investigated. As part of this analysis, the possibility of service from the Central Basin Recycled Water System into other service areas such as the San Gabriel Valley Recycled Water System and the Long Beach Recycled Water System were investigated. This technical memorandum addresses the issues and concerns, as well as the potential for interconnections with these other recycled water systems. For each potential interconnection or service outside CBMWD there are specific recommendations for consideration. Figure 3-1 illustrates the conceptual layout of pipelines necessary to service these areas.

SERVICE INTO THE SAN GABRIEL VALLEY

Located immediately north of the Rio Hondo Pumping Station is the Whittier Narrows area of the Upper San Gabriel Valley Municipal Water District. In July 1996, a draft report was prepared by the District's consultants to investigate reclaimed water sites receiving water from the Los Angeles County Sanitation District's San Jose Creek Water Reclamation Plant. In this study, three primary customers were identified with an estimated demand of 249 acre-feet per year (AFY). The three potential customers are the Rio Hondo College, Normans Nursery and Bicentennial Park. They have expressed their interest in writing to the Upper District. On a preliminary basis, water quality and pressure out of the Rio Hondo Pump Station would be suitable for service. With projected capital costs of approximately \$1 million, it is possible to work out institutional agreements with Upper District that could be cost effective to both entities. The pipeline routing to these customers would allow for a portion of the Rose Hills Cemetery to be included. This is an additional use of up to 1500 AFY.

Recommendation: Due to the proximity to the Rio Hondo Pump Station and the relative ease of constructing pipelines to the north into the Upper District's service area, a concept layout needs to be finalized and discussions with Upper District initiated.

SEVICE INTO THE CITY OF LONG BEACH

During the initial planning and construction phases of the Central Basin Recycled System, a pipeline was planned and constructed in Downey Avenue in the City of Paramount for a future interconnection with the Long Beach Recycled Water System. Recent discussions with the City of Long Beach Water Department has indicated that two major customers south of the 91

SECTION III Technical Memorandum No. 3

Freeway, adjacent to Cherry Avenue, could be served by extending the system southerly. These customers include a refinery and ready-mix concrete plant. Other customers in the vicinity could be added as well. The most difficult obstacle is the crossing of the 91 Freeway, which could conceptually constructed in the underpass at Paramount Boulevard. The preliminary estimate of use at these facilities is 230 AFY and a preliminary concept layout indicates a construction cost of approximately \$1 million. Water to these potential customers would come from the Los Angeles County Sanitation District's Los Coyotes Plant, which should be suitable in both pressure and water quality.

Recommendation: It is recommended that the concept plan be further developed relating to routing, customer use and cost. Discussions should begin with staff from the Long Beach Water Department.

INTERCONNECTION WITH THE WEST BASIN RECLAMATION SYSTEM

In the initial planning with the Central Basin and West Basin Reclamation Systems, an interconnection was conceptually conceived based on supply, pressure and reliability mutual benefits. As the systems have developed, there appears to be a beneficial potential for an interconnection from the Central Basin System to the northeast section of the Carson service area in West Basin. By oversizing the planned Pico Loop in Central Basin along with some other system improvements and constructing a pipeline in the Alameda Corridor to Carson, there would be a source of economical, reliable and high quality water from the San Jose Creek Water Reclamation Plant for use along the Alameda Corridor and a number of industrial customers in Carson.

The master planning effort for the Carson area, by West Basin's consultants, indicates approximately 5,000 AFY demand, principally dye houses, in the northeast corner of the Carson study area. This is the area that is south of the 91 Freeway, close to the alignment along the Alameda Corridor. A concept for a pipeline from the South Gate/Lynwood area of Central Basin to Carson has been developed. A new pipeline between 16 and 20 inches in diameter would need to be constructed about 4 miles in length. The cost of this interconnection, exclusive of the Pico Loop and improvements within the Central Basin Project are between \$4 and \$4.5 million. This would provide a significant amount of capacity into West Basin at a relatively low cost per acre-foot and be beneficial due to the lack of pumping necessary to transport the water, the high quality of the water from the San Jose Creek Reclamation Plant, and cost avoidance of new West Basin treatment capacity.

Recommendation: As the potential benefits and advantages of this interconnection will rely largely on the final development of the master planning aspects of both Central Basin and West Basin. Issues such as avoided cost and incremental cost need to be evaluated in order to demonstrate benefits to both Districts. However, on an initial basis, the existing capacity of the

SECTION III Technical Memorandum No. 3

Rio Hondo Pump Station and necessary needs within the Central Basin system seem to warrant a further investigation of exporting a significant amount of recycled water to customers in the Carson area.

CONCLUSIONS

As shown in Figure 1, the existing infrastructure of the Central Basin Recycled Water System is such that along with existing customers adjacent to existing pipelines in the District, service to Upper District and Long Beach could be readily accomplished with pipeline extensions. The addition of between 600 and 2000 AFY at a cost of approximately \$2 million should be investigated. The larger interconnection investigated to the West Basin Municipal Water District Reclamation System, while seemingly beneficial, leaves many details and questions unanswered at this time. Most significantly are the cost and details of constructing the Pico Loop within the Central Basin System and the ability to put a pipeline in the Alameda Corridor. The economic and water supply issues of this interconnection appear to be positive and should be investigated thoroughly as they impact details of both master plans (Central Basin and West Basin Municipal Water Districts).

SECTION IV

CENTRAL BASIN MUNICIPAL WATER DISTRICT RECYCLED WATER MASTER PLAN

TECHNICAL MEMORANDUM NO. 4 – CONCEPTUAL PIPELINE ROUTING

Prior to initiating this master plan, the District and their consultants performed planning studies along the Century Freeway (I-105), the Rio Hondo Area and sub-studies for the cities of Vernon, Commerce, Pico Rivera, Montebello and others. In addition, water purveyors assisted in reclamation planning of Whittier, Santa Fe Springs, South Gate, Norwalk, and Lynwood. Initially, the compilation of data by the District staff and others was completed and concept layouts with a customer base was developed. This effort was substantially completed by the District and compiled and reviewed by the District's consultants for this master plan. The database effort designed in other technical memoranda produced approximately 1,500 additional potential customers that have been added to the "base map".

Finally, with portions of the systems constructed and a preliminary design completed through Pico Rivera to the existing system in Bell Gardens and Downey, a considerable portion of the Central Basin piping system for the recycled project is in place. As such, this technical memorandum evaluates the potential alignments previously prepared based on the new potential customer data and possibility for interconnections with other districts.

PIPELINE ROUTING APPROACH/CRITERIA

A number of factors were considered in the routing of proposed pipelines. In general, the alignment seeks to maximize the connections to a number of potential customers and terminate at site of a major customer, generally 50 AFY (acre-feet per year). Other factors include ease of construction due to the condition of the right-of-way roads, depth of pavement, vehicle traffic pattern, and other factors. Concept routing of pipelines is used in planning for prioritization of construction and identifying a phasing plan. Where there are existing pipelines, the routing is an extension of an existing line or in some cases connection for a looped affect for reliability of source and other hydraulic considerations. While the Central Basin Master Plan for Water Recycling will have multiple phases, an emphasis has been placed on the first two phases and their respective sub-phases as these are the most significant for both increasing the customers and economic benefits. For concept routing for phases that are judged to be in the future, in a year or years, the concept level is sufficient for planning purposes. It is assumed that final design of the phases and sub-phases will involve some modifications of the alignments and in some cases pipe sizing.

The initial concept level routing for the District existed before the initiation of this master planning effort. Accordingly, changes, addition, and modifications to this concept with some

SECTION IV Technical Memorandum No. 4

constraints, including existing pipelines and pipelines under design. These changes, additions, and modifications are also influenced by the magnitude of customers in various areas and the further possibility of service to agencies outside of the District. The concept level piping system will be used in determining the phases and sub-phases for implementation.

DISCUSSION OF PIPELINE ROUTING SYSTEM

With two sources of supply (Cerritos and Rio Hondo Pumping Stations) and an existing piping system, many of the variables are fixed. In addition, a portion of the pipeline through Pico Rivera, referred to as the Pico Loop, is under final design. Accordingly, this pipeline routing effort examined improvements to these systems and possible changes to those previously studied. Initially, there was a need to examine service to the Montebello Municipal Golf Course which was originally planned as part of the Montebello and Commerce Loops. A ministudy was completed in September 1999 with changes recommended in the initial pipeline routing for the Pico Loop and over to the golf course using West Lincoln Avenue. There was also the possibility of a reservoir lease from California Water Services Company. This alignment would allow for a branch to drop down from West Lincoln Avenue across Beverly Boulevard to service 5 or 6 smaller customers and a branch to go northeast of the golf course to a landfill. Future connections could be made to complete a loop over to Vernon and down through Commerce. The loops and modification to Montebello are shown in Figure 7-3. The final design effort will revisit the sizing and exact routing of some of these loops.

In our review of the Pico Loop, four different alternatives were developed relating to potenital customers. Alternative 1 is the design in progress with a minor modification for the Montebello line as shown in Figure 7-3. New 18-inch pipe would connect Pico Rivera to the existing pipe in Bell Gardens with an 18-inch connection in South Gate. Alternatives 2, 3 or 4 expand this system (increase pipe size and flow capacity) to accommodate significant additional customers in Central Basin and West Basin Municipal Water Districts. Table 4-1 summarizes these details.

Timing is essential as this is a customer driven analysis and the magnitude and service requirements of customers very much drive the routing and timing of connections. Also shown in this figure are additional facilities necessary to affect performance of the system. With the loss of the reservoir and pump station in Santa Fe Springs, a new 4 MG reservoir is proposed at the Rio Hondo Pump Station. This is the first phase of storage at the facility, based on a previous plan. As previously mentioned, an additional 1 to 2 MG storage at the California Water Service Company site could be beneficial as the system progresses into Vernon and Commerce. A pressure regulating station is proposed on the southern end of the Pico Loop. A reservoir in the vicinity of the Los Amigos Golf Course is recommended to provide regulating storage downstream of the pressure reducing station and the Pico Loop and possible large customers in South Gate as customers develop. A pressure reducing station on the 24-

SECTION IV Technical Memorandum No. 4

inch line south of Martin Luther King Jr. Boulevard, on the main loop, would be necessary in the future to regulate flows between the Cerritos and Rio Hondo Pumping Stations. Similarly on the east end of the facility in Whittier, a future loop will require a pressure reducing valve (PRV) to regulate between the hydraulic pressure zones. These facilities are conceptually shown on Figure 7-3.

CBMWD - RECYCLED WATER MASTER PLAN PICO LOOP ALTERNATIVES TABLE 4-1

Alternative	Description	AFY	Pipe (ft)	Pipe Size (in)	Cost (\$/L.F.)	Estimated Costs (\$1000's)
			33,400	18	165	\$6,295
1	Pico Loop -Minimum	1,160	4,750	18	165	(\$5,427/AFY)
	Pico Loop - Plus two Large Services in		33,400	30	200	\$7,464
2	Commerce and South Gate	9,220	4,750	18	165	(\$810/AFY)
			33,400	30	200	\$13,914
	Pico Loop - Plus two Large Services		4,750	18	165	(\$810/AFY-CB)
	(Commerce and South Gate), Plus 4000		18,000	16	125	(\$1613/AFY-WB)
3	AFY to WBMWD	13,220	24,000	20	175	1
			33,400	36	240	\$15,490
	Pico Loop - Plus two Large Services		4,750	18	165	(\$810/AFY-CB)
	(Commerce and South Gate), Plus 8000		18,000	16	125	(\$1003/AFY-WB)
4	AFY to WBMWD	17,220	24,000	24	185]

Technical Memorandum No. 5 Exhibit "A"

Technical Memorandum No. 5 Exhibit "B"

SECTION V

CENTRAL BASIN MUNICIPAL WATER DISTRICT RECYCLED WATER MASTER PLAN

TECHNICAL MEMORANDUM NO. 5 – HYDRAULIC MODELING

The engineering evaluation was conducted by modeling each of the Phases I through IV with H2ONet. This modeling software runs as a module to AutoCAD 14. In general, the links (pipes) and nodes are drawn in AutoCAD. H2ONet creates and manages databases to store the input information such as pipe diameters, pipe lengths, loss coefficients, node demands, and other operating parameters. The model was provided by the District and was updated using the engineering criteria described in Technical Memorandum No. 6. H2ONet uses this input information to generate hydraulic results

The potential customer demand by phases was modified to include the H2O Net model identification number for each customer. See Exhibit "A" for the summary list. For each Phase, the model was run under two demand conditions: night demands and day demands. Night delivery demands and day delivery demands for each Phase are itemized in Exhibit "B".

NIGHT DEMANDS

It was assumed that all customers irrigated at night. For most customers, night demands are therefore equivalent to the peak delivery demands, as defined in Technical Memorandum No. 6. Peak delivery demands were based on a 9-hour irrigation cycle during the driest, warmest month. Most golf courses have on-site storage from which irrigation water is pumped. For these customers, the recycled water system need only provide the peak day flow rates over a 24-hour period. Therefore, for golf courses only, the night demand is equivalent to the peak day demands, as defined in Technical Memorandum No. 6.

DAY DEMANDS

Day demands consist of flows required to fill reservoirs, golf course ponds, Caltrans and supply industrial sites on the peak day demand. Peak delivery demands were based on a 15-hour supply cycle. For these customers, the recycled water system need only provide the peak day flows rates over a 24-hour period.

PIPELINE DIAMETERS

For each Phase, pipeline diameters were confirmed and adjusted as necessary based upon the demand. Pipe diameters were also modified such that the velocities will not exceed 5-7 feet per

SECTION V Technical Memorandum No. 5

second. For long stretches of transmission pipeline, the velocities were kept near the lower end of the velocity range. In some short segments the velocity may exceed 7 feet per second.

PUMP STATIONS

For this Master Plan, the Rio Hondo Pump Station and Cerritos Pump Station were modeled from existing pumping condition and standard pump curves. The horsepower settings for pump stations were adjusted during analysis to meet the pressure criteria of 60 pounds per square inch (psi). Rio Hondo Pump Station was modified in order to meet delivery demands for the downstream customers.

STORAGE RESERVOIRS

Storage tanks were modeled as infinitely large reservoirs for the purpose of draw and fill. Therefore, tank capacities were not important for the hydraulic model, though it was determined for cost analysis. The primary reservoir (Rio Hondo Reservoir) for the recycled water system is to be located next to the Rio Hondo Pump Station and replace the Santa Fe Springs Reservoir. This Rio Hondo Reservoir would be required in Phase I.

The second reservoir required is the Montebello Reservoir located east of Montebello Country Club. For the purpose of modeling, it was assumed that the reservoir would be at an elevation of 150 feet for filling and 145 feet for draining. It was assumed that Montebello Country Club would have some on-site storage. Based on this assumption, the reservoir elevations would only need to be sufficient to provide recycled water to the golf course at the day delivery demand, and pressures required for operations of sprinklers at the golf course would be provided by on-site pumps.

For the purpose of estimating cost of the facilities, the Montebello Reservoir was assumed to be leased from California Water Service Company and the Rio Hondo Reservoir was considered to be 2/3 of the total peak day demand. This is based on the assumption that the reservoir must supply all of the night delivery demand during an eight-hour period. Though a nine-hour period was used for modeling purposes and subsequent sizing of pipelines and pump stations, using an eight-hour period for sizing of reservoirs adds a safety factor for inaccuracies in the draw and fill cycles.

ANALYSIS SEQUENCE

In general, for each Phase, the model was first run at night demand conditions. All pipelines and pump stations were sized to meet the engineering criteria at these conditions. Then the

SECTION V

Technical Memorandum No. 5

model was run at day conditions to make sure that transmission pipelines were sufficiently sized for filling of storage reservoirs.

FACILITY REQUIREMENTS

The facility requirements were derived from the system model hydraulic results. The facilities for each scenario are briefly described below. The sizes and quantities of these facilities are detailed in Figure 5-1 and Exhibit "A". The hydraulic model results are included in Exhibit A.

Phase I

Phase I assumes use of the Santa Fe Springs Reservoir and Pump Station all be discontinued, includes a new 4-MG Rio Hondo Reservoir next to the Rio Hondo Pump Station and approximately 55,000 lineal feet of pipe. No other facilities would be required. Phase I is illustrated in Figure 7-1.

Phase II

Phase II assumes the Phase I improvements are completed and involve the installation of a new pump at the Rio Hondo Pump Station and a pressure regulator north of Los Amigos Golf Course. In addition, Phase II included approximately 61,500 lineal feet of pipe. No other facilities would be required. Phase II is illustrated in Figure 7-2.

Phase III

Phase III requires a Montebello Reservoir and a pressure regulator south of Hollydale School. In addition, Phase III included approximately 105,000 lineal feet of pipe. No other facilities would be required. Phase III is illustrated in Figure 7-3.

Phase IV

Phase IV requires all facilities improvements of Phase III as well as a pressure regulator in Phase IVA – Whittier Unit. Phase IV involves the installation of approximately 188,000 lineal feet of pipe. Phase IV is illustrated in Figure 7-4.

	Recycled Water Consumption ⁽¹⁾					
		l Average	Max. Day (2)		1	
Customer	(AFY)	(gpm)	(gpm)	(gpm)	Phase	H20NET_ID
Rose Hills Cemetery	600	372	1,004	2,143	1-A	3300
Franklin School	17	11	28	61	1-B	3109
Guirado Park	7	4	12	25	1-B	3109
West Whittier Elementary School	9	6	15	32	1-C	3107
Nelson School	5	3	8	18	1-D	6060
Pioneer High School	10	6	17	36	1-D	6060
Triangle Dist. Co.	9	6	15	32	1-E	3040
All Pure Chemical Co.	19	12	32	68	1-E	3050
Crockett Container Corporation	40	25	67	143	1-E	3050
Thacker Container Co.	11	7	18	39	1-E	3050
Air Products & Chemical	254	157	425	907	1-E	3055
Associated Plating Co.	7	4	12	25	1-E	3055
Liquid Air	30	19	50	107	1-E	3055
Rich Products Inc.	8	5	13	29	1-E	3055
U.S. Gypsum	135	84	226	482	1-E	6064
City of Norwalk	8	5	13	29	1-F	1202
Lakeside Park	11	7	18	39	1-F	1202
SEAACA	14	9	23	50	1-G	1090
ASST READY MIXED CONCR	6	4	10	21	1-G	1096
CITY - NORWALK	12	7	20	43	1-G	1098
Westside Park	14	9	23	50	1-G	1098
KIRKHILL MFG	6	4	10	21	1-H	1096
STOROPACK CO	13	8	22	46	1-H	1096
STOROPACK CO	10	6	17	36	1-H	1096
UNITED DRILL BUSHING	15	9	25	54	1-H	1100
Norwalk Car Wash	20	12	33	71	1-I	1660
Norwalk Toyota	7	4	12	25	1-I	1660
Anna Glazier Park	15	9	25	54	1-J	1714
Anna Glazier School	15	9	25	54	1-J	1714
NORWALK SCH ELM	18	11	30	64	1-J	1720
NORWALK SCH DST	23	14	39	82	1-K	1345
NORWALK SCH DST	40	25	67	143	1-K	1346
Excelsior High School	40	25	67	143	1-K	1755
So. Reception Ctr & Clinic	73	45	122	261	1-L	1334
Southern Reception Center	30	19	50	107	1-L	1334
Thomas Moffit School	11	7	18	39	1-L	1334
Norwalk Park	25	16	42	89	1-L	1341
Walnut Elementary School	12	7	20	43	1-L	1342
Nettie Waite Elementary School	25	16	42	89	1-L	1343
Earl Edmonston School	10	6	17	36	1-L	1345
Holifield Park	17	11	28	61	1-L	1346
John Dolland School	19	12	32	68	1-L	1346
NORWALK SCH DST	12	7	20	43	1-L	1740
NORWALK SCH DST	11	7	18	39	1-L	1755
DOWNEY UNIFIED SCHOOL	15	9	25	54	1-M(2-A)	2472
DOWNEY UNIFIED SCHOOL	39	24	65	139	1-M(2-A)	2472
Griffith Elementary School	16	10	27	57	1-M(2-A)	2472

Customer (A Price Elementary School Furman Park Rio Hondo Elementary School PALM GROWERS INC.		I Average (gpm)	Max. Day (2) (gpm)	Peak Hour (2)		
Customer (A Price Elementary School Furman Park Rio Hondo Elementary School PALM GROWERS INC.	AFY) 16 30	(gpm)	(gpm)	(
Furman Park Rio Hondo Elementary School PALM GROWERS INC.	30	10		(gpm)	Phase	H20NET_ID
Furman Park Rio Hondo Elementary School PALM GROWERS INC.			27	57	1-M(2-A)	2472
PALM GROWERS INC.	20	19	50	107	1-M(2-A)	2474
PALM GROWERS INC.	20 1	12	33	71	1-M(2-A)	2476
	19	12	32	68	1-P	1080
CERTIFIED PLANT	6	4	10	21	1-P	1090
VISCARA NURSERY	6	4	10	21	1-P	1090
STOROPACK CO	22	14	37	79	1-P	1096
Columbus High School	33	20	55	118	1-P	1100
DI LORETO ENTERPRISES	7	4	12	25	1-P	1100
DOWNEY UNFD WOODRUFF	25	16	42	89	1-P	1100
MANUFACTURES WRE	8	5	13	29	1-P	1100
MERRIFIELD, RL	13	8	22	46	1-P	1100
UNITED DRILL BUSHING	23	14	39	82	1-P	1100
DAILY SAW SERVICE	6	4	10	21	1-P	1110
DOWNEY UNIFIED SCHOOL	12	7	20	43	1-P	1110
AMUSEMENT INDUSTRY INC	6	4	10	21	1-P	1130
DOWNEY UNIF SCHL DIST	24	15	40	86	1-P	1140
DOWNEY UNIFIED SCHOOL	21	13	35	75	1-P	1140
Paradise Memorial Park	20	12	33	71	1-P	1220
Insignia Commercial GRP	9	6	15	32	1-P	1231
So. California Prop. Inc.	15	9	25	54	1-P	1235
Whittier Union High School District	20	12	33	71	1-P	1235
Hathaway 1, LLC	7	4	12	25	1-P	1240
Little Lake Cemetery	23	14	39	82	1-P	1260
Transit Mixed Concrete Co.	18	11	30	64	1-P	1270
Grainger / PM 19973	5	3	8	18	1-P	1280
Investment Dev. Serv. Business Park	15	9	25	54	1-P	1280
TCW Realty Advisors	9	6	15	32	1-P	1280
Villa Santa Fe Apartments	8	5	13	29	1-P	1280
Powerline	8	5	13	29	1-P	1285
California Industrial Products	74	46	124	264	1-P	1300
Conway Western Express	16	10	27	57	1-P	1300
Inland Container Corp.	18	11	30	64	1-P	1300
S.S. Dyeing	23	14	39	82	1-P	1300
BJ Svcs. Co.	7	4	12	25	1-P	1310
Standard Precsion, Inc.	11	7	18	39	1-P	1320
CALIF GOLF CNTR	32	20	54	114	1-P	1330
Norwalk Golf Course	27	17	45	96	1-P	1330
NORWALK SCH-HAR	20	12	33	71	1-P	1333
Southern Reception Center	46	29	77	164	1-P	1334
City of Norwalk	18	11	30	64	1-P	1336
LA County Public Library	9	6	15	32	1-P	1336
Norwalk Civic Center	17	11	28	61	1-P	1336
	200	124	335	714	1-P	1338
Allstar Inns	11	7	18	39	1-P	1370
Orange County Nursery	10	6	17	36	1-P	1370
Wintime Ltd.	10	6	17	36	1-P	1370

	Recycled Water Consumption ⁽¹⁾					
		l Average		Peak Hour (2)		
Customer	(AFY)	(gpm)	(gpm)	(gpm)	Phase	H20NET_ID
Formosa Dyeing	60	37	100	214	1-P	1380
G & K Services	84	52	141	300	1-P	1380
Burke Industries	17	11	28	61	1-P	1390
Frigid Coil/Frick Inc.	9	6	15	32	1-P	1390
Stone Container Corp	8	5	13	29	1-P	1390
ALCHEM PLASTICS INC	7	4	12	25	1-P	1410
VALLEY VIEW BUSSINESS CENTER	6	4	10	21	1-P	1410
Lederman Bros	11	7	18	39	1-P	1420
Jersey Ave School	13	8	22	46	1-P	1430
Los Nietos Park	20	12	33	71	1-P	1430
Rancho Santa Gertrudes School	14	9	23	50	1-P	1430
Santa Fe Springs Athletic Fields	47	29	79	168	1-P	1430
City of Santa Fe Springs	7	4	12	25	1-P	1440
Neighborhood Center (Santa Fe Spgs)	5	3	8	18	1-P	1440
DUKE PROPERTIES	6	4	10	21	1-P	1502
MKT FIX UMLMTD INC	25	16	42	89	1-P	1504
CITY - BELLFLOWER	8	5	13	29	1-P	1510
St. John Bosco High School	35	22	59	125	1-P	1510
DOWNEY UNIFIED SCHOOL	19	12	32	68	1-P	1530
TRI-CITY MOBIL	6	4	10	21	1-P	1550
Ward Elementary School	25	16	42	89	1-P	1560
St Francis Hospital	141	87	236	504	1-P	1580
COUNTY OF LOS ANGELES	57	35	95	204	1-P	1595
DOWNEY UNIFIED SCHOOL	6	4	10	21	1-P	1595
Imperial Manor	46	29	77	164	1-P	1660
Norwalk High School	44	27	74	157	1-P	1670
Senior Home	11	7	18	39	1-P	2065
BELLFLWR UNI SCH	11	7	18	39	1-P	2090
Somerset Village	55	34	92	196	1-P	2120
American Mobile Home Park	41	25	69	146	1-P	2150
ABC Nursery/Paramount	40	25	67	143	1-P	2250
Banana Dills Park	30	19	50	107	1-P	2280
California Mobile Home	40	25	67	143	1-P	2280
White Flower Nursery	20	12	33	71	1-P	2300
Hollydale School	30	19	50	107	1-P	2360
Pacific Nursery	40	25	67	143	1-P	2390
Pacific Alloy Casting, Inc.	10	6	17	36	1-P	2430
SANTA'S FORREST XMAS	6	4	10	21	1-P	2430
Metal Surfaces	85	53	142	304	1-P	2448
Metal Surfaces Inc.	57	35	95	204	1-P	2448
MUSD Adult Education	7	4	12	25	1-P	2470
CITY OF DOWNEY/GOLF	6	4	10	21	1-P	2473
ABC Rhubarb Farms & Herbs	12	7	20	43	1-P	2480
Bell Gardens Soccer Field	15	9	25	54	1-P	2480
PARK MEADOWS	10	6	17	36	1-P	2500
PARK MEADOWS	8	5	13	29	1-P	2500
PARK MEADOWS	7	4	12	25	1-P	2500

		Recycled W	/ater Consum	ption ⁽¹⁾		
		l Average		Peak Hour (2)		
Customer	(AFY)	(gpm)	(gpm)	(gpm)	Phase	H20NET_ID
PARK MEADOWS	6	4	10	21	1-P	2500
Continental Heat Treat	7	4	12	25	1-P	3001
Field - Norwalk & Telegraph	8	5	13	29	1-P	3010
Trojan Battery Company	7	4	12	25	1-P	3010
Heritage Corporation Center	69	43	116	246	1-P	3014
Nobbs Family Trust	8	5	13	29	1-P	3030
McMaster Car Supply Company	49	30	82	175	1-P	3040
Prentiss Properties	9	6	15	32	1-P	3040
Aeolian School	5	3	8	18	1-P	3070
Los Nietos Intermediate School	11	7	18	39	1-P	3070
Sorenson Park	23	14	39	82	1-P	3100
Horizon Growers	20	12	33	71	1-P	3200
Obregon School	8	5	13	29	1-P	3200
Pico Park	25	16	42	89	1-P	3210
Longfellow School	6	4	10	21	1-P	3240
Dexter School	30	19	50	107	1-P	3250
Palm Park (East Side)	16	10	27	57	1-P	3250
Abbot School	80	50	134	286	1-P	4040
Lynwood Unified School District	6	4	10	21	1-P	4040
CPT UNFD SCH DS	19	12	32	68	1-P	4070
Caltrans I-710 & Imperial	17	11	28	61	1-P	4090
Philadelphia Quartz	62	38	104	221	1-P	4140
Manning Beef Products	28	17	47	100	1-P	6108
Bell High School	18	11	30	64	1-P	9000
Lucky Container Corp.	6	4	10	21	1-P	9020
Welch's Uniform Rental	77	48	129	275	1-P	9050
Will Rogers School	16	10	27	57	1-P	11010
DOWNEY CEMENTARY	13	8	22	46	1-P	
Potential Customer to be Identified	12	7	20	43	1-P	
Potential Customer to be Identified	10	6	17	36	1-P	
Potential Customer to be Identified	8	5	13	29	1-P	
Potential Customer to be Identified	7	4	12	25	1-P	
Potential Customer to be Identified	6	4	10	21	1-P	
Potential Customer to be Identified	8	5	13	29	1-P	
Potential Customer to be Identified	7	4	12	25	1-P	
Potential Customer to be Identified	7	4	12	25	1-P	
Potential Customer to be Identified	6	4	10	21	1-P	
Potential Customer to be Identified	6	4	10	21	1-P	
Potential Customer to be Identified	5	3	8	18	1-P	
Potential Customer to be Identified	6	4	10	21	1-P	
Potential Customer to be Identified	7	4	12	25	1-P	
Potential Customer to be Identified	6	4	10	21	1-P	
Potential Customer to be Identified	6	4	10	21	1-P	
Potential Customer to be Identified	6	4	10	21	1-P	
Potential Customer to be Identified	6	4	10	21	1-P	
Potential Customer to be Identified	5	3	8	18	1-P	
Potential Customer to be Identified	6	4	10	21	1-P	

	Recycled Water Consumption (1)					
		l Average		Peak Hour (2)	1	
Customer	(AFY)	(gpm)	(gpm)	(gpm)	Phase	H20NET_ID
Potential Customer to be Identified	5	3	8	18	1-P	
Potential Customer to be Identified	6	4	10	21	1-P	
Potential Customer to be Identified	5	3	8	18	1-P	
Potential Customer to be Identified	6	4	10	21	1-P	
Potential Customer to be Identified	5	3	8	18	1-P	
Potential Customer to be Identified	5	3	8	18	1-P	
Potential Customer to be Identified	7	4	12	25	1-P	
Potential Customer to be Identified	5	3	8	18	1-P	
Potential Customer to be Identified	5	3	8	18	1-P	
Potential Customer to be Identified	7	4	12	25	1-P	
General Dyeing	261	162	437	932	1-P(2-A)	1381
Queen Div / Shaw Ind.	196	122	328	700	1-P(2-A)	1411
NO AMER ROCKWELL	163	101	273	582	1-P(2-A)	1596
Paramount Petroleum	300	186	502	1,071	1-P(2-A)	2191
LA County Justice Center	307	190	514	1,096	1-P(2-A)	2501
Los Amigos Golf Course	340	211	569	1,214	1-P(2-A)	2501
Pico Rivera Municipal Golf Course	150	93	251	536	1-P(2-A)	3201
U.S. Gypsum	134	83	224	479	1-P(2-A)	6079
Biola University	134	83	224	479	1-Q(2-A)	6075
Eastwood School	19	12	32	68	1-Q(2-A)	6075
El Camino High School	38	24	64	136	1-Q(2-A)	6075
Hutchinson School	12	7	20	43	1-Q(2-A)	6075
La Mirada Golf Course	216	134	362	771	1-Q(2-A)	6075
La Mirada Goli Godisc	27	17	45	96	1-Q(2-A)	6075
La Mirada Park	312	193	522	1,114	1-Q(2-A)	6075
La Pluma School	18	11	30	64	1-Q(2-A)	6075
Olive Lawn Memorial Park	14	9	23	50	1-Q(2-A)	6075
Gardenhill School	21	13	35	75	1-Q(2-A)	6077
South Gate Park	100	62	167	357	2-A	4110
Bell Gardens Park	25	16	42	89	2-A	5026
Suva Intermediate School	32	20	54	114	2-A	5026
CEMETARY PKLAWN	33	20	55	118	2-A	5108
Mt. Carmel Cemetery	25	16	42	89	2-A	5108
Park Lawn Cemetery	35	22	59	125	2-A	5108
CITY OF COMMERCE	13	8	22	46	2-A	5130
Veteran's Memorial Park	30	19	50	107	2-A	5130
ADC Truck Terminal	41	25	69	146	2-A	5135
Durfee Elementary School	12	7	20	43	2-A	10010
North Park Jr High School	14	9	23	50	2-A	10090
No Ranchito Elementary School	15	9	25	54	2-A	10100
Galstian Family Trust	8	5	13	29	2-A	10100
Newkirk Management	22	14	37	79	2-A 2-A	10110
St Theresa Conv Hosp	12	7	20	43	2-A 2-A	10110
City Of Pico Rvra (Smith Park Pool)	11	7	18	39	2-A 2-A	10110
· · · · · · · · · · · · · · · · · · ·	5	3	8	18	2-A 2-A	10120
Los Angeles Co Library Smith Park	23	14	39	82	2-A 2-A	10120
LA Dye Works (Pico Rivera)	100	62	167	357	2-A	10150

Name Annual Average Max. Day Peak Hour Phase Hour Ph		Recycled Water Consumption ⁽¹⁾					
Customer (AFY) (gpm) (gpm) (pm) Phase H20NET_ID Visy Corp. (Proposed Site) 1000 620 1674 3.571 2-A 10156 Armenian School 5 3 8 18 2-A 10166 Girlas Corp. 79 49 132 282 2-A 10166 Rio Vista Elementary School 20 12 33 71 2-B 10133 Cily Of Pico Rivera/City Hall 6 4 10 21 2-B 10132 El Rancho Adulf School 30 19 50 107 2-B 10133 El Rancho Adulf School 30 19 50 107 2-B 10133 Rivera Elementary School 41 25 69 146 2-B 10133 Rivera Elementary School 15 9 25 54 2-B 10133 Rivera Junior High School 15 9 25 54 2-B 10133						1	
Visy Corp. (Proposed Site) 1000 620 1674 3,571 2-A 10156 Armenian School 5 3 8 18 2-A 10166 Cintas Corp. 79 49 132 282 2-A 10166 Rio Vista Elementary School 20 12 33 71 2-B 10132 Valencia School 5 3 8 18 2-B 10133 City Of Pico Rivera/City Hall 6 4 10 21 2-B 10133 El Rancho Hoult School 30 19 50 107 2-B 10133 El Rancho Hilgh School 5 3 8 18 2-B 10133 Rivera Junior High School 41 25 69 146 2-B 10133 Rivera Junior High School 15 9 25 54 2-B 10138 Rivera Junior High School 15 9 25 54 2-B 10138 Birke Jr.	Customer			(gpm)	(gpm)	Phase	H20NET_ID
Cintas Corp. 79 49 132 282 2-A 1016C Rio Vista Elementary School 20 12 33 71 2-B 1013C City Of Pico Rivera/City Hall 6 4 10 21 2-B 10132 El Rancho Adult School 30 19 50 107 2-B 10133 El Rancho High School 30 19 50 107 2-B 10133 Salazar High School 5 3 8 18 2-B 10133 Rivera Junior High School 41 25 69 146 2-B 10133 Rivera Junior High School 20 12 33 71 2-B 10138 Rivera Park 30 19 50 107 2-B 10138 Burke Jr. High 30 19 50 107 2-B 10138 Burke Jr. High 30 19 50 107 2-B 10138 Birney School <td< td=""><td>Visy Corp. (Proposed Site)</td><td>1000</td><td>620</td><td>1674</td><td></td><td>2-A</td><td>10155</td></td<>	Visy Corp. (Proposed Site)	1000	620	1674		2-A	10155
Rio Vista Elementary School 20 12 33 71 2-8 10130	Armenian School	5	3	8	18	2-A	10160
Rio Vista Elementary School 20 12 33 71 2-B 101300 101300 101300 101300 101300 101300 101300 10130 10130	Cintas Corp.	79	49	132	282	2-A	10160
Valencia School 5 3 8 18 2-B 10132 City Of Pico Rivera/City Hall 6 4 10 21 2-B 10132 El Rancho Adult School 30 19 50 107 2-B 10132 El Rancho High School 30 19 50 107 2-B 10132 Rivera Elementary School 41 25 69 146 2-B 10133 Rivera Junior High School 20 12 33 71 2-B 10133 Rivera Junior High School 15 9 25 54 2-B 10133 Burke Jr, High 30 19 50 107 2-B 10133 Rivera Park 32 20 54 114 2-B 10133 Rivera Park 32 20 54 2-B 10143 Green Acres Nursery 12 7 20 43 2-B 10143 Green Acres Nursery 12 7		20	12	33	71	2-B	10130
City Of Pico RiveralCity Hall 6 4 10 21 2-B 10133 El Rancho Adult School 30 19 50 107 2-B 10133 El Rancho High School 30 19 50 107 2-B 10133 Salazar High School 5 3 8 18 2-B 10133 Rivera Junior High School 41 25 69 146 2-B 10133 Rivera Junior High School 15 9 25 54 2-B 10133 Magee Elementary School 15 9 25 54 2-B 10138 Birker Jr. High 30 19 50 107 2-B 10138 Birker Park 32 20 54 114 2-B 10138 Birney School 15 9 25 54 2-B 10143 St. Mariannes School 5 3 8 18 2-B 10145 St. Mariannes School <		5	3	8	18	2-B	10132
El Rancho Adult School 30 19 50 107 2-B 1013 El Rancho High School 30 19 50 107 2-B 1013 El Rancho High School 30 19 50 107 2-B 1013 Rivera Elementary School 41 25 69 146 2-B 1013 Rivera Junior High School 20 12 33 771 2-B 1013 Rivera Junior High School 15 9 25 54 2-B 1013 Rivera Junior High School 15 9 25 54 2-B 1013 Rivera Junior High School 15 9 25 54 2-B 1013 Rivera Park 30 19 50 107 2-B 1013 Rivera Park 32 20 54 1114 2-B 1013 Rivera Park 32 20 54 1114 2-B 1013 Rivera Park 32 20 54 1114 2-B 1013 School 15 9 25 54 2-B 10142 Green Acres Nursery 12 7 20 43 2-B 10142 Green Acres Nursery 12 7 20 43 2-B 10142 Green Acres Nursery 12 7 20 43 2-B 10143 Montebello Municipal Golf Course 500 310 837 1,786 3-A 5450 Mobile Home Park 41 25 69 146 3-A 6000 Grant Rae Park 41 25 69 146 3-A 6000 Grant Rae Park 47 29 79 168 3-A 6020 Grant Rae Park 47 29 79 168 3-A 6020 Grant Rae Park 47 29 79 168 3-A 6020 Grant Rae Park 47 29 79 168 3-A 6020 Grant Rae Park 33 20 55 118 3-A 6020 Montebello City Park 33 20 55 118 3-A 6020 Montebello City Park 33 20 55 118 3-A 6040 Montebello High School 30 19 50 107 3-A 6047 Montebello City Park 33 20 55 148 3-A 6040 Montebello High School 30 19 50 107 3-A 6047 Montebello City Park 31 2-B 25 54 3-A 6046 Montebello City Park 31 29 3-A 6046 Montebello City Park 35 25 54 3-A 6046 Montebello City Park 36 25 54 3-A 6046 Montebello City Park 37 29 55 54 3-B 6046 Montebello City Park 38 5 13 29 3-A 6046 Montebello City Park 39 50 3-A 604	City Of Pico Rivera/City Hall	6	4	10	21		10133
El Rancho High School 30 19 50 107 2-B 1013 Salazar High School 5 3 8 18 2-B 10133 Rivera Elementary School 41 25 69 146 2-B 10133 Rivera Junior High School 15 9 25 54 2-B 10133 Rivera Junior High School 15 9 25 54 2-B 10133 Rivera Park 32 20 54 1114 2-B 10133 Rivera Park 32 20 54 2-B 10143 St. Mariannes School 5 3 8 18 2-B 10143 St. Mariannes School 5 3 8 18 2-B 10143 Montebello Municipal Golf Course 500 3110 837 1,786 3-A 5455 Mobile Home Park 41 25 69 146 3-A 6000 Rio Hondo Park 27 17 45 96 3-A 6000 Grant Rae Park 47 29 79 168 3-A 6002 Grant Rae Park 47 29 79 168 3-A 6002 Montebello City Park 33 20 55 111 3-A 6022 Montebello City Park 33 20 55 118 3-A 6044 Montebello High School 30 19 50 107 3-A 6046 Montebello High School 30 19 50 107 3-A 6046 Montebello High School 30 19 50 107 3-A 6046 Montebello High School 9 6 43 116 246 3-A 6046 Montebello City Hall 19 12 32 68 3-A 6046 Montebello City Hall 19 19 12 32 68 3-A 6046 Montebello			19		107		10133
Salazar High School 5 3 8 18 2-B 10133 Rivera Elementary School 41 25 69 146 2-B 10133 Rivera Junior High School 20 12 33 71 2-B 10138 Magee Elementary School 15 9 25 54 2-B 10138 Birke Jr. High 30 19 50 107 2-B 10138 Rivera Park 32 20 54 114 2-B 10138 Birney School 15 9 25 54 2-B 10143 Green Acres Nursery 12 7 20 43 2-B 10145 Green Acres Nursery 12 7 20 43 2-B 10145 Green Acres Nursery 12 7 20 43 2-B 10145 Montebello Municipal Golf Course 500 310 837 1,786 3-A 6002 Rio Honde Dark 41	El Rancho High School	30	19	50	107		10133
Rivera Elementary School			3	8			10133
Rivera Junior High School 20 12 33 71 2-B 10138							10135
Magee Elementary School	,						10135
Burke Jr. High 30 19 50 107 2-B 10138 Rivera Park 32 20 54 114 2-B 10138 Birney School 15 9 25 54 2-B 10143 Green Acres Nursery 12 7 20 43 2-B 10144 St. Mariannes School 5 3 8 18 2-B 10148 St. Mariannes School 5 3 8 18 2-B 10184 Montebello Municipal Golf Course 500 310 837 1,786 3-A 6000 Rio Hondo Park 41 25 69 146 3-A 6000 Rio Hondo Park 27 17 45 96 3-A 6000 Grant Rae Park 47 29 79 168 3-A 6000 Grant Rae Park 47 29 79 168 3-A 6000 Montebello City Park 33 20 55 118 3-A 6040 Montebello Lity Park 33 20 55 118 3-A 6040 Montebello High School 30 19 50 107 3-A 6044 Montebello High School 30 19 50 107 3-A 6044 Montebello City Hall 19 12 32 68 3-A 6046 Montebello City Hall 19 12 32 68 3-A 6046 Cure, Inc. (Landfill) 69 43 116 246 3-A 6046 Park Victoria 8 5 13 29 3-A 6046 Park Victoria 6 6 6 6 6 6 6 Park Victoria 7 7 7 7 7 7		15	9		54		10138
Rivera Park 32 20 54 114 2-B 10135 Bimey School 15 9 25 54 2-B 10142 Green Acres Nursery 12 7 20 43 2-B 10143 St. Mariannes School 5 3 8 18 2-B 10180 Mobile Home Park 41 25 69 146 3-A 6000 Rio Hondo Park 27 17 45 96 3-A 6000 Grant Rae Park 47 29 79 168 3-A 6020 La Merced Elementary School 3 2 5 11 3-A 6022 Montebello City Park 33 20 55 118 3-A 6042 Montebello High School 30 19 50 107 3-A 6044 Montebello City Hall 19 12 32 68 3-A 6044 Cure, Inc. (Landfill) 69 43		30	19	50	107	2-B	10139
Birney School 15 9 25 54 2-B 10142							10139
Green Acres Nursery 12 7 20 43 2-B 10143 St. Mariannes School 5 3 8 18 2-B 10188 Montebello Municipal Golf Course 500 310 837 1,786 3-A 5450 Mobile Home Park 41 25 69 146 3-A 6000 Rio Hondo Park 27 17 45 96 3-A 6000 Grant Rae Park 47 29 79 168 3-A 6022 La Merced Elementary School 3 2 5 11 3-A 6022 Montebello City Park 33 20 55 118 3-A 6046 Montebello Intermediate School 20 12 33 71 3-A 6046 Montebello Gity Hall 19 12 32 68 3-A 6048 Cure, Inc. (Landfill) 19 12 32 68 3-A 6048 Park Victoria							
St. Mariannes School 5 3 8 18 2-B 10180 Montebello Municipal Golf Course 500 310 837 1,786 3-A 5456 Mobile Home Park 41 25 69 146 3-A 6000 Rio Hondo Park 27 17 45 96 3-A 6002 Grant Rae Park 47 29 79 168 3-A 6020 La Merced Elementary School 3 2 5 11 3-A 6022 Montebello City Park 33 20 55 118 3-A 6046 Montebello Intermediate School 20 12 33 71 3-A 6046 Montebello High School 30 19 50 107 3-A 6046 Montebello City Hall 19 12 32 68 3-A 6046 Cure, Inc. (Landfill) 69 43 116 246 3-A 6045 Foster Wheeler Envio							
Montebello Municipal Golf Course 500 310 837 1,786 3-A 5450 Mobile Home Park 41 25 69 146 3-A 6000 Rio Hondo Park 27 17 45 96 3-A 6002 Grant Rae Park 47 29 79 168 3-A 6022 La Merced Elementary School 3 2 5 11 3-A 6020 Montebello City Park 33 20 55 118 3-A 6046 Montebello High School 20 12 33 71 3-A 6046 Montebello City Hall 19 12 32 68 3-A 6046 Montebello City Hall 19 12 32 68 3-A 6046 Cure, Inc. (Landfill) 69 43 116 246 3-A 6048 Park Victoria 8 5 13 29 3-A 6054 Park Victoria 8							
Mobile Home Park 41 25 69 146 3-A 6000 Rio Hondo Park 27 17 45 96 3-A 6004 Grant Rae Park 47 29 79 168 3-A 6026 La Merced Elementary School 3 2 5 11 3-A 6026 Montebello City Park 33 20 55 118 3-A 6046 Montebello Intermediate School 20 12 33 71 3-A 6046 Montebello High School 30 19 50 107 3-A 6047 Acuna Park 15 9 25 54 3-A 6046 Montebello City Hall 19 12 32 68 3-A 6046 Cure, Inc. (Landfill) 69 43 116 246 3-A 6048 Foster Wheeler Environmental (Landfill) 51 32 85 182 3-A 6049 Park Victoria		_	_				
Rio Hondo Park 27 17 45 96 3-A 6004 Grant Rae Park 47 29 79 168 3-A 6020 La Merced Elementary School 3 2 5 11 3-A 6020 Montebello City Park 33 20 55 118 3-A 6046 Montebello Intermediate School 20 12 33 71 3-A 6046 Montebello High School 30 19 50 107 3-A 6047 Acuna Park 15 9 25 54 3-A 6048 Montebello City Hall 19 12 32 68 3-A 6048 Gure, Inc. (Landfill) 69 43 116 246 3-A 6049 Foster Wheeler Enviornmental (Landfill) 51 32 85 182 3-A 6049 Park Victoria 8 5 13 29 3-A 6054 Taylor Ranch 6 </td <td></td> <td></td> <td></td> <td></td> <td>·</td> <td></td> <td></td>					·		
Grant Rae Park 47 29 79 168 3-A 6020 La Merced Elementary School 3 2 5 11 3-A 6020 Montebello City Park 33 20 555 118 3-A 6046 Montebello Intermediate School 20 12 33 71 3-A 6046 Montebello High School 30 19 50 107 3-A 6047 Acuna Park 15 9 25 54 3-A 6048 Montebello City Hall 19 12 32 68 3-A 6046 Cure, Inc. (Landfill) 69 43 116 246 3-A 6045 Foster Wheeler Enviornmental (Landfill) 51 32 85 182 3-A 6045 Foster Wheeler Enviornmental (Landfill) 51 32 85 182 3-A 6045 Foster Wheeler Enviornmental (Landfill) 51 32 3-A 6045 Taylor Ranch							
La Merced Elementary School 3 2 5 11 3-A 6020 Montebello City Park 33 20 55 118 3-A 6046 Montebello Intermediate School 20 12 33 71 3-A 6046 Montebello High School 30 19 50 107 3-A 6047 Acuna Park 15 9 25 54 3-A 6048 Montebello City Hall 19 12 32 68 3-A 6048 Cure, Inc. (Landfill) 69 43 116 246 3-A 6049 Foster Wheeler Enviornmental (Landfill) 51 32 85 182 3-A 6049 Park Victoria 8 5 13 29 3-A 6049 Park Victoria 8 5 13 29 3-A 6054 Wilcox Elementary School 9 6 15 32 3-A 6056 Emery Industries							
Montebello City Park 33 20 55 118 3-A 6046 Montebello Intermediate School 20 12 33 71 3-A 6046 Montebello High School 30 19 50 107 3-A 6047 Acuna Park 15 9 25 54 3-A 6048 Montebello City Hall 19 12 32 68 3-A 6048 Cure, Inc. (Landfill) 69 43 1116 246 3-A 6048 Foster Wheeler Enviornmental (Landfill) 51 32 85 182 3-A 6049 Foster Wheeler Enviornmental (Landfill) 51 32 85 182 3-A 6049 Park Victoria 8 5 13 29 3-A 6054 Wilcox Elementary School 9 6 15 32 3-A 6054 Wilcox Elementary School 9 6 15 32 3-A 6056 E							
Montebello Intermediate School 20 12 33 71 3-A 6046 Montebello High School 30 19 50 107 3-A 6047 Acuna Park 15 9 25 54 3-A 6048 Montebello City Hall 19 12 32 68 3-A 6048 Cure, Inc. (Landfill) 69 43 116 246 3-A 6048 Foster Wheeler Enviornmental (Landfill) 51 32 85 182 3-A 6049 Park Victoria 8 5 13 29 3-A 6049 Faylor Ranch 6 4 10 21 3-A 6054 Wilcox Elementary School 9 6 15 32 3-A 6054 Emery Industries 151 94 253 539 3-B 5070 PACIFIC PARADISE NURSERY 36 22 60 129 3-B 5080 GEHR INDUSTRIES INC							
Montebello High School 30 19 50 107 3-A 6047 Acuna Park 15 9 25 54 3-A 6048 Montebello City Hall 19 12 32 68 3-A 6048 Cure, Inc. (Landfill) 69 43 116 246 3-A 6049 Foster Wheeler Enviornmental (Landfill) 51 32 85 182 3-A 6049 Park Victoria 8 5 13 29 3-A 6049 Taylor Ranch 6 4 10 21 3-A 6054 Wilcox Elementary School 9 6 15 32 3-A 6054 Emery Industries 151 94 253 539 3-B 5070 PACIFIC PARADISE NURSERY 36 22 60 129 3-B 5080 GEHR INDUSTRIES INC 16 10 27 57 3-B 5120 Mt. Olive Memorial Cemetery <							
Acuna Park 15 9 25 54 3-A 6048 Montebello City Hall 19 12 32 68 3-A 6048 Cure, Inc. (Landfill) 69 43 116 246 3-A 6048 Foster Wheeler Enviornmental (Landfill) 51 32 85 182 3-A 6049 Park Victoria 8 5 13 29 3-A 6054 Taylor Ranch 6 4 10 21 3-A 6054 Wilcox Elementary School 9 6 15 32 3-A 6056 Emery Industries 151 94 253 539 3-B 5070 PACIFIC PARADISE NURSERY 36 22 60 129 3-B 5086 GEHR INDUSTRIES INC 16 10 27 57 3-B 5120 Mt. Olive Memorial Cemetery 15 9 25 54 3-B 5120 Takahashi Nursery 10 </td <td></td> <td></td> <td></td> <td></td> <td></td> <td></td> <td></td>							
Montebello City Hall 19 12 32 68 3-A 6048 Cure, Inc. (Landfill) 69 43 116 246 3-A 6049 Foster Wheeler Enviornmental (Landfill) 51 32 85 182 3-A 6049 Park Victoria 8 5 13 29 3-A 6054 Taylor Ranch 6 4 10 21 3-A 6054 Wilcox Elementary School 9 6 15 32 3-A 6056 Emery Industries 151 94 253 539 3-B 5076 PACIFIC PARADISE NURSERY 36 22 60 129 3-B 5086 GEHR INDUSTRIES INC 16 10 27 57 3-B 5120 Mt. Olive Memorial Cemetery 15 9 25 54 3-B 5120 The Super A Investment 15 9 25 54 3-B 5120 Saybrook Park							
Cure, Inc. (Landfill) 69 43 116 246 3-A 6049 Foster Wheeler Enviornmental (Landfill) 51 32 85 182 3-A 6049 Park Victoria 8 5 13 29 3-A 6054 Taylor Ranch 6 4 10 21 3-A 6054 Wilcox Elementary School 9 6 15 32 3-A 6056 Emery Industries 151 94 253 539 3-B 5070 PACIFIC PARADISE NURSERY 36 22 60 129 3-B 5080 GEHR INDUSTRIES INC							
Foster Wheeler Enviornmental (Landfill) 51 32 85 182 3-A 6049 Park Victoria 8 5 13 29 3-A 6054 Taylor Ranch 6 4 10 21 3-A 6054 Wilcox Elementary School 9 6 15 32 3-A 6056 Emery Industries 151 94 253 539 3-B 5070 Emery Industries Inc 16 10 27 57 3-B 5080 GEHR INDUSTRIES INC 16 10 27 57 3-B 5120 Mt. Olive Memorial Cemetery 15 9 25 54 3-B 5120 Saybrook Park 45	•						
Park Victoria 8 5 13 29 3-A 6054 Taylor Ranch 6 4 10 21 3-A 6054 Wilcox Elementary School 9 6 15 32 3-A 6056 Emery Industries 151 94 253 539 3-B 5070 PACIFIC PARADISE NURSERY 36 22 60 129 3-B 5080 GEHR INDUSTRIES INC 16 10 27 57 3-B 5120 Mt. Olive Memorial Cemetery 15 9 25 54 3-B 5120 The Super A Investment 15 9 25 54 3-B 5140 Saybrook Park 45 28 75 161 3-B 5150 Takahashi Nursery 10 6 17 36 3-B 5160 Yoshi Nursery 8 5 13 29 3-B 5180 Kaiser Aluminum 178 110							
Taylor Ranch 6 4 10 21 3-A 6054 Wilcox Elementary School 9 6 15 32 3-A 6056 Emery Industries 151 94 253 539 3-B 5070 PACIFIC PARADISE NURSERY 36 22 60 129 3-B 5080 GEHR INDUSTRIES INC 16 10 27 57 3-B 5120 Mt. Olive Memorial Cemetery 15 9 25 54 3-B 5120 The Super A Investment 15 9 25 54 3-B 5120 Saybrook Park 45 28 75 161 3-B 5150 Saybrook Park 45 28 75 161 3-B 5150 Takahashi Nursery 10 6 17 36 3-B 5160 Yoshi Nursery 8 5 13 29 3-B 5180 Kaiser Aluminum 178 110	, ,						
Wilcox Elementary School 9 6 15 32 3-A 6056 Emery Industries 151 94 253 539 3-B 5070 PACIFIC PARADISE NURSERY 36 22 60 129 3-B 5080 GEHR INDUSTRIES INC 16 10 27 57 3-B 5120 Mt. Olive Memorial Cemetery 15 9 25 54 3-B 5120 The Super A Investment 15 9 25 54 3-B 5140 Saybrook Park 45 28 75 161 3-B 5150 Takahashi Nursery 10 6 17 36 3-B 5160 Yoshi Nursery 8 5 13 29 3-B 5180 MGF Industries 9 6 15 32 3-B 5190 Kaiser Aluminum 178 110 298 636 3-B 5200 ANDERSON LITHO 80 50							
Emery Industries 151 94 253 539 3-B 5070 PACIFIC PARADISE NURSERY 36 22 60 129 3-B 5080 GEHR INDUSTRIES INC 16 10 27 57 3-B 5120 Mt. Olive Memorial Cemetery 15 9 25 54 3-B 5120 The Super A Investment 15 9 25 54 3-B 5140 Saybrook Park 45 28 75 161 3-B 5150 Takahashi Nursery 10 6 17 36 3-B 5160 Yoshi Nursery 8 5 13 29 3-B 5180 MGF Industries 9 6 15 32 3-B 5180 Kaiser Aluminum 178 110 298 636 3-B 5200 ANDERSON LITHO 80 50 134 286 3-B 5212 Trammel Crow Company 15 9							
PACIFIC PARADISE NURSERY 36 22 60 129 3-B 5080 GEHR INDUSTRIES INC 16 10 27 57 3-B 5120 Mt. Olive Memorial Cemetery 15 9 25 54 3-B 5120 The Super A Investment 15 9 25 54 3-B 5140 Saybrook Park 45 28 75 161 3-B 5150 Takahashi Nursery 10 6 17 36 3-B 5160 Yoshi Nursery 8 5 13 29 3-B 5180 MGF Industries 9 6 15 32 3-B 5190 Kaiser Aluminum 178 110 298 636 3-B 5200 ANDERSON LITHO 80 50 134 286 3-B 5212 Trammel Crow Company 15 9 25 54 3-B 5240 INLAND CONTAINER 21 13	•						
GEHR INDUSTRIES INC 16 10 27 57 3-B 5120 Mt. Olive Memorial Cemetery 15 9 25 54 3-B 5120 The Super A Investment 15 9 25 54 3-B 5140 Saybrook Park 45 28 75 161 3-B 5150 Takahashi Nursery 10 6 17 36 3-B 5160 Yoshi Nursery 8 5 13 29 3-B 5180 MGF Industries 9 6 15 32 3-B 5190 Kaiser Aluminum 178 110 298 636 3-B 5200 ANDERSON LITHO 80 50 134 286 3-B 5212 Trammel Crow Company 15 9 25 54 3-B 5240 INLAND CONTAINER 21 13 35 75 3-B 5250 Daniel Plasencia Nursery 6 4							
Mt. Olive Memorial Cemetery 15 9 25 54 3-B 5120 The Super A Investment 15 9 25 54 3-B 5140 Saybrook Park 45 28 75 161 3-B 5150 Takahashi Nursery 10 6 17 36 3-B 5160 Yoshi Nursery 8 5 13 29 3-B 5180 MGF Industries 9 6 15 32 3-B 5190 Kaiser Aluminum 178 110 298 636 3-B 5200 ANDERSON LITHO 80 50 134 286 3-B 5212 Trammel Crow Company 15 9 25 54 3-B 5240 INLAND CONTAINER 21 13 35 75 3-B 5250 Daniel Plasencia Nursery 6 4 10 21 3-B 5270							
The Super A Investment 15 9 25 54 3-B 5140 Saybrook Park 45 28 75 161 3-B 5150 Takahashi Nursery 10 6 17 36 3-B 5160 Yoshi Nursery 8 5 13 29 3-B 5180 MGF Industries 9 6 15 32 3-B 5190 Kaiser Aluminum 178 110 298 636 3-B 5200 ANDERSON LITHO 80 50 134 286 3-B 5212 Trammel Crow Company 15 9 25 54 3-B 5240 INLAND CONTAINER 21 13 35 75 3-B 5250 Daniel Plasencia Nursery 6 4 10 21 3-B 5270							
Saybrook Park 45 28 75 161 3-B 5150 Takahashi Nursery 10 6 17 36 3-B 5160 Yoshi Nursery 8 5 13 29 3-B 5180 MGF Industries 9 6 15 32 3-B 5190 Kaiser Aluminum 178 110 298 636 3-B 5200 ANDERSON LITHO 80 50 134 286 3-B 5212 Trammel Crow Company 15 9 25 54 3-B 5240 INLAND CONTAINER 21 13 35 75 3-B 5250 Daniel Plasencia Nursery 6 4 10 21 3-B 5270							
Takahashi Nursery 10 6 17 36 3-B 5160 Yoshi Nursery 8 5 13 29 3-B 5180 MGF Industries 9 6 15 32 3-B 5190 Kaiser Aluminum 178 110 298 636 3-B 5200 ANDERSON LITHO 80 50 134 286 3-B 5212 Trammel Crow Company 15 9 25 54 3-B 5240 INLAND CONTAINER 21 13 35 75 3-B 5250 Daniel Plasencia Nursery 6 4 10 21 3-B 5270	·						
Yoshi Nursery 8 5 13 29 3-B 5180 MGF Industries 9 6 15 32 3-B 5190 Kaiser Aluminum 178 110 298 636 3-B 5200 ANDERSON LITHO 80 50 134 286 3-B 5212 Trammel Crow Company 15 9 25 54 3-B 5240 INLAND CONTAINER 21 13 35 75 3-B 5250 Daniel Plasencia Nursery 6 4 10 21 3-B 5270							
MGF Industries 9 6 15 32 3-B 5190 Kaiser Aluminum 178 110 298 636 3-B 5200 ANDERSON LITHO 80 50 134 286 3-B 5212 Trammel Crow Company 15 9 25 54 3-B 5240 INLAND CONTAINER 21 13 35 75 3-B 5250 Daniel Plasencia Nursery 6 4 10 21 3-B 5270	,						
Kaiser Aluminum 178 110 298 636 3-B 5200 ANDERSON LITHO 80 50 134 286 3-B 5212 Trammel Crow Company 15 9 25 54 3-B 5240 INLAND CONTAINER 21 13 35 75 3-B 5250 Daniel Plasencia Nursery 6 4 10 21 3-B 5270							
ANDERSON LITHO 80 50 134 286 3-B 5212 Trammel Crow Company 15 9 25 54 3-B 5240 INLAND CONTAINER 21 13 35 75 3-B 5250 Daniel Plasencia Nursery 6 4 10 21 3-B 5270							
Trammel Crow Company 15 9 25 54 3-B 5240 INLAND CONTAINER 21 13 35 75 3-B 5250 Daniel Plasencia Nursery 6 4 10 21 3-B 5270							
INLAND CONTAINER 21 13 35 75 3-B 5250 Daniel Plasencia Nursery 6 4 10 21 3-B 5270							
Daniel Plasencia Nursery 6 4 10 21 3-B 5270							
,							
	Los Angeles Cnty / Commerce Refuse	245	152	410	875	3-B	5270

	Recycled Water Consumption (1)					
		I Average		Peak Hour (2)	1	
Customer	(AFY)	(gpm)	(gpm)	(gpm)	Phase	H20NET_ID
CITY OF COMMERCE	17	11	28	61	3-B	5310
Rosewood Park	12	7	20	43	3-B	5310
California Commerce Club	70	43	117	250	3-B	5320
Lyon Christmas Tree Nursery	8	5	13	29	3-B	5320
Pacific Tube Company	53	33	89	189	3-B	5340
Westerntex Industries	111	69	186	396	3-B	5390
Los Angeles Dye and Wash	49	30	82	175	3-B	5400
Damas Nursery	3	2	5	11	3-B	5410
Mimosa Nursery	6	4	10	21	3-B	5420
Hubbard Nursery	13	8	22	46	3-B	5430
Ashiya Park	33	20	55	118	3-B	5450
New Crow	25	16	42	89	3-B	5490
Bell Gardens High School	20	12	33	71	3-B	5500
New Crow II	9	6	15	32	3-B	5500
Potential Customer to be Indentified	97	60	162	346	4-A	3110
Potential Customer to be Indentified	62	38	104	221	4-A	3110
Potential Customer to be Indentified	55	34	92	196	4-A	3270
Potential Customer to be Indentified	42	26	70	150	4-A	3270
Potential Customer to be Indentified	35	22	59	125	4-A	3270
Whittier Union High School	15	9	25	54	4-A	3270
Fred Nelles School	75	47	126	268	4-A	3280
Potential Customer to be Indentified	25	16	42	89	4-A	3280
Potential Customer to be Indentified	22	14	37	79	4-A	3280
Potential Customer to be Indentified	19	12	32	68	4-A	3280
Potential Customer to be Indentified	15	9	25	54	4-A	3280
Potential Customer to be Indentified	13	8	22	46	4-A	3280
Potential Customer to be Indentified	12	7	20	43	4-A	3280
Potential Customer to be Indentified	12	7	20	43	4-A	6074
Potential Customer to be Indentified	11	7	18	39	4-A	6074
Potential Customer to be Indentified	10	6	17	36	4-A	6080
Potential Customer to be Indentified	9	6	15	32	4-A	6080
Potential Customer to be Indentified	9	6	15	32	4-A	6080
Potential Customer to be Indentified	8	5	13	29	4-A	6080
Potential Customer to be Indentified	8	5	13	29	4-A	6080
Potential Customer to be Indentified	7	4	12	25	4-A	6080
Potential Customer to be Indentified	7	4	12	25	4-A	6080
Whittier College	120	74	201	429	4-A	6080
Potential Customer to be Indentified	7	4	12	25	4-A	6082
Savage Canyon Landfill	30	19	50	107	4-A	6082
Potential Customer to be Indentified	6	4	10	21	4-A	6084
Friendly Hills Country Club	248	154	415	886	4-A	6088
La Serna High School	57	35	95	204	4-A	6088
Potential Customer to be Indentified	6	4	10	21	4-A	6088
WHIT UNION HI SCH DIST	44	27	74	157	4-A	6088
ARDEN REALTY INCROP	8	5	13	29	4-A	6092
HRBF WHITTIER #2 L.T.D.	5	3	8	18	4-A	6092
Potential Customer to be Indentified	5	3	8	18	4-A	6092

	Recycled Water Consumption ⁽¹⁾					
		l Average		Peak Hour (2)		
Customer	(AFY)	(gpm)	(gpm)	(gpm)	Phase	H20NET ID
Potential Customer to be Indentified	5	3	8	18	4-A	6092
Potential Customer to be Indentified	5	3	8	18	4-A	6092
Potential Customer to be Indentified	10	6	17	36	4-A	6092
Potential Customer to be Indentified	9	6	15	32	4-A	6092
Potential Customer to be Indentified	9	6	15	32	4-A	6092
Potential Customer to be Indentified	56	35	94	200	4-A	6092
Summit Group	56	35	94	200	4-A	6092
WHITTIER HOSPITAL	39	24	65	139	4-A	6092
CITY OF WHITTIER	19	12	32	68	4-A	6094
CALIF DOMESTIC WATER	5	3	8	18	4-A	6096
EAST WHITTIER SCH DIST	10	6	17	36	4-A	6096
Orchard Dale School	16	10	27	57	4-A	6096
Hillview Middle School	30	19	50	107	4-A	6098
La Colma School	15	9	25	54	4-A	6102
Los Angeles County Sheriff	61	38	102	218	4-A	6102
California High School	130	81	218	464	4-A	6104
Candlewood Country Club	44	27	74	157	4-A	6104
Mulberry School	10	6	17	36	4-A	6106
Lincoln School	5	3	8	18	4-A	11280
COUNTRY HARVEST	12	7	20	43	4-A	11200
EAST WHT METHODIST CHRCH	5	3	8	18	4-A	
DV Industries	58	36	97	207	4-B	11230
Lynwood High School	45	28	75	161	4-B	11590
Ramona High School	20	12	33	71	4-C	1430
Ford Boulevard School	15	9	25	54	4-C	7010
GRUMA CORP	69	43	116	246	4-C	7010
Gruma Corporation	73	45	122	261	4-C	7010
POUR LE BEBE, INC.	21	13	35	75	4-C	7010
Winkler Flexible Products	35	22	59	125	4-C	7010
Belvedere Elementary School	15	9	25	54	4-C 4-C	7010
Edward Roybal Comp. Health Center	20	12	33	71	4-C	7020
Griffith Middle School	20	12	33	71	4-C 4-C	7020
Hamasaki Elementary School	15	9	25	54	4-C	7020
Home of Peace Memorial	40	25	67	143	4-C 4-C	7020
Humphrey's Ave. School	29	18	49	104	4-C 4-C	7020
Obregon Park	96	60	161	343	4-C 4-C	7020
Eastman Junior High School	20	12	33	71	4-C 4-C	7020
OEM Corp.	75	47	126	268	4-C 4-C	7050
California Electro Plating	34	21	57	121	4-C 4-C	7050
Dumont Industries	65	40	109	232	4-C 4-C	7060
Dumont Industries Dumont Industries Inc.	26	16	44	93	4-C 4-C	7060
Grover Products Co.	8	5	13	29	4-C 4-C	7060
	8	<u> </u>	13	29	4-C 4-C	7060
HWL Enter., Inc. dba Gene's Plating	322	200			4-C 4-C	7060
Keshbaff Knitting, Inc. Penetrate Metal Processing Service			539 57	1,150	4-C 4-C	7060
	34 7	21		121		
26th St Industrial Park		4	12	25	4-C	7080
Chem-Tech System Inc.	11	7	18	39	4-C	7080

	Recycled Water Consumption ⁽¹⁾					
		l Average	Max. Day (2)	Peak Hour (2)	1	
Customer	(AFY)	(gpm)	(gpm)	(gpm)	Phase	H20NET_ID
D/K Environmental	15	9	25	54	4-C	7080
United Parcel Service	6	4	10	21	4-C	7080
Vernon Truck Wash	34	21	57	121	4-C	8000
Dales Transport	6	4	10	21	4-C	8010
Pinetree Textile Inc.	296	184	496	1,057	4-C	8020
Tissurama	605	375	1,013	2,161	4-C	8020
Vernon Truck Wash	33	20	55	118	4-C	8020
Air Products & Chemicals Inc.	24	15	40	86	4-C	8030
Arcadia Inc.	26	16	44	93	4-C	8030
Filtrol Corporation	40	25	67	143	4-C	8030
Pacific Anchor Chemical	5	3	8	18	4-C	8030
Prudential Insurance	6	4	10	21	4-C	8030
Robertson Ready Mix	16	10	27	57	4-C	8030
Soco-Lynch Corp	6	4	10	21	4-C	8030
Baker Commodities	124	77	208	443	4-C	8040
GNB Batteries, Inc.	90	56	151	321	4-C	8050
REHRIG PACIFIC CO	11	7	18	39	4-C	8050
PACKAGING CO OF CAL	30	19	50	107	4-C	8070
Packaging Company of America	20	12	33	71	4-C	8070
The Clorox Company	64	40	107	229	4-C	8070
US NAMSUNG TEXTILE, INC	330	205	552	1,178	4-C	8070
West Coast Rendering	33	20	55	118	4-C	8070
Champion Packing Co.	380	236	636	1,357	4-C	8090
Coast Packing Co.	16	10	27	57	4-C	8090
LA Washrack Inc.	47	29	79	168	4-C	8090
Mayflower Industries	725	450	1,214	2,589	4-C	8090
Service Packing, DBA	78	48	131	279	4-C	8090
Service Packing, DBA	19	12	32	68	4-C	8090
Yonekyu USA Inc.	29	18	49	104	4-C 4-C	8090
AMCA Plastic	22	14	37	79	4-C	8100
American Pacific Rim Inc.	10	6	17	36	4-C 4-C	8100
LA Washrack	5	3	8	18	4-C	8100
Norris Company-Building 5	194	120	325	693	4-C 4-C	8100
Packaging Advantage Corp.	187	116	313	668	4-C	8100
Packers Investments	111	69	186	396	4-C 4-C	8100
Barksdale Controls	10	6	17	36	4-C 4-C	8108
Owens Illinois Inc. I	159	99	266	568	4-C 4-C	8108
Owens Illinois Inc. I	72	45	121	257	4-C 4-C	8108
PJK Inc.	11	7	18	39	4-C 4-C	8108
California By-Products Norris Industries	37 7	23	62 12	132	4-C 4-C	8110
		4		25		8110
Primo Corp	6	4	10	21	4-C	8112
Pacific Fabric Finishing	58	36	97	207	4-C	8120
Pacific Fabric Printers	104	64	174	371	4-C	8120
CKM Industries Inc.	13	8	22	46	4-C	8130
Downey Associates	44	27	74	157	4-C	8130
Southland Box Co.	5	3	8	18	4-C	8130

	Recycled Water Consumption (1)					
		I Average		Peak Hour (2)		
Customer	(AFY)	(gpm)	(gpm)	(gpm)	Phase	H20NET_ID
Sunlaw Coldgen Plant Cogen. Partn.	250	155	419	893	4-C	8130
Angelus Sanitary Can Co.	10	6	17	36	4-C	8140
City of Vernon Utility Dept.	13	8	22	46	4-C	8140
Light & Power Dept., City of Vernon	10	6	17	36	4-C	8140
Allied Feather & Down	11	7	18	39	4-C	8148
California Webbing	10	6	17	36	4-C	8148
Hollander Home Fashions Corp.	41	25	69	146	4-C	8148
Byron Jackson Pump	13	8	22	46	4-C	8150
City of Vernon Water Dept.	6	4	10	21	4-C	8150
Jackson, Byron Property	11	7	18	39	4-C	8150
Pabco Paper Products	200	124	335	714	4-C	8150
Santa Fe Pacific LLC	13	8	22	46	4-C	8150
Atlantic Research Corporation	13	8	22	46	4-C	9048
Norris Company	18	11	30	64	4-C	9048
Soto Industrial Development	6	4	10	21	4-C	9048
US Filter Recovery Services	91	56	152	325	4-C	9048
Ameripride Uniform Services	97	60	162	346	4-C	9050
Aluminum Company of America	447	277	748	1,596	4-C	9070
Modern Pattern & Foundry Co.	6	4	10	21	4-C	9070
All American Manufacturing Company	4	2	7	14	4-C	9090
Evergreen Industries Inc.	10	6	17	36	4-C	9090
KB Management Co	11	7	18	39	4-C	9090
LA Dye & Print Works Inc.	15	9	25	54	4-C	9090
LA Dye Works, Inc (Finish Div)	500	310	837	1,786	4-C	9090
Life Like Products Inc.	16	10	27	57	4-C	9090
Huxtable's	15	9	25	54	4-C	9092
LA Dye Works, Inc (Rainbow Div)	500	310	837	1,786	4-C	9092
Punch Press Products	1	1	2	4	4-C	9092
Container Corporation of America	300	186	502	1,071	4-C	9100
Container Corporation of America	31	19	52	111	4-C	9100
Reprocell	68	42	114	243	4-C	9100

Phase	Recommended Improvements	Maximum Flows	Comments
P1	2 Pumps at Rio Hondo		Area in Vinicnity of Los Neitos Park is a low pressure area.
	Santa Fe on from 6:00 to 21:00	Cerritos PS = 3800 gpm	Junction 6064 and 3055 drop to 30 psi. Upsizing local pipelines from 8" to 12" solves problem.
	Cerritos flow set to 4,000 gpm	Santa Fe PS = 7100 gpm	Junction 3310 consistently has pressures below 20 psi.
	Phase 2A pipeline constructed (24")		
	No Phase 2A customers		
P2	2 Pumps at Rio Honda	Rio Hondo PS = 14700 gpm	Area in Vinicnity of Los Neitos Park is a low pressure area. ooping Phase 2B pipeline will solve the problem.
	Santa Fe on from 6:00 to 21:00	Cerritos PS = 7100 gpm	Area in Vicinity of Compton Golf Course is a low pressure area. Upsizing local piplines from 6"/8" to 12" solves problem.
	Cerritos = 12,000 night/7,500 day	Santa Fe PS = 7100 gpm	
P3	No Additional Improvments	Rio Hondo PS = 14700 gpm	Area in Vicinity of Park Lawn Cementary and Griffith Elementary School have pressures between 35 and 40 psi.
		Cerritos PS = 7400 gpm	Area in Vicinity of new Montebello reservoir has low pressure.
		Santa Fe PS = 7100 gpm	Area in Vicinity of Dexter School and Founders Memorial Park has low pressure.
P4A	4 Pumps at Rio Hondo	Rio Hondo PS = 27700 gpm	Outlying high elevation areas of Whittier zone will require pressure boost.
	Santa Fe on from 6:00 to 21:00		Local pipelines within the Vernon zone are upsized (between 16" and 24") to meet minimum pressures
	Cerritos = 12,000 night/7,500 day	Santa Fe PS = 9000 gpm	Customers within the vicinity of Pabco Paper Products drop below 40 psi.
	New 2.0 MG Tank and Pump Station in Whittier Zone		
	New PRV (Pipe 6176) in Whittier Area		
	Gradient Valve, Check Valve or PRV (pipe 6174)		
	New 2.5 MG Reservoir and Pump Station in Vernon Zone		
	Pipeline from Rio Honda PS to Junction 8000 is 36"		
	Pipeline from Junction 8000 to Junction 8110 is 30"		

Phase 1 - Hour 0:00

ID	Demand (gpm)	Elevation (ft)	Grade (ft)	Pressure (psi)
1000	0	70	288	94.5
1010	0	74	287.96	92.75
1020	0	70	287.81	94.42
1030	0	83.5	287.29	88.34
1040	0	95.2	281.34	80.69
1050	63.36	80	280.81	87.05
1060	334.08	78	279.51	87.35
1070	0	95.4	287.16	83.13
1080	125.45	96.2	287.01	82.72
1090	0	103.8	287.26	79.53
1092	0	103	287.43	79.95
1094	0	102	287.36	80.36
1096	0	101	287.43	80.82
1098	50	105	287.14	78.96
1100	286.62	92	282.42	82.55
1110	63.36	96	282.2	80.72
1120	0	111.4	287.64	76.4
1130	125.11	115	274.49	69.14
1140	213.24	120	262.34	61.71
1150	0	113.4	287.68	75.55
1160	0	132	289.33	68.2
1170	0	130	289.7	69.23
1180	0	117.5	289.86	74.72
1190	316.8	69	276.44	89.92
1200	0	115.6	290.16	75.67
1202	67.85	111	290.34	77.74
1203	0	110	290.55	78.27
1204	0	118	290.97	74.98
1205	57.6	118	291.26	75.11
1210	0	116.8	291.97	75.94
1211	57.6	120.5	292.48	74.55
1220	296.06	121	294.9	75.39
1231	181.9	124	231.82	46.74
1232	57.6	125	226.6	44.04
1233	126.72	127	201.76	32.41
1234	288	127	196.14	29.97
1235	182.59	129	201.06	31.24
1240	57.6	117.8	304.34	80.87
1241	0	123	306.44	79.52
1250	0	127.4	312.86	80.4
1260	82.14	122.6	311.67	81.96
1270	0	132.4	318.52	80.68
1280	60.71	141.5	322.05	78.27
1285	629.92	138	320	78.9
1290	020.02	153.8	320.76	72.38
1300	0	147.2	309.76	70.47
1310	0	134	292.85	68.86

Phase 1 - Hour 0:00

ID	Demand (gpm)	Elevation (ft)	Grade (ft)	Pressure (psi)
1320	0	134	289.07	67.22
1330	97.92	86	265.68	77.89
1333	316.8	94	266.37	74.72
1334	0	96	263.56	72.64
1335	0	99	259.82	69.72
1336	60.48	105	249.71	62.73
1337	0	105	246.61	61.39
1338	962.24	108	241.73	57.97
1340	0	75.5	263.57	81.53
1341	0	96	261.7	71.83
1342	42.85	91	260.34	73.41
1343	89.28	91	260.28	73.38
1344	0	79	260.28	78.59
1345	0	77	260.28	79.45
1346	0	78		79.02
1347	0	94	261.02	72.4
1350	0	76.8	262.7	80.59
1360	115.2	78.2	260.2	78.9
1370	0	77.6	262.19	80.02
1380	0	77.2	260.49	79.45
1381	0	77.2	260.49	79.45
1390	0	66.8	260.49	83.96
1400	57.6	75.5	259.39	79.72
1410	728	74.2	256.94	79.22
1411	0	74.2	256.94	79.22
1420	172.8	127	191.62	28.01
1430	407.12	145	176.11	13.49
1440	42.85	144	176.02	13.88
1500	57.6	86	266.51	78.25
1502	0	90.5	276.97	80.84
1504	57.6	92	275.34	79.48
1506	57.6	89	270.66	78.75
1510	303.32	84.4		72.86
1520	0	88.3		77.25
1530	125.45	88.8	260.73	74.53
1540	57.6	88.8		73.5
1550	0	90.2	257.14	72.37
1560	89.28	91.8		68.31
1570	0	92.4		66.43
1580	174.84	92.4		65.32
1590	0	95.6	237.92	61.7
1595	345.95	97	234.67	59.68
1596	0	97	234.67	59.68
1600	0	89.5	279.9	82.54
1610	0	89.3		82.04
1620	57.6	89.5		79.87
1630	0	90	267.94	77.14

Phase 1 - Hour 0:00

ID	Demand (gpm)	Elevation (ft)	Grade (ft)	Pressure (psi)
1640	57.6	87.3	263.16	76.23
1641	155.52	89	261.36	74.72
1650	0	92	261.42	73.44
1660	69.12	96.6	260.58	71.09
1665	0	107	260.58	66.58
1670	157.13	91.3	260.25	73.24
1680	57.6	93	259.96	72.38
1690	0	86.6	200.63	49.43
1691	0	86.6	200.2	49.25
1693	0	86.6	584.08	215.66
1700	0	85.8	534.76	194.63
1710	0	81.8	427.42	149.83
1712	0	81	418.91	146.49
1714	107.14	77	411.34	144.94
1716	0	77	411.34	144.94
1720	121.88	79.2	417.8	146.78
1730	57.6	83.8	419.81	145.66
1740	129.25	81.4	411.41	143.06
1750	57.6	80.4	410.87	143.26
1755	182.13	76	409.08	144.39
1757	0	75	409.08	144.82
1758	0	75	625.08	238.46
2010	0	68.5	287.64	95
2020	0	66	286.99	95.8
2030	0	71	285.9	93.16
2040	57.6	71	285.81	93.12
2050	0	73.5	285.52	91.91
2060	0	72	284.99	92.33
2065	108.4	69	284.38	93.37
2070	0	75	283.9	90.56
2080	0	74.5	279.34	88.8
2090	189.04	75	274.63	86.54
2100	0	75.6	283.25	90.02
2110	0	77	283.07	89.33
2120	196.42	77	283.02	89.31
2130	57.6	70.4	282.77	92.06
2140	132.48	66.4	282.59	93.72
2150	204.02	62.8	282.53	95.25
2160	0	77	282.86	89.24
2170	241.92	76.5	282.72	89.4
2180	57.6	77.2	282.72	89.09
2190	0	77.8	282.85	88.89
2191	0	77.8	282.85	88.89
2200	57.6	73.5	282.66	90.67
2210	115.2	73.6	281.36	90.06
2220	149.76	73.4	281.19	90.08
2230	0	75	282.59	89.99

Phase 1 - Hour 0:00

ID	Demand (gpm)	Elevation (ft)	Grade (ft)	Pressure (psi)
2240	0	81	282.56	87.38
2245	57.6	79	282.62	88.27
2250	0	70.5	210.98	60.9
2255	0	74	237.97	71.08
2256	115.2	74	237.97	71.08
2260	57.6	71.8	200.2	55.66
2270	57.6	72.4	191.69	51.71
2280	307.58	72.8	186.45	49.27
2290	57.6	70	204.14	58.15
2300	0	64.2	204.14	60.66
2310	57.6	68	191.76	53.65
2320	144	66.6	188.99	53.05
2330	0	67.8	190.79	53.31
2340	115.2	75	190.5	50.07
2350	109.44	67	186.52	51.81
2360	107.14	84.8	282.71	85.8
2370	466.56	88.5	283.84	84.68
2380	0	94	291.34	85.55
2390	0	98	298.04	86.72
2400	57.6	100.5	299.64	86.33
2410	0	104.5	302.64	85.89
2420	207.36	102.8	289.39	80.89
2430	0	109.6	315.32	89.18
2440	57.6	113.6	328.63	93.21
2442	0	112	325.51	92.56
2444	0	112	351.32	103.75
2446	0	112	351.32	103.75
2447	0	112	351.32	103.75
2448	0	112	351.32	103.75
2450	0	114.8		96.35
2460	0	118.3	354.06	102.2
2463	0	118	345.29	98.53
2464	0	115	345.29	99.83
2465	0	116	345.3	99.4
2466	0	120	345.29	97.66
2467	0	120	345.29	97.66
2468	0	116	345.29	99.4
2469	0	130	345.29	93.33
2470	25	117.4	351.87	101.64
2471	0	115	345.29	99.83
2472	0	132.5	345.29	92.24
2473	21.43	119.6	345.29	97.84
2474	0	120	345.29	97.66
2476	0	120	345.29	97.66
2480	525.89	116.8	351.32	101.66
2487	0	94	291.34	85.55
2489	0	113.6	328.7	93.24

Phase 1 - Hour 0:00

ID	Demand (gpm)	Elevation (ft)	Grade (ft)	Pressure (psi)
2500	110.71	96.2	299.56	88.16
2501	0	96.2	299.56	88.16
3000	0	130	426.33	128.46
3001	0	130	321.55	83.04
3010	28.57	130	427.91	129.14
3012	115.2	138	416.35	120.67
3014	246.41	130	414.54	123.35
3016	0	137.6	414.54	120.05
3030	28.57	148.8	431.62	122.6
3040	92.9	156.8	435.18	120.68
3050	57.6	155	437.05	122.27
3055	37.2	153	436.85	123.05
3060	0	153.2	439.29	124.02
3070	57.14	152.7	442.71	125.72
3080	57.6	155.8	447.64	126.51
3090	0	158.8	450.42	126.42
3100	226.14	165.2	454.47	125.4
3105	138.24	167	444.88	120.46
3107	32.14	164	444.78	121.72
3109	85.71	200	465.14	114.94
3110	567.82	208.6	463.76	110.61
3113	0	187	468.68	122.11
3120	0	202.6	464.68	113.61
3125	57.6	215	464.33	108.08
3130	57.6	229.8	465.17	102.03
3140	0	222.2	465.74	105.58
3150	0	268.8	466.56	85.73
3160	0	203.2	467.53	114.59
3170	0	192.2	469.4	120.17
3180	0	185.6	469.38	123.02
3190	0	192.2	469.37	120.15
3200	28.57	203	469.36	115.47
3201	0	203	469.36	115.47
3210	89.28	184	469.2	123.63
3220	0	250	463.7	92.64
3230	0	259	460.95	87.55
3240	21.43	280	460.61	78.29
3250	221.88	245	408.79	71
3260	57.6	280	463.69	79.63
3300	2,142.72	300	466.24	72.06
3310	0	435	466.24	13.54
4000	0	83	282.72	86.58
4010	0	82.4	282.72	86.84
4020	69.12	81.8	280.35	86.07
4030	0	75.2	272.51	85.53
4040	307.12	75.2	259.39	79.84
4050	0	73.6	258.36	80.09

Phase 1 - Hour 0:00

ID	Demand (gpm)	Elevation (ft)	Grade (ft)	Pressure (psi)
4060	0	72	257.78	80.53
4070	154.25	71	257.02	80.64
4080	0	70	257.02	81.07
4090	118.31	90.2	288.95	86.16
4100	0	99.5	296.33	85.32
4110	357.12	100.6	296.01	84.71
4120	0	102.8	297.27	84.3
4125	0	110	296.36	80.79
4130	0	114	295.54	78.7
4135	0	118	295.54	76.96
4140	0	120	295.54	76.1
4150	57.6	125	294.52	73.49
4160	115.2	119	293.61	75.69
4170	0	119	599.88	208.46
5000	0	115	351.32	102.44
5008	0	117	351.32	101.58
5010	0	120	351.32	100.28
5020	0	127	379.29	109.37
5026	0	130	379.29	108.07
5030	0	126	351.32	97.68
5108	0	136	379.29	105.47
5110	0	136	379.29	105.47
5133	0	130	379.29	108.07
5134	0	155	408.87	110.05
5135	0	155	439.32	123.25
6052	0	185	468.16	122.75
6060	53.57	155.8	446.56	126.04
6062	0	155	436.98	122.24
6064	0	155	436.98	122.24
6066	0	100	283.29	79.46
6068	0	200	283.29	36.11
6070	0	180	283.29	44.78
6072	0	153.8	318.8	71.53
6075	0	180	283.29	44.78
6077	0	200	283.29	36.11
6079	0	118	295.54	76.96
6097	0	146	163.68	7.66
6099	0	146	163.68	7.66
6101	0	146	322.05	76.32
6105	0	100.5	129	12.35
6108	0	184	469.2	123.63
6110	0	100	599.64	216.6
6112	0	100	599.64	216.6
9000	64.28	100	599.72	216.63
9010	115.2	150	599.51	194.86
9020	0	155	599.4	192.65
9030	195.84	145	598.93	196.78

Phase 1 - Hour 0:00

ID	Demand (gpm)	Elevation (ft)	Grade (ft)	Pressure (psi)
10000	0	192.2	469.4	120.17
10002	0	74	288	92.77
10004	0	130	321.55	83.04
10010	0	184	468.68	123.41
10090	0	184	469.2	123.63
10100	0	180	465.82	123.9
10110	0	180	462.84	122.61
10120	0	170	458.49	125.06
10130	0	165	456.51	126.37
10140	0	160	453.46	127.22
10150	0	159	449.67	126.01
10155	0	160	446.81	124.33
10160	0	147	442.35	128.04

Phase 1 - Hour 7:00

ID	Demand (gpm)	Elevation (ft)	Grade (ft)	Pressure (psi)
1000	0	70	288	94.5
1010	0	74	287.96	92.75
1020	0	70	287.85	94.44
1030	99.36	83.5	284.61	87.18
1040	0	95.2	284.61	82.11
1050	0	80	284.61	88.7
1060	0	78	284.61	89.56
1070	43.2	95.4	283.37	81.48
1080	43.2	96.2	281.86	80.48
1090	130.69	103.8	280.51	76.61
1092	0	103	280.06	76.76
1094	0	102	280.23	77.26
1096	198.2	101	277.95	76.71
1098	42.85	105	280.06	75.89
1100	89.28	92	276.03	79.78
1110	246.41	96	273.39	76.9
1120	0	111.4	279.62	72.92
1130	0	115	278.59	70.91
1140	85.71	120	276.34	67.77
1150	0	113.4	279.56	72.03
1160	0	132	277.15	62.92
1170	0	130	276.61	63.55
1180	0	117.5	276.37	68.87
1190	0	69	276.37	89.89
1200	43.2	115.6	276.03	69.55
1202	0	111	275.14	71.16
1203	0	110	275.14	71.59
1204	0	118	275.14	68.12
1205	0	118	274.85	67.99
1210	0	116.8	274.13	68.2
1211	0	120.5	273.63	66.38
1220	0	121	271.32	65.16
1231	0	124	270.84	63.66
1232	0	125	270.79	63.2
1233	0	127	270.53	
1234	0	127	270.53	62.22
1235	0	129	270.53	61.35
1240	25	117.8	268.11	65.16
1241	0	123	267.43	62.61
1250	0	127.4	265.34	59.8
1260	0	122.6	265.34	61.88
1270	64.28	132.4	263.56	56.86
1280	71.42	141.5	258.85	50.87
1285	629.92	138	260.94	53.29
1290	0	153.8	258.26	45.28
1300	467.83	147.2	253.17	45.94
1310	57.6	134	248.99	49.85
1320	0	134	248.14	49.48
1330	0	86	242.56	67.87

Phase 1 - Hour 7:00

ID	Demand (gpm)	Elevation (ft)	Grade (ft)	Pressure (psi)
1333	0	94	243.04	64.61
1334	40.32	96	242.82	63.65
1335	0	99	242.55	62.23
1336	0	105	241.82	59.31
1337	0	105	241.56	59.2
1338	248	108	241.17	57.73
1340	43.2	75.5	240.82	71.66
1341	0	96	242.82	63.65
1342	0	91	242.82	65.81
1343	0	91	242.82	65.81
1344	0	79	242.82	71.02
1345	0	77	242.82	71.88
1346	0	78	242.82	71.45
1347	0	94	242.82	64.51
1350	0	76.8	240.16	70.82
1360		78.2		70.82
-	0		240.16	
1370	43.2	77.6	239.67	70.26
1380	0	77.2	238.19	69.79
1381	0	77.2	238.19	69.79
1390	0	66.8	238.19	74.3
1400	0	75.5	237.24	70.11
1410	728	74.2	234.78	69.61
1411	0	74.2	234.78	69.61
1420	104.08	127	270.16	62.06
1430	0	145	270.16	54.26
1440	0	144	270.16	54.69
1500	0	86	279.31	83.8
1502	21.43	90.5	280.36	82.3
1504	89.28	92	276.68	80.06
1506	0	89	279.75	82.69
1510	0	84.4	279.31	84.49
1520	82.08	88.3	278.43	82.42
1530	0	88.8	278.57	82.26
1540	0	88.8	278.15	82.08
1550	21.43	90.2	277.9	81.37
1560	0	91.8	276.52	80.08
1570	0	92.4	275.63	79.43
1580	239.64	92.4	275.02	79.17
1590	0	95.6	275.02	77.78
1595	0	97	275.02	77.17
1596	0	97	275.02	77.17
1600	86.4	89.5	280.93	82.98
1610	56.16	89.3	280.81	83.02
1620	0	89.5	280.53	82.81
1630	0	90	280.16	82.44
1640	0	87.3	280.16	83.61
1641	0	89	280.16	82.87
1650	0	92	279.55	81.3
1660	260.7	96.6	269.82	75.09

Phase 1 - Hour 7:00

ID	Demand (gpm)	Elevation (ft)	Grade (ft)	Pressure (psi)
1665		107	269.82	70.58
1670	0	91.3	279.55	81.61
1680	0	93	279.55	80.87
1690	0	86.6	279.55	83.65
1691	0	86.6	279.55	83.65
1693	0	86.6	740.89	283.63
1700	0	85.8	740.89	283.98
1710	0	81.8	740.89	285.71
1712	0	81	740.89	286.06
1714	0	77	740.89	287.8
1716	0	77	740.89	287.8
1720	0	79.2	740.89	286.84
1730	0	83.8	740.89	284.85
1740	0	81.4	740.89	285.89
1750	0	80.4	740.89	286.32
1755	0	76	740.89	288.23
1757	0	75	740.89	288.66
1758	0	75	956.89	382.3
2010	0	68.5	287.91	95.11
2020	0	66	288.15	96.3
2030	0	71	288.55	94.31
2040	0	71	288.55	94.31
2050	0	73.5	288.69	93.29
2060	0	72	288.9	94.03
2065	0	69	288.9	95.33
2070	0	75	289.37	92.93
2080	0	74.5	289.37	93.15
2090	0	75	289.37	92.93
2100	0	75.6	289.71	92.82
2110	0	77	289.81	92.25
2120	43.2	77	289.83	92.26
2130	43.2	70.4	289.82	95.12
2140	47.52	66.4	289.81	96.85
2150	0	62.8	289.81	98.41
2160	0	77	290.08	92.37
2170	0	76.5	290.08	92.59
2180	0	77.2	290.08	92.28
2190	0	77.8	290.1	92.03
2191	0	77.8	290.1	92.03
2200	43.2	73.5	290.61	94.12
2210	0	73.6	290.61	94.07
2220	0	73.4	290.61	94.16
2230	43.2	75	291.2	93.72
2240	43.2	81	291.49	91.25
2245	138.24	79	291.96	92.32
2250	107.14	70.5	283.44	92.31
2255	86.4	74	285.65	91.75
2256	00.4	74	285.88	91.85
2260	0	71.8	283.44	91.75
2200	U	11.0	200. 44	91.73

Phase 1 - Hour 7:00

ID	Demand (gpm)	Elevation (ft)	Grade (ft)	Pressure (psi)
2270	0	72.4	283.44	91.49
2280	0	72.8	283.44	91.31
2290	0	70	282.75	92.23
2300	139.97	64.2	274.65	91.23
2310	0	68	282.75	93.09
2320	0	66.6	282.75	93.7
2330	0	67.8	282.75	93.18
2340	0	75	282.75	90.06
2350	0	67	282.75	93.53
2360	0	84.8	292.6	
2370	43.2	88.5	295.87	90.08
2380		94		89.89 91.27
	107.14		304.54	
2390	107.14	98	312.28	92.89
2400	0	100.5	314.45	92.75
2410	0	104.5	317.58	92.37
2420	0	102.8	317.58	93.11
2430	51.78	109.6	325.52	93.6
2440	0	113.6	334.19	95.62
2442	0	112	332.16	95.44
2444	0	112	335.87	97.05
2446	0	112	335.87	97.05
2447	0	112	335.87	97.05
2448	507.11	112	335.87	97.05
2450	0	114.8	339.5	97.41
2460	0	118.3	353.4	101.92
2463	0	118	342.06	97.13
2464	725.76	115	340.3	97.67
2465	0	116	344.68	99.13
2466	0	120	342.06	96.26
2467	0	120	342.06	96.26
2468	0	116	342.06	98
2469	0	130	342.06	91.93
2470	0	117.4	350.98	101.26
2471	0	115	342.06	98.43
2472	0	132.5	342.06	90.84
2473	0	119.6	342.06	96.44
2474	0	120	342.06	96.26
2476	0	120	342.06	96.26
2480	75.34	116.8	350.32	101.23
2487	0	94	304.54	91.27
2489	0	113.6	334.23	95.64
2500	0	96.2	314.45	94.61
2501	0	96.2	314.45	94.61
3000	0	130	281.52	65.69
3001	25	130	281.52	65.68
3010	25	130	291.05	69.81
3012	0	138	291.05	66.35
3014	0	130	291.05	69.81
3016	0	137.6	291.05	66.52

Phase 1 - Hour 7:00

ID	Demand (gpm)	Elevation (ft)	Grade (ft)	Pressure (psi)
3030	0	148.8	303.13	66.9
3040	92.9	156.8	314.26	68.26
3050	249.98	155	319.81	71.45
3055	997.85	153	197.82	19.43
3060	0	153.2	334.85	78.75
3070	0	152.7	357.82	88.92
3080	0	155.8	388.77	100.99
3090	0	158.8	404.22	106.39
3100	0	165.2	426.7	113.36
3105	0	167	426.7	112.58
3107	0	164	426.7	113.88
3107	0	200	465.76	115.2
3110	0	208.6	461.92	109.81
3113	0	187	468.68	122.11
$\overline{}$	0	202.6		113.2
3120			463.73	
3125	0	215 229.8	463.05	107.53
3130	-		464.68	101.82
3140	159.84	222.2	465.76	105.58
3150	0	268.8	467.3	86.05
3160	0	203.2	468.02	114.8
3170	0	192.2	469.4	120.17
3180	0	185.6	469.38	123.02
3190	0	192.2	469.35	120.15
3200	53.57	203	469.32	115.45
3201	0	203	469.32	115.45
3210	0	184	469.21	123.64
3220	0	250	461.92	91.87
3230	0	259	461.92	87.96
3240	0	280	461.92	78.86
3250	0	245	461.92	94.03
3260	0	280	461.92	78.86
3300	0	300	467.3	72.53
3310	0	435	467.3	14
4000	43.2	83	292.71	90.91
4010	0	82.4	292.74	
4020	0	81.8	292.58	91.37
4030	60.48	75.2	291.87	93.93
4040	0	75.2	291.53	93.78
4050	0	73.6	291.32	94.38
4060	0	72	291.2	95.02
4070	0	71	291.05	95.39
4080	64.8	70	290.65	95.65
4090	0	90.2	304.34	92.83
4100	0	99.5	314.33	93.13
4110	0	100.6	314.33	92.65
4120	0	102.8	314.95	91.97
4125	0	110	314.75	88.76
4130	0	114	314.57	86.95
4135	0	118	313.91	84.93

Phase 1 - Hour 7:00

ID	Demand (gpm)	Elevation (ft)	Grade (ft)	Pressure (psi)
4140	221.41	120	313.18	83.74
4150	0	125	314.56	82.18
4160	0	119	314.56	84.78
4170	0	119	622.56	218.29
5000	0	115	350.32	102.01
5008	0	117	350.32	101.14
5010	0	120	350.32	99.84
5020	0	127	378.94	109.22
5026	0	130	378.94	107.91
5030	0	126	350.32	97.24
5108	0	136	378.94	105.31
5110	0	136	378.94	105.31
5133	0	130	378.94	107.91
5134	0	155		110.05
			408.87	
5135	0	155 185	438.97	123.1
6052	0	155.8	468.16	122.75
6060			388.77	100.99 44.55
6062	0 482.11	155	257.77 226.1	
6064		155	246.84	30.82
6066	0	100		63.66
6068	0	200	246.84	20.31
6070	0	180	246.84	28.98
6072	0	153.8	257.35	44.89
6075	0	180	246.84	28.98
6077	0	200	246.84	20.31
6079	0	118	313.91	84.93
6097	0	146	158.3	5.33
6099	0	146	158.47	5.41
6101	0	146	257.11	48.16
6105	0	100.5	129	12.35
6108	0	184	469.21	123.64
6110	0	100	622.55	226.53
6112	0	100	622.55	226.53
9000	0	100	622.55	226.53
9010	0	150		
9020	21.43	155	622.55	202.68
9030	0	145	622.55	207.02
10000	0	192.2	469.4	120.17
10002	0	74	288	92.77
10004	0	130	281.52	65.69
10010	0	184	468.68	123.41
10090	0	184	469.21	123.64
10100	0	180	465.79	123.89
10110	0	180	462.77	122.58
10120	0	170	458.36	125.01
10130	0	165	456.36	126.31
10140	0	160	453.28	127.14
10150	0	159	449.45	125.91
10155	0	160	446.55	124.22

Phase 1 - Hour 7:00

ID	Demand (gpm)	Elevation (ft)	Grade (ft)	Pressure (psi)
10160	0	147	442.04	127.9

Phase 2 - Hour 0:00

ID	Demand (gpm)	Elevation (ft)	Grade (ft)	Pressure (psi)
1000	0	70	288	94.5
1010	0	74	287.86	92.71
1020	0	70	287.38	94.23
1030	0	83.5	286.86	88.16
1040	0	95.2	280.92	80.51
1050	63.36	80	280.39	86.87
1060	334.08	78	279.08	87.17
1070	0	95.4	286.74	82.95
1080	125.45	96.2	286.59	82.54
1090	0	103.8	286.85	79.35
1092	0	103	287.03	79.78
1094	0	102	286.96	80.18
1096	0	101	287.03	80.64
1098	50	105	286.73	78.78
1100	286.62	92	282.01	82.37
1110	63.36	96	281.79	80.54
1120	00.00	111.4	287.24	76.22
1130	125.11	115	274.08	68.96
1140	213.24	120	261.94	61.53
1150	0	113.4	287.28	75.38
1160	0	132	288.96	68.04
1170	0	130	289.33	69.07
1180	0	117.5	289.5	74.56
1190	316.8	69	276.07	89.77
1200	0	115.6	289.8	75.52
1202	67.85	111	289.99	77.59
1203	07.03	110	290.2	78.12
1204	0	118	290.62	74.83
1205	57.6	118	290.91	74.96
1210	0	116.8	291.64	75.79
1211	57.6	120.5	292.15	74.41
1220	296.06	120.5	294.61	75.26
1231	181.9	124	231.53	46.62
1232	57.6	125	226.31	43.92
1233	126.72	127	201.47	32.28
1234	288	127	195.85	29.85
1235	182.59	129	200.76	31.11
1240	57.6	117.8	304.13	80.77
1241	0	123	306.24	79.44
1250	0	127.4	312.72	80.34
1260	82.14	122.6	311.52	81.9
1270	02.14	132.4	318.42	80.64
1280	60.71	141.5	321.95	78.23
1285	629.92	138	319.9	78.85
1290	029.92	153.8	320.66	72.34
1300	0	147.2	309.67	70.43
1310	0	134	292.76	68.82
1320	0	134	288.97	67.18
1330	97.92	86		77.85
1330	97.92	80	265.58	77.85

Phase 2 - Hour 0:00

ID	Demand (gpm)	Elevation (ft)	Grade (ft)	Pressure (psi)
1333	316.8	94	266.27	74.68
1334	0	96	263.46	72.59
1335	0	99	259.73	69.67
1336	60.48	105	249.61	62.69
1337	0	105	246.52	61.35
1338	962.24	108	241.63	57.93
1340	0	75.5	263.48	81.49
1341	0	96	261.6	71.79
1342	42.85	91	260.25	73.37
1343	89.28	91	260.19	73.34
1344	0	79	260.19	78.54
1345	0	77	260.19	79.41
1346	0	78	260.19	78.98
1347	0	94	260.93	72.36
1350	0	76.8	262.6	80.54
1360	115.2	78.2	260.1	78.85
1370	0	77.6	262.09	79.98
1380	0	77.2	260.39	79.41
1381	0	77.2	260.39	79.41
1390	0	66.8	260.39	83.92
1400	57.6	75.5	259.29	79.67
1410	728	74.2	256.84	79.17
1411	0	74.2	256.84	79.17
1420	172.8	127	191.32	27.88
1430	407.12	145	175.82	13.36
1440	42.85	144	175.73	13.75
1500	57.6	86	266.09	78.07
1502	0	90.5	276.56	80.66
1502	57.6	92	274.92	79.3
1504	57.6	89	270.24	78.57
1510	303.32	84.4	252.05	72.68
1520	0	88.3	266.09	77.07
1530	125.45	88.8	260.31	74.35
1540	57.6	88.8	257.93	73.32
1550	07.0	90.2	256.72	72.19
1560	89.28	91.8	248.96	68.13
1570	0	92.4	245.23	66.25
1580	174.84	92.4	242.67	65.14
1590	0	95.6	237.51	61.52
1595	345.95	93.0	234.26	59.5
1596	045.95	97	234.26	59.5
1600	0	89.5	279.48	82.36
1610	0	89.3	278.12	81.86
1620	57.6	89.5	273.34	79.69
1630	0	90	267.52	76.96
1640	57.6	87.3	262.74	76.05
1641	155.52	89	260.94	74.54
				73.26
1650 1660	0 69.12	92 96.6	261 260.17	

Phase 2 - Hour 0:00

ID	Demand (gpm)	Elevation (ft)	Grade (ft)	Pressure (psi)
1665	0	107	260.17	66.4
1670	157.13	91.3	259.84	73.06
1680	57.6	93	259.54	72.2
1690	0	86.6	200.21	49.25
1691	0	86.6	199.78	49.07
1693	0	86.6	583.66	215.48
1700	0	85.8	534.35	194.45
1710	0	81.8	427	149.65
1712	0	81	418.5	146.31
1714	107.14	77	410.92	144.76
1716	0	77	410.92	144.76
1720	121.88	79.2	417.38	146.6
1730	57.6	83.8	419.4	145.48
1740	129.25	81.4	410.99	142.88
1750	57.6	80.4	410.45	143.08
1755	182.13	76	408.66	144.21
1757	0	75	408.66	144.64
1758	0	75	624.66	238.28
2010	0	68.5	286.33	94.43
2020	0	66	282.3	93.76
2030	0	71	275.57	88.68
2040	57.6	71	275.49	88.64
2050	0	73.5	273.15	86.55
2060	0	73.3	269.78	85.74
2065	108.4	69	269.17	86.77
2070	0	75	262.34	81.21
2080	0	74.5	257.78	79.45
2090	189.04	75	253.07	77.19
2100	0	75.6	257.22	78.73
2110	0	77.0	255.85	77.53
2120	196.42	77	255.45	77.36
2130	57.6	70.4	255.19	80.11
2140	132.48	66.4	255.02	81.77
2150	204.02	62.8	254.96	83.3
2160	0		253.13	76.35
2170	241.92	76.5	252.99	76.51
2180	57.6	77.2	252.99	76.2
2190	0	77.8	252.95	75.93
2191	0	77.8	252.95	75.93
2200	57.6	73.5	248.64	75.92
2210	115.2	73.6	247.33	75.31
2220	149.76	73.4	247.16	75.33
2230	0	75.4	244.66	73.55
2240	0	81	242.76	70.12
2245	57.6	79	242.70	70.12
2250	0	70.5	171.18	43.65
2255	0	70.5	198.17	53.83
2256	115.2	74	198.17	53.83
2260	57.6	71.8	160.4	
2200	0.70	/ 1.8	100.4	38.41

Phase 2 - Hour 0:00

ID	Demand (gpm)	Elevation (ft)	Grade (ft)	Pressure (psi)
2270	57.6	72.4	151.89	34.46
2280	307.58	72.8	146.65	32.01
2290	57.6	70	164.33	40.89
2300	0	64.2	164.33	43.41
2310	57.6	68	151.96	36.4
2320	144	66.6	149.18	35.8
2330	0	67.8	150.98	36.06
2340	115.2	75	150.7	32.81
2350	109.44	67	146.72	34.56
2360	107.14	84.8	240.48	67.49
2370	466.56	88.5	236.11	63.99
2380	0	94	231.05	59.41
2390	0	98	226.53	55.72
2400	57.6	100.5	225.45	54.16
2410	0	104.5	229.66	54.26
2420	207.36	102.8	216.41	49.25
2430	0	109.6	235.82	54.71
2440	57.6	113.6	242.27	55.78
2442	0	112	240.76	55.82
2444	0	112	254.02	61.57
2446	0	112	254.02	61.57
2447	0	112	254.02	61.57
2448	0	112	254.02	61.57
2450	0	114.8	246.43	57.06
2460	0	118.3	256.76	60.02
2463	0	118	249.14	56.85
2464	0	115	249.14	58.15
2465	0	116	250.49	58.3
2466	0	120	236.87	50.66
2467	0	120	235.95	50.26
2468	0	116	248.23	57.32
2469	0	130	225.96	41.6
2470	25	117.4	254.57	59.46
2471	0	117.4	248.23	57.76
2472	307.12	132.5		
2473	21.43	119.6	247.45	55.42
2474	107.14	120	235.91	50.25
2476	71.42	120	236.86	50.25
2480	525.89	116.8	254.02	59.49
2487	0	94	231.05	59.41
2489	0	113.6	242.31	55.79
2500	110.71	96.2	199.09	44.6
2501	2,310.57	96.2	199.09	43.95
3000	2,310.57	130	359.51	99.49
3000	0			
		130	321.55	83.04
3010	28.57	130	361.14	100.2
3012	115.2	138	349.58	91.72
3014	246.41	130	347.77	94.4
3016	0	137.6	347.77	91.11

Phase 2 - Hour 0:00

ID	Demand (gpm)	Elevation (ft)	Grade (ft)	Pressure (psi)
3030	28.57	148.8	364.94	93.7
3040	92.9	156.8	368.58	91.81
3050	57.6	155	370.49	93.42
3055	37.2	153	370.29	94.19
3060	0	153.2	372.78	95.19
3070	57.14	152.7	376.27	96.92
3080	57.6	155.8	381.29	97.75
3090	07.0	158.8	384.12	97.68
3100	226.14	165.2	388.25	96.69
3105	138.24	167	378.66	91.75
3107	32.14	164	378.55	93.01
3109	85.71	200	399.07	86.3
3110	567.82	208.6	397.68	81.96
3113	0	187	400.06	92.36
3120	0	202.6	398.6	84.97
3125	57.6	215	398.25	79.44
3130	57.6	229.8	399.09	73.39
3140	0	222.2	399.67	76.94
3150	0	268.8	400.5	57.09
3160	0	203.2	401.48	85.95
3170	0	192.2	403.36	91.54
3180	0	185.6	403.26	94.36
3190	0	192.2	401.04	90.53
3200	28.57	203	398.54	84.77
3201	535.68	203	398.44	84.72
3210	89.28	184	402.44	94.69
3220	03.20	250	397.61	63.99
3230	0	259	394.86	58.9
3240	21.43	280	394.52	49.65
3250	221.88	245	342.7	42.35
3260	57.6	280	397.61	50.98
3300	2,142.72	300	400.18	43.43
3310	0	435	400.18	-15.1
4000	0	83	240.21	68.15
4010	0	82.4	240.13	
4020	69.12	81.8	237.77	67.61
4030	03.12	75.2	229.92	67.07
4040	307.12	75.2	216.8	61.38
4050	0	73.6	215.77	61.63
4060	0	73.0	215.19	62.07
4070	154.25	72	214.43	62.18
4080	154.25	71	214.43	62.61
4090	118.31	90.2	233.38	62.07
4100	0	99.5	229.36	56.29
4110	357.12	100.6	229.05	55.68
4120	0	100.8	229.03	54.85
4125	0	102.8	228.41	51.33
4130	0	114	227.59	49.24
	0		227.59	
4135	Ü	118	221.59	47.51

Phase 2 - Hour 0:00

ID	Demand (gpm)	Elevation (ft)	Grade (ft)	Pressure (psi)
4140	0	120	227.59	46.64
4150	57.6	125	226.57	44.03
4160	115.2	119	225.67	46.24
4170	0	119	531.93	179.01
5000	0	115	254.02	60.27
5008	0	117	254.02	59.4
5010	0	120	254.02	58.1
5020	0	127	254.67	55.35
5026	203.56	130	258.43	55.67
5030	0	126	254.02	55.5
5108	332.12	136	230.42	40.93
5110	0	136	230.42	40.93
5133	0	130	275.78	63.2
5134	0	155	305.35	65.18
5135	0	155	305.35	65.18
6052	0	185	397.7	92.21
6060	53.57	155.8	380.21	97.28
6062	0	155	370.42	93.39
6064	0	155	370.42	93.39
6066	0	100	283.19	79.41
6068	0	200	283.19	36.06
6070	0	180	283.19	44.73
6072	0	153.8	318.71	71.49
6075	0	180	283.19	44.73
6077	0	200	283.19	36.06
6079	0	118	227.59	47.51
6097	0	146	163.67	7.66
6099	0	146	163.67	7.66
6101	0	146	321.95	76.28
6105	0	100.5	129	12.35
6108	0	184	402.44	94.69
6110	0	100	531.7	187.14
6112	0	100	531.7	187.14
9000	64.28	100	531.77	187.17
9010	115.2		531.57	
9020	0	155	531.46	163.19
9030	195.84	145	530.98	167.32
10000	0	192.2	469.4	120.17
10002	0	74	288	92.77
10004	0	130	321.55	83.04
10010	42.85	184	399.97	93.62
10090	50	184	402.44	94.69
10100	53.57	180	387.04	89.75
10110	122.02	180	373.62	83.94
10120	139.28	170	354.53	79.99
10130	71.42	165	346.13	78.52
10131	0	166	343.47	76.93
10132	17.86	168	343.45	76.06
10133	253.56	163	337.76	75.76

Phase 2 - Hour 0:00

ID	Demand (gpm)	Elevation (ft)	Grade (ft)	Pressure (psi)
10134	0	157	334.81	77.08
10135	217.84	157	333.73	76.61
10136	0	151	333.44	79.09
10137	0	149	332.69	79.63
10138	53.57	146	332.62	80.9
10139	221.41	146	332.32	80.77
10140	0	160	335.67	76.15
10141	0	147	332.3	80.33
10142	53.57	146	332.22	80.72
10143	0	138	332.3	84.23
10144	0	147	332.44	80.39
10150	0	159	322.69	70.96
10155	3,571.20	160	312.87	66.27
10160	17.86	147	308.38	69.96
10180	17.86	151	333.09	78.93
10200	0	163	337.52	75.65
10202	0	163	337.32	75.57

Phase 2 - Hour 7:00

ID	Demand (gpm)	Elevation (ft)	Grade (ft)	Pressure (psi)
1000	0	70	288	94.5
1010	0	74	287.92	92.73
1020	0	70	287.63	94.34
1030	99.36	83.5	283.58	86.74
1040	0	95.2	283.58	81.66
1050	0	80	283.58	88.25
1060	0	78	283.58	89.12
1070	43.2	95.4	282.02	80.9
1080	43.2	96.2	280.12	79.73
1090	130.69	103.8	278.79	75.86
1092	0	103	278.34	76.01
1094	0	102	278.51	76.52
1096	198.2	101	276.23	75.96
1098	42.85	105	278.34	75.14
1100	89.28	92	274.31	79.03
1110	246.41	96	271.66	76.15
1120	0	111.4	277.91	72.18
1130	0	115	276.87	70.17
1140	85.71	120	274.62	67.03
1150	0	113.4	277.84	71.28
1160	0	132	275.46	62.19
1170	0	130	274.92	62.82
1180	0	117.5	274.69	68.14
1190	0	69	274.69	89.16
1200	43.2	115.6	274.35	68.82
1202	0	111	273.48	70.43
1203	0	110	273.48	70.87
1204	0	118	273.48	67.4
1205	0	118	273.18	67.27
1210	0	116.8	272.48	67.49
1211	0	120.5	271.98	65.67
1220	0	121	269.69	64.46
1231	0	124	269.21	62.95
1232	0	125	269.16	62.49
1233	0	127	268.9	61.51
1234	0	127	268.9	61.51
1235	0	129	268.9	60.65
1240	25	117.8	266.52	64.47
1241	0	123	265.84	61.92
1250	0	127.4	263.78	59.12
1260	0	122.6	263.78	61.2
1270	64.28	132.4	262.02	56.19
1280	71.42	141.5	257.31	50.2
1285	629.92	138	259.4	52.62
1290	0	153.8	256.72	44.61
1300	467.83	147.2	251.63	45.27
1310	57.6	134	247.45	49.18
1320	0	134	246.6	48.81
1330	0	86	241.02	67.2

Phase 2 - Hour 7:00

ID	Demand (gpm)	Elevation (ft)	Grade (ft)	Pressure (psi)
1333	0	94	241.5	63.94
1334	40.32	96	241.28	62.98
1335	0	99	241.01	61.56
1336	0	105	240.27	58.64
1337	0	105	240.02	58.53
1338	248	108	239.63	57.06
1340	43.2	75.5	239.28	71
1341	0	96	241.28	62.98
1342	0	91	241.28	65.15
1343	0	91	241.28	65.15
1344	0	79	241.28	70.35
1345	0	77	241.28	71.22
1346	0	78	241.28	70.78
1347	0	94	241.28	63.85
1350	0	76.8	238.62	70.15
1360	0	78.2	238.62	69.54
1370	43.2	77.6	238.13	69.59
1380	45.2	77.2	236.65	69.12
1381	0	77.2	236.65	69.12
1390	0	66.8	236.65	73.63
1400	0	75.5	235.7	69.44
1410	728	74.2	233.24	68.94
1411				
	0 104.08	74.2	233.24	68.94
1420	_	127	268.53	61.35
1430	0	145 144	268.53	53.55
1440	0		268.53	53.98
1500	21.43	86	266.64	78.31
1502	89.28	90.5 92	273.23	79.21
1504			269.55	76.97
1506	0	89	269.39	78.2
1510	0 00 00	84.4	266.64	79
1520	82.08	88.3	265.76	76.93
1530	0	88.8	260.16	74.29
1540	0	88.8	256.5	72.7
1550		90.2	254.3	71.14
1560	0	91.8	240.83	64.6
1570	0	92.4	232.15	60.58
1580	239.64	92.4	226.21	58
1590	0	95.6	212.69	50.76
1595	0	97	204.17	46.46
1596	582.11	97	203.32	46.09
1600	86.4	89.5	279.19	82.23
1610	56.16	89.3	279.08	82.27
1620	0	89.5	278.8	82.06
1630	0	90	278.43	81.68
1640	0	87.3	278.43	82.85
1641	0	89	278.43	82.12
1650	0	92	277.82	80.55
1660	260.7	96.6	268.09	74.34

Phase 2 - Hour 7:00

ID	Demand (gpm)	Elevation (ft)	Grade (ft)	Pressure (psi)
1665	0	107	268.09	69.83
1670	0	91.3	277.82	80.86
1680	0	93	277.82	80.12
1690	0	86.6	277.82	82.89
1691	0	86.6	277.82	82.89
1693	0	86.6	739.15	282.88
1700	0	85.8	739.15	283.23
1710	0	81.8	739.15	284.96
1712	0	81	739.15	285.31
1714	0	77	739.15	287.04
1716	0	77	739.15	287.04
1720	0	79.2	739.15	286.09
1730	0	83.8	739.15	284.1
1740	0	81.4	739.15	285.14
1750	0	80.4	739.15	285.57
1755	0	76	739.15	287.48
1757	0	75	739.15	287.91
1758	0	75	955.15	381.55
2010	0	68.5	287.63	94.99
2020	0	66	287.62	96.07
2030	0	71	287.6	93.9
2040	0	71	287.6	93.9
2050	0	73.5	287.59	92.81
2060	0	72	287.58	93.46
2065	0	69	287.58	94.76
2070	0	75	287.56	92.14
2080	0	74.5	287.56	92.36
2090	0	75	287.56	92.14
2100	0	75.6	287.54	91.88
2110	0	77	287.54	91.27
2120	43.2	77	287.54	91.27
2130	43.2	70.4	287.52	94.12
2140	47.52	66.4	287.52	95.85
2150	0	62.8	287.52	97.41
2160	0	77	287.54	91.27
2170	0	76.5	287.54	91.48
2180	0	77.2	287.54	91.18
2190	0	77.8	287.54	90.92
2191	1,071.36	77.8	287.52	90.91
2200	43.2	73.5	287.84	92.92
2210	0	73.6	287.84	92.87
2220	0	73.4	287.84	92.96
2230	43.2	75	288.2	92.42
2240	43.2	81	288.39	89.9
2245	138.24	79	288.71	90.91
2250	107.14	70.5	280.33	90.96
2255	86.4	74	282.54	90.4
2256	0	74	282.77	90.5
2260	0	71.8	280.33	90.4

Phase 2 - Hour 7:00

ID	Demand (gpm)	Elevation (ft)	Grade (ft)	Pressure (psi)
2270	0	72.4	280.33	90.14
2280	0	72.8	280.33	89.96
2290	0	70	279.64	90.88
2300	139.97	64.2	271.54	89.88
2310	0	68	279.64	91.75
2320	0	66.6	279.64	92.35
2330	0	67.8	279.64	91.83
2340	0	75	279.64	88.71
2350	0	67	279.64	92.18
2360	0	84.8	289.17	88.59
2370	43.2	88.5	291.7	88.09
2380	0	94	298.47	88.64
2390	107.14	98	304.52	89.53
2400	0	100.5	306.25	89.19
2410	0	104.5	308.75	88.54
2420	0	104.3	308.75	89.28
2430	51.78	102.6	317.72	90.22
2440	_	113.6	327.47	92.71
2442	0	113.0		
-		112	325.19	92.42
2444	0		331.32	95.08
2446	0	112	331.32	95.08
2447	0	112	331.32	95.08
2448	507.11	112	331.32	95.08
2450	0	114.8	333.45	94.78
2460	0	118.3	348.86	99.95
2463	0	118	336.67	94.79
2464	725.76	115	334.91	95.33
2465	0	116	339.29	96.8
2466	0	120	336.67	93.93
2467	0	120	336.67	93.93
2468	0	116	336.67	95.66
2469	0	130	336.67	89.59
2470	0	117.4	346.44	99.29
2471	0	115	336.67	96.09
2472	0	132.5	336.67	88.51
2473	0	119.6	336.67	94.1
2474	0	120	336.67	93.93
2476	0	120	336.67	93.93
2480	75.34	116.8	345.77	99.26
2487	0	94	298.47	88.64
2489	0	113.6	327.52	92.73
2500	0	96.2	306.25	91.06
2501	0	96.2	306.25	91.06
3000	0	130	280.18	65.1
3001	25	130	280.18	65.1
3010	25	130	289.81	69.28
3012	0	138	289.81	65.81
3014	0	130	289.81	69.28
3016	0	137.6	289.81	65.98

Phase 2 - Hour 7:00

ID	Demand (gpm)	Elevation (ft)	Grade (ft)	Pressure (psi)
3030	0	148.8	302.02	66.42
3040	92.9	156.8	313.27	67.83
3050	249.98	155	318.88	71.04
3055	997.85	153	196.88	19.02
3060	0	153.2	334.01	78.38
3070	0	152.7	357.12	88.62
3080	0	155.8	388.27	100.78
3090	0	158.8	403.81	106.21
3100	0	165.2	426.44	113.25
3105	0	167	426.44	112.47
3107	0	164	426.44	113.77
3109	0	200	465.73	115.2
3110	0	208.6	461.87	109.79
3113	0	187	468.28	121.94
3120	0	202.6	463.69	113.18
3125	0	215	463.02	107.51
3130	0	229.8	464.65	101.81
3140	159.84	222.2	465.73	105.57
3150	_			
$\overline{}$	0	268.8 203.2	467.29	86.05
3160	0		468.01	114.8
3170	0	192.2	469.4	120.17
3180	0	185.6	469.37	123.01
3190	0	192.2	469.34	120.14
3200	53.57	203	469.31	115.45
3201	0	203	469.31	115.45
3210	0	184	469.09	123.59
3220	0	250	461.87	91.85
3230	0	259	461.87	87.94
3240	0	280	461.87	78.84
3250	0	245	461.87	94.01
3260	0	280	461.87	78.84
3300	0	300	467.29	72.52
3310	0	435	467.29	14
4000	43.2	83	289.23	89.4
4010	0	82.4	289.26	89.67
4020	0	81.8	289.09	89.86
4030	60.48	75.2	288.39	92.42
4040	0	75.2	288.04	92.27
4050	0	73.6	287.83	92.87
4060	0	72	287.72	93.51
4070	0	71	287.57	93.88
4080	64.8	70	287.16	94.14
4090	0	90.2	297.26	89.76
4100	0	99.5	304.15	88.72
4110	0	100.6	304.15	88.24
4120	0	102.8	304.58	87.47
4125	0	110	303.06	83.69
4130	0	114	301.7	81.37
4135	0	118	296.15	77.23

Phase 2 - Hour 7:00

ID	Demand (gpm)	Elevation (ft)	Grade (ft)	Pressure (psi)
4140	221.41	120	295.42	76.05
4150	0	125	301.69	76.6
4160	0	119	301.69	79.2
4170	0	119	609.69	212.71
5000	0	115	345.77	100.04
5008	0	117	345.77	99.17
5010	0	120	345.77	97.87
5020	0	127	376.49	108.15
5026	0	130	376.49	106.85
5030	0	126	345.77	95.27
5108	0	136	376.49	104.25
5110	0	136	376.49	104.25
5133	0	130	376.49	106.85
5134	0	155	408.87	110.05
5135	146.42	155	425.73	117.36
6052	0	185	467.48	122.45
6060	0	155.8	388.27	100.78
6062	0	155.5	256.84	44.15
6064	482.11	155	225.16	30.42
6066	702.11	100	245.3	62.99
6068	0	200	245.3	19.64
6070	0	180	245.3	28.31
6072	0	153.8	255.81	44.22
	0	180	245.3	
6075	0			28.31
6077	478.54	200 118	245.3	19.64 77.14
6079		146	295.95	5.33
6097	0		158.29	
6099	0	146	158.47	5.4
6101	0	146	255.56	47.5
6105	00.00	100.5	129	12.35
6108	99.99	184	469.09	123.59
6110	0	100	609.68	220.95
6112	0	100	609.68	220.95
9000	0	100	609.68	220.95
9010	0	150		
9020	21.43	155	609.68	197.1
9030	0	145	609.68	201.44
10000	0	192.2	469.4	120.17
10002	0	74	288	92.77
10004	0	130	280.18	65.1
10010	0	184	468.28	123.24
10090	0	184	469.09	123.59
10100	0	180	463.84	123.04
10110	14.88	180	459.2	121.03
10120	0	170	452.46	122.45
10130	0	165	449.4	123.29
10131	0	166	449.39	122.85
10132	0	168	449.39	121.98
10133	0	163	449.38	124.15

Phase 2 - Hour 7:00

ID	Demand (gpm)	Elevation (ft)	Grade (ft)	Pressure (psi)
10134	0	157	449.37	126.74
10135	0	157	449.37	126.74
10136	0	151	449.35	129.33
10137	0	149	449.34	130.2
10138	0	146	449.34	131.5
10139	0	146	449.33	131.49
10140	0	160	444.74	123.44
10141	0	147	449.32	131.06
10142	0	146	449.32	131.49
10143	32.14	138	449.31	134.95
10144	0	147	449.33	131.06
10150	357.12	159	438.96	121.36
10155	0	160	435.17	119.29
10160	282.12	147	429.28	122.37
10180	0	151	449.34	129.33
10200	0	163	449.38	124.15
10202	0	163	449.38	124.14

Phase 3 - Hour 0:00

ID	Demand (gpm)	Elevation (ft)	Grade (ft)	Pressure (psi)
1000	0	70	288	94.5
1010	0	74	287.85	92.7
1020	0	70	287.35	94.22
1030	0	83.5	286.84	88.15
1040	0	95.2	280.89	80.5
1050	63.36	80	280.36	86.85
1060	334.08	78	279.05	87.16
1070	0	95.4	286.71	82.93
1080	125.45	96.2	286.56	82.52
1090	0	103.8	286.82	79.34
1092	0	103	287	79.76
1094	0	102	286.93	80.17
1096	0	101	287	80.63
1098	50	105	286.7	78.77
1100	286.62	92	281.98	82.36
1110	63.36	96	281.77	80.53
1120	00.00	111.4	287.21	76.21
1130	125.11	115	274.06	68.95
1140	213.24	120	261.91	61.52
1150	0	113.4	287.25	75.37
1160	0	132	288.93	68.03
1170	0	130	289.31	69.06
1180	0	117.5	289.47	74.55
1190	316.8	69	276.05	89.76
1200	0	115.6	289.78	75.51
1202	67.85	111	289.97	77.58
1203	07.03	110	290.18	78.11
1204	0	118	290.6	74.82
1205	57.6	118	290.89	74.95
1210	0	116.8	291.62	75.78
1211	57.6	120.5	292.13	74.4
1220	296.06	120.5	294.59	75.25
1231	181.9	124	231.51	46.61
1232	57.6	125	226.29	43.91
1233	126.72	127	201.45	32.27
1234	288	127	195.83	29.84
1235	182.59	129	200.74	31.1
1240	57.6	117.8	304.11	80.77
1241	0	123	306.23	79.43
1250	0	127.4	312.71	80.33
1260	82.14	127.4	311.51	81.89
1270	02.14	132.4	318.41	80.64
1280	60.71	141.5	321.95	78.22
1285	629.92	138	319.89	78.85
1290	029.92	153.8	320.66	72.33
1300	0	147.2	309.66	70.43
1310	0	134	292.75	68.82
1320	0	134	288.97	67.18
1330	97.92	86		77.85
1330	91.92	80	265.58	77.85

Phase 3 - Hour 0:00

ID	Demand (gpm)	Elevation (ft)	Grade (ft)	Pressure (psi)
1333	316.8	94	266.27	74.68
1334	0	96	263.45	72.59
1335	0	99	259.72	69.67
1336	60.48	105	249.6	62.69
1337	0	105	246.51	61.35
1338	962.24	108	241.63	57.93
1340	0	75.5	263.47	81.49
1341	0	96	261.59	71.78
1342	42.85	91	260.24	73.37
1343	89.28	91	260.18	73.34
1344	09.20	79	260.18	78.54
1345	0	79	260.18	79.41
1346	0	78	260.18	78.97
1347		94		
1350	0	76.8	260.92 262.59	72.36
$\overline{}$	115.2		262.59	80.54
1360 1370	115.2	78.2 77.6		78.85
			262.08	79.97
1380	0	77.2	260.38	79.41
1381	0	77.2	260.38	79.41
1390	0	66.8	260.38	83.92
1400	57.6	75.5	259.29	79.67
1410	728	74.2	256.83	79.17
1411	0	74.2	256.83	79.17
1420	172.8	127	191.3	27.88
1430	407.12	145	175.8	13.35
1440	42.85	144	175.71	13.75
1500	57.6	86	266.06	78.06
1502	0	90.5	276.53	80.64
1504	57.6	92	274.89	79.28
1506	57.6	89	270.21	78.56
1510	303.32	84.4	252.03	72.67
1520	0	88.3	266.06	77.06
1530	125.45	88.8	260.28	74.34
1540	57.6	88.8	257.91	73.31
1550	0	90.2	256.69	
1560	89.28	91.8	248.93	68.12
1570	0	92.4	245.2	66.24
1580	174.84	92.4	242.64	65.13
1590	0	95.6	237.48	61.5
1595	345.95	97	234.23	59.49
1596	0	97	234.23	59.49
1600	0	89.5	279.45	82.34
1610	0	89.3	278.09	81.84
1620	57.6	89.5	273.31	79.68
1630	0	90	267.49	76.94
1640	57.6	87.3	262.71	76.04
1641	155.52	89	260.91	74.52
1650	0	92	260.97	73.25
1660	69.12	96.6	260.14	70.89

Phase 3 - Hour 0:00

ID	Demand (gpm)	Elevation (ft)	Grade (ft)	Pressure (psi)
1665	0	107	260.14	66.39
1670	157.13	91.3	259.81	73.05
1680	57.6	93	259.51	72.18
1690	0	86.6	200.18	49.24
1691	0	86.6	199.76	49.05
1693	0	86.6	583.63	215.46
1700	0	85.8	534.32	194.43
1710	0	81.8	426.97	149.63
1712	0	81	418.47	146.29
1714	107.14	77	410.89	144.74
1716	0	77	410.89	144.74
1720	121.88	79.2	417.35	146.59
1730	57.6	83.8	419.37	145.47
1740	129.25	81.4	410.96	142.87
1750	57.6	80.4	410.42	143.06
1755	182.13	76	408.63	144.2
1757	0	75	408.63	144.63
1758	0	75	624.63	238.27
2010	0	68.5	286.23	94.39
2020	0	66	281.94	93.61
2030	0	71	274.79	88.34
2040	57.6	71	274.7	88.3
2050	0	73.5	272.21	86.14
2060	0	72	268.62	85.24
2065	108.4	69	268.01	86.27
2070	0	75	260.7	80.5
2080	0	74.5	256.13	78.74
2090	189.04	75	251.42	76.48
2100	0	75.6	255.22	77.86
2110	0	77	253.76	76.63
2120	196.42	77	253.33	76.44
2130	57.6	70.4	253.07	79.19
2140	132.48	66.4	252.9	80.85
2150	204.02	62.8	252.83	82.38
2160	0	77	250.83	
2170	241.92	76.5	250.69	75.51
2180	57.6	77.2	250.69	75.21
2190	0	77.8	250.63	74.92
2191	0	77.8	250.63	74.92
2200	57.6	73.5	245.96	74.76
2210	115.2	73.6	244.66	74.15
2220	149.76	73.4	244.49	74.17
2230	0	75	241.62	72.23
2240	0	81	239.55	68.73
2245	57.6	79	238.35	69.08
2250	0	70.5	167.97	42.25
2255	0	74	194.96	52.43
2256	115.2	74	194.96	52.43
2260	57.6	71.8	157.19	37.02

Phase 3 - Hour 0:00

ID	Demand (gpm)	Elevation (ft)	Grade (ft)	Pressure (psi)
2270	57.6	72.4	148.68	33.07
2280	307.58	72.8	143.43	30.62
2290	57.6	70	161.12	39.5
2300	0	64.2	161.12	42.02
2310	57.6	68	148.75	35
2320	144	66.6	145.97	34.41
2330	0	67.8	147.77	34.67
2340	115.2	75	147.48	31.42
2350	109.44	67	143.51	33.17
2360	107.14	84.8	236.98	65.97
2370	466.56	88.5	232.03	62.22
2380	0	94	225.95	57.2
2390	0	98	220.52	53.11
2400	57.6	100.5	219.22	51.46
2410	0	104.5	222.97	51.35
2420	207.36	102.8	209.72	46.35
2430	0	109.6	228.19	51.41
2440	57.6	113.6	233.67	52.05
2442	0	112	232.39	52.19
2444	0	112	243.46	56.99
2446	0	112	243.46	56.99
2447	0	112	243.46	56.99
2448	0	112	243.46	56.99
2450	0	114.8	237.22	53.07
2460	0	118.3	246.19	55.44
2463	0	118	239.33	52.6
2464	0	115	239.33	53.9
2465	0	116	240.68	54.05
2466	0	120	227.06	46.41
2467	0	120	226.14	46.01
2468	0	116	238.42	53.07
2469	0	130	216.15	37.35
2470	25	117.4	244.01	54.88
2471	0	115	238.42	53.5
2472	307.12	132.5		
2473	21.43	119.6	237.64	51.17
2474	107.14	120	226.1	45.99
2476	71.42	120	227.05	46.4
2480	525.89	116.8	243.46	54.91
2487	0	94	225.95	57.2
2489	0	113.6	233.7	52.06
2500	110.71	96.2	192.86	41.9
2501	2,310.57	96.2	192.86	41.25
3000	2,310.57	130	322.49	83.44
3000	0	130	321.55	83.04
3010	28.57	130	324.12	84.15
3010	115.2	138	312.57	
3012	246.41		312.57	75.67 78.36
	_	130		78.36
3016	0	137.6	310.75	75.06

Phase 3 - Hour 0:00

ID	Demand (gpm)	Elevation (ft)	Grade (ft)	Pressure (psi)
3030	28.57	148.8	327.93	77.65
3040	92.9	156.8	331.57	75.76
3050	57.6	155	333.49	77.37
3055	37.2	153	333.28	78.15
3060	0	153.2	335.78	79.15
3070	57.14	152.7	339.27	80.88
3080	57.6	155.8	344.3	81.72
3090	0 0	158.8	347.14	81.64
3100	226.14	165.2	351.26	80.66
3105	138.24	167	341.68	75.72
3107	32.14	164	341.57	76.98
3109	85.71	200	362.1	70.27
3110	567.82	208.6	360.7	65.94
3113	0	187	363.09	76.34
3120	0	202.6	361.63	68.94
3125	57.6	215	361.28	63.41
3130	57.6	229.8	362.12	57.36
3140	0	222.2	362.7	60.91
3150	0	268.8	363.53	41.06
3160	0	203.2	364.51	69.93
3170	0	192.2	366.39	75.51
3180	0	185.6	366.29	78.33
3190	0	192.2	364.07	74.5
3200	28.57	203	361.57	68.74
3201	535.68	203	361.47	68.7
3210	89.28	184	365.47	78.67
3220	0	250	360.64	47.96
3230	0	259	357.89	42.87
3240	21.43	280	357.55	33.62
3250	221.88	245	305.73	26.33
3260	57.6	280	360.63	34.95
3300	2,142.72	300	363.21	27.4
3310	0	435	363.21	-31.12
4000	0	83	236.67	66.62
4010	0	82.4	236.58	
4020	69.12	81.8	234.22	66.07
4030	0	75.2	226.37	65.53
4040	307.12	75.2	213.25	59.84
4050	0	73.6	212.22	60.09
4060	0	73.0	211.64	60.53
4070	154.25	72	210.88	60.64
4080	154.25	71	210.88	61.07
4090	118.31	90.2	228.12	59.79
4100	0	99.5	222.83	53.46
4110	357.12	100.6	222.52	52.85
4120	0	102.8	222.76	52.03
4125	0	110	221.85	48.49
4130	0	114	221.03	46.4
$\overline{}$				
4135	0	118	221.03	44.66

Phase 3 - Hour 0:00

ID	Demand (gpm)	Elevation (ft)	Grade (ft)	Pressure (psi)
4140	0	120	221.03	43.79
4150	57.6	125	220	41.18
4160	115.2	119	219.1	43.39
4170	0	119	525.37	176.16
5000	0	115	243.46	55.69
5008	0	117	243.46	54.82
5010	0	120	243.46	53.52
5020	0	127	242.19	49.94
5026	203.56	130	245.95	50.26
5030	203.30	126	243.46	50.20
5040	0	126	294.25	72.94
	_	135		69.16
5050	0		294.53	
5060	0	135	294.53	69.16
5065	0	136	294.53	68.72
5070	0	138	294.53	67.86
5080	0	136	294.53	68.72
5090	0	138	294.54	67.86
5095	0	145	293.2	64.25
5100	0	141	293.89	66.28
5108	332.12	136	217.94	35.52
5110	0	136	217.94	35.52
5120	53.57	154	292.05	59.85
5130	153.56	148	290.5	61.77
5133	0	130	263.31	57.79
5134	0	155	290.31	58.66
5135	0	155	290.31	58.66
5140	53.57	155	290.66	58.81
5150	160.7	185	328.63	62.26
5160	0	140	295.85	67.56
5170	0	143	297.01	66.77
5180	0	141	296.84	67.56
5190	0	146	298.15	65.96
5200	0	144	298.99	67.19
5210	0	151	298.99	64.16
5212	0	150	298.99	64.59
5220	0	139	300.67	70.08
5230	0	138	296.58	68.75
5240	0	138	296.58	68.75
5245	0	138	296.58	68.75
5250	0	137	300.67	70.95
5260	0	138	300.67	70.52
5270	0	147	303.27	67.74
5280	303.8	141	305.49	71.31
5290	0	139	305.49	72.17
5300	0	146	307.79	70.13
5310	103.56	145	303.55	68.73
5320	249.98	150	308.48	68.7
5330	0	157	315.17	68.57
5340	0	153	315.17	70.3

Phase 3 - Hour 0:00

ID	Demand (gpm)	Elevation (ft)	Grade (ft)	Pressure (psi)
5350	0	164	318.04	66.78
5360	0	170	318.04	64.18
5370	0	164	320.33	67.77
5380	0	175	320.33	63
5390	0	175	320.33	63
5400	0	170	320.33	65.17
5410	0	175	325.35	65.18
5420	0	190	334.14	62.49
5430	0	210	338.03	55.5
5440	0	205	338.03	57.67
5450	117.85	240	344.89	45.47
5460	0	352	453.75	44.11
5461	0	352	358.45	2.8
-				
5462	0	352 352	360.29	3.59
5464	0 2		362.49 363.27	4.55
5466		352	438.89	4.89
5470	1,785.60	240		86.22
5490	89.28	135	294.44	69.12
5500	103.56	130	294.25	71.2
6000	146.42	183	359.5	76.51
6002	0 10	185	359.5	75.65
6004	96.42	190	358.04	72.85
6008	0	255	356.78	44.12
6010	0	197	358.43	69.98
6020	178.56	204.2	358.25	66.78
6042	0	195	345.63	65.3
6043	0	199	345.63	63.56
6044	0	191	344.24	66.43
6045	0	198	344.24	63.39
6046	189.27	190	343.12	66.38
6047	107.14	200	344.96	62.84
6048	121.42	290	352.03	26.89
6049	0	296	355.14	25.64
6052	0	185	360.73	76.18
6054	50			
6056	32.14	325.17	355.1	12.97
6058	0	336.83	355.09	7.92
6060	53.57	155.8	343.22	81.25
6062	0	155	333.42	77.35
6064	0	155	333.42	77.35
6066	0	100	283.19	79.41
6068	0	200	283.19	36.06
6070	0	180	283.19	44.73
6072	0	153.8	318.7	71.48
6075	0	180	283.19	44.73
6077	0	200	283.19	36.06
6079	0	118	221.03	44.66
6097	0	146	163.67	7.66
6099	0	146	163.67	7.66

Phase 3 - Hour 0:00

ID	Demand (gpm)		Grade (ft)	Pressure (psi)
6101	0	146	321.95	76.27
6105	0	100.5	129	12.35
6108	0	184	365.47	78.67
6110	0	100	525.13	184.3
6112	0	100	525.13	184.3
9000	64.28	100	525.21	184.33
9010	115.2	150	525	162.56
9020	0	155	524.89	160.35
9030	195.84	145	524.42	164.48
10000	0	192.2	469.4	120.17
10002	0	74	288	92.77
10004	0	130	321.55	83.04
10010	42.85	184	363	77.6
10090	50	184	365.47	78.67
10100	53.57	180	352.27	74.68
10110	122.02	180	341.62	70.06
10120	139.28	170	326.54	67.86
10130	71.42	165	319.92	67.16
10131	0	166	317.27	65.58
10132	17.86	168	317.25	64.7
10133	253.56	163	311.55	64.4
10134	0	157	308.61	65.72
10135	217.84	157	307.52	65.25
10136	0	151	307.23	67.73
10137	0	149	306.48	68.27
10138	53.57	146	306.41	69.54
10139	221.41	146	306.12	69.41
10140	0	160	311.95	65.87
10141	0	147	306.09	68.97
10142	53.57	146	306.01	69.36
10143	0	138	306.09	72.87
10144	0	147	306.23	69.03
10150	0	159	302.05	62.01
10155	3,571.20	160	294.57	58.34
10160	17.86	147	292.02	62.87
10180	17.86	151	306.88	67.57
10200	0	163	311.31	64.29
10202	0	163	311.12	64.21

Phase 3 - Hour 7:00

ID	Demand (gpm)	Elevation (ft)	Grade (ft)	Pressure (psi)
1000	0	70	288	94.5
1010	0	74	287.91	92.73
1020	0	70	287.59	94.33
1030	99.36	83.5	283.54	86.72
1040	0	95.2	283.54	81.65
1050	0	80	283.54	88.23
1060	0	78	283.54	89.1
1070	43.2	95.4	281.98	80.88
1080	43.2	96.2	280.08	79.71
1090	130.69	103.8	278.75	75.84
1092	0	103	278.3	75.99
1094	0	102	278.47	76.5
1096	198.2	101	276.19	75.94
1098	42.85	105	278.3	75.12
1100	89.28	92	274.27	79.01
1110	246.41	96	271.62	76.13
1120	0	111.4	277.87	72.16
1130	0	115	276.83	70.15
1140	85.71	120	274.58	67.01
1150	0	113.4	277.8	71.27
1160	0	132	275.42	62.17
1170	0	130	274.88	62.81
1180	0	117.5	274.65	68.12
1190	0	69	274.65	89.15
1200	43.2	115.6	274.31	68.8
1202	0	111	273.44	70.42
1203	0	110	273.44	70.85
1204	0	118	273.44	67.38
1205	0	118	273.15	67.26
1210	0	116.8	272.44	67.47
1211	0	120.5	271.94	65.65
1220	0	121	269.65	64.44
1231	0	124	269.18	62.93
1232	0	125	269.13	62.48
1233	0	127	268.86	61.5
1234	0	127	268.86	61.5
1235	0	129	268.86	60.63
1240	25	117.8	266.48	64.45
1241	0	123	265.81	61.91
1250	0	127.4	263.74	59.1
1260	0	122.6	263.74	61.19
1270	64.28	132.4	261.99	56.18
1280	71.42	141.5	257.28	50.19
1285	629.92	138	259.36	52.61
1290	0	153.8	256.68	44.6
1300	467.83	147.2	251.6	45.26
1310	57.6	134	247.42	49.17
1320	0	134	246.57	48.8
1330	0	86	240.99	67.19

Phase 3 - Hour 7:00

ID	Demand (gpm)	Elevation (ft)	Grade (ft)	Pressure (psi)
1333	0	94	241.46	63.92
1334	40.32	96	241.25	62.96
1335	0	99	240.97	61.55
1336	0	105	240.24	58.63
1337	0	105	239.99	58.52
1338	248	108	239.59	57.04
1340	43.2	75.5	239.24	70.98
1341	0	96	241.25	62.96
1342	0	91	241.25	65.13
1343	0	91	241.25	65.13
1344	0	79	241.25	70.33
1345	0	77	241.25	71.2
1346	0	78	241.25	70.77
1347	0	94	241.25	63.83
1350	0	76.8	238.58	70.13
1360	0	78.2	238.58	69.53
1370	43.2	77.6	238.09	69.57
1380	45.2	77.2	236.61	69.11
1381	0	77.2	236.61	69.11
1390	0	66.8	236.61	73.61
1400	0	75.5	235.66	69.43
-	728	74.2	233.21	68.93
1410 1411		74.2	233.21	
1420	0 104.08	127		68.93 61.34
1430			268.49	
1440	0	145 144	268.49 268.49	53.53 53.97
1500	0	86	266.6	78.29
1500	21.43	90.5	273.19	79.2
1502	89.28	90.5	269.51	76.95
1504	09.20	89	269.35	78.18
1510	0	84.4	266.6	78.98
1520	82.08	88.3	265.72	
1530	02.08	88.8	260.12	76.91 74.27
1540	0	88.8	256.46	72.68
1550	21.43		254.26	
1560	21.43	91.8	240.79	
	0			64.59
1570	239.64	92.4	232.11	60.57 57.99
1580 1590	239.04	92.4 95.6	226.17 212.65	50.74
1595	0	95.6	204.13	46.44
1595	582.11	97	204.13	
1600		89.5	279.15	46.07 82.21
1610	86.4 56.16	89.3	279.15	82.21 82.25
1620	0	89.5	279.04	
1630	0	90	278.39	82.04 81.67
1640	0	87.3		
_			278.39	82.84
1641	0	89	278.39	82.1
1650	260.7	92	277.78	80.53
1660	260.7	96.6	268.05	74.32

Phase 3 - Hour 7:00

ID	Demand (gpm)	Elevation (ft)	Grade (ft)	Pressure (psi)
1665	0	107	268.05	69.81
1670	0	91.3	277.78	80.84
1680	0	93	277.78	80.1
1690	0	86.6	277.78	82.88
1691	0	86.6	277.78	82.88
1693	0	86.6	739.11	282.86
1700	0	85.8	739.11	283.21
1710	0	81.8	739.11	284.95
1712	0	81	739.11	285.29
1714	0	77	739.11	287.03
1716	0	77	739.11	287.03
1720	0	79.2	739.11	286.07
1730	0	83.8	739.11	284.08
1740	0	81.4	739.11	285.12
1750	0	80.4	739.11	285.55
1755	0	76	739.11	287.46
1757	0	75	739.11	287.89
1758	0	75	955.11	381.53
2010	0	68.5	287.58	94.97
2020	0	66	287.52	96.03
2030	0	71	287.43	93.82
2040	0	71	287.43	93.82
2050	0	73.5	287.39	92.72
2060	0	73.3	287.34	93.35
2065	0	69	287.34	94.65
2070	0	75	287.23	94.03
2080	0	74.5	287.23	92.22
2090	0	74.5	287.23	92.22
2100	0	75.6	287.15	91.71
2110	0	73.0	287.12	91.09
2120	43.2	77	287.12	91.09
2130	43.2	70.4	287.12	93.94
2140	47.52	66.4	287.1	95.67
2150	0	62.8	287.1	97.23
2160	0	77	287.09	
2170	0	76.5	287.09	91.29
2180	0	77.2	287.09	90.99
2190	0	77.8	287.09	90.73
2191	1,071.36	77.8	287.09	90.73
2200	43.2	73.5	287.24	92.66
2210	43.2	73.6	287.24	92.60
2220	0	73.4	287.24	92.01
2230	43.2	75. 4 75	287.42	92.09
2240	43.2	81	287.52	89.53
2240		79	287.73	
-	138.24 107.14			90.48
2250		70.5	279.47	90.59
2255	86.4	74	281.68	90.03
2256	0	74	281.9	90.13
2260	0	71.8	279.47	90.02

Phase 3 - Hour 7:00

ID	Demand (gpm)	Elevation (ft)	Grade (ft)	Pressure (psi)
2270	0	72.4	279.47	89.76
2280	0	72.8	279.47	89.59
2290	0	70	278.78	90.5
2300	139.97	64.2	270.68	89.51
2310	0	68	278.78	91.37
2320	0	66.6	278.78	91.98
2330	0	67.8	278.78	91.46
2340	0	75	278.78	88.34
2350	0	67	278.78	91.81
2360	0	84.8	288.04	88.1
2370	43.2	88.5	289.82	87.27
2380	0	94	294.67	86.99
2390	107.14	98	299	87.14
2400	0	100.5	300.29	86.61
2410	0	104.5	302.13	85.67
2420	0	102.8	302.13	86.41
2430	51.78	109.6	309.25	86.55
2440	0	113.6	317.02	88.18
2442	0	112	315.2	88.09
2444	0	112		88.84
2446	0	112		88.84
2447	0	112	316.93	88.84
2448	507.11	112	316.93	88.84
2450	0	114.8		89.73
2460	0	118.3	334.47	93.71
2463	0	118	323.82	89.22
2464	725.76	115	322.06	89.76
2465	0	116	326.44	91.23
2466	0	120	323.82	88.36
2467	0	120	323.82	88.36
2468	0	116	323.82	90.09
2469	0	130	323.82	84.02
2470	0	117.4	332.05	93.05
2471	0	115	323.82	90.52
2472	0	132.5		82.94
2473	0	119.6	323.82	88.53
2474	0	120	323.82	88.36
2476	0	120	323.82	88.36
2480	75.34	116.8	331.38	93.02
2487	75.54	94	294.67	86.99
2489	0	113.6	317.06	88.2
2500	0	96.2	300.29	88.47
2501	0	96.2	300.29	88.47
3000	0	130	280.15	65.09
3000	25	130	280.15	65.09
3010	25	130	289.78	69.26
3010	_	138	289.78	
3012	0	130	289.78	65.8
				69.26
3016	0	137.6	289.78	65.97

Phase 3 - Hour 7:00

ID	Demand (gpm)	Elevation (ft)	Grade (ft)	Pressure (psi)
3030	0	148.8	301.99	66.41
3040	92.9	156.8	313.25	67.82
3050	249.98	155	318.86	71.03
3055	997.85	153	196.86	19.01
3060	0	153.2	333.99	78.37
3070	0	152.7	357.11	88.61
3080	0	155.8	388.26	100.77
3090	0	158.8	403.8	106.21
3100	0	165.2	426.43	113.24
3105	0	167	426.43	112.46
3107	0	164	426.43	113.76
3109	0	200	465.73	115.19
3110	0	208.6	461.87	109.79
3113	0	187	465.56	120.75
3120	0	202.6	463.69	113.18
3125	0	215	463.01	107.51
3130	0	229.8	464.65	101.81
3140	159.84	222.2	465.73	105.57
3150	_			
$\overline{}$	0	268.8	467.29	86.05
3160	0	203.2	468.01	114.8
3170	0	192.2	469.4	120.17
3180	0	185.6	469.3	122.98
3190	0	192.2	469.27	120.11
3200	53.57	203	469.24	115.42
3201	0	203	469.24	115.42
3210	0	184	468.35	123.26
3220	0	250	461.87	91.84
3230	0	259	461.87	87.94
3240	0	280	461.87	78.84
3250	0	245	461.87	94.01
3260	0	280	461.87	78.84
3300	0	300	467.29	72.52
3310	0	435	467.29	14
4000	43.2	83	288.08	88.9
4010	0	82.4	288.09	89.17
4020	0	81.8	287.93	89.36
4030	60.48	75.2	287.22	91.91
4040	0	75.2	286.88	91.76
4050	0	73.6	286.67	92.37
4060	0	72	286.55	93.01
4070	0	71	286.4	93.38
4080	64.8	70	286	93.63
4090	0	90.2	293.6	88.18
4100	0	99.5	298.35	86.2
4110	0	100.6	298.35	85.72
4120	0	102.8	298.64	84.9
4125	0	110	297.13	81.12
4130	0	114	295.76	78.79
4135	0	118	290.21	74.65

Phase 3 - Hour 7:00

ID	Demand (gpm)	Elevation (ft)	Grade (ft)	Pressure (psi)
4140	221.41	120	289.49	73.47
4150	0	125	295.75	74.02
4160	0	119	295.75	76.62
4170	0	119	603.75	210.14
5000	0	115	331.38	93.8
5008	0	117	331.38	92.93
5010	0	120	331.38	91.63
5020	0	127	358.27	100.25
5026	0	130	358.27	98.95
5030	0	126	331.38	89.03
5040	0	126	368.92	105.31
5050	0	135	368.92	101.41
5060	0	135	368.66	101.29
5065	0	136	368.37	100.73
5070	539.25	138	318.71	78.34
5080	96.42	136	369	101.01
5090	0	138	369.11	100.19
5095	0	145	373.43	99.02
5100	0	141	371.19	99.79
5108	0	136	358.27	96.35
5110	0	136	358.27	96.35
	57.14	150		96.74
5120			377.15	
5130	0	148	377.15	99.34
5133	0	130	358.27	98.95
5134	0	155	386.16	100.21
5135	146.42	155	386.16	100.21
5140	0	155	384.17	99.35
5150	0	185	365.09	78.07
5160	26.78	140	367.3	98.53
5170	0	143	365.75	96.56
5180	21.43	141	365.62	97.37
5190	32.14	146	364.56	94.74
5200	635.67	144	363.71	95.24
5210	0	151	360.12	90.65
5212	285.7	150		
5220	0	139	363.55	97.34
5230	0	138	365.43	98.59
5240	53.57	138	365.43	98.59
5245	0	138	365.52	98.63
5250	75	137	361.76	97.43
5260	0	138	361.76	97
5270	16.07	147	363.39	93.8
5280	303.8	141	363.27	96.35
5290	0	139	363.27	97.22
5300	0	146	363.27	94.19
5310	0	145	363.27	94.62
5320	21.43	150	363.27	92.45
5330	0	157	363.28	89.42
5340	189.27	153	350	85.4

Phase 3 - Hour 7:00

ID	Demand (gpm)	Elevation (ft)	Grade (ft)	Pressure (psi)
5350	0	164	363.34	86.41
5360	0	170	363.34	83.81
5370	0	164	363.39	86.44
5380	0	175	314.85	60.63
5390	396.4	175	308.71	57.96
5400	174.99	170	313.6	62.25
5410	8.04	175	364.41	82.11
5420	16.07	190	366.07	76.33
5430	34.82	210	366.79	67.97
5440	0	205	366.79	70.14
5450	0	240	368.16	55.56
5460	0	352	477.95	54.6
5461	0	352	368.24	7.04
5462	0	352	367.28	6.62
5464	0	352	358.36	2.76
5466	2	352	357.95	2.58
5470	0	240	477.95	103.15
5490	0	135	365.52	99.93
5500	0	130	368.92	103.57
6000	0	183		117.71
6002	0	185		116.85
6004	0	190	444.93	110.51
6008	0	255	416.06	69.82
6010	0	197	444.93	107.48
6020	0	204.2	442.98	103.51
6042	0	195	384.59	82.19
6043	0	199	384.59	80.45
6044	0	191	384.59	83.92
6045	0	198	384.59	80.89
6046	0	190	384.59	84.35
6047	0	200	384.59	80.02
6048	0	290	384.59	41
6049	428.54	296	384.59	38.4
6052	0	185	462.77	120.41
6054	0	283.19		48.61
6056	0	325.17	372.98	20.73
6058	0	336.83	369.99	14.38
6060	0	155.8	388.26	100.77
6062	0	155.6	256.81	44.14
6064	482.11	155	225.14	30.41
6066	402.11	100	245.27	62.97
6068	0	200	245.27	19.62
6070	0	180	245.27	28.29
6072	0	153.8	255.78	44.21
6075	0	180	245.27	28.29
6075	0	200	245.27	19.62
6077	478.54	118	290.01	74.57
6079	_	146	158.21	
6099	0	146	158.39	5.29 5.37
0099	U	140	156.39	5.37

Phase 3 - Hour 7:00

ID	Demand (gpm)	Elevation (ft)	Grade (ft)	Pressure (psi)
6101	0	146	255.53	47.48
6105	0	100.5	129	12.35
6108	99.99	184	468.35	123.26
6110	0	100	603.75	218.37
6112	0	100	603.75	218.37
9000	0	100	603.75	218.37
9010	0	150	603.75	196.7
9020	21.43	155	603.74	194.53
9030	0	145	603.74	198.87
10000	0	192.2	469.4	120.17
10002	0	74	288	92.77
10004	0	130	280.15	65.09
10010	0	184	465.56	122.05
10090	0	184	468.35	123.26
10100	0	180	456.22	119.74
10110	14.88	180	447.87	116.12
10120	0	170	435.72	115.19
10130	0	165	430.21	114.97
10131	0	166	430.2	114.53
10132	0	168	430.2	113.66
10133	0	163	430.19	115.83
10134	0	157	430.17	118.42
10135	0	157	430.17	118.42
10136	0	151	430.16	121.01
10137	0	149	430.15	121.88
10138	0	146	430.15	123.18
10139	0	146	430.14	123.17
10140	0	160	421.79	113.48
10141	0	147	430.13	122.74
10142	0	146	430.13	123.17
10143	32.14	138	430.12	126.64
10144	0	147	430.14	122.74
10150	357.12	159	411.32	109.38
10155	0	160	404.2	105.86
10160	282.12	147	393.09	106.68
10180	0	151	430.15	121.01
10200	0	163	430.19	115.83
10202	0	163	430.19	115.83

Phase 4 - Hour 0:00

ID	Demand (gpm)	Elevation (ft)	Grade (ft)	Pressure (psi)
1000	0	70	324	110.11
1010	0	74	323.83	108.3
1020	0	70	323.25	109.78
1030	0	83.5	321.68	103.25
1040	0	95.2	315.73	95.6
1050	63.36	80	315.2	101.96
1060	334.08	78	313.9	102.26
1070	0	95.4	321.2	97.88
1080	125.45	96.2	320.61	97.28
1090	0	103.8	320.61	93.99
1092	0	103	320.62	94.34
1094	0	102	320.61	94.77
1096	0	101	320.62	95.2
1098	50	105	320.38	93.37
1100	286.62	92	315.77	97
1110	63.36	96	315.55	95.18
1120	00.00	111.4	320.63	90.7
1130	125.11	115	307.48	83.44
1140	213.24	120	295.34	76.01
1150	0	113.4	320.64	89.84
1160	0	132	320.89	81.88
1170	0	130	320.95	82.78
1180	0	117.5	320.97	88.21
1190	316.8	69	307.55	103.41
1200	0	115.6	321.04	89.06
1202	67.85	111	320.59	90.86
1203	0	110	320.8	91.38
1204	0	118	321.22	88.1
1205	57.6	118	321.29	88.13
1210	0	116.8	321.47	88.72
1211	57.6	120.5	321.6	87.18
1220	296.06	121	322.23	87.24
1231	181.9	124	259.16	58.59
1232	57.6	125	253.93	55.89
1233	126.72	127	229.09	
1234	288	127	223.48	41.82
1235	182.59	129	228.39	43.09
1240	57.6	117.8	327.03	90.7
1241	0	123	328.11	88.91
1250	0	127.4	331.4	88.44
1260	82.14	122.6	330.21	90
1270	0	132.4	334.35	87.54
1280	60.71	141.5	337.26	84.86
1285	629.92	138	335.54	85.63
1290	0	153.8	335.97	78.97
1300	0	147.2	324.98	77.07
1310	0	134	308.07	75.46
1320	0	134	304.28	73.82
1330	97.92	86	280.89	84.49

Phase 4 - Hour 0:00

ID	Demand (gpm)	Elevation (ft)	Grade (ft)	Pressure (psi)
1333	316.8	94	281.58	81.32
1334	0	96	278.77	79.23
1335	0	99	275.04	76.31
1336	60.48	105	264.92	69.33
1337	0	105	261.83	67.98
1338	962.24	108	256.94	64.57
1340	0	75.5	278.79	88.13
1341	0	96	276.91	78.42
1342	42.85	91	275.56	80.01
1343	89.28	91	275.5	79.98
1344	0	79	275.5	85.18
1345	0	77	275.5	86.05
1346	0	78	275.5	85.61
1347	0	94	276.24	79
1350	0	76.8	277.91	87.18
1360	115.2	78.2	275.41	85.49
1370	0	77.6	277.4	86.61
1380	0	77.2	275.7	86.05
1381	0	77.2	275.7	86.05
1390	0	66.8	275.7	90.56
1400	57.6	75.5	274.6	86.31
1410	728	74.2	272.15	85.81
1411	0	74.2	272.15	85.81
1420	172.8	127	218.95	39.86
1430	407.12	145	203.44	25.34
1440	42.85	144	203.35	25.73
1500	57.6	86	300.11	92.82
1502	0	90.5	310.57	95.4
1504	57.6	92	308.93	94.04
1506	57.6	89	304.25	93.31
1510	303.32	84.4	286.07	87.42
1520	0	88.3	300.11	91.82
1530	125.45	88.8	294.33	89.1
1540	57.6	88.8	291.95	88.07
1550	0	90.2	290.74	
1560	89.28	91.8	282.97	82.87
1570	0	92.4	279.24	81
1580	174.84	92.4	276.68	79.89
1590	0	95.6	271.52	76.26
1595	345.95	97	268.27	74.25
1596	0	97	268.27	74.25
1600	0	89.5	313.49	97.1
1610	0	89.3	312.14	96.6
1620	57.6	89.5	307.35	94.44
1630	0	90	301.54	91.7
1640	57.6	87.3	296.76	90.8
1641	155.52	89	294.96	89.28
1650	0	92	295.02	88.01
1660	69.12	96.6	294.18	85.65

Phase 4 - Hour 0:00

ID	Demand (gpm)	Elevation (ft)	Grade (ft)	Pressure (psi)
1665	0	107	294.18	81.14
1670	157.13	91.3	293.85	87.81
1680	57.6	93	293.55	86.94
1690	0	86.6	234.23	64
1691	0	86.6	233.8	63.81
1693	0	86.6	617.67	230.22
1700	0	85.8	568.36	209.19
1710	0	81.8	461.02	164.39
1712	0	81	452.51	161.05
1714	107.14	77	444.94	159.5
1716	0	77	444.94	159.5
1720	121.88	79.2	451.4	161.35
1730	57.6	83.8	453.41	160.23
1740	129.25	81.4	445.01	157.62
1750	57.6	80.4	444.47	157.82
1755	182.13	76	442.67	158.95
1757	0	75	442.67	159.39
1758	0	75	658.68	253.02
2010	0	68.5	322.42	110.07
2020	0	66	319.23	109.77
2030	0	71	313.9	105.3
2040	57.6	71	313.81	105.26
2050	0	73.5	311.99	103.38
2060	0	72	309.32	102.88
2065	108.4	69	308.71	103.91
2070	0	75	303.47	99.04
2080	0	74.5	298.91	97.28
2090	189.04	75	294.2	95.02
2100	0	75.6	299.48	97.05
2110	0	77	298.42	95.99
2120	196.42	77	298.11	95.85
2130	57.6	70.4	297.85	98.6
2140	132.48	66.4	297.68	100.26
2150	204.02	62.8	297.61	101.79
2160	0	77	296.36	
2170	241.92	76.5	296.23	95.25
2180	57.6	77.2	296.23	94.95
2190	0	77.8	296.23	94.69
2191	0	77.8	296.23	94.69
2200	57.6	73.5	293.07	95.19
2210	115.2	73.6	291.77	94.58
2220	149.76	73.4	291.6	94.59
2230	0	75	290.24	93.3
2240	0	81	288.88	90.12
2245	57.6	79	288.23	90.7
2250	0	70.5	217.31	63.64
2255	0	74	244.29	73.82
2256	115.2	74	244.29	73.82
2260	57.6	71.8	206.53	58.4

Phase 4 - Hour 0:00

ID	Demand (gpm)	Elevation (ft)	Grade (ft)	Pressure (psi)
2270	57.6	72.4	198.02	54.45
2280	307.58	72.8	192.77	52.01
2290	57.6	70	210.46	60.89
2300	0	64.2	210.46	63.4
2310	57.6	68	198.08	56.39
2320	144	66.6	195.31	55.8
2330	0	67.8	197.11	56.06
2340	115.2	75	196.82	52.81
2350	109.44	67	192.85	54.55
2360	107.14	84.8	287.49	87.87
2370	466.56	88.5	284.9	85.14
2380	700.50	94	282.77	81.83
2390	0	98	280.86	79.27
2400	57.6	100.5	280.41	77.99
2410	0	104.5	286.48	78.89
2420	207.36	104.5	273.23	73.88
2430	207.30	102.6	295.5	80.59
2440	57.6	113.6	304.95	82.95
2442	0	113.0	302.74	82.68
2444	0	112	322.67	91.32
2444	0	112	322.67	91.32
2447	0	112	322.67	91.32
		112		91.32
2448 2450	0	114.8	322.67	
	0	114.0	310.98	85.05
2460 2463	0	118.3	325.4	89.78
2464	0	115	315.53	85.63
	0	115	315.53	86.93
2465	0	120	316.88	87.08
2466	0		303.26	79.44
2467		120	302.33	79.04
2468	0	116	314.62	86.1
2469	0	130	292.35	70.38
2470	25	117.4	323.22	89.22
2471	0	115	314.62	86.53
2472	307.12	132.5		
2473	21.43	119.6	313.84	84.2
2474	107.14	120	302.3	79.02
2476	71.42	120	303.24	79.44
2480	525.89	116.8	322.67	89.24
2487	0	94	282.77	81.83
2489	0	113.6	305	82.97
2500	110.71	96.2	254.06	68.43
2501	2,310.57	96.2	252.54	67.78
3000	0	130	461	143.49
3001	0	130	334.35	88.58
3010	28.57	130	461	143.49
3012	115.2	138	449.44	135.01
3014	246.41	130	447.63	137.69
3016	0	137.6	447.63	134.4

Phase 4 - Hour 0:00

ID	Demand (gpm)	Elevation (ft)	Grade (ft)	Pressure (psi)
3030	28.57	148.8	461.38	135.5
3040	92.9	156.8	461.77	132.21
3050	57.6	155	462.04	133.1
3055	37.2	153	461.84	133.88
3060	0	153.2	462.43	134.05
3070	57.14	152.7	463.03	134.53
3080	57.6	155.8	463.98	133.59
3090	0	158.8	464.61	132.57
3100	226.14	165.2	465.53	130.19
3105	138.24	165.2	455.94	125.25
3107	32.14	164	455.83	126.51
3109	85.71	200	468.04	116.19
3110	567.82	208.6	468.62	112.72
3113	0	187	464.25	120.19
3120	0	202.6	468.62	115.32
3125	57.6	215	468.62	109.94
3130	57.6	229.8	468.63	103.53
3140	0	222.2	468.64	106.83
3150	0	268.8	468.66	86.64
3160	0	203.2	468.91	115.19
3170	0	192.2	469.4	120.17
3180	0	185.6	469.16	122.92
3190	0	192.2	466.93	119.1
3200	28.57	203	464.44	113.33
3201	535.68	203	464.34	113.29
3210	89.28	184	466.93	122.65
3220	0	250	469.93	95.34
3230	0	259	467.18	90.25
3240	21.43	280	466.84	81
3250	221.88	245	415.02	73.7
3260	57.6	280	471.81	83.15
3270	524.97	262	297.62	15.44
3280	646.39	235	222.76	-5.3
3300	2,142.72	300	468.34	72.98
3310	2,142.72	435	468.34	14.45
4000	0	83	287.33	88.58
4010	0	82.4	287.28	88.82
4020	69.12	81.8	284.91	88.05
$\overline{}$	09.12	75.2		87.51
4030			277.07	
4040	307.12	75.2	263.95	81.82
4050	0	73.6	262.92	82.07
4060	0	72	262.34	82.51
4070	154.25	71	261.58	82.62
4080	0	70	261.58	83.05
4090	118.31	90.2	285.76	84.77
4100	0	99.5	285.75	80.74
4110	357.12	100.6	285.44	80.13
4120	0	102.8	285.86	79.36
4125	0	110	285.75	76.19

Phase 4 - Hour 0:00

4130 0 114 285.65 4135 0 118 285.65 4140 0 120 285.65 4150 57.6 125 285.53 4160 115.2 119 285.47 4170 0 119 449.47 5000 0 115 322.67 5008 0 117 322.67 5010 0 120 322.67 5020 0 127 328.95	74.41 72.68 71.81 69.59 72.17 143.26 90.02 89.16
4140 0 120 285.65 4150 57.6 125 285.53 4160 115.2 119 285.47 4170 0 119 449.47 5000 0 115 322.67 5008 0 117 322.67 5010 0 120 322.67	71.81 69.59 72.17 143.26 90.02
4150 57.6 125 285.53 4160 115.2 119 285.47 4170 0 119 449.47 5000 0 115 322.67 5008 0 117 322.67 5010 0 120 322.67	69.59 72.17 143.26 90.02
4150 57.6 125 285.53 4160 115.2 119 285.47 4170 0 119 449.47 5000 0 115 322.67 5008 0 117 322.67 5010 0 120 322.67	69.59 72.17 143.26 90.02
4160 115.2 119 285.47 4170 0 119 449.47 5000 0 115 322.67 5008 0 117 322.67 5010 0 120 322.67	72.17 143.26 90.02
4170 0 119 449.47 5000 0 115 322.67 5008 0 117 322.67 5010 0 120 322.67	143.26 90.02
5000 0 115 322.67 5008 0 117 322.67 5010 0 120 322.67	90.02
5008 0 117 322.67 5010 0 120 322.67	
5010 0 120 322.67	
	87.86
	87.55
5026 203.56 130 332.7	87.87
5030 0 126 322.67	85.26
5040 0 126 395.53	116.84
5050 0 135 395.81	113.06
5060 0 135 395.81	113.06
	112.63
5070 0 138 395.81	111.76
5080 0 136 395.81	112.63
5090 0 138 395.81	111.76
5095 0 145 393.22	107.6
5100 0 141 394.56	109.92
5108 332.12 136 304.7	73.13
5110 0 136 304.7	73.13
5120 53.57 154 390.97	102.73
5130 153.56 148 389.42	104.66
5133 0 130 350.06	95.4
5134 0 155 387.08	100.61
5135 0 155 387.08	100.61
5140 53.57 155 387.89	100.96
5150 160.7 185 450.56	115.12
5160 0 140 398.25	111.95
5170 0 143 400.42	111.59
5180 0 141 400.24	112.38
5190 0 146 402.44	111.17
5200 0 144 403.96	112.69
5210 0 151 403.96	109.66
5212 0 150 403.96	110.09
5220 0 139 406.95	116.16
5230 0 138 399.99	113.57
5240 0 138 399.99	113.57
5245 0 138 399.99	113.57
5250 0 137 406.95	117.02
5260 0 138 406.95	116.59
5270 0 147 411.6	114.71
5280 303.8 141 415.58	119.03
5290 0 139 415.58	119.9
5300 0 146 419.3	118.48
5310 103.56 145 415.06	117.07
5320 249.98 150 420.4	117.22

Phase 4 - Hour 0:00

ID	Demand (gpm)	Elevation (ft)	Grade (ft)	Pressure (psi)
5330	0	157	430.41	118.52
5340	0	153	430.41	120.26
5350	0	164	434.71	117.35
5360	0	170	434.71	114.75
5370	0	164	438.14	118.84
5380	0	175	438.14	114.07
5390	0	175	438.14	114.07
5400	0	170	438.14	116.24
			436.14	
5410	0	175		117.33
5420	0	190	450.95	113.12
5430	0	210	451.23	104.57
5440	0	205	451.23	106.74
5450	117.85	240	451.71	91.78
5460	0	352	492.04	60.71
5461	0	352	449.97	42.47
5462	0	352	448.64	41.89
5463	0	200	467.94	116.15
5464	0	352	402.13	21.73
5465	0	515	528.85	6
5466	2	352	401.56	21.48
5467	0	280	473.64	83.95
5470	1,785.60	240	477.18	102.82
5490	89.28	135	397.84	113.94
5500	103.56	130	395.53	115.11
6000	146.42	183	460.72	120.39
6002	0	185	460.72	119.52
6004	96.42	190	459.35	116.77
6008	0	255	457	87.56
6010	0	197	459.74	113.9
6020	178.56	204.2	459.54	110.69
6042	0	195	444.52	108.17
6043	0	199	444.52	106.43
6044	0	191	443.12	109.3
6045	0	198	443.12	106.26
6046	189.27		442.01	109.24
6047	107.14	200	443.85	105.71
6048	121.42	290	450.92	69.76
6049	0	296	454.03	68.51
6052	0	185	461.59	119.9
6054	50	283.19	455.03	74.49
6056	32.14	325.17	452.73	55.3
6058	0	336.83	452.39	50.1
6060	53.57	155.8	462.89	133.12
6062	0	155	461.97	133.07
6064	0	155	461.97	133.07
6066	0	100	298.5	86.05
6068	0	200	298.5	42.7
6070	0	180	298.5	51.37
6072	0	153.8	334.02	78.12

Phase 4 - Hour 0:00

ID	Demand (gpm)	Elevation (ft)	Grade (ft)	Pressure (psi)
6074	82.14	400	474.61	32.35
6075	0	180	298.5	51.37
6076	0	280	472.72	83.54
6077	0	200	298.5	42.7
6078	0	600	474.61	-54.35
6079	0	118	285.65	72.68
6080	128.56	320	473.16	66.4
6081	507.11	320	473.14	66.39
6082	25	420	472.79	22.88
6084	21.43	360	471.43	48.3
6086	0	360	471.43	48.3
6088	1,267.78	340	468.64	55.77
6090	0	420	468.64	21.09
6092	99.99	200	467.89	116.13
6094	67.85	200	453.87	110.15
6095	548.33	200	467.87	116.12
6096	110.71	200	454.13	110.17
6097	0	146	164.79	8.15
6098	324.98	200	446.39	106.81
6099	0	146	164.79	8.15
6100	0	200	467.85	116.11
6101	0	146	337.26	82.91
6102	53.57	200	466.01	115.31
6103	0	153.8	467.77	136.1
6104	621.39	160	467.77	133.42
6105	021.39	100.5	129	12.35
6106	35.71	160.5	467.57	133.33
6108	0	184	466.93	122.65
6110	0	100	449.47	151.5
6112	0	100	449.47	151.5
7010	314.27	174	450.19	119.73
7020	792.61	183	450.14	115.81
7030	0	189	450.13	113.2
7040	0	192.4	450.13	111.73
7050	71.42		450.13	
7060	0	197	450.1	109.72
7070	0	196	450.1	110.15
7080	0	188	450.08	113.61
8000	0	189	450.07	113.18
8010	0	186	450.07	114.48
8020	0	189.6	450.07	112.92
8030	0	194	450.07	111.01
8040	0	170.2	450.07	121.33
8050	0	177.4	450.07	118.2
8060	0	167	450.07	122.71
8070	0	161	450.07	125.31
8080	0	188.6	450.07	113.35
8090	0	189	450.07	113.17
8100	0	186.6	450.03	114.2

Phase 4 - Hour 0:00

ID	Demand (gpm)	Elevation (ft)	Grade (ft)	Pressure (psi)
8108	0	184	450	115.31
8110	0	184	450	115.31
8112	0	183	450	115.74
8120	0	181.4	450	116.44
8130	0	178.8	450	117.56
8140	82.14	185.8	449.99	114.53
8148	0	196	449.98	110.1
8150	21.43	198	449.97	109.23
9000	64.28	100	449.47	151.49
9010	115.2	150	449.48	129.82
9020	0	155	449.57	127.7
9030	195.84	145	449.1	131.83
9040	0	166	449.66	122.97
9048	0	170	449.91	121.34
9050	0	167	449.8	122.6
9060	0	176	449.8	118.69
9070	0	177	450	118.34
9080	0	188	449.99	113.57
9090	0	187	449.99	114.01
9092	0	187	449.99	114.01
9100	0	184	449.99	115.31
10000	0	192.2	469.4	120.17
10002	0	74	324	108.38
10004	0	130	334.35	88.58
10010	42.85	184	464.16	121.45
10090	50	184	466.93	122.65
10100	53.57	180	452.71	118.22
10110	122.02	180	441.54	113.38
10120	139.28	170	425.7	110.85
10130	71.42	165	418.75	110
10131	0	166	416.09	108.42
10132	17.86	168	416.07	107.54
10133	253.56	163	410.38	107.24
10134	0	157	407.43	108.56
10135	217.84	157	406.35	
10136	0	151	406.06	110.57
10137	0	149	405.31	111.11
10138	53.57	146	405.24	112.38
10139	221.41	146	404.94	112.25
10140	0	160	410.31	108.51
10141	0	147	404.92	111.81
10142	53.57	146	404.84	112.21
10143	0	138	404.92	115.71
10144	0	147	405.06	111.87
10150	0	159	399.83	104.4
10155	3,571.20	160	391.92	100.54
10160	17.86	147	389.02	104.92
10180	17.86	151	405.71	110.42
10200	0	163	410.14	107.14

Phase 4 - Hour 0:00

ID	Demand (gpm)	Elevation (ft)	Grade (ft)	Pressure (psi)
10202	0	163	409.94	107.05
11000	0	81	287.28	89.42
11010	57.14	85	286.76	87.46
11020	0	83	287.28	88.56
11030	0	80	287.28	89.86
11040	0	83	287.28	88.56
11050	0	84	287.28	88.12
11060	0	87	287.28	86.82
11070	0	92	287.28	84.65
11080	0	86	287.28	87.25
11090	0	85	287.28	87.69
11100	0	86	287.28	87.25
11110	0	83	287.28	88.56
11120	0	81	287.28	89.42
11130	0	79	287.28	90.29
11140	0	79	287.28	91.16
11150	0	81	287.28	89.42
11160	0	82	287.28	88.99
11170	0	81	287.28	89.42
11180	0	81	287.28	89.42
11190	0	79	287.28	90.29
11200	0	78	287.28	90.72
11210	0	81	287.28	89.42
11220	0	83	287.27	88.55
11230	0	85	287.27	87.68
11240	0	83	287.27	88.55
11250	0	83	287.27	88.55
11260	0	86.5	287.22	87.01
11270	0	89	287.17	85.91
11280	17.86	90.5	287.15	85.25
11290	0	90	287.15	85.46
11300	0	89	287.15	85.9
11310	0	93	287.15	84.16
11320	0	87	287.15	86.76
11330	0	90		
11340	0	94	287.15	83.73
11350	0	94	287.15	83.73
11360	0	96	287.15	82.86
11370	0	99	287.15	81.56
11380	0	82	287.28	88.99
11390	0	84	287.28	88.12
11400	0	87	287.28	86.82
11500	0	91	285.73	84.42
11520	0	92	285.73	83.98
11530	0	93	285.73	83.55
11540	0	94	285.73	83.12
11550	0	90	285.73	84.85
11560 11570	0	84 91	285.73 285.71	87.45 84.47

Phase 4 - Hour 0:00

ID	Demand (gpm)	Elevation (ft)	Grade (ft)	Pressure (psi)
11580	0	88	285.71	85.71
11590	160.7	91	283.24	83.34

Phase 4 - Hour 0:00

ID	Demand (gpm)	Elevation (ft)	Grade (ft)	Pressure (psi)
1000	0	70	293.43	96.86
1010	0	74	293.26	95.05
1020	0	70	292.71	96.55
1030	99.36	83.5	288.59	88.91
1040	0	95.2	288.59	83.83
1050	0	80	288.59	90.42
1060	0	78	288.59	91.29
1070	43.2	95.4	287	83.06
1080	43.2	96.2	285.07	81.87
1090	130.69	103.8	283.7	77.99
1092	0	103	283.24	78.13
1094	0	102	283.42	78.64
1096	198.2	101	281.13	78.09
1098	42.85	105	283.24	77.27
1100	89.28	92	279.22	81.16
1110	246.41	96	276.58	78.28
1120	240.41	111.4	282.79	74.3
1130	0	115	281.76	72.29
1140	85.71	120	279.51	69.15
1150	05.71	113.4	282.72	73.4
1160	0	132	280.26	64.27
1170	0	132	279.71	64.27
	0	117.5		
1180			279.47	70.21
1190	0	69	279.47	91.24
1200 1202	43.2	115.6 111	279.12 278.21	70.89 72.49
1202	0	110	278.21	72.49
1203	0	118	278.21	69.45
1204	0	118	277.91	69.32
	0	116.8	277.18	
1210	0			69.53
1211	0	120.5	276.67	67.7
1220		121	274.3	66.46
1231	0	124	273.83	64.95
1232	0	125	273.77 273.51	64.49
1233		127		63.51
1234	0	127	273.51	63.51
1235	0	129	273.51	62.65
1240	25	117.8	271.02	66.42
1241	0	123	270.32	63.86
1250	0	127.4	268.18	61.03
1260	64.39	122.6	268.18	63.11
1270	64.28	132.4	266.36	58.07
1280	71.42	141.5	261.65	52.09
1285	629.92	138	263.74	54.51
1290	467.93	153.8	261.06	46.5
1300	467.83	147.2	255.97	47.15
1310	57.6	134	251.79	51.06
1320	0	134	250.94	50.69
1330	0	86	245.36	69.08
1333	0	94	245.84	65.82

Phase 4 - Hour 0:00

ID	Demand (gpm)	Elevation (ft)	Grade (ft)	Pressure (psi)
1334	40.32	96	245.62	64.86
1335	0	99	245.35	63.44
1336	0	105	244.61	60.52
1337	0	105	244.36	60.41
1338	248	108	243.97	58.94
1340	43.2	75.5	243.62	72.88
1341	0	96	245.62	64.86
1342	0	91	245.62	67.03
1343	0	91	245.62	67.03
1344	0	79	245.62	72.23
1345	0	77	245.62	73.1
1346	0	78	245.62	72.66
1347	0	94	245.62	65.73
1350	0	76.8	242.96	72.03
1360	0	78.2	242.96	71.42
1370	43.2	77.6	242.47	71.47
1380	0	77.2	240.99	71
1381	0	77.2	240.99	71
1390	0	66.8	240.99	75.51
1400	0	75.5	240.04	71.33
1410	728	74.2	237.58	70.83
1411	0	74.2	237.58	70.83
1420	104.08	127	273.14	63.35
1430	0	145	273.14	55.55
1440	0	144	273.14	55.98
1500	0	86	271.59	80.45
1502	21.43	90.5	278.18	81.36
1504	89.28	92	274.49	79.11
1506	0	89	274.34	80.35
1510	0	84.4	271.59	81.14
1520	82.08	88.3	270.71	79.07
1530	0	88.8	265.11	76.43
1540	0	88.8	261.45	74.84
1550	21.43	90.2	259.25	73.28
1560	0	91.8	245.78	66.75
1570	0	92.4	237.1	62.73
1580	239.64	92.4	231.15	60.15
1590	0	95.6	217.63	52.9
1595	0	97	209.12	48.6
1596	582.11	97	208.27	48.23
1600	86.4	89.5	284.14	84.38
1610	56.16	89.3	284.02	84.41
1620	0	89.5	283.74	84.21
1630	0	90	283.37	83.83
1640	0	87.3	283.37	85
1641	0	89	283.37	84.26
1650	0	92	282.76	82.7
1660	260.7	96.6	273.03	76.48
1665	0	107	273.03	71.98
1670	0	91.3	282.76	83

Phase 4 - Hour 0:00

ID	Demand (gpm)	Elevation (ft)	Grade (ft)	Pressure (psi)
1680	0	93	282.76	82.26
1690	0	86.6	282.76	85.04
1691	0	86.6	282.76	85.04
1693	0	86.6	744.1	285.03
1700	0	85.8	744.1	285.37
1710	0	81.8	744.1	287.11
1712	0	81	744.1	287.45
1714	0	77	744.1	289.19
1716	0	77	744.1	289.19
1720	0	79.2	744.1	288.23
1730	0	83.8	744.1	286.24
1740	0	81.4	744.1	287.28
1750	0	80.4	744.1	287.71
1755	0	76	744.1	289.62
1757	0	75	744.1	290.05
1758	0	75	960.1	383.69
2010	0	68.5	292.46	97.09
2020	0	66	291.48	97.74
2030	0	71	289.85	94.87
2040	0	71	289.85	94.87
2050	0	73.5	289.25	93.53
2060	0	72	288.41	93.81
2065	0	69	288.41	95.11
2070	0	75	286.5	91.68
2080	0	74.5	286.5	91.9
2090	0	75	286.5	91.68
2100	0	75.6	285.08	90.81
2110	0	77	284.71	90.04
2120	43.2	77	284.59	89.99
2130	43.2	70.4	284.58	92.85
2140	47.52	66.4	284.57	94.58
2150	0	62.8	284.57	96.14
2160	0	77	283.86	89.68
2170	0	76.5	283.86	89.89
2180	0	77.2	283.86	89.59
2190	0	77.8	283.8	89.3
2191	1,071.36	77.8	283.79	89.3
2200	43.2	73.5	283.3	90.95
2210	0	73.6	283.3	90.91
2220	0	73.4	283.3	90.99
2230	43.2	75	282.8	90.08
2240	43.2	81	282.57	87.38
2245	138.24	79	282.46	88.2
2250	107.14	70.5	274.52	88.44
2255	86.4	74	276.73	87.88
2256	0	74	276.95	87.98
2260	0	71.8	274.52	87.88
2270	0	72.4	274.52	87.62
2280	0	72.8	274.52	87.44
2290	0	70	273.83	88.36

Phase 4 - Hour 0:00

ID	Demand (gpm)	Elevation (ft)	Grade (ft)	Pressure (psi)
2300	139.97	64.2	265.73	87.36
2310	0	68	273.83	89.23
2320	0	66.6	273.83	89.83
2330	0	67.8	273.83	89.31
2340	0	75	273.83	86.19
2350	0	67	273.83	89.66
2360	0	84.8	282.37	85.65
2370	43.2	88.5	282.51	84.1
2380	0	94	283.02	81.94
2390	107.14	98	283.47	80.4
2400	0	100.5	283.68	79.41
2410	0	104.5	283.97	77.8
2420	0	102.8	283.97	78.54
2430	51.78	109.6	293.39	79.67
2440	0	113.6	303.62	82.37
2442	0	112	301.22	82.03
2444	0	112	308.41	85.14
2446	0	112	308.41	85.14
2447	0	112	308.41	85.14
2448	507.11	112	308.41	85.14
2450	0	114.8	309.88	84.57
2460	0	118.3	325.95	90.01
2463	0	118		84.7
2464	725.76	115	311.63	85.24
2465	0	116	316.01	86.71
2466	0	120	313.39	83.83
2467	0	120	313.39	83.83
2468	0	116	313.39	85.57
2469	0	130	313.39	79.5
2470	0	117.4	323.52	89.35
2471	0	115	313.39	86
2472	0	132.5	313.39	78.42
2473	0	119.6	313.39	84.01
2474	0	120	313.39	83.83
2476	0	120	313.39	83.83
2480	75.34	116.8	322.86	89.33
2487	0	94	283.02	81.94
2489	0	113.6	303.67	82.39
2500	0	96.2	283.68	81.27
2501	0	96.2	283.68	81.27
3000	0	130	283.91	66.72
3001	25	130	283.91	66.72
3010	25	130	293.23	70.76
3012	0	138	293.23	67.29
3014	0	130	293.23	70.76
3016	0	137.6	293.23	67.46
3030	0	148.8	305.04	67.73
3040	92.9	156.8	315.92	68.98
3050	249.98	155	321.35	72.11
3055	997.85	153	199.36	20.09
5055	331.00	100	199.30	20.09

Phase 4 - Hour 0:00

ID	Demand (gpm)	Elevation (ft)	Grade (ft)	Pressure (psi)
3060	0	153.2	336.2	79.33
3070	0	152.7	358.86	89.37
3080	0	155.8	389.41	101.27
3090	0	158.8	404.66	106.58
3100	0	165.2	426.85	113.43
3105	0	167	426.85	112.64
3107	0	164	426.85	113.95
3109	0	200	465.61	115.14
3110	0	208.6	461.61	109.68
3113	0	187	459.42	118.1
3120	0	202.6	463.49	113.1
3125	0	215	462.79	107.42
3130	0	229.8	464.48	101.73
3140	159.84	222.2	465.61	105.52
3150	159.04	268.8	467.22	86.01
3160	0	203.2	467.22	114.78
3170	0	192.2	469.4	120.17
3180	0	185.6	468.96	122.84
3190	0	192.2		119.96
3200	53.57		468.93	115.27
		203	468.9	
3201	0	203	468.9	115.27
3210	0	184	464.65	121.66
3220	0	250	461.59	91.72
3230	0	259	461.59	87.82
3240	0	280	461.59	78.72
3250	0	245	461.59	93.89
3260	0	280	461.58	78.71
3270	0	262	461.57	86.51
3280	0	235	461.57	98.22
3300	0	300	467.22	72.49
3310	0	435	467.22	13.97
4000	43.2	83	282.21	86.36
4010	0	82.4	282.17	86.6
4020	0	81.8	282	86.79
4030	60.48	75.2	281.3	
4040	0	75.2	280.95	89.19
4050	0	73.6	280.75	89.8
4060	0	72	280.63	90.44
4070	0	71	280.48	90.81
4080	64.8	70	280.07	91.07
4090	0	90.2	277.86	81.35
4100	0	99.5	274.16	75.71
4110	0	100.6	274.16	75.24
4120	0	102.8	273.93	74.18
4125	0	110	254.85	62.79
4130	0	114	237.65	53.6
4135	0	118	232.11	49.47
4140	221.41	120	231.38	48.28
4150	0	125	225.03	43.36
4160	0	119	211.31	40.02

Phase 4 - Hour 0:00

ID	Demand (gpm)	Elevation (ft)	Grade (ft)	Pressure (psi)
4170	0	119	359.72	104.35
5000	0	115	322.86	90.11
5008	0	117	322.86	89.24
5010	0	120	322.86	87.94
5020	0	127	354.47	98.61
5026	0	130	354.47	97.31
5030	0	126	322.86	85.34
5040	0	126	381.39	110.71
5050	0	135	381.39	106.81
5060	0	135	381.12	106.69
5065	0	136	380.84	106.14
5070	539.25	138	331.17	83.74
5080	96.42	136	381.47	106.41
5090	0	138	381.57	105.59
5095	0	145	383.15	103.24
5100	0	141	382.33	104.62
5108	0	136	354.47	94.71
5110	0	136	354.47	94.71
5120	57.14	154	384.51	99.92
5130	0	148	384.51	102.52
5133	0	130	354.47	97.31
5134	0	155	387.91	100.97
5135	146.42	155	387.91	100.97
5140	0	155	387.16	100.64
5150	0	185	393.1	90.21
5160	26.78	140	381.25	104.58
5170	0	143	381	103.17
5180	21.43	141	380.87	103.98
5190	32.14	146	380.83	101.8
5200	635.67	144	380.72	102.62
5210	0	151	377.13	98.03
5212	285.7	150	373.65	96.95
5220	0	139	381.02	104.92
5230	0	138	380.68	105.2
5240		138	380.68	105.2
5245	0	138	380.77	105.24
5250	75	137	379.24	105.01
5260	0	138	379.24	104.58
5270	16.07	147	381.62	101.71
5280	303.8	141	382.16	104.54
5290	0	139	382.16	105.41
5300	0	146	382.96	102.72
5310	0	145	382.96	103.16
5320	21.43	150	383.18	101.08
5330	0	157	384.86	98.78
5340	189.27	153	371.58	94.76
5350	0	164	385.88	96.19
5360	0	170	385.88	93.59
5370	0	164	386.7	96.54
5380	0	175	338.16	70.73
5500	U	173	550.10	70.73

Phase 4 - Hour 0:00

ID	Demand (gpm)	Elevation (ft)	Grade (ft)	Pressure (psi)
5390	396.4	175	332.02	68.07
5400	174.99	170	336.91	72.35
5410	8.04	175	390.56	93.44
5420	16.07	190	397.03	89.75
5430	34.82	210	399.81	82.28
5440	0 1.02	205	399.81	84.45
5450	0	240	404.74	71.41
5460	0	352	531.35	77.75
5461	0	352	411.35	25.73
5462	0	352	411.35	25.73
5463	0	200	461.8	113.49
5464	0	352	411.35	25.73
5465	0	515	473.45	-18.01
5466	2	352	411.35	25.73
5467	0	280	461.81	78.81
5470	0	240	531.35	126.3
5490	0	135	380.77	106.54
5500	0	130	381.39	108.98
6000	0	183	450.56	115.99
6002	0	185	450.56	115.12
6004	0	190	446.31	111.11
6008	0	255	433.56	77.41
6010	0	197	446.31	108.08
	0	204.2	445.45	104.58
6020 6042	0	195	419.66	97.39
6043	0	199	419.66	95.66
6044	0	191	419.66	99.12
6045	0	198	419.66	96.09
6046	0	190	419.66	99.56
6047	0	200	419.66	95.22
6048	0	290	419.66	56.21
6049	428.54	296	419.66	53.61
6052	420.54	185	454.19	116.7
6054	0	283.19	424.4	61.22
6056		325.17	413.05	38.1
6058	0	336.83	411.35	32.31
6060	0	155.8	389.41	101.27
6062	0	155.8	259.31	45.22
6064	482.11	155	227.64	31.49
6066	462.11	100	249.64	64.87
6068	0	200	249.64	21.52
6070	0	180	249.64	30.19
6070	0	153.8	260.15	46.1
	0	400	461.81	26.79
6074 6075	0	180	249.64	30.19
	0			
6076	0	280	461.57	78.71
6077	0	200	249.64	21.52
6078		600	461.81	-59.91
6079	478.54	118	231.91	49.38
6080	0	320	461.8	61.47

Phase 4 - Hour 0:00

ID	Demand (gpm)	Elevation (ft)	Grade (ft)	Pressure (psi)
6081	0	320	461.8	61.47
6082	80.35	420	458.59	16.73
6084	0	360	461.8	44.13
6086	0	360	461.8	44.13
6088	0	340	461.8	52.8
6090	0	420	461.8	18.12
6092	0	200	461.8	113.49
6094	0	200	461.8	113.49
6095	48.36	200	461.8	113.49
6096	0	200	461.8	113.49
6097	0	146	159.72	5.95
6098	0	200	461.8	113.49
6099	0	146	159.89	6.02
6100	0	200	461.8	113.49
6101	0	146	259.9	49.38
6102	0	200	461.8	113.49
6103	0	153.8	461.8	133.52
6104	0	160	461.8	130.83
6105	0	100.5	129	12.35
6106	0	160	461.8	130.83
6108	99.99	184	464.65	121.66
6110	0	100	353.02	109.69
6112	0	100	353.02	109.69
7010	310	174	375.8	87.48
7020	24.8	183	372.88	82.31
7030	0	189	371.03	78.91
7040	0	192.4	370.23	77.09
7050	186	194	369.75	76.19
7060	1,232.56	197	356.56	69.17
7070	0	196	355.76	69.26
7080	96.72	188	346.7	68.8
8000	84.32	189	342.48	66.53
8010	14.88	186	321.6	58.78
8020	2,316.32	189.6	302.91	49.12
8030	305.04	194	302.38	46.98
8040	307.52	170.2	308.96	60.15
8050	250.48	177.4	299.57	52.96
8060	0	167	305.42	60.01
8070	1,182.96	161	298.73	59.71
8080	0	188.6	341.38	66.23
8090	3,209.12	189	339.89	65.41
8100	1,311.92	186.6	334.18	63.98
8108	624.96	184	328.13	62.48
8110	109.12	184	330.66	63.58
8112	14.88	183	323.73	61.01
8120	401.76	181.4	310.97	56.17
8130	773.76	178.8	291.75	48.96
8140	24.8	185.8	322.55	59.28
8148	153.76	196	317.58	52.71
8150	587.76	198	311.32	49.12

Phase 4 - Hour 0:00

ID	Demand (gpm)	Elevation (ft)	Grade (ft)	Pressure (psi)
9000	0	100	355.71	110.85
9010	0	150	348.32	85.97
9020	21.43	155	339.08	79.8
9030	0	145	339.08	84.13
9040	0	166	336.84	74.06
9048	317.44	170	331.63	70.07
9050	431.52	167	333.37	72.12
9060	0	176	333.37	68.22
9070	1,123.44	177	306.89	56.31
9080	0	188	320.37	57.38
9090	1,378.88	187	299.97	48.97
9092	1,279.68	187	294.79	46.73
9100	989.52	184	319.1	58.57
10000	0	192.2	469.4	120.17
10002	0	74	324	108.38
10004	0	130	283.91	66.72
10010	0	184	459.42	119.4
10090	0	184	464.65	121.66
10100	0	180	448.5	116.39
10110	14.88	180	441.25	113.25
10110	0	170	430.7	113.01
10130	0	165	425.91	113.1
10131	0	166	425.91	112.67
10131	0	168	425.9	111.8
10133	0	163	425.89	113.96
10133	0	157	425.88	116.56
10135	0	157	425.88	116.56
10136	0	151	425.86	119.15
10137	0	149	425.85	120.01
10137	0	146	425.85	121.31
10139	0	146	425.84	121.31
10140	0	160	418.6	112.1
10141	0	147	425.83	120.87
10141	0	146	425.83	121.31
10143	32.14			124.77
10144	0	147	425.84	120.88
10150	357.12	159	409.52	108.6
10155	0	160	403.39	105.51
10160	282.12	147	393.83	103.51
10180	0	151	425.85	119.15
10200	0	163	425.89	113.96
10200	0	163	425.89	113.96
11000	0	81	282.16	87.2
11010	0	85	282.16	85.47
11020	0	83	282.16	86.33
11020	0	80	282.16	87.63
11040	0	83	282.15	86.33
	0	84		
11050			282.15	85.9 84.50
11060	0	87	282.13	84.59
11070	0	92	282.13	82.42

Phase 4 - Hour 0:00

ID	Demand (gpm)	Elevation (ft)	Grade (ft)	Pressure (psi)
11080	0	86	282.12	85.02
11090	0	85	282.12	85.45
11100	0	86	282.11	85.02
11110	0	83	282.11	86.31
11120	0	81	282.11	87.18
11130	0	79	282.11	88.05
11140	0	77	282.11	88.92
11150	0	81	282.1	87.18
11160	0	82	282.1	86.75
11170	0	81	282.1	87.18
11180	0	81	282.09	87.17
11190	0	79	282.09	88.04
11200	0	78	282.09	88.47
11210	0	81	282.08	87.17
11220	0	83	280.76	85.73
11230	207.13	85	280.18	84.61
11240	0	83	280.76	85.73
11250	0	83	280.95	85.81
11260	0	86.5	280.76	84.21
11270	0	89	280.76	83.13
11280	0	90.5	280.76	82.48
11290	0	90	280.76	82.69
11300	0	89	280.76	83.13
11310	0	93	280.76	81.39
11320	0	87	280.76	83.99
11330	0	90	280.76	82.69
11340	0	94	280.76	80.96
11350	0	94	280.76	80.96
11360	0	96	280.76	80.09
11370	0	99	280.76	78.79
11380	0	82	282.08	86.74
11390	0	84	282.08	85.87
11400	0	87	282.08	84.57
11500	0	91	277.86	81.01
11520	0	92	277.86	80.57
11530	0	93	277.86	80.14
11540	0	94	277.86	79.71
11550	0	90	277.86	81.44
11560	0	84	277.86	84.04
11570	0	91	277.86	81.01
11580	0	88	277.86	82.31
11590	0	91	277.86	81.01

SECTION VI

CENTRAL BASIN MUNICIPAL WATER DISTRICT RECYCLED WATER MASTER PLAN

TECHNICAL MEMORANDUM NO. 6 – ECONOMIC ANALYSIS

The purpose of this Technical Memorandum No. 6 is to outline the basis for the cost estimating and economic analysis for the subject master plan as well as the results of those economic analyses. The economic feasibility evaluation will be conducted to determine the number of years to recover the cost of construction pipeline extension to individual recycled water customers. Our evaluation will be based on recovering the construction costs through the sale of recycled water. The following is a summary of the assumptions for operation and maintenance costs, declining block rate, projected operating/revenue costs, current wholesale/retail water rates, groundwater rates, and peaking factor

ANNUAL OPERATION AND MAINTENANCE COSTS

CBMWD purchases Tittle 22 water from County Sanitation Districts of Los Angeles County (CSDLAC) at a varying rate. While this cost will vary annually for purposes of this master plan, \$110 per acre-foot (including energy and chlorine) has been used. In addition, an operation and maintenance cost of \$40 per AF, administration charge of \$40 per AF and lost potable revenue cost of \$9.23/AF.

RECYCLED WATER RATES

CBMWD wholesales recycled water to water utilities on a declining block rate structure based on demand. Table 6-1 outlines the declining block rates.

Table 6-1
CBMWD Declining Block Rate (Wholesale)

0 to 25 AFY	\$266/AF
25 to 50 AFY	\$246/AF
50 to 100 AFY	\$226/AF
100 and above	\$206/AF

PROJECTED OPERATING/REVENUE COSTS

Revenue will be based on sale of recycled water under the declining block rate structure described above and additional revenue from the MWD rebate of \$250 per AF. CBMWD's agreement with MWD provides the \$250 rebate for up to 10,500 AFY. Table 6-2 indicates projected project operating/revenue costs. The project operating/revenue costs will be based on an assumed demand from the customer assessment.

PRESENT WORTH EVALUATION

This method uses the present worth of expenses and revenues over a 25-year period. The financial assumptions are footnoted on Table 6-2. The economic evaluation further described later in this Section.

Table 6-2 and 6-3 summarize the financial assumptions used in the evaluation. The project operating/revenue costs is based on the estimated demand from the customer assessment.

Table 6-2
CBMWD Projected Annual Operating/Revenue Costs

Items/Description	Assumption
	Present Worth Costs (1)
Expense	
Capital Cost (2)	Determined for each Pipeline
O&M (3)	\$1,915
Production	AF
O&M	\$697
Administration	\$697
Lost Potable Revenue	\$161
Total Expenses	To Be Determined
Revenue	
Grants (4)	25% of capital cost
Maximum MWD Local Projects Program Rebate (5)	\$4,250/AF
Recycled Water Rate (6)	\$4,686
Total Revenue	Determined for each Pipeline
Revenue/Expense Ratio	Determined for each Pipeline

- (1) Present Worth is over a period of 25 years
- (2) Does not include investment in the existing recycled water system
- (3) O&M expenses escalated at 3% per year
- (4) USBR Grant is 25% of Capital Costs
- (5) LRP Rebate varies on the cost of the program. LRP rebate for up to 10,500 AFY
- (6) Rates escalate at 2% per year

PEAKING FACTOR

It is assumed that peak day demand is essentially the same as peak monthly irrigation demand for facility planning purposes. This is a reasonable because not all customer will be irrigating on the same day. Since each customer should have an irrigation schedule spanning the entire week, it is expected that the peak day demands will not vary significantly from day to day in a given month. It is further assumed that the "true" peak day irrigation demand conditions (all customer irrigating on the same day) occur so rarely that the cost of providing facilities to meet these demands is not justified. Therefore, a peak day demand factor of 2.5 times average day demand is assumed

Peaking hour delivery demands for irrigation systems are a function of the length of daily irrigation periods. On the basis of experience with implemented recycled water programs, a peaking delivery factor of 2.7 times peak day demand is used to estimate peak delivery demands, assuming a 9-hour-per-day cycle (24 hours/9 hours = 2.7). This peaking factor assumes that irrigation demands are uniform over the 9-hour daily irrigation period. Actual peaking requirements can be minimized during program implementation by emphasizing water management and staggering irrigation periods between customers.

Peaking hour delivery demands for industrial systems are a function of the length of daily industrial usage periods. On the basis of experience and CBMWD current policy, a peaking delivery factor of 4.0 times peak day demand is used to estimate peak delivery demands.

A summary of peaking factors assumed for landscape irrigation and industrial usage in this master plan are provided below:

Peak Day Demand: = 2.5 x Average Day Demand (Irrigation and Industrial)

Peak Delivery (Hourly) Demand =2.7 x Peak Day Demand (Irrigation and Industrial) 5.76 x Average Day Demand(Irrigation and Industrial)

ECONOMIC FEASIBILITY FOR PHASE I THROUGH IV

Customer information, hydraulic criteria and preliminary pipe sizes were discussed with the District and local purveyors. For the phasing plan, which is outlined in Technical Memorandum No. 7, as well as the economic feasibility study, CBMWD system was divided into four separate phases. Each phase contains subphases in order to assist with assigning construction priorities. Phase I has a total of 16 subphases with 15 of those subphases requiring small service laterals off of the existing pipelines. The remaining subphase for Phase I is a 0.25 mile zone from the centerline of the existing pipeline. Phase II and III have two subphase and Phase IV has three subphases. Potential customers are separated into each of the above described subphases as discussed in Section II. The total demand for Phases I through IV is 8,294 AFY,

768 AFY, 2200 AFY, an 9,441 AFY, respectively. Data assessment of the potential customers has been performed in order to provide the District with realistic expectations for implementing the expansion of the recycled water system. As shown on the Phase I through IV reference maps, the recycled water distribution system has potentially 24 major areas of construction. Considerations of sizes from 4-inch to 36-inch pipeline sizes were calculated for the selected alignments with a variety of linear foot costs. Refer to Table 6-3 for the pipelines sizes and linear foot costs.

Table 6-3
Pipeline Sizes and Linear Foot Costs

Pipeline Size	Cost per Linear Foot
36-inch	\$240/L.F.
30-inch	\$200/L.F.
24-inch	\$185/L.F.
20-inch	\$175/L.F.
18-inch	\$165/L.F.
16-inch	\$125/L.F.
12-inch	\$90/L.F.
10-inch	\$75/L.F.
8-inch	\$65/L.F.
6-inch	\$60/L.F.
4-inch	\$45/L.F.

Shown in the attached Exhibit A is the length of pipe required between the potential customers and the existing main recycled water distribution lateral, the pipeline unit cost, the cost of construction the pipeline extension, percentage costs for engineering and construction management and percentage for contingency. The extension letter identified in Exhibit A corresponds with the extension shown on the Phase I through IV reference maps. For example, the first priority for recycled water conversion in Phase I is extension "E" with nine potential industrial recycled water customers. The financial summary which has the recycled water demand, capital, annual, and net cost, which are detailed in Exhibit B are summarized in Table 6-4.

Table 6-4 Financial Summary

Phase and Subphase	Recycled Water Demand (AFY)	Capital Cost (\$)	Revenue/Expense Ratio
Ia	600	\$686,250	2.00
Ib	24	\$206,325	0.92
Id	15	\$199,031	0.73
Ie	464	\$516,500	2.01
If	19	\$327,019	0.64
Ig	26	\$211,575	0.95
Ih	50	\$161,881	1.45
Ii	27	\$468,431	0.64
Ij	30	\$322,338	0.82
Ik	80	\$168,563	1.70
I1	204	\$1,179,000	1.12
Im	136	\$597,175	1.28
In	18	\$117,338	1.06
Io	106	\$654,525	1.09
Ip	5,684	\$5,590,075	2.06
Iq	811	\$1,753,581	1.68
IIa	527	\$10,078,469	0.61
IIb	241	\$2,169,819	0.90
IIIa	878	\$4,906,706	1.14
IIIb	1,322	\$8,794,056	1.05
IVa	1,252	\$7,584,425	1.10
IVb	58	\$7,082,663	0.31
IVc	8,131	\$13,124,925	1.84
Total	20703	\$66,900,669	

CAPITAL COSTS

Capital construction cost estimates for Phases I through IV are \$13.1 million, \$12.2 million, \$13.7 million and \$27.8 million, respectively. The capital costs are directly attributable to pipeline and other facility requirements as well as the number of customers that must be connected to the system. Detailed breakdowns of all cost estimates are contained in Exhibit B.

REVENUE/EXPENSE RATIOS

The revenue/expense ratio varied significantly between subphases with the most economical being Phase I P with revenue/expense ratio of 2.06, the least economical is Phase IV B with a revenue/expense ration of 0.31.

Technical Memorandum No. 6 Exhibit "A"

Technical Memorandum No. 6 Exhibit "B"

USGWMWD

	ltem	Quantity	Unit	Unit Cost	Total
				(\$)	(\$)
1	8-inch Distribution Pipe	13,000	L.F.	\$65	\$845,000
2	6-inch Distribution Pipe	6,000	L.F.	\$60	\$360,000
	Subtotal USGVMWD				\$1,205,000
10%	Engineering and Construction Management				\$120,500
	15% Contingency	•			\$180,750
	Total USGVMWD				\$1,506,250

LBWD

		ltem	Quantity	Unit	Unit Cost	Total
					(\$)	(\$)
	1	8-inch Distribution Pipe	9,000	L.F.	\$65	\$585,000
	2	6-inch Distribution Pipe	2,600	L.F.	\$60	\$156,000
		Subtotal LBWD				\$741,000
109	% Eng	gineering and Construction Management				\$74,100
		15% Contingency				\$111,150
		Total LBWD				\$926,250

WBMWD

	ltem	Quantity	Unit	Unit Cost	Total
				(\$)	(\$)
1	20-inch Distribution Pipe	24,000	L.F.	\$175	\$4,200,000
2	16-inch Distribution Pipe	18,000	L.F.	\$125	\$2,250,000
	Subtotal Phase IV c				\$6,450,000
10% E	ngineering and Construction Management				\$645,000
	15% Contingency				\$967,500
	Total Phase IV c				\$8,062,500

Phase la

	ltem	Quantity	Unit	Unit Cost	Total
				(\$)	(\$)
1	30-inch Distribution Pipe	2,100	L.F.	\$200	\$420,000
2	4 MG Reservoir	600	A.F.	\$215	\$129,000
	Subtotal Phase la				\$549,000
10% En	gineering and Construction Management				\$54,900
	15% Contingency				\$82,350
	Total Phase la				\$686,250

^{(2) 4} MG Reservoir should be constructed to support Phase 1 demand. The cost of the reservoir was prorated \$215 /AF as determined by dividing the cost of the resvr. by the total demand in Phase 1

Phase Ib

	ltem	Quantity	Unit	Unit Cost (\$)	Total (\$)
1	8-inch Distribution Pipe	2,460	L.F.	\$65	\$159,900
2	4 MG Reservoir	24	A.F.	\$215	\$5,160
	Subtotal Phase It)			\$165,060
10% E	ingineering and Construction Managemen	t			\$16,506
	15% Contingency	/			\$24,759
	Total Phase It)			\$206,325

^{(2) 4} MG Reservoir should be constructed to support Phase 1 demand. The cost of the reservoir was prorated \$215 /AF as determined by dividing the cost of the resvr. by the total demand in Phase 1

Phase Id

	ltem	Quantity	Unit	Unit Cost	Total
				(\$)	(\$)
1	6-inch Distribution Pipe	2,600	L.F.	\$60	\$156,000
2	4 MG Reservoir	15	A.F.	\$215	\$3,225
	Subtotal Phase Id				\$159,225
10% En	gineering and Construction Management				\$15,923
	15% Contingency				\$23,884
	Total Phase Id				\$199,031

^{(2) 4} MG Reservoir should be constructed to support Phase 1 demand. The cost of the reservoir was prorated \$215 /AF as determined by dividing the cost of the resvr. by the total demand in Phase 1

Phase le

	ltem	Quantity	Unit	Unit Cost (\$)	Total (\$)
1	6-inch Distribution Pipe	5,224	L.F.	\$60	\$313,440
2	4 MG Reservoir	464	A.F.	\$215	\$99,760
	Subtotal Phase le	1			\$413,200
10% E	ngineering and Construction Management	t			\$41,320
	15% Contingency	,			\$61,980
	Total Phase le	l.			\$516,500

^{(2) 4} MG Reservoir should be constructed to support Phase 1 demand. The cost of the reservoir was prorated \$215 /AF as determined by dividing the cost of the resvr. by the total demand in Phase 1

Phase If

	ltem	Quantity	Unit	Unit Cost	Total
				(\$)	(\$)
1	8-inch Distribution Pipe	3,962	L.F.	\$65	\$257,530
2	4 MG Reservoir	19	A.F.	\$215	\$4,085
	Subtotal Phase If				\$261,615
10% E	ngineering and Construction Management				\$26,162
	15% Contingency				\$39,242
	Total Phase If				\$327,019

^{(2) 4} MG Reservoir should be constructed to support Phase 1 demand. The cost of the reservoir was prorated \$215 /AF as determined by dividing the cost of the resvr. by the total demand in Phase 1

Phase Ig

	ltem	Quantity	Unit	Unit Cost	Total
				(\$)	(\$)
1	8-inch Distribution Pipe	2,518	L.F.	\$65	\$163,670
2	4 MG Reservoir	26	A.F.	\$215	\$5,590
	Subtotal Phase Ig				\$169,260
10% E	ngineering and Construction Management				\$16,926
	15% Contingency			\$25,389	
	Total Phase Ig				\$211,575

^{(2) 4} MG Reservoir should be constructed to support Phase 1 demand. The cost of the reservoir was prorated \$215 /AF as determined by dividing the cost of the resvr. by the total demand in Phase 1

Phase Ih

		ltem	Quantity	Unit	Unit Cost (\$)	Total (\$)
	1	8-inch Distribution Pipe	1,827	L.F.	\$65	\$118,755
	2	4 MG Reservoir	50	A.F.	\$215	\$10,750
		Subtotal Phase Ih				\$129,505
1	0% En	gineering and Construction Management				\$12,951
		15% Contingency				\$19,426
		Total Phase Ih				\$161,881

^{(2) 4} MG Reservoir should be constructed to support Phase 1 demand. The cost of the reservoir was prorated \$215 /AF as determined by dividing the cost of the resvr. by the total demand in Phase 1

Phase li

	ltem	Quantity	Unit	Unit Cost	Total
				(\$)	(\$)
1	8-inch Distribution Pipe	5,676	L.F.	\$65	\$368,940
2	4 MG Reservoir	27	A.F.	\$215	\$5,805
	Subtotal Phase li				\$374,745
10% E	ngineering and Construction Management				\$37,475
	15% Contingency				\$56,212
	Total Phase li				\$468,431

^{(2) 4} MG Reservoir should be constructed to support Phase 1 demand. The cost of the reservoir was prorated \$215 /AF as determined by dividing the cost of the resvr. by the total demand in Phase 1

Phase IIa

	Item	Quantity	Unit	Unit Cost	Total
				(\$)	(\$)
1	30-inch Distribution Pipe	35,380	L.F.	\$200	\$7,076,000
2	18-inch Distribution Pipe	4,758	L.F.	\$165	\$785,070
3	8-inch Distribution Pipe	1,269	L.F.	\$65	\$82,485
4	6-inch Distribution Pipe	1,987	L.F.	\$60	\$119,220
	Subtotal Phase Ila				\$8,062,775
10% Engineering and Construction Management					\$806,278
15% Contingency					\$1,209,416
	Total Phase IIa				\$10,078,469

Phase IIb

	ltem	Quantity	Unit	Unit Cost	Total
				(\$)	(\$)
1	12-inch Distribution Pipe	16,714	L.F.	\$90	\$1,504,260
2	8-inch Distribution Pipe	3,563	L.F.	\$65	\$231,595
Subtotal Phase IIb					\$1,735,855
10% E	ngineering and Construction Management				\$173,586
	15% Contingency				\$260,378
	Total Phase IIb				\$2,169,819

(1) See Exhibit D for leasing costs

Phase Illa

	ltem	Quantity	Unit	Unit Cost	Total
				(\$)	(\$)
2	30-inch Distribution Pipe	3,348	L.F.	\$200	\$669,600
3	16-inch Distribution Pipe	15,326	L.F.	\$125	\$1,915,750
4	12-inch Distribution Pipe	1,585	L.F.	\$90	\$142,650
5	8-inch Distribution Pipe	18,421	L.F.	\$65	\$1,197,365
	Subtotal Phase Illa				\$3,925,365
10% Er	ngineering and Construction Management				\$392,537
	15% Contingency				\$588,805
	Total Phase Illa				\$4,906,706

Phase IIIb

	Item	Quantity	Unit	Unit Cost (\$)	Total (\$)
1	18-inch Distribution Pipe	13,754	L.F.	\$165	\$2,269,410
2	16-inch Distribution Pipe	24,757	L.F.	\$125	\$3,094,625
3	8-inch Distribution Pipe	7,071	L.F.	\$65	\$459,615
4	6-inch Distribution Pipe	19,168	L.F.	\$60	\$1,150,080
5	4-inch Distribution Pipe	1,367	L.F.	\$45	\$61,515
	Subtotal Phase IIIb				\$7,035,245
10% E	ngineering and Construction Management				\$703,525
	15% Contingency				\$1,055,287
	Total Phase IIIb				\$8,794,056

⁽¹⁾ See Exhibit D for leasing costs

Phase Ij

	Item	Quantity	Unit	Unit Cost	Total
				(\$)	(\$)
1	8-inch Distribution Pipe	3,868	L.F.	\$65	\$251,420
2	4 MG Reservoir	30	A.F.	\$215	\$6,450
	Subtotal Phase Ij				\$257,870
10%	Engineering and Construction Management				\$25,787
	15% Contingency				\$38,681
	Total Phase lj				\$322,338

^{(2) 4} MG Reservoir should be constructed to support Phase 1 demand. The cost of the reservoir was prorated \$215 /AF as determined by dividing the cost of the resvr. by the total demand in Phase 1

Phase Ik

		ltem	Quantity	Unit	Unit Cost (\$)	Total (\$)
	1	8-inch Distribution Pipe	1,810	L.F.	\$65	\$117,650
	2	4 MG Reservoir	80	A.F.	\$215	\$17,200
		Subtotal Phase Ik				\$134,850
10)% En	gineering and Construction Management				\$13,485
		15% Contingency				\$20,228
		Total Phase Ik				\$168,563

^{(2) 4} MG Reservoir should be constructed to support Phase 1 demand. The cost of the reservoir was prorated \$215 /AF as determined by dividing the cost of the resvr. by the total demand in Phase 1

Phase II

	ltem	Quantity	Unit	Unit Cost	Total
				(\$)	(\$)
1	8-inch Distribution Pipe	13,836	L.F.	\$65	\$899,340
2	4 MG Reservoir	204	A.F.	\$215	\$43,860
	Subtotal Phase II				\$943,200
10% E	ingineering and Construction Management				\$94,320
	15% Contingency				\$141,480
	Total Phase II				\$1,179,000

^{(2) 4} MG Reservoir should be constructed to support Phase 1 demand. The cost of the reservoir was prorated \$215 /AF as determined by dividing the cost of the resvr. by the total demand in Phase 1

Phase Im

	ltem	Quantity	Unit	Unit Cost	Total
				(\$)	(\$)
1	8-inch Distribution Pipe	6,900	L.F.	\$65	\$448,500
2	4 MG Reservoir	136	A.F.	\$215	\$29,240
	Subtotal Phase Im				\$477,740
10% En	gineering and Construction Management				\$47,774
	15% Contingency				\$71,661
	Total Phase Im				\$597,175

^{(2) 4} MG Reservoir should be constructed to support Phase 1 demand. The cost of the reservoir was prorated \$215 /AF as determined by dividing the cost of the resvr. by the total demand in Phase 1

Phase In

		ltem	Quantity	Unit	Unit Cost (\$)	Total (\$)
	1	6-inch Distribution Pipe	1,500	L.F.	\$60	\$90,000
	2	4 MG Reservoir	18	A.F.	\$215	\$3,870
		Subtotal Phase In				\$93,870
·	10% Er	ngineering and Construction Management				\$9,387
		15% Contingency				\$14,081
		Total Phase In				\$117,338

^{(2) 4} MG Reservoir should be constructed to support Phase 1 demand. The cost of the reservoir was prorated \$215 /AF as determined by dividing the cost of the resvr. by the total demand in Phase 1

Phase lo

	ltem	Quantity	Unit	Unit Cost	Total
				(\$)	(\$)
1	16-inch Distribution Pipe	1,838	L.F.	\$125	\$229,750
2	12-inch Distribution Pipe	874	L.F.	\$90	\$78,660
3	6-inch Distribution Pipe	3,207	L.F.	\$60	\$192,420
4	4 MG Reservoir	106	A.F.	\$215	\$22,790
	Subtotal Phase Ila				\$523,620
10% E	ngineering and Construction Management				\$52,362
	15% Contingency	•			\$78,543
	Total Phase Ila				\$654,525

^{(2) 4} MG Reservoir should be constructed to support Phase 1 demand. The cost of the reservoir was prorated \$215 /AF as determined by dividing the cost of the resvr. by the total demand in Phase 1

Phase Ip

	ltem	Quantity	Unit	Unit Cost (\$)	Total (\$)
1	8-inch Distribution Pipe	50,000	L.F.	\$65	\$3,250,000
2	4 MG Reservoir	5,684	A.F.	\$215	\$1,222,060
	Subtotal Phase Ip				\$4,472,060
10% E	Ingineering and Construction Management				\$447,206
	15% Contingency	,			\$670,809
	Total Phase Ip				\$5,590,075

^{(2) 4} MG Reservoir should be constructed to support Phase 1 demand. The cost of the reservoir was prorated \$215 /AF as determined by dividing the cost of the resvr. by the total demand in Phase 1

Phase Iq

	Item	Quantity	Unit	Unit Cost (\$)	Total (\$)
1	8-inch Distribution Pipe	18,900	L.F.	\$65	\$1,228,500
2	4 MG Reservoir	811	A.F.	\$215	\$174,365
	Subtotal Phase IIa				\$1,402,865
10% I	Engineering and Construction Management				\$140,287
	15% Contingency				\$210,430
	Total Phase IIa				\$1,753,581

^{(2) 4} MG Reservoir should be constructed to support Phase 1 demand. The cost of the reservoir was prorated \$215 /AF as determined by dividing the cost of the resvr. by the total demand in Phase 1

Phase IV a

	ltem	Quantity	Unit	Unit Cost	Total
				(\$)	(\$)
1	16-inch Distribution Pipe	38,000	L.F.	\$125	\$4,750,000
2	6-inch Distribution Pipe	21,959	L.F.	\$60	\$1,317,540
	Subtotal Phase IV a				\$6,067,540
10% Er	ngineering and Construction Management				\$606,754
	15% Contingency	,			\$910,131
	Total Phase IV a				\$7,584,425

Phase IV b

	ltem	Quantity	Unit	Unit Cost (\$)	Total (\$)
1	24-inch Distribution Pipe	18,049	L.F.	\$185	\$3,339,065
2	16-inch Distribution Pipe	1,838	L.F.	\$125	\$229,750
3	12-inch Distribution Pipe	2,695	L.F.	\$90	\$242,550
4	8-inch Distribution Pipe	2,889	L.F.	\$65	\$187,785
5	6-inch Distribution Pipe	27,783	L.F.	\$60	\$1,666,980
	Subtotal Phase IV b				\$5,666,130
10% E	ngineering and Construction Management				\$566,613
	15% Contingency				\$849,920
	Total Phase IV b				\$7,082,663

(1) See Exhibit D for leasing costs

Phase IV c

	Item		Unit	Unit Cost	Total
				(\$)	(\$)
1	36-inch Distribution Pipe	14,518	L.F.	\$240	\$3,484,320
2	30-inch Distribution Pipe	3,890	L.F.	\$200	\$778,000
3	24-inch Distribution Pipe	8,067	L.F.	\$185	\$1,492,395
4	20-inch Distribution Pipe	3,262	L.F.	\$175	\$570,850
5	18-inch Distribution Pipe	10,567	L.F.	\$165	\$1,743,555
6	12-inch Distribution Pipe	11,524	L.F.	\$90	\$1,037,160
7	10-inch Distribution Pipe	613	L.F.	\$75	\$45,975
8	8-inch Distribution Pipe	5,777	L.F.	\$65	\$375,505
9	6-inch Distribution Pipe	16,203	L.F.	\$60	\$972,180
	Subtotal Phase IV c				\$10,499,940
10% Engineering and Construction Management					\$1,049,994
15% Contingency					\$1,574,991
	Total Phase IV c				\$13,124,925

SECTION VII

CENTRAL BASIN MUNICIPAL WATER DISTRICT RECYCLED WATER MASTER PLAN

TECHNICAL MEMORANDUM NO. 7 – PHASING PLAN

There is a wide range of issues that must be considered prior to implementing additional phases to the Central Basin Municipal Water District Recycled Water Program. The following factors have been taken into consideration to define and prioritize project phases:

- Cost of facilities vs. customer demand or revenue
- Ease or willingness of customers to connect to recycled water
- Cost of retrofits
- Regulatory requirements
- Community impacts
- Water utility involvement/cooperation
- Funding availability
- Reliability and operational costs considerations
- System flexibility

The Technical Memorandum presents some of the essential issues that must be considered by CBMWD prior to expanding the recycled water program.

ECONOMIC ISSUES

Two potential cost benefits associated with the expansion of the recycled water project are the avoided costs of developing new water supplies, which is emphasized by the water utility involvement/cooperation in this master plan and the revenue generated from connecting recycled water customers. The CBMWD current recycled water demand is approximately 4,000 AFY with an estimated 145 customers connected to the system. The Master Plan has identified an additional demand of over 20,000 AFY from approximately 430 customers.

Consideration of the necessary capital improvements, ease of construction, and revenue/expense ratio water the following comprises the phases shown in Figures 7-1 through 7-5:

- Phase I includes Sub-Phases A through Q Customers along the existing pipelines with relatively minor pipeline extensions and laterals.
- Phase II includes Sub-Phases A through B The Pico Loop currently under design with possible modifications for significant increased customers.

SECTION VII

Technical Memorandum No. 7

- Phase III includes Sub-Phase A through B The Montebello and Commerce Loop.
- Phase IV includes Sub-Phase A through C The Whittier, Lynwood and Vernon Loop.

In conjunction with expansion within CBMWD, possible services to adjacent agencies appear positive on an economic and ease or willingness of customers to connect to recycled water.

EXPANSION ISSUES

There are several expansion issues, which must be considered by CBMWD prior to expansion of the recycled water system. Some of these essential issues are discussed in the following paragraphs.

Currently the system is limited hydraulically. Without construction of the Pico Loop (Phase II) only 2,500 AFY of additional demand can be served by the system. The following Phase I P customers could potentially be served by the existing system:

Customer	(AFY)	Purveyor
Phase I-p		
ABC Rhubarb Farms & Herbs	12	Southern California Water Co. (SCWBELL)
Aeolian School	5	San Gabriel Valley Wtr. CoWhittier
Alchem Plastics Inc	7	Suburban Water Systems
American Mobile Home Park	41	Paramount, City of
Amusement Industry Inc	6	Downey, City of
Banana Dills Park	30	Paramount, City Of
Bellflower Uni. Sch.	11	Park Water Co.
BJ Svcs. Co.	7	Santa Fe Springs, City of
Burke Industries	17	Santa Fe Springs, City of
Calif. Golf Cntr.	32	Park Water Co.
California Industrial Products	74	Santa Fe Springs, City of
California Mobile Home	40	Paramount, City of
Caltrans I-710 & Imperial	17	Lynwood, City Of
Certified Plant	6	Downey, City of
City – Bellflower	8	Park Water Co.
City of Norwalk	18	Southern California Water Co.
City of Santa Fe Springs	7	Santa Fe Springs, City of
Continental Heat Treat	7	Santa Fe Springs, City of
Conway Western Express	16	Santa Fe Springs, City of
County of Los Angeles	57	Downey, City of
Daily Saw Service	6	Downey, City of
Dexter School	30	Whittier, City Of
Di Loreto Enterprises	7	Downey, City of
Downey Unified Woodruff	25	Downey, City of

Customer	(AFY)	Purveyor
Downey Unified School	24	Downey, City of
Downey Unified School	6	Downey, City of
Downey Unified School	12	Downey, City of
Downey Unified School	12	Downey, City of
Downey Unified School	19	Downey, City of
Downey Unified School	21	Downey, City of
Duke Properties	6	Downey, City of
Frigid Coil/Frick Inc.	9	Santa Fe Springs, City of
G & K Services	84	Santa Fe Springs, City of
Grainger / PM 19973	5	Santa Fe Springs, City Of
Hathaway 1, LLC	7	Santa Fe Springs, City of
Hollydale School	30	Southern California Water Co.
Horizon Growers	20	San Gabriel Valley Wtr. CoWhittier
Imperial Manor	46	Southern California water co.
Inland Container Corp.	18	Santa Fe Springs, City of
Insignia Commercial GRP	9	Santa Fe Springs, City of
Investment Dev. Serv. Business Park	15	Santa Fe Springs, City of
LA County Justice Center	307	Lynwood, City of
Lederman Bros	11	Santa Fe Springs, City of
Little Lake Cemetery	23	Santa Fe Springs, City Of
Longfellow School	6	Whittier, City Of
Los Amigos Golf Course	340	Los Angeles County Rancho Los Amigos
Los Nietos Intermediate School	11	Los Nietos Mutual Water Co.
Los Nietos Park	20	San Gabriel Valley Wtr. CoWhittier
Lucky Container Corp.	6	Vernon, City Of
Lynwood Unified School District	6	Park Water Co.
Manufactures Wre.	8	Downey, City of
Merrifield, Rl.	13	Downey, City of
Metal Surfaces	85	Southern California Water Co. (SCWBELL)
Metal Surfaces Inc.	57	Southern California Water Co.
Mkt Fix Unlimited Inc.	25	Downey, City of
MSH – Cogeneration Facility	200	Southern California Water Co.
Neighborhood Center (Santa Fe Spgs)	5	Santa Fe Springs, City Of
No Amer Rockwell	163	Downey, City of
Nobbs Family Trust	8	Santa Fe Springs, City of
Norwalk High School	44	Norwalk, City Of
Norwalk Sch Dst	23	Park Water Co.
Nnorwalk Sch. Elm.	18	Park Water Co.
Norwalk Sch-har.	20	Park Water Co.
Obregon School	8	Pico Rivera, City Of
Orange County Nursery	10	Cerritos, City of

Customer	(AFY)	Purveyor
Pacific Alloy Casting, Inc.	10	South Gate, City Of
Palm Growers Inc.	19	Downey, City of
Paradise Memorial Park	20	Santa Fe Springs, City Of
Paramount Petroleum Corp	417	Paramount, City of
Park meadows	6	Downey, City of
Park meadows	7	Downey, City of
Park meadows	8	Downey, City of
Park meadows	10	Downey, City of
Philadelphia Quartz	62	South Gate, City Of
Pico Park	25	Pico Water District
Potential Customer to be Identified	5	Bellflower-Somerset Mutual Water Co.
Potential Customer to be Identified	5	Bellflower-Somerset Mutual Water Co.
Potential Customer to be Identified	5	Bellflower-Somerset Mutual Water Co.
Potential Customer to be Identified	5	Bellflower-Somerset Mutual Water Co.
Potential Customer to be Identified	5	Bellflower-Somerset Mutual Water Co.
Potential Customer to be Identified	5	Bellflower-Somerset Mutual Water Co.
Potential Customer to be Identified	5	Bellflower-Somerset Mutual Water Co.
Potential Customer to be Identified	5	Bellflower-Somerset Mutual Water Co.
Potential Customer to be Identified	6	Bellflower-Somerset Mutual Water Co.
Potential Customer to be Identified	6	Bellflower-Somerset Mutual Water Co.
Potential Customer to be Identified	6	Bellflower-Somerset Mutual Water Co.
Potential Customer to be Identified	6	Bellflower-Somerset Mutual Water Co.
Potential Customer to be Identified	6	Bellflower-Somerset Mutual Water Co.
Potential Customer to be Identified	6	Bellflower-Somerset Mutual Water Co.
Potential Customer to be Identified	6	Bellflower-Somerset Mutual Water Co.
Potential Customer to be Identified	6	Bellflower-Somerset Mutual Water Co.
Potential Customer to be Identified	6	Bellflower-Somerset Mutual Water Co.
Potential Customer to be Identified	6	Bellflower-Somerset Mutual Water Co.
Potential Customer to be Identified	6	Bellflower-Somerset Mutual Water Co.
Potential Customer to be Identified	7	Bellflower-Somerset Mutual Water Co.
Potential Customer to be Identified	7	Bellflower-Somerset Mutual Water Co.
Potential Customer to be Identified	7	Bellflower-Somerset Mutual Water Co.
Potential Customer to be Identified	7	Bellflower-Somerset Mutual Water Co.
Potential Customer to be Identified	7	Bellflower-Somerset Mutual Water Co.
Potential Customer to be Identified	7	Bellflower-Somerset Mutual Water Co.
Potential Customer to be Identified	8	Bellflower-Somerset Mutual Water Co.
Potential Customer to be Identified	10	Bellflower-Somerset Mutual Water Co.
Potential Customer to be Identified	8	Whittier, City of
Potential Customer to be Identified	12	Whittier, City of
Prentiss Properties	9	Santa Fe Springs, City of
Queen Div / Shaw Ind.	196	Santa Fe Springs, City of

Customer	(AFY)	Purveyor
Rancho Santa Gertrudes School	14	San Gabriel Valley Wtr. CoWhittier
S.S. Dyeing	23	Southern California Water Co.
Santa's Forrest Xmas	6	Downey, City of
SEAACA	14	Downey, City of
Senior Home	11	Paramount, City Of
So. California Prop. Inc.	15	Santa Fe Springs, City of
Somerset Village	55	Paramount, City of
South Gate Park	100	South Gate, City Of
Southern Reception Center	46	Park Water Co.
St Francis Hospital	141	Lynwood, City of
St. John Bosco High School	35	Peerless Water Co.
Standard Precsion, Inc.	11	Santa Fe Springs, City of
Stone Container Corp	8	Santa Fe Springs, City of
Storopack Co.	22	Downey, City of
TCW Realty Advisors	9	Santa Fe Springs, City of
Transit Mixed Concrete Co.	18	Santa Fe Springs, City Of
Triangle Dist. Co.	9	Santa Fe Springs, City of
Tri-City Mobil	6	Downey, City of
Trojan Battery Company	7	Santa Fe Springs, City Of
United Drill Bushing	23	Downey, City of
Valley View Business Center	6	Suburban Water Systems
Villa Santa Fe Apartments	8	Santa Fe Springs, City Of
Viscara Nursery	6	Downey, City of
Ward Elementary School	25	Downey, City Of
West Whittier Elementary School	9	Whittier, City Of
Whittier Union High School District – Cont H.S.	20	Santa Fe Springs, City of
Will Rogers School	16	Lynwood, City of
Wintime Ltd.	10	Santa Fe Springs, City of
Abbot School	5	Park Water Co.
Cenco Refinery (Powerine)	1000	Santa Fe Springs, City Of
Columbus High School	33	Downey, City Of
Cpt. Unfd. Sch. Ds. (Whaley Jr. High)	19	Park Water Co.
Crockett Container Corporation	40	Santa Fe Springs, City Of
General Dyeing	261	Santa Fe Springs, City of
LA County Public Library	9	Southern California Water Co.
Los Angeles Co Recorder	10	Southern California Water Co.
Los Angeles Co Sheriff (Norwalk)	3	Southern California Water Co.
McMaster Car Supply Company	49	Santa Fe Springs, City Of
Norwalk Civic Center	17	Southern California Water Co.
Pacific Nursery	40	Paramount, City Of
Pico Rivera Municipal Golf Course	150	Pico Rivera, City Of

SECTION VII

Technical Memorandum No. 7

Customer	(AFY)	Purveyor
U.S. Gypsum – Southgate	134	South Gate, City Of
White Flower Nursery	20	Paramount, City Of
TOTAL	5,684	

PRICING POLICY

Several of the water utilities have to develop a pricing policy for the sale of the recycled water. The cost of recycled will impact its marketability and the CBMWD revenue from its sale. Several water utilities have established pricing policies for recycled water, which range from 80% to 90% of the rate of potable water in their service area.

COMMUNITY OUTREACH

The CBMWD will need to develop a strategy for marketing recycled water to beyond the typical recycled water customers (i.e., alternative industrial customers). This strategy should incorporate the local water utility pricing policy for recycled water, but may include other typical financial incentives such as assisting customers with the cost of retrofitting existing potable water irrigation and industrial systems to comply with current regulatory requirements for recycled water industrial or irrigation systems. In addition, CBMWD may consider implementing a Community Outreach Program jointly with local water utilities. A key goal of this community outreach program should be keeping the public informed on the status of CBMWD's Recycled Water Program as well as keeping the public informed on regulatory and environmental issues associated with water recycling in general.

IMPLEMENTATION SCHEDULE

Based the total capital project costs, annual costs, and revenue/expense ratio was performed. Refer to Exhibit B of Technical Memorandum No. 6. Contained within these financial summaries the modified customer demand was utilized in these calculations. This financial analysis is the basis for the Phasing plan, which is summarized below:

Phase I

Phase I includes sub-phases A through Q and includes service laterals for all Phases including the customers that have been identified within a quarter mile of the existing pipeline. Within Phase I, six separate contracts are recommended and those are based on revenue/expense ratio. The five separate contracts are the following:

Contract 1: Selected Phase I – P customers (listed above)

Contract 2: Phase I - A, E and Q

SECTION VII

Technical Memorandum No. 7

Contract 3: Phase I - G, H, K, L and M

Contract 4: Phase I – C and K Contract 5: Phase I – B, J and N Contract 6: Phase I – D, F, I and O

These contracts will also allow the CBMWD to serve the existing recycled water customers without a negative impact on the hydraulics of the system. Phase I is illustrated in Figure 7-1.

Phase II

Phase II includes sub-phases A and B and included a significant amount of main pipeline. Phase II – A, the Pico Loop, is required because of the customer identified in Phase I and Phase II – A will not be able to hydraulically provided recycled water in the lower Los Coyotes pressure zone. In addition, Phase II – A has a net cost of recycled water that meets the declining block rate of CBMWD recycled water rates. Phase II is illustrated in Figure 7-2.

Phase III

Phase III includes sub-phases A and B and included a significant amount of main pipeline. Phase III – A, the Montebello Loop, has a net cost of recycled water that meets the declining block rate of CBMWD recycled water rates. Phase II – B the Commerce Loop will require a significant amount of pipeline with in the City of Commerce. Phase III is illustrated in Figure 7-3.

Phase IV

Phase IV includes sub-phases A through C and includes a significant amount of main pipeline. Phase IV – A, the Whittier Loop, while meeting CBMWD's declining block rate will require significant amount of capital improvements with the existing operation of the system. Phase IV – B, the Lynwood Loop, requires more information from the City of Lynwood with regard to the customer information before this loop could be considered for expansion. Phase IV – C, the Vernon Loop, does meet the declining block rate; however, the customers in the City of Vernon are mostly industrial customers, which should be researched before discussions with the City of Vernon. Phase IV is illustrated in Figure 7-4.

SUMMARY AND CONCLUSIONS

With the uncertainty of timing for expanding the CBMWD system into Vernon, CBMWD should concentrate capital expenditures on customers on the existing pipeline system and small service laterals. As presented, the preliminary construction costs for Phase I, Phase II – A and Phase III – A are \$13.1 million, \$10.1 million, and 4.9 million, respectively. Based on the financial analysis the revenue/expense ratio for Phase I, Phase II – A, and Phase III – A range from 0.61 to 1.85. Refer to Figure 7-5 for the ultimate system. Based on the above, the following phasing recommendations are summarized:

- 1. It can be cost effective to supply recycled water to Phase I Contract 1, 2 and 3 Phase II A and Phase III A.
- 2. Proceed with the design and construction of a 4 MG reservoir at the Rio Hondo Pump Station site in order to assist in connecting customers in later Phase I contracts.
- 3. Once the Rio Hondo Reservoir is constructed and operating, stop leasing the Santa Fe Springs Pump Station and Reservoir.

Detailed costs estimates for the final pipe diameters, reservoirs, and pumps will need to be developed for the Phases described in this master plan.

CENTRAL BASIN MUNICIPAL WATER DISTRICT

WATER RECYCLING PROGRAM MASTER PLAN

Electronic Index

Description	Electronic Name
Cover Sheet	No Electronic Copy Available
Cover Letter	1 letter.doc
Table of Contents	2 toc.doc
General Dividers	3 dividers.doc
Executive Summary	4 Section I(Exec).doc
Attachment to ES	5 Finance anal(2).xls
Table to ES	6 Table ES-2.xls
Tech. Memo. I Dividers	7 dividers (TM#1).doc
Tech. Memo. I	8 Section II(TM#1).doc
Exhibit I-A	9 CBEXHIBIT II-A.xls
Exhibit I-B	9.5 cbusers_99(2).xls
Exhibit I-C	10 Harris (folder)
Tech. Memo. II Dividers	11 dividers (TM#2).doc
Tech. Memo. II	12 Section III(TM#2).doc
Exhibit II-A	CWBMWD Customer Database.mdb
Exhibit II-B	CWBMWD Customer Database.mdb
Exhibit II-C	13 Exhibit2-C.xls;
	CWBMWD Customer Database.mdb
Tech. Memo. III	14 Section IV(TM#3).doc

Tech. Memo. IV	15 Section V(TM#4).doc
Table to IV	16 Table 4-1.xls
Tech. Memo. V Dividers	17 dividers (TM#5).doc
Tech. Memo. V	18 Section VI (TM#5).doc
Exhibit V-A	19 Model Output.xls
Exhibit V-B	19 Model Output.xls
Tech. Memo. VI	20 Section VII(TM#6).doc
Tech. Memo. VI Dividers	21 dividers (TM#6).doc
Exhibit VI-A	22 Const cost.xls
Exhibit VI-B	05 Finance anal(2).xls
Tech. Memo. VII	23 Section VIII(TM#7).doc
Figures	Enclosed on GIS CD



Central Basin Municipal Water District

2005 Urban Water Management Plan





Central Basin Municipal Water District

2005 Urban Water Management Plan

Prepared by:

Central Basin Municipal Water District 17140 S. Avalon Blvd., Suite 210 Carson, CA 90746

MESSAGE FROM THE BOARD OF DIRECTORS

Since the District's formation in 1952, Central Basin Municipal Water District has remained steadfast in its commitment to ensure a safe and reliable water supply for the region. Through the years, the District has grown and transformed, seeking innovative and viable solutions to meet the changing needs of its communities. All of us at Central Basin continue to expand our efforts to meet the growing water demand while preserving our limited and precious water resource. Through our water recycling, conservation, education and outreach programs, Central Basin has evolved from a potable water wholesaler to a leader safeguarding the region's water supply.

We are proud to submit this 2005 Urban Water Management Plan to the State Department of Water Resources. The Plan reports all current and projected water supplies and demands within Central Basin's service area, demonstrates water reliability for the next 25 years, and provides a comprehensive overview of the District's various programs.

DIRECTORS

Division I - Edward C. Vasquez

Bell Gardens, Downey, Montebello, Norwalk and Vernon

Division II - Robert Apodaca

La Habra Heights, La Mirada, Pico Rivera, Santa Fe Springs and Whittier

Division III - George Cole

Bell, Commerce, Huntington Park, Maywood, portions of Cudahy, Monterey Park and unin-corporated areas of East Los Angeles

Division IV - Olga E. Gonzalez

Lynwood, South Gate, portions of Cudahy, Carson, Florence-Graham and Willowbrook

Division V - Phillip D. Hawkins

Artesia, Bellflower, Cerritos, Lakewood, Paramount and Signal Hill

MISSION STATEMENT

"To acquire, sell and conserve imported and other water that meets all required standards and to furnish it to our customers in a planned, timely and cost effective manner that anticipates future needs. The District serves as the official representative for its public at the Metropolitan Water District of Southern California. It also provides leadership, support, advice and communication on water issues to the people and agencies within and outside its boundaries, as appropriate."

Tables of Contents

SECTION	TITLE	PAGE
	LIST OF FIGURES	 viii
	LIST OF TABLES	 ix
ES.0	EXECUTIVE SUMMARY	 ES-1
	A Brief History	 ES-1
	A Different Approach to Water Management	 ES-1
	Water Demand	 ES-2
	Impacts of Conservation and Education: Reduced Demand	 ES-2
	Water Supply	 ES-4
	Planning for Increased Diversification	 ES-4
	Water Supply Reliability	 ES-5
	Water Conservation	 ES-5
	Recycled Water	 ES-5
	Water Quality	 ES-7
	Water Rates and Charges	 ES-7
1.0	INTRODUCTION	 1-1
1.1	Purpose and UWMP Summary	 1-1
1.2	UWMP Update Preparation	 1-1
	1.2.1 Plan Adoption	1-1
	1.2.2 Agency Coordination	 1-3
1.3	The District's Service Area	 1-3
	1.3.1 Background	 1-3
	1.3.2 District's Service Area	 1-3
	1.3.3 Relationship to Metropolitan Water District	 1-4
2.0	WATER DEMAND	 2-1
2.1	Overview	 2-1
2.2	Climate Characteristics	 2-1
2.3	Demographics	2-2
2.4	Historical and Current Water Demands	 2-2
	2.4.1 Historical Per Capita Water Usage	 2-3
	2.4.2 Replenishment Demands	 2-4
	Spreading Demands	 2-4
	Barrier Demands	 2-5
	2.4.3 Retail Water Demand by Customer Agency	
2.5	Projected Water Demands	 2-7
	2.5.1 Projected Per Capita	 2-8
	2.5.2 Projected Replenishment Demand	 2-8

3.0	WATER	SUPPLY	3-1
3.1		v	
3.2	Central E	Basin's Water Supply Portfolio	3-1
3.3	Central E	Basin's Water Source	3-2
	3.3.1	Imported Water Supply	3-2
		Colorado River	3-2
		State Water Project	3-3
		Types of Imported Supplies	3-3
	3.3.2	Groundwater Supply	3-4
		Groundwater Recharge	
	3.3.3	Recycled Water Supply	3-8
3.4	Alternativ	ve Water Supply Projects	3-9
	3.4.1	Conjunctive Use Groundwater Storage	3-9
	3.4.2	Water Transfers & Exchanges	
	3.4.3	Desalination	3-9
4.0	WATER	RELIABILITY	4-1
4.1		V	
4.2		ater Supply Reliability	
	4.2.1	MWD Integrated Resource Plan	
	4.2.2	MWD Water Surplus and Drought Management Plan	
	4.2.3	MWD Local Resource Investments	
4.3		Basin's Water Supply Reliability	
	4.3.1	Normal-Year Reliability Comparison	
	4.3.2	Single Dry-Year Reliability Comparison	
	4.3.3	Multiple Dry-Year Reliability Comparison	
4.4		nortage Contingency Plan	
7.7	4.4.1	Minimum Supply	
	4.4.2	Stages of Action to Reduce Imported Deliveries	
	4.4.3	Prohibitions, Penalties and Consumption Reduction Methods	
	4.4.4	Impacts to Revenue	
	4.4.5	Catastrophic Supply Interruption	
5.0	WATED	QUALITY	5-1
5.1		V	
5.2		of Existing Water Supplies	
J.Z	5.2.1	Imported Water	
	5.2.1	CALFED Program	
		Delta Improvement PackageSource Water Protection	
	500		
	5.2.2	Groundwater	
	500	Water Replenishment District Programs	
- 0	5.2.3	Recycled Water	
5.3		on Water Management Strategies	
5.4		on Supply Reliability	
5.5	water Q	uality Protection Project	5-5

6.0	WATER CONSERVATION	6-1
6.1	Overview	6-1
6.2	Central Basin's Past and Current Water Conservation Efforts	6-1
	6.2.1 Metropolitan Water District's Conservation Goal	6-3
6.3	California Urban Water Conservation Council	6-3
	6.3.1 Best Management Practices (BMPs)	6-3
6.4	Central Basin's Conservation Programs	6-4
	6.4.1 BMP #1Water Survey Programs for Single-Family Residential and	
	Multi-Family Customers	6-4
	6.4.2 BMP #2- Residential Plumbing Retrofit	6-5
	6.4.3 BMP #3- System Water Audits, Leak Detection and Repair	6-5
	6.4.4 BMP #4- Metering with Commodity Rates for all New Connections and	
	Retrofit of Existing Connections	6-5
	6.4.5 BMP #5- Large Landscape Conservation Programs and Incentives	
	Irrigation Controller Programs	6-6
	Protector Del Agua Irrigation Program	6-6
	Wireless Irrigation Controllers	
	6.4.6 BMP #6- High-Efficiency Washing Machine Rebate Programs	
	6.4.7 BMP #7- Public Information Programs	
	6.4.8 BMP #8- School Education Programs	
	6.4.9 BMP #9- Conservation Programs for Commercial, Industrial and	
	Institutional (CII) Accounts	6-8
	6.4.10 BMP #10- Wholesale Agency Programs	
	6.4.11 BMP #11- Conservation Pricing	
	6.4.12 BMP #12- Water Conservation Coordinator	6-9
	6.4.13 BMP #13- Water Waste Prohibition	
	6.4.14 BMP #14- Residential Ultra-Low-Flush Toilet Replacement Programs	
	6.4.15 Additional Conservation Programs	
	Synthetic Turf Program	
	City Makeover Program	
	Community Partnering Program	
6.5	Current and Future Education Programs	
	6.5.1 Current Programs	
	Planet Protector Water Explorations	
	Think Earth It's Magic	
	Conservation Connection	
	Think Earth Curriculum Kits	6-13
	"Water Is Life" Poster Contest	6-13
	6.5.2 Future Programs	6-13
	Water Wanderings: A Journey Through Water	
	SEWER SCIENCE	
6.6	Funding Partnerships	
	6.6.1 Proposition 50 Programs	
6.7	Central Basin's Conservation Master Plan	
	6.7.1 Water Conservation Master Plan	6-14

7.0	WATER I	RATES & CHARGES	7-1
7.1	Overview	/	7-1
7.2	MWD Ra	ate Structure	7-1
	7.2.1	Purchase Orders	7-1
	7.2.2	Unbundled Rates and Tier 1 & 2	7-2
	7.2.3	Replenishment Service	7-2
	7.2.4	MWD Capacity Charge	7-2
	7.2.5	Readiness-to-Serve Charge	7-3
	7.2.6	MWD Standby Charge	7-3
7.3	Central E	Basin's Imported Water Rates	7-3
	7.3.1	Purchase Agreements	7-3
	7.3.2	Administrative Surcharge	7-4
	7.3.3	Readiness-to-Service Surcharge	7-4
	7.3.4	Water Service Charge	7-4
	7.3.5	Central Basin's Capacity Charge	7-4
7.4		Water Rates	7-4
	7.4.1	Recycled Water Rates	7-5
	7.4.2	Recycled Water Standby Charge	7-5
7.5		/ater Rate Projections	7-5
	7.5.1	Imported Water Rate Projections	7-5
	7.5.2	Recycled Water Rate Projections	7-6
8.0	WATER	RECYCLING	8-1
8.1		· · · · · · · · · · · · · · · · · · ·	8-1
8.2		Water Sources and Treatment	8-1
	8.2.1	Source Water	8-1
		San Jose Creek Water Recycling Plant	8-1
		Los Coyotes Water Recycling Plant	8-2
	8.2.2	Treatment Process	8-3
8.3		Basin's Water Recycling System	8-3
0.0	8.3.1	Existing System	8-3
	8.3.2	Recycled Water Use by Type	8-4
	8.3.3	Historical and Current Sales	8-4
	8.3.4	System Expansions and Projected Sales	
	0.0.	Southeast Water Reliability Project	
		Other Potential System Expansions	
		Projected Recycled Water Sales	
	835	Potential Recycled Water Use	8-8
	8.3.6	Encouraging Recycled Water Use	
	0.0.0	Optimizing Recycled Water Use	
		Coordination Efforts	
	8.3.7	Funding	
8.4		Water Projects within CBMWD Service Area	
J.∓	8.4.1	City of Cerritos Water Recycling Program	
	8.4.2	City of Lakewood Water Recycling Program	
	8.4.3	Water Replenishment District- Montebello Forebay Groundwater Recharge	
8.5		cycled Water Use in Central Basin	
J.U	iotai iict	,, olog 114.0. 000 iii 001iiai Daoii	U 12

APPENDICES

Appendix A	Urban Water Management Planning Act of 1983, as amended 2005
Appendix B	2005 Urban Water Management Plan Checklist Form
Appendix C	Notice of Public Hearing and Resolution for UWMP Adoption
Appendix D	Notice of Preparation / Draft 2005 UWMP
Appendix E	Water Shortage Contingency Plan Resolution
Appendix F	Best Management Practices Report 2003-2004

GLOSSARY

List of Figures

NO.	TITLE	PAGE
ES-1	Historical Retail Demand Compared to Population	ES-3
ES-2	Per Capita Water Usage, 2001-2005	
ES-3	Comparison of Water Supply Portfolio	ES-6
1-1	Imported Water Supply Chain	1-4
2-1	Central Basin's Historical Total Retail Water Demand vs. Population	2-3
2-2	Historical Per Capita Retail Water Usage	2-4
2-3	Replenishment Demands in Central Basin's Service Area	2-5
3-1	Historical, Current & Projected Water Supplies	3-1
6-1	Central Basin Conservation Water Savings	6-2
6-2	Total Water Demand vs. Population Growth	6-2
7-1	Central Basin Imported Water Rates	7-6
7-2	Central Basin Recycled Water Rates	7-6
8-1	Central Basin Recycled Water Use By Type of Site	8-4
8-2	Historical Recycled Water Sales	8-5
8-3	Southeast Water Reliability Project Recycled Water Distribution System	8-7
8-4	Conceptual Recycled Water Projects	8-9

List of Tables

NO.	TITLE	PAGE
ES-1	Central Basin's Current and Projected Water Demand	ES-2
ES-2	Current and Projected Water Supplies	ES-4
ES-3	Projected Recycled Water Used within Central Basin Service Area	ES-6
1-1	Coordination with Appropriate Agencies	1-2
2-1	Climate Characteristics	2-2
2-2	Demographic Projections for Central Basin's Service Area	2-3
2-3	Total Water Demand Per Central Basin Customer Agency	2-6
2-4	Central Basin's Current and Projected M&I Water Demand	
2-5	Projected Per Capita Retail Water Usage in Central Basin's Service Area	2-8
2-6	Projected Replenishment Demands	2-9
3-1	Historical, Current & Projected Retail Water Supplies	3-2
3-2	Groundwater Pumping Rights 2003-2004	3-5
3-3	Amount of Groundwater Pumped from Main San Gabriel Basin	3-6
3-4	Total Amount of Groundwater Pumped	3-6
3-5	Total Amount of Groundwater Projected to Be Pumped	3-7
3-6	Historical Imported Water Replenishment Deliveries	3-8
4-1	Retail Supply Reliability	4-4
4-2	Projected Normal Water Year Supply and Demand	4-5
4-3	Projected Single Dry-Year Water Supply and Demand	
4-4	Projected Water Supply and Demand during Multiple Dry-Year 2008-2010	4-6
4-5	Projected Water Supply and Demand during Multiple Dry-Year 2013-2015	4-6
4-6	Projected Water Supply and Demand during Multiple Dry-Year 2018-2020	4-6
4-7	Projected Water Supply and Demand during Multiple Dry-Year 2023-2025	4-6
4-8	Projected Water Supply and Demand during Multiple Dry-Year 2028-2030	
4-9	Three-Year Estimated Minimum Water Supply	
6-1	List of Best Management Practices for California Urban Water Conservation Council	6-3
6-2	Residential Plumbing Retrofit Devices	
6-3	High-Efficiency Washing Machine	6-7
6-4	ULFT Rebate Program	6-10
6-5	ULFT Replacement Program	6-10
6-6	School Education Program	
7-1	Central Basin Purchase Order Terms	
7-2	MWD Unbundled Water Rate Components Adopted for 2006	
7-3	MWD Replenishment Service Rate Adopted for 2006	
7-4	MWD Capacity Charge for 2006	
7-5	Recycled Water Rates Fiscal Year 2005-06	
8-1	Wastewater Collected and Treated	
8-2	Types of Recycled Water Customers	
8-3	Historical Recycled Water Sales by Retail Customer Agency of Central Basin	
8-4	Recycled Water Uses (2000 Projections Compared with 2005 Actual)	
8-5	Projected Future Use of Recycled Water in Service Area	
8-6	Recycled Water Master Plan Coordination	
8-7	Total Projected Recycled Water Use in Central Basin's Service Area	8-12



Executive Summary



Executive Summary

This section is a summary of the components of this Plan

A BRIEF HISTORY

The legislative requirement to prepare an Urban Water Management Plan (UWMP) every five years provides Central Basin Municipal Water District (Central Basin) with an opportunity to affirm and support its primary purpose - to ensure the long-term water supply reliability of its region. Although the District's overall mission has not changed in more than five decades, techniques for meeting its objective are continuously evolving.

The history of Central Basin is representative of how water resource management has evolved in southern California during the past half a century. Ensuring that residents and businesses in southern California have safe and reliable supply of water requires the cooperation of local water purveyors as well as regional wholesalers.

When native groundwater supplies in the growing southeastern part of Los Angeles County became critically over-drafted in the 1940s, groundwater producers formed a regional agency, Central Basin, in 1953 that would join the Metropolitan Water District of Southern California (MWD). MWD had been created in 1928 by 11 cities (13 in 1933 and now 26 member agencies) for the purpose of constructing a 240-mile aqueduct from the Colorado River. The era of "imported water" and mega-projects that began at the turn of the last century with construction of the Los Angeles Aqueduct from the Owens Valley by the City of Los Angeles, and continued with the extension of the California Aqueduct into southern California in the 1970s, was well underway. Central Basin joined this era to provide a new source of water for groundwater replenishment and to meet the needs of many cities and agencies with little or no access to groundwater.

Imported water was the fuel that drove the economic engine of southern California for decades. Through the 1960s, 70s and 80s, imported water

provided by Central Basin offered the reliability enjoyed by groundwater producers and non-producers alike. During this time, not only did population within Central Basin's service area grow by 136% from about 593,000 in 1950 to more than 1.4 million people by 1990, but the area also became an industrial center in the region.

A DIFFERENT APPROACH TO WATER MANAGEMENT

The paradigm of ensuring reliability while continuing to provide unlimited supplies of imported water began to change with the drought of 1989-1992. Even before the near-reality of mandatory water rationing in the spring of 1992, plans had begun to enhance conservation practices and to consider the development of locally-produced sources of water that, through the long-term, would significantly reduce southern California's reliance on supply systems subject to hydrology and environmental pressures.

Central Basin was at the forefront of this change in approach to water management. By 1990, funding mechanisms were in place and designs were being drawn up for a regional recycled water distribution system that would directly offset potable imported water for non-potable uses such as irrigation and industrial applications. Central Basin would also become renowned for its highly successful conservation and education programs that, combined with recycled water, have helped conserve more than 38.3 billion gallons of potable water during the past decade.

By 1996, local programs were accounted for within MWD's Southern California Integrated Resources Plan (IRP), which established a rolling 20-year roadmap for diversified supply investments in recycled water, brackish groundwater treatment, surface and groundwater storage, water transfers and exchanges, conservation practices and accessibil-

ity to imported water. A recent update of the IRP also includes ocean water desalination as an additional resource for ensuring the long-term reliability of regional water supplies.

Central Basin's aggressive pursuit of the resource development targets within the IRP is changing the face of water supply in the region from mostly groundwater to a more diverse set of supply options.

WATER DEMAND

Total water use, or demand, within Central Basin's service area includes retail demand and groundwater replenishment. Retail demand is defined as all municipal (residential, firefighting, parks, etc.) and industrial uses, and represents the population's total direct water consumption. Replenishment includes deliveries to the Rio Hondo and San Gabriel River Spreading Grounds in the Montebello Forebay. Table ES-1 summarizes the current and projected retail and replenishment demands.

IMPACTS OF CONSERVATION AND EDUCATION: REDUCED DEMAND

Although not a traditional "wet" water supply like imported water or recycled water, water use efficiency, including conservation and education, is considered part of Central Basin's water supply portfolio because it results in less retail need, or demand, for wet supplies than would otherwise be the case. Perhaps the most telling picture of the impact of conservation and education on retail demand is conveyed by Figure ES-1.

Retail water use within Central Basin's service area is largely the same today as it was 10 years ago despite the addition of more than 145,000 people. The average retail demand for the past 15 years is approximately 260,500 AFY. Clearly, residents are now using less water on an individual, or "per capita," basis, as shown in Figure ES-2.

It is apparent that the trend of lower per capita water usage through time, with assistance from MWD and its member agencies, has been successful in continuing a water conservation ethic begun 15 years ago during the last major drought.

Table ES-1
Central Basin's Current and Projected Water Demand
(In Acre-Feet)

District Water Demands	2005 ¹	2010	2015	2020	2025	2030
Retail Municipal & Industrial Use						
Groundwater ²	186,549	202,000	202,000	202,000	202,000	202,000
Imported Water	61,033	59,091	64,691	70,462	74,409	82,535
Recycled Water ³	5,217	12,900	14,150	15,400	16,650	17,900
Total Retail Demand	252,799	273,991	280,841	287,862	295,059	302,435
Replenishment Use						
Imported Water	27,758	27,600	27,600	27,600	27,600	27,600
Recycled Water	50,000	50,000	50,000	50,000	50,000	50,000
Total Replenishment Demand	77,758	77,600	77,600	77,600	77,600	77,600
TOTAL DEMAND	330,557	351,591	358,441	365,462	372,659	380,035

^[1] The 2005 demands are based on the 2004-05 year, which is also considered one of the "wettest" years on record.

^[2] Includes groundwater production from the Central and Main San Gabriel Basins (est. 42,000 AF).

^[3] Includes recycled water sales from Central Basin's service area and Cerritos Water Systems.

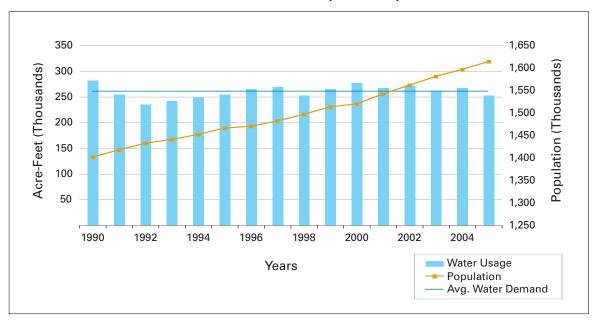


Figure ES-1
Historical Retail Demand Compared to Population

Source: CBMWD water use database and MWD Demographic Data, 2005.

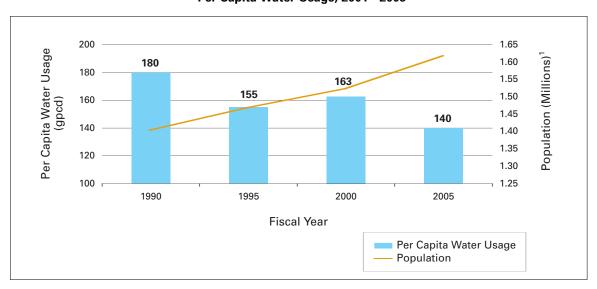


Figure ES-2
Per Capita Water Usage, 2001 - 2005

Source: CBMWD water use database [1] Information based on MWD Demographic Data, 2005.

WATER SUPPLY

Central Basin currently relies on approximately 90,600 AFY of imported water from the State Water Project (SWP) and the Colorado River through MWD to meet the District's retail and replenishment demands. While groundwater supplies remain a significant source of water (68%) for customer agencies in the Central Basin service area, imported water supplements this resource (22%) and assists to mitigate the over-pumping of the groundwater basin. Recycled water is added to the supply mix, serving up to 2% of the area's demands, while conservation rounds out the equation at 8%.

Table ES-2 shows current (2005) and projected (2030) supplies within Central Basin's service area, with imported and recycled water being provided by Central Basin.

PLANNING FOR INCREASED DIVERSIFICATION

Given the critical importance of water to the region's growth, economic health and quality of life, the desirable quantity and mix of supply must be planned well in advance of the actual need. Implementing water projects and changing behavior and attitudes regarding water usage are lengthy and complex endeavors. While the UWMP Act requires a 20-year planning horizon for water reliability, Central Basin has used a 25-year planning horizon to ensure a minimum 20-year planning period each year until the next 5-year update of the District's UWMP.

Although implementation of supply targets is challenging, Central Basin's approach is straightforward: continue to reduce the risk of future shortage by distributing the responsibility for supply among several, well-balanced options. Central Basin's projected supply portfolio for 2030, as compared to the current mix, is shown in Figure E-3 on page ES-6.

Central Basin's diversification plan includes expansion of the District's recycled water system, increased conservation efforts and groundwater storage opportunities. The District's future dependence on traditional sources of water (groundwater and imported) will continue to decrease with the expansion of these alternative resources. During the next 25 years, conservation is expected to have a significant dampening effect on retail water demand, lowering projected water use by roughly 58,400 AF in 2030.

Central Basin's ambitious 2030 target for conservation will be directed by a Conservation Master Plan (completion in 2006) that will identify the programs, strategies and actions that will guide policy development and commitment of resources in the future.

Likewise in 2006, Central Basin will complete the update of its Recycled Water Master Plan. This effort will provide the basis for completion of the recycled water distribution system and the fulfillment of its full potential to offset the use of imported water. The future Southeast Water Reliability Project will connect the existing Rio Hondo and Century systems across the northern portion of the service area. The project will increase flow and pressure in many areas not adequately served today, reach a large new customer base in several cities

Table ES-2 Current and Projected Water Supplies (In Acre-Feet)

District Water Supplies	2005 ¹	2030
Groundwater	186,549	202,000
Imported Water	61,033	82,535
Recycled Water	5,217	17,900
Total	252,799	302,435
Conservation	21,100	58,400
Total	273,899	360,835

[1] The 2005 demands are based on the 2004-05 year, which is also considered one of the "wettest" years on record.

within the service area and enable new partnerships with neighboring agencies that wish to extend Central Basin's system into their service areas.

WATER SUPPLY RELIABILITY

During consecutive dry years, southern California has historically seen demands increase by as much as 20% while supplies have decreased. Prior to recent significant improvements in water reliability, most cities and agencies were forced to mandate conservation efforts and restrict water use in some cases in order to maintain an adequate supply. Enormous strides made by MWD, Central Basin and the entire water supply community in southern California to increase locally-developed supplies and conservation as well as imported water storage and transfers during the past decade have increased the overall supply reliability during extended dry periods.

MWD's 2005 Regional UWMP demonstrates reliability of supply in all hydrologic conditions through the year 2030. In fact, the plan shows a surplus of supply in nearly all conditions. MWD planning initiatives to ensure water supply reliability include the IRP, the Water Surplus and Drought Management Plan (WSDM Plan) and local resource investments. These initiatives provide a framework for MWD and its member agencies to manage their water resources to meet growing demands.

Through its investments into supply diversification, support of the region's IRP and the collaborative efforts with MWD, Central Basin projections show that supplies will adequately meet service area demands in normal, single-dry and multiple dry-year scenarios as well as other water shortage emergencies.

Regionally, alternative water supplies are being explored, studied and in some cases, implemented to enhance the area's water supply reliability. In addition to recycled water, alternative water supply projects include conjunctive use groundwater storage, water transfers and exchanges, and ocean and groundwater desalination. Central Basin supports the ongoing efforts of these programs.

WATER CONSERVATION

Since the drought of the 1990s, Central Basin has been a leader implementing aggressive water conservation programs to help limit water demand in its service area. District programs have included a strong emphasis on education and the distribution of rebate incentives and plumbing retrofit hardware. The results of these programs, in conjunction with passive conservation measures such as modifications to the plumbing and building codes, have resulted in significant reductions in water use. By current estimates, demand management conservation saves more than 6.9 billion gallons of imported water every year. This represents the average water use of almost 30,000 families in southern California.

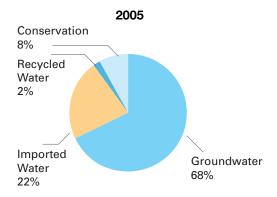
Central Basin water conservation programs follow the recommended 14 Best Management Practices (BMPs) according to the California Urban Water Conservation Council. For fiscal year 2005-06, Central Basin will complete a Conservation Master Plan that will guide the District to meet or exceed the goals of the BMPs and MWD's Conservation Strategy Plan. The plan will assess the conservation potential and incorporate local stakeholder input into a group of actions and strategies for achieving long-term targets for conservation.

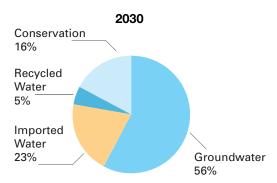
RECYCLED WATER

Recycled water is one of the cornerstones of Central Basin's efforts to augment local supplies and reduce dependence on imported water. Since the initial planning and construction of Central Basin's water recycling in the early 1990s, Central Basin has become a leader in producing and marketing recycled water. This new supply of water assists in meeting the demand for non-potable applications such as landscape irrigation, commercial and industrial processes, and seawater intrusion barriers. With more than 200 site connections, Central Basin is projected to deliver 5,000 AF both inside and outside of the District's service area in fiscal year 2005-06.

In addition to Central Basin, other agencies distribute recycled water within the District's service area. These agencies include the City of Cerritos, City of Lakewood and WRD. WRD uses recycled water to help replenish the groundwater basin and halt sea-

Figure ES-3 Comparison of Water Supply Portfolio 2005 vs. 2030





water intrusion. Central Basin purchases recycled water from both the Los Coyotes and San Jose Creek Water Reclamation Plants (WRPs) for distribution within its service area. The WRPs together produce approximately 137 MGD of tertiary-treated effluent, nearly 40% of which Central Basin and agencies within the service area reused in 2000.

Central Basin's recycling program includes the E. Thornton Ibbetson Century Recycled Water Project (Ibbetson Century Project) and the Esteban E. Torres Rio Hondo Recycled Water Project (Torres Project). Both projects deliver recycled water for landscape irrigation and industrial uses.

The Ibbetson Century Project began delivering recycled water in 1992 and now delivers tertiary-treated recycled water from the Los Coyotes WRP, serving

11 cities. In 1994, the recycled water system extension, the Torres Project, reached into the northern portion of Central Basin's service area. The Torres Project delivers tertiary-treated recycled water from San Jose Creek WRP and serves eight cities.

Central Basin anticipates recycled water use sales to increase in the future as more customers switch from potable water to recycled water due to the reliability of the supply and the economic incentives associated with the conversion. Table ES-3 summarizes the current and projected demands for recycled water within Central Basin.

Central Basin's Water Recycling Master Plan Update, slated for completion in 2006, will include future potential sites and users and help secure the alignment for the proposed Southeast Water

Table ES-3
Projected Recycled Water Used within Central Basin Service Area
(In Acre-Feet)

	2005 ¹	2010	2015	2020	2025	2030
Central Basin						
Century/Rio Hondo Projects	3,150	10,500	11,750	13,000	14,250	15,500
Total	3,150	10,500	11,750	13,000	14,250	15,500
Other Programs within Central Basin						
City of Cerritos	1,714	1,950	1,950	1,950	1,950	1,950
City of Lakewood	352	450	450	450	450	450
WRD (Replenishment Spreading)	50,000	50,000	50,000	50,000	50,000	50,000
Total	52,067	52,400	52,400	52,400	52,400	52,400
Central Basin's Service Area Total	55,217	62,900	64,150	65,400	66,650	67,900

[1] The 2005 demands are based on the 2004-05 year, which is also considered one of the "wettest" years on record.

Reliability Project (SWRP). This project will "loop" the overall system and connect the Rio Hondo and Century projects and benefit an additional six cities. When operational in 2009, the SWRP will ultimately serve an additional 5,500 AFY of recycled water.

WATER QUALITY

Water quality regulations are an important factor in Central Basin's water management activities. Imported water quality is the responsibility of MWD to comply with State and Federal drinking water regulations. Purveyors that Central Basin sells imported water to are responsible for ensuring compliance in their individual distribution systems and at the customer tap. MWD maintains a rigorous water quality monitoring program and is also proactive in protecting its water quality interests in the SWP and the Colorado River through active participation. Imported water meets or exceeds all drinking water standards set by the California Department of Health Services.

Water quality of the Basin is continually monitored by both Central Basin and WRD. Challenges to water quality include potential contamination from adjacent basins, the Basin's susceptibility to seawater intrusion and the migration of shallow contamination into deeper aquifers. WRD and Central Basin have several active programs to monitor, evaluate and mitigate water quality issues.

Central Basin actively assists retail agencies in its service area in meeting drinking water standards through its Cooperative Basin-Wide Title 22 Groundwater Quality Monitoring Program. Central Basin offers this program to water agencies for well-head and reservoir sample collection, water quality testing and reporting services.

Another potential water quality concern for the Basin is the presence of perchlorate, trichloroethylene and perchloroethylene in the San Gabriel Valley aquifer. In accordance with the plan to "clean up" the contaminated groundwater before it migrates to the Central Groundwater Basin, Central Basin has completed and is successfully operating extraction and treatment facilities that not only protect the local Basin but also recover potable water for distribution to retail agencies in the vicinity.

Recycled water meets Title 22 standards through tertiary treatment. Central Basin relies on the Sanitation District of Los Angeles County to meet all applicable State and Federal water quality regulations for recycled water it purchases and distributes through its two systems.

WATER RATES AND CHARGES

In 2002, MWD adopted a new rate structure to support its strategic planning vision as a regional provider of services, incentivize the development of local supplies like recycled water and conservation, and encourage long-term planning for imported water demand. To achieve these objectives, MWD called for voluntary purchase orders from its member agencies, unbundled its water rates, established a tiered supply rate system and added a capacity charge. In all, these new rate structure components have provided a better opportunity for MWD and its member agencies to manage their water supplies.

MWD's 2002 rate structure changes were passed through to Central Basin's customer agencies in a manner that preserved the water management benefits while minimizing financial impacts. With the purchase order and tiered supply rate elements, Central Basin has successfully implemented a conservation-based structure that encourages agencies to stay within their annual water budget and uses revenue from agencies that exceed their water budget to fund service-area wide conservation studies and programs. Central Basin also assesses a capacity charge at the retail level designed to recover the cost of MWD's capacity charge. In addition to the pass-through elements of MWD's rate structure. Central Basin's rates include a volumetric administrative surcharge and a fixed water service charge.

Since 1992, Central Basin has encouraged the maximum use of recycled water through the economic incentive of its rates and charges. Central Basin recycled water commodity rates cover the operation, maintenance, labor and power costs associated with the delivery of recycled water. These rates are set up in a declining tiered structure and are maintained at a significant reduction to imported water so they may further encourage the use of recycled water.

Section 1



1 Introduction

1.1 PURPOSE AND UWMP SUMMARY

An Urban Water Management Plan (UWMP or Plan) prepared by a water purveyor is to ensure the appropriate level of reliability of water service sufficient to meet the needs of its various categories of customers during normal, single dry or multiple dry years. The California Urban Water Management Planning Act of 1983 (Act), as amended, requires urban water suppliers to develop an UWMP every five years in the years ending in zero and five.

The legislature declared that waters of the state are a limited and renewable resource subject to ever increasing demands, that the conservation and efficient use of urban water supplies are of statewide concern, that successful implementation of plans is best accomplished at the local level, that conservation and efficient use of water shall be actively pursued to protect both the people of the state and their water resources, that conservation and efficient use of urban water supplies shall be a guiding criterion in public decisions and that urban water suppliers shall be required to develop water management plans to achieve conservation and efficient use.

Central Basin Municipal Water District's (District) 2005 UWMP has been prepared in compliance with the requirements of the Act, as amended to 2005¹ (Appendix A), and includes the following:

- Water Wholesale Service Area
- Water Demands
- Water Sources and Supplies
- Water Reliability Planning
- Water Quality Information
- Water Demand Management Measures
- Water Shortage Contingency Plan
- Water Recycling

1.2 URBAN WATER MANAGEMENT PLAN UPDATE PREPARATION

The District's 2005 UWMP revises the 2000 UWMP prepared by the District and incorporates changes enacted by legislation, including SB 610 (2001), AB 901 (2001), SB 672 (2001), SB 1348 (2002), SB 1384 (2002), SB 1518 (2002), AB 105 (2004) and SB 318 (2004). The UWMP also incorporates water use efficiency efforts the District has implemented or is considering implementing pursuant to the Memorandum of Understanding Regarding Urban Water Conservation in California (MOU).² The District was one of the first agencies to become signatory to the MOU in September 1991.

The sections in this Plan correspond to the outline of the Act, specifically Article 2, Contents of Plans, Sections 10631, 10632 and 10633. The sequence used for the required information, however, differs slightly in order to present information in a manner reflecting the unique characteristics of the District. The Department of Water Resources Review for Completeness form has been completed, which identifies the location of Act requirements in this Plan and is included as Appendix B.

1.2.1 PLAN ADOPTION

The 2005 UWMP was adopted by a resolution of the District's Board of Directors in December 2005, following a public hearing. The Plan was submitted to the California Department of Water Resources within 30 days of Board approval. Copies of the Notice of Public Hearing and the Resolution of Plan

¹ California Water Code, Division 6, Part 2.6; §10610, et. seq. Established by Assembly Bill 797 (1983).

² The Memorandum of Understanding Regarding Urban Water Conservation in California (MOU) was adopted in September 1991 by a large number of water suppliers, public advocacy organizations and other interested groups. It created the California Urban Water Conservation Council and established 16 Best Management Practices (BMPs) for urban water conservation, recently refined to 14 BMPs. The District became signatory to the MOU in September 1991.

Table 1-1 Coordination with Appropriate Agencies

	Participated in UWMP Development	Commented on the Draft	Attended Public Meetings	Provided Assistance	Received Copy of Draft	Sent notic of intentio to adopt
legional Water Agency	Metropolitan Water District of Southern California	•	~		•	~
	Bellflower-Somerset Mutual Water Co	~	~	~	~	~
	California American Water Company			•	✓	~
	California Water Service Company	•		•	~	~
	City of Bell Gardens*				✓	~
	City of Cerritos	~	~	~	~	~
	City of Commerce	~		~	~	~
	City of Downey	V		· •	~	·
	City of Huntington Park		~	, , , , , , , , , , , , , , , , , , ,	·	· ·
	City of Lakewood	V	ÿ	V	•	V
	City of Lynwood	•	· ·	Ž	*	Ž
	City of Montebello	~		V	·	V
	City of Norwalk	·		Ž	·	•
	City of Paramount		~	~	~	· •
	City of Pico Rivera		·	· •	· •	· •
Customer Agencies	City of Santa Fe Springs	V	V	~	~	~
enc	City of Signal Hill*	·	·	·	· •	· ·
Ag	City of South Gate			~	•	· ·
ı er	City of Vernon			· •	· ·	· ·
stor	City of Whittier			V	V	V
Ö	County of Los Angeles-			~	~	~
	Rancho Los Amigos					
	La Habra Heights County Water District*				✓	~
	Maywood Mutual Water Co. #1*				✓	✓
	Maywood Mutual Water Co. #2*				✓	~
	Maywood Mutual Water Co. #3*				✓	~
	Montebello Land & Water Co.			~	✓	~
	Orchard Dale Water District	✓		✓	✓	~
	Park Water Company	✓	~	✓	~	✓
	Pico Water District			✓	✓	✓
	San Gabriel Valley Water Company			•	~	~
	South Montebello Irrigation District			•	✓	~
	Southern California Water Company	✓	•	~	•	✓
	Suburban Water Systems			✓	✓	~
	Walnut Park Mutual Water Company*				•	~
	Water Replenishment District*		~		~	V

Adoption are included in Appendix C. Copies of the Plan were made available to the public within 30 days following Board approval.

1.2.2 AGENCY COORDINATION

A notice of preparation for the 2005 UWMP Update was prepared and sent to the Metropolitan Water District of Southern California (MWD), the County of Los Angeles and all of the District's various cities and customer agencies, as shown in Table 1-1. The Notice of Preparation is included in Appendix D.

Development of this Plan was performed by District staff in coordination with its water purveyors and the MWD. District staff has met with many of its customer agencies to discuss the UWMP, answer questions related to the UWMP and/or projects occurring throughout the service area, and provide assistance when requested. Staff provided many of its agencies with conservation data that they were able to use in their conservation section of the UWMP.

The District is a water wholesaler and is fully dependent on MWD for its imported water supplies to its service area. This UWMP details the specifics as they relate to the District and its service area and will refer to MWD throughout the document. The District held two UWMP workshops, one in January 2005 for the public, in coordination with MWD and the California Urban Water Conservation Council. and the other in June 2005 for the District's water purveyors. Further, MWD held multiple UWMP information meetings for stakeholders and the public throughout its service area during the months of June and July 2005. On August 24, 2005, MWD held an additional Public Information Meeting at the Southern California Water Dialogue monthly forum. The Southern California Water Dialogue participants meet voluntarily to explore water-related issues of vital interest to the Southern California region.

The UWMP is intended to serve as a general, flexible and open-ended document that periodically can be updated to reflect changes in the region's water supply trends as well as conservation and water use efficiency policies. This Plan, along with the District's other planning documents, will be used by District staff to guide the service area's water use and management efforts through the year 2010, when the UWMP is required to be updated.

1.3 THE DISTRICT'S SERVICE AREA

1.3.1 BACKGROUND

The District was established by a vote of the people in 1954 to help mitigate the overpumping in the Central Groundwater Basin (Basin). Central Basin's founders realized they would have to curtail the use of pumping by providing the region with imported water. Therefore, Central Basin joined MWD to purchase, on a wholesale level, potable water imported from the Colorado River and the SWP and then sell it to the local municipalities, investor-owned and mutual water companies and districts. As a water supplier, MWD provides the Southern California region with a reliable supply of imported water. Central Basin remains one of the largest member agencies in MWD's family of wholesalers.

Today, Central Basin wholesales potable water to 24 cities, mutual water companies, investor-owned utilities, water districts and private companies in the region. In addition, the District supplies recycled water to the region for municipal, commercial and industrial use. Central Basin supplies imported and recycled water to its customer agencies to help reduce their reliance on groundwater supplies.

Central Basin is governed by a five member elected Board of Directors from within the service area of the District. Each Director serves a four-year term once elected. The Board of Directors guides the mission and policy of the District. Also, Central Basin's Board of Directors appoints two representatives to serve on the 37-member MWD Board of Directors. Central Basin's representation on the MWD Board is critical to shaping a regional voice on water issues.

1.3.2 DISTRICT'S SERVICE AREA

Central Basin's service area covers approximately 227 square miles and includes 24 cities and several unincorporated areas in Los Angeles County. Approximately 1.61 million people are served within Central Basin's service area. The cities and their associated divisions include:

Division 1:

Bell Gardens, Downey, Montebello, Norwalk and Vernon

Division 2:

La Habra Heights, La Mirada, Pico Rivera, Santa Fe Springs and Whittier

Division 3:

Bell, Commerce, Huntington Park, Maywood, portions of Monterey Park and areas of unincorporated East Los Angeles

Division 4:

Portions of Carson and Cudahy, Lynwood, South Gate, Florence-Graham and Willowbrook

Division 5:

Artesia, Bellflower, Cerritos, Hawaiian Gardens, Lakewood, Paramount and Signal Hill

1.3.3 RELATIONSHIP TO METROPOLITAN WATER DISTRICT

Realizing that the Basin could not meet the overlying demand for water in the early 1950s, the cities' leaders and residents formed the District to petition for annexation to the MWD family in order to receive supplemental imported water.

The District plays an important role in managing the imported supplies for the region. Through various programs and projects, the District ensures that its residents have a safe and reliable supply of water.

Figure 1-1 shows the supply chain, which illustrates the relationship the District plays to its customer agencies. The District is the voice and representative of its customers to MWD. As such, the District takes great pride in knowing that its retailers are receiving a safe and reliable supply of drinking water.

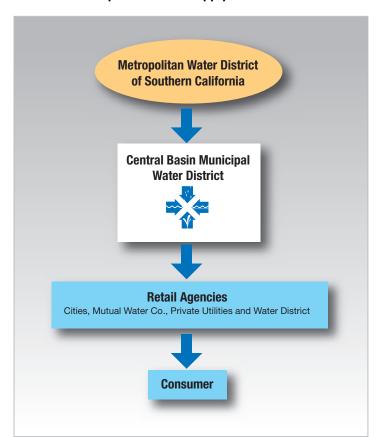



Figure 1-1
Imported Water Supply Chain



Section 2
Water Demand



2Water Demand

This section describes current and future water demand trends within Central Basin's service area

2.1 OVERVIEW

Today, the total water demand for the 1.61 million people living within Central Basin's service area is approximately 280,400 acre-feet (AF) with replenishment demand making up 27,600 AF. One acre-foot equals 326,000 gallons and serves the annual water needs of two families. In 1980, Central Basin's population was 1.22 million and the service area's water demand was 260,960 AF. In those 25 years, Central Basin's retail water demand has grown 7.4% while population has grown 30%. One of the contributing factors to this low growth in demand has been in large part because of conservation and education efforts by the water community.

In the last five years, Central Basin's water demand has increased by only 1% while population has increased by more than 5%. This gradual increase in water usage is attributed to Central Basin's efforts in education and promotion of water conservation as well as incentives for people to retrofit their homes and businesses with more efficient water use devices.

Despite the flattening demand trend, water use will continue to increase. However, projections show that Central Basin's water usage is expected to increase roughly 0.5% per year during the next 25 years, as illustrated in Table 2-5 on page 2-8.

This section will explore in greater detail Central Basin's population trends and historical and current water demands as well as offer some insight into expected future water demands for the next 25 years.

2.2 CLIMATE CHARACTERISTICS

Central Basin's service area lies in the heart of Southern California's coastal plain. The climate is Mediterranean, characterized by typically warm, dry summers and wet, cool winters with an average precipitation level of approximately 14.9 inches per year¹. The combination of mild climate and low rainfall makes the area a popular residential destination, creating a challenge for water agencies in meeting for increasing water demands with a limited water supply.

Areas with low precipitation, such as Southern California, are typically vulnerable to droughts. Historically, Central Basin has experienced some severe dry periods (Droughts of 1977-78 and 1989-92) and until recently the Los Angeles region had the five driest years on record (1999-2004). In fact, anything less than the average yearly rainfall causes concern for water agencies. Central Basin has been actively pursuing and accomplishing these water saving techniques for the last 15 years to ensure adequate future water reliability.

Table 2-1 illustrates the climate characteristics for the Los Angeles region, taken at both the Long Beach Station and the Montebello Station, for the period between 1979 and 2004 (25 years) including standard monthly average ETo2 (Long Beach Station), the average rainfall (Montebello Station) and the average temperature (Montebello Station). In comparison to other cities with an abundant supply of precipitation each year, the low rainfall in this region invariably challenges Central Basin to provide sufficient, reliable, quality water to meet the area's increasing water needs. The average precipitation for the last 25 years is approximately 16.02 inches, indicating the need for water conservation in an area with a water demand that will continue to grow as urban infiltration continues to rise.

¹ According to the National Weather Service

² Evapotranspiration is the water lost to the atmosphere by two processes-evaporation and transpiration. Evaporation is the loss from open bodies of water, such as lakes and reservoirs, wetlands, bare soil and snow cover; transpiration is the loss from living-plant surfaces.

Table 2-1
Climate Characteristics - Los Angeles Region
Period 1/1/1979 to 12/31/2004

	Jan	Feb	Mar	Apr	May	June
Standard Monthly Average Eto ¹	1.65	2.15	3.59	4.77	5.12	5.71
Average Rainfall (inches) ²	3.71	4.07	3.19	0.94	0.24	0.07
Average Temperature (Fahrenheit) ²	69.4	71.1	72.7	77.8	79.4	83.7

	July	Aug	Sept	Oct	Nov	Dec	Annual
Standard Monthly Average Eto	5.93	5.91	4.39	3.22	2.18	1.68	46.3
Average Rainfall (inches)	0.02	0.02	0.20	0.32	1.28	1.96	16.02
Average Temperature (Fahrenheit)	88.6	89.7	87.9	82.6	75.4	70.9	79.1

^[1] Data taken from the California Irrigation Management Information System (CIMIS) at the Long Beach Station for the Los Angeles Region for Calendar Year 2004: http://www.cimis.water.ca.gov/cimis/welcome.jsp

2.3 DEMOGRAPHICS

Central Basin's service area encompasses 227 squares miles in southeast Los Angeles County, including 24 cities, water agencies, publicly-owned mutual water companies and publicly regulated utilities. This service area includes some of the most densely populated areas in the County. According to the 2000 U.S. Census Report and the Metropolitan Water District of Southern California's (MWD) demographics data, Central Basin has grown from 1.4 million people in 1990 to 1.61 million people today.

Based on MWD's demographic projections, population is expected to increase an average of 3.01% every five years for the next 25 years, or 0.64% annually. By 2030, Central Basin's population is expected to grow by more than 258,000 people. Table 2-2 displays the demographic projections for the next 25 years.

Table 2-2 also displays Central Basin's total households, which are expected to increase 19% by 2030, especially in the Multi-family category where households will increase by 48,000 people. As it relates to water demand, the availability of more households increases the demand on water supplies. As for employment, Central Basin is expected to see a 25% increase by 2030. As urban employment grows, so does the demand on water supplies.

2.4 HISTORICAL AND CURRENT WATER DEMANDS

The key factors that affect water demands are growth in population, increases in land use development, industrial growth and hydrology. However, since the end of the 1989-1992 drought, retail water demands in Central Basin's service area have remained fairly consistent. As illustrated in Figure 2-1, the Central Basin region has not seen significant increases in water demands during the past 15 years despite population growth at an average rate of 10,350 persons per year and continued in-fill development in the service area. Central Basin's FY 2004-05 retail water demand was 252.800 AF.

Total water use, or demand, within Central Basin's service area includes retail demand and groundwater replenishment. Retail demand is defined as all municipal (residential, firefighting, parks, etc.) and industrial uses, and represents the population's total direct water consumption. Replenishment uses, including deliveries to the saline barriers (Alamitos) or to the spreading grounds (Montebello), are not directly delivered to the public but enable continued groundwater production to help satisfy retail demand.

^[2] Data taken from the Western Regional Climate Center's web site at the Montebello Station: http://www.wrcc.dri.edu/cgi-bin/cliMAIN.pl?camont

Table 2-2
Demographic Projections for Central Basin's Service Area¹

Year	2005	2010	2015	2020	2025	2030
Population	1,614,400	1,655,200	1,712,300	1,768,000	1,821,200	1,872,500
Single-family	291,200	300,200	301,800	311,400	320,500	323,800
Multi-family	124,900	132,600	147,000	153,400	160,200	172,900
Total Household	416,100	432,800	448,800	464,800	480,700	496,700
Persons per Household	3.84	3.78	3.78	3.77	3.75	3.74
Employment	591,700	659,700	682,600	702,600	720,500	736,900

^[1] Information based on MWD Demographic Data, 2005.

Note: All units are rounded to the nearest hundred; totals may not sum exactly due to rounding.

Figure 2-1 displays Central Basin's total retail water demand from FY 1990 to 2005. As previously discussed, retail demands have remained fairly consistent since 1995 following several years of increasing demands after the drought. The average retail demand for the past 15 years is 260,468 AF.

The District averaged 264,167 AF for the past five years, which is only 1.4% above the 15 year average.

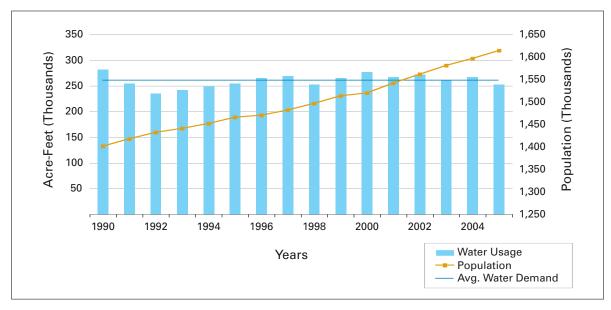
Central Basin's service area is using the same amount of water as it did 10 years ago, despite the

addition of 148,560 people. This indicates that water conservation and education has significantly affected the manner in which Central Basin's residents are using water today. We can further verify this by reviewing Central Basin's water usage per person in "Per Capita Water Usage."

2.4.1 HISTORICAL PER CAPITA WATER USAGE

According to the Pacific Institute³, the State's total water usage is equivalent to 183 gallons per capita

Figure 2-1
Central Basin's Historical Total Retail Water Demand¹ vs. Population



[1] Information based on MWD Demographic Data, 2005.

3 Pacific Institute, Waste Not, Want Not: The Potential for Urban Water Conservation in California, 2003. pg. 4

per day (gpcd) for the nearly 34 million people living in California. Through conservation measures such as Ultra-Low-Flush Toilets (ULFT), High Efficiency Clothes Washers, low-flow showerheads, new technologies in water irrigation and education programs, Central Basin has gradually reduced Per Capita water usage.

For the last five years the usage has decreased to an average of 152 gallons per day gpcd. Figure 2-2 illustrates the retail water usage per capita for the last five fiscal years comparative to population in Central Basin's service area.

As displayed below, population has been steadily increasing in the last five years while Per Capita water usage decreased to 140 gpcd, verifying the notion that the District's current water resources efforts are meeting the growing water demands of today.

2.4.2 REPLENISHMENT DEMANDS

Replenishment water is defined as water that is used to refill or protect the groundwater basin. The Water Replenishment District of Southern California (WRD) is the entity responsible for maintaining and replenishing the West Coast and Central Groundwater Basins. WRD is a special dis-

trict created by the State and governed by a fivemember elected body to replenish and protect these groundwater basins with imported water and recycled water.

Spreading Demands

As groundwater is extracted annually beyond the natural level of replenishment known as basic yield, WRD purchases supplemental water to refill the basin and replenish the amount that is extracted above the basin yield. This replenishment water is a combination of allowable deliveries of recycled water and the purchases of untreated imported water.

As the imported wholesaler, Central Basin sells untreated imported water to WRD to be conserved at the Rio Hondo and San Gabriel River Spreading Grounds (Spreading Grounds) in the Montebello Forebay. Demands at the Spreading Grounds have varied year to year. As shown in Figure 2-3 on the opposite page, imported spreading purchases can range from 45,000 AF to 0 AF in any given year. The cause for variation can be the result of available seasonal water from MWD or operations, maintenance and construction activities at the

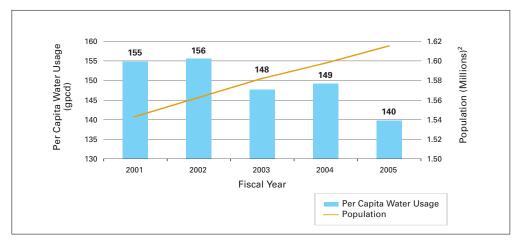


Figure 2-2 Historical Per Capita Retail Water Usage¹

- [1] Retail water usage includes groundwater, imported water and recycled water.
- [2] Information based on MWD Demographic Data, 2005.

spreading grounds, or unpredictable replenishment needs of the Basin. For example, spreading water deliveries were limited in 1997-98 due to the "El Nino" effect, which brought on heavy rains that met the replenishment needs for the Basin. By contrast, the drought conditions in the region in 1990 increased the need for replenishment deliveries to reach more than 50,000 AF. Nevertheless, WRD's purchases average 27,000 AFY of imported water per year.



Rio Hondo Spreading Grounds. Courtesy of WRD.

Barrier Demands

Unlike the Spreading Grounds, the demands at the Alamitos Barrier (Barrier) are mostly consistant year to year. This is mainly due to the required regular injection of imported water needed to prevent seawater intrusion from entering into the Basin. For the last 10 years, the average demand at the Barrier has been about 5,300 AF. However, in 2003 the City of Long Beach took over the connection that serves the Barrier with imported water, and Central Basin no longer supplies water to meet those demands. Looking forward, WRD plans to reduce imported demands at the Barrier by 3,000 AF, replacing it with the delivery of highly treated recycled water through WRD's new Leo J. Vander Lans Advanced Water Treatment Center located in Long Beach.

2.4.3 RETAIL WATER DEMAND BY CUSTOMER AGENCY

As mentioned above, Central Basin, as a wholesaler, has not seen significant increases in water demands for the past 10 years. However, local retail customer agencies have experienced

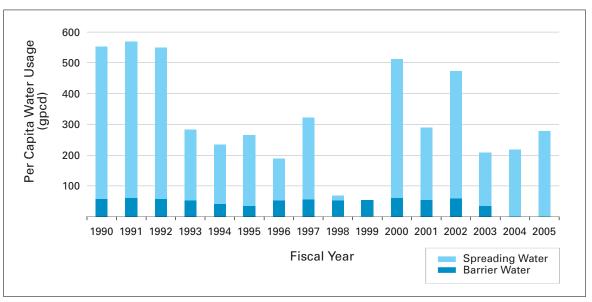


Figure 2-3
Replenishment Demands in Central Basin's Service Area

Source: Central Basin Wateruse Database, 2005

Table 2-3
Total Water Demand Per Central Basin Customer Agency
FY 1990-1995 vs. FY 2000-2005
(In Acre-Feet)

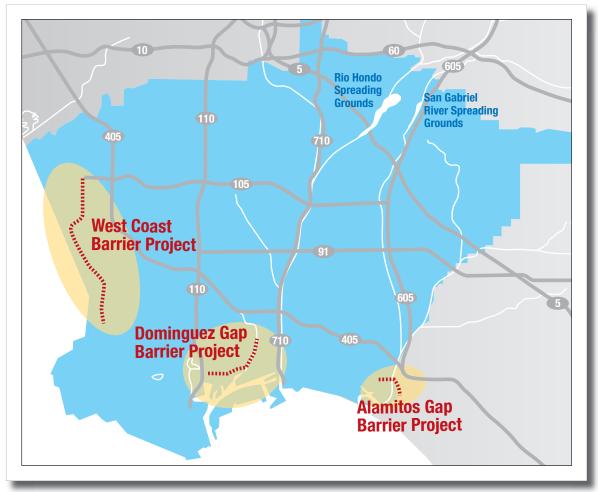
Customer Agency	1990-1995 Average Total Water Use	2000-2005 Average Total Water Use	% Increase/ (Decrease)
Bellflower- Somerset MWC	8,102	6,465	(20.2%)
Cal-Water- East LA	20,500	21,098	2.9%
Cal-Water- Commerce	2,663	2,689	1.0%
City of Bell Gardens	1,204	1,252	4.0%
City of Cerritos	12,239	14,644	19.7%
City of Downey	16,263	18,297	12.5%
City of Huntington Park	5,746	5,826	1.4%
City of Lakewood	8,733	9,545	9.3%
City of Lynwood	6,710	6,850	2.1%
City of Montebello	1,594	1,627	2.1%
City of Norwalk	1,358	1,564	15.2%
City of Paramount	7,407	7,923	7.0%
City of Santa Fe Springs	8,549	8,462	(1.0%)
City of Signal Hill	1,908	2,295	20.3%
City of South Gate	9,368	11,281	20.4%
City of Vernon	8,941	11,729	31.2%
LA Co Rancho Los Amigos	947	880	(7.1%)
La Habra Heights Water District	2,331	2,824	21.1%
Maywood MWC No.1	884	941	6.4%
Maywood MWC No.2	1,461	1,318	(9.8%)
Maywood MWC No.3	1,478	1,518	2.7%
Orchard Dale Water District	2,276	2,448	7.6%
Park Water Company	10,928	14,043	28.5%
San Gabriel Valley WC	5,255	3,555	(32.4%)
Southern California WC	30,256	29,998	(0.9%)
Suburban Water System	15,743	15,441	(1.9%)
Walnut Park Mutual WC	1,491	1,567	5.1%
Total	194,335	206,080	

changes in their overall water demand since 1990. Table 2-3, on the opposite page, illustrates the changes, either increases or decreases, in each retail customer agencies' average water usage during two different five-year periods since 1990.

Although some agencies have seen some dramatic shifts in water demand usage during the past 15 years, the overall average per customer agency saw a 5.5% increase in water demand. Some of the significant changes among customer agencies may be attributed to reductions and/or expansions in service area, an increase or decrease in industrial customers and/or further land use development.

2.5 PROJECTED WATER DEMANDS

One of the objectives of this Plan is to provide some insight into Central Basin's expected water demands for the next 25 years. The predictability of water usage is an important element in planning future water supplies. The methodology used to determine demand forecasting is a combination of historical water use analysis, population growth and commercial and residential development. Central Basin, with the assistance of MWD's forecasting model known as MWD-MAIN (Municipal and Industrial Needs) Water Use Forecasting System, is able to develop some well formulated water demand projections.



Courtesy of WRD.

Water Replenishment District service area and locations of spreading grounds and seawater intrusion barriers

The MWD-MAIN forecasting model determines expected urban water usage for the next 25 years. This model incorporates Census data, industrial growth, employment and regional development from regional planning agencies, such as SCAG (Southern California Association of Governments), to project water demands. It also features demands in sectors such as single family, multifamily, industrial, commercial and institutional usage for the region. MWD also takes into account current and future water management efforts, such as water conservation Best Management Practices (BMPs) and education programs.

Table 2-4 illustrates the current and projected retail water demands to the year 2030 for Central Basin under normal demand conditions.

As displayed below, the retail demand in Central Basin is expected to grow approximately 0.5% each year. Groundwater will remain consistent, due to the limited amount of extractable pumping rights within the basin, with imported and recycled water meeting the growth during the next 25 years.

2.5.1 PROJECTED PER CAPITA

As discussed previously, water demand is determined by the water usage per person. The future Per Capita usage shows how water demand is growing at a modest pace.

Table 2-5 shows a gradual decrease in Per Capita usage at a time when water has become a scarce commodity in a region where population is projected to increase. Although the total retail water usage

continues to increase, the amount of water used per person will decline during the next 25 years. Essentially, more people are using less water.

Table 2-5
Projected Per Capita Retail Water Usage
in Central Basin's Service Area

Year	Estimated Population ¹ (Millions)	Retail Water Usage ² (AF)	Per Capita (GPCD)
2010	1.655	273,991	148
2015	1.712	281,122	147
2020	1.768	287,400	145
2025	1.821	294,650	144
2030	1.873	301,900	144
		Average	146

- [1] Information based on MWD Demographic Data, 2005.
- [2] Retail Water Usage includes recycled water but does not include replenishment sales.

2.5.2 PROJECTED REPLENISHMENT DEMAND

Future replenishment demands are difficult to project because of the variation in operational changes and replenishment needs. WRD expects reduced deliveries of imported water at the Barrier with increased deliveries of recycled water.

Furthermore, there are projects currently being studied to increase the amount of storm and recycled water at the Spreading Grounds within the Central Basin. Any one of these projects can affect

Table 2-4
Central Basin's Current and Projected M&I Water Demand
(In Acre-Feet)

District Water Demands	2005 ¹	2010	2015	2020	2025	2030
Retail Municipal & Industrial Use						
Groundwater ²	186,549	202,000	202,000	202,000	202,000	202,000
Imported Water	61,033	59,091	64,691	70,462	76,409	82,535
Recycled Water ³	5,217	12,900	14,150	15,400	16,650	17,900
Total	252,799	273,991	280,841	287,862	295,059	302,435

- [1] The 2005 demands are based on the 2004-05 year, which was considered one of the "wettest" years on record.
- [2] Includes groundwater production from the Central and Main San Gabriel Basins (est. 42,000 AF).
- [3] Includes Recycled Water sales from Central Basin's service area and Cerritos Water Systems.

the projections of replenishment water demands. Below are the estimated replenishment demands during the next 25 years under normal conditions. Although replenishment demands may fluctuate year to year, the overall demand should stay relatively the same because groundwater production within the Central Basin is limited according to the allowable pumping rights each producer is allocated in the Central Basin. Furthermore, groundwater production is at or around its maximum amount; therefore, replenishment demands should not significantly increase.

Table 2-6
Projected Replenishment Demands
(In Acre-Feet)

District Water Demands	2005	2010	2015	2020	2025	2030
Replenishment						
Imported Water ¹	27,600	27,600	27,600	27,600	27,600	27,600
Recycled Water ²	50,000	50,000	50,000	50,000	50,000	50,000
Total	77,600	77,600	77,600	77,600	77,600	77,600

^[1] Imported water demands are based on the Water Replenishment District's projected estimate needs, although they may adjust depending upon groundwater production.

^[2] Recycled water is limited to 50,000 AF according to the California Department of Health Service's permit which allows a maximum of 150,000 AF over three years.





Section 3
Water Supply



Water Supply

This section discusses the current and future water supply within Central Basin's service area

3.1 OVERVIEW

It is Central Basin's mission to ensure a safe, adequate and reliable supply of water for the region it serves. However, with a limited supply and growing demand for water, the task of meeting this mission is becoming increasingly challenging.

Sixty years ago the average customer agency in Central Basin relied completely on groundwater. Today, however, it relies on a more diverse mix of water resources: 68% groundwater, 22% imported, 2% recycled water (only M&I) and 8% conservation efforts. It is projected that by 2030, the resource mix on average will be 56% groundwater, 23% imported and 5% recycled water, with conservation meeting the remaining 16%. Diversification of water supplies has become one of the District's answers to ensuring a reliable supply of water for its service area.

This section provides an overview of the current and future water supplies needed to meet the expected demands of Central Basin, including a review of the District's current and projected water supply mix, a description of each water source on which Central Basin's customer agencies currently rely and expected future supplies that Central Basin is planning and/or developing to meet its region's future demands.

3.2 CENTRAL BASIN'S WATER SUPPLY PORTFOLIO

Since its formation in 1952, Central Basin has fulfilled its responsibility of providing its customer agencies with supplemental supplies to ensure reliability. Today, diversification is the key to an ample future supply of water throughout its service area. As illustrated in Figure 3-1, Central Basin's supply portfolio has changed through the years.

Similar to creating a balanced investment portfolio to reduce risk, the District plans to further diversify the water resource mix during the next 25 years with the expansion of the District's recycled water system, increased conservation efforts and groundwater storage opportunities. The District's dependence on traditional sources of water (groundwater and imported) will continue to decrease with the expansion of these alternative resources. Figure 3-1 and Table 3-1 show the historical, current and projected water supply portfolio that the District is anticipating meeting by the year 2030.

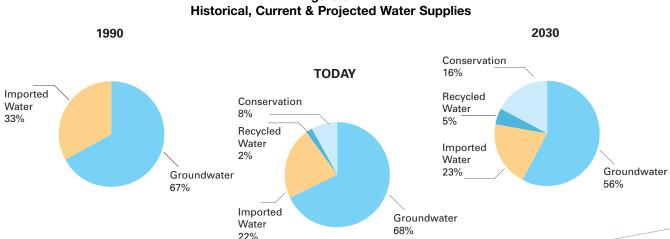


Figure 3-1

Table 3-1
Historical, Current & Projected Retail Water Supplies
(In Acre-Feet)

Type of Water		FY 1990	Today ¹	2030
Groundwater ²		187,931	186,549	202,000
Imported Water ³		94,059	61,033	82,535
Recycled Water ⁴		-	5,217	17,900
	Total	281,989	252,799	302,435
Conservation ⁵		-	21,100	58,400
	Total	281,989	273,899	360,835

- [1] Sales based upon FY 2004-05.
- [2] Groundwater production within Central Basin service area only, including imported groundwater production from Main San Gabriel Basin (Avg 42,000 AFY).
- [3] Imported retail use only; does not include replenishment deliveries (i.e. Spreading or Barrier).
- [4] Recycled retail use only; does not include replenishment deliveries (i.e. Spreading or Barrier).
- [5] Conservation consists of active and passive savings according to the District's projected estimates.

3.3 CENTRAL BASIN'S WATER SOURCE

3.3.1 IMPORTED WATER SUPPLY

Central Basin relies on approximately 90,600 acrefeet per year (AFY) of imported water from the Colorado River and SWP to meet the District's retail and replenishment demands. MWD receives this supply from these two major water systems that supplies a majority of the Southern California region.¹

Colorado River

MWD was established to develop a supply from the Colorado River. Its first mission was to construct and operate the Colorado River Aqueduct (CRA), which can deliver roughly 1.2 million acre-feet (MAF) per year. Under its contract with the federal government, MWD has a basic entitlement of 550,000 AF per year of Colorado River water. MWD also holds a priority for an additional 662,000 AF per year. MWD can obtain water under this priority when the U.S. Secretary of the Interior determines that either one or both of the following exists:

- surplus water; and/or
- water is apportioned to but unused by Arizona and/or Nevada.

MWD and the State of California have acknowledged that they could obtain less water from the Colorado River in the future than they have in the past, but the lack of clearly quantified water rights hindered efforts to promote water management projects. The U.S. Secretary of Interior asserted that California's users of Colorado River water had



 A third aqueduct to Southern California, the Los Angeles Aqueduct, supplies imported water from the eastern Sierra Nevada region to the City of Los Angeles. to limit their use to a total of 4.4 MAF per year, plus any available surplus water. The resulting plan, known as "California's Colorado River Water Use Plan" or the "California Plan," characterizes how California would develop a combination of programs to allow the state to limit its annual use of Colorado River water to 4.4 MAF per year plus any available surplus water. The Quantification Settlement Agreement (QSA) among the California agencies is the critical component of the California Plan. It establishes the baseline water use for each of the agencies and facilitates the transfer of water from agricultural agencies to urban uses.

In the context of the QSA, MWD has identified a number of storage and transfer programs that could be used to achieve long-term development targets for a full CRA and it has entered into or is exploring agreements with a number of agencies.

State Water Project

California's State Water Project (SWP), MWD's second main source of imported water, is the nation's largest state-built water and power development and conveyance system. It includes facilities-pumping and power plants, reservoirs, lakes and storage tanks, and canals, tunnels and pipelines that capture, store and convey water from the Lake Oroville watershed in Northern California to 29 water agencies in Central and Southern California. Planned, designed, constructed and now operated and maintained by the California Department of Water Resources (DWR), this unique facility provides water supplies for 23 million Californians and for 755,000 acres of irrigated farmland.

The original State Water Contract called for an ultimate delivery capacity of 4.2 MAF, with MWD holding a contract for 2,011 MAF. More than two-thirds of California's drinking water, including all of the water supplied by the SWP, passes through the San Francisco- San Joaquin Bay-Delta (Bay-Delta). For decades, the Bay-Delta system has experienced water quality and supply reliability challenges and conflicts due to variable hydrology and environmental standards that limit pumping operations.



In 1999, MWD's Board of Directors set new goals for the SWP with the adoption of its CALFED Policy Principles. These goals committed MWD to water quality objectives, the development of 0.65 MAF minimum dry-year supply from the SWP by 2020 and average annual deliveries of 1.5 MAF (excluding transfers and storage programs along the SWP). To achieve these goals while minimizing impacts to the Bay-Delta ecosystem, MWD would maximize deliveries to storage programs during wetter years, implement a number of source water qualities and supply reliability improvements in the Delta, remove operational conflicts with the Central Valley Project (CVP) and better coordinate planning and operations between the SWP and CVP.

Types of Imported Supplies

MWD offers different types of imported water to its member agencies depending on the ultimate use. Among them, Central Basin has delivered Non-Interruptible Water (treated full-service), Seasonal Treated Replenishment Water and Seasonal Untreated Replenishment Water.

Non-Interruptible Water is the treated firm supply that is available all year round. Central Basin delivers an average of 63,000 AFY of

non-interruptible water annually. It is used as the main supplemental supply of cities and water agencies and has historically been used as the main supply for the Alamitos Barrier; however, the City of Long Beach now provides water for that barrier.

Seasonal Treated Replenishment Water, also known as the "In-Lieu" water, is delivered to customer agencies that are eligible to offset groundwater production with imported water. This program incentivizes customer agencies to take imported surplus water which indirectly replenishes the groundwater basin. This surplus water is purchased at a discount rate in exchange for leaving groundwater in the basin for no less than a year so that it can be used subsequently during dry years.

Seasonal Untreated Replenishment Water, better known as "Spreading" water, is delivered to the replenishment spreading grounds in the Montebello Forebay. Spreading water does not require treatment and is generally provided during the seasonal months (October through April), which allows for it to be purchased at a discounted rate. WRD is the sole purchaser of spreading water, and the amount varies year to year depending on replenishment needs of the Basin, with the long term average being approximately 27,600 acre-feet per year.

3.3.2 GROUNDWATER SUPPLY

Groundwater has for many years been the primary supply of water within Central Basin's service area. In fact, it was the sole source of water supply until the Central Groundwater Basin (Basin) was overdrafted in the late 1940s. Today, the average customer agency in Central Basin relies on groundwater production for 62% of its water supply, although there still remain a few agencies in the District's service area that rely exclusively on groundwater to meet all current water needs.

Ultimately, the extensive overpumping of the Basin through the years led to critically low groundwater levels. This overpumping of the Basin resulted in a legal judgment, or adjudication, that limited the allowable extraction that could occur in any given year and assigned water rights to basin pumpers. The adjudicated water rights were greater than the

Basin yield; therefore, the Basin was operating with an annual overdraft. In order to address this overdraft, imported and recycled water sources and a means to purchase these sources were required. The groundwater producers (pumpers) in the area, which are members of the Central Basin Water Association, led the creation of the Water Replenishment District of Southern California (WRD), which manages the replenishment of the groundwater basin.

In 1959, the State Legislature enacted the Water Replenishment Act, enabling the water associations for the Basin to secure voter approval for the formation of the "Central and West Basin Water Replenishment District" (now referred to as the Water Replenishment District of Southern California or "WRD") to be the permanent agency in charge of replenishing the Basin. The State Legislature has vested in WRD the statutory responsibility to manage, regulate, replenish and protect the quality of the groundwater supplies within its boundaries for the beneficial use of the approximately 3.5 million residents and water users who rely upon those groundwater resources to satisfy all or a portion of their beneficial water needs.

Although the water rights have been bought, sold, exchanged or transferred through the years, the total amount of allowable extraction rights within the entire groundwater basin has remained virtually the same. The adjudicated pumping rights available within Central Basin's service area totaled 163,960 AF. However, not all of these water right holders are water retail agencies. Many of these holders are nurseries, businesses, cemeteries and private entities that make up approximately 23% (37,287 AF) of the total water rights. Shown in Table 3-2 are all of the water retailers' adjudicated groundwater rights in Central Basin's service area for fiscal year 2003-04.

Although most of the groundwater supply is extracted from the Central Basin, there are a number of water retailers that retain groundwater rights within the Main San Gabriel Basin that are extracted and imported within their Central Basin service area. The Main San Gabriel Basin underlies most of the San Gabriel Valley, above Central Basin. It is bounded by the San Gabriel Mountains to the north, San Jose Hills to the east, Puente Hills to the south and by the Raymond Fault and a series of other hills to the west.

Table 3-2 **Groundwater Pumping Rights 2003-2004**

Central Basin Retail Agencies	Adjudicated Pumping Rights in Central Basin
Bellflower- Somerset MWC	4,313
California Water Service Company- East LA	11,774
California Water Service Company- Commerce	5,081
City of Bell Gardens	1,914
City of Cerritos	4,680
City of Downey	16,553
City of Huntington Park	3,853
City of Lakewood	9,423
City of Lynwood	5,337
City of Montebello	387
City of Norwalk	1,267
City of Paramount	5,883
City of Santa Fe Springs	4,036
City of Signal Hill	2,022
City of South Gate	11,183
City of Vernon	8,039
County LA- Rancho Los Amigos	490
La Habra Heights County Water District	2,498
Maywood Mutual Water Company No.1	741
Maywood Mutual Water Company No.2	912
Maywood Mutual Water Company No.3	1,407
Orchard Dale Water District	1,107
Park Water Company	1
San Gabriel Valley Water Company	2,616
Southern California Water Company	16,439
Suburban Water System	3,721
Walnut Park Mutual Water Company	996
Non-Retail Water Agencies ¹	37,287
Total	163,960

Source: Central Basin Watermaster Report, 2004
[1] Water right holders that are not water retail agencies; i.e. nurseries, cemeteries, industries, etc.

The total amount of water extracted from the Main San Gabriel Basin and imported within Central Basin service area totals approximately 42,000 AFY. Table 3-3 displays the water retailers and the amount produced from this adjoining basin for the past five fiscal years.

As illustrated in Table 3-4, the total amount of groundwater produced through the past five years in the Central and Main San Gabriel Basins has remained fairly consistent. The amount of groundwater produced ranges from 94% to 98% of the total groundwater supply available.

The total amount of groundwater projected to be extracted during the next 25 years will be fairly consistent due to the adjudication in both basins. The economic costs to pump groundwater versus the purchases of imported water will pressure water retailers to maximize their groundwater rights. Therefore, the total amount of groundwater produced is projected to range in the 98% percentile of available supply, as illustrated in Table 3-5 on the next page.

Groundwater Recharge

For the past 42 years, WRD has replenished the Basin through "Spreading Grounds" and prevented further seawater intrusion by injecting recycled and imported water into the Alamitos Barrier, which were created by the Los Angeles County Flood Control District (LACFCD) and owned and operated by the Los Angeles County Department of Public Works.

WRD assesses a groundwater production fee, known as their "Replenishment Assessment," to pumpers in the Basin. This assessment provides funds that WRD uses to purchase and produce water for both spreading and injection to replace groundwater pumped as well as hydrological barriers to seawater intrusion. The available supply of replenishment water to physically recharge the basins can be classified as follows:

Table 3-3
Amount of Groundwater Pumped from Main San Gabriel Basin
(In Acre-Feet)

Water Retailer	2000	2001	2002	2003	2004
California Domestic Water Co.	19,886	18,603	21,204	21,338	21,233
San Gabriel Valley Water Co.	279	300	1,500	1,454	1,450
Suburban Water Systems	13,570	12,885	13,773	11,497	12,353
City of Whittier	8,952	8,107	8,116	7,411	8,021
Total	42,687	39,895	44,593	41,700	43,057

Source: Central Basin Watermaster Report

Table 3-4
Total Amount of Groundwater Pumped
(In Acre-Feet)

Basin Name		2000	2001	2002	2003	2004
Central Groundwater Basin ¹		158,516	153,242	157,036	152,802	151,785
Main San Gabriel Basin ²		42,687	39,895	44,593	41,700	43,057
	Total	201,203	193,137	201,629	194,502	194,842
% of Total Water Supply		98%	94%	98%	94%	95%

^[1] Includes Central Basin's service area groundwater production.

^[2] Water Production from Main San Gabriel Basin and imported into Central Basin's service area.

Table 3-5
Total Amount of Groundwater Projected to Be Pumped
(In Acre-Feet)

Basin Name		2010	2015	2020	2025	2030
Central Groundwater Basin ¹		160,000	160,000	160,000	160,000	160,000
Main San Gabriel Basin ²		42,000	42,000	42,000	42,000	42,000
	Total	202,000	202,000	202,000	202,000	202,000
% of Total Water Supply		98%	98%	98%	98%	98%

- [1] Includes Central Basin's service area groundwater production.
- [2] Water Production from Main San Gabriel Basin and imported into Central Basin's service area.

Local water

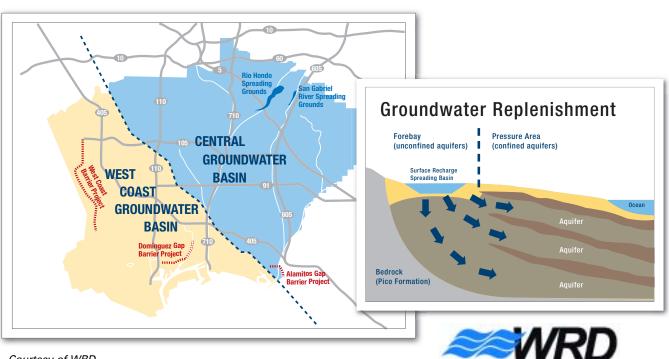
Storm flows from the San Gabriel River, Rio Hondo and other waterways within the San Gabriel Valley and flow obligations under the San Gabriel River Judgment with the Upper Area of the Central Basin, defined as "Make-up Water."

Recycled water


Recycled water purchased from the County Sanitation Districts of Los Angeles County for deliveries at the Montebello Forebay Spreading Grounds or highly treated water for injection into the Alamitos seawater barrier.

Imported water

Purchased untreated imported water from Central Basin for deliveries at the Montebello Spreading Grounds or treated imported water from the City of Long Beach for injection into the Alamitos seawater barrier.



Courtesy of WRD.



WRD also encourages in-lieu replenishment of the Basin. Under the In-Lieu program, pumpers are encouraged through a financial incentive to purchase surplus imported water from Central Basin "in-lieu" of pumping groundwater.

Table 3-6 summarizes the historical amounts of imported water purchased to replenish the Basin at both the Spreading Grounds and at the Alamitos Barrier.

3.3.3 RECYCLED WATER SUPPLY

Recycled water is one of the cornerstones of Central Basin's efforts to augment local supplies and reduce dependence on imported water. Since the planning and construction of Central Basin's water recycling system in the early 1990s, Central Basin has become a leader in producing and marketing recycled water. This new supply of water assists in meeting the demand for non-potable applications such as landscape irrigation, commercial and industrial processes, and seawater barriers. Recycled water is a resource that is reliable and environmentally beneficial to the region. It is only limited by the infrastructure needed to deliver this source of water. With approximately 201 site connections. Central Basin has delivered an average of 3,800 AF per year both inside and outside of the District's service area. This upcoming fiscal year, the District anticipates recycled water sales to reach 5,000 AF.

Table 3-6
Historical Imported Water Replenishment Deliveries
(In Acre-Feet)

Total	Barrier Water ¹	Spreading Water	Fiscal Year
55,287	5,756	49,531	1990
56,953	6,168	50,785	1991
54,986	5,757	49,229	1992
28,248	5,261	22,987	1993
23,384	4,145	19,239	1994
26,504	3,496	23,008	1995
18,962	5,269	13,693	1996
32,179	5,739	26,440	1997
6,898	5,336	1,562	1998
5,330	5,330	0	1999
51,206	6,169	45,037	2000
28,849	5,398	23,451	2001
47,330	6,062	41,268	2002
20,776	3,479	17,297	2003
21,788	0	21,788	2004
27,785	0	27,785	2005

Source: Central Basin Wateruse Database, 2005

[1] Barrier supplies transferred to the City of Long Beach in 2003.

In addition, the City of Cerritos has its own recycled water system that currently treats and supplies within its City's boundaries and its neighbor, the City of Lakewood, a total of 2,400 AF per year. Together, both these recycled water programs plan to offset potable supplies by 7,400 AF this next fiscal year.

Recycled water deliveries within Central Basin are projected to reach 10,500 AF by year 2010. Refer to a more detailed description of Central Basin's water recycling program in Section 8 of this Plan.



Recycled water effluent from San Jose Creek Plant.

3.4 ALTERNATIVE WATER SUPPLY PROJECTS

3.4.1 CONJUNCTIVE USE GROUNDWATER STORAGE

Conjunctive Use can be defined as the coordinated management of surface and groundwater supplies to increase the yield of both supplies and enhance water supply reliability in an economic and environmentally responsible manner. Central Basin sees the development of Conjunctive Use Storage Programs as part of the District's core responsibility to ensure a reliable supply of water for its service area. If done in a publicly responsible manner, groundwater storage can be viewed as an additional source in diversifying our water resource supply portfolio.

The potential benefits of a Conjunctive Use program include:

- Operational flexibility for groundwater production;
- Increased yield of the basin;
- More efficient use of surplus surface

water during wet years;

- Financial benefits to groundwater users;
- · Better distribution of water resources and
- Increased measures of reliability.

At this time there are programs available for water retailers to create groundwater storage both within and outside of the Basin judgment. Included is the availability for a District-sponsored storage program with MWD in which retail agencies with imported water connections could partake. The size of such a program would depend on retailers' total demand and the amount that they could realistically shift of groundwater to imported water.

3.4.2 WATER TRANSFERS & EXCHANGES


Water transfers and exchanges are management tools to address increased water needs in areas of limited supply. Although they do not generate a new supply of water, they do better distribute water from where it is abundant to where it is limited.

MWD, in recent years, has played an active role statewide in securing water transfers and exchanges as part of their IRP goals. Although Central Basin is a member of MWD, there has not been a compelling reason or opportunity to pursue transfers directly.

3.4.3 DESALINATED WATER

Desalination is viewed as a way to develop a local, reliable source of water that assists agencies in reducing their demand on imported water, reducing groundwater overdraft and in some cases make unusable groundwater available for municipal uses. Although Central Basin currently has not identified any projects for desalination of seawater or impaired groundwater, the District is a strong supporter of the endeavor. This additional source of water supply would provide greater water reliability for the District.

In 2005, the District passed a resolution supporting the efforts of its sister agency, West Basin Municipal Water District (West Basin), in the development of a seawater desalination project. West Basin has been operating a desalination pilot project since May 2003 to identify optimal performance conditions and evaluate the water quality of the water produced. The project is located at the El Segundo Power Plant and processes 40 gallons per minute.



Section 4
Water Reliability



4. Water Reliability

This section discusses Central Basin's plan of maintaining a reliable source of water

4.1 OVERVIEW


Among the future challenges of continued urbanization in Southern California is the question of water reliability. In other words, can Southern California meet the necessary water demands of the region during times of drought? During consecutive dry years, Southern California has historically seen demands increase by as much as 20% while supplies have decreased. Prior to recent significant improvements in water reliability, most cities and agencies were forced to mandate conservation efforts and restrict water use in some cases in order to maintain an adequate supply.1

This section will discuss how the regional supplier, MWD, in partnership with its member agencies such as Central Basin, plans on ensuring future reliability through water management measures, long-term planning and investment in local resources, Central Basin's projections for meeting its service area's future demands during single and multiple dry-year conditions and, finally, a review of the District's Water Shortage Contingency Plan in the event MWD limits deliveries.

4.2 MWD WATER SUPPLY RELIABILITY

With the experience of the droughts of 1977-78 and 1989-92, MWD has undertaken a number of planning initiatives to ensure water supply reliability. Included among them are the Integrated Resources Plan (IRP), the Water Surplus and Drought Management Plan (WSDM Plan) and local resource investments. Together, these initiatives have provided the policy framework for MWD and its member agencies to manage their water

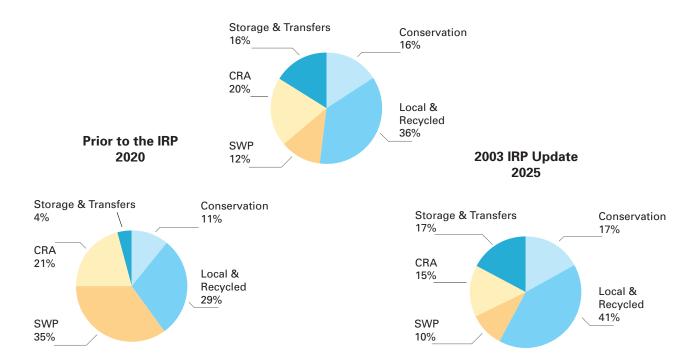
resources in such a way to meet a growing population even under recurrences of the worst historical hydrologic conditions locally and in the key watersheds that supply Southern California. Below is a brief description of each water management initiative MWD has undertaken to ensure 100% reliability during the next 20 years.



Colorado River water at Hoover Dam in Nevada.

1 By contrast, the loss of a large portion of our Colorado River supply in 2004 during an extended dry period in Southern California did not cause hardship or require any drastic return on the part of the general population. This was a tribute to planning and investments made into water reliability during the past decade.

1996 IRP 2020



4.2.1 MWD INTEGRATED RESOURCE PLAN

To meet the challenges of the supply shortages on the State and Colorado River Aqueducts under increases in population and growing State and Federal regulatory requirements, MWD's Board of Directors called for the development of an IRP in 1996. The IRP's objective was to determine the appropriate combination of water resources to provide 100% reliability for full service demands during the next 20 years. With the support of its member agencies, MWD developed a preferred supply mix that includes conservation, local supplies (recycled, brackish, desalination), SWP supplies, CRA supplies, groundwater banking and water transfers that could meet projected water demands under severe shortage conditions. The IRP identifies supply targets for each supply option and has become the blueprint for guiding investment and policy decisions for decades to come.

By design, the IRP is also subject to revision when conditions and opportunities change through time. In 2003, MWD completed its first update to the IRP, which included revised projected demands and an updated resource supply mix. MWD has three clear objectives for the IRP update: (1) to review the goals and achievements of the 1996 IRP, (2) to

identify changed conditions for water resource development and (3) to update the resource targets through 2025.

Among the most significant findings from the updated IRP was the increased participation of local agencies in developing local supplies such as recycled water and brackish groundwater desalination as well as promoting savings from conservation. The result revealed a greater source of local supply reliability than anticipated among MWD member agencies. However, it also identifies the limitations expected on the Colorado River and the need for local infrastructure improvements to provide the flexibility to manage and overcome supply risks.

Overall, the 2003 IRP Update revealed a decrease in the region's reliance on Colorado River and SWP supplies compared to the 1996 IRP, while continuing to provide 100% reliability through the year 2025.

4.2.2 MWD WATER SURPLUS AND DROUGHT MANAGEMENT PLAN

In order for MWD to be 100% reliable in meeting all non-discounted non-interruptible demands in the region, MWD adopted the WSDM Plan in 1999. The WSDM Plan provides the policy guidance to manage the region's water supplies to achieve the reliability goals of the IRP. This is achieved by integrating the operating activities of surplus and shortage supplies through a series of stages and principles.

Those principles include water management actions to secure more imported water during times of drought by promoting efficient water usage, increasing public awareness and seeking additional water transfers and banking programs. Should supplies become limited to the point where imported supplies are truncated, the WSDM Plan would allocate water through a calculation on the basis of need as opposed to any historical purchases through MWD. MWD and its member agencies have not yet decided on a formula for the allocation calculation.

4.2.3 MWD LOCAL RESOURCE INVESTMENTS

A key element within MWD's IRP objectives to ensure regional reliability is to further enhance local resources. In addition to the traditional supplies of imported water and groundwater, MWD has looked to invest in numerous local resources projects including recycled water, conservation, groundwater, surface water storage and even ocean water desalination to meet future demands.

Since 1982, MWD has provided financial assistance to more than 75 projects in the areas of water recycling and groundwater recovery totaling approximately \$124 million and \$41 million, respectfully.

MWD has already invested more than \$290 million in water conservation, which has produced significant water savings for the past 15 years.

One of MWD's most significant investments is Diamond Valley Lake. Built in the saddle of two mountains, Diamond Valley Lake, Southern California's newest and largest reservoir, is a vital link in the regional system that has brought water to Southern California for the past 60 years. The lake nearly doubled the region's surface water storage capacity and provides additional water supplies for

drought, peak summer and emergency needs. This newly created reservoir, located in southwestern Riverside County, holds enough water to meet the region's emergency and drought needs for six months and is an important component in MWD's plan to provide a reliable supply of water to the 18 million people in Southern California who rely on this water. Water began pouring into the reservoir in November 1999 and the lake was filled by early 2002. Diamond Valley Lake holds 800,000 AF, or 260 billion gallons, of water, By comparison, Lake Havasu on the Colorado River holds just 648,000 acre-feet, or 201 billion gallons. The lake nearly doubled the area's surface water storage capacity and provides additional water supplies for drought, peak summer and emergency needs.



Diamond Valley Lake. Courtesy of MWD.

4.3 CENTRAL BASIN'S WATER SUPPLY RELIABILITY

Along with MWD's reliability initiatives, Central Basin has also taken important steps during the past decade to reduce the District's vulnerability to extended drought or other potential threats. The District's investments in recycled water to replace imported water for non-potable uses and the implementation of conservation devices and education have resulted in more self-reliance.



Courtesy of MWD.

Colorado River Aqueduct traverses 240 miles of desert to Southern California.

Based on the District's current water supply portfolio, as illustrated in Table 4-1, Central Basin provides an adequate supply for the single dry-water year and multiple dry-water year scenarios. The "Normal Water Year" used in this plan is based on the average rainfall year - FY 2000-01. According to the National Weather Service, the recorded rainfall in FY 2000-01 was 17.94 inches - one of the closest years to the historical average of 16.42 inches. The "Single Dry Year" is based on the lowest rainfall year - FY 2001-02. The recorded rainfall in FY 2001-02 was at 4.42 inches - the lowest recorded year in more than 100 years. The three "Multiple Dry-Water Years" used below were based upon the most recent multiple dry-year period - FY 2001-02, 2002-03, and 2003-04.

Groundwater is shown constant in all scenarios due to the Basin's adjudication, which limits the total amount that each customer within Central Basin's service area is able to extract. Recycled water, which includes both Central Basin and the City of Cerritos systems, is also constant in all scenarios because the availability of recycled water is not subject to hydrologic variation. This leaves imported water as the only supply currently that can fluctuate under different hydrological scenarios.

The supply reliability scenarios described in this section focus exclusively on municipal and industrial usage within the District's service area. It does not include replenishment water.

Looking forward, Central Basin will continue to evaluate opportunities to increase its water supply portfolio within its service area. These opportunities include the expanded use of recycled water, brackish water recovery and additional conservation programs as well as the exploration of investments in groundwater storage through Conjunctive Use programs.

Table 4-1
Central Basin Municipal Water District
Retail Supply Reliability
(In Acre-Feet)

Supplies	Normal Water Year	Single Dry-Water Year	Multip	ole Dry-Water	Years
	FY 2000-01	FY 2001-02	FY 2001-02	FY 2002-03	FY 2003-04
Groundwater ¹	205,960	205,960	205,960	205,960	205,960
Imported Water	63,000	68,000	68,000	59,308	64,816
Recycled Water ²	7,400	7,400	7,400	7,400	7,400
Total Supply	276,360	281,360	281,360	272,668	278,176

Note: Supply Reliability covers only retail water demand; does not include replenishment deliveries such as Spreading water [1] Based upon the total allowable pumping allocation (APA) for each customer agency within Central Basin's service area plus the average amount produced and imported from Main San Gabriel Basin, according to the 2004 DWR Central Basin Watermaster Report.

[2] Includes the available supply of recycled water system for both Central Basin and the City of Cerritos.

4.3.1 NORMAL-YEAR RELIABILITY COMPARISON

As discussed in Section 2.0 Water Demand, Central Basin's normal demands are projected to increase modestly during the next 25 years. Increases in recycled water use during the 25-year planning period equate to a corresponding reduction in the need for imported water.

4.3.2 SINGLE DRY-YEAR RELIABILITY COMPARISON

Central Basin's projected single dry-year water supply is expected to call for additional imported supplies from MWD. According to historical demands, the total water demands in a single dry-year are projected to be 3.5% greater than normal year projections. Table 4-3 compares the dry-year supply and demand projections for the Central Basin MWD service area.

Table 4-2
Projected Normal Water Year Supply and Demand
(In Acre-Feet)

Supplies	2005	2010	2015	2020	2025	2030
Groundwater ¹	205,960	205,960	205,960	205,960	205,960	205,960
Imported Water	63,000	59,091	64,691	70,462	76,409	82,535
Recycled Water ²	7,400	12,900	14,150	15,400	16,650	17,900
Total Supply	276,360	277,951	284,801	291,822	299,019	306,395
Total Demand ³	252,799	273,991	280,841	287,862	295,059	302,435
Surplus/(Shortage)	23,561	3,960	3,960	3,960	3,960	3,960

Note: Supply Reliability covers only retail water demand; does not include replenishment deliveries such as Spreading [1] Based upon the total allowable pumping allocation (APA) for each customer agency within Central Basin's service area plus the average amount produced and imported from Main San Gabriel Basin, according to the 2004 DWR Central Basin Watermaster Report.

- [2] Includes the available supply of recycled water system for both Central Basin and the City of Cerritos.
- [3] Total Demand includes Projected Groundwater within Central Basin's service area, Imported and Recycled M&I Demands.

Table 4-3
Projected Single Dry-Year Water Supply and Demand
(In Acre-Feet)

Supplies	2005	2010	2015	2020	2025	2030
Groundwater ¹	205,960	205,960	205,960	205,960	205,960	205,960
Imported Water	68,000	68,000	70,560	76,577	82,776	89,160
Recycled Water ²	7,400	12,900	14,150	15,400	16,650	17,900
Total Supply	281,360	286,860	290,670	297,937	305,386	313,020
Total Demand ³	261,647	283,581	290,670	297,937	305,386	313,020
Surplus/(Shortage)	19,713	3,279	0	0	0	0

Note: Supply Reliability covers only retail water demand; does not include replenishment deliveries such as Spreading [1] Based upon the total allowable pumping allocation (APA) for each customer agency within Central Basin's service area plus the average amount produced and imported from Main San Gabriel Basin, according to the 2004 DWR Central Basin Watermaster Report.

- [2] Includes the available supply of recycled water system for both Central Basin and the City of Cerritos.
- [3] Total Demand includes Projected Groundwater within Central Basin's service area, Imported and Recycled M&I Demands.

4.3.3 MULTIPLE DRY-YEAR RELIABILITY COMPARISON

Under the multiple dry-year water scenarios, Central Basin is projected to meet demands by continuing to implement conservation and water recycling. Tables 4-4 through 4-8 illustrate the projected water supplies and demands within multiple dry-year reliability comparisons for the next 25 years.

Table 4-4
Projected Water Supply and Demand during Multiple
Dry-Year 2008-2010
(In Acre-Feet)

Supplies	2008	2009	2010
Groundwater ¹	205,960	205,960	205,960
Imported Water	68,000	59,308	64,816
Recycled Water ²	10,900	11,400	12,900
Total Supply	284,860	276,668	283,676
Total Demand ³	281,484	269,302	270,888
Surplus/(Shortage)	3,376	7,366	12,788

Table 4-5
Projected Water Supply and Demand during Multiple
Dry-Year 2013-2015
(In Acre-Feet)

2013	2014	2015
205,960	205,960	205,960
68,000	59,308	64,816
13,650	13,900	14,150
287,610	279,168	284,926
283,128	270,875	277,661
4,482	8,293	7,265
	205,960 68,000 13,650 287,610 283,128	205,960 205,960 68,000 59,308 13,650 13,900 287,610 279,168 283,128 270,875

Table 4-6
Projected Water Supply and Demand during Multiple
Dry-Year 2018-2020
(In Acre-Feet)

Supplies	2018	2019	2020
Groundwater ¹	205,960	205,960	205,960
Imported Water	69,346	59,308	64,816
Recycled Water ²	14,900	15,150	15,400
Total Supply	290,206	280,418	286,176
Total Demand ³	290,206	277,647	284,602
Surplus/(Shortage)	0	2,771	1,574

Table 4-7
Projected Water Supply and Demand during Multiple
Dry-Year 2023-2025
(In Acre-Feet)

Supplies	2023	2024	2025
Groundwater ¹	205,960	205,960	205,960
Imported Water	75,351	62,228	69,108
Recycled Water ²	16,150	16,400	16,650
Total Supply	297,461	284,588	291,718
Total Demand ³	297,461	284,588	291,718
Surplus/(Shortage)	0	0	0

Table 4-8
Projected Water Supply and Demand during Multiple
Dry-Year 2028-2030
(In Acre-Feet)

Supplies	2028	2029	2030
Groundwater ¹	205,960	205,960	205,960
Imported Water	81,538	68,094	75,150
Recycled Water ²	17,400	17,650	17,900
Total Supply	304,898	291,704	299,010
Total Demand ³	304,898	291,704	299,010
Surplus/(Shortage)	0	0	0

Note: Supply Reliability covers only retail water demand; does not include replenishment deliveries such as Spreading [1] Based upon the total allowable pumping allocation (APA) for each customer agency within Central Basin's service area plus the average amount produced and imported from Main San Gabriel Basin, according to the 2004 DWR Central Basin Watermaster Report.

- [2] Includes the available supply of recycled water system for both Central Basin and the City of Cerritos.
- [3] Total Demand includes Projected Groundwater within Central Basin's service area, Imported and Recycled M&I Demands.

4.4 WATER SHORTAGE CONTINGENCY PLAN

The State requires that each urban water supplier should provide a water shortage contingency analysis within its urban water management plan. Below is a brief description of the District's plan for water shortage according to the state's water code requirements.

4.4.1 MINIMUM SUPPLY

Currently, the District's water supplies are groundwater, imported water and recycled water. As it relates to the estimated minimum supply available during a severe drought, the District's groundwater supply, as stated in Section 3, is not affected by hydrology because the Basin is adjudicated. The available supply for each groundwater producer (Allowable Production Allocation), set by the Judgment, remains the same regardless of the Central Basin service area's rainfall. The same relates to recycled water, where the supply is not affected by hydrology but rather through the number of service connections and production capacity. The benefit of recycled water is that it is drought-proof and the supply of recycled water remains available regardless of the rainfall. Imported water, on the other hand, is the only supply affected by hydrology. As the wholesaler of imported water to the region, the District's minimum imported water supply is based upon the recent historical demand of imported water during a dry-year sequence of fiscal years 2001-02 to 2003-04; rainfall for these three years range among the lowest on record. The estimated minimum supplies during the next three years for the District is shown in Table 4-9.

Table 4-9
Three-year Estimated Minimum Water Supply
(In Acre-Feet)

Supplies	2006	2007	2008
Groundwater ¹	205,960	205,960	205,960
Imported Water	68,000	59,308	64,816
Recycled Water ²	7,400	9,400	10,900
Total Supply	281,360	274,668	281,676
Total Demand ³	278,690	266,629	273,375
Surplus/(Shortage)	2,670	8,039	8,301

4.4.2 STAGES OF ACTION TO REDUCE IMPORTED DELIVERIES

As the area's wholesaler of MWD imported water, the District's stages for reduction are subject to MWD's WSDM Plan, which guides the management of water supplies for the region during shortages conditions.

According to MWD's WSDM Plan, an array of water resource management measures would take place prior to any supply reductions. Through a series of seven shortage stages, MWD will seek the steps to encourage more efficient water usage with its member agencies. Not until the last stage, under an extreme shortage condition, will MWD discontinue imported water deliveries according to an allocation formula. Currently, however, MWD has not determined the shortage allocation methodology to complete the WSDM Plan. Conversely, MWD's 2005 Regional UWMP demonstrates 100% reliability in multiple dry years through 2030. Nevertheless, given the resources described in MWD's IRP, MWD fully expects to be reliable, under the most extreme supply shortage scenarios, during the next 10 years.

However, if imported water supplies were discontinued according to MWD's WSDM Plan, the District would consider reducing supplies through a series of action stages, which would include an allocation methodology similar to MWD. Once MWD determined such an allocation, the District would work with each of its customer agencies to set a specific allocation level to cumulatively meet the District's allocation from MWD. The following page shows a four step stage rationing plan that the District would implement to reduce imported deliveries up to 50%.

Note: Supply Reliability covers only retail water demand; does not include replenishment deliveries such as Spreading

[1] Based upon the total allowable pumping allocation (APA) for each customer agency within Central Basin's service area plus the average amount produced and imported from Main San Gabriel Basin, according to the 2004 DWR Central Basin Watermaster Report.

[2] Includes the available supply of recycled water system for both Central Basin and the City of Cerritos.

[3] Total Demand includes Projected Groundwater within Central Basin's service area, Imported and Recycled M&I Demands.

Central Basin Municipal Water District Stages of Action

Minimum Shortage - The District would request for a voluntary effort among its customers to reduce imported water deliveries. In addition, the District would pursue an aggressive Public Awareness Campaign to encourage residents and industries to reduce their usage of water.

Moderate Shortage - In addition to the stage above, the District would work with its customer agencies to promote and adopt water waste prohibitions and ordinances to discourage unnecessary water usage.

Severe Shortage - In addition to the two stages above, the District would seek to adopt a rate structure that penalizes increased water usage among its customer agencies.

Extreme Shortage - In addition to all the stages above, the District would call for the discontinuance of imported water based upon an allocation methodology similar to MWD for each of its customer agencies.

Since these action stages are contingent upon MWD's WSDM Plan's allocation methodology and such a formula has yet to be determined, the District's shortage stages will remain in draft form. Until MWD completes the WSDM formula, the District's implementation of any rationing stage will be subject to a variety of conditions, among them the severity of the drought, the District allocation level and the current water supply mix available to each customer agency before the Board would apply any action stage listed above.

Once the Board determines action is necessary, the Board would adopt, by resolution, the appropriate stage of action, which would take effect immediately and the District customer agencies would be notified. A draft resolution is included in Appendix E.

4.4.3 PROHIBITIONS, PENALTIES AND CONSUMPTION REDUCTION METHODS

Through the years the District has developed strong relationships with its customer agencies to promote community awareness of water conservation. Should water reductions become necessary, the District will work with each city and water agency within its service area to encourage the adoption of water waste prohibition measures that establish mandatory water use restrictions. Moreover, the District will provide the necessary assistance and information to apply the best suited water reducing practice(s) for each customer agency.

Additionally, the District will encourage behavioral change through the adoption of an appropriate water rate structure. As part of MWD's WSDM Plan, the District will pass through additional charges, where MWD will enforce water reductions by setting a minimum amount per AF for any deliveries exceeding a member agency's allotment up to 102%, once an allocation plan is determined. Any deliveries exceeding 102% will be assessed a surcharge equal to three times MWD's full-service rate. The District will impose MWD's penalties for excess use to its customer agencies that exceed their allocation.

4.4.4 IMPACTS TO REVENUE

The District will seek to recover the shortfall of revenue caused by water reductions from its Rate Stabilization Fund as well as from any surplus revenues collected from excess penalties. Moreover, the District will closely monitor its revenue and expenditure impacts on a monthly basis, and respond with any rate adjustments needed at each action stage.

Through the District's imported water invoices per connection, the District will measure each customer agencies' actual performance on a monthly basis.

4.4.5 CATASTROPHIC SUPPLY INTERRUPTION

In the event imported water supplies are interrupted from a catastrophic event, the District, through coordination with MWD, can respond at both a regional and a local level.

In the event that an emergency such as an earthquake, system failure or regional power outage, etc. affected the entire Southern California region, MWD would take the lead and activate its Emergency Operation Center (EOC). The EOC coordinates MWD's and the District's responses to the emergency and concentrates efforts to ensure the system can begin distributing potable water in a timely manner.

If circumstances render the Southern California's aqueducts to be out of service, MWD's Diamond Valley Lake can provide emergency storage supplies for its entire service area's firm demand for up to six months. With few exceptions, MWD can deliver this emergency supply throughout its service area via gravity, thereby eliminating dependence on power sources that could also be disrupted. Furthermore, should additional supplies be needed, MWD also has surface reservoirs and groundwater conjunctive use storage accounts that can be draw upon to meet additional demands. The WSDM plan guides MWD's management of available supplies and resources during an emergency to minimize the impacts of a catastrophic event.

Locally, the District has the Member Agency Response System (MARS) to immediately contact its customer agencies and MWD during an emergency about potential interruption of services and the coordination of critical resources to respond to the emergency, also known as mutual aid. The MARS is a radio communication system developed by MWD and its member agencies to provide an alternative means of communication in extreme circumstances. The District is currently in the process of enhancing its communication system in order to provide a more rapid response.



Section 5
Water Quality



5Water Quality

This section discusses the Water Quality within Central Basin's service area

5.1 OVERVIEW

Water quality regulations are an important factor in Central Basin's water management activities. MWD is responsible for complying with State and Federal drinking water regulations on imported water sold to Central Basin. Purveyors to which Central Basin sells imported water are responsible for ensuring compliance in their individual distribution systems and at the customer tap.

For groundwater quality, Central Basin assists purveyors in its service area in meeting drinking water standards through its Cooperative Basin-Wide Title 22 Groundwater Quality Monitoring Program. Title 22 is in reference to the California Code of Regulations section pertaining to both domestic drinking water and recycled water standards. Central Basin offers this program to water agencies for wellhead and reservoir sample collection, water quality testing and reporting services. Sampling is conducted for compliance with the Federal Safe Drinking Water Act and Title 22 regulations. Twenty-nine agencies in Central Basin's service area participate in the monitoring program. Results are compiled in a published annual report.

In March 1999, Governor Gray Davis signed an executive order requiring the use of MTBE (methyl tertiary-butyl ether), a gasoline oxygenate, be phased out by January 1, 2003. This deadline was later postponed to January 1, 2004. Central Basin has been monitoring its groundwater wells since 1996 for MTBE; to date it has not been detected in any wells.

In another development, the California Department of Health Services (CDHS) recommended that drinking water wells be tested for the rocket fuel component perchlorate. Central Basin began monitoring for perchlorate voluntarily in 1997 as part of the Title 22 Monitoring program. CDHS required all water purveyors in the State to monitor for perchlorate under the 2001 Unregulated Contaminant



GAC vessels at Central Basin's Water Quality Protection Project.

Monitoring Rule. To date, perchlorate has been detected in nine separate wells. Furthermore, the presence of perchlorate in the San Gabriel Basin could impact water quality in Central Basin's service area. In response, the Central Basin Board of Directors has supported a plan to clean up the contaminated groundwater before it migrates into the Central Basin. The "San Gabriel Basin Restoration Fund" was created, and 11 firms agreed to pay \$200 million to construct treatment facilities throughout the San Gabriel Valley to remove contaminants and restore the groundwater basin.

5.2 QUALITY OF EXISTING WATER SUPPLIES

A number of issues are considered when evaluating alternative water supply options. Of primary consideration is a project's ability to provide a safe, reliable and cost-effective drinking water supply. Providing a safe drinking water supply to Central Basin's customers is a task of paramount importance. All prudent actions are taken to ensure that water delivered throughout the service area meets or exceeds drinking water standards set by the State's primary water quality regulatory agency, the CDHS. MWD is also proactive in its water quality

efforts, protecting its water quality interests in the State Water Project and Colorado River through active participation in processes that would provide for the highest water quality from both sources.

5.2.1 IMPORTED WATER

Central Basin's imported water comes from the State Water Project and Colorado River via MWD pipelines and aqueducts. MWD tests its water for microbial, organic, inorganic and radioactive contaminants as well as pesticides and herbicides. Protection of MWD's water system is a top priority. In coordination with its 26 member agencies, MWD added new security measures in 2001 and continues to upgrade and refine procedures. Changes have included an increase in the number of water quality tests conducted each year (more than 300,000) as well as contingency plans that coordinate with the Homeland Security Office's multicolored tiered risk alert system. MWD also has one of the most advanced laboratories in the country where water quality staff performs tests, collects data, reviews results, prepares reports and researches other treatment technologies. Although not required, MWD monitors and samples elements that are not regulated but have captured scientific and/or public interest.



MWD performs more than 300,000 water quality tests annually.

MWD has a strong record of identifying those water quality issues that are most concerning and have identified necessary water management strategies to minimize the impact on water supplies. Part of its strategy is to support and be involved in programs that address water quality concerns related to both the SWP and Colorado River supplies. Some of the programs and activities include:

- CALFED Program This program coordinates several SWP water feasibility studies and projects. These include:
 - **1.** A feasibility study on water quality improvement in the California Aqueduct.
 - 2. The conclusion of feasibility studies and demonstration projects under the Southern California-San Joaquin Regional Water Quality Exchange Project. This exchange project was discussed earlier as a means to convey higher quality water to MWD.
 - **3.** DWR's Municipal Water Quality Investigations Program and the Sacramento River Watershed Program. Both programs address water quality problems in the Bay-Delta and Sacramento River watershed.
- Delta Improvement Package MWD in conjunction with DWR and U.S. Geologic Survey have completed modeling efforts of the Delta to determine if levee modifications at Franks Tract would reduce ocean salinity concentrations in water exported from the Delta. Currently, tidal flows trap high saline water in the tract. By constructing levee breach openings and flow control structures, it is believed saline intrusion can be reduced. This would significantly reduce total dissolved solids and bromide concentrations in water from the Delta.
- Source Water Protection In 2001, MWD completed a Watershed Sanitary Survey as required by CDHS to examine possible sources of drinking water contamination and identify mitigation measures that can be taken to protect the water at the source. CDHS requires the survey to be completed every five years. MWD also completed a Source Water Assessment (December 2002) to evaluate the vulnerability of water sources to contamination. Water from the Colorado River is consid-

ered to be most vulnerable to contamination by recreation, urban/storm water runoff, increasing urbanization in the watershed, wastewater and past industrial practices. Water supplies from SWP are most vulnerable to urban/stormwater runoff, wildlife, agriculture, recreation and wastewater.

5.2.2 GROUNDWATER

Groundwater in the Central Basin is continually monitored for the quality of the water because of its susceptibility to seawater intrusion, potential contamination from adjacent basins and migration of shallow contamination into deeper aguifers. The Alamitos Barrier, located in the southwest portion of Central Basin's service area, provides a buffer between the groundwater basin and seawater intrusion. The available supply of replenishment water to physically recharge the Basin includes local and imported water. The local water that recharges the groundwater basin comes from storm flows from the San Gabriel Valley and flow obligations under the San Gabriel River Judgment with the Upper Area of the Central Basin. This water is defined as "Make-Up Water." Imported Water is purchased from MWD to be used for surface spreading at the Montebello Forebay and for seawater barrier injection at the Alamitos Barrier. Recycled water is purchased from the County Sanitation Districts of Los Angeles County for spreading and injection.

As a voluntary service to its purveyors, the District's Water Quality staff coordinates wellhead testing at approximately 150 groundwater wells within the service area to ensure high quality of local supply.



Dual Pump System. Courtesy of WRD.

By outsourcing laboratory services for complex analytical tests, Central Basin helps purveyors save time and money while providing a valuable service for public safety. Due to the mixture of imported and natural groundwater in the Central Basin, testing of the water ensures that the water is safe for drinking purposes.

Water Replenishment District Programs

As the regional groundwater management agency for the Central and West Coast Groundwater Basins, WRD has several active programs to monitor, evaluate and mitigate water quality issues.

Under its Groundwater Quality Program, WRD continually evaluates current and proposed water quality compliance in agency production wells, monitoring wells and recharge/injection waters of the groundwater basins. If non-compliance is identified, WRD staff develops a recommended course of action and associated cost estimates to address the problem and to achieve compliance. WRD also monitors and evaluates the impacts of pending drinking water regulations and proposed legislation.

WRD's Regional Groundwater Monitoring Program consists of a network of about 200 WRD and USGS-installed monitoring wells at 45 locations throughout the District. Monitoring well data is supplemented with information from production wells to capture the most accurate information available. WRD staff, comprised of certified hydrogeologists and registered engineers, provides the inhouse capability to collect, analyze and report groundwater data. This information is stored in the District's GIS and provides the basis to better understand the characteristics of the Central and West Coast Groundwater Basins.

WRD's Safe Drinking Water Program (SDWP) is intended to promote the cleanup of groundwater resources at specific well locations. Through the installation of wellhead treatment facilities at existing production wells, the District hopes to remove contaminants from the underground supply and deliver the extracted water for potable purposes. Projects implemented through the program are accomplished through direct input and coordination with well owners. The current program focus-

es on the removal of volatile organic compounds (VOCs) and offers financial assistance for the design and equipment of the selected treatment facility.

More information regarding these and other groundwater management programs can be found in the current WRD Engineering and Survey Report and Regional Groundwater Monitoring Report.

5.2.3 RECYCLED WATER

Tertiary recycled water meeting Title 22 standards can be used for a wide variety of industrial and irrigation purposes where high-quality, non-potable water is needed.

Central Basin relies on the County Sanitation Districts of Los Angeles County (CSDLAC) to meet all applicable State and Federal water quality regulations for recycled water it purchases and distributes through its two systems. Central Basin purchases recycled water from CSDLAC's San Jose Creek Water Reclamation Plant and Los Coyotes Water Recycling Plant (WRP). These two plants together produce approximately 120 MGD of tertiary-treated effluent. Recycled water from CSDLAC's reclamation plants not reused is discharged to the ocean directly and through major flood control channels.



Settling Basin at San Jose Creek Water Reclamation Plant.

5.3 EFFECTS ON WATER MANAGEMENT STRATEGIES

Poor water quality makes a water source unreliable, affects overall supply and increases the cost of serving water to the public. A water source that fails drinking water regulations must be taken out of service. The source can be restored through treatment or other management strategies.

Groundwater can become impaired through leaching of contaminants into an aquifer, or by excessive concentrations of naturally-occurring constituents that impact quality, such as arsenic. Surface water sources become contaminated from human activities in the watershed or deliberate contamination.

5.4 EFFECTS ON SUPPLY RELIABILITY

The District assists the purveyors in meeting new State and Federal drinking water standards and guidelines. The District also manages research and development projects to find effective solutions to improve water treatment for non-potable use.

As part of a voluntary service offered by the District, the staff coordinates regular wellhead testing through a contract laboratory at approximately 160 groundwater wells in Central Basin's service area. Analytical reports are sent to Central Basin's purveyors and the CDHS. This voluntary service saves purveyors time and money while ensuring high quality of local groundwater supply.

The quality of recycled water is regularly monitored for process control, regulatory compliance and customer development. Through special sampling and testing, customers can have the confidence of knowing that they are receiving the quality of recycled water needed for their use.

5.5 WATER QUALITY PROTECTION PROJECT

In the early 1980s, the San Gabriel Valley aquifer was discovered to have contaminants including trichloroethylene (TCE) and perchloroethylene (PCE) in the water supply. Based on the contamination level, the Environmental Protection Agency (EPA) declared the area as a superfund site. As the contamination plume moved south toward the Central Groundwater Basin during the next 20 years and threatened the local groundwater supplies, Central Basin developed a containment plan known as the Water Quality Protection Project (WQPP).

By taking necessary steps to ensure removal of the contaminants, it prevented any further migration of contamination from the San Gabriel Valley into the Central Groundwater Basin, preventing the contamination from reaching the spreading grounds. The cleanup of the aquifer at no cost to Central Basin produces a safe and reliable supply of potable water to participating producers without affecting water rates and minimizes the impact of rising energy costs to participating producers. Central Basin obtained necessary Federal funds for the implementation of the WQPP with the objective of preventing the further migration of contaminants into the Central Groundwater Basin. Funding legislation was enacted in December 2000 with congressional support.

The \$10 million project consists of the construction of two extraction wells with a collector pipeline and treatment facility. The extraction wells will pump out the contaminated groundwater with a combined rate of approximately 3,600 gallons per minute and convey it via the collector pipeline to the central treatment facility for purification. To ensure service while saving costs, Central Basin entered into an agreement with the City of Whittier to co-locate components of the WQPP with Whittier's existing water facilities. Whittier's facilities are utilized to distribute the treated groundwater to purveyors.



Central Basin's Water Quality Protection Project.



Section 6

Water Conservation



6Water Conservation

This section discusses the Water Conservation efforts within Central Basin's service area

6.1 OVERVIEW

Since the drought of the 1990s, Central Basin has been a leader implementing aggressive water conservation programs to help limit water demand in its service area. District programs have included a strong emphasis on education and the distribution of rebate incentives and plumbing retrofit hardware. The results of these programs, in conjunction with passive conservation measures such as modifications to the plumbing and building codes, have resulted in significant reductions in retail water use within Central Basin's service area. By current estimates, demand management conservation saves more than 4.5 billion gallons of imported water every year. This represents the average water use of almost 30,000 families in Southern California.

Central Basin's conservation programs are made up of a wide array of cost-effective programs that contribute to conserving water, improving water quality, reducing imported water needs and increasing the region's water supply reliability.

Central Basin prides itself in the partnerships it has created with Federal, State and local entities to offer these programs. By developing integrated programs with its partners, Central Basin has been able to leverage funding and resources to provide effective programs throughout its region.

This section will present the past and current water conservation efforts Central Basin has undertaken for the past 15 years, provide a detailed analysis of Central Basin's water conservation programs, according to the California Urban Water Conservation Council's (CUWCC) recommended Best Management

Water Conservation is made of two main elements: Active and Passive. Below is a brief description of these two.

Active Conservation:

Water savings produced from incentive based programs: Rebates, Free Devices, Retrofits, etc.

Passive Conservation:

Water savings produced from building and plumbing codes, consumer behavioral changes and price responses.

Practices (BMPs), and give a brief description of Central Basin's upcoming conservation efforts and its Conservation Master Plan to promote additional water savings for the service area by the year 2030.

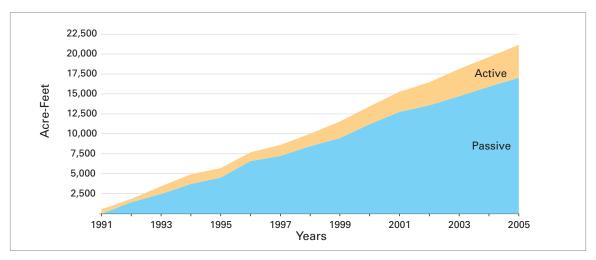
6.2 CENTRAL BASIN'S PAST AND CURRENT WATER CONSERVATION EFFORTS

Today, Central Basin's conservation programs are made up of a wide array of cost-effective programs as shown below.

- Zero Water Consumption Urinal Program
- · Ultra-Low-Flush Toilets
- High Efficiency Clothes Washer Rebate Program
- Commercial, Industrial and Institutional Rebates
- · Commercial Clothes Washers
- Water Brooms

- Cooling Towers Conductivity Controllers
- Pre-Rinse Spray Nozzles
- X-Ray Machine Recirculating Devices
- Landscape Conservation Programs
- Weather-Based Irrigation Controller
- Landscape Classes
- School Education Programs
- Public Outreach

Figure 6-1
Central Basin Conservation Water Savings
From 1990 to 2005

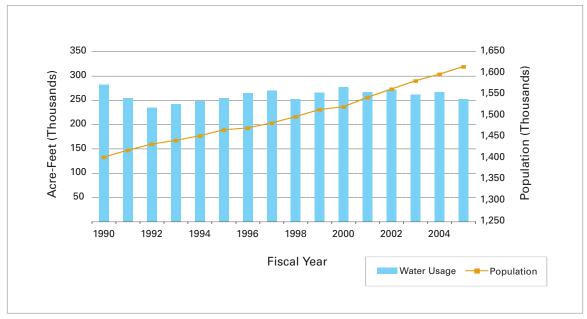


Source: Estimated total water savings from conservation from MWD-MAIN Model 2004.

It is estimated that Central Basin has distributed and installed more than 327,100 devices from 1990 to 2003. As a result, it is estimated that Central Basin currently saves, from active and passive conservation combined, more than 21,100 AF (6.8 billion gallons), or 8% percent annually, of Central Basin's total water demand. The total cumulative savings to date since 1990 is more than 158,900 AF.

Conservation savings can further be verified by comparing Central Basin's water usage versus population. As shown in Figure 6-2, water usage has remained relatively consistent while population has escalated an average of 1% annually.

Figure 6-2
Central Basin Service Area
Total Water Demand vs. Population Growth
From 1990 to 2005



Source: Central Basin's water use database and MWD Demographic Data, 2005.

6.2.1 METROPOLITAN WATER DISTRICT'S CONSERVATION GOAL

MWD, in adopting its 2004 IRP Update, is committed to an aggressive conservation goal. MWD's IRP Update set water supply targets for Southern California through 2025, which includes a conservation target of 1.1 MAF during the next 20 years. MWD's strategy and approach for meeting the conservation targets is outlined in a "Conservation Strategy Plan." The Strategy Plan emphasizes three main areas of incentive based conservation: Residential, Landscape and Commercial, Industrial and Institutional (CII), and provides Board policy guidelines and action plans for the implementation of conservation under MWD's Conservation Credit Program.

6.3 CALIFORNIA URBAN WATER CONSERVATION COUNCIL

In 1991, the CUWCC was created to increase water use efficiency by integrating urban water conservation BMPs into the planning and management of California water agencies. It is a partnership of agencies and organizations concerned with water supply and conservation of natural resources in California.

To encourage water use efficiency, the CUWCC asked water agencies and organizations to sign a Memorandum of Understanding (MOU) regarding urban water conservation in California, which committed participating urban water suppliers to use their "good faith efforts" to implement the CUWCC's 14 BMPs.

Central Basin was one of the first urban water suppliers to become signatory to the CUWCC's MOU. In addition, Central Basin has submitted a Best Management Practices Wholesaler Water Agency Report to the CUWCC every other year that details Central Basin's progress in implementing the 14 BMPs as currently specified in the MOU. In Appendix F, the District has attached its 2003-04 Agency Report.

The BMPs are becoming increasingly important as benchmarks of agency conservation efforts throughout the State. This UWMP, for example, requires agencies that are not members of the CUWCC to describe current and future implementation efforts for all 14 BMPs (referred to as Demand Management Measures, or DMMs).

Eligibility for grant funding from State agencies, such as DWR, is now contingent upon satisfactory completion of the UWMPs and the conservation reporting within them.

6.3.1 BEST MANAGEMENT PRACTICES (BMPS)

The BMPs are a list of recommended conservation measures that have been proven to provide reliable savings to a given urban area. There are currently 14 BMPs that a signatory member is committed to implement. Table 6-1 below, lists the 14 existing BMPs.

Table 6-1 List of Best Management Practices for California Urban Water Conservation Council

1. Residential Water Surveys

Indoor and outdoor audits of residential water use and distribution of water-saving devices

2. Residential Plumbing Retrofits

Distribution or installation of water-saving devices in pre-1992 residences

3. System Water Audits

Unaccounted for water calculated annually and distribution system audits as required

4. Metering with Commodity Rates

Metering of consumption and billing by volume

5. Large-Landscape Conservation

ET-based water budget for large landscape irrigators

6. High Efficiency Clothes Washers

Rebates for efficient washing machines

7. Public Information

Public information to promote water conservation

(Table continues on next page.)

(Table 6-1 continued from previous page.)

8. School Education

Provision of education materials and services to schools

9. Commercial, Industrial and Institutional Conservation (CII)

Programs to increase water use efficiency in CII sectors

10. Wholesale Agency Assistance

Support by wholesalers for conservation programs of retail water suppliers

11. Conservation Pricing

Uniform or increasing block rate structure, volume related water charges and service cost recovery

12. Conservation Coordinator

Designation of staff coordination of agency conservation programs

13. Water Waste Prohibition

Enforced prohibition of wasteful use of water

14. Residential Ultra-Low-Flush Toilet Replacement

Programs promoting replacement of high-water-using toilets with Ultra-Low-Flush Toilets

As a signatory to the MOU, Central Basin currently implements the wholesaler BMPs, which are BMPs #3, 7, 8, 10, 11 and 12. Although only certain BMPs apply to a wholesaler, Central Basin also provides additional support to its cities and water retailers (customers) through BMP #10. As a water wholesaler representing 24 cities throughout southeast Los Angeles County, Central Basin also supports its customers with BMPs #5, 6, 9 and 14. In order to enhance the programs, Central Basin offers partnership opportunities to its customers who can add additional funding and resources in order to increase the size of the programs or rebates, which increases participation and water savings.

6.4 CENTRAL BASIN'S CONSERVATION PROGRAMS

Central Basin's mission is to ensure a safe and reliable supply of water to its service area. Since the drought of the 1990s, Central Basin has strived to expand its role in water use efficiency. Not only is water conservation and education a method for public outreach but it's an essential part of Central Basin's water resources portfolio to drought-proof the region.

Although Central Basin is required to meet only the wholesaler BMPs, Central Basin is committed to assisting its customer agencies with their conservation efforts. Described below are Central Basin's efforts in each of the 14 BMPs.

6.4.1 BMP #1 - WATER SURVEY PROGRAMS FOR SINGLE-FAMILY RESIDENTIAL AND MULTI-FAMILY CUSTOMERS

Residential surveys look to all the water using devices inside the home such as toilets, faucets, showerheads, etc. A trained surveyor checks for leaks and tests the flow indoors and outdoors. Once the survey is completed, recommendations are provided for retrofitting certain water use devices, and educational materials are also supplied to the resident.

Because Central Basin is a water wholesaler and does not have direct access to single- or multifamily customer account data, Central Basin can only provide support to the water retailers. MWD currently provides funding for residential survey devices, and if requested, Central Basin will act as the liaison to MWD and provide retailers with funding available through MWD. It is anticipated that Central Basin will review the market strategy for promoting residential water use surveys within the Conservation Master Plan.

Residential surveys provide cities and water retailers with a great opportunity to provide their customers with a program that offers customer outreach opportunities.

Table 6-2
Residential Plumbing Retrofit Devices

	1990-	1990-2000		2000-2005		Total	
Devices	# units	AF	# units	AF	# units	AF	
Faucet Aerators	1,154	3.6	0	0	1,154	3.6	
Low-Flow Showerheads	237,049	1,115	7,500	35	244,549	1,150	

6.4.2 BMP #2 - RESIDENTIAL PLUMBING RETROFIT

This BMP recommends the distribution and retrofit of low-flow showerheads, Ultra-Low-Flush Toilets and faucet aerators as well as the adoption of enforceable ordinances.

Since 1990, it is estimated that Central Basin has distributed the following number of faucet aerators and low-flow showerheads, shown in Table 6-2.

6.4.3 BMP #3 - SYSTEM WATER AUDITS, LEAK DETECTION, AND REPAIR

In 1996, Central Basin and its sister agency, West Basin Municipal Water District, partnered with the United States Bureau of Reclamation (USBR) and hired a consultant to develop and provide a Water Audit and Leak Detection Program (Program). The Program was offered to 40 water purveyors. Of the 40, only 10 participated in the audit, and of the 10, only three agencies found their unaccounted for water to be above 10%.

According to BMP #3, water retailers shall complete an annual pre-screening system audit of its potable water system to determine the need for a full-scale system audit.

This BMP is geared more toward a water retailer, but Central Basin has provided support in the past. As part of its Conservation Master Plan, Central Basin will seek input from its water retailers regarding support for this program.

6.4.4 BMP #4 - METERING WITH COMMODITY RATES FOR ALL NEW CONNECTIONS AND RETROFIT OF EXISTING CONNECTIONS

Since Central Basin is a water wholesaler, this BMP does not directly apply. However, every water

agency within Central Basin's service area bills their retail customers according to meter consumption. This BMP requires that agencies identify intra- and inter-agency disincentives and barriers to retrofitting mixed use commercial accounts with dedicated landscape meters and conduct a feasibility study to assess the merits of a program that provides incentives to switch mixed use accounts to dedicated landscape meters.

By encouraging the installation of dedicated landscape meters, agencies will be able to recommend the appropriate irrigation schedules through future landscape programs.

6.4.5 BMP #5 - LARGE LANDSCAPE CONSERVATION PROGRAMS AND INCENTIVES

Despite the urbanization of Southern California, the region is dotted with large turf areas that require year-round irrigation to keep them green. Large turf areas include city and county parks, golf courses, schools, cemeteries and street medians.



Central Basin is reducing demand for imported water for irrigation purposes by providing recycled water in its service area. Virtually anywhere potable water is used to irrigate, recycled water can, and should, replace it. However, in areas where recycled water cannot reach or be applied to large landscape areas, Central Basin provides other programs to conserve water. Below is a list of the programs Central Basin is currently implementing.

Irrigation Controller Programs

In 2004, MWD was awarded a Proposition 13 grant for a new Weather-Based Irrigation Controller (CBIC) Program. MWD and its mem-



ber agencies developed a Project Advisory Committee (PAC) to work on developing the program, which includes marketing, reporting, databasing and implementing. MWD allocated a limited amount of funding to each member agency for this program. Central Basin has been working with the PAC to develop the program. Central Basin recognizes the water savings potential and is beginning to test weatherbased irrigation controllers in sites that use potable imported water. The plan is to use the new controllers in areas where recycled water cannot reach. The funding incentives provided vary on the number of stations and acreage at each site. The funding is used to help pay for the hardware and to help motivate cities, parks and schools to participate in the program.

Protector Del Agua Irrigation Program

Central Basin also partners with MWD on the "Protector Del Agua" or "Protector of Water" landscape classes. In partnership with cities, classes are offered to residents as a way to teach them about various topics that help conserve water and reduce urban runoff. Residents learn about gardening with native plants and using weather-based irrigation controllers to conserve water and reduce runoff.

More than 50% of the potable water used in Southern California goes to maintain land-scaping; therefore, offering these classes is an ideal way to reduce outdoor water waste. By educating the public on properly maintaining the irrigation system and trouble-shooting problems, such as over-watering, that are simple yet difficult to address, can be solved without spending additional funding.

Wireless Irrigation Controllers

Central Basin, along with its partners, submitted and received Proposition 50 funding for a research project to test how wireless irrigation controllers can be used to conserve water in outdoor landscaping. Central Basin will partner with cities and water retailers to offer wireless irrigation controllers to schools, parks, businesses and other large landscape areas that are currently using older hydraulic-type irrigation systems. By providing wireless irrigation controllers, sites will have the ability to inexpensively retrofit their current irrigation systems. Wireless irrigation controllers use weather data to irrigate and can save between 20-50% of outdoor water use and also reduce urban runoff by up to 70%. This research program will be implemented in 2006.

6.4.6 BMP #6 - HIGH-EFFICIENCY WASHING MACHINE REBATE PROGRAMS

Beginning in 1999, Central Basin participated with MWD in a pilot program with Southern California Edison (Edison) to offer rebates to residents who replaced their existing clothes washer with a high efficiency model. The rebate from Edison varied according to the model purchased (which was tied into the total energy savings), but the amount

offered by Central Basin and MWD at the time was capped at \$35 per washer. That pilot program ended in September 1999.

In 2003, Central Basin again partnered with MWD on a new program. MWD received funding from CALFED and provided a higher rebate incentive. Central Basin developed the program and offered residents a \$100 rebate.

The CALFED portion of the funding expired, but the program was so successful that, at the request of the MWD member agencies, MWD continued to provide funding at the current level. The High-Efficiency Clothes Washer (HECW) Program has exceeded all expectations and continues to be one of Central Basin's more successful programs. When the HECWs first hit the market, they were quite expensive. But market demand has helped to drive the price down. The new HECWs cost twice as much as regular inefficient models, but by providing a \$100 rebate (along with other utility/store incentives), consumers are purchasing the new HECWs. In addition to saving 50% water, the HECWs also have other benefits: they save 60% electricity and use less detergent. Consumer acceptance has been very positive.

In 2004, the MWD Board of Directors, along with the support of Central Basin, approved additional funding to continue the program through 2005. At the same time, MWD applied for Proposition 50 funding in an effort to maintain the program at the higher incentive level through 2006. MWD was successful in its Prop. 50 application and was awarded roughly \$1.6 million from the California Department of Water Resources for the High-Efficiency Clothes Washer Rebate Program. This funding will allow MWD and Central Basin to continue offering its \$100 rebate to residents in an effort to encourage the purchase of high-efficient clothes washers with a Water Factor (WF) of 6.0 or less.

Table 6-3
High-Efficiency Washing Machine

	2003	2004	Total
\$ per Rebate	\$100	\$100	n/a
# of Rebates	541	758	1,299
Water Savings (AF)	8	11	19

The Water Factor of a clothes washer can range from 13.5 to 3.6, with the lower number being more efficient. A complete list of qualifying washers can be obtained at MWD's web site, www.bewaterwise.com, or by calling the District's program vendor at 1-877-732-2830.

In 2003, the Governor of California signed Assembly Bill 1561 that would require clothes washer manufacturers to only manufacture and provide residential washers with a WF of 8.5 in 2007 and 6.0 by 2010. The legislation was adopted by the California Eneray Commission and was submitted to the Federal Government

CENTRAL BASIN MUNICIPAL
WATER DISTRICT
will give you a

S100
Rebate

When you purchase a

High Efficiency
Clothes Washer!

It's Easy to Participate...

Purchase and install an
approved High Efficiency Wusher
and original sales receipt

for approval. The Federal Government must approve this legislation before the new standards can be applied. This process is anticipated to take 1–2 years.

As long as funding is available, MWD and Central Basin will continue offering its \$100 rebate to residential customers for clothes washers with a WF of 6.0 or less. Table 6-3 illustrates the number of rebates Central Basin has distributed during the past two years.

In an effort to continue the successful washer rebate program, MWD along with its member agencies, applied for and received Proposition 50 funding from DWR in the amount of \$1,660,000. This funding will allow Central Basin to continue its rebate program through 2006.

6.4.7 BMP #7 - PUBLIC INFORMATION PROGRAMS

Public information is a very broad term with various meanings. Since Central Basin operates a strong outreach program, public information about Central Basin and its mission, programs and events are constantly disseminated to many interested parties. The method by which the public receives this information is important.

- The first significant method is the Public Information Committee (PIC), formed several years ago. The Committee is made up of Public Information and Public Affairs Officers from cities and water agencies within Central Basin's service area. The purpose is to share information on a variety of topics that would be of interest to customers.
- Central Basin, in cooperation with MWD, also provides inspection tours of the Colorado River Aqueduct and the State Water Project to legislators, local elected officials, retail agency staff and the general public on various dates throughout the year. The purpose of the threeday trips is to give local decision-makers a better understanding and appreciation of the water supply throughout the State.
- Central Basin, through its Speaker's Bureau, provides speakers to local community groups, service clubs and schools when requested. In addition, Central Basin operates a very successful and aggressive school education program that promotes the importance of conservation and recycled water.
- Central Basin is also active in the California Water Awareness Campaign (CWAC), which is an association formed several years ago to coordinate efforts throughout the state during "May is Water Awareness Month." With this effort, water agencies throughout the State, large and small, can tap into a large pool of knowledge and materials to promote a water awareness message not only in May but throughout the year.
- Central Basin maintains a strong link with the local news media through press releases on important subjects and periodic meetings with newspaper editorial boards.



Children are encouraged to participate in the education programs that Central Basin offers.

6.4.8 BMP #8 - SCHOOL EDUCATION PROGRAMS

Water and environmental education continue to be critical components of Central Basin's outreach strategy. Therefore, Central Basin offers a variety of elementary through high school programs free of charge to all schools within its service area. The following is a list of Central Basin's current and future education programs. Descriptions of every program can be found in Section 6.5.

- Planet Protector Water Explorations
- Think Earth It's Magic
- Conservation Connection
- Think Earth Curriculum Kits
- Water Is Life Poster Contest
- Water Wanderings: A Journey Through Water
- SEWER SCIENCE

6.4.9 BMP #9 - CONSERVATION PROGRAMS FOR COMMERCIAL, INDUSTRIAL AND INSTITUTIONAL (CII) ACCOUNTS

Central Basin, in partnership with MWD, participates in MWD's region-wide CII rebate program. Central Basin helps promote these rebates to the businesses, schools and facilities throughout its service area. Rebates are offered for commercial clothes washers, waterbrooms, cooling tower conductivity controllers, pre-rinse spray nozzles, x-ray machine recirculating devices and commercial toilets and urinals.

In 2002, the CUWCC pursued and received a \$2.3 million grant from the California Public Utilities Commission (CPUC) to purchase and install

restaurant pre-rinse spray nozzle valves. The new nozzles use 1.6 gpm compared to 2-6 gpm valves. These valves conserve water and heating costs and reduce wastewater discharge. Central Basin supported CUWCC's efforts in marketing the program. The nozzles and installations were provided free of charge to the food services sector.

In 2003, Central Basin applied for and received a \$780,000 Proposition 13 grant for the purchase and installation of 2,600 Waterfree Urinals. Waterfree urinals can save an average of 40,000 gallons of water per year. Central Basin is currently working with cities, water purveyors, schools, businesses and other facilities to install the devices.

In 2005, Central Basin entered into a 10-year agreement with MWD to help support the on-going regional marketing efforts of the CII rebate program. As a way to increase the success of this program, Central Basin offers the cities and water purveyors partnering opportunities to increase the rebate amounts. Through the years, agencies have partnered to provide higher rebate incentives in an effort to increase program participation of their customers.

6.4.10 BMP #10 - WHOLESALE AGENCY PROGRAMS

The programs provided by Central Basin are done in partnership with and benefit the retail water agencies that are located within the 24 cities serviced by Central Basin.

Among the 14 BMPs Central Basin provides assistance for are:

- BMP #3 System Audits
- BMP #5 Landscape Programs
- BMP #6 Washing Machines
- BMP #7 Public Information
- BMP #8 School Education
- BMP #9 CII Rebates
- BMP #10 Wholesaler Incentives
- BMP #12 Water Conservation Coordinator
- BMP #14 ULFT Replacement

Since 2000, Central Basin has acquired more than \$1 million from State and local grant funding sources for program development and implemen-



tation. Furthermore, Central Basin markets, designs and implements a majority of the BMPs within its service area. Central Basin has also invested more than \$1 million to provide conservation programs that help increase water supply reliability for the region.

Central Basin plans on expanding its conservation programs and the support it provides to cities and water retailers in their conservation program efforts.

6.4.11 BMP #11 - CONSERVATION PRICING

In 2003, Central Basin passed through MWD's twotiered rate structure to its customer agencies to promote water conservation and regional water supply reliability. This rate structure called for customer agencies, in coordination with Central Basin, to develop a reasonable budget for their Tier 1 annual maximum limit for imported water. Through voluntary purchase agreements, these customers will pay a higher price (Tier 2) for purchases that exceed their Tier 1 allotment.

To help assist agencies from exceeding their Tier 1 allocation limits, Central Basin works with agencies to enhance conservation, education and expand recycled water use.

6.4.12 BMP #12 - WATER CONSERVATION COORDINATOR

As the regional wholesaler, Central Basin has a water conservation coordinator that not only promotes Central Basin's conservation programs and devices but also works with cities and water agencies to enhance their conservation efforts. This close collaboration between Central Basin's con-

servation coordinator and the customer agencies' staff provides for a successful execution of the BMPs. In addition, Central Basin's conservation coordinator represents the service area at regional and statewide workshops and organizations.

Central Basin's conservation coordinator also seeks Federal, State and local funding to develop new programs that cities and water purveyors can partner on and provide additional benefits to the end-users.

6.4.13 BMP #13 - WATER WASTE PROHIBITION

Central Basin encourages its customer agencies to adopt water waste prohibition ordinances. Central Basin can also assist local cities and agencies to develop ordinances that will reduce water wasting in the area.

6.4.14 BMP #14 - RESIDENTIAL ULTRA-LOW-FLUSH TOILET (ULFT) REPLACEMENT PROGRAMS

One of Central Basin's more successful programs has been its free ULFT distribution program. Since 1991, Central Basin has provided more than 80,000 ULFTs to the public "free of charge" in an effort to conserve water. These devices have proven water savings and have contributed to the overall water reduction through the years.

In 2004, Central Basin partnered with MWD on a joint project to identify the existing opportunity

within Central Basin's service area for this device. Data shows that there are still many inefficient toilets that need to be replaced. Within Central Basin, there is a 30-40% saturation level in many of its cities. The saturation levels and program performance will continue to be evaluated. For the time being, Central Basin plans on continuing to provide ULFTs and rebates as long as funding is available, programs continue to be cost-effective and a significant saturation level has not been met.

Due to the large areas of high density and numerous multi-family facilities, there are still many older toilets that need replacing. Central Basin will continue to partner with cities and water purveyors in order to implement these programs. In addition, Central Basin will continue to offer its \$50 rebate for the purchase and installation of ULFTs.



ULFT giveaway event in La Mirada.

Table 6-4
ULFT Rebate Program

	2000	2001	2002	2003	2004	Total
\$ per Rebate	\$50	\$50	\$50	\$50	\$50	n/a
# of Rebates	662	895	619	493	649	3,318
Water Savings (AF)	19	26	18	14	18	95

Table 6-5
ULFT Replacement Program (Free ULFT Distributions to the Public)

	2000	2001	2002	2003	2004	Total
# of Devices	7,250	5,975	3,650	2,574	2,608	22,057
Water Savings (AF)	211	174	106	74	75	640

Central Basin also provides a \$70 rebate for the purchase and installation of dual-flush toilets. These new toilets have the capability of flushing at either 0.8 gallons for liquids and 1.6 gallons for solids; they average 1 gallon per flush. Also, new 1 gallon per flush High-Efficiency Toilets (HET) are beginning to enter the market place. Advances in technology continue to create new conservation devices that are more water efficient than today's products.

Tables 6-4 and 6-5 illustrate the ULFT Rebate Program and the ULFT Replacement Program for the last five years.

6.4.15 ADDITIONAL CONSERVATION PROGRAMS

Central Basin is very active in working with MWD to develop new conservation programs that are included in the CUWCC BMPs. In 2005, MWD implemented several new programs that Central Basin supports, including:

Synthetic Turf Program

MWD, in partnership with the USBR, developed and provided funding to test the effectiveness of using synthetic turf. Central Basin helped promote the program by issuing press releases and forwarding information to cities, water purveyors, non-profit organizations and others.

City Makeover Program

Central Basin continues to support MWD's City Makeover Program. Through a competitive application process, MWD provides funding for development of new water efficient landscapes that promote California native plants and water efficient techniques. More information about this program can be found on MWD's web www.mwdh2o.com.

Community Partnering Program

MWD, in cooperation with the Member Agencies, accepts applications from nonprofit organizations and public agencies that promote discussions and educational activities for regional water quality, conservation and reliability issues. This program provides support for the following types of programs:

- after-school water education
- community water festivals
- watershed education outreach
- environmental museum exhibits
- library water resources education book drives



Local residents inspect high efficiency toilet.

- public policy water conferences
- · other projects that directly support water conservation or water quality education

6.5 CURRENT AND FUTURE **EDUCATION PROGRAMS**

6.5.1 CURRENT PROGRAMS

Planet Protector Water Explorations

Now in its 10th year of operation, Planet Protector Water Explorations is a collaborative water education field trip program between Central Basin and the Roundhouse Marine Lab and Aquarium in Manhattan Beach. The Roundhouse is operated by Oceanographic Teaching Stations, a non-profit organization, and is affiliated with the Los Angeles County Office of Education.



The objectives of Planet Protector Water Explorations are:

- 1. To increase the awareness of water as a valuable and limited resource.
- 2. To encourage water conservation efforts.
- 3. To introduce the concept of water recycling.
- 4. To introduce the concept of ocean water desalination.



- 5. To increase the awareness of urban runoff pollution.
- 6. To teach about local marine life.
- 7. To promote the concept of stewardship of the environment and its resources.

By the end of the 2004-2005 school year, more than 25,000 students will have experienced Planet Protector Water Explorations since the program began in September 1995. Table 6-6 displays the number of students that have been educated through the Plant Protector Water Exploration program from fiscal year 2000-01 to fiscal year 2004-05. Beginning in fiscal year 2004-05, additional programs have become available to students, therefore increasing the number of students that are educated through the various programs.

Think Earth It's Magic

Through Central Basin's membership as part of the Think Earth Environmental Education Foundation, Think Earth It's Magic is a collaborative program between Central Basin, the CSDLAC and MWD. Think Earth It's Magic combines Think Earth's award-winning environmental education curriculum, which is designed to promote conservation behaviors and stewardship of the environment, with an environmental magic show that cleverly ties together what students learn in the classroom. By the end of the 2004-2005 school year, more than 500 elementary school students will have participated in Think Earth It's Magic.

Conservation Connection

We turn on the tap and water flows out. We turn on a lamp and light fills the room. We depend on water and energy. We need water and energy to live in this world. But where do we get the water and energy that we use? And will we always have enough to meet our needs?

Conservation Connection answers those questions, showing the connections between California, our water and energy supply, and us. But providing information is only part of Conservation Connection. The goal of the curriculum is to get students actively involved – in their homes and at school – in conserving water and energy. Within the program, students have the opportunity to sur-

Table 6-6 School Education Program (Number of Students)

Grade Level		FY 2000-01	FY 2001-02	FY 2002-03	FY 2003-04	FY 2004-05 ¹	Total
Grades K-3rd		250	110	190	330	1,014²	1,894
Grades 4th-6th		1,121	872	830	1,190	1,632	5,645
Grades 7th-8th		140	95	105	60	876	1,276
High School		0	0	0	0	174	174
	Total	1,511	1,077	1,125	1,580	3,696	8,989

^[1] Program includes Planet Protector Water Exploration in addition to Think Earth It's Magic, Conservation Connection and Think Earth curriculum kits for Fiscal Year 2004-05 only.

^[2] Only third graders participate in this program.

vey their family's water and energy use and survey water and energy use at their school.

After gathering data, analyzing their findings and reviewing recommendations, students make, implement and monitor plans to decrease water and energy use. By participating in this action-based curriculum, students will learn to look critically at important environmental issues and take responsibility for finding solutions. By the end of the 2004-2005 school year, more than 500 middle school students will have participated in Conservation Connection.

Think Earth Curriculum Kits

Through Central Basin's membership as part of the Think Earth Environmental Education Foundation, all teachers that participate in Planet Protector Water Explorations receive a grade appropriate Think Earth curriculum unit. Think Earth units are usually distributed each March so that teachers have them prior to Earth Day in April. Each Think Earth unit contains a video, two color posters, a teacher's guide and student booklets. The entire Think Earth curriculum is correlated to the California State Content Standards for the following content areas: language arts, science, social science and mathematics. During the past 10 years more than 25,000 students within Central Basin's service area have participated in Think Earth.

"Water Is Life" Poster Contest

All teachers who have or will participate in Planet Protector Water Explorations during the 2004-2005 school year will be notified in February that their students can participate in the 2005 "Water Is Life"



Winner of the 2005 "Water Is Life" Poster Contest. Fifth-grade student Kimberly Cuchilla from Abraham Lincoln Elementary School in the City of Whittier.

Poster Contest, which is sponsored by Central Basin and MWD. In addition, teachers at each of Central Basin's primary through secondary schools will be notified in February. As in previous years, one grand-prize winner is selected from each District and receives a fully-loaded laptop computer during an award ceremony in June 2005. Each grand-prize winner will also have his or her artwork featured in MWD's "Water Is Life" 2006 Calendar. During the past 10 years more than 25,000 students within Central Basin's service area have had an opportunity to participate in this program.

6.5.2 FUTURE PROGRAMS

Water Wanderings: A Journey Through Water

Water Wonderings is a collaborative classroom visitation program between Central Basin and the S.E.A. Lab in Redondo Beach. This collaborative hands-on classroom program will take fourth graders on a 2 1/2 hour journey through California's water. The program will be correlated to many of the fourth grade State standards for social science and science. Included in the program will also be a "touring tide pool," a van outfitted with touch tanks that will enable students to touch live marine creatures and plants. The program schedule calls for classes to begin October 2005 and last through June 2006 for the 2005-06 fiscal year.

SEWER SCIENCE

Staff is currently partnering with the CSDLAC on this exciting high school science program. SEWER SCIENCE is a hands-on laboratory program that teaches students about wastewater treatment. During a week-long lab, students create wastewater, treat it through the use of tanks employing physical, biological and chemical methods, and apply analytical procedures to test its quality. SEWER SCIENCE is correlated to the California State Content Standards for the following high school sciences: chemistry, physics and microbiology. It is staff's intention to have the program developed by the end of Summer 2005 and then to begin marketing efforts to schedule program dates from September 2005 through June 2006.

6.6 FUNDING PARTNERSHIPS

In addition to partnering with MWD on programs, Central Basin also seeks State funding. In 2004 and 2005, the Department of Water Resources and the State Water Resources Control Board provided funding for programs through various chapters of Proposition 50. As a leader in water conservation, Central Basin, in partnership with its cities and water retailers, developed several conservation programs and applied to the State's grant funding competitive process. If funding is awarded, Central Basin will work with its cities and water purveyors to provide programs to the local communities.

In 2005, the City of South Gate in conjunction with Central Basin received a grant through MWD's City Makeover Program for \$6,000 for a demonstration garden at Hollydale Elementary Garden.

6.6.1 PROPOSITION 50 PROGRAMS

In 2005, Central Basin, with support from cities, water retailers and environmental groups, applied for and received Proposition 50 - Chapter 7 - Water Use Efficiency Research Grant in the amount of \$164,052. This grant funding from the Department of Water Resources will allow the District to work with its partners to purchase and test wireless irrigation controllers. These controllers will be used to retrofit older hydraulic systems and make them more water efficient. Wireless technology has been proven as an effective way for various devices to communicate and Central Basin, along with its partners, will be using the technology to conserve water in large outdoor landscapes. This program will be implemented in 2006.

Central Basin also applied for the Proposition 50 - Chapter 8 - Integrated Regional Water Management Grant Program. Central Basin partnered with various cities, water purveyors and stakeholders to develop an integrated approach at developing regional programs. Funding is being sought for the purchase and installation of Weather-Based Irrigation Controllers and for the development of landscape workshops and demonstration gardens. If successful, Central Basin will provide education and devices that will conserve water, reduce urban runoff, reduce imported water and increase local water supply reliability.

6.7 CENTRAL BASIN'S CONSERVATION MASTER PLAN

Water Conservation, along with water recycling, will be used to meet a substantial portion of Central Basin's water demands that are gradually increasing. The goal is to minimize Central Basin's need for new imported water sources and enhance this drought-proof resource that has no environmental impacts and is not subject to weather conditions. Measures such as tiered water pricing, financial incentives for the installation of Ultra-Low-Flush Toilets and water efficient washing machines and large landscape irrigation efficiency programs are just some of the ways Central Basin provides leadership and results in the conservation arena. Conservation is a key component of Central Basin's water resource planning activities and will be implemented to the fullest extent practicable through the long-term.

6.7.1 WATER CONSERVATION MASTER PLAN

Central Basin is in the process of developing its own specific Conservation Master Plan (Plan) to meet and exceed the goals of the BMPs and MWD's Conservation Strategy Plan. The goal of the Plan is to assess the conservation potential within Central Basin's service area and incorporate local stakeholder input into a group of actions and strategies for achieving long-term targets for conservation. The Plan will be launched and completed within the 2005-06 fiscal year.



Section 7
Water Rates & Charges



Water Rates & Charges

This section discusses Central Basin's Water Rates & Charges

7.1 OVERVIEW

The residential water bill in Southern California is most likely the least expensive of a typical household's major utility bills. In fact, tap water can be purchased for much less than a penny per gallon-remarkable considering investments by water utilities into regulatory compliance, water use efficiency, infrastructure and other reliability programs. This paradox applies to Central Basin's service area as well, although residential water bills vary from retail water agency to retail water agency depending primarily on the mix of source water purchased and/or produced.

Retail agencies that serve exclusively groundwater, for example, tend to have water rates that are lower than those that serve all imported water or a mix of groundwater and imported water. Imported water purchased from Central Basin and provided by MWD carries not only the cost of acquiring importing, purifying (treating) and distributing the commodity throughout the region but also a long-term action plan for ensuring adequate supplies to meet growing demands through conservation, education and new locally produced supplies.

7.2 MWD RATE STRUCTURE

In 2002, the MWD Board adopted a new rate structure to support its strategic planning vision as a regional provider of services, encourage the development of local supplies such as recycled water and conservation, and ensure a reliable supply of imported water. To achieve these objectives, MWD

called for voluntary purchase orders from its member agencies, unbundled its water rates, established a tiered supply rate system and added a capacity charge. In all, these new rate structure components provide a better opportunity for MWD and its member agencies to manage their water supplies and proactively plan for future demands.

7.2.1 PURCHASE ORDERS

One of the important changes in the new rate structure was the call for voluntary purchase orders among MWD's member agencies. The Purchase Order is an agreement between MWD and a member agency, whereby the member agency agrees to purchase a minimum amount (60% of their highest year's delivery of non-interruptible water times 10) of non-interruptible water during a 10-year period "Purchase Commitment." The economic incentive for a Purchase Commitment is that it entitles the member agency to purchase annually a set amount of non-interruptible water (Tier 1 Annual Maximum) at the lower Tier 1 rate, which is 90% of its highest year's delivery of non-interruptible water.

In the case of Central Basin, the highest delivery of non-interruptible water was 80,700 AF in 1990. As shown below in Table 7-1, Central Basin's Tier 1 Annual Maximum is 72,360 AF with a Purchase Commitment of 482,400 AF by the end of 2013.

Since signing a Purchase Order with MWD, Central Basin has remained below its Tier 1 Annual Maximum and has been on track to meet its Purchase Commitment by the year 2013.

Table 7-1
Central Basin Purchase Order Terms

Initial Base Allocation	Tier 1 Annual Maximum (90% of Base)	Purchase Commitment (60% of Base x 10)
80,400 AF	72,360 AF	482,400 AF

7.2.2 UNBUNDLED RATES AND TIER 1 & 2

In order to clearly justify the different components of the costs of water on a per acre foot basis, MWD unbundled its full service water rate. Among the components MWD established are:

Supply Rate Tier 1 – Reflects the average supply cost of water from the Colorado River and State Water Project.

Supply Rate Tier 2 – Reflects the MWD costs associated with developing new supplies, which is assessed when an agency exceeds its Tier 1 limit of firm deliveries.

System Access Rate – Recovers a portion of the costs associated with the conveyance and distribution system, including capital and operating and maintenance costs.

Water Stewardship Rate – Recovers MWD's cost of providing incentives to member agencies for conservation, water recycling, groundwater recovery and other water management programs approved by the MWD Board.

System Power Rate – Recovers MWD's electricity-related costs, such as the pumping of water through the conveyance and distribution system.

Treatment Surcharge – Recovers the treatment cost and is assessed only for treated water deliveries, whether firm or non-firm.



Recycled water use at Pico Rivera Golf Course.

Table 7-2
Metropolitan Water District Unbundled
Water Rate Components Adopted for 2006

Category of Water	\$/AF
Supply Rate Tier 1	\$73
Supply Rate Tier 2	\$169
System Access Rate	\$152
Water Stewardship Rate	\$25
System Power Rate	\$81
Treatment Surcharge	\$122
Total Tier 1 Treated Rate	\$453
Total Tier 2 Treated Rate	\$549

The unbundled MWD water rates for calendar year (CY) 2006 are displayed in Table 7-2.

7.2.3 REPLENISHMENT SERVICE

Although a majority of the MWD water sold is full service at the Tier 1 rate, there is imported water sold at a discounted rate, better known as Replenishment Service Water. This type of water is used for groundwater storage and/or replenishment. There are two main types of replenishment water – treated and untreated. Because the replenishment water can be interrupted at anytime, MWD has provided a discount to the rates. However, these rates are not tied to the unbundled rate structure illustrated above. These rates are established by MWD to provide the best incentive to replenish the groundwater basins. Replenishment Service rates for 2006 are shown in Table 7-3.

Table 7-3
Metropolitan Water District
Replenishment Service Rate Adopted for 2006

Category of Water	\$/AF
Replenishment Water Rate Untreated	\$238
Treated Replenishment Water Rate	\$335

7.2.4 MWD CAPACITY CHARGE

MWD's new rate structure also established a new charge labeled "Capacity Charge." This charge was developed to recover the costs of providing

Table 7-4
Metropolitan Water District Capacity Charge for 2006

	Peak Flow 2002	Peak Flow 2003	Peak Flow 2004	3-Year Max
Central Basin	128.3 cfs	133.4 cfs	149.6 cfs	149.6 cfs

Note: These peak flows are based upon Central Basin's coincident peak of all its MWD connections.

distribution capacity use during peak summer demands. The aim of this new charge is to encourage member agencies to reduce peak day demands during the summer months (May 1 through September 30) and shift usages to the winter months (October 1 through April 30), which will result in more efficient utilization of MWD's existing infrastructure and defers capacity expansion costs. Currently, MWD's Capacity Charge for 2006 is set at \$6,800/cubic feet per second (cfs).

The Capacity Charge is assessed by multiplying Central Basin's maximum usage by the rate. The maximum usage is determined by a member agency's highest daily average usage (per cfs) for the past three summer periods, as shown in Table 7-4 above for Central Basin's maximum usage for 2006 – 149.6 cfs.

7.2.5 READINESS-TO-SERVE CHARGE

The Readiness-to-Serve Charge (RTS) recovers a portion of MWD's debt service costs associated with regional infrastructure improvements. The RTS charge is a fixed charge assessed to each member agency regardless of the amount of imported water delivered in the current year. Rather, it is determined by the member agencies' firm imported deliveries for the past 10 years. Central Basin elected to have MWD collect the majority of the RTS obligation through a "Standby Charge" assessed on all parcels within its service area. The remainder is collected as a surcharge on Central Basin's commodity rates.

7.2.6 MWD STANDBY CHARGE

In 1992, the State Legislature authorized MWD to levy a standby charge that recognized that there are economic benefits to lands that have access to a water supply, whether or not such lands are using it. A fraction of the value of the benefit accruing to all landowners in MWD's service territory can there-

fore be recovered through the imposition of a standby charge. MWD assessed this charge only within the service area of the member agencies that requested such a parcel charge to help fund a member agency's RTS obligation. Within Central Basin, the MWD Standby Charge is currently \$10.44 per parcel.

7.3 CENTRAL BASIN'S IMPORTED WATER RATES

As MWD adopted a new rate structure so did Central Basin. In 2003, Central Basin passed through MWD's Purchase Order by offering customer agencies voluntary purchase agreements and assessing MWD's new Capacity Charge. Central Basin also revised the administrative surcharge to be applied uniformly to all classes of imported water sold. Described below are elements of the rate structure that Central Basin applies to the delivery of imported water.

7.3.1 PURCHASE AGREEMENTS

In order to meet the Purchase Order Commitment with MWD, Central Basin established its own purchase contract policy with its customer agencies. Central Basin's Imported Water Purchase Agreements mimic the MWD version in terms of an Annual Tier 1 Maximum and Total Purchase Commitment but offer more flexibility to the customer. Central Basin requires only a five-year commitment, as opposed to a 10-year term. Furthermore, customer agencies have the option to adjust their Tier 1 and Purchase Commitment amounts annually if certain conditions are favorable and can also reduce their commitment amounts by offsetting imported water demand with recycled water purchased from Central Basin. For purchases above the Tier 1 limit, or in the absence of a Purchase Agreement, the customer agency pays the Tier 2 rate (currently \$81/AF above the Tier 1 rate).

Out of the 24 cities, water agencies and private water companies that have an imported water connection, seven do not currently have a purchase agreement with Central Basin.

7.3.2 ADMINISTRATIVE SURCHARGE

One of the main revenue sources for Central Basin is the Administrative Surcharge applied to all imported water sold. In 2003, Central Basin revised the Administrative Surcharge to be uniformly applied to all imported water regardless of the type delivered. Revenue from the surcharge recovers Central Basin's administrative costs including planning, outreach and education, and conservation efforts. As of July 1, 2005, Central Basin's Administrative Surcharge is \$38/AF.

In 2004, Central Basin and WRD entered into a fiveyear purchase agreement for untreated replenishment water (Seasonal Spreading). This agreement replaces Central Basin's Administrative Surcharge rate of \$37 per acre-foot to an annual fixed payment (\$800,000). As a result, this agreement provided Central Basin with a predictable revenue stream and gave WRD a price discount for replenishment purchases above the baseline quantity (21,622 AF).



Central Basin partnered with Upper San Gabriel Valley Municipal Water District to serve recycled water to Rose Hills Cemetery in the City of Montebello.

7.3.3 READINESS-TO-SERVICE SURCHARGE

As described above, MWD levies to Central Basin a RTS charge to recover a portion of its debt service costs, which is covered mostly by the MWD Standby Charge. However, the remaining balance is collected on the commodity rate. This RTS surcharge is added to Central Basin's commodity rates for only non-interruptible water. As of January 1, 2006, Central Basin's RTS surcharge is \$8/AF.

7.3.4 WATER SERVICE CHARGE

Water utility revenue structures benefit from a mix of fixed and variable sources. Central Basin's Water Service Charge recovers a portion of the agency's fixed administrative costs but is a relatively small portion of its overall revenue from water rates. As of July 1, 2005, the Water Service Charge is \$30/cfs of a customer agency's meter capacity for imported water meters.

7.3.5 CENTRAL BASIN'S CAPACITY CHARGE

This charge, as described in Section 7.2.4, is intended to encourage customers to reduce peak day demands during the summer months, which will result in more efficient utilization of MWD's existing infrastructure. Central Basin has passed through this MWD charge to its customer agencies by mimicking MWD's methodology. Each customer's Capacity Charge is determined from their highest daily average usage (per cfs) for the past three summer periods. However, because MWD assesses Central Basin on the coincident daily peak of all the connections and aggregate of all its customers' daily peak is the non-coincident peak, Central Basin is able to lower the Capacity Charge to its customers from \$6,800/cfs to \$5,300/cfs.

7.4 RECYCLED WATER RATES

Central Basin's recycled water program is comprised of two distribution systems: the E. Thornton lbbetson Century Water Recycling Project and the Esteban Torres Rio Hondo Water Recycling Project with more than 70 miles of pipeline and three pump stations. Since 1992, Central Basin has encour-

aged the maximum use of recycled water to industries, cities and landscape irrigation sites through the economic incentive of its rates and charges. Below is a description of Central Basin's recycled water rates and charges.

7.4.1 RECYCLED WATER RATES

Central Basin commodity rates cover the operation and maintenance and labor and power costs associated with the delivery of recycled water. These rates are set up in a declining tiered structure so they may further encourage the use of recycled water. Furthermore, these rates are wholesaled at a significant reduction to imported rates to promote the usage of recycled water. Central Basin's recycled water rates for FY 2005-06 are shown in Table 7-5.

As shown in Table 7-5, the "outside of the Central Basin service area" rate is assessed to customers outside of Central Basin's service boundaries which pay an additional \$20/AF for each tier. This additional charge is applied to make up for the recycled water Standby Charge they are not levied on their parcels.

7.4.2 RECYCLED WATER STANDBY CHARGE

In addition to the MWD Standby Charge, there is a recycled water standby charge that is levied by Central Basin to each parcel within the service area. A \$10 per parcel charge is administered by Central Basin to provide a source of non-potable water completely independent of drought-sensitive supplies. The revenue collected from this charge is used to pay the debt service obligations on Central Basin's water recycling facilities. Each year the Board holds a public hearing where they adopt Central Basin's Engineer's Report and Resolution to assess this charge.



Recycled water customer
Metro State Hospital in Norwalk.

7.5 FUTURE WATER RATE PROJECTIONS

As the demand for water increases in Southern California so does the cost to administer, treat and distribute imported and recycled water. However, Central Basin has worked diligently to ensure that stable and predictable rates are managed for the future. Below are discussions of imported and recycled water rate trends during the next 10 years.

7.5.1 IMPORTED WATER RATE PROJECTIONS

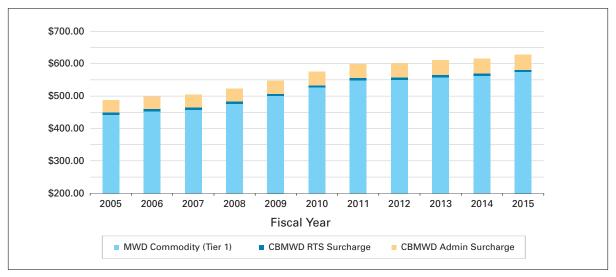
In 2004, the MWD Board adopted its Long Range Financial Plan. This plan was developed to forecast future costs and revenues necessary to support its operations and capital investments. Furthermore, it lays out the financial policy MWD will pursue during the next 10 years. According to projected MWD sales, with investments into local resources, MWD estimates imported water rates will increase 4-6% annually.

Central Basin's Administrative Surcharge is projected to increase at an annual average rate of 3-4%. This increase is determined by Central Basin's Long Range Financial analysis and the budget's revenue requirements.

Table 7-5
Recycled Water Rates
Fiscal Year 2005-06

Volume (AF/month)	Central Basin Service Area	Outside of Central Basin Service Area
0-25	\$308/AF	\$328/AF
25-50	\$286/AF	\$306/AF
50-100	\$266/AF	\$286/AF
100+	\$244/AF	\$264/AF

Figure 7-1 Central Basin Imported Water Rates 10 Year Projections



Source: MWD 2004 Long Range Financial Plan & Central Basin's Financial Plan.

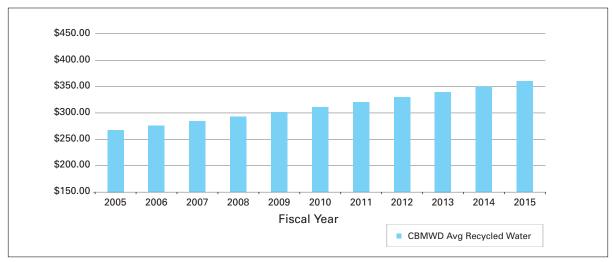
Figure 7-1 displays Central Basin's imported water rate projections for the next 10 years.

7.5.2 RECYCLED WATER RATE PROJECTIONS

Similar to imported water rates, recycled water rates are expected to increase because of higher treatment, maintenance and power costs. However, Central Basin believes in setting the rate

of recycled water at a competitive level to help offset imported water. In order to achieve this economic incentive, recycled water rates have been projected by Central Basin to increase at a slightly lower level than imported water. The recommended rate increases are projected to be 3% annually. As shown in Figure 7-2, Central Basin's average recycled water rate will be at a competitive level versus imported water rates during the next 10 years.

Figure 7-2 Central Basin Recycled Water Rates 10 Year Projections



Source: Central Basin Financial Plan for the average recycled water rates for within "service area."





Section 8
Water Recycling



8 Water Recycling

This section discusses Water Recycling Efforts within Central Basin's service area

8.1 OVERVIEW

Recycled water is a cornerstone of Central Basin's efforts to augment local supplies and reduce dependence on imported water. Since planning and constructing its recycled water systems in the early 1990s, Central Basin has become an industry leader in water re-use. Recycled water is used for non-potable applications such as landscape irrigation, commercial and industrial processes, and indirect potable use through groundwater replenishment.

In 2005, recycled water M&I deliveries within Central Basin's service area totaled 5,217 AF, representing 2% of the service area's total water supplies. Recycled water sales are projected to reach 17,900 AF by the year 2030, representing 5% of expected total water supplies.

This section provides an overview of the District's water recycling system and water treatment and distribution. In addition, this section includes a discussion of the District's past, current and projected sales as well as the District's system expansion projects and Master Plan. The section concludes with a brief description of the Cerritos, Lakewood and WRD recycled water programs within Central Basin's service area.

8.2 RECYCLED WATER SOURCES AND TREATMENT

8.2.1 SOURCE WATER

The source of Central Basin's recycled water is the County Sanitation Districts of Los Angeles County (CSDLAC). CSDLAC operates one wastewater treatment plant and six water recycling plants in the Los Angeles Basin. These combined systems produce approximately 489 MGD of effluent, of which approximately one-third is available for re-use.

Central Basin purchases a portion of this recycled water from two reclamation plants, Los Coyotes and San Jose Creek, located just outside of the District's service area. Both of these plants provide approximately 55 MGD of tertiary-treated (Title-22) water for distribution. Below is a detailed description of the two recycling plants.

San Jose Creek Water Recycling Plant

The San Jose Creek WRP provides tertiary treatment for 100 MGD of wastewater. The plant serves a largely residential population of approximately one million people. Approximately 35 MGD of recycled water is reused at 17 different reuse sites. These include groundwater recharge at the Montebello Spreading Grounds and irrigation of parks, schools and greenbelts. The San Jose Creek WRP was built in the early 1970s as part of Central Basin and West Basin MWD's Joint Outfall System. This system uses six water reclamation plants and the Joint Water Pollution Control Plant to serve a major portion of metropolitan Los Angeles County.

The goal of the CSDLAC is to recycle as much of the reclaimed water from its water reclamation plants as possible. Approximately 35 MGD of the purified water from San Jose Creek WRP is sent to percolation basins for groundwater recharge. In 1994, the San Jose Creek WRP was connected to the E. Thornton lbbetson Century and Esteban Torres Rio Hondo Water Recycling projects which supply the water recycling needs of more than a dozen cities combined from the Central Basin water recycling distribution system.

The high quality San Jose Creek WRP final effluent meets the National Pollution Discharge Elimination System (NPDES) requirements for water quality. The following discussion includes



readings of the sampled constituents in 2003.

The Regional Water Quality Control Board (RWQCB) established a new limit for chloride levels through Resolution No. 97-02 in 2002. The Resolution requires monitoring data and assessment reports on chloride by Publicly Owned Treatment Waterworks on an annual basis. During 2003, chloride levels in the final effluent of San Jose Creek WRP were consistently below the limit (180 mg/l).

The daily maximum final effluent turbidity was 3.4 NTU, and the 24-hour composite final effluent turbidity was 1.0 NTU. All the water reused in 2003 was adequately chlorinated to comply with the coliform limit. Also, all water discharged to the San Gabriel River was properly disinfected and dechlorinated.

Los Coyotes Water Recycling Plant


The Los Coyotes WRP provides tertiary treatment for 37 MGD of wastewater. The WRP serves a population of approximately 370,000 people. More than 5 MGD of the purified water is reused at more than 200 reuse sites. These

include irrigation of schools, golf courses, parks, nurseries and greenbelts and industrial use at local companies for carpet dying and concrete mixing.

Regional water recycling projects such as Century and Rio Hondo are the next step in the evolution of water reuse as the Los Angeles area heads toward a planned basin-wide system linking numerous sanitary agencies and regional and local water purveyors in a highly flexible and reliable reclaimed water distribution system to complement and supplement the precious, limited drinking water supply.

More than 200 reuse sites have been receiving recycled water, which is used for irrigation of parks, golf courses, schools, nurseries, freeway and street medians, and slopes and other greenbelt areas. In addition, various industries, such as the Tuftex Carpet Mill (right), will use recycled water for carpet and textile dyeing, metal finishing, concrete mixing and cooling tower supply.

CSDLAC operates 10 laboratories including the San Jose Creek Water Quality Lab and Treatment Plant Laboratories. These laborato-



ries have greatly increased the capability to control plant water quality and quality assurances and offer laboratory services in order to monitor the quality of effluent before it reaches the recycled water users.

8.2.2 TREATMENT PROCESS

The wastewater that is recycled at the Los Coyotes and the San Jose Creek plants undergoes tertiary treatment. Tertiary recycled water begins with secondary treated water that undergoes coagulation, flocculation, filtration and disinfection. Tertiary treated water can be used for a wide variety of industrial and irrigation purposes where high-quality, non-potable water is needed. Section 5, Water Quality, of this Plan explains in more detail the wastewater treatment facilities that provide Central Basin with recycled water.

Recycled water undergoes a rigorous, multi-stage treatment process to clarify it to high quality standards. The level of treatment necessary is approved by the California Department of Health Services (CDHS). CDHS requires recycled water to meet California Code of Regulations Title 22 standards (Title 22). Title 22 standards address specific treatment requirements for recycled water and lists approved uses. Approximately 2,000 tests are performed monthly to ensure water quality meets or exceed all State and Federal requirements.

Table 8-1 illustrates the past, current and projected amount of wastewater collected and treated as well as the amount of recycled water delivered by these two plants to the District's distribution system.

The amount of wastewater collected and treated by these two reclamation plants are expected to



Carpet dyeing with recycled water at Tuftex in Santa Fe Springs.

remain consistent during the next 25 years, despite population increases. According to CSDLAC analysis, these increases are projected not to be significant enough to make it economically feasible to expand these CSDLAC facilities to accommodate an already "Build out" area.

8.3 CENTRAL BASIN'S RECYCLED WATER SYSTEM

8.3.1 EXISTING SYSTEM

Central Basin's recycling system is comprised of two separate projects: E. Thornton Ibbetson Century Water Recycling Project (Ibbetson Century Project) and the Esteban E. Torres Rio Hondo Water Recycling Project (Torres Project). Both projects deliver recycled water for landscape irrigation and industrial uses throughout the District's service area.

The Ibbetson Century Project began delivering recycled water in 1992. The project currently deliv-

Table 8-1
Wastewater Collected and Treated¹
(In Acre-Feet)

	2000	2005	2010	2015	2020	2025	2030
Wastewater collected & treated ²	136,000	103,000	140,000	142,000	145,000	148,000	150,000
Recycled water delivered	32,500	38,000	45,000	47,000	50,000	52,000	55,000

^[1] Data supplied by the County Sanitation District of Los Angeles County.

^[2] From both the Los Coyotes WRP and the San Jose Creek WRP

ers tertiary-treated recycled water from the CSDLAC's Los Coyotes WRP and serves the cities of Bellflower, Bell Gardens, Compton, Cudahy, Downey, Lakewood, Lynwood, Norwalk, Paramount, Santa Fe Springs and South Gate.

In 1994, the water recycling system was extended into the northern portion of Central Basin's service area. This extension, known as the Torres Project, delivers tertiary-treated recycled water from CSDLAC's San Jose Creek WRP and serves the cities of Bell, Bell Gardens, Commerce, Huntington Park, Montebello, Pico Rivera, Santa Fe Springs and Whittier.

In fiscal year 2004-2005, Central Basin's recycled water system delivered approximately 3,150 AFY to more than 200 sites. It is anticipated, during the next five years that Central Basin will triple its sales with new connections across the northern portion of the service area.

Every year Central Basin connects new customers to recycled water and further reduces demands on potable water.

8.3.2 RECYCLED WATER USE BY TYPE

The types of sites that Central Basin currently serves, as shown in Table 8-2, vary from parks and landscape medians to textile industries and cooling towers.

Table 8-2
Types of Recycled Water Customers

- Landscape
- Textile
- Golf Course
- Median
- Co-Generation (Cooling Tower)
- Nursery
- Cemetery
- Park
- Concrete Mixing
- School (Irrigation)
- Cal-Trans (Irrigation)
- · Others

As illustrated in Figure 8-1, the predominated use of recycled water deliveries is landscape irrigation, accounting for almost 66% of the total use. However, in the upcoming years Central Basin plans on increasing its deliveries to the industrial sector. Once the City of Vernon begins receiving



Installation of recycled water pipeline.

recycled water via the Malburg Generating Station and subsequently when the Southeast Water Reliability Project begins operation, the percentage of industrial usage is projected to change significantly during the next 10-15 years.

8.3.3 HISTORICAL AND CURRENT SALES

For the past 10 years, Central Basin has seen its recycled water sales gradually increase each year. With landscape irrigation constituting two-thirds of Central Basin's current recycled water use, there have been years where sales have varied primarily due to weather changes. As shown in Figure 8-2, on the opposite page, there have been years, most notably fiscal years 2000-01 and 2004-05, where total recycled water sales have increased or decreased from projected levels because of rainfall.

Figure 8-1 Central Basin Recycled Water Use By Type of Site FY 2004-05

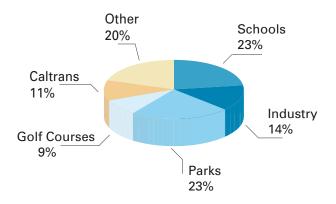
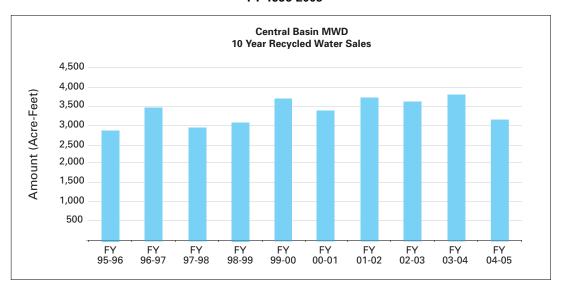


Figure 8-2 Historical Recycled Water Sales FY 1996-2005



Source: Central Basin Watermaster Report, 2005

The amount of recycled water supplied by Central Basin during the last 10 years has totaled more than 33,800 AF, replacing enough potable water to supply the needs of approximately 67,700 families for more than a year. Central Basin anticipates recycled water sales to increase in the future as more customers switch from potable water to recycled water due to the reliability of the supply and the economic incentives associated with converting from potable water to recycled water.

Table 8-3, on page 8-6, displays a more detailed breakdown of historical sales by showing each retail customer agency's annual purchases from Central Basin for fiscal years 1996 to 2005.



Hollydale Pump Station at Hollydale Park in the city of South Gate.

In Central Basin's 2000 UWMP, the District projected deliveries of recycled water to reach 5,800 AF by 2005. As shown in Table 8-4 on page 8-6, actual sales for 2005 fell below this target. Combined with a record rainfall year and delays in connecting large based customers, Central Basin lacked the number of connections to reach the projections set in 2000. Nevertheless, Central Basin anticipates increases in sales during the next 5-10 years due to some large projects and partnering efforts among its customer agencies.

8.3.4 SYSTEM EXPANSIONS AND PROJECTED SALES

In 2000, Central Basin conducted a Recycled Water Program Master Plan (Master Plan) to help the District identify all of the potential customers that could benefit from recycled water. In addition, the Master Plan would provide the best system expansion routes to benefit the entire system from which the following system expansion projects were devised:

Southeast Water Reliability Project

The planned Southeast Water Reliability Project (SWRP) represents the fulfillment of the current Central Basin program as originally envisioned. The proposed project would

Table 8-3
Historical Recycled Water Sales by Retail Customer Agency of Central Basin
FY 1996 to 2005
(In Acre-Feet)

Central Basin	FY 95-96	FY 96-97	FY 97-98	FY 98-99	FY 99-00	FY 00-01	FY 01-02	FY 02-03	FY 03-04	FY 04-05	Total
Bellflower-Somerset Mutual	114	125	95	117	133	131	159	118	125	108	1,225
City of Cudahy	-	-	3	9	9	9	8	7	5	6	56
City of Downey	532	612	517	636	710	642	733	664	686	617	6,349
City of Huntington Park	21	61	44	56	57	49	60	48	64	49	509
City of Lynwood	44	74	75	59	55	69	66	70	67	46	625
City of Norwalk	87	118	75	89	128	100	120	109	111	53	990
City of Paramount	354	376	364	382	485	429	453	431	443	360	4,077
City of Pico Rivera	-	-	-	-	-	-	-	35	39	28	102
City of Santa Fe Springs	864	1,018	919	817	835	858	893	815	774	630	8,423
City of South Gate	144	165	151	151	189	164	191	162	177	213	1,707
City of Whittier	94	114	82	102	136	78	77	82	98	66	929
Park Water Company	363	448	315	353	479	428	469	471	489	341	4,156
Peerless Water Company	17	32	25	20	26	21	22	17	20	16	216
San Gabriel Valley Water Co	44	94	56	68	81	72	77	65	76	48	681
Southern California Water Co	227	244	224	234	359	358	418	506	610	523	3,703
Upper San Gabriel Valley MWD	-	-	-	-	-	-	-	7	35	45	87
Total	2,905	3,481	2,945	3,093	3,682	3,408	3,746	3,607	3,819	3,150	33,836

Source: Central Basin Wateruse Database, 2005

"loop" the overall system hydraulically by connecting the Rio Hondo and Century projects across the northern part of the service area (also known as the "Southeast" area because it roughly covers the southeast portion of Los Angeles County). Cities that will benefit directly from the SWRP include Pico Rivera, Montebello, East Los Angeles, Commerce, Maywood and Vernon.

Table 8-4 Recycled Water Uses 2000 Projections Compared with 2005 Actual

Type of Use	2000 Projection for 2005	2005 Actual Use ¹
Irrigation	4,600	2,654
Commercial	0	0
Industrial	1,200	496
Total	5,800	3,150

Source: Central Basin Water Use Database, 2005. [1] Based upon 2004-05 actual sales for Central Basin. Because the 2000 Master Plan may not accurately reflect recent changes in the industrial base of the areas to be served by the SWRP project, a Master Plan update will be completed in 2006. The Master Plan update will allow Central Basin to refine the alignment of the SWRP project and forecast more accurately future recycled water sales.

Connecting Central Basin's existing projects with the SWRP will increase flow and pressure in many areas of the distribution system that are not adequately served today, and it will provide recycled water to new customers in several cities. Figure 8-3 illustrates the connection of the SWRP to the existing system as it is currently envisioned.

Central Basin is aggressively pursuing State and Federal grant funding to reduce the cost of construction for the SWRP to be borne by Central Basin.

LOS ANGELES

LOS ANGELES

LOS LA MONTEREY PARK

LA MANDOOD

RELL MONTEREY PARK

LA MANDOOD

RELL MONTEREY PARK

LA MANDOOD

RELL MONTEREY PARK

COUNTY

RELL MANDOOD

RELL MONTEREY PARK

COUNTY

RELL MANDOOD

RELL MONTEREY PARK

COUNTY

LA COU

Figure 8-3
Southeast Water Reliability Project
Recycled Water Distribution System

Other Potential System Expansions

The Cities of South Gate, Lynwood and La Mirada have expressed interest in receiving recycled water, in some cases to augment existing demand. These potential new connections will be planned either concurrently or subsequently to the SWRP since they are dependent on the hydraulic benefits of the larger project. Other capital projects planned for the next five years include improvements that will increase the efficiency and reliability of existing facilities, including the pipeline connection in the City of Norwalk.

Projected Recycled Water Sales

According to the Master Plan, the Central Basin's recycled water system is projected to increase from its current sale of 3,150 AF to 15,500 AF by 2030.

As Table 8-5 displays, on the following page, the area of greatest potential growth in sales for the District is within landscape/irrigation. However, with system expansions planning to reach heavy industrial areas, i.e. the City of Vernon, the area of industrial recycled water usage does expect to increase.

The SWRP is anticipated to begin operation in 2009 and ultimately serve an additional 5,600 AFY of recycled water to various customers in the northern service area. However, depending upon the outcome of the updated Master Plan, the ultimate capacity of the SWRP may provide additional sales. Full project capacity will be phased in more than roughly five years to account for the construction of the many lateral distribution lines required to serve individual users.

Based on the current 5,600 AFY estimate of SWRP deliveries, Central Basin's total sales of recycled water is projected to reach approximately 10,500 AFY by FY 2010.

Table 8-5
Projected Future Use of Recycled Water in Service Area
(in Acre-Feet)

Type of Use	2010	2015	2020	2025	2030
Irrigation	7,000	7,750	8,500	9,250	10,000
Commercial	0	0	0	0	0
Industrial	3,500	4,000	4,500	5,000	5,500
Total Projected Use of Recycled Water	10,500	11,750	13,000	14,250	15,500

8.3.5 POTENTIAL RECYCLED WATER USE

The potential of recycled water use will increase among cities, water agencies and businesses/industries through the years. The increased cost of imported and groundwater will enhance the beneficial usages of recycled water.

Central Basin will continue to pursue new costeffective projects both within its service area and in partnership with willing neighboring agencies. Efforts are currently focused on maximizing the potential of the original regional system, for which Central Basin receives an incentive payment from MWD for every acre-foot delivered up to 10,500 AFY through 2019. Although current projections discussed above show Central Basin exceeding that 10,500 AFY incentive limit, the agency is preparing for the long-term financial viability of the water recycling system.

Although there is great potential to increase recycled water use in Central Basin, there are challenges and limitations in connecting customers. Among them are proximity to recycled water pipelines, capacity and pressure to serve, and retrofit cost-feasibility. These factors play a significant role in meeting the potential growth of recycled water. The ability to connect new customers dictates when and how much recycled water will be sold in the future.

In 2000, the Master Plan identified and prioritized areas within Central Basin's service area where recycled water has the potential to expand. In this study, a database was established to locate and identify future customers. The approach considered pipeline routing, hydraulic analysis and economic interests to project the growth of recycled water in Central Basin's service area. Figure 8-4 presents conceptual recycled water projects based on pipeline routing.

Although the Master Plan is in the process of being updated and could influence Central Basin's near-term and long-term projections depending primarily on the potential changes to industrial water, the principle goal of maximizing the potential usage of recycled water throughout the service area will not change.

Partnerships with neighboring agencies have already resulted in projects that expand the Central Basin system and sales beyond the service area limits. Phase I and II of an agreement with Upper San Gabriel Valley Municipal Water District to serve Rose Hills will add approximately 1,500 AFY of sales beginning in 2006, and discussions have already begun to expand this partnership further.

Within Central Basin, discussions have begun with the City of Vernon for a new agreement to potentially delivery between 6,000 to 10,000 AFY of recycled water to a new planned power generation facility.

8.3.6 ENCOURAGING RECYCLED WATER USE

Central Basin's marketing efforts have been successful in changing the perception of recycled water from merely a conservation tool with minimal application to a business enhancement tool that lowers operating costs while increasing the reliability of the water supply. Central Basin markets recycled water as a resource that:

- Is less expensive than potable water;
- Is more reliable than imported water in a drought and
- Is consistent with statewide goals for water supply and ecosystem improvement on both the SWP and Colorado River systems.

The target customer is expanding from traditional irrigation users such as golf courses and parks to unconventional commercial and industrial users.

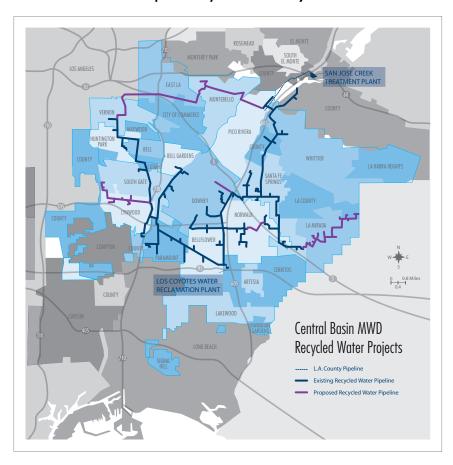


Figure 8-4
Conceptual Recycled Water Projects

Through innovative marketing, recycled water is now being used by oil refineries and dye houses. In addition, Central Basin is investigating recycled water use in paper production, co-generating plants and printing plants.

In addition to Central Basin wholesaling recycled water at a rate lower than potable water, Central Basin provides other financial incentives as well to encourage recycled water use. Some potential recycled water customers do not have the financial capability to pay for onsite plumbing retrofits necessary to accept recycled water. Therefore, Central Basin advances funds for retrofit expenses and are reimbursed through the water bills. The on-site plumbing retrofit costs are amortized through a period of time, up to 10 years at Central Basin's cost of funds. Repayment is made using the differential between potable and recycled water rates so

that the customer never pays more than the potable rate. Once the loan is repaid, the rate reverts to the current recycled rate.

Optimizing Recycling Water Use

Central Basin's plan for optimizing the use of recycled water will be carried out through two efforts, both of which will be updated during the 2005-06 fiscal year, the Recycled Water Master Plan and the Recycled Water Marketing Plan (Marketing Plan). The Master Plan is Central Basin's guiding document for identifying and prioritizing potential customers. The 2000 Master Plan is currently being updated to capture changes in the industrial and commercial base within the service area, particularly in the northern portion to be served by the Southeast Water Reliability Project.



The Marketing Plan is the companion effort to the Master Plan and will revisit the strategies and tools employed by Central Basin's staff and consultants in generating interest in recycled water with potential customers and the cities in which they do business. The thrust of the Marketing Plan will be to emphasize the benefit of recycled water as a "tool for profitability" for businesses and not just the right thing to do in terms of water conservation and the environment.

Coordination Efforts

Table 8-6 illustrates the District's coordinated effort among key stakeholders in the development of the 2000 Central Basin Water Recycling Master Plan. Central Basin plans on continuing the same coordinated effort in the updated Master Plan as well as include some participating agencies in the development process of the Marketing Plan.

8.3.7 FUNDING

Capital costs for projects planned for the future have been budgeted to average per fiscal year approximately \$5,600,000.1 These costs will be

covered by the sources identified here and other sources as they become available:

- MWD Local Resources Program Incentive. To qualify, proposed recycled water projects by member agencies must cost more than projected MWD treated non-interruptible water rates and reduce potable water needs. Since founding MWD with other municipal water utilities in 1928, Central Basin has remained affiliated as a member agency and is therefore considered for the rebates for up to \$250/AF offered under the program.
- Grant Funding. Central Basin continuously applies for Federal and State grant funding for recycled water projects as they become available. In 2005, Central Basin applied for a Water Recycling Construction grant for the Southeast Water Reliability Project, Phase I Water Recycling Construction Project through

Table 8-6
Recycled Water Master Plan Coordination

Participating Agencies	Role in Plan Development
1. Water Agencies (Purveyors)	Customer Development, Facilities, Impacts, Rates
2. Wastewater Agencies	Recycled Water Supply, Water Quality, Reliability
3. Groundwater Agencies	Rates, Customer Involvement
4. Planning Agencies	Economic Analysis, Rates, Data Assessment, Customer Assessment, Rates, Community Impacts, Customer Involvement, Conceptual Pipeline Routes, Cost Estimates

- 1. Water Purveyor Agencies: See Table 8-3.
- Wastewater Agencies: County Sanitation Districts of Los Angeles County
- 3. Groundwater Agencies: Water Replenishment District of Southern California
- 4. Planning Agencies: Purveyors and Cities within Central Basin's service area

¹ Approximation is an average based on fiscal year capital project projections during a five year period (FY: 2005-2006 to 2009-2010).

Proposition 50. Central Basin submitted an application to the SWRCB to fund 25% of the \$15.2 million cost of the pipeline. An additional source of funding is through the U.S. Army Corps of Engineers Program, which affords qualified programs 75% project funding.

8.4 RECYCLED WATER PROJECTS WITHIN CBMWD SERVICE AREA

8.4.1 CITY OF CERRITOS WATER RECYCLING PROGRAM


The City of Cerritos has its own water recycling system, which is not associated with Central Basin's recycled water program. It serves approximately 80 sites within the cities of Cerritos and Lakewood, which are located in Central Basin's service area. The City of Cerritos receives tertiary-treated recycled water from the CSDLAC's Los Coyotes WRP and serves a little more than 2,400 AFY, of which 450 AFY is sold to the City of Lakewood.

8.4.2 CITY OF LAKEWOOD WATER RECYCLING PROGRAM

The City of Lakewood purchases 450 AFY of recycled water from the City of Cerritos to help offset an equal demand of potable water.

8.4.3 WATER REPLENISHMENT DISTRICT-MONTEBELLO FOREBAY GROUNDWATER RECHARGE

The Montebello Forebay Groundwater Recharge Project allows the spreading of treated recycled water to be melded with imported and storm water within the recharge grounds with CSDLAC and Los Angeles County Department of Public Works (LACD-PW). WRD has an agreement to recharge the basin with recycled water. LACDPW owns and operates the recharge facilities, while WRD purchases the recycled water from the CSDLAC. Under the conditions of a regulation permit from the Los Angeles RWQCB, approximately 50,000 AF of recycled water is the annual limit that can be recharged into the spreading grounds.



Montebello Forebay. Courtesy of WRD.

8.5 TOTAL RECYCLED WATER USE IN CENTRAL BASIN

Within Central Basin's service area there are three key water recycling programs that help offset potable water usage and provide groundwater replenishment. Among the three are the Central Basin, Cerritos and WRD water recycling programs. As illustrated in Table 8-7, together these programs delivered 52,400 AF of water recycling in 2005 and during the next 25 years they plan to increase deliveries by 10,500 AF.



Hollywood Sports Park in Bellflower.

Table 8-7
Total Projected Recycled Water Use in Central Basin's Service Area
(in Acre-Feet)

	2005 ¹	2010	2015	2020	2025	2030
Central Basin						
Century/Rio Hondo Projects	3,150	10,500	11,750	13,000	14,250	15,500
Total	3,150	10,500	11,750	13,000	14,250	15,500
Other Programs within Central Basin						
City of Cerritos	1,714	1,950	1,950	1,950	1,950	1,950
City of Lakewood ²	352	450	450	450	450	450
WRD (Replenishment Spreading)	50,000	50,000	50,000	50,000	50,000	50,000
Total	52,067	52,400	52,400	52,400	52,400	52,400
Central Basin's Service Area Total	55,217	62,900	64,150	65,400	66,650	67,900

^{[1] 2005} demands are based on the 2004-05 year, which is also considered one of the "wettest" years on record.

^[2] City of Lakewood receive its recycled water from the Cerritos water recycling system.



Appendices



Appendix A

Urban Water Management Planning Act of 1983, as amended 2005

Established : AB 797, Klehs, 1983. Amended: AB 2661, Kiehs, 1990 AB 11X, Filante, 1991. AB 1869, Speier, 1991 AB 892, Frazee, 1993 SB 1017, McCorquodate, 1994. AB 2853, Cortese, 1994 AB 1845, Cortese, 1995 SB 1011, Polanco, 1995 AB 2552, Bates, 2000 SB 553, Ketten, 2000 SB 610, Costa, 2001 AB 901, Dancher, 2001. SB 672, Machado, 2001 SB 1348, Bratte, 2002 SB 1384, Costa, 2002 SB 1518, Tortakson, 2002 AB 105, Wiggins, 2004. SB 318, Alpert, 2004

CALIFORNIA WATER CODE DIVISION 6 PART 2.6. URBAN WATER WANAGEWENT PLANNING

CHAPTER 1. GENERAL DECLARATION AND POLICY.

10610. This part shall be known and may be cited as the "Urban Water Wanagement." Planning Act."

10810.2. (a) The Legislature finds and declares all of the following:

- (1) The waters of the state are a limited and renewable resource subject to ever-increasing demands.
- (2) The conservation and efficient use of urban water supplies are of statewide concern; however, the planning for that use and the implementation of those plans can best be accomplished at the local level.
- (3) A long-term, reliable supply of water is essential to protect the productivity of California's businesses and economic climate.
- (4) As part of its long-range planning activities, every urban water supplier should make every effort to ensure the appropriate level of reliability in

- its water service sufficient to meet the needs of its various categories of customers during normal, dry, and multiple dry water years.
- (5) Public health issues have been raised over a number of contaminants that have been identified in certain local and imported water supplies.
- (6) Implementing effective water management strategies, including groundwater storage projects and recycled water projects, may require specific water quality and salinity targets for meeting groundwater basins water quality objectives and promoting beneficial use of recycled water.
- (7) Water quality regulations are becoming an increasingly important factor in water agencies' selection of raw water sources, treatment alternatives, and modifications to existing treatment facilities.
- (8) Changes in drinking water quality standards may also impact the usefulness of water supplies and may ultimately impact supply reliability.
- (9) The quality of source supplies can have a significant impact on water management strategies and supply reliability.
- (b) This part is intended to provide assistance to water agencies in carrying out their long-term resource planning responsibilities to ensure adequate water supplies to meet existing and future demands for water.
- 10810.4. The Legislature finds and declares that it is the policy of the state as follows:
 - (a) The management of urban water demands and efficient use of water shall be actively pursued to protect both the people of the state and their water resources.
 - (b) The management of urban water demands and efficient use of urban water supplies shall be a guiding criterion in public decisions.
 - (c) Urban water suppliers shall be required to develop water management plans to actively pursue the efficient use of available supplies.

CHAPTER 2. DEFINITIONS

10611. Unless the context otherwise requires, the definitions of this chapter govern the construction of this part.

- 10611.5. "Demand management" means those water conservation measures, programs, and incentives that prevent the waste of water and promote the reasonable and efficient use and reuse of available supplies.
- 10612. "Customer" means a purchaser of water from a water supplier who uses the water for municipal purposes, including residential, commercial, governmental, and industrial uses.
- 10613. "Efficient use" means those management measures that result in the most effective use of water so as to prevent its waste or unreasonable use or unreasonable method of use.
- 10814. "Person" means any individual, firm, association, organization, partnership, business, trust, corporation, company, public agency, or any agency of such an entity.
- 10615. "Plan" means an urban water management plan prepared pursuant to this part. A plan shall describe and evaluate sources of supply, reasonable and practical efficient uses, reclaimation and demand management activities. The components of the plan may vary according to an individual community or area's characteristics and its capabilities to efficiently use and conserve water. The plan shall address measures for residential, commercial, governmental, and industrial water demand management as set forth in Article 2 (commencing with Section 10630) of Chapter 3. In addition, a strategy and time schedule for implementation shall be included in the plan.
- 10616. "Public agency" means any board, commission, county, city and county, city, regional agency, district, or other public entity.
- 10818.5. "Recycled water" means the reclamation and reuse of wastewater for beneficial use.
- 10617. "Urban water supplier" means a supplier, either publicly or privately owned, providing water for municipal purposes either directly or indirectly to more than 3,000 customers or supplying more than 3,000 acre-feet of water annually. An urban water supplier includes a supplier or contractor for water, regardless of the basis of right, which distributes or sells for ultimate resale to customers. This part applies only to water supplied from public water systems subject to Chapter 4 (commencing with Section 116275) of Part 12 of Division 104 of the Health and Safety Code.

CHAPTER 3. URBAN WATER MANAGEME NT PLANS Article 1. General Provisions

10820.

(a) Every urban water supplier shall prepare and adopt an urban water management plan in the manner set forth in Article 3 (commencing with Section 10640).

- (b) Every person that becomes an urban water supplier shall adopt an urban water management plan within one year after it has become an urban water supplier.
- (c) An urban water supplier indirectly providing water shall not include planning elements in its water management plan as provided in Article 2 (commencing with Section 10630) that would be applicable to urban water suppliers or public agencies directly providing water, or to their customers, without the consent of those suppliers or public agencies.

(b)

- (1) An urban water supplier may satisfy the requirements of this part by participation in areawide, regional, watershed, or basinwide urban water management planning where those plans will reduce preparation costs and contribute to the achievement of conservation and efficient water use.
- (2) Each urban water supplier shall coordinate the preparation of its plan with other appropriate agencies in the area, including other water suppliers that share a common source, water management agencies, and relevant public agencies, to the extent practicable.
- (e) The urban water supplier may prepare the plan with its own staff, by contract, or in cooperation with other governmental agencies.
- (f) An urban water supplier shall describe in the plan water management tools and options used by that entity that will maximize resources and minimize the need to import water from other regions.

10821.

- (a) Each urban water supplier shall update its plan at least once every five years on or before December 31, in years ending in five and zero.
- (b) Every urban water supplier required to prepare a plan pursuant to this part shall notify any city or county within which the supplier provides water supplies that the urban water supplier will be reviewing the plan and considering amendments or changes to the plan. The urban water supplier may consult with, and obtain comments from any city or county that receives notice pursuant to this subdivision.
- (c) The armendments to, or changes in, the plan shall be adopted and filed in the manner set forth in Article 3 (commencing with Section 10 640).

Article 2. Contents of Plans

10630. It is the intention of the Legislature, in enacting this part, to permit levels of water management planning commensurate with the numbers of customers served and the volume of water supplied.

10631. A plan shall be adopted in accordance with this chapter and shall do all of the following:

- (a) Describe the service area of the supplier, including current and projected population, climate, and other demographic factors affecting the supplier's water management planning. The projected population estimates shall be based upon data from the state, regional, or local service agency population projections within the service area of the urban water supplier and shall be in five-year increments to 20 years or as far as data is available.
- (b) Identify and quantify, to the extent practicable, the existing and planned sources of water available to the supplier over the same five-year increments described in subdivision (a). If groundwater is identified as an existing or planned source of water available to the supplier, all of the following information shall be included in the plan:
 - (1) A copy of any groundwater management plan adopted by the urban water supplier, including plans adopted pursuant to Part 2.75 (commencing with Section 10750), or any other specific authorization for groundwater management.
 - (2) A description of any groundwater basin or basins from which the urban water supplier pumps groundwater. For those basins for which a court or the board has adjudicated the rights to pump groundwater, a copy of the order or decree adopted by the court or the board and a description of the armount of groundwater the urban water supplier has the legal right to pump under the order or decree.

For basins that have not been adjudicated, information as to whether the department has identified the basin or basins as overdrafted or has projected that the basin will become overdrafted if present management conditions continue, in the most current official departmental bulletin that characterizes the condition of the groundwater basin, and a detailed description of the efforts being undertaken by the urban water supplier to eliminate the long-term overdraft condition.

(3) A detailed description and analysis of the location, a mount, and sufficiency of groundwater pumped by the urban water supplier for the past five years. The description and analysis shall be based on information that is reasonably available, including, but not limited to, historic use records.

- (4) A detailed description and analysis of the amount and location of groundwater that is projected to be pumped by the urban water supplier. The description and analysis shall be based on information that is reasonably available, including, but not limited to, historic use records.
- (c) Describe the reliability of the water supply and vulnerability to seasonal or climatic shortage, to the extent practicable, and provide data for each of the following:
 - An average water year.
 - A single dry water year.
 - Wultiple dry water years.

For any water source that may not be available at a consistent level of use, given specific legal, environmental, water quality, or climatic factors, describe plans to supplement or replace that source with alternative sources or water demand management measures, to the extent practicable.

- (d) Describe the opportunities for exchanges or transfers of water on a shortterm or long-term basis.
- (e)

 (1) Quantify, to the extent records are available, past and current water use, over the same five-year increments described in subdivision (a), and projected water use, identifying the uses a mong water use sectors including, but not necessarily limited to, all of the following
 - (A) Single-family residential.
 - (B) Multifarmly.

uses:

- (C) Commercial.
- (D) Industrial.
- (E) Institutional and governmental.
- (F) Landscape.
- (G) Sales to other agencies.
- (H) Saline water intrusion barriers, groundwater recharge, or conjunctive use, or any combination thereof.
- (I) Agricultural.
- (2) The water use projections shall be in the same five-year increments described in subdivision (a).

- (f) Provide a description of the supplier's water demand management measures. This description shall include all of the following:
 - (1) A description of each water demand management measure that is currently being implemented, or scheduled for implementation, including the steps necessary to implement any proposed measures, including, but not limited to, all of the following:
 - (A) Water survey programs for single-family residential and multifamily residential austomers.
 - (B) Residential plumbing retrofit.
 - (C) System water audits, leak detection, and repair.
 - (D) Wetering with commodity rates for all new connections and retrofit of existing connections.
 - (E) Large landscape conservation programs and incentives.
 - (F) High-efficiency washing machine relate programs.
 - (G) Public information programs.
 - (H) School education programs.
 - Conservation programs for commercial, industrial, and institutional accounts.
 - (J) Wholesale agency programs.
 - (K) Conservation pricing.
 - (L) Water conservation coordinator.
 - (Wf) Water waste prohibition.
 - (N) Residential ultra-low-flush toilet replacement programs.
 - (2) A schedule of implementation for all water demand management measures proposed or described in the plan.
 - (3) A description of the methods, if any, that the supplier will use to evaluate the effectiveness of water demand management measures implemented or described under the plan.

- (4) An estimate, if available, of existing conservation savings on water use within the supplier's service area, and the effect of the savings on the supplier's ability to further reduce demand.
- (g) An evaluation of each water demand management measure listed in paragraph (1) of subdivision (f) that is not currently being implemented or scheduled for implementation. In the course of the evaluation, first consideration shall be given to water demand management measures, or combination of measures, that offer lower incremental costs than expanded or additional water supplies. This evaluation shall do all of the following:
 - (1) Take into account economic and noneconomic factors, including environmental, social, health, customer impact, and technological factors.
 - (2) Include a cost-benefit analysis, identifying total benefits and total costs.
 - (3) Include a description of funding available to implement any planned water supply project that would provide water at a higher unit cost.
 - (4) Include a description of the water supplier's legal authority to implement the measure and efforts to work with other relevant agencies to ensure the implementation of the measure and to share the cost of implementation.
- (h) Include a description of all water supply projects and water supply programs that may be undertaken by the urban water supplier to meet the total projected water use as established pursuant to subdivision (a) of Section 10635. The urban water supplier shall include a detailed description of expected future projects and programs, other than the demand management programs identified pursuant to paragraph (1) of subdivision (f), that the urban water supplier may implement to increase the amount of the water supply available to the urban water supplier in average, single-dry, and multiple-dry water years. The description shall identify specific projects and include a description of the increase in water supply that is expected to be available from each project. The description shall include an estimate with regard to the implementation timeline for each project or program.
- (i) Describe the opportunities for development of desalinated water, including, but not limited to, ocean water, brackish water, and groundwater, as a long-term supply.
- (j) Urban water suppliers that are members of the California Urban Water Conservation Council and submit annual reports to that council.

- in accordance with the "Memorandum of Understanding Regarding Urban Water Conservation in California," dated September 1991, may submit the annual reports identifying water demand management measures currently being implemented, or scheduled for implementation, to satisfy the requirements of subdivisions (f) and (g).
- (k) Urban water suppliers that rely upon a wholesale agency for a source of water, shall provide the wholesale agency with water use projections from that agency for that source of water in five-year increments to 20 years or as far as data is available. The wholesale agency shall provide information to the urban water supplier for inclusion in the urban water supplier's plan that identifies and quantifies, to the extent practicable, the existing and planned sources of water as required by subdivision (b), available from the wholesale agency to the urban water supplier over the same five-year increments, and during various water-year types in accordance with subdivision (c). An urban water supplier may rely upon water supply information provided by the wholesale agency in fulfilling the plan informational requirements of subdivisions (b) and (c), including, but not limited to, ocean water, brackish water, and groundwater, as a long-term supply.
- 10631.5. The department shall take into consideration whether the urban water supplier is implementing or scheduled for implementation, the water demand management activities that the urban water supplier identified in its urban water management plan, pursuant to Section 10631, in evaluating applications for grants and loans made available pursuant to Section 79163. The urban water supplier may submit to the department copies of its annual reports and other relevant documents to assist the department in determining whether the urban water supplier is implementing or scheduling the implementation of water demand management activities.

10632. The plan shall provide an urban water shortage contingency analysis which includes each of the following elements which are within the authority of the urban water supplier:

- (a) Stages of action to be undertaken by the urban water supplier in response to water supply shortages, including up to a 50 percent reduction in water supply, and an outline of specific water supply conditions which are applicable to each stage.
- (b) An estimate of the minimum water supply available during each of the next three water years based on the driest three-year historic sequence for the agency's water supply.
- (c) Actions to be undertaken by the urban water supplier to prepare for, and implement during, a catastrophic interruption of water supplies including,

- but not limited to, a regional power outage, an earthquake, or other disaster.
- (d) Additional, mandatory prohibitions against specific water use practices during water shortages, including, but not limited to, prohibiting the use of potable water for street cleaning.
- (e) Consumption reduction methods in the most restrictive stages. Each urban water supplier may use any type of consumption reduction methods in its water shortage contingency analysis that would reduce water use, are appropriate for its area, and have the ability to achieve a water use reduction consistent with up to a 50 percent reduction in water supply.
- (f) Penalties or charges for excessive use, where applicable.
- (g) An analysis of the impacts of each of the actions and conditions described in subdivisions (a) to (f), inclusive, on the revenues and expenditures of the urban water supplier, and proposed measures to overcome those impacts, such as the development of reserves and rate adjustments.
- (h) A draft water shortage contingency resolution or ordinance.
- A mechanism for determining actual reductions in water use pursuant to the urban water shortage contingency analysis.

10633. The plan shall provide, to the extent available, information on recycled water and its potential for use as a water source in the service area of the urban water supplier. The preparation of the plan shall be coordinated with local water, wastewater, groundwater, and planning agencies that operate within the supplier's service area, and shall include all of the following:

- (a) A description of the wastewater collection and treatment systems in the supplier's service area, including a quantification of the amount of wastewater collected and treated and the methods of wastewater disposal.
- (b) A description of the quantity of treated wastewater that meets recycled water standards, is being discharged, and is otherwise available for use in a recycled water project.
- (c) A description of the recycled water currently being used in the supplier's service area, including, but not limited to, the type, place, and quantity of use.

- (d) A description and quantification of the potential uses of recycled water, including, but not limited to, agricultural irrigation, landscape irrigation, wildlife habitatienhancement, wetlands, industrial reuse, groundwater recharge, and other appropriate uses, and a determination with regard to the technical and economic feasibility of serving those uses.
- (e) The projected use of recycled water within the supplier's service area at the end of 5, 10, 15, and 20 years, and a description of the actual use of recycled water in comparison to uses previously projected pursuant to this subdivision.
- (f) A description of actions, including financial incentives, which may be taken to encourage the use of recycled water, and the projected results of these actions in terms of acre-feet of recycled water used per year.
- (g) A plan for optimizing the use of recycled water in the supplier's service area, including actions to facilitate the installation of dual distribution systems, to promote recirculating uses, to facilitate the increased use of treated wastewater that meets recycled water standards, and to overcome any obstacles to achieving that increased use.

10634. The plan shall include information, to the extent practicable, relating to the quality of existing sources of water available to the supplier over the same five-year increments as described in subdivision (a) of Section 10631, and the manner in which water quality affects water management strategies and supply reliability.

Article 2.5 Water Service Reliabilit v

10635.

(a) Every urban water supplier shall include, as part of its urban water management plan, an assessment of the reliability of its water service to its customers during normal, dry, and multiple dry water years. This water supply and demand assessment shall compare the total water supply sources available to the water supplier with the total projected water use over the next 20 years, in five-year increments, for a normal water year, a single dry water year, and multiple dry water years. The water service reliability assessment shall be based upon the information compiled pursuant to Section 10631, including available data from state, regional, or local agency population projections within the service area of the urban water supplier.

- (b) The urban water supplier shall provide that portion of its urban water management plan prepared pursuant to this article to any city or county within which it provides water supplies no later than 60 days after the submission of its urban water management plan.
- (c) Nothing in this article is intended to create a right or entitlement to water service or any specific level of water service.
- (d) Nothing in this article is intended to change existing law concerning an urban water supplier's obligation to provide water service to its existing customers or to any potential future customers.

Articl 3. Adoption and Implementation of Plans

1-0-640. Every urban water supplier required to prepare a plan pursuant to this part shall prepare its plan pursuant to Article 2 (commencing with Section 10-630).

The supplier shall likewise periodically review the plan as required by Section 10-621, and any amendments or changes required as a result of that review shall be adopted pursuant to this article.

10641. An urban water supplier required to prepare a plan may consult with, and obtain comments from, any public agency or state agency or any person who has special expertise with respect to water demand management methods and techniques.

10642. Each urban water supplier shall encourage the active involvement of diverse social, cultural, and economic elements of the population within the service area prior to and during the preparation of the plan. Prior to adopting a plan, the urban water supplier shall make the plan available for public inspection and shall hold a public hearing thereon. Prior to the hearing, notice of the time and place of hearing shall be published within the jurisdiction of the publicly owned water supplier pursuant to Section 6066 of the Government Code. The urban water supplier shall provide notice of the time and place of hearing to any city or county within which the supplier provides water supplies. A privately owned water supplier shall provide an equivalent notice within its service area. After the hearing, the plan shall be adopted as prepared or as modified after the hearing.

10843. An urban water supplier shall implement its plan adopted pursuant to this chapter in accordance with the schedule set forth in its plan.

10844.

(a) An urban water supplier shall file with the department and any city or county within which the supplier provides water supplies a copy of its plan no later than 30 days after adoption. Copies of amendments or changes to the

- plans shall be filed with the department and any city or county within which the supplier provides water supplies within 30 days after adoption.
- (b) The department shall prepare and submit to the Legislature, on or before December 31, in the years ending in six and one, a report summarizing the status of the plans adopted pursuant to this part. The report prepared by the department shall identify the outstanding elements of the individual plans. The department shall provide a copy of the report to each urban water supplier that has filed its plan with the department. The department shall also prepare reports and provide data for any legislative hearings designed to consider the effectiveness of plans submitted pursuant to this part.

10645. Not later than 30 days after filing a copy of its plan with the department, the urban water supplier and the department shall make the plan available for public review during normal business hours.

CHAPTER 4. MISCELLANEOUS PROVISIONS

10650. Any actions or proceedings to attack, review, set aside, void, or annul the acts or decisions of an urban water supplier on the grounds of noncompliance with this part shall be commenced as follows:

- (a) An action or proceeding alleging failure to adopt a plan shall be commenced within 18 months after that adoption is required by this part.
- (b) Any action or proceeding alleging that a plan, or action taken pursuant to the plan, does not comply with this part shall be commenced within 90 days after filing of the plan or a mendment thereto pursuant to Section 10644 or the taking of that action.
- 10651. In any action or proceeding to attack, review, set aside, void, or annul a plan, or an action taken pursuant to the plan by an urban water supplier on the grounds of noncompliance with this part, the inquiry shall extend only to whether there was a prejudicial abuse of discretion. Abuse of discretion is established if the supplier has not proceeded in a manner required by law or if the action by the water supplier is not supported by substantial evidence.
- 10652. The California Environmental Quality Act (Division 13 (commencing with Section 21000) of the Public Resources Code) does not apply to the preparation and adoption of plans pursuant to this part or to the implementation of actions taken pursuant to Section 10632. Nothing in this part shall be interpreted as exempting from the California Environmental Quality Act any project that would significantly affect water supplies for fish and wildlife, or any project for implementation of the plan, other than projects implementing Section 10632, or any project for expanded or additional water supplies.

10653. The adoption of a plan shall satisfy any requirements of state law, regulation, or order, including those of the State Water Resources Control Board and the Public Utilities Commission, for the preparation of water management plans or conservation plans; provided, that if the State Water Resources Control Board or the Public Utilities Commission requires additional information concerning water conservation to implement its existing authority, nothing in this part shall be deemed to limit the board or the commission in obtaining that information. The requirements of this part shall be satisfied by any urban water demand management plan prepared to meet federal laws or regulations after the effective date of this part, and which substantially meets the requirements of this part, or by any existing urban water management plan which includes the contents of a plan required under this part.

10654. An urban water supplier may recover in its rates the costs incurred in preparing its plan and implementing the reasonable water conservation measures included in the plan. Any best water management practice that is included in the plan that is identified in the "Wermorandum of Understanding Regarding Urban Water Conservation in California" is deemed to be reasonable for the purposes of this section.

10655. If any provision of this part or the application thereof to any person or circumstances is held invalid, that invalidity shall not affect other provisions or applications of this part which can be given effect without the invalid provision or application thereof, and to this end the provisions of this part are severable.

10656. An urban water supplier that does not prepare, adopt, and submit its urban water management plan to the department in accordance with this part, is ineligible to receive funding pursuant to Division 24 (commencing with Section 78500) or Division 26 (commencing with Section 79000), or receive drought assistance from the state until the urban water management plan is submitted pursuant to this article.

10857.

- (a) The department shall take into consideration whether the urban water supplier has submitted an updated urban water management plan that is consistent with Section 10631, as amended by the act that adds this section, in determining whether the urban water supplier is eligible for funds made available pursuant to any program administered by the department.
- (b) This section shall remain in effect only until January 1, 2006, and as of that date is repealed, unless a later enacted statute, that is enacted before January 1, 2006, deletes or extends that date.

Appendix B

2005 Urban Water Management Plan Checklist Form

Water Code	Location in	house to Asistone	Location
Section	Guide	tems to Address	in Plan
		Participate in area uvide, regional, uvatershed or basin uvide	
10020 (d)(1)	Page 2	urban water management planning	Page 1-3
		Describe the coordination of the plan preparation with other	Page 1-2-1
10020 (d)(2)	Page 2	appropriate agencies in the area and anticipated benefits	3
		Describe how water management tooks and/or options to	Page ES-1
10020 (f)	Page 2	maximize resources & minimize need to import water	ES-7
		Update plan every five years on or before December 31, in	
10021 (a)	Page 4	years ending in five and zero	Page 1-1
		Notify any city or county within service area of UWWP of plan	
10021 (6)	Page 4	review & revision	Page 1-3
		Consult and obtain comments from cities and counties within	
	Page 4	service area	Page 1-2
		Provide current and projected population for svater service area	
10031 (a)	Page 8	in 5-year in crements to 20 or 25 years	Page 2-3
	Page 8	Identify source of population data	Page 2-3
		Describe climate characteristics that affect water management	Page 2-1-2
	Page 8		2
		Describe other demographic factors that affect water	Page 2-2-2
	Page 8	ma na gement	3
10031 (6)	Page 10	Identify existing and planned water supply sources	Page 3-2
		Provide current water supply quantities in 5-year increments to	
	Page 10	20 or 25 years	Page4-5
		Provide planned water supply quantities in 5-year increments to	
	Page 10	20 or 25 years	Page4-5
		Attach coloy of any groundwater management plans adopted,	
		including plans adopted pursuant to Part 2.75 or any other	
		specific authorization for groundwater management	
10031 (6)(1)	Page 12		N/A
		A description of any groundwater basins or basin from which the	
10031 (6)(2)	Page 12	urban water supplier pumps groundwater	N/A
	l	If the groundwater basin is adjudicated attach a copy of the	
	Page 12	arder ar decree	N/A
	l	For basins that are not adjudicated, state whether basins are in	
	Page 12	overdraft	N/A
		If basin is in overdraft or grojected to be in overdraft describe	
	Page 12	plan to eliminate overdraft	N/A
	Page 12	Quantify legal pumping amounts from basin	Page3-5
47.5 6 4 7 L VA		Detailed description and analysis of location, amount, and	
10031 (6)(3)	Page 12	sufficiency of water pumped for past five years	Page3-8
		Detailed description and analysis of location, amount, and	
47.554 ZUVIV		sufficiency for 20 or 25 year projection of water to be pumped	
10031 (6)(4)	Page 12	N. 2. 30 - 40 - 12 032 12 12 12 13 14 15 15 15 15 15 15 15	Page 3-7
47.554 J. V.45	December 1	Describe the reliability of the water supply and vulnerability to	Page4-5
10031 (0)(1)	Page 14	seasonal or climatic shortage for normal water year	
47894 7-VOV		Describe the reliability of the water supply and vulnerability to	Page4-5
10031 (0)(2)	Page 14	seasonal or climatic shortage for single-dry water year	
47824 /- VO	Danie del	Describe the reliability of the water supply and vulnerability to	ا میں۔۔۔ا
10031 (0)(3)	Page 14	seasonal or climatic shortage for multiple-dry water years	Page 4-8
47.8 0 # Z-N		Describe the reliability of the water supply due to seasonal or	N/A
10031 (c)	Page 14	climatic shortages	

	Dana del	Describe the vulnerability of the water supply to seasonal or	N/A
	Page 14	climatic shortages	
		Participate in area wide, regional, watershed or basin wide	N/A
	Page 14	urban water management planning	
48884 515		Describe apportunities for exchanges or avater transfers on a	
10031 (d)	Page 10	short termor long term basis	Page 3-0
10031 (e)(1-3)	Page 18	Identify and quantify past water use by sector	Page 2-8
	Page 18	Identify and quantify current water use by sector	Page 2-8
		Identify and quantify grojected water use by sector in five-year	l
	Page 18	in ore ments to 20 or 25 years	Page 2-8
		Identify and quantify past, current, and projected water use over	Page 2-0
	Page 20	five-year increments by sales to other agencies to 20 or 25 years	and 2-8
		Identify and quantify past, current, and projected water use over	
		five-year increments by additional water uses and losses to 20	
	Page 20	years	N/A
		See (i)	Aggendix
10031 (f)	Page 24		F
		See (j)	Appendix
10031 (g)	Page 40		F
197		Description of water supply projects and water supply programs	
		that may be undertaken to meet total grojected water use with a	Page 8-5-8
10031 (h)	Page 42	timeline for each graject	12
	1 - 3 - 1 -	Quantity each proposed project's normal-year supply, single dry-	Page 4-5-4
		year supply, and multi-dry year supply	8
		Describe a goartunities for development of desalinated water	-
10031 (i)	Page 44	(a cean, brackish water)	Page 3-0
		Provide annual report from CUWCC identifying water demand	
		management measures being implemented or scheduled for	Appendix
		implementation to satisfy requirements(f) and (g)	F
10031 ()	Page 22	,,	
	1 - 3	Provide wholesale agency with water use projections for that	
10031 (k)	Page 40	source of water in five-year in ore ments to 20 or 25 years	N/A
	1 - 3	Wholes aler provided information identifying and quantifying	
		existing and glanned sources of water available to sugglier over	
		five-year increments to 20 or 25 years	
	Page 40		N/A
		Information from who less lendescribing reliability of who less le	
		supplies and a mount to be delivered during normal, single-dry,	
		and multiple-dry years, including factors resulting in	
		inconsistency and information or plans to supplement or replace	3125
	Page 40	water sources that are not reliable	N/A
47504 5		Include 2003-2004 or 2005 Annual Report submitted to CUWCC	Appendix
10031.5	Page 48	and CUWCC coverage report	F
		Provide an urban water shortage contingency plan analysis with	Page 4-7-4
40000 (-)	0.5.50	stages of action to be taken in response to a water supply	ั้ง
10032 (a)	Page 50	shortage	D 4.0
	Page 50	Provide water supply conditions for each stage	Page 4-8
	Page 50	Provide in plan a 50% supply shortage	Page 4-7
		Estimate the minimum water supply available for each of the	
40000 (5)		next three years based on the driest three-year historical	
10032 (6)	Page 52	sequence by source	Page 4-7

		Provide a catastrophic supply interruption plan for non-drought	
		related events looking at vulnera bility of each source, delivery	
		and distribution systems and actions to minimize impacts of	
10031 (c)	Page 54	supply interruption	Page 4-0
•		List mandatory prohibitions againsts pecific water use practices	
		during water shortages and stage when they become mandatory	
10032 (4)	Page 50		Page 4-8
	1 - 3	List the consumption reduction methods the water supplier will	
		use to reduce water use in the most restrictive stages with up to	
10032 (e)	Page 50	a 50% reduction	Page 4-8
10032 (f)	Page 50	List excessive use charges or penalties for excessive use	Page 4-8
10032 (g)	Page 58	Describe how actions and conditions impact revenues	Page 4-8
16032 (g)	Page 58	Describe how action and conditions impact expenditures	
	Lageno		Page 4-8
	D 50	Describe measures to overcome the revenue and expenditure	
	Page 58	impa ets	Page 4-8
		Provide a draftWater Shortage Contingency resolution or	Appendix
10032 (h)	Page00	ardinance	E
10032 (i)	Page00	Describe mechanisms to determine actual reductions	Page 4-8
		Identify color dination of the recycled avater plan with other	
10033	Page 02	agencies	Page 8-10
		Describe wastewater collection and treatment systems in	Page 8-1-8
		supplier's service area including a mount collected and treated	I
10033 (a)	Page 04	and quantify volumes	3
•		Describe methods of wastewater disposal and treatment levels	
		and quantify amount meeting recycled water standards	
10033 (6)	Page 84		N/A
		Describe current uses of recycled aviater, including type, glace	Page 8-4-8
10033 (c)	Page 04	and quantities	
	1 - 3	Describe and quantify potential uses of recycled water and	<u> </u>
10033 (d)	Page00	explain technical and economic feasibility	Page 8-8
	- I agust	Describe projected use of recycled water in surface area at 5-	
10033 (e)	Page00	year intervals to 20 or 25 years	Page 8-8
10000 (e)	ragevo	Compare UW/MP 2000 gro jections with UW/MP 2005 actual use	
	D.00.00	Compare ova Mir Zudu più jecui il saviui ova Mir Zudo a ciu ai use	Page8-8
	Page00	Domesika a stig on that prints had been to accompany on the	
47.000 665		Describe actions that might be taken to encourage recycled	
10033 (f)	Page00	water use and grojected results	Page8-8
		Provide recycled water use optimization plan that includes	
10033 (g)	Page00	a ctions to facilitate the use of recycled water	Page8-0
		Analyze and describe how water quality affects water	
		management strategies and supply reliability for each source of	
10034	Page 88	water	Page 5-4
		Compare projected normal water supply to projected normal	
		water use over the next 20 or 25 years, in five-year increments	
10035 (a)	Page 70-74		Page 4-5
		Compare projected single-dry year supply to projected single-dry	
		year water use over the next 20 or 25 years, in 5-year	
	Page 70-74	in ore ments	Page4-5
	<u> </u>	Compare grojected multiple-dry year suggly to projected multiple	
		dry year demand over the next 20 to 25 years, in 5-year	Page 4-8-4
		in ore ments (for following five year periods: 2008-2010, 2013-	7
	Page 70-74	2015, 2018-2020, 2023-2025, 2028-2030)	·
	1. 38 - 10-1-T	1	

		Provide Water Service Relia bility section of UWWP to cities and	
		counties within which it provides water supplies within 80 days of	
10035 (6)	Page 74	UWNIP submission to DWR	N/A
		Attach colgy of adopted resolution to UWWP	Appendix
10042	Page 78		C
		Encourage involvement of social, cultural and economic	Appendix
	Page 78	community groups	C
		Plan available for public inspection	Appendix
	Page 78		C
		Provide groof of public hearing	Appendix
	Page 78		C
		Provided meeting notice to any city or county it supplies water	Appendix
	Page 78	within	C
		Review recycled water plan in 2000 UW/MP and discuss whether	
10043	Page 78	it is being implemented as planned	Page8-0
		Discuss whether BMPs in CUWCC BMP Annual Reports	
	Page 78	submitted in 2000 UW/MP were implemented as planned	Page 0-2
		Provide 2005 UW NP to DWR and cities and counties within	
10044	Page 78	supplier area within 30 days of adoption	N/A
		Provide documentation showing where plan will be available for	
		public review during normal business hours 30 days after	Appendix
10045	Page 78	su bmittal to DWR	C

Appendix C

Notice of Public Hearing and Resolution for UWMP Adoption

LEGAL NOTICE

Notice of Public Hearing

Central and West Besin Municipal Water Districts

PLEASE TAKE NOTICE that the Board of Directors of Central and West Busin Municipal Water Districts will conduct a Public Hearing on December 19, 2005 at the hours of 11:00 a.m. and 1:00 p.m., respectfully; or as soon thereafter as the matter can be heard, in the board room of the District's office located at 17140 S. Carson, California to Avolon Blvd. consider adoption of its 2005 Urban Water Management Plans. This planning document assesses the Districts' water resources, demands, and strategies over the next 25 veors, as a requirement set forth by the State Department of Water Resources. The Final Oracl 2005 Urban Water Management Plan can be found on Districts' website the OT www.westhosis.org and www.centralbasin.org or a copy can be requested from the Districts for review. Interested parties are invited to present oral or written comments.

Dated November 30, 2005

Chariene Jenson Secretary

Publish: December 5, 12, 2005

Whittier Daily News

Ad No.

Daily Breeze

DE 42-21 Nation of Public Residue

Coursel and West Basic.

PLEASE TAKE NOTICE that the Board of Directors of Central and West, Essia Macampel Value Districts will account the Public bearing on Descenter 19, 2005 at the house of 11,000 a.m. and 1,000 p.m., espacifully; or as soon thereafter as the footest can in beard in the board moon of the Bistrict's office located at 17140 S. Avglor Bivd. Carson, California to consider adeption of its 2005 Urban Water Management Piace. This planning document essays the Districts' water cost areas, demands, and strategies over the next 25 years, as a requirement sectors by the State Department of Water Rissources. The Pinal Braft 2005 Urban Water Management Pian can be fund on the Districts' without at his parties of a copy can be requested from the Districts of a copy can be requested newtest are invited to present out or written account to Districts.

Dated Nevember 30, 2015

Charjana Japasan Senjetany

POL: December 5, 12, 2008.

CERTIFICATION

State of California)	
County of Los Angeles)	88
Central Basin Municipal)	
Water District)	

I, Charlene Jensen, Board Secretary of Central Basin Municipal Water District and of the Board of Directors thereof, do hereby certify that the foregoing is a full, true and correct copy of Resolution No. 12-05-71 "A RESOLUTION OF THE BOARD OF DIRECTORS OF THE CENTRAL BASIN MUNICIPAL WATER DISTRICT APPROVING THE 2005 URBAN WATER MANAGEMENT PLAN", which was adopted at a meeting held on December 19, 2005 by the Board of Directors of the Central Basin Municipal Water District.

Dated: December 20, 2005.

Charene T. Jensen

Board Secretary, Central Basic Municipal Water District and to the Board of Directors thereof

I/lusers/charlene/certfycbi

RESOLUTION NO. 12-05-716

A RESOLUTION OF THE BOARD OF DIRECTORS OF CENTRAL BASIN MUNICIPAL WATER DISTRICT APPROVING THE 2005 URBAN WATER MANAGEMENT PLAN

BE IT RESOLVED, by the BOARD OF DIRECTORS that the Board of Girectors hereby adopt and sign a Resolution approving the 2005 Urban Water Management.

Plan, and

BE IT RESOLVED, that the Central Basin Municipal Water District nereby agrees and further authorizes that the aforementioned document complies with all applicable requirements set forth in the California Urban Water Management Planning Act of 1983, as amended, and

BE I**T FURTHER RESOLVED,** that the President of the Board of Directors of the Central Basin Municipal Water District is hereby authorized to sign the 2005 Urban Water Management Plan.

PASSED, APPROVED, AND ADOPTED on the 19+h ____ day.

December 2005.

President

ATTEST.

Scoretary

(SEAL)

G:\director\resos\cb716

Appendix D

Notice of Preparation / Draft 2005 UWMP



Central Basin Municipal Water District

17(49 S. Avainn Blvd • Suite 210 • Carson, CA 90746-1256 relephone 310-217-2222 • fox 349-247-2414

July 8, 2005

To Whom It May Concern:

This letter serves as notification that the Central Basin Municipal Water District is correctly preparing a 2005 update of its Jrban Water Management Plan, pursuant to the Urban Water Management Planning Act (Act) of the California Water Code. The Act requires urban water suppliers to update their Urban Water Management Plans and submit a complete plan to the California Department of Water Resources every five years.

A craft of Central Basin's Plan is currently available for review and comments. A Final Craft will be available for review prior to the scheduled public hearing in October 2005.

Please contact us if you would like to receive a draft Plan. If you would like more information or have any questions, please contact Harvey De La Torre at (310) 660-6233 or via email at trainey: @wcbwaten.org.

Thank you,

Art Aguilar

Co-Ceneral Manager

Rich Nagel


Co-General Manager

CHRONO FILE

Arr Aguilae Co-Goord Manager Richard Nagel Ce-General Manager

(A) Herrico





June 29, 2005

Door Central/West Basin Customer Agencies:

2005 Urban Water Management Plan

As you are aware, all California agencies providing water to more than 3,000 customers or supplying more than 3,000 acre-feet of water a year are required to update their Urban Water Management Plans (UWMP) every five years, according to California Water Code Section 10621(a). Central Basin MWD (CBMWD) and West Rasin MWD (WBMWD) hosted its 2005 Urban Water Management Plan workshop with the Metropolitan Water District of Southern California and the California Urban Water Conservation Council on June 28 2005.

Enclosed you will find the District's DRAFT 2005 LWMP, which will assist you in updating your agency's JWMP. We will be meeting with each agency to discuss our Plan and answer any cuestions you may have throughout the months of July and August. Staff will be contacting you soon to schedule a date and time. The District anticipates completing its FINAL UWMP by September and taking it to the Board for adoption in Octobor. All UWMPs are due to the Department of Water Resources by December 31, 2005.

If you have any questions, please feel free to contact Harvey De La Torre at (310) 660-6233 or Leighanne Reeser at (310) 660-6225.

Sincerely,

Art Aguilar

Co-General Manager

Rich Nagel

Co-General Manager

educanos

Enclosures

Appendix E

Water Shortage Contingency Plan Resolution

—-DRAFT——

Resolution No.	

A RESOLUTION OF THE BOARD OF DIRECTORS OF
THE CENTRAL BASIN MUNCIPAL WATER DISTRICT FINDING THE
EXISTENCE OF A WATER SHORTAGE,
ORDERING THE IMPLEMENTATION OF STAGE __ OF
THE WATER SHORTAGE CONTINGENCY PLAN

WHEREAS, the Central Basin Municipal Water District (District), a member agency to Metropolitan Water District of Southern California (MWD), has implemented a mandatory reduction program; and

WHEREAS, the Board of Directors has established Stages of Action contingent upon the MWD Water Surplus and Drought Management (WSDM) Plan, which provides for stages of action and an allocation methodology; and

WHEREAS, the WSDM Plan allocation methodology has yet to be determined and the District has established and will follow the following stages of action:

- a) Minimum Shortage Stage: Request a voluntary effort among the District customers to reduce imported water deliveries. Fursue an aggressive Public Awareness Campaign to encourage residents and industries to reduce their usage of water.
- b) Moderate Shortage Stage: In addition to the Minimum Shortage Stage actions, the District will work with its customer agencies to promote and adopt waste water prohibition and ordinances to discourage unnecessary water usage.
- c) Severe Shortage Stage: In addition to the Minimum and Moderate Shortage Stage actions, the District will seek to adopt a rate structure that penalized increased water usage among its customer agencies.
- d) Extreme Water Shortage Stage: In addition to the Minimum, Moderate, and Severe Shortage Stage actions, the District will call for the discontinuance of imported water based upon an allocation methodologysimilar to MWD for each of its customer agencies; and

WHEREAS, the Board of Directors may; upon finding that a water shortage exists, order implementation of a plan which it deems appropriate to address such water shortage and shall establish the Stage if action that it is implementing.

NOW, THEREFORE, BE IT RESOLVED BY THE BOARD OF DIRECTORS
OF THE CENTRAL BASIN MUNICIPAL WATER DISTRICT AS FOLLOWS:

---DRAFT---

1.	•	e set forth, the Board of Directors hereby finds and e exists in the Central Basin Water District service area.
2.	That the Board of Directors here Contingency Plan,	by orders implementation of the Water Shortage _Stage, as set forth above.
3.	That reasonable action shall be tagencies.	aken to ensure compliance by the District's customer
	OREGOING RESOLUTION is a 1 Basin Municipal Water District	approxed and adopted by the Board of Directors of the this day of, 20
		PRESIDENT, CENTRAL BASIN MWD
ATTE	ST:	
BOAR	D SECRETARY, CENTRAL BA	ASIN MWD

Appendix F

Best Management Practices Report 2003-2004

BMP 03: System Water Au	dits, Leak Detection and	Repair
Reporting Unit: Central Basin MWD	BMP Form Status: 100% Complete	Year: 2003
A. Implementation		
 Has your agency completed a preporting year? 	pre-screening system audit for this	по
If YES, enter the values (AF/Ye percent of total production:	ar) used to calculate verifiable use a	ıs a
 a. Determine metered sales 	s (AF)	
b. Determine other system	verifiable uses (AF)	
 Determine total supply in 	to the system (AF)	
	e, if (Metered Sales + Other oply is < 0.9 then a full-scale	0.00
Does your agency keep necess used to calculate verifiable uses a	ary data on file to verify the values is a percent of total production?	по
4. Did your agency complete a full year?	-scale audit during this report	no
Does your agency maintain in-h the completed AWWA audit works		no
Does your agency operate a sy	stem leak datection program?	no
a. If yes, describe the leak	detection program:	
B. Survey Data		
1. Total number of miles of distribu	ution system line.	0
2. Number of miles of distribution	system line surveyed.	D
C. System Audit / Leak Detect	ion Program Expenditures	
	This Year I	Next Year
 Budgeted Expenditures 	0	0
2. Actual Expenditures	0	
D. "At Least As Effective As"		
Is your AGENCY implementing varient of this BMP?	an "at loast as effective as"	No
	detail how your implementation of the hy you consider it to be "at least as a	
E. Comments		
do however provide suppor We have provided them wit	do not actually own potable water pip t to our water retailers as stated in B h requested information on how to d action. We do have manuals provide	MP 10. conduct

BMP 07: Public Information Programs

Reporting Unit: BMP Form Status: Year: Central Basin MWD 100% Complete 2003

A. Implementation

1. Does your agency maintain an active public information program to promote and educate customers about water conservation?

yes

a. If YES, describe the program and how it's organized.

The Public Information Program consists of a variety of programs and practices that are used to educate the public about water conservation. Conservation literature is provided to the public at the various one-day ultra-low-flush (ULF) toilet programs, and at community events. A quarterly newsletter is provided to approximately 20,000 residents. Information is provided at the quarterly Public Information Committee (PIC) meeting, and at the annual "Water Harvest" festival. Information is also provided at various speaking engagements, the web site, and on the telephone. Opportunities are sought to educate the public about the importance of water conservation. Marketing is also conducted to promote the District's rebate programs.

Indicate which and how many of the following activities are included in your public information program.

Public Information Program Activity	Yes/No	Number of Events
a. Paid Advertising	yes	21
b. Public Service Announcement	yes	1
c, Bill Inserts / Newsletters / Brochures	yes	2
 d. Bill showing water usage in comparison to previous year's usage 	по	
e. Demonstration Gardens	по	
f, Special Events, Media Events	yes	5
g. Speaker's Bureau	yes	5
 h. Program to coordinate with other government agencies, industry and public interest groups and media 	yes	

B. Conservation Information Program Expenditures

	This Year	Next Year
1. Budgeted Expenditures	174817	168000
2. Actual Expenditures	80000	

C. "At Least As Effective As"

Is your AGENCY implementing an "at least as effective as"
 No variant of this BMP?

a. If YES, please explain in detail how your implementation of this BMP differs from Exhibit 1 and why you consider it to be 'at least as effective as."

D. Comments

BMP 08: School Education Programs

Reporting Unit: BMP Form Status: Year:
Central Basin MWD 100% Complete 2003

A. Implementation

Has your agency implemented a school information program to yes promote water conservation?

Please provide information on your school programs (by grada level):

Grade	Are grade- appropriate materials distributed?	presentations		No. of teachers' workshops
Grades K-3rd	yes	7	190	0
Grades 4th-6th	yes	24	830	0
Grades 7th-8th	yes	3	105	0
High School	na	0	0	0
Did your Agency's mater requirements?	ials meet state i	education frame	work	yes
4. When did your Agency b	9/10/1995			

B. School Education Program Expenditures

	This Year	Next Year
1. Budgeted Expenditures	49737	88208
2. Actual Expenditures	20000	

C. "At Least As Effective As"

Is your AGENCY implementing an 'at least as effective as' variant of this BMP?

a. If YES, please explain in detail how your implementation of this BMP differs from Exhibit 1 and why you consider it to be "at least as effective as."

D. Comments

No

BMP 10: Wholesale Agency Assistance Programs

Reporting Unit: Central Basin MWD BMP Form Status: 100% Complete

Year: 2003

A. Implementation

1. Financial Support by BMP

ВМР	Financial Incentives Offered?		Amount Awarded	BMP	Financial Incentives Offered?		Amount Awarded
1	No			8	yes	49737	20000
2	No			9	yes	5500	5500
3	No			10	yes	0	0
4	No			11	No	0	0
5	yes	1500000	1500000	12	yes	65000	65000
6	yes	15000	15000	13	No	0	0
7	yes	174817	174817	14	yes	350500	350000

2. Technical Support

a. Has your agency conducted or funded workshops addressing CUWCC procedures for calculating program savings, costs and cost-effectiveness?	No
b. Has your agency conducted or funded workshops addressing retail agencies' BMP implementation reporting requirements?	No
 Has your agency conducted or funded workshops addressing: 	
1) ULFT replacement	No
2) Residential retrofits	No
3) Commercial, industrial, and institutional surveys	No
4) Residential and large turf irrigation	No
Conservation-related rates and pricing	No

3. Staff Resources by BMP

ВМР	Qualified Staff Available for BMP?	No. FTE Staff Assigned to BMP	ВМР	Qualified Staff Available for BMP?	No. FTE Staff Assigned to BMP
1	yes	1	8	yes	1
2	yes	1	9	yes	1
3	yes	1	10	yes	1
4	yes	t	11	yes	1
5	yes	1	12	yes	1
6	yes	ť	13	yes	1
7	yes	1	14	yes	1

4. Regional Programs by BMP

вмР	Implementation/ Management Program?	ВМР	Implementation Management Program?	
1	Na	8	yes	
2	No	9	yes	
3	No	10	yes	
4	No	11	yes	
5	No	12	yes	
6	yes	13	yes	
7	yes	14	yes	

B. Wholesale Agency Assistance Program Expenditures

This Year Next Year 720254 720254

2. Actual Expenditures 660254

C. "At Least As Effective As"

Budgeted Expenditures

 Is your AGENCY implementing an "at least as effective as" variant of this BMP? No

a. If YES, please explain in detail how your implementation of this BMP differs from Exhibit 1 and why you consider it to be "at least as effective as."

In reference to BMP 5, the District spends \$1.5 million on O&M for its recycled water system. This system benefits large landscape customers by utilizing recycled water instead of imported or potable water. A1 of BMP 5 includes funding for recycled water operations and maintenance. Recycled water is 100% water conservation.

D. Comments

BMP #9 - Central Basin participates in MWD's region-wide Cll. MWD pays vendor to implement and market program on behalf of the Member Agencies. Central Basin budgeted \$5,000 to help market the program. The District has moved its recycled water budget dollars from BMP #8 into BMP #5 - Large Landscape. It is more appropriate in this BMP than in prior reporting in BMP 9. BMP #6 - Central Basin receives a \$110 rebate incentive from MWD. Central Basin budgets an additional \$15,000 for marketing the program. (\$15 per rebate x 1,000 rebates)

BMP 11: Conservation Pricing

Reporting Unit: Central Basin MWD

BMP Form Status: 100% Complete

Year: 2003

A. Implementation

Rate Structure Data Volumetric Rates for Water Service by Customer Class

- 1. Residential
- a. Water Rate Structure

Uniform

Sewer Rate Structure

Service Not Provided

c. Total Revenue from Volumetric Rates \$34686195.84

d. Total Revenue from Non-Volumetric

Charges, Fees and other Revenue

\$4556948.45

Sources

- 2. Commercial
- a. Water Rate Structure
- Sewer Rate Structure
- c. Total Revenue from Volumetric Rates \$
- d. Total Revenue from Non-Volumetric

Charges, Fees and other Revenue 3

Sources

- 3. Industrial
- a Water Rate Structure.
- b. Sewer Rate Structure
- c. Total Revenue from Volumetric Rates \$
- d. Total Revenue from Non-Volumetric

Charges, Fees and other Revenue

Sources

- 4. Institutional / Government
- a. Water Rate Structure
- b. Sewer Rate Structure
- c. Total Revenue from Volumetric Rates S.
- d. Total Revenue from Non-Volumetric

Charges, Fees and other Revenue 5

Sources

- 5. Irrigation
- a. Water Rate Structure
- Sewar Rate Structure
- c. Total Revenue from Volumetric Rates S
- d. Total Revenue from Non-Volumetric

Charges, Fees and other Revenue

Sources

6. Other

a. Water Rate Structure

Decreasing Block

b. Sewer Rate Structure

Service Not Provided

c. Total Revenue from Volumetric Rates \$1445258.18

d. Total Revenue from Non-Volumetric

Charges. Fees and other Revenue

\$3199559.55

Sources

B. Conservation Pricing Program Expenditures

	This Year	Next Year
 Budgeted Expenditures 	0	0
2. Actual Expenditures	0	

C. "At Least As Effective As"

Is your AGENCY implementing an "at least as effective as"
 No variant of this BMP?

a. If YES, please explain in detail how your implementation of this BMP differs from Exhibit 1 and why you consider it to be 'at least as effective as."

D. Comments

BMP 12: Conservation Coordinator

Reporting Unit: BMP Form Status: Year: Central Basin MWD 100% Complete 2003

A. Implementation

Does your Agency have a conservation coordinator?

yes

2. Is this a full-time position?

3. If no, is the coordinator supplied by another agency with which you cooperate in a regional conservation program?

4. Partner agency's name: West Basin Municipal

Water District

5. If your agency supplies the conservation coordinator:

a. What percent is this conservation coordinator's position?

b. Coordinator's Name Gus Meza

c. Coordinator's Title Conservation Coordinator

d. Coordinator's Experience and Number of 5 Years Conservation Years Related Experience

e. Date Coordinator's position was created (mm/dd/yyyy) 4/17/1991

Number of conservation staff, including
 Conservation Coordinator.

B. Conservation Staff Program Expenditures

	This Year	Next Year
Budgeted Expenditures	68000	68000
2. Actual Expenditures	58000	

C. "At Least As Effective As"

Is your AGENCY implementing an "at least as effective as"
 variant of this BMP?

a. If YES, please explain in detail how your implementation of this BMP differs from Exhibit 1 and why you consider it to be "at least as effective as."

D. Comments

Central Basin MWD shares staff with West Basin MWD on a 50/50 basis. So conservation staff time is one-half person for each Water District.

BMP 03: System Water Audits, Leak Detection and Repair BMP Form Status: Year: Reporting Unit: Central Basin MWD 100% Complete 2004 A. Implementation 1 Has your agency completed a pre-screening system audit for this no reporting year? If YES, enter the values (AF/Year) used to calculate verifiable use as a percent of total production: a. Determine metered sales (AF). b. Determine other system verifiable uses (AF) Determine total supply into the system (AF). d. Using the numbers above, if (Metered Sales + Other 0.00 Verifiable Uses) / Total Supply is < 0.9 then a full-scale. system audit is required. 3. Does your agency keep necessary data on file to verify the values. no used to calculate verifiable uses as a percent of total production? Did your agency complete a full-scale audit during this report. no year? 5. Does your agency maintain in-house records of audit results or no the completed AWWA audit worksheets for the completed audit? Does your agency operate a system leak detection program? no a. If yes, describe the leak detection program: B. Survey Data Total number of miles of distribution system line. 0 Number of miles of distribution system line surveyed. 0 C. System Audit / Leak Detection Program Expenditures This Year Next Year Budgetec Expenditures ō. 0 Actual Expenditures 0 D. "At Least As Effective As" 1. Is your AGENCY implementing an "at least as effective as" No variant of this BMP? a. If YES, please explain in detail how your implementation of this BMP. differs from Exhibit 1 and why you consider it to be "at least as effective" as ' E. Comments As a water wholesaler, we do not actually own potable water piping. We do however provide support to our water retailors as stated in BMP 10. We have provided them with requested information on how to conduct. system audits and leak detection. We do have manuals provided by DWR.

BMP 07: Public Information Programs

Reporting Unit:

BMP Form Status:

Year:

Central Basin MWD

100% Complete

2004

A. Implementation

 Does your agency maintain an active public information program to promote and educate customers about water. conservation?

705

If YES, describe the program and how it's organized.

The Public Information Program consists of a variety of programs and practices that are used to educate the public about water conservation. Conservation literature is provided to the public at the various one-day ultra-low-flush (ULF) to let programs, and at community events. A quarterly newsletter is provided to approximately 20,000 residents. Information is provided at the quarterly Public Information Committee (PIC) meeting, and at the annual "Water Harvest" festival. Information is also provided at various speaking engagements, the web site, and on the telephone. Opportunities are sought to educate the public about the importance of water conservation. Marketing is also conducted to promote the District's rebate programs.

2. Indicate which and how many of the following activities are included in your public information program.

Publ	ic information Program Activity	Yes/No	Number of Events
	a. Paid Advertising	yes	21
	 Public Service Announcement 	yes	1
	c. Bill Inserts / Newsletters / Brochures	yes	2
	 d. Bill showing water usage in comparison to previous year's usage 	cn	
	e. Demonstration Gardens	no	-
	f. Special Events Media Events	yes	5
	g. Speaker's Bureau	yes	5
	 h. Program to coordinate with other government agencies, industry and public interest groups and media 	yes	

B. Conservation Information Program Expenditures

	This Year	Next Year
 Budgeted Expenditures 	188000	213000
2. Actual Expenditures	190000	

C. "At Least As Effective As"

1. Is your AGENCY implementing an "at least as effective as" variant of this BMP?

 a. If YES, please explain in detail how your implementation of this BMP. differs from Exhibit 1 and why you consider it to be "at least as effective." 89."

D. Comments

No

BMP 08: School Education Programs

Reporting Unit: BMP Form Status: Year: Central Basin MWD 100% Complete 2004

A. Implementation

Has your agency implemented a school information program to promote water conservation?

yes

No

2. Please provide information on your school programs (by grade level).

Grade		No. of class presentations	students	No. of teachers' workshops
Grades K-3rd	yes	14	330	0
Grades 4th-6th	yes	34	1190	0
Grades 7th-8th	yes	2	60	0
High School	no	0	0	9
Did your Agency's mater requirements?	ials meet state i	education frame	work	yes
4. When did your Agency b	egin implement	ing this program	17	9/10/1995

B. School Education Program Expenditures

	This Year	Next Year
Budgeted Expenditures	68208	68208
2. Actual Expenditures	26000	

C. "At Least As Effective As"

Is your AGENCY implementing an "at least as effective as"
 variant of this BMP?

a. If YES, please explain in detail how your implementation of this BMP differs from Exhibit 1 and why you consider it to be "at least as effective as "

D. Comments

BMP 10: Wholesale Agency Assistance Programs

Reporting Unit: Central Basin MWD BMP Form Status: 100% Complete

Year: 2004

A. Implementation

1. Financial Support by BMP

	54						
BMP	Financial Incentives Offered?		Amount Awarded		Financial Incentives Offered?		Amount Awarded
1	No			8	yes	68208	26000
2	No			9	No	0	0
3	No			10	yes	0	۵
4	No			11	No		290
5	No			12	yes	65000	65000
6	yes	15000	15000	13	No	0	0
7	yes	168000	168000	14	yes	360500	.380500

2. Technical Support

a. Has your agency conducted or funded workshops addressing CUWCC procedures for calculating program savings, costs and cost-effectiveness?	No
b. Has your agency conducted or funded workshops addressing retail agencies' BMP implementation reporting requirements?	No
 Has your agency conducted or funded workshops addressing: 	
1) ULFT replacement	No
2) Residential retrofits	No
3) Commercial, industrial, and institutional surveys	No
4) Residential and large turf irrigation	No
5) Conservation-related rates and pricing	No
3. Staff Resources by BMP	

ВМР	Qualified Staff Available for BMP?	No. FTE Staff Assigned to BMP	ВМР	Qualified Staff Available for BMP?	No. FTE Staff Assigned to BMP
1	yes	1	8	yes	1
2	yes	1	9	yos	1
3	yes	ť	10	yos	1
. 4	yes	i.	11	yes	1
5	yes	1	12	yes	1
6	yes	1	13	yes	t
7	yes	1	14	yes	1

4. Regional Programs by BMP

вмР	Implementation/ Management Program?	вмР	Implementation/ Management Program?
1	No	8	yes
2	No	9	yes
3	No	10	yes
4	No	11	yes
5	No	12	уез
6	yes	13	yes
7	yes	14	yes

B. Wholesale Agency Assistance Program Expenditures

This Year Next Year 679208 523708

Budgeted Expenditures
 Actual Expenditures

679208

C. "At Least As Effective As"

 Is your AGENCY implementing an "at least as effective as" variant of this BMP? No

a. If YES, please explain in detail how your implementation of this BMP differs from Exhibit 1 and why you consider it to be "at least as effective as."

In reference to BMP 5, the District spends \$1.5 million on O&M for its recycled water system. This system benefits large landscape customers by utilizing recycled water instead of imported or potable water. A1 of BMP 5 includes funding for recycled water operations and maintenance. Recycled water is 100% water conservation.

D. Comments

BMP #9 - Central Basin participates in MWD's region-wide CII. MWD pays vendor to implement and market program on behalf of the Member Agencies. Central Basin budgeted \$5,000 to help market the program. The District has moved its recycled water budget dollars from BMP #9 into BMP #5 - Large Landscape. It is more appropriate in this BMP than in prior reporting in BMP 9. BMP #6 - Central Basin receives a \$110 rebate incentive from MWD. Central Basin budgets an additional \$15,000 for marketing the program. (\$15 per rebate x 1,000 rebates)

BMP 11: Conservation Pricing

Reporting Unit: Central Basin MWD BMP Form Status:

Year: 2004

100% Complete

A. Implementation

Rate Structure Data Volumetric Rates for Water Service by Customer Class

- 1. Residential
- a. Water Rate Structure

Uniform

b. Sewer Rate Structure

Service Not Provided

Total Revenue from Volumetric Rates

d. Total Revenue from Non-Volumetric

Charges, Fees and other Revenue

\$4477917.3625

\$36835420.8

Sources

- 2. Commercial
- Water Rate Structure
- b. Sewer Rate Structure
- c. Total Revenue from Volumetric Rates \$
- d. Total Revenue from Non-Volumetric

Charges, Fees and other Revenue \$

Sources

- 3. Industrial
- Water Rate Structure
- b. Sewer Rate Structure
- c. Total Revenue from Volumetric Rates 3:
- d. Total Revenue from Non-Volumetric

Charges, Fees and other Revenue

S

Sources

- 4. Institutional / Government
- Water Rate Structure.
- b. Sewer Rate Structure
- c. Total Revenue from Volumetric Rates | S
- d. Total Revenue from Non-Volumetric

Charges. Fees and other Revenue

Sources

- 5. Irrigation
- a. Water Rate Structure.
- b. Sewer Rate Structure
- c. Total Revenue from Volumetric Rates S.
- d. Total Revenue from Non-Volumetric

Charges, Fees and other Revenue \$ Sources

6. Other

a. Water Rate Structure

Decreasing Block

b. Sewer Rate Structure

Service Not Provided

c. Total Revenue from Volumetric Rates \$1534809.2

d. Total Revenue from Non-Volumetric

Charges, Fees and other Revenue

Sources

\$3144069,6375

B. Conservation Pricing Program Expenditures

	This Year	Next Year
1. Budgeted Expenditures	0	0
2. Actual Expenditures	0	

C. "At Least As Effective As"

Is your AGENCY implementing an "at least as effective as"
 No variant of this BMP?

a. If YES, please explain in detail how your implementation of this BMP differs from Exhibit 1 and why you consider it to be 'at least as effective as.'

D. Comments

BMP 12: Conservation Coordinator

Reporting Unit:

BMP Form Status:

Year:

Central Basin MWD

100% Complete

2004

A. Implementation

1. Does your Agency have a conservation coordinator?

ves

2. Is this a full-time position?

no

3. If no, is the coordinator supplied by another agency with which you cooperate in a regional conservation program?

yes.

4. Partner agency's name.

1000

4. Fattilet agency's harrie.

West Basin Municipal Water District

Mater Distri

5. If your agency supplies the conservation coordinator:

a. What percent is this conservation

50%

coordinator's position?

b. Coordinator's Name

Gus Meza

c. Coordinator's Title

Conservation Coordinator

c. Coordinator's Experience and Number of

5 Years Conservation

Years

Related Exparience

 e. Data Coordinator's position was created (mm/dd/yyyy)

4/17/1991

8. Number of conservation staff, including

Conservation Coordinator.

1

B. Conservation Staff Program Expenditures

	This Year	Next Year
Budgeted Expenditures	68000	68000
2. Actual Expenditures	58000	

C. "At Least As Effective As"

Is your AGENCY implementing an "at least as effective as"
 variant of this BMP?

no

a. If YES, please explain in detail how your implementation of this BMP differs from Exhibit 1 and why you consider it to be "at least as effective as."

D. Comments

Central Basin MWD shares staff with West Basin MWD on a 50/50 basis. So conservation staff time is one-half person for each Water District.



Glossary



Glossary of Abbreviations and Terms

AGENCIES

AWWARF American Water Works Association Research Foundation

CalWater California Water Service Company
CDHS California Department of Health Services
Central Basin Municipal Water District

City of Los Angeles

CPUC California Public Utilities Commission

CSDLAC County Sanitation Districts of Los Angeles County
CUWCC California Urban Water Conservation Council
CWAC California Water Awareness Campaign
District Central Basin Municipal Water District
DWR California Department of Water Resources

Edison Southern California Edison

EPA United States Environmental Protection Agency
LACDPW Los Angeles County Department of Public Works
LACFCD Los Angeles County Flood Control District
LADWP Los Angeles Department of Water and Power
MWD Metropolitan Water District of Southern California

RWQCB Regional Water Quality Control Board

SCAG Southern California Association of Governments

USBR United States Bureau of Reclamation
West Basin West Basin Municipal Water District

WRD Water Replenishment District of Southern California

FACILITIES AND LOCATIONS

Barrier Alamitos Barrier

Basin Central Groundwater Basin

Bay-Delta San Francisco-San Joaquin Bay Delta

CRA Colorado River Aqueduct

CSUDH California State University at Dominguez Hills

CVP Central Valley Project Hyperion Hyperion Treatment Plant

Ibbetson Century E. Thornton Ibbetson Century Water Recycling Project

Project

Pilot Project West Basin's Desalination Pilot Project

Spreading Grounds Rio Hondo and San Gabriel River Spreading Grounds

SWP State Water Project

SWRP Southeast Water Reliability Project

Torres Project Esteban E. Torres Rio Hondo Water Recycling Project

WCGB West Coast Groundwater Basin

WRP Water Recycling Plant
WRPS Water Reclamation Plants

MEASUREMENTS

AFY Acre-Feet Per Year
CFS Cubic Feet Per Second
GPCD Gallons Per Capita Per Day

GPM Gallons Per Minute
MAF Million Acre-Feet
MGD Million Gallons Per Day

WF Water Factor

MISCELLANEOUS

ACT California Urban Water Management Planning Act of 1983

BMPs Best Management Practices
CBIC Weather-Based Irrigation Program
CII Commercial, Industrial and Institutional

EOC Emergency Operation Center

Harbor/South Bay Harbor/South Bay Water Recycling Project HECW High-Efficiency Clothes Washer Program

HET High-Efficiency Toilets
IRP Integrated Resources Plan
Marketing Plan Recycled Water Marketing Plan
Master Plan Recycled Water Master Plan
MARS Member Agency Response System

MOU Memorandum of Understanding Regarding Urban Water Conservation in California

MWD-MAIN Metropolitan Water District's Municipal and Industrial Needs

NPDES National Pollutant Discharge Elimination System

PAC Project Advisory Committee
PIC Public Information Committee
Plan Conservation Master Plan

Program Water Audit and Leak Detection Program QSA Quantification Settlement Agreement


RTS Readiness-to-Serve Charge SDWP Safe Drinking Water Program

Title 22 California Code of Regulations Title 22 standards


ULFT Ultra-Low-Flush Toilet

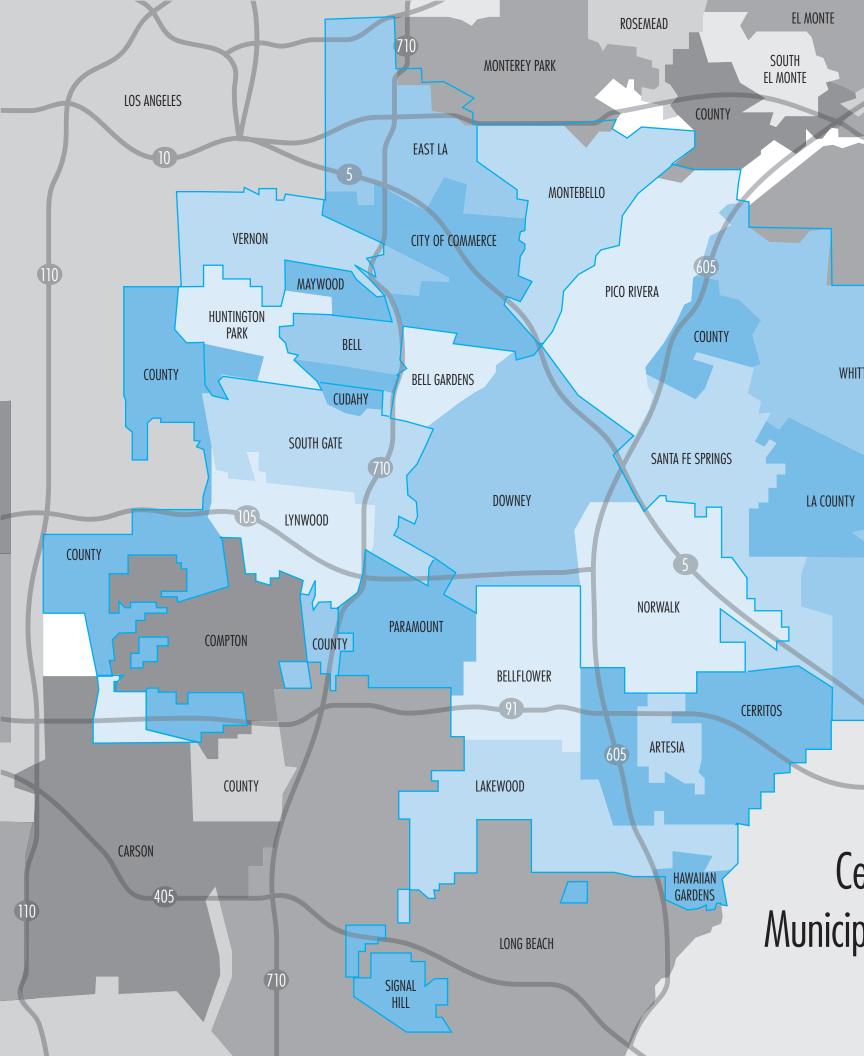
UWMP Urban Water Management Plan
VOCs Volatile Organic Compounds
WBIC Weather-Based Irrigation Controller
WQPP Water Quality Protection Project

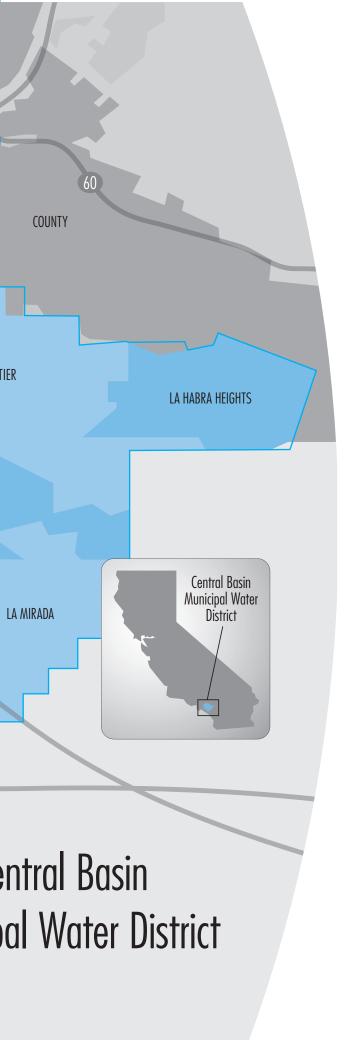
WSDM Water Surplus and Drought Management Plan



www.centralbasin.org







Board of Directors and Service Areas

Division I: Director Edward C. VasquezBell Gardens, Downey, Montebello, Norwalk
and Vernon


Division II: Director Robert ApodacaLa Habra Heights, La Mirada, Pico Rivera, Santa
Fe Springs and Whittier

Division III: Director George ColeBell, Commerce, Huntington Park, Maywood,
Walnut Park, portions of Cudahy, Monterey Park
and unincorporated areas of East Los Angeles

Division IV: Director Olga E. Gonzalez Lynwood, South Gate, portions of Cudahy, Carson, Florence-Graham and Willowbrook

Division V: Director Phillip D. Hawkins
Artesia, Bellflower, Cerritos, Hawaiian Gardens,
Lakewood, Paramount and Signal Hill





DRAFT PRELIMINARY DESIGN REPORT

Prepared for:

Central Basin Municipal Water District

MAY 2003

Prepared by:



TETRA TECH, INC.

3475 East Foothill Blvd., Suite 300 Pasadena, CA 91107 (626) 351-4664

TABLE OF CONTENTS

. 27	Conclusion	4.0
. 26	Alignment Comparison	3.5
. 26	Cost/Benefit Ratio	3.4.8
. 25	Traffic Control	3.4.7
. 25		3.4.6
. 25	Easement Acquisition	3.4.5
. 23		3.4.4
. 23	Existing Utility Information	3.4.3
. 22	Potential Customers	3.4.2
. 19	Description	3.4.1
. 19	Alternate Alignment C	3.4
. 19	atio	3.3.8
. 18	Control	3.3.7
. 18	Permits	3.3.6
. 18	Easement Acquisition	3.3.5
. 17	Distinctive Construction	3.3.4
. 16	Existing Utility Information	3.3.3
. 14	Potential Customers	3.3.2
. 14	Description	3.3.1
. 14	Alternate Alignment B	3.3
. 13	Cost/Benefit Ratio	
1	Traffic Control	3.2.7
. 12	Permits	3.2.6
. 12	Easement Acquisition	3.2.5
. 1	Distinctive Construction	3.2.4
. 11	Existing Utility Information	3.2.3
. 1(Potential Customers	3.2.2
: ~	Description	3.2.1
:.	Alternate Alignment A	3.2
: i	General General	3.1.1
~	Alignment Anglysis	<u>ب</u>
:	Technical Memorandum No. 1	3.0
N 10 10	Authorization	2.1 2.2 2.3
	Background	2.0
	Executive Summary	1.0
ige	ra_0	

1.0 EXECUTIVE SUMMARY

routes are named Alternate's A, B, C1 and C2. They span approximately 12 miles across this area of water line in Boyle Avenue. Four alternate alignments were chosen for this purpose. The alternate San Gabriel River Pkwy., and run westerly to Vernon where it will connect to an existing recycled known as the Montebello Loop, will connect with the existing recycled water line in Pico Rivera at the operated by the Central Basin Municipal Water District (Central Basin). The alignment, commonly The proposed alignment is the final step to enclosing a recycled water system constructed, owned and

the pipeline. The recommended alignment, Alternate B, was chosen based on this evaluation construction, and return on investment. Also completed during the evaluation was a hydraulic analysis crossings, distinctive construction and length of pipe, potential customers, community impacts, cost of recycled water system. The evaluation takes into account constructability, including existing utility of each alignment. This analysis provides the optimum diameter for the pipeline and pressures along The alignment alternates were evaluated to determine the most cost effective means of completing the

customer revenue. desirable customers along their route, the cost for constructing these alternates offset any gain from to a positive economic return on the pipeline. Although Alternate C1 and C2 pick up some highly This is partially due to the Montebello Golf Course lateral which if constructed is a major contributor lessons the impact to major surface streets. The alternate also scores the best in the Cost/Benefit Ratio. amount of borings, favorable construction costs, and the most favorable traffic control conditions, and highest in the matrices developed to evaluate the constructability of each alignment. It had the least through Commerce, East Los Angeles and into Vernon via Downey Avenue. This alternate scored route along the northern border of the city then comes down to Olympic Blvd. and continues west Alternate B starts along Beverly Blvd. in Pico Rivera and continues west into Montebello. It takes a

location of railroads and major intersections. to best accommodate these businesses and trucking patterns during construction. Construction may be several roadways that are used as trucking routes for the local business. The pipeline will be designed constructability. The area through which the pipeline would lie is a heavy industrial area. There a Each alternate has issues with traffic control, impacts to local businesses and residents, and difficult in these areas however due to the amount of large utilities located throughout the area and the

the affected railway agencies and the Los Angeles County Department of Public any work done within, above, or below their right of way. Permits will also have to be obtained from for construction from the individual cities, permits will also have to be obtained through Caltrans for Permitting issues will have to be resolved through the affected agencies. Outside of obtaining a permit Works, Flood

option, 8 and 12 inch laterals may be bid as PVC pressure pipe. PVC pipe material eliminates the follow the recommendations of the corrosivity report, once that is done. As a potential cost saving against corrosive soils. A more definitive outline of the protective requirements for metal pipes will pipeline shall be competitively bid with steel and ductile iron pipe that have been adequately protected The proposed alignment requires the construction of 8-inch through 30-inch diameter pipeline. The requirements for corrosion protection.

The project consists of approximately 54,000 feet of 30-inch diameter pipe, 7200 feet of 24-inch diameter pipe, 400 feet of 20-inch diameter pipe, 16,000 feet of 12-inch diameter pipe, and 37,000 feet of 8-inch diameter pipe for a total of 115,000 feet of pipeline. The pipes shall vary in pressure class from 150 psi to 300 psi, minimum working pressure. Construction is anticipated to take 3 years.

these two figures, the Cost/Benefit Ratio for this project is .87. proposed Alternate B alignment generates approximately \$43,133,380. Based on the present worth of production, operations and maintenance fees, administrative cost and lost potable water revenue. The The preliminary capitol cost used for the Cost/Benefit Ratio analysis is \$49,717,300. This includes

2.0 BACKGROUND

2.1 Authorization Individual

effective alignment to complete the upper reach of the Central Basin Recycled Water System. The permit requirements (e.g. pavement restoration and work hours) construction costs, ability to provide "Montebello Loop". The study will analyze various alternate alignments to determine the most cost community factors. recycled water to potential customers, cost/benefit ratio, and other engineering, financial, and analysis of the alignment shall include constructability due to utilities, traffic, railroad crossings, Tetra Tech, Inc. to prepare a pipeline alignment study for what is commonly known as the Central Basin Municipal Water District (Central Basin) issued a notice to proceed and authorized

2.2 Scope of Work

construction for the service areas of Pico Rivera, Montebello, City of Commerce, East Los Angeles, Bell, Los Angeles and Vernon. The analysis includes the following summarized tasks: The study for the Montebello Loop provides a comprehensive analysis of the pipeline alignment and

relevant materials including: provided the following documents for use in the analysis. At a minimum the District will provide water purveyors, local cities and municipal utilities as required to prepare this study. Central Basin Research, obtain and review documents available from the District, and all effected locally impacted

- The 2000 Central Basin Master Plan
- Construction Drawings
- GIS Data Maps
- Potential Recycled Water Customer Base
- H20Net Hydraulic Model

to commercial districts for the proposed pipeline alignments. The project team met with representatives from city planning departments of all impacted cities to establish alignment criteria such as moratorium identification, traffic concerns, and economic impacts

limited to, Caltrans, regional utility and power agencies and communications (cable and telephone). and agencies whose facilities may be affected by the subject pipeline. These include, but are not To further assess additional potentially significant impacts, meetings were conducted with other utility

and exchange ideas and information. The project team arranged and participated in informal meetings with Central Basin to review progress

plans, specifications, and other related information. Existing documents, reports, and information reviewed, including master plan reports, construction

described under Section 2.3, "Project Description". The purpose of the analysis is to determine the most cost effective (greatest cost/benefit ratio) alternate alignment would offer the District the greatest Three separate alignment alternates analyzed. Each alternate was evaluated based on the criteria



hydraulic model. flexibility for future expansion, and determine required pipe sizes utilizing the existing H20Net

2.3 Project Description

The Study consists of three major components:

- Development of Alternates
- Potential Recycled Water Customer Analysis
- Hydraulic Model Analysis

The following is a brief description of each, and their components:

Development of Alternates

of this study. planning effort. These proposed alignments, as defined below, shall be evaluated and optimized as part Three possible alignments for the Montebello Loop were developed as part of a previous design and

Alternate A: The Olympic Blvd/Beverly Blvd Alignment

Tetra

level and submitted to Central Basin in 1993. Potential recycled water users located within a quarter mile of the proposed pipeline are shown. Pipeline design drawing for this alignment as shown in Figure 1, were completed to the 75%

Alternate B: The Master Plan/Olympic Blvd. Alignment

streets through commercial districts within the City of Montebello. Blvd. including a large lateral to Montebello Golf Club. The alignment is shown in Figure 2 possibly minimizes lateral construction to a group of potential users just north of Beverly This alignment differs from Alternate A alignment in that it minimizes use of major surface This alignment also

Alternate C: The Bandini Blvd./Garfield Ave./Lincoln Ave. Alignment

routed south of the railroad corridor to connect large industrial users then proceeds northerly This alignment differs from the Alternate B alignment in that the western portion of the loop is alignment, including the subalternates. to the Montebello Golf Club. This alternate includes two (2) sub-alternates between Bandini the railroad corridor. Figures w & 4 provide a pictorial representation of this

The evaluation of each alignment included:

- Verifying utilities in terms of available space within the right of way.
- programs as required recommendations to Defining the capital programs of the various cities and agencies having jurisdiction with optimize/re-route the alignment based on these five-year capitol
- particular district or city alignment adjustments to maximize construction hours (or minimize impacts) within a Analyzing traffic impacts and community/business impacts with recommendations
- customers Adjusting Montebello Loop transmission alignments to maximize potential recycled water within a quarter mile of the proposed transmission main centerline, and

laterals determining the most cost effective approach) connections (adjustment to the transmission main as compared to constructing longer service recommending adjustments to the alignment as required to efficiently service these

Developing engineer estimates of probable cost for the optimized alignment including cost to construct the service laterals to potential customers.

.

- 0 including alternate pipe crossing analysis of railroads, freeways, and river channels, and recommend alignment changes based on the analysis as appropriate. Value engineering of the alignment to minimize overall construction cost of the pipeline
- . cost of construction relative to the customers served utilizing the cost-benefit defined in Evaluating the cost effectiveness of the proposed optimized alignment based on the estimated Section VI of the Central Basin 2000 Master Plan.

Potential Recycled Water Customer Analysis:

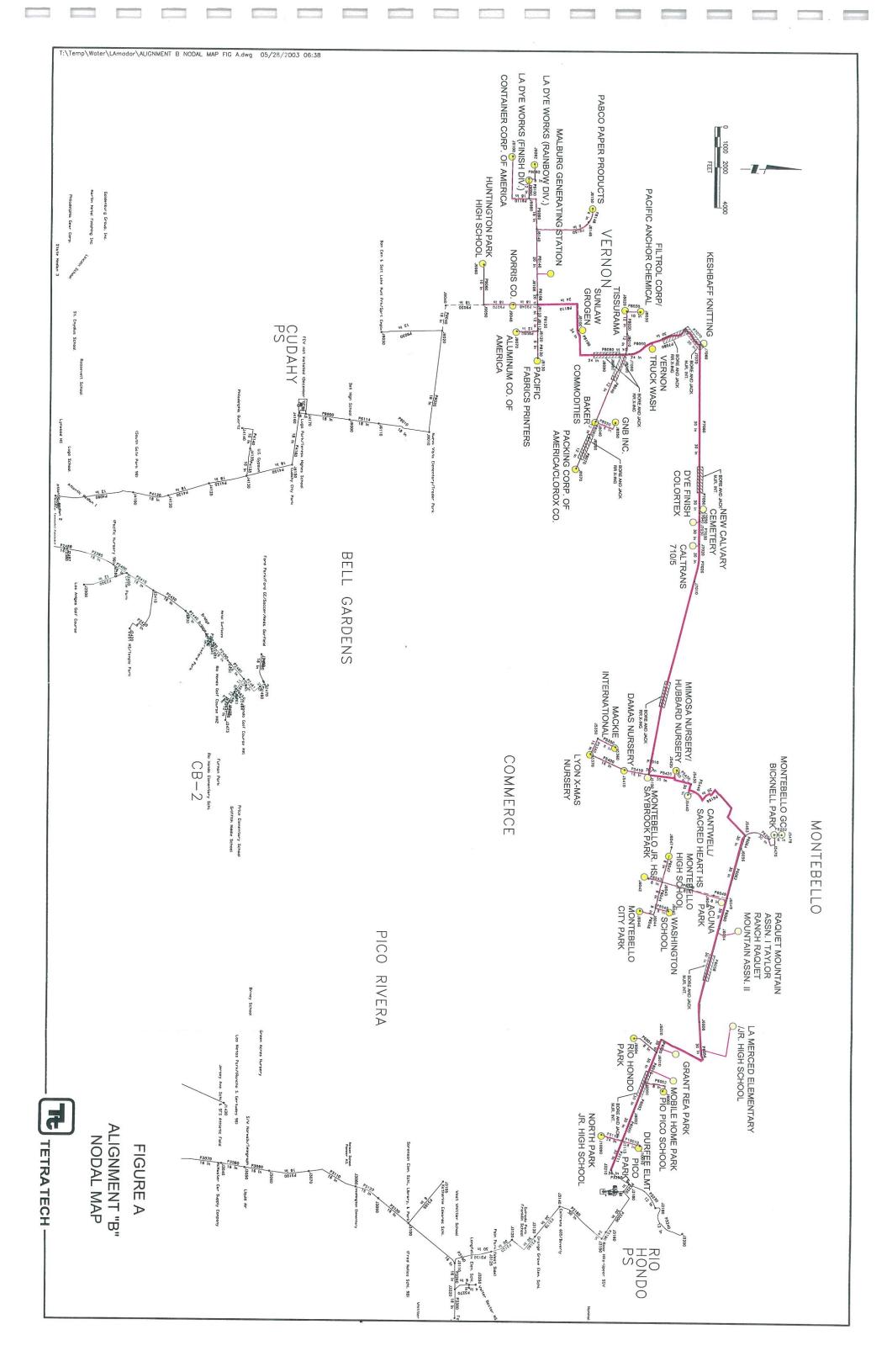
user flow data shown is to be used in the cost-benefit analysis calculations. location of the existing water service to each site was verified as part of this analysis. The potential show only users that are within a quarter mile of the centerline of the recycled water main. The The Master Plan identified over 1500 potential recycled water users. For the study, the alignments

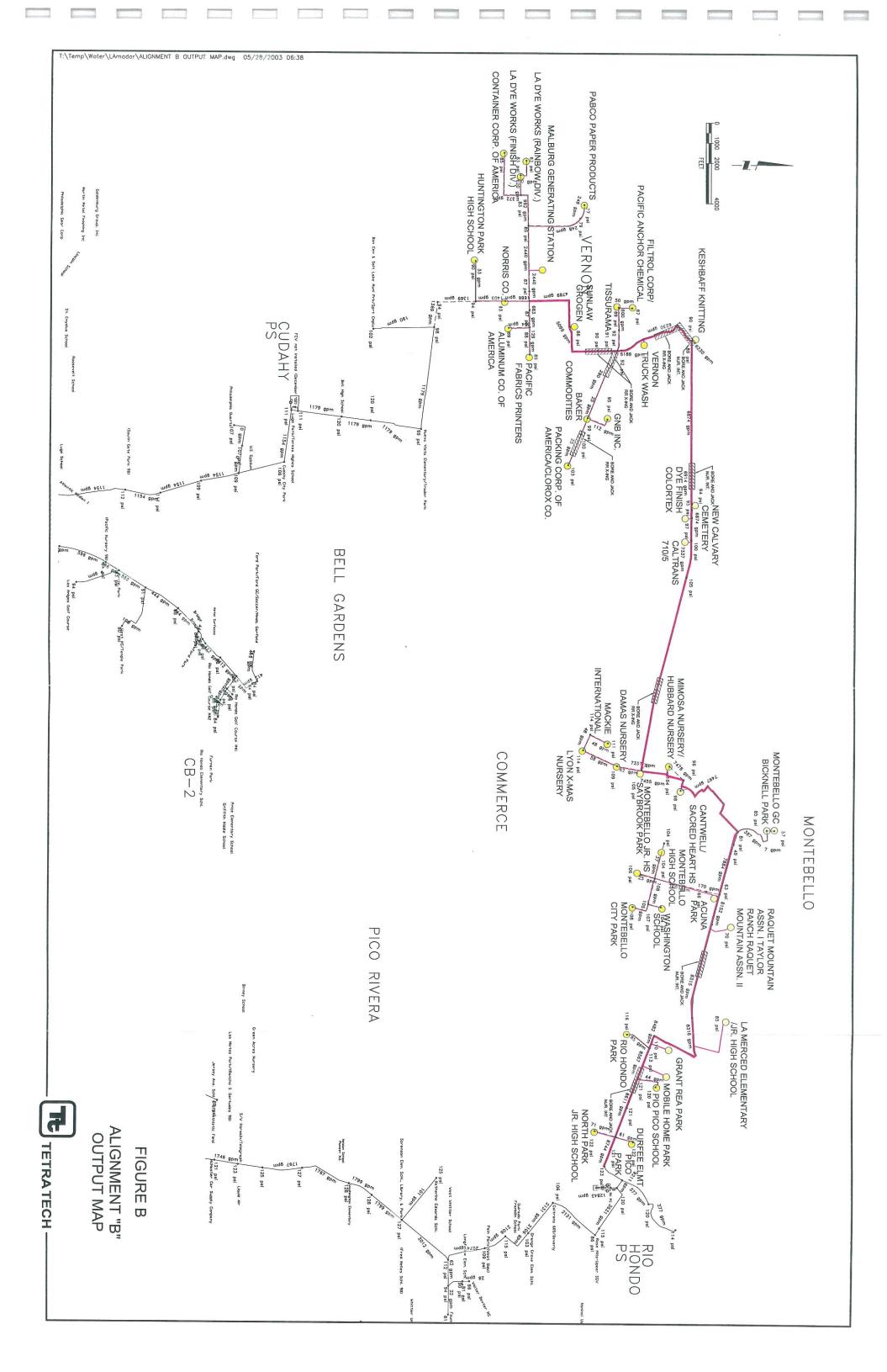
Hydraulic Modeling Analysis:

modifications made by the District for actual customers now online. The Central Basin hydraulic model was used to verify the optimum pipeline diameters required along the Montebello Loop. The Central Basin model is based upon the 2000 Master Plan, with

Cerritos Pumps Stations. industrial and irrigation users along the loop, more supply will be required from the Rio Hondo and/or pipeline alignment B were modeled with a peaking factor of 2, over a 24 hour period, to mirror the dated April 29th, 2003). Hondo Pump Station and 4,000 gpm at the Cerritos Pump Station (per the District's correspondence Pipeline alignment B was modeled, using flow parameters of approximately 13,000 gpm from the Rio District's simulation. If more representative peaking factors are desired to simulate the various To operate the system within these supply constraints, demands along

system. The input data and output results are also tabulated in Appendix "F" into the existing system. Figure B illustrates that pressures are strong throughout the loop and existing finalized list is agreed upon. Figure B illustrates the output pressures and flows along the loop and based upon a preliminary list of users provided by the District, and are likely to increase once a from the Marlburg lateral to the existing Huntington Park 18" point of connection. From junction 7080 to the Marlburg lateral a 24 inch pipeline is required. An 18" pipeline is required connection to the existing Rio Hondo pump station system to junction 7080, in northern Vernon. Operating within these supply constraints, Figure A illustrates that a 30 inch pipeline is required at the These sizes are





3.0 TECHNICAL MEMORANDUM NO. 1

3.1 Alignment Analysis

3.1.1 General

Three alternate's alignments were developed for the Montebello Loop pipeline. The three alternates, as described in Section 2.3, were evaluated on a cost-benefit ratio basis. The greatest cost-benefit ratio would minimize construction costs while maximizing potential recycled water customer connections.

existing utilities, major surface streets, freeways, and drainage channels. availability of a utility corridor, work hours, pavement restoration requirements and the crossings of finding the most direct route of the pipeline, the impacts on traffic, the impacts on local businesses, the When minimizing the costs of construction several factors need to be evaluated. These factors include,

maximizing other potential customer connections as cost effectively as possible. of the recycled water main. Several key potential customers exist in the area of the proposed route. This includes such customers as the Montebello Golf Club. Part of the evaluation of each alternate alignment is to ensure that the major customers will be connected to the recycled water main while The pipeline alignment evaluation also includes locating potential customers within one quarter mile

these meetings has been provided in Appendix "D" Other factors included in the alignment study consist of adherence to jurisdictional moratoriums, future improvements by others, and potential easement acquisition. Meetings were held with each of the cities potentially impacted by the proposed alignments. A memorandum summarizing the results of

3.2 Alternate Alignment A

3.2.1 Description

Basin in 1993, at which point the project was put on hold. Potential recycled water users located within a quarter mile of the proposed pipeline are shown in Figure 1. Pipeline design drawings for this alignment, were completed to the 75% level and submitted to Central

to an existing 18-inch recycled water main. The total length of this alignment is approximately 10.8 Boyle Ave. to the intersection of 50th Street and Boyle Ave. At this intersection the pipe will connect south to Packers Ave. It is then routed along Packers Ave. to Boyle Ave., and then continues south on Olympic Blvd. and Lorena Street. The alignment continues to Downey Ave. where it then extends alignment extends south to Olympic Blvd., and the extends along Olympic Blvd. through the City of River Parkway and Beverly Blvd. and continues west along Beverly Blvd. to 4th St. at 4th Montebello, into East Los This alternate connects to an existing 30-inch recycled water main at the intersection of San Gabriel Angeles and turns south towards Downey Ave. at the intersection of

3.2.2 **Potential Customers**

The location of this pipeline will allow for many key potential customers including several schools and public facilities in Montebello, but would make it difficult to service the Montebello Golf Club. alignment is approximately 2 miles. therefore a highly desirable customer. The distance from the Montebello Golf Club to this alternate The Montebello Golf Club is expected to be one of the largest users along the alignment and is

Recycled Water Customers for the Alt. A Recycled Water Main Table 1

4633	Total	
20	Cal. Water Service Co.	Packing Corp of America
90	Cal. Water Service Co.	GNB Inc.
200	City of Vernon	Pabco Paper Products
447	City of Vernon	Aluminum Co. of America
333	Cal. Water Service Co.	Clorox Co.
124	Cal. Water Service Co.	Baker Commodities
605	City of Vernon	Tissurama
300	City of Vernon	Container Corp. of America
33	City of Vernon	Vernon Truck Wash
90	City of Vernon	Filtrol Corp./Pacific Anchor Chemical
250	City of Vernon	Sunlaw Grogen
14	City of Pico Rivera	Pio Pico Elementary
14	Pico Water District	North Park Jr. HS
12	City of Pico Rivera	Durfee Elementary School
27	City of Pico Rivera	Rio Hondo Park
25	City of Pico Rivera	Pico Park
1	Montebello Land and Water	Washington School
30	Montebello Land and Water	Montebello HS
33	Montebello Land and Water	Montebello City Park
20	Montebello Land and Water	Montebello Jr. HS
1	Montebello Land and Water	Fremont School
20	Montebello Land and Water	Reggie Rodriguez Park
15	Cal. Water Service Co.	Cantwell/Sacred Heart HS
52	San Gabriel Valley Water Co.	Grant Rae Park
104	City of Vernon	Pacific Fabrics
500	City of Vernon	LA Dye Works (Rainbow Div)
500	City of Vernon	LA Dye Works (Finish Div)
322		Keshbaff Knitting
27	City of Huntington Park	Huntington Park High School
30	Cal. Water Service Co.	Caltrans 710/5
20	Cal. Water Service Co.	New Calvalry Cemetery
24	Cal. Water Service Co.	Mackie International
8	Cal. Water Service Co.	Lyon Christmas Tree Nursery
6	Cal. Water Service Co.	Mimosa Nursery
3	Cal. Water Service Co.	Damas Nursery
333	Cal. Water Service Co.	Colortex Dye Finishing
Demand (AFY)	Purveyor	Customer

3.2.3 Existing Utility Information

along the alignments. The cross sections, see Appendix "B", correspond to the various utilities and existing features present Appendix "C". From the utility information gathered, cross sections were cut of typical street sections information on the location of their utilities. A list of resources and contacts has been provided in All cities and agencies responsible for utilities in the vicinity of the alignment were contacted for

final design phase of the project. crossing the channel is the most cost effective means and therefore should be sustained through the crossing the channel, rather than constructing the pipeline beneath the channel. This method of Blvd. The original design for Alternate A planned for the pipeline to be constructed through the bridge extends from the connection point near the Rio Hondo Pump Station to Montebello along Beverly from Pico Rivera to Vernon. Each alignment alternate crosses of the Rio Hondo River as the pipeline The alignment encounters several large utilities as well as the Rio Hondo River as it makes it way

and 14-feet x 7-feet RC SD Box at the intersection of De La Torre Way and Olympic Blvd., and a an 8-feet x 12-feet RC SD Box at the intersection of Gage Ave. and Olympic Blvd., a 66-inch RCP SD prohibit the proposed pipeline from being constructed. SD and a 14.5-feet x 10.5 feet RC SD Box west of the intersection of Ford Blvd. and Olympic Blvd., at the intersection of Hendricks Ave. and Olympic Blvd., an 84-inch RCP SD at the intersection of Blvd., a 13-feet x 15.5-feet RC SD Box east of the intersection of 18th St. and Olympic Blvd., a 8.5the alignment. This proposed alignment crosses a 78-inch RCP SD at the intersection of 4th Street and 13.7-feet x 7-feet SD at the intersection of 26th St. and Downey Avenue. None of these crossing would Clela Ave. and Olympic Blvd., a 60-inch RCP SD at Arizona Ave. and Olympic Blvd., a 54-inch RCP feet x 12-feet RC SD Box at the intersection of Garfield Ave. and Olympic Blvd., a 51-inch RCP SD Beverly Blvd, a 69-inch RCP SD and 80-inch RCP SD at the intersection of Park Ave. and Olympic There are large storms drains maintained by Los Angeles County DPW located within the vicinity of

most cases, the pipeline will need to be encased in concrete or slurry backfilled per the individual consideration will need to be given towards the design of the pipeline around these existing utilities. In agency standards. intersection, and a 73-MWD Water Main at the intersection of Vail Ave. and Olympic Blvd. Special main at the intersection of Spence Street and Olympic Blvd., a 30-inch gas high pressure gas main at Other notable utility crossings include a 26-inch gas main at 14th St. and Lorena St., a 30-inch gas intersection of Paramount Blvd. and Beverly Blvd., as well as a 45-inch sewer at this same

correctly and, when appropriate, approval of the pipeline alignment Plans are to be submitted for their review for verification that existing improvements are shown All utility agencies are to be notified of the potential work as part of the final design scope of work.

3.2.4 Distinctive Construction

crossings and areas of contaminated soils. hamper construction include channel crossings, freeway crossings, railroad crossings, restrictive utility encountered which will require sometimes difficult and expensive construction. Areas that will As the pipeline extends from Pico Rivera to Vernon along the Alternate A alignment, areas will be

utility or drainage channel include using a bore and jack method, use of a concrete encasement, or the Methods of construction which will compromise any difficulty in crossing a roadway intersection, of a slurry backfill. And in the case that the pipeline been installed at a shallow depth special

stronger pipe material can also be used to protect the piping from applied loads from the roadways. It constructed in close proximity to other utilities such as sewer, storm drain or water lines. In the case intersections or freeways. Concrete encasement of the pipeline can be used when the pipeline is crossings, and may be used around channel crossings, and crossings of for treatment a new material be brought in for backfill. that the recycled water line needs to be installed at a shallow depth, concrete encasement and/or piping materials as well as a concrete encasement can be used. Boring and jacking is typical at railroad Construction in areas of contaminated soil will require the contaminated materials to be hauled off-site is not expected the unusually deep construction will be required anywhere along this alignment. major

and width of the pits do not allow for proper vehicle support. during non-working hours, but traffic is to be diverted around the pits at all times. Typically the length receiving pit remain open for the duration of this procedure. The pits can be covered by steel plates installation of a pipeline can be costly and have significant impacts on traffic. The boring pit and boring and jacking will be required, as well as at the railroad crossings north of 45th St. on Downey Ave and the railroad corridor which intersects Downey Ave., north of 26th Street. A boring a jacking Torre Way, Gage Ave., an Montebello Avenue. Also, East of Gerhart Ave. at the UPRR crossing Whittier Ave. Along Olympic Blvd., boring and jacking will be necessary at the intersections of De La Boring and jacking will be necessary along Beverly Blvd. at Paramount Ave, and in 4th Street at

large telephone conduits. box storm drains, Metropolitan Water District Lines, large diameter sewer lines and gas lines, and backfill in the vicinity of the recycled water line crossings. These utilities include large diameter or and west of the intersection of Ford Avenue. There are many utilities which will require a slurry crossing near the connection point in San Gabriel River Pkwy, along Olympic Blvd. at Vail Avenue, Shallow installation of the pipeline with concrete encasement will be required at a storm drain

Special structural support will be necessary to attach the pipe to the bridge. This length of pipe will be At bridge and freeway crossings steel pipe will be necessary as well as careful design considerations. The crossing of the Rio Hondo River the pipe will be installed within the bridge that spans the river. to be installed using conventional construction methods. at the crossing of the 710 Freeway. The freeway passes overhead providing enough space for the pipe bridge attachment as the Rio Hondo River bridge attachment. Special provisions will not be necessary pipe will again be designed to be attached to the bridge. The same requirements will adhere to this 710 Freeway and above the Interstate 5 Freeway. At the crossing of the Interstate 5 intersection the made of welded steel pipe. As the pipeline extends west on Olympic Blvd., it will cross beneath the Jacob C

3.2.5 Easement Acquisition

service laterals, however. roadways mentioned in Section 3.2.1. The acquisition of easements may be necessary for some of the Alternate A will make use of the public right-of-way as it is to be designed in the major public Easement acquisition can be limited if the pipeline is built in the public right-of-way. The Alignment

3.2.6 Permits

The following agencies will require permits for this alignment:

- City of Pico Rivera
- City of Montebello
- City of East Los Angeles

CENTRAL BASIN MUNICIPAL WATER DISTRICT

- City of Los Angeles
- City of Monterey Park
- City of Vernon
- Union Pacific Railroad (UPRR)
- Metrolink
- Burlington North Santa Fe Railroad (BNSF)
- Los Angeles County Department of Public Works, Flood Control
- Cal OSHA Mining and Tunneling Unit

Permits are generally required for all construction with in cities. The specific railroad companies also require a permit for construction. As mentioned above, boring and jacking of the pipe beneath the railroads is the preference so as to minimize disturbance to railway traffic.

3.2.7 **Traffic Control**

agencies may require the pipeline to be constructed via bore and jack method when crossing major the street which would minimize construction interference with normal traffic patterns. Jurisdictional Downey Avenue. To mitigate traffic impacts, the proposed pipeline should be placed in a location of receive the highest volume of traffic include Beverly Boulevard, 4th surface streets receive heavy volumes of traffic. For this alignment alternate, the major streets which The alignment passes through a mix of heavy residential and heavy industrial areas. In these areas the Street, Olympic Blvd., and

contractor may be required to build specific parts of the alignment during school closures or restricted lane and street closures and the effect of construction on local residents, businesses and schools. The For all of the streets that are to be impacted by the proposed alignment, traffic control shall minimize

drives into the pits. The K-rail remains in place 24-hours a day until the bore is complete. is complete, K-rail is required around the boring and jacking pits to ensure that no one unintentionally large to provide proper traffic loading support from steel plates. Since the pits remain until installation roadway, traffic control must be provided until the installation is complete because the pits are too conditions. Bore and jack pits do not provide the same flexibility. If the pits are located within the of the workday, the trench can be steel plated to provide full lane openings for heavy traffic in stages to ensure that at least one of two lanes remains open. If installation is incomplete at the end traffic control does not typically benefit. With open trench construction, installation can be performed Although boring and jacking across major intersections may seem better than open trench installation.

3.2.8 **Cost/Benefit Ratio**

ratio greater than one (1) reflects a cost effective alignment option for the same present worth analysis. outweigh the present worth revenue generated by the installation of the line for a 25-year period. A customers by weighing the capitol, operational, and maintenance costs against the revenue generated cost/benefit ratio is included as part of appendix C. As shown, the result for Alternate A is 0.84. This ratio was developed in a method outlined by the West Basin Municipal Water District. from customers and grants. Ratios less than one (1), conclude that the present worth capitol costs The cost/benefit ratio represents the relative cost effectiveness of constructing a pipeline extension to included as appendix E. The estimates were used to develop a cost benefit ratio for each alignment. Preliminary cost estimates were developed for each alignment alternate as part of this report and are

ယ Alternate Alignment B

3.3.1 Description

of Montebello. This alignment also possibly minimizes lateral construction to a group of potential users just north of Beverly Blvd. including a large lateral to Montebello Golf Club, as shown in Figure This alignment minimizes the use of major surface streets through commercial districts within the City

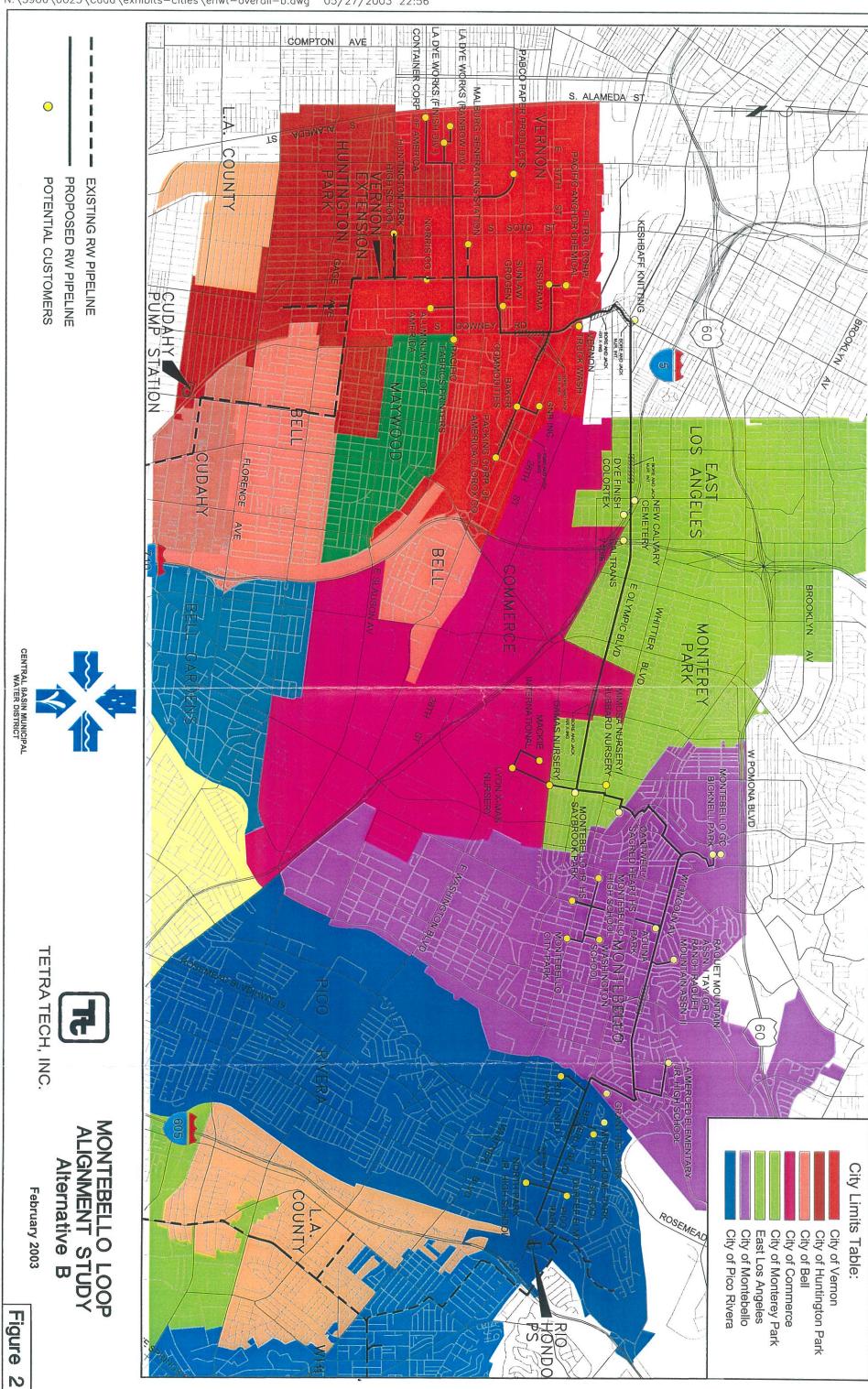
alignment is approximately 11.6 miles. At this intersection the pipe will connect to an existing 18-inch recycled water. The total length of this Downey Ave. where it then extends south to Packers Ave. It is then routed along Packers Ave. to Boyle Ave., and then continues south on Boyle Ave. to the intersection of 50th Street and Boyle Ave. extends up Olympic Blvd. until it reaches the intersection of Lorena Street. The alignment continues to pipeline extends south and is routed to Olympic Blvd. At Olympic Blvd. the pipeline turns west and alignment follows Lincoln Avenue west to the intersection of N. Hay Street. From this intersection the pipeline then extends north on Rea Dr. to Lincoln Ave and turns west on Lincoln Avenue. Parkway and Beverly Blvd. The pipeline then extends west on Beverly Blvd. to Rea Drive. The This alternate connects to a 30-inch recycled water main at the intersection of San Gabriel River

3.3.2 Potential Customers

potential users along Olympic Blvd. and through Vernon. allow for service connections to the cluster of schools, south of Lincoln Blvd, as well as target Lincoln Ave, north approximately 2100 feet to the golf course. This alignment would also continue to including the Montebello Golf Club. To connect to the golf course, a lateral would extend off of This alternate would allow for service connections to be made to several major potential customers

Recycled Water Customers for the Alt. B Recycled Water Main Table 2

Customer	Purveyors	Demand (AFY)
Colortex Dye Finishing	Cal. Water Service Co.	333
Damas Nursery	Cal. Water Service Co.	3
Mimosa Nursery	Cal. Water Service Co.	6
Lyon Christmas Tree Nursery	Cal. Water Service Co.	8
Mackie International	Cal. Water Service Co.	24
New Calvalry Cemetery	Cal. Water Service Co.	20
Caltrans 710/5	Cal. Water Service Co.	30
Huntington Park High School	City of Huntington Park	27
Keshbaff Knitting		322
LA Dye Works (Finish Div)	City of Vernon	500
LA Dye Works (Rainbow Div)	City of Vernon	500
Pacific Fabrics	City of Vernon	104
Montebello Golf Club	Cal Water Service Co	346
Grant Rae Park	San Gabriel Valley Water Co.	52
Acuna Park	Montebello Land and Water	31
Cantwell/Sacred Heart HS	Cal. Water Service Co.	15
Bicknell Park	Cal. Water Service Co.	6
Raquet Mountain	Cal. Water Service Co.	32



2669	Total	
20	Cal. Water Service Co.	Packing Corp of America
90	Cal. Water Service Co.	GNB Inc.
200	City of Vernon	Pabco Paper Products
447	City of Vernon	Aluminum Co. of America
333	Cal. Water Service Co.	Clorox Co.
124	Cal. Water Service Co.	Baker Commodities
605	City of Vernon	Tissurama
300	City of Vernon	Container Corp. of America
33	City of Vernon	Vernon Truck Wash
90	City of Vernon	Filtrol Corp./Pacific Anchor Chemical
250	City of Vernon	Sunlaw Grogen
14	City of Pico Rivera	Pio Pico Elementary
14	Pico Water District	North Park Jr. HS
12	City of Pico Rivera	Durfee Elementary School
27	City of Pico Rivera	Rio Hondo Park
25	City of Pico Rivera	Pico Park
1	Montebello Land and Water	Washington School
1	San Gabriel Valley Water Co.	La Merced Jr. HS
30	Montebello Land and Water	Montebello HS
33	Montebello Land and Water	Montebello City Park
20	Montebello Land and Water	Montebello Jr. HS
Demand (AFY)	Purveyors	Customer
		Common elementary and the second seco

3.3.3 Existing Utility Information

along the alignment. "D". From the utility information gathered, cross sections were able to be cut of typical street sections. The cross sections, see Appendix "B", correspond to the various utilities and existing features present information on the location of their utilities. Resources and contacts has been provided in Appendix All cities and agencies responsible for utilities in the vicinity of the alignment were contacted for

of 26th St. and Downey Avenue. None of these crossing would prohibit the proposed pipeline from the intersection of De La Torre Way and Olympic Blvd., and a 13.7-feet x 7-feet SD at the intersection intersection of Gage Ave. and Olympic Blvd., a 66-inch RCP SD and 14-feet x 7-feet RC SD Box at Box west of the intersection of Ford Blvd. and Olympic Blvd., an 8-feet x 12-feet RC SD Box at the RCP SD at Arizona Ave. and Olympic Blvd., a 54-inch RCP SD and a 14.5-feet x 10.5 feet RC SD Olympic Blvd., an 84-inch RCP SD at the intersection of Clela Ave. and Olympic Blvd., a 60-inch alternate. The crossings occur at a 51-inch RCP SD existing at the intersection of Hendricks Ave. and drains, sewers, water lines and gas lines. Large storm drains are encountered throughout this alignment each alignment alternate (see Section 3.2.3 for description). Large utility crossings include storm The alignment encounters several large utilities as well as the Rio Hondo River which is typical with being constructed

intersection. Special consideration will need to be given towards the design of the pipeline around the intersection of Paramount Blvd. and Beverly Blvd., as well as a 45-inch sewer at this same main at the intersection of Spence Street and Olympic Blvd., a 30-inch gas high pressure gas main at Other notable utility crossings include a 26-inch gas main at 14th St. and Lorena St., a 30-inch gas

these existing utilities. In most cases, the pipeline will need to be encased in concrete or slurry backfilled per the individual agency standards.

correctly and, when appropriate, approval of the pipeline alignment. Plans are to be submitted for their review for verification that existing improvements are shown All utility agencies are to be notified of the potential work as part of the final design scope of work

3.3.4 Distinctive Construction

crossings and areas of contaminated soils. encountered which will require sometimes difficult and expensive construction. Areas that will hamper construction include channel crossings, freeway crossings, railroad crossings, restrictive utility As the pipeline extends from Pico Rivera to Vernon along the Alternate B alignment, areas will be

for treatment a new material be brought in for backfill. is not expected the unusually deep construction will be required anywhere along the alignment. stronger pipe material can also be used to protect the piping from applied loads from the roadways. It that the recycled water line needs to be installed at a shallow depth, concrete encasement and/or constructed in close proximity to other utilities such as sewer, storm drain or water lines. In the case intersections or freeways. Concrete encasement of the pipeline can be used when the pipeline is railroad crossings, and may be used around channel crossings, and crossings of major surface street special piping materials as well as a concrete encasement can be used. Boring and jacking is typical at or the use of a slurry backfill. And in the case that the pipeline been installed at a shallow depth and expensive construction include boring and jacking the pipeline, the use of a concrete encasement Construction in areas of contaminated soil will require the contaminated materials to be hauled off-site Common methods of construction used to protect the pipeline or existing utilities and avoid difficult

boring and jacking will be required, as well as at the railroad crossings north of 45th St. on Downey Ave and the railroad corridor which intersects Downey Ave., north of 26th Street. A boring a jacking and width of the pits do not allow for proper vehicle support. during non-working hours, but traffic is to be diverted around the pits at all times. Typically the length receiving pit remain open for the duration of this procedure. The pits can be covered by steel plates installation of a pipeline can be costly and have significant impacts on traffic. The boring pit and the intersection of Montebello Avenue. Along Olympic Blvd., boring and jacking will be necessary at the intersections of De La Torre Way, Gage Avenue. Also, East of Gerhart Ave. at the UPRR crossing Boring and jacking will be necessary along Beverly Blvd. at Paramount Ave., and in Lincoln Ave. at

crossing near the connection point in San Gabriel River Pkwy, along Olympic Blvd., west of the intersection of Ford Avenue. There are many utilities which will require a slurry backfill in the Metropolitan Water District Lines, large diameter sewer lines and gas lines, and large telephone vicinity of the recycled water line crossings. These utilities include large diameter or box storm drains, Shallow installation of the pipeline with concrete encasement will be required at a storm drain

made of welded steel pipe. As the pipeline extends west on Olympic Blvd., it will cross beneath the Special structural support will be necessary to attach the pipe to the bridge. This length of pipe will be pipe will again be designed to be attached to the bridge. The same requirements will adhere to this 710 Freeway and above the Interstate 5 Freeway. At the crossing of the Interstate 5 intersection the The crossing of the Rio Hondo River the pipe will be installed within the bridge that spans the river. bridge attachment as the Rio Hondo River bridge attachment. Special provisions will not be necessary At bridge and freeway crossings steel pipe will be necessary as well as careful design considerations

at the crossing of the 710 Freeway. The freeway passes overhead providing enough space for the pipe to be installed using conventional construction methods.

3.3.5 Easement Acquisition

roadways mentioned in section 3.2.1. The acquisition of easements may be necessary for some of the service laterals, however. Alternate B will make use of the public right-of-way as it is to be designed in the major public Easement acquisition can be limited if the pipeline is built in the public right-of-way. The Alignment

3.3.6 Permits

The following agencies will require permits for this alignment:

- City of Pico Rivera
- City of Montebello
- City of Commerce
- City of Bell
- City of Vernon
- City of East Los Angeles
- City of Monterey Park
- Union Pacific Railroad (UPRR)
- Metrolink
- Burlington North Santa Fe Railroad (BNSF)
- Caltrans
- Los Angeles County Department of Public Works, Flood Control
- Cal OSHA Mining and Tunneling Unit

railroads is the preference so as to minimize disturbance to railway traffic. require a permit for construction. As mentioned above, boring and jacking of the pipe beneath the Permits are generally required for all construction with in cities. The specific railroad companies also

3.3.7 Traffic Control

Jurisdictional agencies may require the pipeline to be constructed via bore and jack method when and Downey Avenue. To mitigate traffic impacts, the proposed pipeline should be placed in a location surface streets receive heavy volumes of traffic. For this alignment alternate, the major streets which crossing major intersections. receive the highest volume of traffic include Beverly Boulevard, Lincoln Avenue, Bandini Avenue The alignment passes through a mix of heavy residential and heavy industrial areas. In these areas the street which would minimize construction interference with normal traffic patterns.

contractor may be required to build specific parts of the alignment during school closures or restricted lane and street closures and the effect of construction on local residents, businesses and schools. The For all of the streets that are to be impacted by the proposed alignment, traffic control shall minimize

in stages to ensure that at least one of two lanes remains open. If installation is incomplete at the end traffic control does not typically benefit. With open trench construction, installation can be performed Although boring and jacking across major intersections may seem better than open trench installation,

large to provide proper traffic loading support from steel plates. Since the pits remain until installation is complete, K-rail is required around the boring and jacking pits to ensure that no one unintentionally of the workday, the trench can be steel plated to provide full lane openings for heavy traffic drives into the pits. The K-rail remains in place 24-hours a day until the bore is complete. roadway, traffic control must be provided until the installation is complete because the pits are too conditions. Bore and jack pits do not provide the same flexibility. If the pits are located within the

3.3.8 Cost/Benefit Ratio

outweigh the present worth revenue generated by the installation of the line for a 25-year period. A from customers and grants. Ratios less than one (1), conclude that the present worth capitol costs customers by weighing the capitol, operational, and maintenance costs against the revenue generated included as Appendix E. The estimates were used to develop a cost benefit ratio for each alignment. cost/benefit ratio is included as part of Appendix C. As shown, the result for Alternate B is 0.87. This ratio was developed in a method outlined by the West Basin Municipal Water District. ratio greater than one (1) reflects a cost effective alignment option for the same present worth analysis. The cost/benefit ratio represent the relative cost effectiveness of constructing a pipeline extension to Preliminary cost estimates were developed for each alignment alternate as part of this report and are

3.4 Alternate Alignment C

3.4.1 Description

Montebello Golf Club. south of the railroad corridor to connect large industrial users then proceeds northerly to the This alignment differs from the Alternate B alignment in that the western portion of the loop is routed

intersection of Flotilla St. two subalternate alignments develop. Garfield Ave, pipeline extends south and is routed to Ferguson Ave. At Ferguson Ave. the alignment extends west to alignment follows Lincoln Avenue west to the intersection of N. Hay Street. From this intersection the pipeline then extends north on Rea Dr. to Lincoln Ave and turns west on Lincoln Avenue. The Parkway and Beverly Blvd. The pipeline then extends west on Beverly Blvd. to Rea Drive. The This alternate connects to a 30-inch recycled water main at the intersection of San Gabriel River then extends south on Garfield Ave to the intersection of Flotilla Street.

extends west to the intersection of Downey Ave. Garfield Ave, continues south on Garfield Ave to Bandini Avenue. At Bandini Ave., the alignment intersection of Flotilla St. and Yates Avenue. The alignment then extends south on Yates Ave. back to The first, referred to as alternate C1, shown as Figure 3, extends east on Flotilla Street to the

alignment extends west to the intersection of Downey Ave roadway, then turns south through vacant land until it intersects Bandini Ave. At Bandini Ave., the follows Fedelia Rd. south to Sheila Street. At Sheila Street the alignment extends east to the end of the Telegraph Rd. the alignment goes north to the intersection of Telegraph rd. and Fedelia Rd., and then west on Corvette St. to Tubeway Ave, and follows Tubeway Ave. south to Telegraph Road. At Saybrook Ave, then extends south on Saybrook Ave. to Corvette Street. The alignment then extends The second alternate, referred to as Alternate C2, shown as Figure 4, extends west on Flotilla St. to

RIONDO PISONDO

Figure ယ

OGNO

MONTEBELLO LOOP ALIGNMENT STUDY Alternative C-2

Figure

approximately 13.8 miles. length of this Alignment Boyle Ave. At this intersection the pipe will connect to an existing 18-inch recycled water. The total Ave. to Boyle Ave., and then continues south on Boyle Ave. to the intersection of 50th Street and The alignment then continues south on Downey Ave. to Packers Ave. It is then routed along Packers C1 is approximately 13.5 miles; the total length of Alignment C2 is

3.4.2 **Potential Customers**

potential users along Olympic Blvd and through Vernon. allow for service connections to the cluster of schools, south of Lincoln Blvd, as well as target This alternate would allow for service connections to be made to several major potential customers including the Montebello Golf Club. To connect to the golf course, a lateral would extend off of Lincoln Ave, north approximately 2100 feet to the golf course. This alignment would also continue to

Recycled Water Customers for the Alt. C Recycled Water Main Table 3

90	City of Vernon	Filtrol Corp./Pacific Anchor Chemical
250	City of Vernon	Sunlaw Grogen
14	City of Pico Rivera	Pio Pico Elementary
14	Pico Water District	North Park Jr. HS
12	City of Pico Rivera	Durfee Elementary School
27	City of Pico Rivera	Rio Hondo Park
25	City of Pico Rivera	Pico Park
1	Montebello Land and Water	Washington School
1	San Gabriel Valley Water Co.	La Merced Jr. HS
30	Montebello Land and Water	Montebello HS
33	Montebello Land and Water	Montebello City Park
20	Montebello Land and Water	Montebello Jr. HS
32	San Gabriel Valley Water Co.	Raquet Mountain
6	Cal. Water Service Co.	Bicknell Park
15	Cal. Water Service Co.	Cantwell/Sacred Heart HS
31	Montebello Land and Water	Acuna Park
52	San Gabriel Valley Water Co.	Grant Rae Park
49	City of Montebello	LA Dye & Wash (Alt C1 only)
346	Cal. Water Service Co.	Montebello Golf Club
104	City of Vernon	Pacific Fabrics
500	City of Vernon	LA Dye Works (Rainbow Div)
500	City of Vernon	LA Dye Works (Finish Div)
27	City of Huntington Park	Huntington Park High School
24	Cal. Water Service Co.	Mackie International
8	Cal. Water Service Co.	Lyon Christmas Tree Nursery
25	City of Commerce	New Crow
20	Cal. Water Service Co.	Comm Ref Energy
20	City of Commerce	SealRight Co.
9	Cal. Water Service Co.	Mimosa Nursery
3	Cal. Water Service Co.	Damas Nursery
28	City of Commerce	Ashland Oil/Prudential Overall
111	Cal. Water Service Co.	Westernex Ind. (Alt C1 only)
Demand (AFY)	Purveyors	Customer

5181 (C1)/5021 (C2)	Total	
20	Cal. Water Service Co.	Packing Corp of America
90	Cal. Water Service Co.	GNB Inc.
200	City of Vernon	Pabco Paper Products
447	City of Vernon	Aluminum Co. of America
333	Cal. Water Service Co.	Clorox Co.
124	Cal. Water Service Co.	Baker Commodities
605	City of Vernon	Tissurama
300	City of Vernon	Container Corp. of America
33	City of Vernon	Vernon Truck Wash
Demand (AFY)	Purveyors	Customer

Existing Utility Information

street sections. The cross sections, see Appendix "B", correspond to the various utilities and existing Appendix "D". From the utility information gathered, cross sections were able to be cut of typical information on the location of their utilities. A list of resources and contacts has been provided in features present along the alignment. All cities and agencies responsible for utilities in the vicinity of the alignment were contacted for

None of these crossings would prohibit the proposed pipeline from being constructed 57-inch RCP SD and a 108-inch RCP SD at the intersection of Tubeway Ave. and Telegraph Road Washington Blvd. and Yates Avenue. Along the Subalternate Alignment C2 the pipeline will cross a culvert, at the intersection of 26th St. and Garfield Ave. and a 51" RCP SD at the intersection of Along the Alternate C1 Alignment the recycled water line will cross a 10-feet x 6-feet RC SD Box RC SD Box. Crossings of large storm drain will also be encountered along the subalternate routes. Box and at the connection point at San Gabriel River Parkway the pipeline will cross a 13-feet x 5-feet alignment alternate. The crossings occur south of Bandini Ave on Downey Ave with a 11-feet x 10 storm drains, sewers, water lines and gas lines. Large storm drains are encountered throughout this typical with each alignment alternate (see Section 3.2.3 for description). Large utility crossings include feet RC SD Box, east of the Eastern Ave. and Bandini Ave. intersection with a 15-feet x 9-feet RC SD Alignment Alternate C encounters several large utilities as well as the Rio Hondo River which is

individual agency standards. utilities. In most cases, the pipeline will need to be encased in concrete or slurry backfilled per the Special consideration will need to be given towards the design of the pipeline around these existing and Bandini Ave., a 63" trunk sewer west of Garfield Ave, several oil lines in the vicinity of Tubeway Other notable utility crossings include a 39" Main Trunk Sewer east of the intersection of Eastern Ave Ave., and Corvette St., and a 14-foot utility structure at the Railroad corridor south of Ferguson Drive.

correctly and, when appropriate, approval of the pipeline alignment. Plans are to be submitted for their review for verification that existing improvements are shown All utility agencies are to be notified of the potential work as part of the final design scope of work.

3.4.4 Distinctive Construction

crossings and areas of contaminated soils. encountered which will require difficult and expensive construction. Areas that will hamper As the pipeline extends from Pico Rivera to Vernon along the Alternate C Alignment, areas will be channel crossings, freeway crossings, railroad crossings, restrictive utility

stronger pipe material can also be used to protect the piping from applied loads from the roadways. It that the recycled water line needs to be installed at a shallow depth, concrete encasement and/or for treatment and new material be brought in for backfill. constructed in close proximity to other utilities such as sewer, storm drain or water lines. In the case intersections or freeways. Concrete encasement of the pipeline can be used when the pipeline is railroad crossings, and may be used around channel crossings, and crossings of major surface street special piping materials as well as a concrete encasement can be used. Boring and jacking is typical at or the use of a slurry backfill. And in the case that the pipeline been installed at a shallow depth and expensive construction include boring and jacking the pipeline, the use of a concrete encasement Construction in areas of contaminated soil will require the contaminated materials to be hauled off-site is not expected the unusually deep construction will be Common methods of construction used to protect the pipeline or existing utilities and avoid difficult required anywhere along the alignment.

Typically the length and width of the pits do not allow for proper vehicle support. steel plates during non-working hours, but traffic is to be diverted around the pits at all times boring pit and receiving pit remain open for the duration of this procedure. The pits can be covered by boring a jacking installation of a pipeline can be costly and have significant impacts on traffic. The intersects Downey Ave., north of 26th Street. All of which will require boring and jacking as well. A Place. at the railroad crossings north of 45th St. on Downey Ave and the railroad corridor which encounters railroad crossings along Bandini Ave, west of Garfield Ave. and west of Bonnie Beach also crosses a railroad corridor running parallel to Bandini Ave. to the north. This alternate also be required at several crossing of railroads along Saybrook Ave ant Tubeway Ave. Subalternate C2 on Garfield Ave at the railroads crossing these roadways. For Subalternate C2, boring and jacking will jacking will be required. For Subalternate C1, boring and jacking will be required on Yates Ave., and the intersection of Montebello Ave. Also, south of Ferguson Ave., at the railroad corridor boring and Boring and jacking will be necessary along Beverly Blvd. at Paramount Ave, and in Lincoln Ave. at

large telephone conduits. box storm drains, Metropolitan Water District Lines, large diameter sewer lines, gas lines, oil lines and intersection of Eastern Ave. and Bandini Ave. There are many utilities which will require a slurry crossing near the connection point in San Gabriel River Pkwy and at the 15-feet x 9-feet SD east of the Shallow installation of the pipeline with concrete encasement will be required at a storm drain backfill in the vicinity of the recycled water line crossings. These utilities include large diameter or

pipeline will be necessary here as well due to lack of space beneath the overpass. the bridge. The alignment then crosses the 710 Freeway on Bandini Avenue. Boring and jacking of the Freeway. At the crossing of this freeway the it will be necessary to bore and jack the pipeline beneath Special structural support will be necessary to attach the pipe to the bridge. This length of pipe will be The crossing of the Rio Hondo River the pipe will be installed within the bridge that spans the river. At bridge and freeway crossings steel pipe will be necessary as well as careful design considerations of welded steel pipe. As the pipeline extends south on Garfield it will cross the Interstate

intersection is to be further analyzed to see if construction is feasible. prove extremely difficult due to the size, location and amount of utilities existing in this area. This Along Subalternate C2, at the intersection of Telegraph Rd and Tubeway Ave., construction could

3.4.5 Easement Acquisition

roadways mentioned in Section 3.2.1. The acquisition of easements may be necessary for some of the Easement acquisition can be limited if the pipeline is built in the public right-of-way. The Alignment service laterals, however. C will make use of the public right-of-way as it is to be designed in the major public

3.4.6 Permits

The following agencies will require permits for this alignment:

- City of Pico Rivera
- City of Montebello
- City of Commerce
- City of Monterey Park
- City of Bell
- City of Commerce
- City of Vernon
- Burlington North Santa Fe Railroad (BNSF)
- Union Pacific Railroad (UPRR)
- Metrolink
- Caltrans
- Los Angeles County Department of Public Works, Flood Control
- Cal OSHA Mining and Tunneling Unit

railroads is the preference so as to minimize disturbance to railway traffic. require a permit for construction. As mentioned above, boring and jacking of the pipe beneath the Permits are generally required for all construction with in cities. The specific railroad companies also

3.4.7 Traffic Control

agencies may require the pipeline to be constructed via bore and jack method when crossing major surface streets receive heavy volumes of traffic. For this alignment alternate, the major streets which intersections. the street which would minimize construction interference with normal traffic patterns. Jurisdictional Downey Avenue. To mitigate traffic impacts, the proposed pipeline should be placed in a location of receive the highest volume of traffic include Beverly Boulevard, Lincoln Avenue, Bandini Avenue and The alignment passes through a mix of heavy residential and heavy industrial areas. In these areas the

contractor may be required to build specific parts of the alignment during school closures or restricted lane and street closures and the effect of construction on local residents, businesses and schools. The For all of the streets that are to be impacted by the proposed alignment, traffic control shall minimize

of the workday, the trench can be steel plated to provide full lane openings for heavy traffic in stages to ensure that at least one of two lanes remains open. conditions. traffic control does not typically benefit. With open trench construction, installation can be performed Although boring and jacking across major intersections may seem better than open trench installation, Bore and jack pits do not provide the same flexibility. If installation is incomplete at the end If the pits are located within the

drives into the pits. The K-rail remains in place 24-hours a day until the bore is complete is complete, K-rail is required around the boring and jacking pits to ensure that no one unintentionally large to provide proper traffic loading support from steel plates. Since the pits remain until installation roadway, traffic control must be provided until the installation is complete because the pits are too

3.4.8 Cost/Benefit Ratio

are 0.86 and 0.80 respectively. cost/benefit ratio is included as part of Appendix C. As shown, the results for Alternates C1 and C2 This ratio was developed in a method outlined by the West Basin Municipal Water District. ratio greater than one (1) reflects a cost effective alignment option for the same present worth analysis. outweigh the present worth revenue generated by the installation of the line for a 20-year period. A from customers and grants. Ratios less than one (1), conclude that the present worth capitol costs customers by weighing the capitol, operational, and maintenance costs against the revenue generated included as Appendix E. The estimates were used to develop a cost benefit ratio for each alignment. The cost/benefit ratio represent the relative cost effectiveness of constructing a pipeline extension to Preliminary cost estimates were developed for each alignment alternate as part of this report and are

3.5 Alignment Comparison

constructing the pipeline, whereas a rating of (5) represents the least favorable situation. alternate and rates the criteria a scale of 1-5. A rating of (1) represents the most favorable situation for Evaluation Table in Appendix "A" breaks down specific criteria associated the probability of using alternative construction methods such as boring and jacking. The Alternate businesses, potential issues in constructing the pipeline due to utility conflicts and existing features. includes the cost of constructing the pipeline, impacts of the construction on traffic, residents and Two tables were created to evaluate each of the alignments based on several criteria. This criteria with each alignment

the service line for connection and constructability of that service line. The resultant ranking is then customers to connect to the proposed recycled water line. The criteria used in this evaluation includes used as part of the Alternate Evaluation Table to assist in determining the best alignment. the expected usage of recycled water in acre feet per year (AFY), the type of facility to connect, the of potential users for each alignment alternate. This table evaluates the likelihood of the potential Also included in Appendix "A" is the Potential Customers Table which has compiled all of the

These tables along with the cost/benefit ratio developed, determine the most sensible alignment for

4.0 CONCLUSION

establishment and evaluation of a recommended alignment that included pipeline material and sizes control, construction costs, ability to provide recycled water to potential customers, the cost/benefit through the City of Commerce to Bandini Avenue. At Bandini Ave. the alignment extends west on locations for pressure reducing stations, and preliminary construction cost estimate ratio, and other engineering, financial, and community factors. A matrices was created to weigh the Avenue. Each alternate was evaluated based on constructability, considering utility corridors, traffic Bandini Ave., to Downey Ave. in Vernon and eventually to the connection point at 50th St. and Boyle Montebello Golf Course can be serviced by the pipeline. Alternates C1 and C2 are routed southerly Vernon, and eventually to the connection point at 50th Street and Boyle Ave. Alignment B follows a Montebello to 4th Street, then extends down 4th to Olympic Blvd. where it makes it way west into San Gabriel River Parkway and Beverley Blvd. and continues The 4 alternates were named Alternate A, B, C1, and C2. Alternate A begins at the intersection of the The Preliminary Design Report investigated 4 alignment alternates for the Montebello Loop pipeline advantages but through Montebello is routed further north along Lincoln Ave. and disadvantages of each alignment. The west along Beverly Blvd., investigation resulted so that the

the best overall cost/benefit ratio results and the best rating among the alternates within the matrices. had the least amount of construction issues, had less of an impact to local business than the others, had amount of bored crossings, existing utility issues, traffic control and the possibility of construction change orders. Alternate B provided the most cost effective means of constructing this pipeline as it constructability issues. Alternates C1 and C2 were eliminated due to the length of each pipeline, the Alternate A was eliminated due to traffic control issues, heavy impact to the local businesses, and Of the 4 alternates, Alternate B was determined to be the most advantageous of the alignments

shall vary in pressure class from 150 psi to 300 psi, minimum working pressure. alignment will potentially require 8 bored crossings for railroads and major intersections. diameter pipe, and 37,000 feet of 8-inch diameter pipe for a total of 115,000 feet of pipeline. The The proposed alignment requires the construction of approximately 54,000 feet of 30-inch diameter pipe, 7200 feet of 24-inch diameter pipe, 400 feet of 20-inch diameter pipe, 16,000 feet of 12-inch

Construction is anticipated to take 3 years and cost approximately \$31,000,000

Appendix A

Matrices

Central Basin Municipal Water District Montebello Loop Pipeline Alignment Alternative Evaluation Table

ranking system for certain items is noted below. ranking represents the most favorable scenario, whereas a number "5" ranking represents the least desirable scenario. The alternative with the lowest cumulative total represents the best alternative for the project. The The following matrix was developed to assist in the determination of the most desirable alignment. A number "1"

Major Items	Alternative A	Alternative B	Alternative C1	Alternative C2
Lengths of Pipe (III)		2	3	4
Construction Costs (II)		2	3	4
Customer Connections (IV)	3	3	3	ယ
Bored Crossings (I)	3	2	5	5
Constructability	3	3	3	4
Impacts to Residents and Businesses	4	3	2	ယ
Totals:	15	15	20	23
Ranking:	2	_	3	4

Minor Items

Ranking:	Totals:	Traffic Intensity	Traffic Control	Probability of Change Orders	Probability of Utlity Conflicts
2	15	4	5	2	З
_	13	3	4	3	ဒ
4	16	3	5	4	3
3	15	အ	5	3	4

Overall Weighted Rating (V):

ယ

(I)Borings: 1-4 borings = (1), 5-8 = (2), 9-12 = (3), 13-16 = (4), 17-20 = (5)
(II)Costs are rated based on the ranking of least expensive (1) to most expensive (4)
(III)Lengths are rated based on ranking of shortest length of pipeline (1) to longest length of pipeline (4)
(IV)For Customer Connection rankings, see Potential Customers Table, Appendix A
(V) The weighted rating = [(Major Items Ranking x 2) + (Minor Item Ranking x .5)]/2

Montebello Loop Pipeline Alignment Study **Central Basin Municipal Water District Potential Customers Table**

The following table was developed to assist in the determination of the likelihood that a potential customer would connect to the proposed recycled water main. A number "1" ranking represents the most favorable ranking whereas a ranking of "5" represents the least favorable ranking.

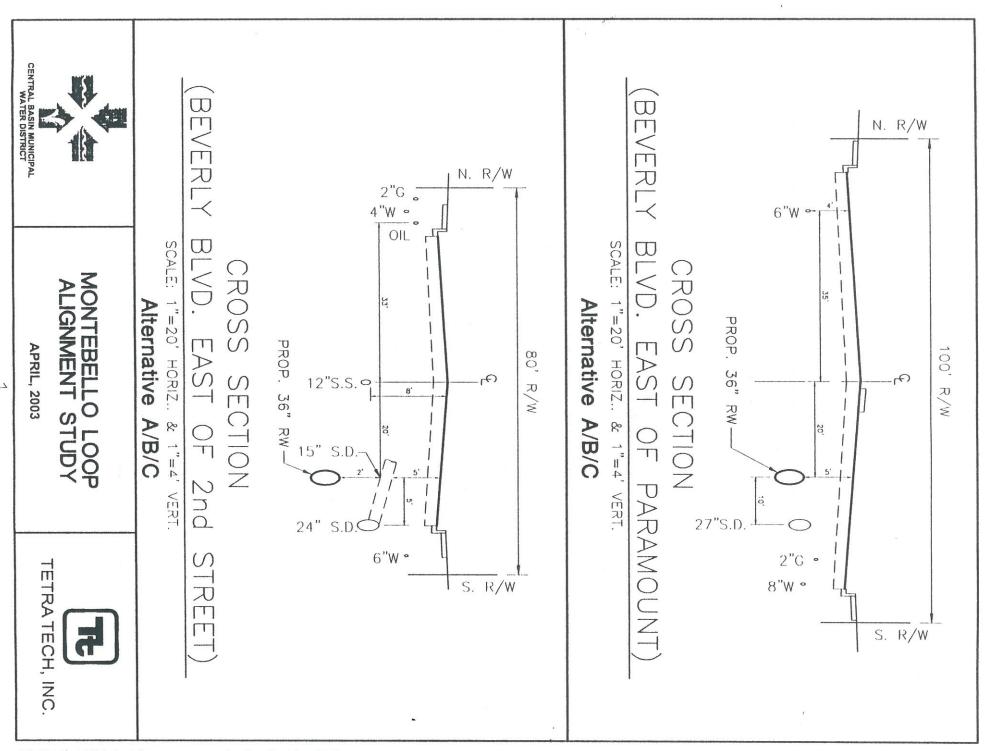
Notes:	Keshbaff Knitting	La Merced Jr. High School	Raquet Mountain	Grant Rae Park	Westernex Ind.	Washington School	Vernon Truck Wash	Tissurama	Sunlaw Grogen	SealRight Co.	Saybrook Park	Rio Hondo Park	Reggie Rodriguez Park	Pio Pico Elementary	Pico Park	Packing Corp. of America	Pacific Fabrics	Pabco Paper Products	North Park Jr. High School	New Crow	New Calvalry Cemetery	Montebello Jr. High School	Montebello High School	Montebello Golf Club	Montebello City Park	Mimosa Nursery	Mackie International	Lyon Christmas Nursery	LA Dye Work (Rainbow Div.)	LA Dye Work (Finish Div.)	LA Dye & Wash	Huntington Park High School	GNB Inc.	Fremont School	Filtrol Corp./Pacific Anchor Chemical	Durfee Elementary School	Damas Nursery	Container Corp of America	Comm Ref Energy	Colortex Dve Finishina	Clorox Co.	Cantwell/Sacred Heart HS	Caltrans 710/5	Bicknell Park	Baker Commodities	Ashland Oil/Prudential Overall	Aluminum Co. of America	Acuna Park		Customer Name
	Los Angeles	Montebello	Montebello	Montebello	Commerce	Montebello	Vernon	Vernon	Vernon	Commerce	East Los Angeles	Pico Rivera	Montebello	Pico Rivera	Pico Rivera	Vernon	Maywood	Vernon	Pico Rivera	Commerce	East Los Angeles	Montebello	Montebello	Montebello	Montebello	Commerce	Commerce	Commerce	Los Angeles	Los Angeles	Montebello	Huntington Park	Vernon	Montebello	Vernon	Pico Rivera	Commerce	Vernon	Commerce	Commerce	Vernon	Montebello	East Los Angeles	Montebello	Vernon	Commerce	Vernon	Montebello		Location
		San Gabriel Valley Water Co.	San Gabriel Valley Water Co.	San Gabriel Valley Water Co.	Cal. Water Service Co.	Montebello Land and Water	City of Vernon	City of Vernon	City of Vernon	City of Commerce	Cal. Water Service Co.	City of Pico Rivera	Montebelio Land and Water	City of Pico Rivera	City of Pico Rivera	Cal. Water Service Co.	City of Vernon	City of Vernon	Pico Water District	City of Commerce	Cal. Water Service Co.	Montebello Land and Water	Montebello Land and Water	Cal. Water Service Co.	Montebello Land and Water	Cal. Water Service Co.	Cal. Water Service Co.	Cal. Water Service Co.	City of Vernon	City of Vernon	City of Montebello	City of Huntington Park	Cal. Water Service Co.	Montebello Land and Water	City of Vernon	City of Pico Rivera	Cal. Water Service Co.	City of Vernon	Cal. Water Service Co.	Cal. Water Service Co.	Cal. Water Service Co.	Cal. Water Service Co.	City of Commerce	City of Vernon	Montebello Land and Water		Purveyors			
	230	290	270	270	230	290	290	270	230	290	270	270	290	290	270	290	230	290	290	250	290	290	290	230	290	290	290	290	230	230	230	270	290	290	250	290	290	250	270	230	270	290	290	290	290	270	290	290		Fees
	322	3	32	52	111	-	33	605	250	20	45	27	20	13.8	25	20	104	200	14	25	20	20	30	346	33	6	24	8	500	500	49	27	90	_	90	12	ω	300	30	333	64	15	_	6	124	28	447	31	Actual	Demar
		51	4	ယ	22	თ	4	1	_	5	ω	4	5	ഗ	4	5	2	1	5	4	თ	თ	4	1	. 4	5	ÇI.	5	1	_	3	4.	ω	5	ω	Ch	5	1	4		ω	5	5	S.	_1	4	-	4	Ranking	Demand (AFY)
	ω	2	ω	_	3	2	2	4	ω	4	_	1	_	2	_	ڻ.	4	5	2	4	_	2	2	1	-	1	ហ	1	3	3	3	2	4	2	သ	2	<u> </u>	4	3	3	ω	>	N		4	3	3		Facility Type (II)	
	<u> </u>	2	N	3	2	5	1	3	1	3	_	З	3	4	ω	1,5 (III)	4	4	2	4	_	2	4	2	4	1	5	4	4	4	2	3	1,5 (III)	-	3	2	1	4	3	-	1.5 (III)	4	2	_	1,4 (III)		3	-	Length of Service	Probat
	_ · (သ	2	-	3	5	2	3	-	N		3	2	3	2	1,4 (III)	3	4	3	5	-4	3	3	4	5	1	4	2	3	3	2	3	2,4 (III)	_	3		1	4	Jn .		1.4 (III)	2	_	2	1,3 (III)	_	4	-	Constructability	Probability of Connection
	2	2	2	2	3	4	2	3	2	ω	_	Ŋ	2	3	2	2,5 (III)	4	4	2	4	_	2	3	2	3	_	5	2	3	3	2	ဒ	2,4 (III)		ယ	2	1	4	4	2	2,4 (III)	2	2	-	2,4 (III)	2	3	-	Overall	
	-			2		5	ω	2	_			3	4	4	3	5	ဒ	3	4		3	4	4		4	ω	5	4	2	2		3	3	3	3	ω	3	3	4	1	ω	3	ω		1		2		Alt A	
	-	4	ω	2		5	ω	N	_			ω		4	ω	5	ω	ω	4		ω	4	4	2	4	အ	G1	4	2	2		3	3		3	ω	ω	ω.	4	1	ω	3	З	3	-1		2	3	Alt B	Overa
		4	ω	2	N	5	ω	2		4	2	ω		4	ω	4	З	ω	4	4	з	4	4	2	4	ယ	5	4	2	2	အ	ဒ	4		3	3	ω	ω	4		3	ω	ω	ω	သ	ω	2	ω	Alt C1	Overall Rating
		4	3	2		5	ω	2	_	4	2	ω		4	3	4	ယ	သ	4	4	3	4	4	2	4	ω	ហ	4	2	2		3	4		3	ω	ω	ω	4		ω	<u>ب</u>	ω	ω	ω	ω	2	3	Alt C2	

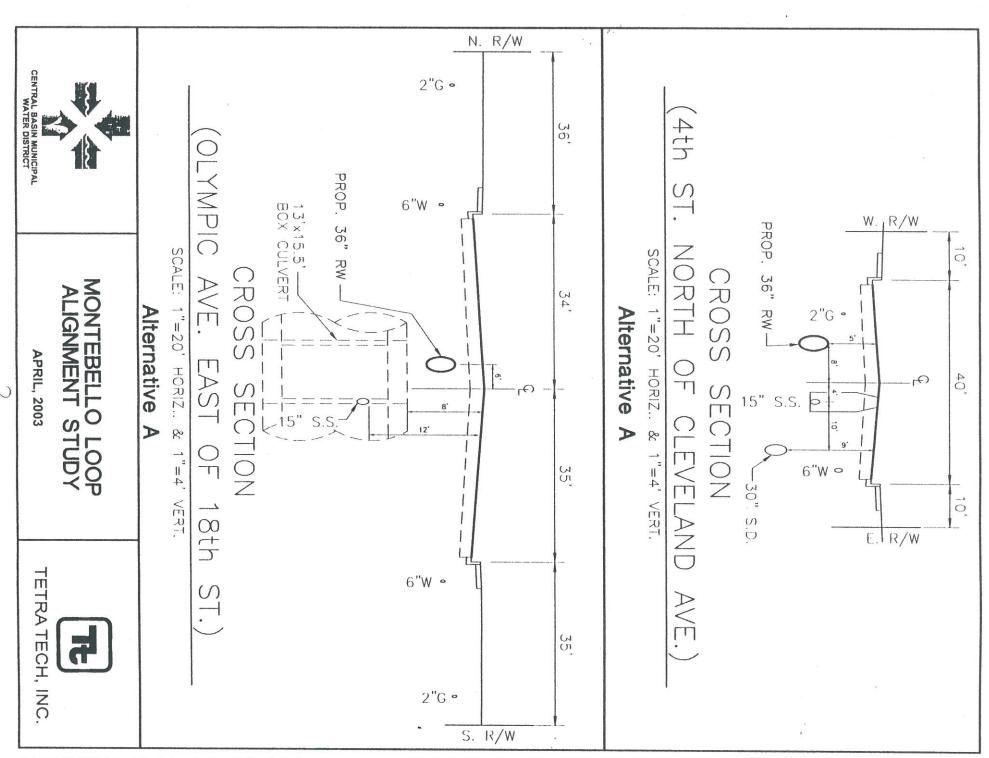
(I) The overall rating equals the average rating of the customers per alignment
(I) The overall rating equals the average rating of the customers per alignment
(II) The "Facility Type" ratings are as follows: Parks/Golf Courses = (1), Schools/Public Facilities = (2), Process Facilities = (3), Manufacturing = (4), General Business = (5)
(II) Rankings having two values are due to facilities having possible service connections to different alignment alternatives. In each case, the higher rantings (1 being the highest) pertain to alignment alternative A or B.

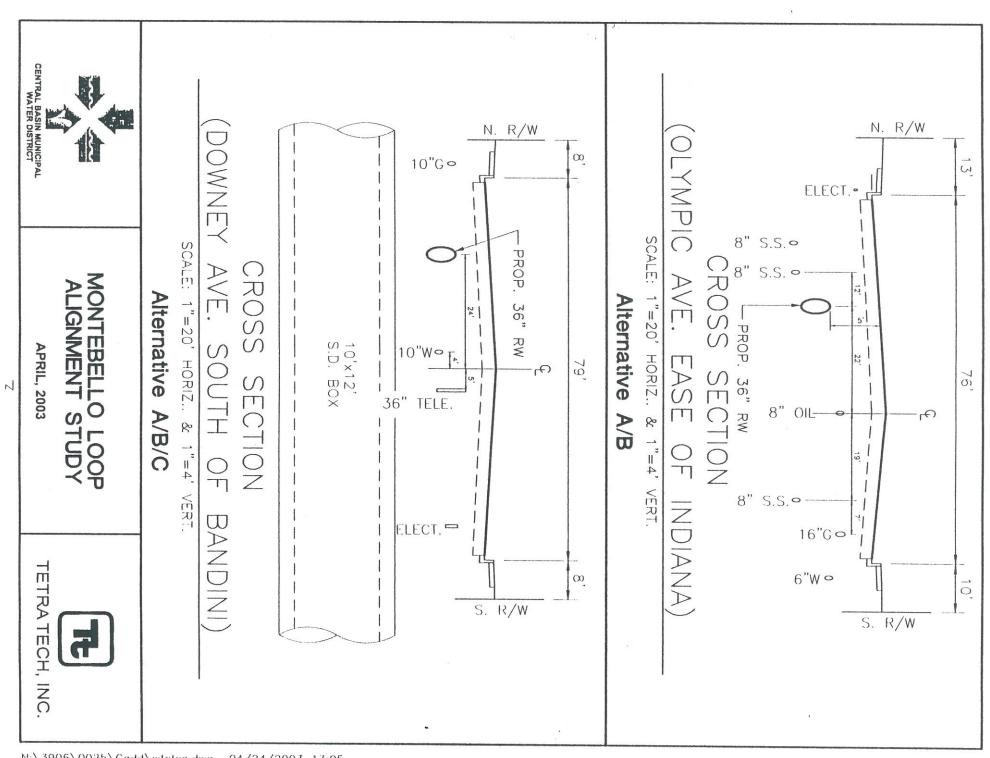
Rating per Demand	4633	5028	1
Sum of Ratings:	115	121	137
	CONTRACTOR OF THE PARTY OF THE	OPERATOR SECURITY AND AND ADDRESS OF THE ADDRESS OF	

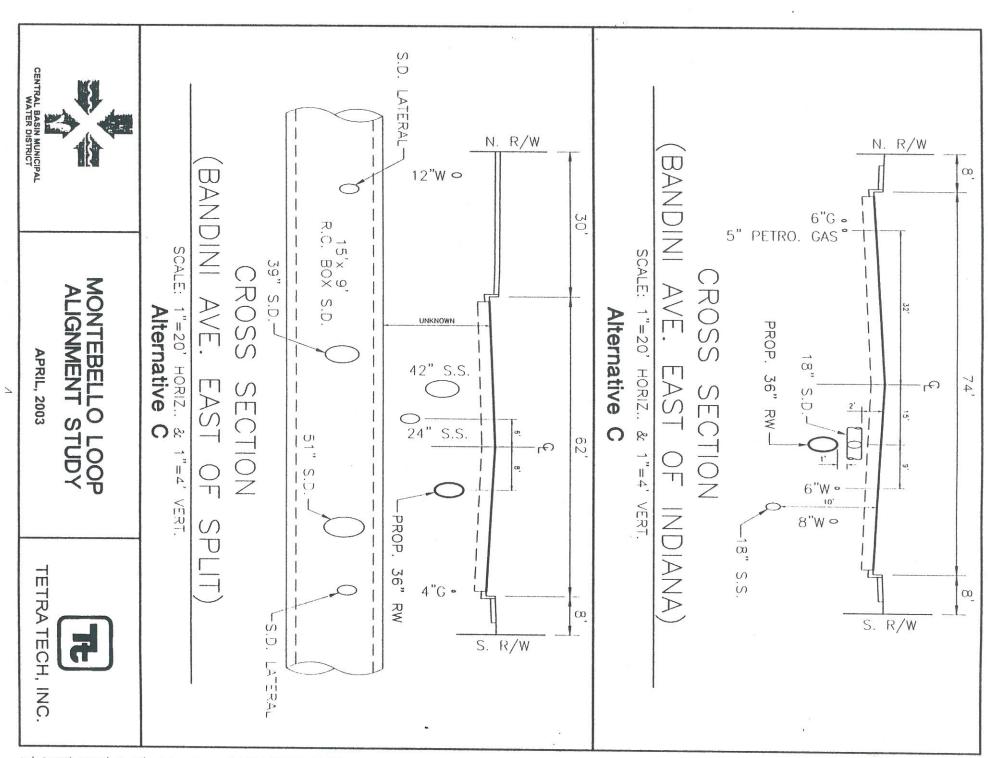
Appendix B

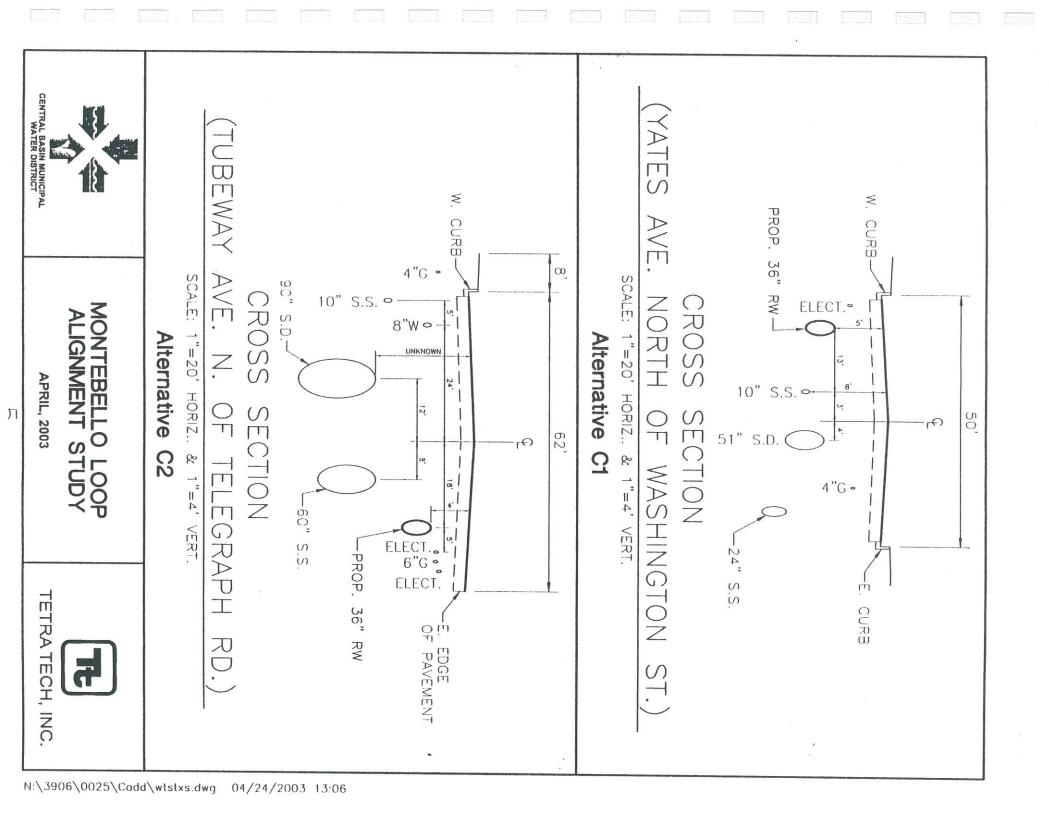
Alignment Cross Sections











Appendix C

Cost/Benefit Ratio

Montebello Loop Alignment Alternatives Cost/Benefit Ratio

ALIGNMENT	LATERALS INCLUDED	LATERALS EXCLUDED
Alternative A	Bandini Ave	
Alternative B	Bandini Ave, Montebello GC	
Alternative C1	Montebello GC	
Alternative C2	Montebello GC	

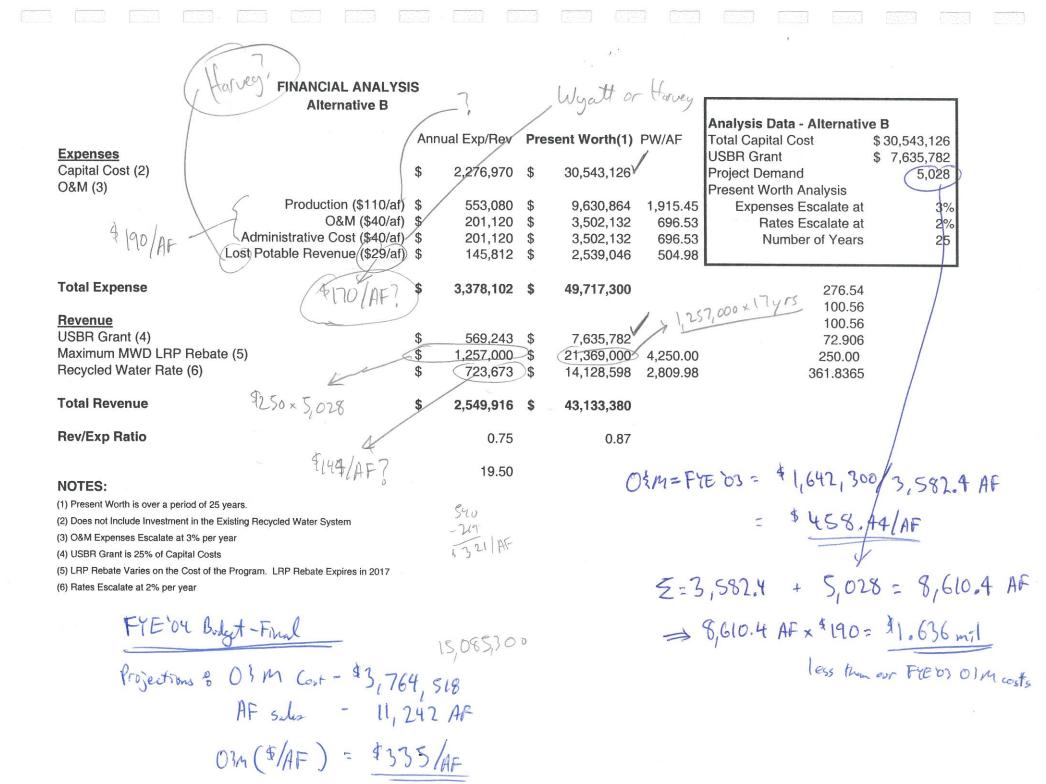
4633	5028	5181	5021
\$29,327,231	\$30,543,126	\$35,735,376	\$35,606,806
\$8 874 969	\$9 630 864	\$9.923.927	\$9.617.456
\$3,227,005	\$3,502,132	\$3,608,701	\$3,497,257
\$3,227,005	\$3,502,132	\$3,608,701	\$3,497,257
\$2,339,578	\$2,539,046	\$2,616,308	\$2,535,511
\$46,995,081	\$49,717,300	\$55,493,012	\$54,754,286
			* 000
\$19 590 250	\$21,369,000	\$22.019.250	\$21.339.250
\$12,232,090	\$14,128,598	\$16,505,970	\$13,551,290
\$39,254,148	\$43,133,380	\$47,459,064	\$43,792,241
0.84	0.87	0.86	0.80
	\$29,327,231 \$8,874,262 \$3,227,005 \$3,227,005 \$3,227,005 \$2,339,578 \$7,331,808 \$19,690,250 \$12,232,090 \$39,254,148		\$30,543,126 \$9,630,864 \$3,502,132 \$3,502,132 \$3,502,132 \$2,539,046 \$7,635,782 \$21,369,000 \$14,128,598 \$43,133,380

- (1) Present Worth is over a period of 25 years.
- (2) Does not Include Investment in the Existing Recycled Water System
- (3) O&M Expenses Escalate at 3% per year
- (4) LRP Rebate Varies on the Cost of the Program. LRP Rebate for up to 10,500 AFY.
- (5) Rates Escalate at 2% per year
- (6) Ratio does not include costs for engineering, construction management, or District staff time
- (7) Ratio does not include costs for land acquisition and easements

FINANCIAL ANALYSIS Alternative A

				_			Analysis Data - Alternativ	
_		An	nual Exp/Rev	Pre	esent Worth(1)	PW/AF	Total Capital Cost	\$ 29,327,231
Expenses							USBR Grant	\$ 7,331,808
Capital Cost (2)		\$	2,186,326	\$	29,327,231		Project Demand	4,633
O&M (3)							Present Worth Analysis	
	Production (\$110/af)	\$	509,630	\$	8,874,262	1,915.45	Expenses Escalate at	3%
	O&M (\$40/af)	\$	185,320	\$	3,227,005	696.53	Rates Escalate at	2%
	Administrative Cost (\$40/af)	\$	185,320	\$	3,227,005	696.53	Number of Years	25
	Lost Potable Revenue (\$29/af)	\$	134,357	\$	2,339,578	504.98		
Total Expense		\$	3,200,953	\$	46,995,081		254.815	
							92.66	
Revenue							92.66	
USBR Grant (4)		\$	546,582	\$	7,331,808		67.1785	
Maximum MWD LRP Rebate	9 (5)	\$	1,158,250	\$	19,690,250	4,250.00	250.00	
Recycled Water Rate (6)		\$	626,533	\$	12,232,090	2,640.21	313.2665	
Total Revenue		\$	2,331,365	\$	39,254,148			
Rev/Exp Ratio			0.73		0.84			
.=								
			20.16					
NOTEO								

- (1) Present Worth is over a period of 25 years.
- (2) Does not Include Investment in the Existing Recycled Water System
- (3) O&M Expenses Escalate at 3% per year
- (4) USBR Grant is 25% of Capital Costs
- (5) LRP Rebate Varies on the Cost of the Program. LRP Rebate Expires in 2017
- (6) Rates Escalate at 2% per year



FINANCIAL ANALYSIS Alternative C1

							Analysis Data - Alternativ	e C1
		An	nual Exp/Rev	Pre	esent Worth(1)	PW/AF	Total Capital Cost	\$ 35,735,376
Expenses						E .	USBR Grant	\$ 8,933,844
Capital Cost (2)		\$	2,664,049	\$	35,735,376		Project Demand	5,181
O&M (3)							Present Worth Analysis	
	Production (\$110/af)	\$	569,910	\$	9,923,927	1,915.45	Expenses Escalate at	3%
	O&M (\$40/af)	\$	207,240	\$	3,608,701	696.53	Rates Escalate at	2%
	Administrative Cost (\$40/af)	0.00	207,240	\$	3,608,701	696.53	Number of Years	25
Los	st Potable Revenue (\$29/af)	\$	150,249	\$	2,616,308	504.98		
Total Expense		\$	3,798,688	\$	55,493,012		284.955	
							103.62	
Revenue							103.62	
USBR Grant (4)		\$	666,012	\$	8,933,844		75.1245	
Maximum MWD LRP Rebate (5	5)	\$	1,295,250	\$	22,019,250	4,250.00	250.00	
Recycled Water Rate (6)		\$	845,443	\$	16,505,970	3,185.87	422.7215	
Total Revenue		\$	2,806,705	\$	47,459,064			
Pay/Evn Patio			0.74		0.00			
Rev/Exp Ratio			0.74		0.86			
			19.77					

- (1) Present Worth is over a period of 25 years.
- (2) Does not Include Investment in the Existing Recycled Water System
- (3) O&M Expenses Escalate at 3% per year
- (4) USBR Grant is 25% of Capital Costs
- (5) LRP Rebate Varies on the Cost of the Program. LRP Rebate Expires in 2017
- (6) Rates Escalate at 2% per year

FINANCIAL ANALYSIS Alternative C2

				Analysis Data - Alternative C2			
6 *	A	nnual Exp/Rev	Pre	esent Worth(1)	PW/AF	Total Capital Cost	\$ 35,606,806
Expenses						USBR Grant	\$ 8,901,702
Capital Cost (2)	\$	2,654,464	\$	35,606,806		Project Demand	5,021
O&M (3)						Present Worth Analysis	
Production (\$110/af)	\$	552,310	\$	9,617,456	1,915.45	Expenses Escalate at	3%
O&M (\$40/af)	\$	200,840	\$	3,497,257	696.53	Rates Escalate at	2%
Administrative Cost (\$40/af)		200,840	\$	3,497,257	696.53	Number of Years	25
Lost Potable Revenue (\$29/af)	\$	145,609	\$	2,535,511	504.98		
Total Expense	\$	3,754,063	\$	54,754,286		276.155	
						100.42	
Revenue						100.42	
USBR Grant (4)	\$	663,616	\$	8,901,702		72.8045	
Maximum MWD LRP Rebate (5)	\$	1,255,250	\$	21,339,250	4,250.00	250.00	
Recycled Water Rate (6)	\$	694,103	\$	13,551,290	2,698.92	347.0515	
Total Revenue	\$	2,612,969	\$	43,792,241			
Rev/Exp Ratio		0.70		0.80			
		20.95					

- (1) Present Worth is over a period of 25 years.
- (2) Does not Include Investment in the Existing Recycled Water System
- (3) O&M Expenses Escalate at 3% per year
- (4) USBR Grant is 25% of Capital Costs
- (5) LRP Rebate Varies on the Cost of the Program. LRP Rebate Expires in 2017
- (6) Rates Escalate at 2% per year

Appendix D

Memorandum



Memorandum

Date: April 14, 2003

To: John Robinson

cc: Jim Leahy

From: Kent Wilson

Subject: Montebello Loop Alignment Agency Impact Assessments

information needed to complete this part of the alignment study. These were: determined. The following agencies were contacted: County of Los Angeles, City of Four specific questions were asked of each representative and their staff to gather the Commerce, City of Bell, City of Pico Rivera, City of Montebello, and City of Vernon The information provided in this assessment was gathered by meeting with City and County representatives based on where the proposed pipeline route was conceptually

- List what businesses and/or facilities share this roadway. Please point out all sensitive sites. facilities of importance and sensitive nature such as fire departments or security
- S 12 What is the existing sub-surface infrastructure on this roadway?
- roadway. Please provide the construction-planned documentation. List current or future projects planned within the next three years for this
- 士 this roadway? What sensitive traffic intersections pose a possible concern to construction within

provided by each of the six agencies City and County representatives. Documents Appended herein are the assessments and data, which were compiled by the information received and verbal commentary was provided to Jim Leahy on March 27, 2003

County of Los Angeles (East)

of Los Angeles County. The proposed subject streets lie within the boundaries of an unincorporated eastern area

county ordinance is found under file 0-0 sections \$30.1. under a two-year moratorium that prohibits the Los Angeles County issuance of permits except to satisfy the needs of health, fire protection and public welfare. A detail of the Avenue, Saybrook Avenue, renovation along Olympic Boulevard between four major traffic intersections: Rowan roadway for heavy traffic use. The subject roadway has undergone a full street paving the west end and South Concourse Avenue on the east end. This stretch is a major Route "A" is proposed to go the length of Olympic Boulevard between Lorena Street or Telegraph Road, and Vancouver Avenue. The roadway is

utilities run parallel underneath Olympic Boulevard between Arizona Avenue to Laverne Avenue, Gage Avenue, East of 710 freeway, Arizona Avenue, Laverne Avenue, Gerhart Simmons Avenue, and Garfield Avenue to South Concourse Avenue. Avenue, Goodrich Boulevard to Avenida Esteban Torres, just west of Gerhart Avenue to Avenue, Hendricks Avenue, Saybrook Avenue, and Garfield Avenue. Water and sewer Boulevard and crosses through the following streets: Olympic Boulevard at Ditman The subject Route "A" has a water and sewer utility, which runs along Olympic

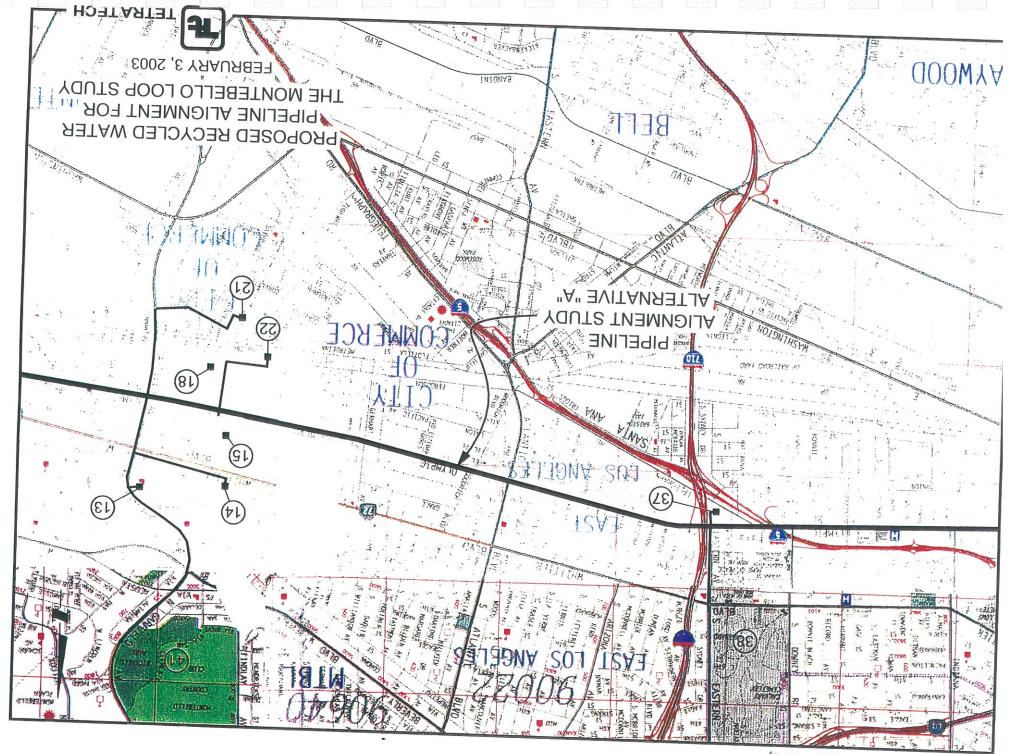
Avenue between Hereford Drive and Whittier Boulevard Hereford Drive and Saybrook The subject Route "B" has water and sewer utilities that cross through the intersection of Avenue while running parallel underneath Saybrook

Plans of utilities and County ordinances are available upon request

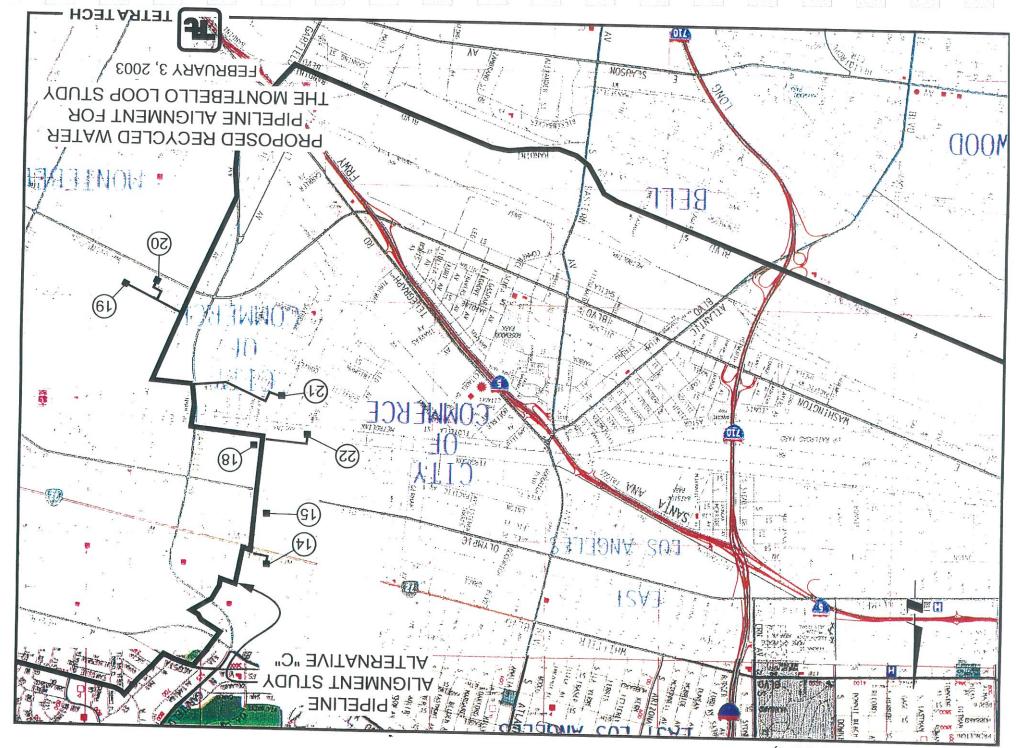
Contact: Angela George

Title: Civil Engineer Phone Number: (626) 458-3109

Contact: Gus Aranki Title: Construction Inspector Phone Number: (626) 458-3119



(CITY OF EAST LOS ANGELES, SHEET 1 OF 2)



(CILL OF EAST LOS ANGELES, SHEET 2 OF 2)

City of Commerce

The proposed subject streets are located on the north and northeast side of the City's

Olympic Boulevard between Goodrich Boulevard and Gerhart Avenue sewer line have pinpointed utility as running beneath Olympic Boulevard between companies. Utilizing information provided by the County of Los Angeles, a water and has been obtained for city projects by working in conjunction with the various utility At this time, the City of Commerce does not maintain record maps of utilities. Such data Goodrich Boulevard and Avenida Esteban Torres. Water and sewer utilities cross

Smithway Street, and Ferguson Drive between Gerhart Avenue and Westside Drive Proposed Route "C1" has water and sewer lines running parallel to the following streets: Boulevard to the Rio Hondo River, Tubeway Avenue between Telegraph Road and eastern border of Bell on Bandini Boulevard, Telegraph Road between

north of Washington Boulevard on Garfield Avenue. A final portion of utility is located Bandini Boulevard, east of the City of Bell border. Another small portion is found just Proposed Route "C2" has a small portion of water and sewer utilities running below underneath Ferguson Drive, east of Carfield Avenue and ending at Gerhart Avenue

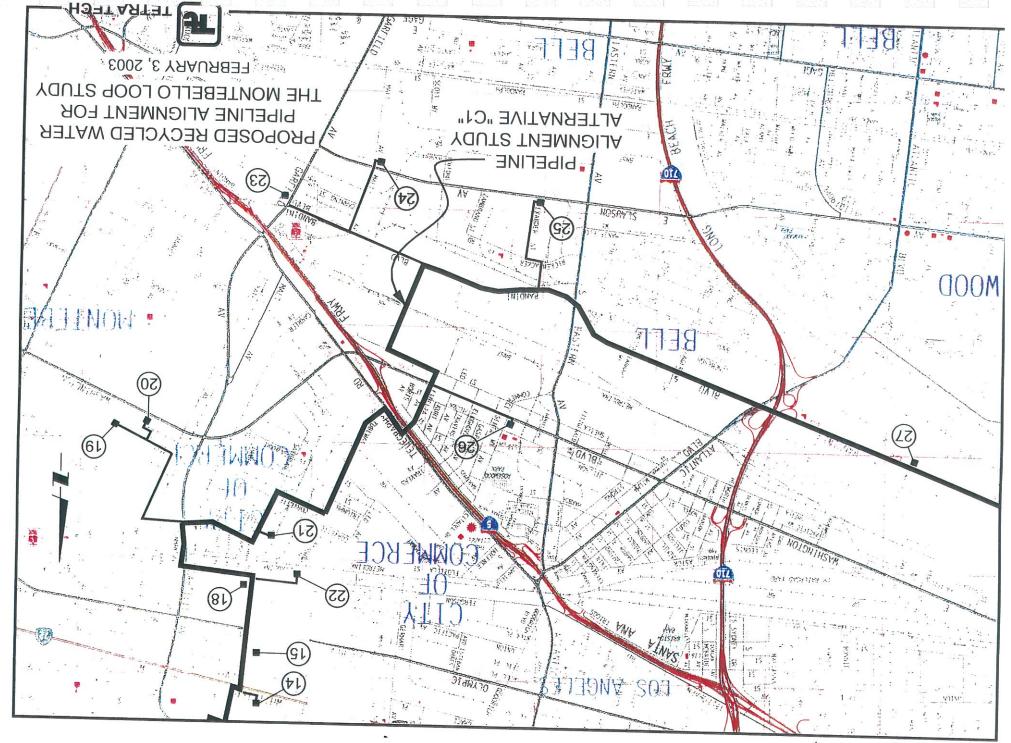
come from the City of Vernon Bandini Boulevard are not favored, as that portion of roadway is under a moratorium. route was also proposed by the City of Bell as a sound alternative to current proposed Boulevard going northbound, to Washington Boulevard going eastbound. This alternative future construction plans for street repair would be most ideal if the proposed line would City of Commerce Planning Department also stated that a possible alternative route per The City of Commerce has stressed that any proposed projects that would run along going eastbound on Bandini Boulevard, to Atlantic

the day, which need to access the number of industrial, commercial and retail areas along impacts on traffic flow and roadway capacity. the proposed roadways. Recent road construction in the past has proven to have major Furthermore, the City of Commerce has a high volume of commercial traffic throughout

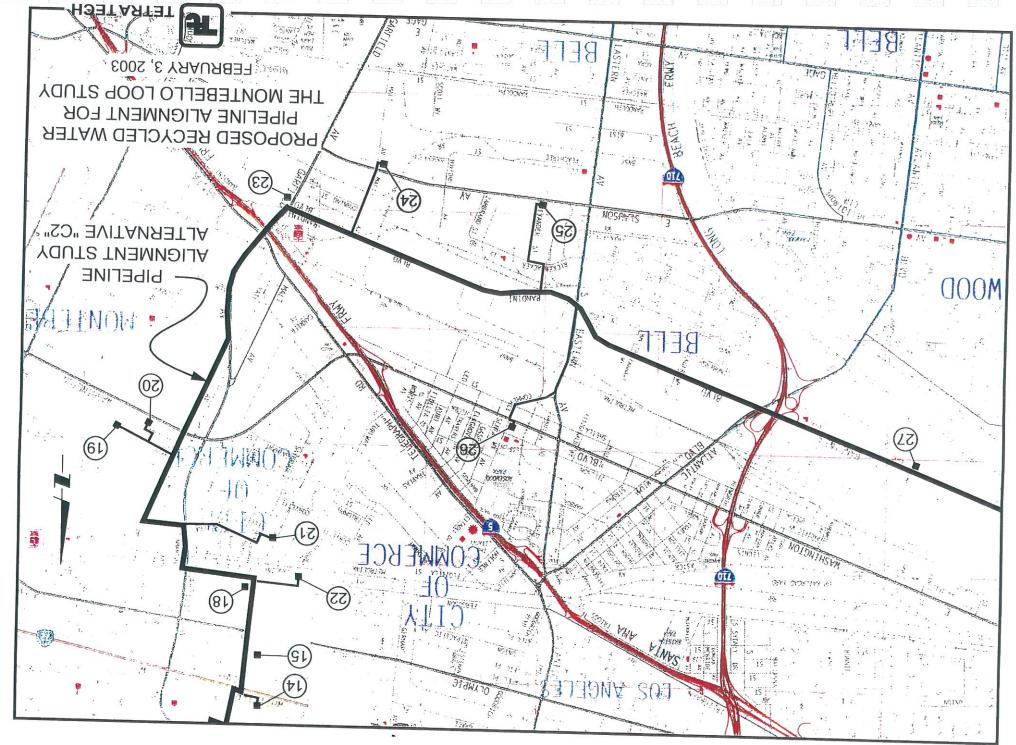
documentation and city ordinance of moratorium is available upon request. Lists of businesses and facilities that share the proposed subject roadway.

Contact: Larry P. Garcia Title: Public Service Supervisor Phone Number: (323) 887-4451

Contact: Maria E. Ibarra Title: Business License Officer Phone Number: (323) 722-4805



(CILL OF COMMERCE, SHEET 2 OF 3)



(CITY OF COMMERCE, SHEET 3 OF 3)

CITA OF COMMISSION

The proposed subject streets are located on the north and northeast side of the City's

companies. Utilizing information provided by the County of Los Angeles, a water and Olympic Boulevard between Goodrich Boulevard and Gerhart Avenue has been obtained for city projects by working in conjunction with the various utility Goodrich Boulevard sewer line At this time, the City of Commerce does not maintain record maps of utilities. Such data have pinpointed utility and Avenida Esteban Torres. Water and sewer utilities cross as running beneath Olympic Boulevard between

Smithway Street, and Ferguson Drive between Gerhart Avenue and Westside Drive Boulevard to the Rio Hondo River, eastern border of Proposed Route "C1" has water and sewer lines running parallel to the following streets: Bell on Bandini Boulevard, Telegraph Road between Tubeway Avenue between Telegraph Road and Atlantic

underneath Ferguson Drive, east of Carfield Avenue and ending at Gerhart Avenue north of Washington Boulevard on Garfield Avenue. A final portion of utility is located Bandini Boulevard, east of the City of Bell border. Another small portion is found just Proposed Route "C2" has a small portion of water and sewer utilities running below

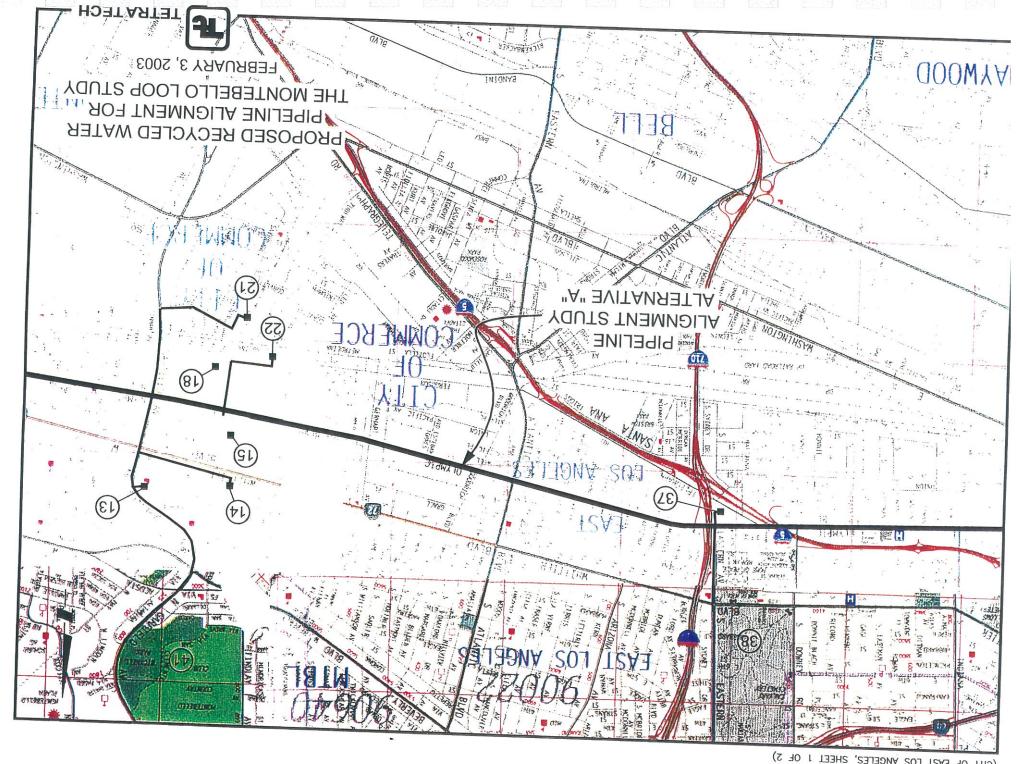
Boulevard going northbound, to Washington Boulevard going eastbound. This alternative come from the City of Vernon going eastbound on future construction plans for street repair would be most ideal if the proposed line would Bandini Boulevard are not favored, as that portion of roadway is under a moratorium route was also proposed by the City of Bell as a sound alternative to current proposed City of Commerce Planning Department also stated that a possible alternative route per The City of Commerce has stressed that any proposed projects that would run along Bandini Boulevard, to Atlantic

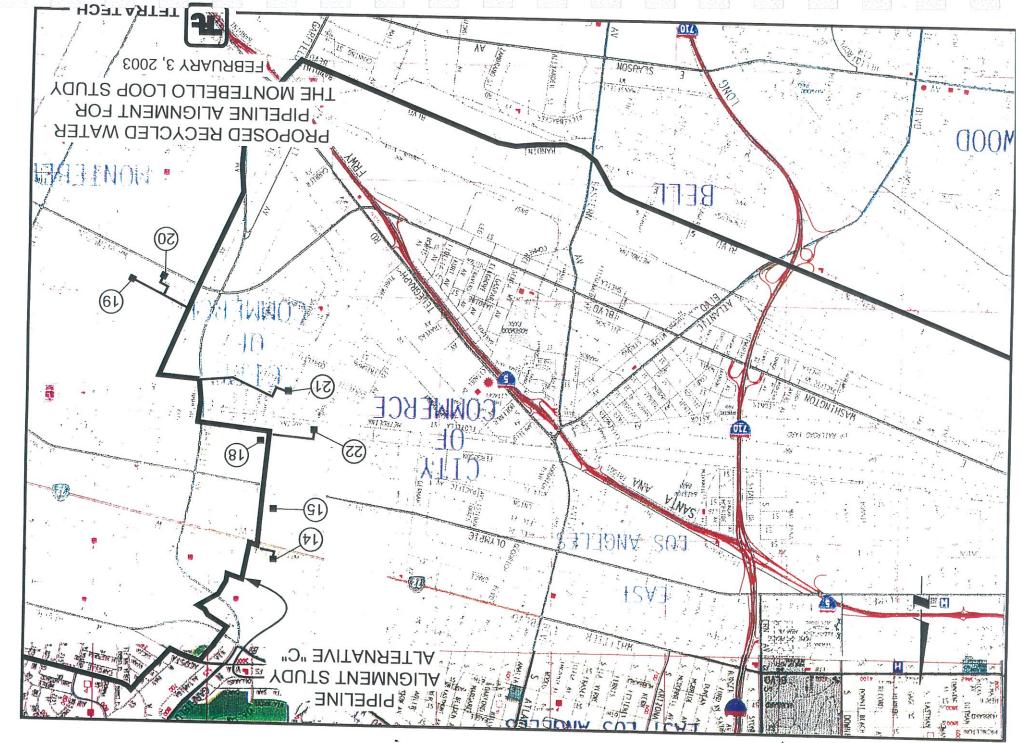
the day, which need to access the number of industrial, commercial and retail areas along impacts on traffic flow and roadway capacity. the proposed roadways. Recent road construction in the past has proven to have major Furthermore, the City of Commerce has a high volume of commercial traffic throughout

documentation and city ordinance of moratorium is available upon request Lists of businesses and facilities that share the proposed subject roadway.

Contact: Larry P. Garcia
Title: Public Service Supervisor
Phone Number: (323) 887-4451

Contact: Maria E. Ibarra Title: Business License Officer Phone Number: (323) 722-4805





(CILL OF EAST LOS ANGELES, SHEET 2 OF 2)

Montebello Loop Alignment Agency Impact Assessments

City of Bell

of Vernon and southwest from Commerce. The proposed subject street for the alignment study is located on the northern border east

runs the length of Bandini Boulevard between Atlantic Boulevard to Eastern Avenue. Avenue. In addition to the water and sewer utility, a city maintained storm drain system parallel to it. The subject roadway located within the City of Bell has a water and sewer utility running The utility runs on Bandini Boulevard between Yeager Way to Eastern

sensitive areas due to the high volume of traffic Intersections crossing Bandini Boulevard at Eastern Avenue would be the only other facilitating the flow of traffic coming in and out from the I-710 Long Beach Freeway heavy traffic flow going eastbound and westbound on Bandini Boulevard, in addition to be found at Altantic Boulevard and Bandini Boulevard. This intersection directs the The most sensitive intersections on the proposed subject roadway in the City of Bell can

of Vernon on Bandini Boulevard, to Atlantic Boulevard, and going north to Washington Boulevard. This proposed alternative route could possibly then be incorporated into alternative to the current proposed plans. future plans for roadway renovation on Washington Boulevard by the City of Commerce widening and repavement of Bandini Boulevard has just been recently completed. City of form of construction on Bandini Boulevard must be rerouted. Due to the fact the As stated before, the City of Commerce has confirmed this to be a more beneficial Bell Engineers stated a possible alternative route for the pipeline coming in from the city The Planning Department for the City of Bell stressed that proposed plans requiring any

documentation and city ordinance of moratorium is available upon request Lists of businesses and facilities that share the proposed subject roadway, utility

Contact: Carlos Alvarado

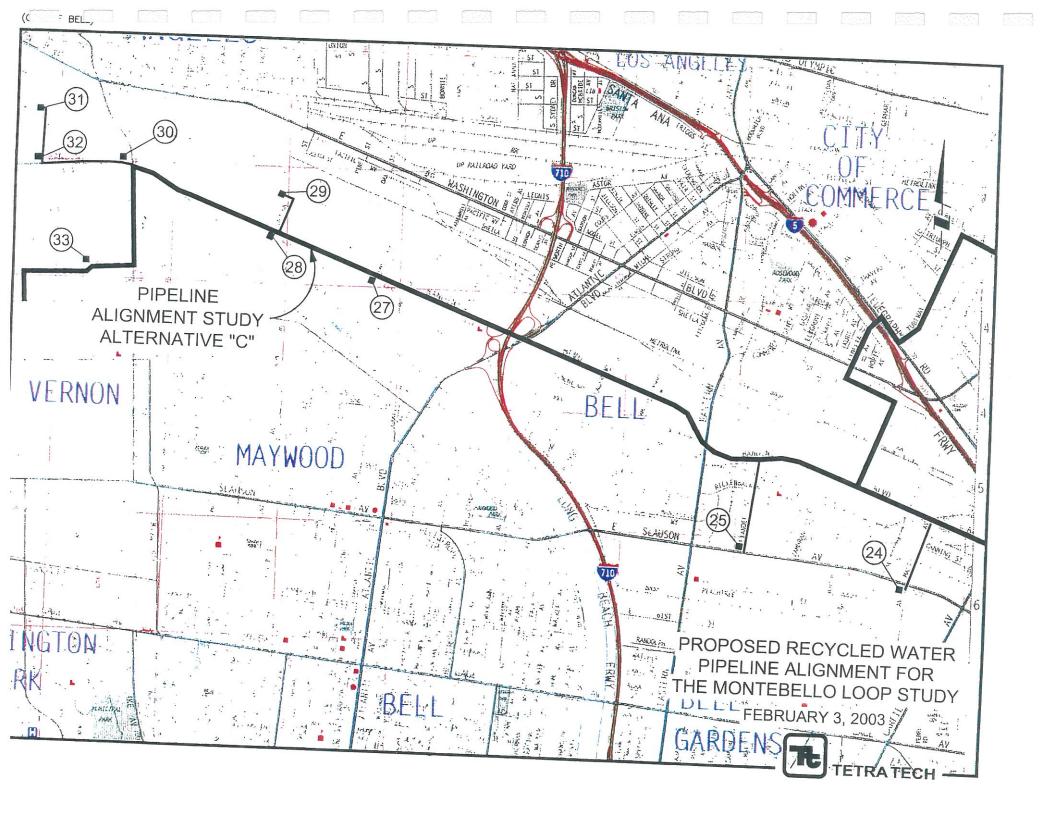
Title: City Engineer

Phone Number: (323) 588-6211

Contact: Luis Ramirez

Title: Associate Civil Engineer

Phone Number: (323) 588-6211



City of Fico Kivera

city between the Rio Hondo River to the west and east of the San Gabriel River. The proposed subject street for the alignment study is located on the northern side of the

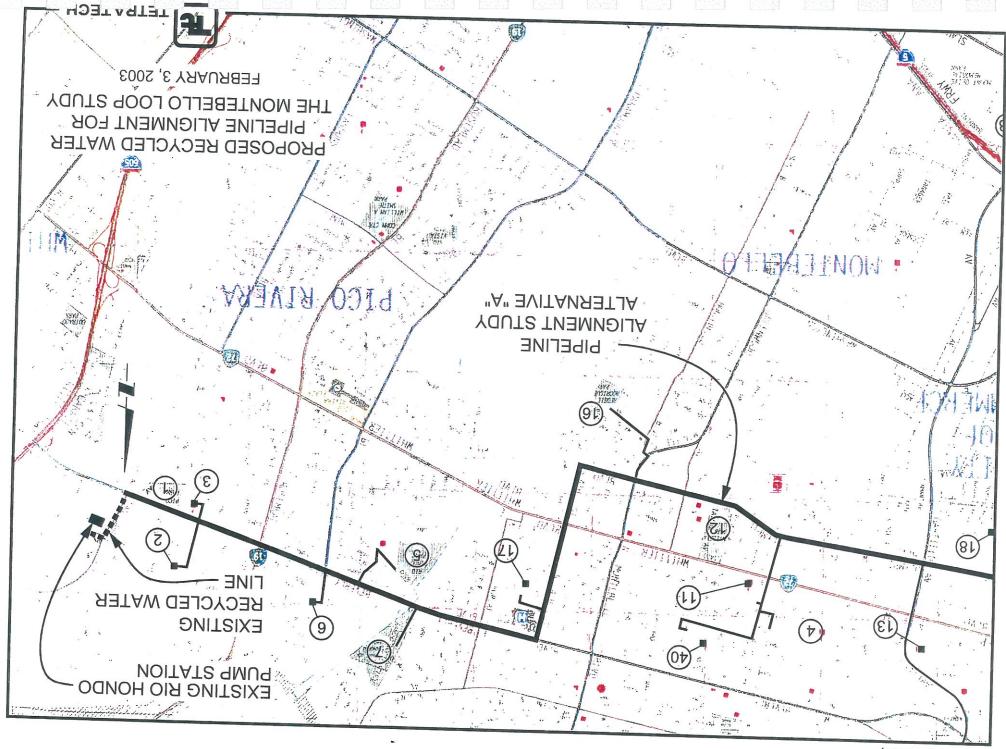
information will be available after April 1, 2003 that cross the subject roadway of Beverly Boulevard at Lexington Road, Deland Avenue roadway between Rosemead Boulevard and the San Gabriel River. Additional utility and Sandoval Avenue. Sections of the same utility run parallel underneath the subject date the current utilities available are water and sewer. There are water and sewer lines infrastructure as plans and funding become more readily available for improvements. To The City of Pico Rivera has started an effort to collect current data of its subsurface-

high volume of traffic congestion. congestion and redirect traffic to Whittier Boulevard, another roadway that already has a Paramount Boulevard. Construction on this proposed roadway would cause heavy south. These intersections cross Beverly Boulevard at Rosemead Boulevard and again at The proposed route has two key intersections that cross the roadway length going north to

subject roadway of Beverly Boulevard from the Rio Hondo River to Durfee Avenue. project is estimated to begin sometime between 2004-2006. The City of Pico Rivera has received funding for a project that will be renovating the The

documentation and current plans for the renovation of Beverly Boulevard are available upon request. Lists of businesses and facilities that share the proposed subject roadway, utility

Contact: Juan Balany Title: Public Works Associate Phone Number: (562) 801-4415



City of Montebello

on the northern and center areas. The proposed subject roadways cross through the City of Montebello from west to east

along C and 7th Unable to schedule a meeting with city staff, the following information was provided on the water and sewer utilities. Water and sewer lines found along proposed Route "A" run any points along the proposed roadway. Beverly Boulevard. The proposed alternative Street. Water and sewer lines cross the proposed subject roadway, 4th Route "C" has utilities crossing points at 21st Street and Garfield Avenue Angeles Avenue and Madison Avenue. Water and sewer utilities are not found crossing Olympic Boulevard and crosses Pickering Way, Medford Street, Taylor Avenue Street. The utility also runs parallel to Olympic Boulevard from 18th Street to 7th Street, at Los

the city, crossing Olympic Boulevard (Route "A") at Garfield Avenue and Montebello commercial and retail areas along the proposed roadways. Sensitive intersections within crucial roadways. These two streets are truck routes that lead to the City's industrial For the City of Montebello, Beverly Boulevard and Olympic Boulevard are considered roadways. Boulevard, are main roadways that travel from one end of the city to the other with ease. The impact would be moderate to high if any construction were to take place on these

Montebello Boulevard is schedule to begin May 2003 Acosta to Lincoln Avenue in April 2003. Overlay construction of Taylor Avenue to The City of Montebello has received funding to continue construction from 2001 of Via

upon request. Lists of businesses and facilities that share the proposed subject roadway are available

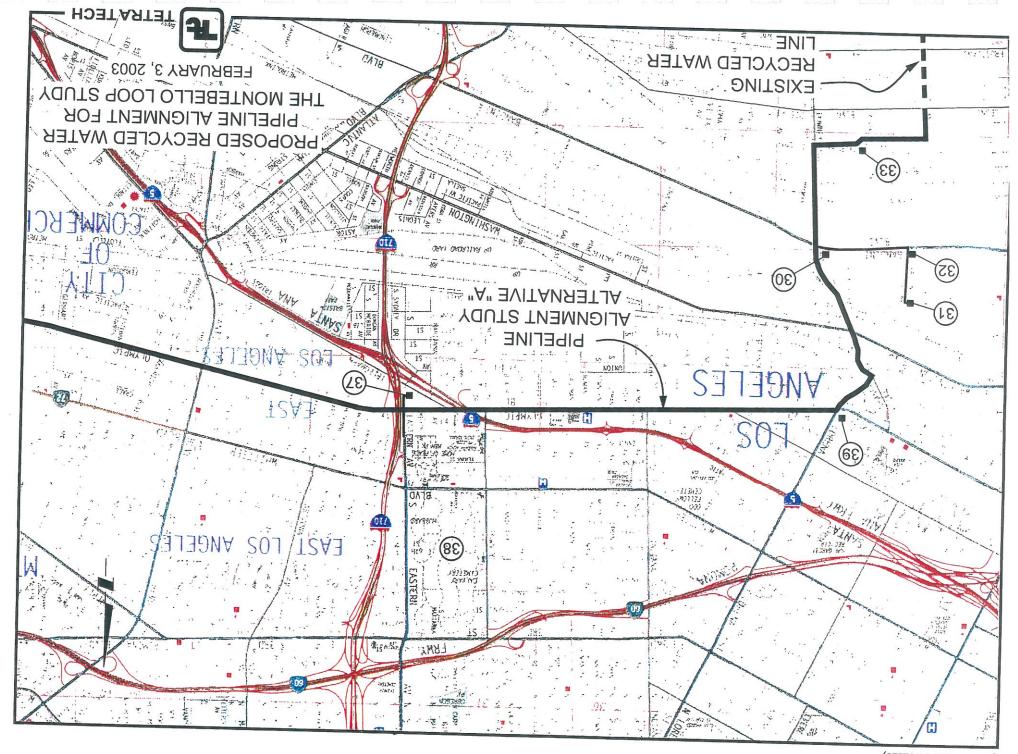
Contact: Anna Zaworski Title: Public Works Supervisor Phone Number: (323) 887-1460

City of Vernon

the city from west to east on the northern area. The proposed subject roadways are located on the western region and crossing through

Tettemer deemed the timeline for the requested information acceptable. May 2003. Due to the sensitive level of the relationship with the City of Vernon, Mr. time the information requested will be made available approximately late April to midrepresentative from the Central Basin Municipal Water District, Mark Tettemer. At this For the meeting scheduled with the City of Vernon, I was accompanied by a

Contact: Sherwood "Woody" Natsuhara
Title: Deputy Director of Community Services and Water
Phone Number: (323) 583-8811



Appendix E

Cost Estimates

CENTRAL BASIN MUNICIPAL WATER DISTRICT

Montebello Loop Recycled Water Line Draft Estimated Capital Costs

					Alt A	A		Alt I	В		Alt (01		Alt (C2
			Unit	Quantity			Quantity			Quantity			Quantity		
Description	Size	Unit	Cost	Units		Cost	Units		Cost	Units		Cost	Units		Cost
Mob., Demob. & Clean-up		LS	\$1,000,000	1	\$	1,000,000	1	\$	1,000,000	1	\$	1,000,000	1	\$	1,000,000
Pipeline															
8" Pipe	-	LF	\$ 110	38,175	\$	4,199,250	36,575	\$	4,023,250	39,125	\$	4,303,750	33,725	\$	3,709,750
10" Pipe	-	LF	\$ 125	-	\$	-	-	\$	-	-	ŝ	-,000,700	-	\$	3,703,730
12" Pipe	-	LF	\$ 135	14,200	\$	1,917,000	16,300	\$	2,200,500	16,300	\$	2,200,500	16,300	\$	2,200,500
16" Pipe	-	LF	\$ 190	-	\$	-	-	\$	-	-	\$	-,,	-	\$	2,200,000
18" Pipe	-	LF	\$ 230	-	\$	- 1	-	\$	-	-	\$	-		\$	-
20" Pipe	-	LF	\$ 245	420	\$	102,900	420	\$	102,900	420	\$	102,900	420	\$	102,900
24" Pipe	-	LF	\$ 270	7,200	\$	1,944,000	7,200	\$	1,944,000	7,200	\$	1,944,000	7,200	\$	1,944,000
30" Pipe	-	LF	\$ 300	49,400	\$	14,820,000	53,800	\$	16,140,000	63,500	\$	19,050,000	65,000		19,500,000
Bore & Jack															
Bore Pit & Receiving Pit	-	EA	\$ 40,000	10	\$	400,000	8	\$	320,000	18	\$	720,000	19	\$	760,000
Carrier Pipe with Casing	-	LF	\$ 1,000	900	\$	900,000	600	\$	600,000	1,500	\$	1,500,000	. 1,500		1,500,000
Traffic Control	-	LF	\$ 2	109,395	\$	218,790	114,295	\$	228,590	126,545	\$	253,090	122,645	\$	245,290
Reservoir	1MG	EA	\$1,000,000	-	\$	-	-	\$	-	-	\$	-	-	\$	-
PRS's	-	EA	\$ 20,000		\$	-	-	\$	-	-	\$	-	-	\$	
Subtotal					\$	25,501,940		\$	26,559,240		\$	31,074,240		\$	30,962,440
Contingency @	15%				\$	3,825,291		\$	3,983,886		s	4,661,136		\$	4,644,366
Total Estimated Capital Co	sts			WATER TO SEE STATE OF THE SECOND STATE OF THE SECOND SECON	\$	29,327,231		\$	30,543,126		s	35,735,376		\$	35,606,806

Appendix F

Hydraulic Model Input/Output Tables

5	JUNCTION INPUT DESCRIPTION Delica/SES Promonada/Telegraph modian	ELEVATION (ft.)	DEMAND1 (gpm)
1420	Jersey Ave. Sch, SFS HS, and Los Nietos Park	127	+
1500	Lewis Schl.	86	\sqcap
1502	Junction	90.5	T
1504	Woodruff Ave medians Foster Median @ Dunrohin	89 22	T
1510	Thompson Park/Bellflower median	84.4	\dagger
1520	Caltrans 105/Bellflower	88.3	П
1530	Carpenter School	88.8	
1540	Downey Cemetary	88.8	1
1560	(Ward School 98)	91.2	T
1570	1570	92.4	1
1580	Caltrans 105/Lakewood (Adoree)	92.4	П
1590	1590	95.6	
1595	South Middle/(Alameda School 98)	97	T
1600	Caltrans 605/105 (Foster/Flatbush)	89.5	T
1610	Caltrans 605/105 (Behrans/Foster)	89.3	T
1620	New River Elementary	89.5	\dagger
16/0	D.D. Johnston Elementary Schl	87.3	+
1641	Corvallis MS	89	+
1650	Junction	92	+
1660	Vista Verdes Park	96.6	\forall
1670	Norwalk HS	91.3	
1680	Morrison Schl.	93	П
1690	Junction	86.6	
1691	Norwalk Pump	86.6	
1693	Norwalk Pump	86.6	
1700	Junction	85.8	T
1710	Junction	81.8	T
1790	Jampton Middle School	79.2	T
1730	Gerdes Park	83.8	7
1740	Norwalk Adult Schl.	81.4	T
1750	Nuffer Elementary Schl.	80.4	
2010	2010	68.5	
2020	2020	66	T
2030	(Ballifower Civic Cepter 98)	71	
2050	2050	73.5	T
2060	Junction	72	1
2065	Simms Park	69	
2070	Junction	75	
2080	2080	74.5	
2090	Bellflower Golf & Tennis	75	
2100	2100	75.6	Γ
2110	2110	77	
2120	Jaurague Nursery	77	
2130	Billy Lee Nursery/Progress Park 98	70.4	
2140	Alondra JHS/Alondra median/(Kathy Thatch)	66.4	
2150	Mokler Elementary	62.8	
2160	Junction	77	
2170	Paramount HS/Downey @Contreras Med.	76.5	
2180	Wirtz Elementary Schl.	77.2	
2190		77.8	
2200	Rosecrans-Paramount median/Lan Vong Nursery	73.5	
0040	Paramount Park	73.6	

5	JUNCTION INPUT			
2220	Clearwater (Paramount) JHS	73.4	18.5	100
2230		75		
2245	Alta Produce/710-105/Belloso Nursery/Orange Ave. median	79	2.1	100
2250	ABC Nursery-Paramount	70.5	27.4	110
2255	Paramount Redi-Mix	74	14.6	200
2256	Rosecrans medians@SCE/McLane Mowers	74	6.2	100
2260	Steam Engine Park	71.8	1.2	
2270	Los Cerritos Elementary	72.4	4.7	100
2280	Spane Park	72.8	10	100
2300	(Pacific Nursury/Whiteflower Nursury 98)	64.2	3./	001
2310	Somerset median @ S. J. & Open Space Park	68	3.9	100
2320	Keppel Elem. Schl/(Dominquez HS 98)	66.6	4.5	100
2330	2330	67.8	0	
2340	Compton Golf Course	75	21.9	100
2350	(Dills (banana) Park 90)	64.0		
2370	Hollydale Park/Belloso Farms SG	7.88	104 5	
2380	2380	94	0	0 0
2390	(Pacific Nursery 98)	98	19	110
2400	Circle Park	100.5	8.7	100
2410	Junction	104.5	0	
2420	West MS/Temple Park	102.8	20.5	100
2430	2430	109.6	0	
2440	Crawford Park	113.6	6.3	100
2442	Junction	111/8	0 0	
2460	Junction	118.3	0	
2463	Junction	118	0	0
2464	Rio Hondo Golf Course M#1	115	148.7	2464
2465	Junction	116	0	
2468	Junction	116	0	0
2470	2470	117.4	0	
2471	Rio Hondo Golf Course M#2	115	0	
24/3	John Ford Park/Ford GC/Soccer/Garfield medians	116.8	44 7	300
2487	2487	94	0	0
2489	2489	113.6	0	0
2500		96.2		
3000	3000	130	0	0
3001	3001	130		
30 0	Horitago Park	128	1	3 0
3014	Heritage Com	130	30 A	
3016	Nawlk/Tale Flet	137 A	0.02	100
3030	3030	148.8	0	0
3040	(McMaster Car Supply Company)	156.8	0	200
3050	Field S/W Norwalk/Telegraph	155	4.2	100
3060	3060	153.2	0	0
3070	3070	152.7	0	0
3080	Washington Elementary	155.8	6.2	100
3090	3090	158.8	0	0
3100	Sorenson school. library, and park	165.2	5.5	100
3105	Katherine Edwards Schl.	167	19.8	100
3110	3110	208.6	0	0
3113	Junction	187	0	
2	3190	202.6	0	0

ID 3125	DESCRIPTION Palm Park (West Side)	ELEVATION (ft.)	DEMAND1 (gpm) 6.2
3130	Orange Grove Elem. Schl.	229.8	5
3140	Caltrans 605/Beverly	222.2	19.6
3160	nose mils - upper sav	203.2	0.00.00
3170	3170	192.2	0
3180	3180	185.6	0
3190	3190	192.2	0
3200	Pico Rivera Golf Course	203	74
3210	Pico Park	184	15.5
3220	3220	250	0
3230	3230	259	0
3240	Longfellow Elem. Schl.	280	2.4
3250	Walter Dexter MS	245	5.5
3260	Founders Memorial Park	280	4.3
4000	Caltrans 710/M.L. King	83	13.5
4010	Lynwood Expansion	82.4	
4020	Hamm Park	81.8	10.5
4030	Caltrans 710/105 (Fernwood/Wright)	75.2	16.1
4040	(Abbot School 98)	75.2	
4050	4050	73.6	0
4060	4060	72	0
4070	(Whaley School 98)	71	
4080	Caltrans 710/San Rafael (Rosecrans)	70	42.6
4090	Imperial/Wright median	90.2	0.7
4100	Junction	99.5	0
4120	4120	102.8	0
4125	Junction	110	0
4130	Junction	114	0
4135		118	
4140	Cudaby City Park	100	
4150	Luca Bark//Torosa Highes School	110	A 0
4170	VPS Discharge	119	0 +.9
5150	Savbrookk Park	185	27.9
5350	Junction	164	0
5360	Mackie International	170	24
5370	Lyon X-mas Nursery	164	σı
5410	Damas Nursery	175	1.9
5420	Mimosa Nursery/Hubbard Nursery	190	11.8
5430	Junction	210	0
5440	Cantwell/Sacred Heart HS	205	9.3
5470	Bicknell Park/Montebello GC	240	3.7
54/9	Montebello GC	305	061
5483		250	P
0000	Dis Disp Sabout	100	000
2000	Rio Hondo Park	100	16.7
8008	La Merced Elementary/Jr. High School	255	0.6
8010	Mobile Home Park	197	
0010	Grant Ban Bark	20,400	33 3
0020	Glait Dae Faix	2.402	10.4
6042	Montebello Jr. HS	795	12.4
6043	Junction	199	0
6044	Junction	191	0
6045	Washington School	198	0.6
6046	Montebello City Park	190	20.5
6047	Montebello High School	200	18.6
the same of the sa	:	290	0

ō	JUNCTION INPUT	ELEVATION (ft.)	ELEVATION (ft.) DEMAND1 (gpm) PATTERN1
6049	Acuna Park	296	19.2
6052	1	185	30
6056	Wilcox Elem. School	325.17	0 %
6066	Golden Springs	100	46.9
6072		153.8	0
6110		100	0
7010	Winkler Flexible Products	174	0
7020	Caltrans 710/5	183	51
7030	Dye Finish Colortex	189	206.5
7040	New Calvary Cemetary	192.4	20
7050	OEM Corp	194	0
7060	Keshbaff Knitting	197	322
7070	7070	196	0
7080	Vernon Truck Wash	188	20.5
8000	Junction	189	0
8010	Dales Transport	186	0
8020	Tissurama	189.6	375.1
8030	Filtrol Corp/Pacific Anchor Chemical	194	24.8
8040	Baker Commodities	170.2	76.9
8050	GNB Inc.	177.4	55.8
8060	West Coast Rendering	167	0
8070	Packing Corp. Of America/Clorox Co.	161	12.4
8080	8080	188.6	0
8090	8090	189	0
8100	Sunlaw Grogen	186.6	155
8108	Barksdale Controls	184	0
8110	Junction	184	0
8112	Primo Corp	183	0
8120	Pacific Fabrics Printers	181.4	0
8130	PACIFIC FABRICATORS	178.8	64.5
8140	MARLBURG	185.8	1,200.00
8148	California Webbing	196	
8150	Paper Products	198	124
9000	Niceya Vista Elementan/Trader Park (not on-line)	150	
9020	Junction	155	0
9030	Salt Lake Muni Park & Bon Center/Sprt Cmplx	145	37.3
9040	9040	166	0
9048	Norris Co.	170	131.5
9050	Junction	167	0
9060	Huntington Park High School	176	16.7
9070	Aluminum Co. of America	177	277.1
9080	Junction	188	0
9090	LA Dye Works (Finish Div.)	187	310
9092	LA Dye Works (Rainbow Div.)	187	0
9100	Container Corp. of America	184	186
10000	RH PS	192.2	0
10002	10002	74	0
10004	Norwalk PRV	130	0
10010	Durfee Elementery	184	12
10090	North Park Jr. High School	184	14

1400	10/0	1270	1380	1350	1340	1338	1337	1336	1335	1334	1333	1330	1320	1310	1300	1290	1000	0/21	1260	1250	1241	1240	1236	1235	1234	1023	1231	1220	1211	1210	1205	1204	1200	1100	1100	1160	1150	1140	1130	1120	1110	1094	1092	1090	1080	1070	1080	1040	1030	1020	1010	1000	ō
2,170.00	3 365 00	1,400.00	1 450 00	1 349 00	3.232.00		1.035.00	3 025 00	1 116 30	2.730.70	4.018.00	878	898		2.146.75	2.203.00	1,300.00	1 200 00	1,300.00	369	1,130.00	1,701.00	706	599	1 054 00	744	1,356.00	824	1,135.00	482.82	1,168.59	1,446.31	537	1 200 00	352	3,820.00	315	2,258.00	1,041.00	1,941.88	1,461.00	658.23	1,064.19	3,840.00	2,780.00	2,247.00	603	1,419.00	5,624.00	360	36	10	LENGTH (ft.)
16	100	16	o 2	16	16	10	12	12	12	16	16	16	16	16	16	24	24	24	2 0	24	24	24	8	o l	0	20 2	3 0	24	24	24	24	24	24	8 4	20	24	30	6	6	30	00	30	30	30	30	30	00 0	on 00	30	30	24	24	DIAMETER (In.)
115	115	115	115	115	115	115	115	115	115	115	115	115	115	115	115	115	115	00	110	60	60	60	115	115	115	115	110	115	60	115	115	115	115	115	115	115	115	115	115	115	115	115	115	115	115	115	115	115	115	115	115	115	ROUGHNESS ("C

191 191 1,380.50 1,380.50 1,360.00 992.09 1,360.00 9943 992.09 1,564.00 1,564.00 1,564.00 1,592.00 1,592.00 1,558.00 1,558.00 1,247.52 529.26 470 620 1,388.00 1,148.00 1,148.00 1,148.00 1,148.00 1,148.00 1,148.00 1,167.00 2,780.00 1,160.00 1,160.00 1,380.00	115	24	2,915.00	2200
	115	24	122	2190
	115	12	340	2180
	115	12	384	2170
191 18	115	24	1,378.00	2160
191 115 12940.00 8 115 12940.00 8 115 115 12940.00 8 115 115 1292.09 12 115 1292.09 12 115 1292.00 6 115 1292.00 8 115 1292.00 8 115 1292.00 8 115 1292.00 8 115 1292.00 8 115 1292.00 8 115 1292.00 8 115 1292.00 8 115 1292.00 12 115 1292.00 12 115 1292.00 12 115 1292.00 12 115 1292.00 12 115 1292.00 12 115 1292.00 12 115 1292.00 12 115 1292.00 12 115 1292.00 12 115 1292.00 12 115 1292.00 12 115 1292.00 12 115 1292.00 12 115 1292.00 12 115 1292.00 12 115 1292.00 12 115 1292.00 12	115	16	1,480.00	2150
191 18	115	16	1,680.00	2140
	115	16	1,801.00	2130
191 18 115 130.50 12 115 130.50 12 115 1	115	24	190	2120
	115	24		2110
191 8 115 130.50 12 115 130.50 12 115 115 130.50 12 115 130.50 12 115 130.50 12 115 130.50 12 115 130.50 12 115 130.50 12 115 13	115	24		2100
191 8 115 130.50 12 115 130.50 12 115 115 130.50 12 115 130.50 12 115 130.50 12 115 130.50 12 115 130.50 12 115 130.50 12 115 13	115	4	152	2090
CENTROLINIAL DEFINITION B 115	115	6	1.060.00	2080
191 8 115 130.00 8 115 130.50 12 115	115	24	3.260.01	2070
Carrell Carr	115	8	1,608.28	2065
Carrell Carr	115	24	1,422,92	2060
191 8 115	115	24	1.020.00	2050
191 8 115	115	6		2040
Color Colo	115	24		2030
LERGIT (III) DEMINISTRATION 191 8 1,380.50 12 1,380.50 12 1,380.50 12 1,360.00 6 1,360.00 6 1,360.00 6 1,364.00 12 1,564.00 12 1,564.00 12 1,564.00 12 1,564.00 12 1,564.00 12 1,564.00 12 1,564.00 12 1,564.00 12 1,570.00 8 1,592.00 8 1,592.00 8 1,592.00 8 1,592.00 8 1,592.00 8 1,592.00 12 1,592.00 12 1,592.00 12 1,592.00 12 1,592.00 12 1,592.00 12 115 1,247.52 6 115	115	24	1.667.00	2020
LERGIT (III) DEMINISTRATION 191 8 115 2,940.00 8 115 1,380.50 12 115 1,380.50 12 115 2,012.58 12 115 2,012.58 12 115 1,360.00 6 115 1,364.00 12 115 1,564.00 12 115 1,564.00 12 115 1,564.00 12 115 1,570.00 8 115 1,570.00 8 115 1,592.00 8 115 1,592.00 12 115 1,592.00 12 115 1,592.00 12 115 1,247.52 6 115 1,247.52 6 115 1,247.52 6 115 6 115 115 1,388.00 6 115 1,148.00 6 115 <tr< td=""><td>115</td><td>24</td><td>433</td><td>2010</td></tr<>	115	24	433	2010
191 8 115 12,940.00 8 115 1,380.50 12 115 115 12,940.00 8 115 115 12,940.00 6 115 11	115	6	570	1750
191 8 115 12940.00 8 115 115 12940.00 8 115 115 1292.09 12 115 1292.09 12 115 125	115	6	1.570.00	1740
191 8 115 12940.00 8 115 115 12940.00 8 115 115 1292.09 12 115 1292.09 12 115 1292.00 12 115 1293.00 12 115 1297 12 12 12 12 12 12 12 1	115	5	912	1730
191 8 115 12940.00 8 115 115 12940.00 8 115 115 1292.09 12 115 1292.09 12 115 1292.00 12 115 1293.00 12 115 1297 12 12 12 12 12 12 12 1	115	o	583.5	1720
191 8 115 12940.00 8 115 115 12940.00 8 115 115 1292.09 12 115 1292.09 12 115 1292.00 12 115 1297 12 115 1297 12 12 12 12 12 12 12 1	115	5) (2 499 00	1710
191 8 115 12940.00 8 115 115 12940.00 8 115 115 1292.09 12 115 115 1292.09 12 115 115 1292.00 12 115 115 1297 12 1297 12 1297 12 1297 12	115	ກ (1 148 00	1700
191 8 115 12940.00 8 115 115 12940.00 8 115 115 1292.09 12 115 1292.09 12 115 1292.00 12 115 1297 12 115 1297 12 115 1297 12 12 12 12 12 12 12 1	115	5 0	1 148 00	1695
191 8 115 12940.00 8 115 115 12940.00 8 115 115 1292.09 12 115 1292.09 12 115 1292.00 12 115 12940.00 12 115 1297 1297 1	115	on c	100	1803
191 8 115 12940.00 8 115 115 12940.00 8 115 115 1292.09 12 115 115 1292.09 12 115 115 1292.00 12 115 115 1292.00 8 115 1297 12 1297 129	115	on lo	1,000.00	1601
191 8 115 12940.00 8 115 115 12940.00 8 115 115 1292.09 12 115 1292.09 12 115 1292.00 12 115 12940.00 12 115 12940.00 12 115 12940.00 12 115 12940.00 12 115 12940.00 12 115 1297 12 12 12 12 12 12 12 1	115	n c	020	1000
191 8 115 12940.00 8 115 115 12940.00 8 115 115 1292.09 12 115 115 1292.09 12 115 115 1292.00 12 115 115 1292.00 8 115 1297 12 1297	110	2 2	200	10/0
LENGTH (II.) DANIEL LAT (III.) ROCKINGO 191 8 115 2,940.00 8 115 1,380.50 12 115 2,012.58 12 115 2,012.58 12 115 992.09 12 115 1,360.00 6 115 954 6 115 2,767.00 12 115 1,564.00 12 115 2,767.00 12 115 1,564.00 12 115 838 8 115 1,592.00 8 115 1,592.00 8 115 1,558.00 12 115 1,048.00 12 115 1,394.00 12 115 1,394.00 12 115 1,247.52 6 115 1,247.52 6 115 1,247.52 6 115 1,15 115 115	110	5 0	229.26	1991
LERGIN (II.) DEMINICIAN (III.) ROSCINATOR 191 8 115 2,940.00 8 115 1,380.50 12 115 476 4 115 2,012.58 12 115 992.09 12 115 1,360.00 6 115 954 6 115 2,767.00 12 115 1,564.00 12 115 2,767.00 12 115 1,564.00 12 115 1,592.00 8 115 1,592.00 8 115 1,558.00 12 115 1,048.00 12 115 1,394.00 12 115 1,394.00 12 115 1,282.00 12 115 1,394.00 12 115 2,282.00 12 115 1,15 115 115	115	5 0	1,247.52	1660
LERGIN (II.) DEMINICIPAL (III.) ROCKINGO 191 8 115 2,940.00 8 115 1,380.50 12 115 476 4 115 2,012.58 12 115 992.09 12 115 1,360.00 6 115 954 6 115 2,767.00 12 115 1,564.00 12 115 2,767.00 12 115 1,564.00 12 115 838 8 115 1,592.00 8 115 1,592.00 8 115 1,558.00 12 115 1,558.00 12 115 1,394.00 12 115 1,394.00 12 115 1,394.00 12 115 1,15 115 115 1,394.00 12 115 1,15 115 115 1,394.00 12 115 1,15 115 115 1,394.00 12 115 1,15 115 115 1,394.00 12 115 1,15 <t< td=""><td>110</td><td>212</td><td>2,282.00</td><td>1650</td></t<>	110	212	2,282.00	1650
LERGIN (II.) DEMINICIPAL (III.) ROCKINGO 191 8 115 2,940.00 8 115 1,380.50 12 115 476 4 115 2,012.58 12 115 992.09 12 115 1,360.00 6 115 954 6 115 2,767.00 12 115 1,564.00 12 115 943 12 115 370 8 115 1,592.00 8 115 1,592.00 8 115 1,558.00 12 115 1,558.00 12 115 1,048.00 12 115 1,394.00 12 115 1,394.00 12 115	115	6	890	1640
LERGIN (II.) DEMINICIPAL (III.) ROGINATOR 191 8 115 2,940.00 8 115 1,380.50 12 115 476 4 115 2,012.58 12 115 992.09 12 115 1,360.00 6 115 954 6 115 2,767.00 12 115 1,564.00 12 115 943 12 115 540 8 115 370 8 115 1,592.00 8 115 1,592.00 8 115 1,558.00 12 115 1,540.00 12 115 1,592.00 8 115 1,588.00 12 115 1,588.00 12 115 1,588.00 12 115 1,588.00 12 115 1,588.00 12 115 1,588.00 12 115 1,588.00 12 115 1,588.00 12 115 1,588.00 12 115 1,588.00 12 115 1,588.00	115	12	1,394.00	1630
LERGIN (II.) DEMINICIPAL (III.) ROGINALOS (III.) 191 8 115 2,940.00 8 115 1,380.50 12 115 476 4 115 2,012.58 12 115 992.09 12 115 1,360.00 6 115 2,767.00 12 115 2,767.00 12 115 1,564.00 12 115 838 8 115 540 8 115 1,592.00 8 115 1,558.00 12 115 1,558.00 12 115 1,558.00 12 115 297 12 115	115	12	1,048.00	1620
LENGTH (II.) DEMINISTRATION 191 8 115 2,940.00 8 115 1,380.50 12 115 476 4 115 2,012.58 12 115 992.09 12 115 1,360.00 6 115 2,767.00 12 115 1,564.00 12 115 943 12 115 838 8 115 540 8 115 1,592.00 8 115 1,003.00 8 115 1,558.00 12 115	115	12	297	1610
LENGTH (III.) DEMINICIPAL (III.) ROSCHIALOS (III.) 191 8 115 2,940.00 8 115 1,380.50 12 115 2,012.58 12 115 2,012.58 12 115 992.09 12 115 1,360.00 6 115 2,767.00 12 115 2,767.00 12 115 1,564.00 12 115 943 12 115 838 8 115 540 8 115 1,592.00 8 115 1,003.00 8 115	115	12	1,558.00	1600
LENGTH (II.) DANIEL LAT (III.) ROGINALOS (III.) 191 8 115 2,940.00 8 115 1,380.50 12 115 2,012.58 12 115 2,012.58 12 115 992.09 12 115 1,360.00 6 115 954 6 115 2,767.00 12 115 1,564.00 12 115 943 12 115 838 8 115 540 8 115 1,592.00 8 115	115	00	1,003.00	1595
LENGTH (II.) DENIEL LET (III.) ROGINALOS (III.) 191 8 115 2,940.00 8 115 1,380.50 12 115 476 4 115 2,012.58 12 115 992.09 12 115 1,360.00 6 115 954 6 115 2,767.00 12 115 1,564.00 12 115 943 12 115 838 8 115 540 8 115 370 8 115	115	8	1.592.00	1590
LENGTH (II.) DATIFICIAN 191 8 115 2,940.00 8 115 1,380.50 12 115 476 4 115 2,012.58 12 115 992.09 12 115 1,360.00 6 115 954 6 115 2,767.00 12 115 1,564.00 12 115 943 12 115 838 8 115 840 8 115	115	00 0	370	1580
LENGTH (II.) DEFINITION 191 8 115 2,940.00 8 115 1,380.50 12 115 476 4 115 2,012.58 12 115 992.09 12 115 1,360.00 6 115 954 6 115 2,767.00 12 115 1,564.00 12 115 943 12 115 115 115	115	000	540	1570
LENGTH (II.) Drawe Length 191 8 115 2,940.00 8 115 1,380.50 12 115 476 4 115 2,012.58 12 115 992.09 12 115 1,360.00 6 115 2,767.00 12 115 1,564.00 12 115 1,564.00 12 115 1,564.00 12 115 1,564.00 12 115	115	2 0	943	0000
191 8 115 2,940.00 8 115 1,380.50 12 115 476 4 115 2,012.58 12 115 992.09 12 115 1,360.00 6 115 954 6 115 2,767.00 12 115 2,767.00 12 115	115	12	1,564.00	1540
LENGTH (II.) DEMILITARY 191 8 115 2,940.00 8 115 1,380.50 12 115 476 4 115 2,012.58 12 115 992.09 12 115 1,360.00 6 115 954 6 115	115	12	2,767.00	1530
191 8 115 2,940.00 8 115 1,380.50 12 115 476 4 115 2,012.58 12 115 992.09 12 115 1,360.00 6 115	115	တ	954	1520
191 8 115 2,940.00 8 115 1,380.50 12 115 476 4 115 2,012.58 12 115 992.09 12 115	115	6	1,360.00	1510
191 8 115 2,940.00 8 115 1,380.50 12 115 476 4 115	115	12	992.09	1506
191 8 115 2,940.00 8 115 1,380.50 12 115	115	12	2.012.58	1500
191 8 115 2,940.00 8 115	115	4	476	1501
191 8 115	115	12	1 380 50	1500
רבואפורו (ווי.) מאושבורו (ווי.) הספוווירסס (115	000	2 940 00	1430
	1	1	_	4440

- 1

	16	1,280.00	3120
115	24	1,090.66	3113
115	30	1,190.00	3111
115	16	2.565.00	3110
115	0 7	2.700.00	3105
115	16		3100
115	100	1,1/0.23	3080
115	16		3070
115	16		3060
130	16	-	3021
115	9.1	140	3020
115	4	1,237.32	3016
115	œ	1,046.12	3014
115	6	808.92	3012
130	16	1.260.00	3000
115	19!	1 600 00	0026
115	24	1 780 00	2490
115	16	10	2489
65	16	1 4	2488
115	16	2.288.00	2480
115	8	285	2470
115	12	852	2468
115	8	46	2467
115	12	996	2464
115	œ i	138	2463
115	10	1 479 00	2462
115	16	1 260.00	2461
115	5 0	1 200 00	2450
110	10	469.26	2442
115	16	1,534.30	2440
115	16	1,910.42	2430
115	0	2,594.00	2420
115	16	2,332.00	2410
65	16	563	2400
65	16	2,344.00	2390
65	16	2,625.00	2380
115	16	3,039.00	2370
115	24	1,802.00	2360
115	4	378	2350
115	0	675	2340
115	0	1,066.00	2320
115	8	2,594.00	2310
115	0	3,282.00	2300
115	8	1,135.00	2290
115	6	495	2280
115	6	585	2270
115	တ	565	2260
115	∞ ο	1 854 00	3250
115	ο	1,400.00	2250
115	24	1,500.00	2245
115	24	1,496.00	2240
115	24	3,140.00	2230
115	8	245	2220

. 4

5	LENGTH (ft.)	R (ln.)	ROUGHNESS
3130	1,863.00 2,918.00	16	115
3150	2,015.00	30	115
3160	1,680.00	30	115
3170	1,910.00	30	115
3180	2,565.00	30	115
3790	2 281 00	30	115
3010	100	30	115
3000	400	48	115
3230	2.001.00	12	115
3240	2,241.00	12	115
3250	971	36	115
3260	1,377.00	18	115
3270	400	6	115
3280	618	4	115
3290	1,251.00	4	115
3300	1,500.00	18	115
4000	515	24	115
4010	331	8	115
4020	1,420.00	8	115
4030		0 0	115
4040	1,412.00	0 00	115
4050	1 039 00	φα	115
4070	680	S) (C)	115
4080	4.581.00	12	115
4090	3,943.00	12	115
4120	1,772.00	18	115
4125	1,901.25	18	64
4130	2,109.72	18	64
4135	1,375.71	10	115
4140	1,019.70	8 0	2 = 2
4160	2 563 00	8 0	64
4162	329.44	18	115
5350	984.38	8	130
5360	854.99	16	115
5400	1,870.18	16	130
5410	1,222.11	16	130
5420	1,702.92	30	130
5440	528 76	30	130
6000	1.190.00	30	115
6002	1,326.68	0	115
6004	1,357.35	8	115
6010	1,612.50	30	130
6020	663.35	30	130
6043	699.06	8	115
6044	1,311.47	8	115
6045	656.3	8	115
6046	1,053.57	000	115
6047	1,811.57	00	115
6048	2,626.48	8	115
6049	676.64	3 00	115
2002	4 210 70	30	130
6056	4,210.70	30 30	130
The Person Name and Address of the Owner, where the Person of the Person	4 755 O5	30	100

. 4

199	99]	1000002
199	99	-	1000000
115	8	901.83	10010
115	6	600	9140
130	18	2,912.00	9110
130	12	1,042.00	9100
130	8	1,022.63	9092
130	18	1,814.00	9090
130	12	1,025.00	9080
130	18	1,473.12	9070
130	10	1,981.00	9060
130	200	1 926 00	9050
130	18	1 196 79	9048
130	1 00	1.245.00	9040
115	100	3 032 00	9030
115	200	5,000.44	9000
115	o o	2,189.92	9010
130	\$ a	2,694.34	8150
115	0 00	724.29	8148
130	20	3,261.55	8140
130	8	1,337.00	8130
130	12	852.88	8120
130	12	457.54	8112
130	24	3,368.00	8110
130	20	476.42	8108
130	24	3,814.00	8100
130	24	510	8090
130	24	375	8080
115	12	1,528.00	8070
115	12	809	8060
115	o	1.296.00	8050
130	12	3,746.00	8040
130	10	613	8030
130	12	980	8020
130	12	1,083.00	8010
130	24	255	8000
130	30	3 890 00	7080
130	30 8	0,025.00	7070
130	30	8 029 00	7080
130	30	470	7040
130	30	1,100.00	7030
130	30	1,719.00	7020
130	30	9,770.00	7010
130	30	2,334.44	6204
130	8	369.31	6202
130	30	4,758.72	6196
115	16	1,372.75	6118
110	10	464.88	60/6
130	30	664.66	6064
115	30	2,567.63	6062
130	30	1,530.31	6060
ROUGHNESS ("C")	DIAMETER (In.)	LENGTH (ft.)	D
	PIPE INPUT		

.

ID Demand (gpm) Elevation (tt) Grade (tt) Pressure (ps) 1000 0 70 324 110.11 1000 0 74 323.95 110.11 1070 0 327.95 110.01 1020 0 70 323.78 110.01 1030 0 83.5 322.29 103.52 1050 57.12 80 314.33 101.93 1050 57.12 80 314.33 101.93 1060 37.383 78 313.13 101.93 1070 0 95.4 321.85 98.17 1080 37.23 96.2 321.31 97.58 1090 0 10.2 320.98 94.93 1100 69.35 92 320.35 98.99 1110 53.55 96 320.93 94.93 1114 320.83 90.79 111.4 320.83 90.79 11140 33.54	81.6	293.24	105	0	1337
Demand (gpm) Elevation (ft) Grade (ft) 0 70 324 0 74 323.95 0 74 323.95 0 70 323.78 0 83.5 322.29 0 95.2 315.39 57.12 80 314.95 373.83 78 313.13 0 103.8 321.04 0 103.8 321.95 0 103.8 320.95 0 103.8 320.95 0 103.8 320.95 0 103.8 320.95 0 103.8 320.95 0 111.4 320.95 0 111.4 320.95 0 113.4 320.95 0 113.4 320.35 129.54 115.6 320.19 0 113.4 320.83 129.54 115.6 320.83 129.54 117.5 3	81.8	293.7	105	0	1336
Demand (gpm) Elevation (ft) Grade (ft) 0 70 324 0 70 323.95 0 70 323.78 0 83.5 322.29 0 95.2 315.39 57.12 80 314.95 373.83 78 313.13 0 103.8 321.04 0 103.8 321.04 0 103.8 321.04 0 103.8 320.95 0 103.8 320.95 0 102 320.95 0 103.8 320.95 0 111.4 320.95 0 111.4 320.95 0 111.4 320.95 0 111.4 320.95 146.88 120 320.19 0 113.4 320.82 0 113.4 320.82 0 115.6 320.41 0 118 320.13	84.99	295.05	99	0	1335
Demand (gpm) Elevation (ft) Grade (ft) 0 70 324 0 70 323.95 0 70 323.78 0 83.5 322.29 0 95.2 315.39 57.12 80 314.95 373.83 78 313.13 0 96.2 321.31 0 103.8 321.95 372.33 96.2 321.31 0 103.8 321.95 0 103.8 320.98 69.36 92 320.95 0 111.4 320.98 69.36 92 320.95 0 111.4 320.98 146.88 120 320.98 0 113.4 320.83 129.54 115 311.78 1146.88 120 305.69 0 113.4 320.83 129.54 305.69 305.69 0 117.5	86.5	295.55	96	0	1334
Demand (gpm) Elevation (ft) Grade (ft) 0 70 324 0 70 323.95 0 70 323.78 0 83.5 322.29 0 95.2 315.39 57.12 80 314.95 373.83 78 313.13 0 103.8 321.34 0 103.8 321.34 0 103.8 321.34 0 103.8 321.34 0 103.8 321.34 0 103.8 321.34 0 103.8 321.34 0 103.8 320.95 0 111.4 320.95 0 111.4 320.95 0 111.4 320.95 0 113.4 320.95 0 113.4 320.83 129.54 115 311.78 146.88 120 305.69 0 117.5 320.27<	87.5	295.85	94	253.47	1333
Demand (gpm) Elevation (ft) Grade (ft) 0 70 324 0 70 323.95 0 70 323.78 0 95.2 315.39 57.12 80 314.95 373.83 78 313.13 0 95.4 321.85 37.23 96.2 321.31 0 103.8 321.04 0 103.8 321.04 0 103.8 321.04 0 103.8 321.04 0 103.8 320.95 0 103.8 320.95 0 103.8 320.96 0 111.4 320.35 96.36 92 320.35 96.37 115 311.78 116.88 120 320.31 0 117.5 320.82 0 117.5 320.21 0 117.5 320.27 280.5 69 309	90.7	295.22	86	82.11	1330
Demand (gpm) Elevation (ft) Grade (ft) 0 70 324 0 70 323.78 0 70 323.78 0 83.5 322.29 0 95.2 315.39 57.12 80 314.95 373.83 78 313.13 0 95.4 321.85 37.23 96.2 321.31 0 103.8 321.04 0 103.8 321.04 0 103.8 321.04 0 103.8 321.04 0 103.8 320.95 53.55 96 320.35 53.55 96 320.35 0 113.4 320.83 1129.54 115 311.78 146.88 120 320.35 130.69 132 320.83 113.2 320.83 320.83 320.5 69 320.21 320.5 69	74.27	305.33	134	0	1320
Demand (gpm) Elevation (ft) Grade (ft) 0 70 324 0 70 323.78 0 70 323.78 0 95.2 315.39 57.12 80 314.95 373.83 78 313.13 0 95.4 321.85 37.23 96.2 321.31 0 103.8 321.04 0 103.8 321.04 0 103.8 321.04 0 103.8 321.04 0 103.8 321.04 0 103.8 320.95 0 103.8 320.95 0 111.4 320.95 10 111.4 320.95 146.88 120 305.69 132.54 115 311.78 146.88 120 305.69 0 113.4 320.83 120.5 320.13 0 115.6 320.27 <td>74.96</td> <td>306.92</td> <td>134</td> <td>0</td> <td>1310</td>	74.96	306.92	134	0	1310
Demand (gpm) Elevation (ft) Grade (ft) 0 70 324 0 70 324 0 70 32.78 0 95.2 315.39 57.12 80 314.95 373.83 78 313.13 0 95.4 321.85 37.23 96.2 321.31 0 103.8 321.04 0 103.8 321.04 0 103.8 321.04 0 103.8 321.04 0 103.8 320.95 0 103.8 320.95 0 1103.8 320.95 0 111.4 320.95 0 111.4 320.95 146.88 120 320.35 146.88 120 305.69 0 113.4 320.82 10 117.5 320.81 10 115.6 320.27 205.5 118 320	72.3	313.98	147.2	0	1300
Demand (gpm) Elevation (ft) Grade (ft) 0 70 324 0 70 323.95 0 70 323.78 0 95.2 315.39 57.12 80 314.95 373.83 78 313.13 0 95.4 321.85 372.33 96.2 321.31 0 103.8 321.04 0 103.8 321.04 0 103.8 321.04 0 103.8 321.04 0 103.8 321.04 0 103.8 320.95 69.36 92 320.95 111.4 320.95 320.95 146.83 120 320.95 146.84 120 320.95 146.85 120 320.93 146.84 120 320.83 129.54 320.83 320.93 10 117.5 320.21 20.80.5 6	71.43	318.58	153.8	0	1290
Demand (gpm) Elevation (ft) Grade (ft) 0 70 324 0 70 323.78 0 83.5 322.29 0 95.2 315.39 57.12 80 314.95 373.83 78 313.13 0 95.4 321.85 372.33 96.2 321.31 0 103.8 321.04 0 103.8 321.04 0 103.8 320.95 0 103.8 320.95 0 103.8 320.95 0 111.4 320.98 69.36 92 320.98 146.88 120 320.98 146.88 120 305.69 113.4 320.98 320.19 0 13.2 320.83 129.5 13.2 320.98 130.3 320.83 320.98 146.88 120 320.83 320.13 320	78.66	319.44	138	0	1285
Demand (gpm) Elevation (ft) Grade (ft) 0 70 324 0 74 323.95 0 70 323.78 0 83.5 322.29 0 95.2 315.39 57.12 80 314.95 373.83 78 313.13 0 95.4 321.85 372.33 96.2 321.31 0 103.8 321.04 0 103.8 321.04 0 103.8 321.04 0 103.8 321.04 0 103.8 320.04 0 111.4 320.95 0 111.4 320.95 120.35 96 320.19 0 111.4 320.83 129.54 115 311.78 146.88 120 305.69 0 113.4 320.83 320.19 305.69 305.69 308.1 320.13	77	319.12	141.5	0	1280
Demand (gpm) Elevation (ft) Grade (ft) 0 70 324 0 74 323.95 0 70 323.78 0 83.5 322.29 0 95.2 315.39 57.12 80 314.95 373.83 78 313.13 0 95.4 321.85 37.23 96.2 321.31 0 103.8 321.04 0 103.8 321.04 0 103.8 321.04 0 103.8 321.04 0 103.8 320.95 0 103.8 320.95 0 111.4 320.98 09.36 92 320.35 320.35 96 320.19 0 111.4 320.83 1129.54 115 311.78 146.88 120 305.69 0 113.4 320.83 320.83 320.83 <td>81.22</td> <td>319.76</td> <td>132.4</td> <td>0</td> <td>1270</td>	81.22	319.76	132.4	0	1270
Demand (gpm) Elevation (ft) Grade (ft) 0 70 324 0 74 323.95 0 70 323.78 0 70 323.78 0 95.2 315.39 57.12 80 314.95 373.83 78 313.13 0 95.4 321.85 37.23 96.2 321.31 0 103.8 321.04 0 103.8 321.04 0 103.8 321.04 0 103.8 321.04 0 103.8 321.04 0 103.8 320.95 0 103.8 320.95 0 111.4 320.95 146.83 120 320.19 0 111.4 320.83 129.54 115.4 320.83 129.55 96 320.19 0 113.4 320.83 320.13 320.83	84.03	316.43	122.6	142.8	1260
Demand (gpm) Elevation (ft) Grade (ft) 0 70 324 0 74 323.95 0 70 323.78 0 70 323.78 0 95.2 315.39 57.12 80 314.95 373.83 78 313.13 0 95.4 321.85 37.23 96.2 321.31 0 103.8 321.04 0 103.8 321.04 0 103.8 321.04 0 103.8 320.95 0 103.8 320.95 0 103.8 320.95 0 111.4 320.95 0 111.4 320.95 146.88 120 303.95 0 113.4 320.83 129.54 115.6 320.19 0 117.5 320.83 303.89 303.89 113.4 320.83 <td< td=""><td>83.39</td><td>319.76</td><td>127.4</td><td>0</td><td>1250</td></td<>	83.39	319.76	127.4	0	1250
Demand (gpm) Elevation (ft) Grade (ft) 0 70 324 0 74 323.95 0 70 323.78 0 70 323.78 0 95.2 315.39 57.12 80 314.95 373.83 78 313.13 0 95.4 321.85 37.23 96.2 321.31 0 103.8 321.04 0 103.8 321.04 0 103.8 321.04 0 103.8 321.04 0 103.8 321.04 0 103.8 321.04 0 103.8 320.05 53.55 96 320.19 0 111.4 320.83 129.54 115 311.78 146.88 120 303.83 129.54 115 320.83 129.54 115 320.83 320.83 320.83 </td <td>85.3</td> <td>319.77</td> <td>123</td> <td>0</td> <td>1241</td>	85.3	319.77	123	0	1241
Demand (gpm) Elevation (ft) Grade (ft) 0 70 324 0 74 323.95 0 70 323.78 0 83.5 322.29 0 95.2 315.39 57.12 80 314.95 373.83 78 313.13 0 95.4 321.85 37.23 96.2 321.31 0 103.8 321.04 0 103.8 321.31 0 103.8 321.31 0 103.8 321.31 0 103.8 321.31 0 103.8 320.31 0 111.4 320.95 0 111.4 320.95 0 111.4 320.95 0 113.4 320.95 0 113.4 320.83 311.78 120 305.69 30.83 320.41 320.83 0 113.4 320	87.56	319.78	117.8	13.26	1240
Demand (gpm) Elevation (ft) Grade (ft) 0 70 324 0 74 323.95 0 70 323.78 0 83.5 322.29 0 95.2 315.39 57.12 80 314.95 373.83 78 313.13 0 95.4 321.85 37.23 96.2 321.31 0 103.8 321.04 0 103.8 321.04 0 103.8 321.95 69.36 92 320.31 69.36 92 320.95 146.88 120 320.95 146.88 120 320.83 129.54 115 311.78 146.88 120 305.69 0 132 320.41 0 133 320.82 0 132 320.41 0 115.6 320.24 0 116.8 320	77.64	308.1	129	6.12	1235
Demand (gpm) Elevation (ft) Grade (ft) 0 70 324 0 74 323.95 0 70 323.78 0 83.5 322.29 0 95.2 315.39 57.12 80 314.95 373.83 78 313.13 0 95.4 321.85 0 96.2 321.31 0 103.8 321.04 0 103.8 321.04 0 103.8 321.04 0 103 320.95 0 103 320.95 0 111.4 320.95 0 111.4 320.95 146.88 120 305.69 146.88 120 305.69 0 113.4 320.83 10 113.4 320.82 0 113.4 320.82 0 113.4 320.82 30.5.69 320.21 <tr< td=""><td>78.4</td><td>307.86</td><td>127</td><td>53.04</td><td>1234</td></tr<>	78.4	307.86	127	53.04	1234
Demand (gpm) Elevation (ft) Grade (ft) 0 70 324 0 74 323.95 0 70 323.78 0 83.5 322.29 57.12 80 313.39 57.12 80 314.95 373.83 78 313.13 0 95.4 321.85 373.83 78 313.13 0 96.2 321.31 0 103.8 321.04 0 103.8 321.04 0 103.8 320.95 69.36 92 320.95 69.36 92 320.95 111.4 320.95 129.54 115 311.78 146.88 120 305.69 0 113.4 320.82 0 132 320.41 0 132 320.41 0 117.5 320.27 320.27 320.27 3	78.51	308.1	127	126.99	1233
Demand (gpm) Elevation (ft) Grade (ft) 0 70 324 0 74 323.95 0 70 323.78 0 95.2 315.39 57.12 80 314.95 0 95.2 315.39 57.12 80 314.95 373.83 78 313.13 0 95.4 321.85 37.23 96.2 321.31 0 103.8 321.04 0 103.8 321.04 0 103.8 320.95 69.36 92 320.95 69.36 92 320.98 69.35.55 96 320.19 0 111.4 320.83 1129.54 115 311.78 146.88 120 305.69 0 113.4 320.82 0 130 320.31 0 117.5 320.27 280.5 69 <t< td=""><td>80.55</td><td>310.82</td><td>125</td><td>49.47</td><td>1232</td></t<>	80.55	310.82	125	49.47	1232
Demand (gpm) Elevation (ft) Grade (ft) 0 70 324 0 74 323.95 0 70 323.78 0 95.2 315.39 57.12 80 314.95 373.83 78 313.13 0 95.4 321.85 37.23 96.2 321.31 0 103.8 321.04 0 103.8 321.95 69.36 92 320.95 69.36 92 320.95 69.35 96 320.95 111.4 320.98 129.54 115 311.78 146.88 120 305.69 0 113.4 320.82 0 132 320.41 0 132 320.41 10 113.4 320.82 0 117.5 320.27 280.5 69 309.56 320.16 320.16 <	81.27	311.48	124	69.87	1231
Demand (gpm) Elevation (ft) Grade (ft) 0 70 324 0 74 323.95 0 70 323.78 0 83.5 322.29 0 95.2 315.39 57.12 80 314.95 373.83 78 313.13 0 95.4 321.85 373.23 96.2 321.31 0 103.8 321.04 0 103.8 321.04 0 103.8 321.04 0 103.8 320.95 69.36 92 320.95 53.55 96 320.19 0 111.4 320.85 129.54 115 311.78 146.88 120 305.69 0 132 320.82 0 132 320.41 0 132 320.41 0 115.6 320.24 0 115.6 320.24 </td <td>86.18</td> <td>319.79</td> <td>121</td> <td>74.46</td> <td>1220</td>	86.18	319.79	121	74.46	1220
Demand (gpm) Elevation (ft) Grade (ft) 0 70 324 0 74 323.95 0 70 323.78 0 83.5 322.29 0 95.2 315.39 57.12 80 314.95 373.83 78 313.13 0 95.4 321.85 37.23 96.2 321.31 0 103.8 321.04 0 103.8 321.04 0 103.8 321.04 0 103 320.95 69.36 92 320.98 69.36 92 320.98 69.36 92 320.98 1129.54 115 311.78 146.88 120 305.69 0 132 320.41 0 13.4 320.82 0 13.4 320.82 0 117.5 320.27 0 118 320.16 <td>86.49</td> <td>320.01</td> <td>120.5</td> <td>2.55</td> <td>1211</td>	86.49	320.01	120.5	2.55	1211
Demand (gpm) Elevation (ft) Grade (ft) 0 70 324 0 74 323.95 0 70 323.78 0 95.2 315.39 57.12 80 314.95 373.83 78 313.13 0 95.4 321.85 37.23 96.2 321.31 0 103.8 321.04 0 103.8 321.04 0 103.8 320.95 69.36 92 320.95 69.36 92 320.95 146.88 120 305.69 0 113.4 320.83 146.88 120 305.69 0 132 320.41 0 13.4 320.83 10 13.4 320.83 30.5.69 305.69 30.41 30.82 30.5 320.41 30 320.31 30 320.31	88.11	320.06	116.8	0	1210
Demand (gpm) Elevation (ft) Grade (ft) 0 70 324 0 74 323.95 0 70 323.78 0 95.2 315.39 57.12 80 313.13 0 95.4 321.85 37.23 96.2 321.31 0 103.8 321.04 0 103.8 321.04 0 103.8 320.95 69.36 92 320.95 69.36 92 320.95 111.4 320.83 129.54 115 311.78 146.88 120 305.69 0 113.4 320.83 10 113.4 320.82 0 132 320.41 0 132 320.41 0 117.5 320.27 280.5 69 309.56 0 115.6 320.24 0 115.6 320.16 <td>87.62</td> <td>320.13</td> <td>118</td> <td>2.55</td> <td>1205</td>	87.62	320.13	118	2.55	1205
Demand (gpm) Elevation (ft) Grade (ft) 0 70 324 0 74 323.95 0 70 323.78 0 83.5 322.29 0 95.2 315.39 57.12 80 314.95 373.83 78 313.13 0 95.4 321.85 37.23 96.2 321.31 0 103.8 321.04 0 103.8 321.04 0 103.8 320.95 69.36 92 320.95 0 103 320.95 146.88 120 305.69 0 113.4 320.82 0 132 320.41 0 132 320.41 0 132 320.41 0 117.5 320.27 280.5 69 309.56 0 115.6 320.24	87.64	320.16	118	0	1204
Demand (gpm) Elevation (ft) Grade (ft) 0 70 324 0 74 323.95 0 70 323.78 0 83.5 322.29 0 95.2 315.39 57.12 80 314.95 373.83 78 313.13 0 95.4 321.85 37.23 96.2 321.31 0 103.8 321.04 0 103.8 321.04 0 103.8 321.04 0 103.8 320.95 53.55 96 320.35 129.54 115 311.78 146.88 120 305.69 0 113.4 320.82 0 130 320.41 0 130 320.31 0 130 320.31 0 130 320.31 0 130 320.31 0 130 320.31	88.71	320.24	115.6	0	1200
Demand (gpm) Elevation (ft) Grade (ft) 0 70 324 0 74 323.95 0 70 323.78 0 83.5 322.29 0 95.2 315.39 57.12 80 314.95 373.83 78 313.13 0 95.4 321.85 37.23 96.2 321.31 0 103.8 321.04 0 103.8 321.04 0 103.8 320.95 53.55 96 320.19 0 111.4 320.83 146.88 120 305.69 113.4 320.82 0 113.4 320.82 0 130 320.31 0 130 320.31 0 130 320.31 0 130 320.31 0 130 320.31 0 130 320.31	104.28	309.56	69	280.5	1190
Demand (gpm) Elevation (ft) Grade (ft) 0 70 324 0 74 323.95 0 70 323.78 0 95.2 315.39 57.12 80 314.95 373.83 78 313.13 0 95.4 321.85 37.23 96.2 321.31 0 103.8 321.04 0 103.8 320.95 69.36 92 320.98 53.55 96 320.19 0 111.4 320.83 146.88 120 305.69 0 113.4 320.82 0 132 320.41 0 130 320.31	87.9	320.27	117.5	0	1180
Demand (gpm) Elevation (ft) Grade (ft) 0 70 324 0 74 323.95 0 70 323.78 0 70 323.78 0 95.2 315.39 57.12 80 314.95 373.83 78 313.13 0 95.4 321.85 37.23 96.2 321.31 0 103.8 321.04 0 103.8 320.95 69.36 92 320.95 53.55 96 320.19 0 111.4 320.83 146.88 120 305.69 0 113.4 320.82 0 113.4 320.41	82.5	320.31	130	0	1170
Demand (gpm) Elevation (ft) Grade (ft) 0 70 324 0 74 323.95 0 70 323.78 0 70 323.78 0 95.2 315.39 57.12 80 314.95 373.83 78 313.13 0 95.4 321.85 37.23 96.2 321.31 0 103.8 321.04 0 103.8 320.95 69.36 92 320.35 53.55 96 320.19 0 111.4 320.83 146.88 120 305.69 113.4 320.82	81.67	320.41	132	0	1160
Demand (gpm) Elevation (ft) Grade (ft) 0 70 324 0 74 323.95 0 70 323.78 0 83.5 322.29 0 95.2 315.39 57.12 80 314.95 373.83 78 313.13 0 95.4 321.85 37.23 96.2 321.31 0 103.8 321.04 0 103.8 321.04 0 103.8 320.95 69.36 92 320.35 53.55 96 320.19 146.88 120 305.69	89.92	320.82	113.4	0	1150
Demand (gpm) Elevation (ft) Grade (ft) 0 70 324 0 74 323.95 0 70 323.78 0 83.5 322.29 0 95.2 315.39 57.12 80 314.95 373.83 78 313.13 0 95.4 321.85 37.23 96.2 321.31 0 103.8 321.04 0 103.8 321.04 0 103 320.95 69.36 92 320.35 53.55 96 320.19 129.54 111.4 320.83	80.5	305.69	120	146.88	1140
Demand (gpm) Elevation (ft) Grade (ft) 0 70 324 0 74 323.95 0 70 323.78 0 83.5 322.29 0 95.2 315.39 57.12 80 314.95 373.83 78 313.13 0 95.4 321.85 37.23 96.2 321.31 0 103.8 321.04 0 103.8 320.98 69.36 92 320.98 53.55 96 320.19 0 111.4 320.83	85.31	311.78	115	129.54	1130
Demand (gpm) Elevation (ft) Grade (ft) 0 70 324 0 74 323.95 0 70 323.78 0 83.5 322.29 0 95.2 315.39 57.12 80 314.95 373.83 78 313.13 0 95.4 321.85 37.23 96.2 321.31 0 103.8 321.04 0 103.8 320.95 69.36 92 320.35 53.55 96 320.19	90.79	320.83	111.4	0	1120
Demand (gpm) Elevation (ft) Grade (ft) 0 70 324 0 74 323.95 0 70 323.78 0 83.5 322.29 0 95.2 315.39 57.12 80 314.95 373.83 78 313.13 0 95.4 321.85 37.23 96.2 321.31 0 103.8 321.04 0 103 320.95 69.36 92 320.35	97.19	320.19	96	53.55	1110
Demand (gpm) Elevation (ft) Grade (ft) 0 70 324 0 74 323.95 0 70 323.78 0 83.5 322.29 0 95.2 315.39 57.12 80 314.95 373.83 78 313.13 0 95.4 321.85 37.23 96.2 321.31 0 103.8 321.04 0 103 320.95 0 102 320.98	98.99	320.35	92	69.36	1100
Demand (gpm) Elevation (ft) Grade (ft) 0 70 324 0 74 323.95 0 70 323.78 0 83.5 322.29 0 95.2 315.39 57.12 80 314.95 373.83 78 313.13 0 95.4 321.85 37.23 96.2 321.31 0 103.8 321.04 103.8 321.04 320.05	94.40	320.93	102		1094
Demand (gpm) Elevation (ft) Grade (ft) 0 70 324 0 74 323.95 0 70 323.78 0 83.5 322.29 0 95.2 315.39 57.12 80 314.95 373.83 78 313.13 0 95.4 321.85 37.23 96.2 321.31	94.18	321.04	103.8	0	1090
Demand (gpm) Elevation (ft) Grade (ft) 0 70 324 0 74 323.95 0 70 323.78 0 83.5 322.29 0 95.2 315.39 57.12 80 314.95 373.83 78 313.13 0 95.4 321.85	97.58	321.31	96.2	37.23	1080
Demand (gpm) Elevation (ft) Grade (ft) 0 70 324 0 74 323.95 0 70 323.78 0 83.5 322.29 0 95.2 315.39 57.12 80 314.95 373.83 78 313.13	98.17	321.85	95.4	0	1070
Demand (gpm) Elevation (ft) Grade (ft) 0 70 324 0 74 323.95 0 70 323.78 0 83.5 322.29 0 95.2 315.39 57.12 80 314.95	101.93	313.13	78	373.83	1060
Demand (gpm) Elevation (ft) Grade (ft) 0 70 324 0 74 323.95 0 70 323.78 0 83.5 322.29 0 95.2 315.39	101.85	314.95	80	57.12	1050
Demand (gpm) Elevation (ft) Grade (ft) 0 70 324 0 74 323.95 0 70 323.78 0 83.5 322.29	95.45	315.39	95.2	0	1040
Demand (gpm) Elevation (ft) Grade (ft) 0 70 324 0 74 323.95 0 70 323.78	103.52	322.29	83.5	0	1030
Demand (gpm) Elevation (ft) Grade (ft) 0 70 324 0 74 323.95	110.01	323.78	70	0	1020
Demand (gpm) Elevation (ft) Grade (ft)	108.35	323.95	74	0	1010
Demand (gpm) Elevation (ft) Grade (ft)	110.11	324	70	0	1000
	Pressure (psi)	릵	Elevation (ft)	Demand (qpm)	0

-

108.78	322.93	72	0	2060
108.2	323.1	73.5	0	2050
109.34	323.22	71	0	2040
109.34	323.22	71	0	2030
111.64	323.54	66	0	2020
110.64	323.73	68.5	0	2010
82.29	270.22	80.4	31.62	1750
81.89	270.31	81.4	95.37	1740
82.26	273.55	83.8	68.34	1730
85.88	277.32	79.2	49.47	1720
85.19	277.53	81	0	1712
84.93	277.72	81.8	0	1710
90.72	295.07	85.8	0	1700
90.37	295.07	86.6	0	1693
93.83	303.04	86.6	0	1691
93.83	303.04	86.6	0	1690
95.19	312.58	93	30.09	1680
95.97	312.67	91.3	148.41	1670
93.5	312.29	96.6	62.22	1660
95.8	312.98	92	0	1650
96.3	311.15	89	120.87	1641
97.53	312.28	87.3	33.15	1640
97.5	314.9	90	0	1630
98.56	316.86	89.5	31.11	1620
99.34	318.47	89.3	0	1610
99.45	318.92	89.5	0	1600
95.85	318.1	97	68.34	1595
96.53	318.27	95.6	0	1590
98.02	318.52	92.4	0	1580
98.05	318.58	92.4	0	1570
98.35	318.67	91.8	0	1560
99.1	318.8	90.2	0	1550
99.72	318.83	88.8	89.25	1540
99.79	318.99	88.8	31.11	1530
100.18	319.4	88.3	0	1520
101.13	317.7	84.4	96.9	1510
100.04	319.76	89	11.22	1506
98.59	319.43	92	41.31	1504
99 62	320.31	90.5	0	1500
69.2	304.64	145	764./3	1430
/8.05	307.06	12/	17.85	1420
91.87	286.13	74.2	800	1410
92.58	289.05	75.5	0	1400
92.33	290.19	77.2	0	1380
92.92	291.95	77.6	0	1370
92.55	291.69	78.2	61.71	1360
93.49	292.47	76.8	0	1350
94.41	293.28	75.5	0	1340
79.98	292.51	108	344.35	1338
Pressure (psi)	Grade (ft)	Elevation (ft)	Demand (gpm)	ō
	PUT	JUNCTION OUT	ے	

0	J Demand (gpm)	JUNCTION OUTPUT) Elevation (ft) Gra	Grade (ft)	Pressure (psi)
2065		69	322.72	109.9
2070	0	75	322.6	107.33
2080	0	74.5	322.6	107.55
2090	0	75.6	322.6	107.33
2110	0	77	322.28	106.33
2120	0	77	322.26	106.32
2130	53.04	70.4	322.2	109.16
2140	95.88	66.4	322.17	110.88
2150	30.09	62.8	322.17	112.44
2160	0	77	322.17	106.28
2170	187.68	76.5	322.08	106.46
2180	47.94	77.2	322.08	106.15
2190	0	77.8	322.16	105.93
2200	9.69	73.5	322.05	107.75
0122	104.04	73.6	321.29	107.37
2230	0	75	322.01	107.08
2240	0	81	321.98	104.47
2245	24.48	79	321.98	105.33
2250	0	70.5	315.09	106.03
3250	34 /2	7/4	317.67	105.63
2260	6.12	71.8	314.59	105.25
2270	23.97	72.4	314.13	104.79
2280	51	72.8	313.94	104.54
2290	18.87	70	314.07	105.8
2300	0	64.2	314.07	108.32
2310	19.89	68	312.17	105.85
2330	0	67.8	311.91	105.82
2340	111.69	75	311.64	102.58
2350	0	67	311.91	106.17
2360	0	84.8	321.98	102.82
2370	532.95	88.5	318.97	99.91
0200		94	316.68	96.53
2400	44.37	100.5	314.15	92.62
2410	0	104.5	313.53	90.62
2420	108.12	102.8	309.56	89.63
2430	0	109.6	313.2	88.26
2440	32.13	113.6	312.85	86.37
2442	0	112	312.93	87.1
2450	0	114.8	312.66	85.77
2460	0	118.3	312.28	84.09
2463	0	118	312.48	84.31
2464	0	115	312.48	85.61
2465	0	116	312.48	85.17
2468	0	116	312.48	85.17
24/0	c	117.4	311.01	83.93

...

3		JUNCTION OUTPUT	-	
2471	Demand (gpm)	115	312.48	85.61
2473	0	119.6	312.48	83.61
2480	411.57	116.8	310.66	84.04
2487	0	94	316.68	96.53
2489	0	113.6	312.85	86.37
2500	0	96.2	314.15	94.48
3000	0	130	419.85	125.65
3001	0	130	321.55	83.04
3010	0	130	423.74	127.34
3012	135.66	130	420.1	105.5
3016	0	137.6	419.5	122.2
3030	0	148.8	429.77	121.8
3040	0.	156.8	435.33	120.74
3050	21.42	155	437.92	122.64
3060	0	153.2	440.74	124.65
3070	0	152.7	445.05	126.73
3080	31.62	155.8	450.86	127.91
3090	0	158.8	453.86	127.91
3100	112.2	165.2	458.22	127.02
3110	0	208.6	466.62	111 85
3113	0	187	466.04	120.97
3120	0	202.6	467.09	114.65
3125	31.62	215	466.91	109.2
3130	25.5	229.8	467.33	102.97
3140	0	222.2	467.62	106.39
3150	1,500.00	268.8	468	86.36
3160	0	203.2	468.48	115
31/0	0	192.2	469.4	120.17
3180	0 0	185.6	469.31	110.67
3200	377.4	203	467.07	114.47
3210	90.09	184	468.48	123.32
3220	0	250	466.62	93.91
3230	0	259	466.52	89.96
3240	12.24	280	466.4	80.8
3250	28.05	245	465.39	95.54
3260	21.93	280	466.62	80.9
4000		200	300 000	103.7
4000	73 77	8 1.2	322 25	104 23
4030	0	75.2	322.25	107.09
4040	0	75.2	322.25	107.09
4050	0	73.6	322.25	107.79
4060	0	72	322.25	108.48
4070	0	71	322.25	108.92
4080	0	70	322.25	109.35
4090	3.57	90.2	341.33	108.87
4100	0	99.5	357.83	111.98

. 1,

	ل	JUNCTION OUT	TUP	
ō	Demand (gpm)	Elevation (ft)	Grade (ft)	Pressure (psi)
4120		102.8	358.85	100 45
4130	0	114	365.74	109.13
4135	0	118	365.74	107.4
4140	0	120	365.74	106.53
4150	0	125	369.79	106.12
4160	24.99	119	374.19	110.63
4170	0	119	374.39	110.71
5150	55.8	185	427.22	105
5350	0	164	427.21	114.1
5360	48	170	427.14	111.47
5370	10	164	427.21	114.1
5410	3.8	175	427.22	109.34
5420	23.6	190	429.29	103.73
5430	0	210	430.48	95.58
5440	18.6	205	431.13	98.03
5470	7.4	240	436.94	85.38
5479	380	305	436.94	57.2
5483	0	250	436.96	81.05
6000	45.00	183	461.23	120.61
6004	85.17	190	458.38	116.34
6008	3.06	255	451.43	85.15
6010	0	197	458.71	113.45
6020	164.22	204.2	457.68	109.89
6042	24.8	195	439.3	105.9
6043	0	199	439.32	104.18
6044	300	100	438.83	10/.43
6046	104.55	190	438.45	107.7
6047	37.2	200	439.22	103.7
6048	0	290	441.6	65.72
6049	97.92	296	442.18	63.37
6052	0	185	463.68	120.81
6054	163.2	283.19	444.37	69.87
6066		100	300 90	87.97
6072	0	153.8	317.76	71.08
6110	0	100	376.6	119.91
7010	0	174	415.72	104.78
7020	10	183	413.69	100
7030	413	189	412.4	96.84
7040	40	192.4	411.9	95.15
7050	0	194	411.61	94.33
7060	644	197	403.23	89.4
7070	0	196	403.02	89.74
7080	41	188	399.63	91.74
8000	0	189	398.98	91.03
8010	0	186	397.15	91.53
8020	750.2	189.6	395.49	89.25

Demand (gpm) Elevation (ft) Grade (ft) Preconstruction (ft)			101	11	
49.6 194 395.48 153.8 170.2 398.01 111.6 177.4 395.91 0 167 398.01 24.8 161 398 0 188.6 398.31 0 189 397.41 310 186.6 390.62 0 189 397.41 0 184 384.75 0 184.4 385.28 129 178.8 384.7 0 185.8 381.14 0 196 375.28 198 376.11 383.62 199 199.23 145 383.06 190.23 145 381.19 190.23 145 381.19 190.23 145 381.19 190.23 145 381.19 33.4 176 381.98 3620 187 383.18 354.2 177 382.74 0 187 379.4 0 187 379.4 0 184 380.34 0 187 379.4 0 130 321.55 0 130 321.55 0 <th>ē</th> <th>Demand (gpm)</th> <th>Elevation (ft)</th> <th>Grade (ft)</th> <th>Pressure (psi)</th>	ē	Demand (gpm)	Elevation (ft)	Grade (ft)	Pressure (psi)
1111.6 177.4 395.91 0 167 398.01 24.8 161 398.01 0 186.6 398.31 0 188.6 390.62 0 184 384.75 0 184 384.75 0 184 385.28 0 181.4 385.28 0 181.4 385.28 0 187.8.8 383.62 129 178.8 383.62 129 178.8 383.06 1,200.00 185.8 381.14 0 196 377.38 383.06 198 376.11 0 150 375.71 0 155 381.14 190.23 145 380.74 0 166 381.98 263 170 384.18 33.4 176 383.18 354.2 177 382.74 0 187 379.4 0 187 379.4 0 187 379.4 0 192.2 469.4 0 130 321.55 0 130 321.55 0 134 <t< td=""><td>8030</td><td>49.6 153.8</td><td>194 170 2</td><td>395.48</td><td>87.34 os 76</td></t<>	8030	49.6 153.8	194 170 2	395.48	87.34 os 76
0 167 398.01 24.8 161 398 0 188.6 396.31 0 189.6 397.41 310 186.6 390.62 0 184 384.75 0 184 385.28 0 181.4 383.62 0 181.4 383.62 129 178.8 383.06 1,200.00 185.8 381.14 0 196.3 383.06 1,200.00 185.8 381.14 0 196.3 377.38 248 198 377.38 376.11 0 150 375.71 0 155 381.19 190.23 145 380.74 0 166 381.98 263 170 384.18 33.4 176 383.18 554.2 177 382.74 0 187 379.4 0 187 379.4 0 187 379.4 0 192.2 469.4 0 130 321.55 0 130 321.55 0 184 465.93 71.4	8050	111.6	177.4	395.91	94.72
24.8 161 398 0 188.6 398.31 0 189 397.41 310 186.6 390.62 0 184 384.75 0 184 385.28 0 184 385.28 0 183 384.7 0 181.4 383.62 129 178.8 383.06 1,200.00 185.8 381.14 0 196 377.38 248 198 376.11 0 150 375.71 0 155 381.19 190.23 145 380.74 0 166 381.98 263 170 384.18 33.4 176 383.18 554.2 177 382.74 0 187 379.4 0 187 379.4 0 187 379.4 0 187 379.4 0 192.2 469.4 0 74 324 0 130 321.55 61.2 184 465.93 71.4 184 466.04	8060	0	167	398.01	100.14
0 188.6 398.31 0 189 397.41 310 186.6 390.62 0 184 384.75 0 184 385.28 0 181.4 385.28 0 181.4 383.62 129 178.8 383.06 1,200.00 185.8 381.14 0 196 377.38 248 198 376.11 0 150 375.71 0 155 381.19 190.23 145 380.74 0 166 381.98 263 170 384.18 0 167 383.18 33.4 176 383.18 554.2 177 382.74 0 187 379.4 0 187 379.4 0 187 379.4 0 192.2 469.4 0 17.4 324 0 130 321.55 61.2 184 465.93 71.4 184 466.04	8070	24.8	161	398	102.74
0 189 397.41 310 186.6 390.62 0 184 384.75 0 184 385.28 0 183 384.7 0 181.4 383.62 129 178.8 383.06 1,200.00 185.8 381.14 0 196 377.38 248 198 376.11 0 150 375.71 0 150 378.15 0 155 381.19 190.23 145 380.74 0 167 383.18 263 170 383.18 554.2 177 382.74 0 187 379.4 0 187 379.4 0 187 379.4 0 184 380.34 0 192.2 469.4 0 74 324 0 130 321.55 61.2 184 465.93 71.4 184 466.04	8080	0	188.6	398.31	90.91
310 186.6 390.62 0 184 384.75 0 184 385.28 0 183 384.7 0 181.4 383.62 129 178.8 383.06 1,200.00 185.8 381.14 0 196 377.38 248 198 376.11 0 150 378.15 0 150 378.15 0 155 381.19 190.23 145 380.74 0 166 381.98 263 170 384.18 0 167 383.19 554.2 177 382.74 0 187 379.4 0 187 379.4 0 187 379.4 0 192.2 469.4 0 130 321.55 61.2 184 465.93 71.4 184 466.04	8090	0	189	397.41	90.34
0 184 384.75 0 184 385.28 0 183 384.7 0 181.4 383.62 129 178.8 383.06 1,200.00 185.8 381.14 0 196 377.38 248 198 376.11 0 150 375.71 0 150 378.15 0 155 381.19 190.23 145 380.74 0 167 381.98 263 170 384.18 0 167 383.21 33.4 176 383.18 554.2 177 382.74 0 187 379.4 0 187 379.4 0 187 379.4 0 192.2 469.4 0 130 321.55 61.2 184 465.93 71.4 184 466.04	8100	310	186.6	390.62	88.44
0 184 385.28 0 183 384.7 0 181.4 383.62 129 178.8 383.06 1,200.00 185.8 381.14 0 196 377.38 248 198 376.11 0 150 375.71 0 150 378.15 0 155 381.19 190.23 145 380.74 0 167 381.98 263 170 384.18 554.2 177 382.74 0 187 379.4 0 187 379.4 0 192.2 469.4 0 130 321.55 61.2 184 465.93 71.4 184 466.04	8108	0	184	384.75	87.02
0 183 384.7 0 181.4 383.62 129 178.8 383.06 1,200.00 185.8 381.14 0 196 377.38 248 198 376.11 0 150 375.71 0 150 378.15 0 155 381.19 190.23 145 380.74 0 167 381.98 263 170 384.18 554.2 177 383.11 0 187 383.18 554.2 177 382.74 0 187 379.4 0 187 379.4 0 192.2 469.4 0 130 321.55 61.2 184 465.93 71.4 184 466.04	8110	0	184	385.28	87.25
0 181.4 383.62 129 178.8 383.06 1,200.00 185.8 381.14 0 196 377.38 248 198 376.11 0 100 375.71 0 150 378.15 0 155 381.19 190.23 145 380.74 0 166 381.98 263 170 384.18 554.2 177 383.21 0 187 379.4 0 187 379.4 0 187 379.4 0 192.2 469.4 0 130 321.55 61.2 184 465.93 71.4 184 466.04	8112	0	183	384.7	87.44
129 178.8 383.06 1,200.00 185.8 381.14 0 196 377.38 248 198 376.11 0 100 375.71 0 150 378.15 0 155 381.19 190.23 145 380.74 0 166 381.98 263 170 384.18 0 167 383.21 33.4 176 383.18 554.2 177 382.74 0 187 379.4 0 187 379.4 0 192.2 469.4 0 130 321.55 61.2 184 465.93 71.4 184 466.04	8120	0	181.4	383.62	87.66
1,200.00 185.8 381.14 0 196 377.38 248 198 376.11 0 100 375.71 0 150 378.15 0 155 381.19 190.23 145 380.74 0 166 381.98 263 170 384.18 0 167 383.21 33.4 176 383.18 554.2 177 382.74 0 187 379.4 0 187 379.4 0 187 379.4 0 192.2 469.4 0 130 321.55 61.2 184 465.93 71.4 184 466.04	8130	129	178.8	383.06	88.55
0 196 377.38 248 198 376.11 0 100 375.71 0 150 378.15 0 155 381.19 190.23 145 380.74 0 166 381.98 263 170 384.18 0 167 383.21 33.4 176 383.18 554.2 177 382.74 0 187 379.4 0 187 379.4 0 187 379.4 0 192.2 469.4 0 74 324 0 130 321.55 61.2 184 465.93 71.4 184 466.04	8140	1,200.00	185.8	381.14	84.68
248 198 376.11 0 100 375.71 0 150 378.15 0 155 381.19 190.23 145 380.74 0 166 381.98 263 170 384.18 0 167 383.21 33.4 176 383.18 554.2 177 382.74 0 187 379.4 0 187 379.4 0 192.2 469.4 0 74 324 0 130 321.55 61.2 184 465.93 71.4 184 466.04	8148	0	196	377.38	78.63
0 100 375.71 0 150 378.15 0 155 381.19 190.23 145 380.74 0 166 381.98 263 170 384.18 0 167 383.21 33.4 176 383.18 554.2 177 382.74 0 188 380.5 620 187 379.4 0 187 379.4 0 192.2 469.4 0 74 324 0 130 321.55 61.2 184 465.93 71.4 184 466.04	8150	248	198	376.11	77.21
0 150 378.15 0 155 381.19 190.23 145 380.74 0 166 381.98 263 170 384.18 0 167 383.21 33.4 176 383.18 554.2 177 382.74 0 188 380.5 620 187 379.4 0 187 379.4 0 187 379.4 0 192.2 469.4 0 74 324 0 130 321.55 61.2 184 465.93 71.4 184 466.04	9000	0	100	375.71	119.52
0 155 381.19 190.23 145 380.74 0 166 381.98 263 170 384.18 0 167 383.21 33.4 176 383.18 554.2 177 382.74 0 188 380.5 620 187 379.4 0 187 379.4 372 184 380.34 0 192.2 469.4 0 74 324 0 130 321.55 61.2 184 465.93 71.4 184 466.04	9010	0	150	378.15	98.9
190.23 145 380.74 0 166 381.98 263 170 384.18 0 167 383.21 33.4 176 383.18 554.2 177 382.74 0 188 380.5 620 187 379.4 0 187 379.4 372 184 380.34 0 192.2 469.4 0 74 324 0 130 321.55 61.2 184 465.93 71.4 184 466.04	9020	0	155	381.19	98.05
0 166 381.98 263 170 384.18 0 167 383.21 33.4 176 383.18 554.2 177 382.74 0 188 380.5 620 187 379.4 0 187 379.4 372 184 380.34 0 192.2 469.4 0 74 324 0 130 321.55 61.2 184 465.93 71.4 184 466.04	9030	190.23	145	380.74	102.19
263 170 384.18 0 167 383.21 33.4 176 383.18 554.2 177 382.74 0 188 380.5 620 187 379.4 0 187 379.4 372 184 380.34 0 192.2 469.4 0 74 324 61.2 184 465.93 71.4 184 466.04	9040	0	166	381.98	93.63
0 167 383.21 33.4 176 383.18 554.2 177 382.74 0 188 380.5 620 187 379.4 0 187 379.4 372 184 380.34 0 192.2 469.4 0 74 324 0 130 321.55 61.2 184 465.93 71.4 184 466.04	9048	263	170	384.18	92.85
33.4 176 383.18 554.2 177 382.74 0 188 380.5 620 187 379.4 0 187 379.4 372 184 380.34 0 192.2 469.4 0 74 324 0 130 321.55 61.2 184 465.93 71.4 184 466.04	9050	0	167	383.21	93.73
554.2 177 382.74 0 188 380.5 620 187 379.4 0 187 379.4 372 184 380.34 0 192.2 469.4 0 74 324 0 130 321.55 61.2 184 465.93 71.4 184 466.04	9060	33.4	176	383.18	89.81
0 188 380.5 620 187 379.4 0 187 379.4 372 184 380.34 0 192.2 469.4 0 74 324 0 130 321.55 61.2 184 465.93 71.4 184 466.04	9070	554.2	177	382.74	89.19
620 187 379.4 0 187 379.4 372 184 380.34 0 192.2 469.4 0 74 324 0 130 321.55 61.2 184 465.93 71.4 184 466.04	9080	0	188	380.5	83.45
0 187 379.4 372 184 380.34 0 192.2 469.4 0 74 324 0 130 321.55 61.2 184 465.93 71.4 184 466.04	9090	620	187	379.4	83.41
372 184 380.34 0 192.2 469.4 0 74 324 0 130 321.55 61.2 184 465.93 71.4 184 466.04	9092	0	187	379.4	83.41
0 192.2 469.4 0 74 324 0 130 321.55 61.2 184 465.93 71.4 184 466.04	9100	372	184	380.34	85.11
0 74 324 0 130 321.55 61.2 184 465.93 71.4 184 466.04	10000	0	192.2	469.4	120.17
0 130 321.55 61.2 184 465.93 71.4 184 466.04	10002	0	74	324	108.38
61.2 184 465.93 71.4 184 466.04	10004	0	130	321.55	83.04
71.4 184 466.04	10010	61.2	184	465.93	122.21
	10090	71.4	184	466.04	122.27

ō	From Node	To Node	Length (ft)	Diameter (in)	Flow	Velocity (ft/s)
1000	10002	1000	36	24	3 926 43	0
1020	1010	1020	360	30	3,926.43	1.78
1030	1020	1030	5,624.00	30	2,896.36	1.31
1040	1030	1040	1,419.00	8	430.95	2.75
1050	1040	1050	929	6	57.12	0.65
1060	1040	1060	603	8	373.83	2.39
1070	1030	1070	2,247.00	30	2,465.41	1.12
1080	1080	1070	2,780.00	30	-2,465.41	1.12
1090	1080	1090	3,840.00	30	1,393.39	0.63
1092	1094	1090	1,064.19	30	-1,270.48	0.58
1094	1092	1094	658.23	30	-1,270.48	0.58
1100	1090	1100	1,461.00	8	122.91	0.78
1110	1100	1110	1,527.00	8	53.55	0.34
1120	1120	1092	1,941.88	30	-1,270.48	0.58
1130	1120	1130	1,041.00	6	276.42	3.14
1140	1130	1140	2,258.00	6	146.88	1.67
1150	1120	1150	315	30	994.06	0.45
1160	1150	1160	3,820.00	24	994.06	0.7
1170	1170	1160	352	20	-994.06	1.02
1180	1170	1180	378	24	994.06	0.7
1190	1180	1190	1,200.00	6	280.5	3.18
1200	1180	1200	537	24	713.56	0.51
1204	1204	1200	1,446.31	24	-713.56	0.51
1205	1210	1205	1,168.59	24	-711.01	0.5
1210	1205	1204	482.82	24	-713.56	0.51
1211	1220	1211	1,135.00	24	-708.46	0.5
1220	1210	1211	824	24	711.01	0.5
1231	1220	1231	1,356.00	8	488.07	3.12
1232	1231	1232	1,035.00	12	418.2	1.19
233	1232	1233	744	000	368.73	2.35
1234	1233	1420	1,054.00	0 00	182.58	1.17
1235	1233	1234	599	0 0	53.04	0.6
1240	1220	1940	1 701 00	24	145 93	0.04
1241	1250	1241	1.130.00	24	-132.67	0.09
1250	1240	1241	369	24	132.67	0.09
1260	1250	1260	1,300.00	6	142.8	1.62
1270	1250	1270	961	24	-10.13	0.01
1280	1270	1285	1,300.00	24	1,541.64	1.09
1285	1280	1285	1,335.00	24	-1,541.64	1.09
1290	1280	1290	2,203.00	24	1,541.64	1.09
1300	6072	1300	2,146.75	16	1,541.64	2.46
1310	1300	1310	4,016.00	16	1,541.64	2.46
1320	1310	1320	898	16	1.541.64	2.46
1330	1330	1333	878	16	-943.82	1.51
1333	6066	1333	4,018.00	16	1,541.64	2.46
1334	1333	1334	2,730.70	16	344.35	0.55
1335	1335	1334	1,116.30	12	-344.35	0.98
1336	1335	1336	3.025.00	12	344.35	0.98
000	335	1336	3,025.00	7	344.35	0.98

	62.22 49.47 423.3 30.09 244.8 0 0 0 0 0 244.8 244.8 244.8 49.47 195.33 126.99 31.62 1,030.07 1,030.07 1,030.07	24 6 6 6 6 6 6 6 6 6 6 6 6 6 6 6 6 6 6 6	1,667.00 2,780.00 180 1,020.00	2020 2030 2040 2030	2020	2030
	62.22 49.47 423.3 30.09 244.8 0 0 0 0 0 244.8 244.8 49.47 195.33 126.99 31.62 1,030.07 1,030.07 1,030.07	6 224	1,667.00 2,780.00	2020 2030 2040	2020	2030
	62.22 49.47 423.3 30.09 244.8 0 0 0 0 244.8 244.8 244.8 244.8 244.8 249.47 195.33 126.99 31.62 1,030.07 1,030.07	6 6 6 6 24 24	1,667.00 2,780.00	2020	2020	2030
	62.22 49.47 423.3 30.09 244.8 0 0 0 0 244.8 244.8 244.8 244.8 244.8 249.47 195.33 126.99 31.62 1,030.07 1,030.07	6 6 6 24	1,667.00	2020	0.01	
	62.22 49.47 423.3 30.09 244.8 0 0 0 0 0 244.8 244.8 244.8 49.47 195.33 126.99 31.62 1,030.07	0 0 0 0	433	The same of the last of the la	2010	2020
	62.22 49.47 423.3 30.09 244.8 0 0 0 0 0 244.8 244.8 49.47 195.33 126.99 31.62	ත ත ත ත ත ත	100	2010	1020	2010
	62.22 49.47 423.3 30.09 244.8 0 0 0 0 244.8 244.8 49.47 195.33 126.99	ත	570	1750	1740	1750
	62.22 49.47 423.3 30.09 244.8 0 0 0 0 244.8 244.8 244.8 49.47 195.33	0000	1,570.00	1740	1730	1740
	62.22 49.47 423.3 30.09 244.8 0 0 0 244.8 244.8 49.47	o o o	912	1730	1710	1730
	62.22 49.47 423.3 30.09 244.8 0 0 0 244.8 244.8	တတ	583.5	1720	1712	1720
	62.22 49.47 423.3 30.09 244.8 0 0 0	တ	2,499.00	1710	1700	1710
	62.22 49.47 423.3 30.09 244.8 0	And in contrast of the last of	1,148.00	1700	1690	1700
	62.22 49.47 423.3 30.09 244.8 0	6	1,148.00	1700	1693	1695
	62.22 49.47 423.3 30.09 244.8	6	10	1693	1691	1693
	62.22 49.47 423.3 30.09 244.8	6	10	1691	1690	1691
	62.22 49.47 423.3 30.09	0	1,388.00	1690	1670	1690
	62.22 49.47 423.3	6	620	1680	1670	1680
	62.22 49.47	12	470	1670	1650	1670
	62.22	6	529.26	1712	1710	1667
		o	1,247.52	1660	1650	1660
	485.52	12	2,282.00	1650	1630	1650
	154.02	6	890	1640	1630	1640
	639.54	12	1,394.00	1630	1620	1630
	670.65	12	1,048.00	1620	1610	1620
1.9 0.45	670.65	12	297	1610	1600	1610
	670.65	12	1,558.00	1600	1080	1600
0.44 0.16	68.34	ω	1,003.00	1595	1590	1595
	68.34	8	1,592.00	1590	1580	1590
	68.34	œ	370	1580	1570	1580
	68.34	8	540	1570	1560	1570
0.44 0.14	68.34	8	838	1560	1550	1560
	68.34	12	943	1550	1540	1550
	157.59	12	1,564.00	1540	1530	1540
0.54 0.41	188.7	12	2,767.00	1530	1500	1530
	0	6	954	1520	1500	1520
	96.9	6	1,360.00	1510	1500	1510
0.88 0.37	311.61	12	992.09	1500	1506	1506
	364.14	12	2,012.58	1502	1080	1502
	41.31	4	476	1504	1502	1501
	322.83	12	1,380.50	1506	1502	1500
1.05 2.42	164.73	8	2,940.00	1430	1420	1430
	800	8	191	1410	1400	1410
	800	16	2,170.00	1400	1380	1400
	800	16	3,365.00	1380	1370	1380
	800	16	1,004.00	1370	1350	1370
1	61.71	6	1,450.00	1360	1350	1360
	861.71	16	1,349.00	1350	1340	1350
	861.71	16	3,232.00	1340	1330	1340
1.41 0.73	344.35	10	673		1337	
0.98 0.46	344.35	12	1,035.00		1336	7
elocity (ft/s) Headloss (f	Flow (gpm)	Diameter (in)		To Node	From Node	0

30.09 0.05 0 -789.35 0.56 0.1 235.62 0.67 0.08 47.94 0.14 0 553.73 0.39 0.11 198.39 1.27 0.77 94.35 0.6 0.07 345.65 0.25 0.02 345.65 0.25 0.02 345.65 0.25 0.02 345.65 0.25 0.02 345.65 0.25 0.02 56.48 0.04 0 0 0 0 0 0 0 254.49 1.62 2.57 0 0 0 289.17 1.85 4.32 81.09 0.92 0.51 74.97 0.85 0.45 51 0.58 0.19 174.97 0.85 0.45 51 0.26 0.09 1.89 1.89 1.89	51 173.4 0 154.53 22.95 111.69 111.69 0 32 -1,129.14 596.19 -596.19 551.82 108.12 443.7 443.7 441.57 411.57 411.57 0 0	6 6 6 6 6 6 6 6 6 6 6 6 6 6 6 6 6 6 6	3,282.00 2,594.00 1,066.00 668 675 378 1,802.00 3,039.00 2,625.00 2,344.00 563 2,332.00 2,344.00 1,910.42 1,534.30 469.26 1,218.00 1,218.00 1,260.00 1,260.00 1,479.00 1,3479.00 1,38 996	2310 2320 2320 2330 2340 2350 2360 2360 2360 2487 2410 2410 2420 2420 2442 2442 2446 2463 2463	2310 2310 2310 2330 2330 2245 2370 2370 2370 2390 2410 2410 2410 2410 2410 2410 2410 241	2350 2360 2370 2380 2380 2400 2410 2420 2420 2440 2440 2440 244
0.05 0.14 0.14 0.39 0.39 1.27 0.6 0.25 0.25 0.25 0.25 0.92 0.92 0.92 0.92 0.93 0.99 0.26 0.71 0.99 0.99 0.26 0.71 0.95 0.95 0.95 0.95 0.95 0.95 0.95 0.95	51.29 173.32 111.6 111.6 111.6 111.6 111.6 111.6 111.6 111.6 0 0 32 -1,129 596.1 596.1 596.1 443. 443. 441.5 411.5 0	6 6 6 6 6 6 6 6 6 6 6 6 6 6 6 6 6 6 6	3,202.00 1,066.00 1,066.00 668 675 378 1,802.00 2,625.00 2,625.00 2,344.00 2,344.00 2,332.00 2,332.00 2,332.00 1,910.42 1,534.30 469.26 1,218.00 1,200.00 1,260.00 1,479.00 1,479.00	2310 2320 2330 2330 2340 2350 2360 2360 2380 2487 2440 2410 2420 2442 2442 2442 24430 2446 2465 2463	2310 2310 2310 2330 2330 2245 2370 2370 2390 2390 2410 2410 2410 2410 2410 2410 2489 2489 2489 2465 2465	2350 2360 2370 2380 2380 2410 2410 2420 2430 2442 2442 2446 2446 2461 2463
0.05 0.56 0.67 0.14 0.39 0.39 1.27 0.6 0.25 0.25 0.04 1.85 0.92 0.92 0.85 0.92 0.58 1.11 0.71 0.71 0.95 0.95 0.95 0.95 0.95 0.95 0.95 0.95 0.95 0.95 0.95 0.95 0.95 0.95 0.96 0.97 0.95 0.95 0.95 0.96 0.97 0.95 0.96 0.97 0.95 0.96 0.97 0.96 0.96 0.97 0.96 0.97 0.96 0.96 0.96 0.97 0.96 0.96 0.96 0.96 0.96 0.96	51.29 173.3 173.0 0 154.5 22.9 111.6 111.6 111.6 0 0 32 -1,129 596.1 596.1 596.1 443. 441.5 411.5 0	16 16 16 16 16 16 16 16 16 16 16 16 16 1	3,202.00 2,594.00 1,066.00 668 675 378 1,802.00 2,625.00 2,344.00 2,344.00 563 2,332.00 2,594.00 1,910.42 1,534.30 469.26 1,218.00 1,260.00 1,260.00 1,479.00	2310 2320 2330 2330 2340 2350 2360 2360 2380 2487 2410 2420 2420 2420 2430 2442 2440 2450 2465 2465	2310 2310 2310 2330 2330 2245 2370 2370 2370 2390 2410 2410 2410 2410 2410 2410 2489 2489 2489 2465	2350 2360 2370 2380 2380 2400 2410 2420 2420 2430 2442 2442 2440 2442 2440 2442 2440 2446 2461
0.05 0.56 0.67 0.14 0.39 0.39 0.39 1.27 0.6 0.25 0.025 0.04 1.85 0.92 0.92 0.85 0.58 1.11 0 0.92 0.85 0.99 0.99 0.99 0.99 0.99 0.99 0.99 0.99 0.99 0.99 0.99 0.99 0.99 0.71 0.95 0.95 0.95 0.95 0.95 0.95 0.95 0.95 0.96 0.97 0.96 0.97 0.95 0.96 0.97 0.96 0.97 0.96 0.97 0.98	51.29 173.3 173.0 0 154.5 22.9 111.6 111.6 108.1 108.1 443. 441.5 411.5 51.8 596.1 443. 443.	16 16 16 16 16 16 16 16 16 16 16 16 16 1	3,202.00 2,594.00 1,066.00 668 675 378 1,802.00 3,039.00 2,625.00 2,344.00 2,344.00 2,332.00 2,332.00 1,910.42 1,534.30 469.26 1,218.00 1,260.00	2310 2320 2330 2330 2340 2350 2360 2360 2380 2487 2410 2420 2420 2420 2420 2430 2442 2442 244	2310 2310 2310 2330 2330 2245 2245 2370 2370 2390 2400 2410 2410 2410 2410 2410 2410 241	2350 2360 2370 2380 2380 2400 2410 2420 2420 2430 2440 2440 2440 2440 244
0.05 0.56 0.67 0.14 0.39 0.39 0.39 1.27 0.6 0.25 0.025 0.04 1.85 0.92 0.92 0.85 0.92 0.99 0.71 0.71 0.95 0.95 0.95 0.95 0.95 0.95 0.95 0.95 0.95 0.95 0.95 0.96 0.71 0.96 0.97 0.96 0.97 0.95 0.95 0.95 0.95 0.95 0.95 0.95 0.95 0.96 0.97 0.96 0.97 0.96 0.97 0.96 0.97 0.96 0.97 0.96 0.97 0.96 0.97 0.96 0.97 0.96 0.96 0.97 0.96 0.97 0.96	51.1.29 51.1.29 51.1.29 596.1 596.1 596.1 443. 441.5 51.8 51.8 52 53 54.8 54.8 54.8 54.8 54.8 54.8 54.8 54.8 64.	16 16 16 16 16 16 16 16 16 16 16 16 16 1	3,262.00 2,594.00 1,066.00 668 675 378 1,802.00 3,039.00 2,625.00 2,625.00 2,344.00 563 2,332.00 2,332.00 1,910.42 1,534.30 469.26 1,218.00 1,200.00	2310 2320 2320 2330 2340 2350 2360 2360 2360 2380 2487 2410 2410 2420 2420 2442 2442 2442 2442	2310 2310 2310 2330 2330 2245 2245 2370 2370 2390 2400 2410 2410 2410 2410 2410 2410 241	2360 2360 2370 2380 2380 2390 2400 2410 2420 2420 2420 2420 2430 2440 2440 244
0.05 0.56 0.67 0.14 0.39 0.39 1.27 0.6 0.25 0.04 1.62 0.92 0.85 0.85 0.58 1.11 0.71 0.71 0.95	51.29 173. 173. 0 154.5 22.9 111.6 111.6 111.6 111.6 111.6 596.1 596.1 596.1 596.1 443. 443.	16 16 16 16 16 16 16 16 16	3,262.00 2,594.00 1,066.00 668 675 378 1,802.00 3,039.00 2,625.00 2,344.00 2,344.00 2,332.00 2,332.00 2,332.00 1,910.42 1,534.30 469.26 1,218.00	2310 2320 2320 2330 2340 2350 2360 2360 2360 2380 2487 2410 2410 2410 2420 2410 2420 2442 2442	2310 2310 2310 2330 2330 2245 2370 2370 2370 2390 2410 2410 2410 2410 2410 2410 2410 241	2350 2360 2370 2380 2380 2390 2400 2410 2420 2420 2440 2440 2440 244
0.05 0.56 0.67 0.14 0.39 0.39 1.27 0.6 0.25 0.04 1.62 0.92 0.92 0.85 0.92 0.95 0.99 0.26 0.71 0.71 0.95 0.95 0.95 0.95 0.95 0.95 0.95 0.96	51.29 173. 173. 0 154.5 22.9 111.6 111.6 111.6 111.6 596.1 596.1 596.1 596.1 596.1 443.	6 6 6 6 6 6 6 6 6 6 6 6 6 6 6 6 6 6 6	3,202.00 2,594.00 1,066.00 668 675 378 1,802.00 3,039.00 2,625.00 2,625.00 2,344.00 563 2,332.00 2,332.00 2,594.00 1,910.42 1,534.30 469.26	2310 2320 2330 2330 2340 2350 2360 2360 2360 2380 2487 2400 2410 2420 2442 2442	2310 2310 2310 2330 2330 2245 2370 2370 2370 2390 2390 2410 2410 2410 2410 2410	2350 2360 2370 2380 2380 2390 2410 2410 2420 2430 2440
0.05 0.56 0.67 0.14 0.39 0.39 1.27 0.6 0.25 0.25 0.04 1.62 0.92 0.85 0.99 0.26 0.71 0.71 0.95 0.95 0.95 0.95 0.95 0.95 0.95 0.95 0.95 0.95 0.95	51. 173. 173. 0 154. 22.9 111.6	16 16 16 16 16 16	3,202.00 2,594.00 1,066.00 668 675 378 1,802.00 3,039.00 2,625.00 2,344.00 2,344.00 563 2,332.00 2,594.00 1,910.42 1,534.30	2310 2320 2330 2340 2350 2360 2360 2380 2487 2410 2410 2420 2430	2310 2310 2310 2330 2330 2245 2370 2370 2370 2390 2410 2410 2410	2350 2360 2370 2380 2380 2390 2410 2410 2420 2430
0.05 0.56 0.67 0.14 0.39 0.39 1.27 0.6 0.25 0.25 0.04 1.85 0.92 0.85 0.92 0.58 1.11 0 0.92 0.58 1.11 0.99 0.26 0.99	51. 51. 173. 0 154. 22.9 111.6	16 16 16 16 16	3,202.00 2,594.00 1,066.00 668 675 378 1,802.00 3,039.00 2,625.00 2,344.00 2,344.00 2,332.00 2,594.00 1,910.42	2310 2320 2330 2340 2350 2360 2360 2360 2380 2487 2410 2420 2420	2310 2310 2310 2330 2330 2245 2370 2370 2370 2390 2390 2410 2410	2360 2360 2370 2370 2380 2390 2400 2410 2420 2420
0.05 0.56 0.67 0.14 0.39 0.39 1.27 0.6 0.25 0.04 1.85 0.92 0.92 0.95 0.71 0.71 0.71 0.95 0.95 0.95 0.95 0.95 0.95	51.29 173.3 173.9 154.1 22.9 111.6 111.6 111.6 111.6 596.1 596.1 596.1 596.1	6 0 0 0 0 0 0 0 0 0 0 0 0 0 0 0 0 0 0 0	3,262.00 2,594.00 1,066.00 668 675 378 1,802.00 3,039.00 2,625.00 2,625.00 2,344.00 563 2,332.00 2,594.00	2310 2320 2320 2330 2340 2350 2360 2360 2380 2410 2410	2310 2310 2310 2330 2330 2245 2245 2370 2370 2390 2400 2410	2360 2360 2370 2370 2380 2390 2400 2410 2420
0.05 0.56 0.67 0.14 0.39 0.39 1.27 0.6 0.25 0.04 1.62 0.92 0.85 0.92 0.85 0.92 0.99 0.26 0.71 0.71 0.71 0.99 0.95 0.95 0.95 0.95 0.95	51.29 51.29 173.0 0 154.5 22.9 111.6 111.6 0 0 32 -1,129 596.1 596.1	6 8 8 8 6 6 6 6 6 6 6 6 6 6 6 6 6 6 6 6	3,262.00 2,594.00 1,066.00 668 675 378 1,802.00 3,039.00 2,625.00 2,344.00 563 2,332.00	2310 2320 2320 2330 2340 2350 2360 2360 2380 2487 2400	2310 2310 2310 2330 2330 2245 2370 2370 2390 2390	2360 2360 2370 2370 2380 2390 2400 2410
0.05 0.56 0.67 0.14 0.39 0.39 1.27 0.6 0.25 0.04 1.62 0.92 0.95 0.99 0.26 0.71 0.71 0.71 0.95 0.95	51.3 173. 173. 0 154.5 22.9 111.6 111	6 8 8 8 8 8 16 16	3,202.00 2,594.00 1,066.00 668 675 378 1,802.00 3,039.00 2,625.00 2,344.00 563	2310 2320 2330 2340 2350 2360 2360 2360 2380 2487 2400	2310 2310 2310 2330 2330 2245 2370 2370 2390	2360 2370 2370 2380 2390 2400
0.05 0.56 0.67 0.14 0.39 0.39 1.27 0.6 0.25 0.25 0.25 0.04 1.62 0.92 0.92 0.85 0.85 0.92 0.99 0.26 0.99 0.99 0.26 0.99 0.99	51 173. 173. 0 154. 22.9 111.6 111.6 0 0 32 -1,129 596.1	6 8 8 8 8 8 16 16	3,202.00 2,594.00 1,066.00 668 675 378 1,802.00 3,039.00 2,625.00 2,344.00	2310 2320 2330 2340 2350 2360 2360 2380 2487	2310 2310 2310 2330 2330 2245 2370 2370	2360 2370 2380 2390
0.05 0.56 0.67 0.14 0.39 0.39 1.27 0.6 0.25 0.25 0.04 1.85 0.92 0.85 0.58 1.11 0 0.26 0.26 0.58 1.11 0.99 0.26 0.27 0.26 0.27 1.81	51 173. 173. 0 154. 22.9 111.6 111.6 0 0 32 -1,129 596.1	6 8 8 8 8 8 16	3,202.00 2,594.00 1,066.00 668 675 378 1,802.00 3,039.00 2,625.00	2310 2320 2320 2330 2340 2350 2360 2360 2380	2310 2310 2310 2330 2330 2245 2270 2370	2360 2370 2380
0.05 0.56 0.67 0.14 0.39 0.39 1.27 0.6 0.25 0.25 0.04 1.62 0.92 0.85 0.85 0.58 1.11 0 0.99 0.26 0.71 0.71	51 173. 0 154.: 22.9 111.: 111.: 0 32 -1,129	6 8 8 8 8 24 16	3,202.00 2,594.00 1,066.00 668 675 378 1,802.00 3,039.00	2310 2320 2330 2340 2350 2360	2310 2310 2310 2330 2330 2245 2370	2350 2360 2370
0.05 0.56 0.67 0.14 0.39 0.39 1.27 0.6 0.25 0.04 1.62 0.92 0.85 0.92 0.85 0.58 1.11 0.26 0.26 0.71 0.71	51 173. 173. 0 154.: 22.9 111.6 111.6 32	24	3,202.00 2,594.00 1,066.00 668 675 378 1,802.00	2310 2320 2330 2340 2350 2360	2310 2310 2310 2330 2330 2245	2360
0.05 0.56 0.67 0.14 0.39 0.39 1.27 0.6 0.25 0.25 0.04 1.62 0.92 0.85 0.92 0.85 0.92 0.92 0.92 0.92 0.92 0.92 0.92 0.92 0.92 0.92	51 173 173 0 154.5 22.9 111.6 111.6	0 0 0 0 0 4	3,262.00 2,594.00 1,066.00 668 675 378	2310 2320 2330 2340 2350	2310 2310 2310 2330 2330	2350
0.05 0.56 0.67 0.14 0.39 0.39 1.27 0.6 0.25 0.25 0.04 1.62 0.92 0.85 0.58 1.11 0 0.99 0.26 0.71	51 173. 0 154.5 22.9 111.6	ω ω σ ω σ ι	2,594.00 1,066.00 668 675	2310 2320 2330 2340	2310 2310 2310 2330	2010
0.05 0.56 0.67 0.14 0.39 0.39 1.27 0.6 0.25 0.25 0.25 0.04 1.62 0.92 0.92 0.58 1.11 0 0.99 0.26 0.71	51 173. 0 154. 22.9	<u>ක</u> ත ක ත (2,594.00 1,066.00 668	2310 2320 2330	2310	2340
0.05 0.56 0.67 0.14 0.39 0.39 1.27 0.6 0.25 0.25 0.04 1.62 0.92 0.85 0.92 0.85 0.58 1.11 0	51 173. 0 154.5 22.9	တ ထ တ (2,594.00	2310 2320	2310	2330
0.05 0.56 0.67 0.14 0.39 0.39 1.27 0.6 0.25 0.25 0.04 1.62 0.92 0.92 0.85 0.58 1.11	51 173. 0 154.5	ထတ	2,594.00	2310	0677	2320
0.05 0.56 0.67 0.14 0.39 0.39 1.27 0.6 0.25 0.25 0.04 1.62 0.04 1.85 0.92 0.85 0.58	51 173. 0	တျ	3,202.00		2000	2310
0.05 0.56 0.67 0.14 0.39 0.39 1.27 0.6 0.25 0.25 0.04 1.62 0.04 1.85 0.92 0.85 0.85 0.85	51 173.	(2 202 20	2290	2300	2300
0.05 0.56 0.67 0.14 0.39 0.39 1.27 0.6 0.25 0.25 0.25 0.04 1.62 0.04 1.62 0.092 0.92	51	20	1,135.00	2290	2250	2290
0.05 0.56 0.67 0.14 0.39 0.39 1.27 0.6 0.25 0.25 0.25 0.04 1.62 0.185 0.92 0.85	17.0	တ	495	2280	2270	2280
0.05 0.56 0.67 0.14 0.39 0.39 1.27 0.6 0.25 0.25 0.04 1.62 0.92	74 97	စ	585	2270	2260	2270
0.05 0.56 0.67 0.14 0.39 0.39 1.27 0.6 0.25 0.25 0.04 1.62 1.85	81.09	6	565	2260	2250	2260
0.05 0.56 0.67 0.14 0.39 0.39 1.27 0.6 0.25 0.25 0.04 1.62	289.17	8	1,854.00	2256	2240	2256
0.05 0.56 0.67 0.14 0.39 0.39 1.27 0.6 0.25 0.25 0.04 1.62	0	œ	900	2255	2256	2255
0.05 0.56 0.67 0.14 0.39 0.39 1.27 0.6 0.25 0.25	-254.49	8	1,400.00	2256	2250	2250
0.05 0.56 0.67 0.14 0.39 0.39 1.27 0.6 0.25	56.48	24	1,500.00	2245	2240	2245
0.05 0.56 0.67 0.14 0.39 0.39 1.27 0.6	345.65	24	1,496.00	2240	2230	2240
0.05 0.56 0.67 0.14 0.39 0.39 1.27 0.6	345.65	24	3,140.00	2230	2200	2230
0.05 0.56 0.67 0.14 0.39 0.39	94.35	8	245	2220	2210	2220
0.05 0.56 0.67 0.14 0.39	198.39	8	660	2210	2200	2210
0.05 0.56 0.67 0.14 0.39	553.	24	2,915.00	2200	2190	2200
0.05 0.56 0.67 0.14	553.	24	122	2190	2160	2190
0.05 0.56 0.67	47.94	12	340	2180	2170	2180
0.05	235.62	12	384	2170	2160	2170
0.05	-789.35	24	1,378.00	2120	2160	2160
	30.09	16	1,480.00	2150	2140	2150
0.2	125.97	16	1,680.00	2140	2130	2140
1	179.01	16	1.801.00	2130	2120	2130
0.69	968.36	24	190	2120	2110	2120
0.69	-968.36	24	640	2100	2110	2110
0.69	-968.36	24	2,409.00	2070	2100	2100
	0	4	152	2080	2090	2090
0	0	0	1,060.00	2080	2070	2080
0.69	-968.36	24	3,260.01	2060	2070	2070
71 0.39 0.21	-	8	1,608.28	2065	2060	2065
Velocity (ft/s)	n) Flow (gpm)	Diameter (in)	Length (ft)	To Node	From Node	0

5	T SELLEN MANAGEMENT		- U	PIPE OUTPUT	-1		
2468	2468	2473	3	12	_	O 0 0 0 0	Headloss (
2470	2460	2470	285	8	411.57	2.63	1.27
2480	2480	2470	2,288.00	16	-411.57	0.66	0.35
2488	2380	2487	-	16	596.19	0.95	0
2489	2440	2489	10	16	411.57	0.66	0
2490	2360	4000	1,780.00	24	-1,097.14	0.78	0.23
3000	1970	3001	1 260 00	100	-1 551 77	248	1 70
3012	3010	3012	808.92	o 7	193.8	2.2	3.65
3014	3012	3014	1,046.12	8	135.66	0.87	0.6
3016	3014	3016	1,237.32	4	0	0	0
3020	3010	3000	140	9.1	1,551.76	7.65	3.89
3021	10004	3001		16	1,551.77	2.48	0
3060	3030	3010	2,/21./5	16	1,745.56	2.79	6.03
3080	3040	3050	1 170 23	50 0	-1 745 56	279	ט אָס
3090	3060	3050	1,246.42	16	1,766.98	2.82	2.82
3100	3070	3060	1,903.00	16	1,766.98	2.82	4.31
3105	3105	3100	2,700.00	6	-100.98	1.15	3.64
3110	3080	3070	2,565.00	16	1,766.98	2.82	5.81
3111	3210	3113	1,190.00	30	8,743.92	3.97	2.43
3113	3113	10090	1,090.66	24	71.4	0.05	0
3120	3090	3080	1,280.00	30	3 105 63	2.87	0 4 7
3130	3090	3100	1 863 00	16	-1 708 60	0.90	4 36
3140	3110	3100	2,918.00	16	2.011.78	3.21	8.4
3150	3125	3110	2,015.00	30	2,074.00	0.94	0.29
3160	3130	3120	1,680.00	30	2,105.62	0.96	0.25
3170	3130	3140	1,910.00	30	-2,131.12	0.97	0.29
3180	3150	3140	2,565.00	30	2,131.12	0.97	0.38
3190	3150	3160	401	24	-3,631.12	2.58	0.48
3200	3160	31/0	2,281.00	30	-3,631.12	1.65	0.92
3000	3170	3180	400	48	9 211 42	1 63	0 00
3230	3180	3190	2,001.00	12	377.4	1.07	1.06
3240	3190	3200	2,241.00	12	377.4	1.07	1.19
3250	3210	3180	971	36	-8,834.02	2.78	0.83
3260	3110	3220	1,377.00	18	62.22	0.08	0
3270	3220	3230	400	o	40.29	0.46	0.1
3280	3230	3240	618	4	12.24	0.31	0.12
3290	3230	3250	1,251.00	4	28.05	0.72	1.14
3300	3220	3260	1,500.00	18	21.93	0.03	0
4000	4000	4010	515	24	-1,097.14	0.78	0.07
4010	4010	4020	331	8	53.55	0.34	0.03
4020	4020	4030	1,420.00	8	0	0	0
4030	4030	4040	2,375.00	8	0	0	0
4040	4040	4050	1,412.00	8	0	0	0
4050	4050	4060	800	8	0	0	0
4060	4060	4070	1,039.00	0 00	0	0	0
4070	4070	4080	682	თ	0	0	0

. .

			-	PIPE OUTPUT			
4080	4010	4090	4 581 00	Diameter (in)	-1 150 69	3 26	Headloss (ft)
4090	4090	4100	3,943.00	12	-1,154.26		16.49
4120	4100	4120	1,772.00	18	-1,154.26	1.46	1.03
4125	4125	4130	1,901.25	18	-1,154.26	1.46	3.26
4130	4120	4125	2,109.72	18	-1,154.26	1.46	3.62
4135	4130	4135	1,375.71	10	0	0	0
4140	4135	4140	1,519.75	10	0	0	0
4150	4130	4150	2,359.00	18	-1,154.26	1.46	4.05
4160	4150	4160	2,563.00	18	-1,154.26	1.46	4.4
4162	4160	4170	329.44	18	-1,179.25	1.49	0.2
5350	5350	5360	984.38	8	48	0.31	0.07
5360	5350	5370	854.99	16	-48	0.08	0
5400	5370	5410	1,870.18	16	-58	0.09	0.01
5410	5410	5150	1,222.11	16	-61.8	0.1	0
5420	5150	5420	1,702.92	30	-7,454.68	3.38	2.07
5430	5420	5430	979.66	30	-7,478.28	3.39	1.19
5440	5430	5440	528.76	30	-7,478.28	3.39	0.64
6000	3113	6052	1,190.00	30	8,611.32	3.91	2.36
6002	6000	6002	1,326.68	8	43.86	0.28	0.09
6004	6010	6004	1,357.35	8	85.17	0.54	0.33
6010	6000	6010	1,612.50	30	8,567.46	3.89	2.53
6020	6010	6020	663.35	30	8,482.29	3.85	1.02
6043	6042	6043	699.06	œ	-24.8	0.16	0.02
6044	6043	6044	1,311.47	8	107.61	0.69	0.49
6045	6044	6045	656.3	8	3.06	0.02	0
6046	6044	6046	1,053.57	8	104.55	0.67	0.37
6047	6043	6047	1,811.57	8	37.2	0.24	0.09
6048	6043	6048	2,626.48	œ	-169.61	1.08	2.28
6049	6048	6049	676.64	8	-169.61	1.08	0.59
6052	6052	6000	1,544.00	30	8,611.32	3.91	2.44
6056	6020	6008	4,210.70	30	8,318.07	3.78	6.25
6058	6054	6008	4,755.05	30	-8,315.01	3.77	7.06
6060	6054	6049	1,530.31	30	8,151.81	3.7	2.19
6062	6056	6049	2,567.63	30	-7,884.28	3.58	4.33
6064	5483	6056	664.66	30	-7,884.28	3.58	0.89
6076	1290	6072	464.88	16	1,541.64	2.46	0.82
6114	9000	6110	1,463.00	18	-1,179.25	1.49	0.88
6118	1320	6066	1,372.75	16	1,541.64	2.46	2.42
6196	5440	5483	4,758.72	30	-7,496.88	3.4	5.83
6202	5479	5470	369.31	8	7.4	0.05	0
6204	5483	5479	2,334.44	30	387.4	0.18	0.01
7010	5150	7010	9,770.00	30	7,337.08	3.33	11.5
7020	7020	7010	1,719.00	30	-7,337.08	3.33	2.02
7030	7020	7030	1,100.00	30	7,327.08	3.33	1.29
7040	7030	7040	470	30	6,914.08	3.14	0.5
7050	7040	7050	284	30	6,874.08	3.12	0.3
7060	7050	7060	8,029.00	30	6,874.08	3.12	8.38
7070	7070	7060	242	30	-6,230.08	2.83	0.21
7080	7070	7080	3,890.00	30	6,230.08	2.83	3.38
8000	7080	8000	255	24	6.189.08	4.39	0.65
	, , ,	-	-	1	0, 100.00	1.00	0.00

			1 4	PIPE OUTPUT			
	From Node	To Node	12	Diameter (in)	Flow (gpm)	Velocity (ft/s) Headloss (ft)	Headloss (ft
8030	8010	8020	080	12	700 8	2.2/	1.83
8030	8020	8030	613	10	49.6	0.2	0.01
8040	8000	8040	3,746.00	12	290.2	0.82	0.97
8050	8040	8050	1,296.00	6	111.6	1.27	2.1
8060	8040	8060	809	12	24.8	0.07	0
8070	8060	8070	1,528.00	12	24.8	0.07	0.01
8080	8000	8080	375	24	5,099.08	3.62	0.67
8090	8080	8090	510	24	5,099.08	3.62	0.91
8100	8100	8090	3,814.00	24	-5,099.08	3.62	6.79
8108	8110	8108	476.42	20	2,440.00	2.49	0.53
8110	8110	8100	3,368.00	24	-4,789.08	3.4	5.34
8112	8110	8112	457.54	12	683.2	1.94	0.58
8120	8112	8120	852.88	12	683.2	1.94	1.08
8130	8120	8130	1,337.00	œ	129	0.82	0.56
8140	8108	8140	3,261.55	20	2,440.00	2.49	3.61
8148	8148	8150	724.29	œ	248	1.58	1.27
8150	8140	8148	2,694.34	8	248	1.58	3.76
9000	4170	9000	2,189.92	18	-1,179.25	1.49	1.32
9010	6110	9010	2,566.44	18	-1,179.25	1.49	1.55
9020	9010	9020	5,037.00	18	-1,179.25	1.49	3.04
9030	9020	9030	3,032.00	12	190.23	0.54	0.45
9040	9020	9040	1,245.00	18	-1,369.48	1.73	0.79
9048	9048	8110	1,196.79	18	-1,665.88	2.1	1.09
9050	9040	9050	1,926.00	18	-1,369.48	1.73	1.22
9060	9050	9060	1,981.00	10	33.4	0.14	0.02
9070	9050	9048	1,473.12	18	-1,402.88	1.77	0.98
9080	8120	9070	1,025.00	12	554.2	1.57	0.88
9090	8140	9080	1,814.00	18	992	1.25	0.63
9092	9090	9092	1,022.63	8	0	0	0
9100	9080	9090	1,042.00	12	620	1.76	1.1
9110	9080	9100	2,912.00	18	372	0.47	0.17
9140	1640	1641	600	6	120.87	1.37	1.13
10010	3113	10010	901.83	8	61.2	0.39	0.12
10000000	10	10002	_	99	3,926.43	0.16	0
.000000					The state of the s	0 7 2	0